Resolutions - Book # 6

R E S O L U T I O N NO. 67482 BE IT RESOLVED by the Council of the City of San Diego, as follows:

ALLEN H. WRIGHT - A MAN

No greater eulogy can be pronounced. A true friend, a devoted public servant for twenty-eight years as City Clerk, truly the warmth of the great central sun of human kindness has been lessened.

Appreciating and understanding that expressions of condolence wholly fail in compensation, yet the City Council of the City of San Diego desires to publicly express the heartfelt sympathy of a sincere community to his immediate family.

He was a public servant always, an official rarely. His interest in public affairs has never faltered and his understanding, affability and uniform courtesy to all his fellow men made him beloved and respected and a universal favorite.

It can truly be said that in his public duties and in his social circle he always did his part nobly and was a monúmental ornament of A MAN.

And it is deemed eminently fitting and proper that this token of respect for his memory be made a matter of perpetual record by being spread upon the minutes of this body and that the Acting Clerk of the City Council transmit a copy hereof to his bereaved family as an expression of our sympathy for their loss.

RESOLUTION NO. 67483

BE IT RESOLVED by the Council of the City of San Diego, as follows: That Fred W. Sick is hereby appointed Acting City Clerk of the City of San Diego, to fill the vacancy created by the death of Allen H. Wright, to hold office until a permanent appointment shall be made.

R E S O L U T I O N' NO. 67484

BE IT RESOLVED by the Council of the City of San Diego, as follows: That Acting City Clerk is hereby authorized to notify prospective bidders, by appropriate advertising, or otherwise, that the Council does not contemplate opening bids for the Police Headquarters and Jail as called for on May 3rd, 1938, and that any bids submitted will be returned unopened.

This action is not to be construed as an intent to abandon the project.

RESOLUTION NO. 67485

BE IT RESOLVED by the Council of the City of San Diego, as follows: That Councilman Raymond M. Wansley, Walter W. Cooper and City Attorney Dayton L. Ault, are hereby empowered to call on the San Diego Consolidated Gas and Electric Company on the rate matters now under consideration.

RESOLUTION NO. 67486

BE IT RESOLVED by the Council of the City of San Diego, as follows: That Walter W. Cooper and City Attorney Dayton L. Ault are hereby authorized to contact the Railway Company with regard to the possible revenue to the City from the operation of the interurban lines within the City.

- RESOLUTION NO. 67487

BE IT RESOLVED by the Council of the City of San Diego, as follows: That the City Manager is hereby authorized and requested to obtain the probable cost for securing rights-of-way in Sorrento Valley, along the Santa Fe Railway tracks, for taking care of flood waters in Sorrento Canyon.

I HEREBY CERTIFY that the above and foregoing is a full, true and correct copy of Resolutions Nos. 67482, 67483, 67484, 67485, 67486 and 67487 of the Resolutions of the City of San Diego, California, as passed and adopted by the Council of said City on the 25th day of April, 1938.

> FRED W. SICK Acting City Clerk of the City of San Diego, California.

By______ Helen M. Willig_____ Deputy.

RESOLUTION NO: 67488

BE IT RESOLVED by the Council of the City of San Diego, as follows: That the City Engineer is hereby authorized and directed to furnish a plat of the district of lands affected and benefited by, and to be assessed for paving the Alley in Block

A, Sterlingworth, between the north line of El Cajon Boulevard and the south line of Meade Avenue.

RESOLUTION NO. 67489

BE IT RESOLVED by the Council of the City of San Diego, as follows:

That any liability under the bond of W.L.Preston executed by the said W.L.Preston and the Maryland Casualty Company to the Citybof San Diego dated March 24, 1937, for any acts of said W.L.Preston in the performance of his duty as Keeper, Barrett Dam, on and after April 3, 1938, be considered as not covered by the terms of said bond; and that from and after said date of April 3, 1938, said Maryland Casualty Company as surety, be released from future liability for any act committed by the said W.L.Preston subsequent to said date. Approved as to form by: J.H.MCKINNEY.

RESOLUTION NO. 67490

BE IT RESOLVED by the Council of the City of San Diego, as follows: That any liability under the bond of Roderick F. McLeod executed by the said Roderick F. McLeod and the Great-American Indemnity Company to the City of San Diego dated March 22, 1937, for any acts of said Roderick F. McLeod in the performance of his duty as Supervisor Swimming Pool, on and after April 3, 1938, be considered as not covered by the terms of said bond; and that from and after said date of April 3, 1938, said Great-American Indemnity Company as surety, be released from future liability for any act committed by the said Roderick F. McLeod subsequent to said date. Approved as to form by: J.H.MCKINNEY.

BE IT RESOLVED by the Council of the City of San Diego, as follows: That any liability under the bond of Frank M. Stanley executed by the said Frank M. Stanley and the Maryland Casualty Company to the City of San Diego dated March 24, 1937, for any acts of said Frank M. Stanley in the performance of his duty as Chief Clerk Account ant, Water Department, on and after April 3, 1938, be considered as not covered by the terms of said bond; and that from and after said date of April 3, 1938, said Maryland Casualty Company as surety, be released from future liability for any act committed by the said Frank M. Stanley subsequent to said date. Approved as to form by: J.H.MCKINNEY.

RESOLUTION NO. 67492

BE IT RESOLVED by the Council of the City of San Diego, as follows:

That any liability under the bond of Seth Swenson executed by the said Seth Swenson and the Maryland Casualty Company to the City of San Diego dated March 24, 1937, for any acts of said Seth Swenson in the performance of his duty as Keeper, Morena Dam, on and after April 3, 1938, be considered as not covered by the terms of said bond; and that from and after ter said date of April 3, 1938, said Maryland Casualty Company as surety, be released from future liability for any act committed by the said Seth Swenson subsequent to said date. Approved as to form by: J.H.McKINNEY.

RESOLUTION NO. 67493

BE IT RESOLVED by the Council of the City of San Diego, as follows: That any liability under the bond of Maurice E. Sloper executed by the said Maurice E. Sloper and the Maryland Casualty Company to the City of San Diego dated March 24, 1937, for any acts of said Maurice E. Sloper in the performance of his duty as 2nd Assistant Purchasing Agent, on and after April 3, 1938, be considered as not covered by the terms of said bond; and that from and after said date of April 3, 1938, said Maryland Casualty Company as surety, be released from future liability for any act committed by the said Maurice E. Sloper subsequent to said date. Approved as to form by: J.H.MCKINNEY.

RESOLUTION NO. 67494

BE IT RESOLVED by the Council of the City of San Diego, as follows: That any liability under the bond of J.H.Shaw executed by the said J.H.Shaw and the Maryland Casualty Company to the City of San Diego dated March 24, 1937, for any acts of said J.H.Shaw in the performance of his duty as Assistant Purchasing Agent, on and after April 3, 1938, be considered as not covered by the terms of said bond; and that from and after said date of April 3, 1938, said Maryland Casualty Company as surety, be released from future liability for any act committed by the said J.H.Shaw subsequent to said date. Approved as to form by: J.H.McKINNEY.

RESOLUTION NO. 67495 BE IT RESOLVED by the Council of the City of San Diego, as follows: That any liability under the bond of Carson B. Rodman executed by the said Carson B. Rodman and the Maryland Casualty Company to the City of San Diego dated March 24, 1937, for any acts of said Carson B. Rodman in the performance of his duty as Permit Clerk, La Jolla, on and after April 3, 1938, be considered as not covered by the terms of said bond; and that from and after said date of April 3, 1938, said Maryland Casualty Company as surety, be released from future liability for any act committed by the said Carson B. Rodman subsequent to said date.

Approved as to form by: J.H.McKINNEY.

RESOLUTION NO. 67496

BE IT RESOLVED by the Council of the City of San Diego, as follows: That any liability under the bond of Charles J. Rauner executed by said Charles J. Rauner and the Maryland Casualty Company to the City of San Diego dated March 24, 1937, for any acts of said Charles J. Rauner in the performance of his duties as Assistant Cashier, Water Department, on and after April 3, 1938, be considered as not covered by the terms of said bond; and that from and after said date of April 3, 1938, said Maryland Casualty Company as surety, be released from future liability for any act committed by the said Charles J. Rauner subsequent to said date. Approved as to form by: J.H.MCKINNEY.

RESOLUTION NO. 67497

2

BE IT RESOLVED by the Council of the City of San Diego, as follows:

That any liability under the bond of Fred Quaid executed by the said Fred Quaid and the Maryland Casualty Company to the City of San Diego dated March 24, 1937, for any acts of said Fred Quaid in the performance of his duty as Keeper, Hodges Grove, on and after April 3, 1938, be considered as not covered by the terms of said bond; and that from and af ter said date of April 3, 1938, said Maryland Casualty Company as surety, be released from future liability for any act committed by the said Fred Quaid subsequent to said date. Approved as to form by: J.HIMCKINNEY.

RESOLUTION NO. 67498 BE IT RESOLVED by the Council of the City of San Diego, as follows:

That any liability under the bond of Allene E. McLeod executed by the said Allene E. McLeod and the Maryland Casualty Company to the City of San Diego dated March 31, 1937, for any acts of said Allene E. McLeod in the performance of her duty as Permit Clerk, Water Department, on and after April 3, 1938, be considered as not covered by the terms of said bond; and that from and after said date of April 3, 1938, said Maryland Casualty Company as surety, be released from future liability for any act committed by the said Allene E.McLeod subsequent to said date.

Approved as to form by: J.H.MCKINNEY.

RESOLUTION NO. 67499

BE IT RESOLVED by the Council of the City of San Diego, as follows:

That any liability under the bond of Cornelia D. Plaister executed by the said Cornelia D. Plaister and the Maryland Casualty Company to the City of San Diego dated March 24, 1937, for any acts of said Cornelia D.Plaister in the performance of her duty as City Librarian, on and after April 3, 1938, be considered as not covered by the terms of said bond; and that from and after said date of April 3, 1938, said Maryland Casualty Company as

surety be released from future liability for any act committed by the said Cornelia D. Plaister subsequent to said date. Approved as to form by: J.H.MCKINNEY.

RESOLUTION NO. 67500

· BE IT RESOLVED by the Council of the City of San Diego, as follows:

That the deed of George E. McDermott and Virginia M. McDermott, executed in favor of the City of San Diego, bearing date April 20, 1938, conveying to said City an easement and right of way for sewer purposes through, along and across the north 4 feet of All of Lot 12, excepting therefrom the east 105 feet of said Lot 12, Block "I", Teralta Heights, Subdivision No. 2, according to map thereof No. 1017, filed in the office of the County Recorder of San Diego County, California, November 8, 1906, be, and the same is hereby accepted on the conditions therein expressed;

And the City Clerk of said City is hereby authorized and directed to file the said deed of record in the office of the County Recorder of San Diego County, California, togeth er with a certified copy of this resolution.

RESOLUTION NO. 67501

BE IT RESOLVED by the Council of the City of San Diego, as follows:

That the deed of George F. McDermott and Virginia M. McDermott, executed in favor of the City of San Diego, bearing date April 20, 1938, conveying to said City an easement and right of way for sewer purposes through, along and across a portion of Lot 12, Block "I", Teralta Heights, Subdivision No. 2, according to map thereof No. 1017, filed in the office of the County Recorder of San Diego County, California, November 8, 1906, be, and the same is hereby accepted on the conditions therein expressed;

And the City Clerk of said City is hereby authorized and directed to file the said deed of record in the office of the County Recorder of San Diego County, California, togeth er with a certified copy of this resolution.

RESOLUTION NO. 67502

BE IT RESOLVED by the Council of the City of San Diego, as follows: That the petition of Saralyn Wilson, 2220 University Avenue, for a refund of \$2.00, paid under receipt 18288, for a permit to operate an establishment for the sale of cosmetics, be and said petition is hereby denied.

RESOLUTION NO. 67503

BE IT RESOLVED by the Council of the City of San Diego, as follows: That the petition, contained in Document No. 307295, for an initial excavation and fill in the Alley between 32nd Street and Edgemont Street, lying south of Elm Street, be and shid petition is hereby denied.

RESOLUTION NO. 67504

BE IT RESOLVED by the Council of the City of San Diego, as follows: That the petition of A. Grindl, 2905 India Street, for reconsideration of his request to bore a hole through a fill on Columbia Street, north of Palm Street, to extend a 3/4" water pipe under said street, be and said petition is hereby denied.

R E S O L U T I O N NO. 67505

BE IT RESOLVED by the Council of the City of San Diego, as follows:

That the petition, contained in Document No. 307580, for paving Dwight Street, be tween the west line of Cherokee Street and the east line of the Alley in Block 85, City Heights, is hereby granted.

The City Engineer is hereby authorized to furnish a description of the district of lands to be assessed for the proposed improvement.

RESOLUTION NO. 67506

'BE IT RESOLVED by the Council of the City of San Diego, as follows:

That permission be, and it is hereby granted to W. Arthur Lane and Alice H. Lane, to construct a garage only not closer to the property line on Union Street than four (4) feet on Lot 1, Block 150, Middletown.

That the provisions of Setback Ordinance No. 12321, of the Ordinances of the City of San Diego, California, be and they are hereby suspended, in so far as they relate to the property mentioned above.

RESOLUTION NO. 67507

BE IT RESOLVED by the Council of the City of San Diego, as follows:

That the petition of J.S.Perry for closing GOODLAND ROAD, for its entire length in the Marcellena Tract, is hereby granted.

The City Engineer is hereby authorized and directed to furnish a description of the lands to be closed, and a description of the district of lands to be assessed for the proposed closing.

REESOLUTION NO. 67508

BE IT RESOLVED by the Council of the City of San Diego, as follows:

That permission be, and it is hereby granted to Bertha L. Buchanan, 2749 - 2nd Avenue, and Anna L. Varley, to erect and operate three dwelling units in Zone R-2, on Lots 13 and 14, Block 8, Mountain View.

That a variance to the restrictions of Ordinance No. 13057, of the ordinances of the City of San Diego, California, be and it is hereby granted, in so far as said restrictions relate to the property mentioned above.

RESOLUTION NO. 67509

BE IT RESOLVED by the Council of the City of San Diego, as follows: That the petition for closing portions of Jefferson Street, lying between La Jolla Avenue and Trias Street, as shown on map contained in Document No. 307703, is hereby granted; with the understanding that the City will receive deeds to a portion of Blocks 538 and 539, Old San Diego, to widen La Jolla Avenue and enlarge the intersection of Trias and Moore Street. The City Engineer is hereby authorized and directed to furnish a description of the

land to be closed, and a description of the district of lands to be assessed for the proposed closing.

BE IT RESOLVED by the Council of the City of San Diego, as follows: That the petition of Jeff Dunn, 3009 - 30th Street, contained in Document No. 307722, for permission to stencil house numbers on curbs, charging \$.50 per house number, is hereby denied.

RESOLUTION NO. 67511

BE IT RESOLVED by the Council of the City of San Diego, as follows: That permission be, and it is hereby granted to Geo. J. McCaffrey, c/6 North San Diego Chamber of Commerce, to close Juan Street temporarily between Mason and Wallace Streets, the evenings of May 4th and 5th, 1938, between the hours of 8:30 P.M. and midnight. Permission is also granted to string wires over streets in this vicinity. on which to hang decorations for a two day fiesta.

R E S O L U T I O N NO. 67512

BE IT RESOLVED by the Council of the City of San Diego, as follows: That the proceedings for sidewalking Euclid Avenue, Chamoune Avenue and Orange Avenue, in accordance with plans contained in Document No. 306049, be and said proceedings are hereby abandoned; for the purpose of reducing the amount of sidewalks to be constructed. The Acting City Clerk is hereby authorized to return the bids received on this project unopened.

RESOLUTION NO. 67513

BE IT RESOLVED by the Council of the City of San Diego, as follows: That the matter of the acquisition of land and the improvement of Euclid Avenue, north of El Cajon Boulevard, is hereby returned to the City Planning Commission for the presentation of a proposition to the Council.

RESOLUTION NO. 67514

BE IT RESOLVED by the Council of the City of San Diego, as follows: That, subject to approval by the City Attorney, Personnel Director Richard H. Smith is hereby authorized to attend the annual meeting of the Western Regional Conference of the Civil Service Assembly, to be held at Sacramento on May 2, 3 and 4, 1938, at the City's expense.

RESOLUTION NO. 67515

BE IT RESOLVED by the Council of the City of San Diego, as follows:

That the Acting City Clerk is hereby requested to place the sewer and water bond election matter on next Tuesday's docket.

The City Attorney is requested to notify the Council as to the City's position if an election proceeding is begun; as to whether it would be possible to stop the election.

I HEREBY CERTIFY that the above and foregoing is a full, true and correct copy of Resolutions Nos. 67488, 67489, 67490, 67491, 67492, 67493, 67494, 67495, 67496, 67497, 67498, 67499, 67500, 67501, 67502, 67503, 67504, 67505, 67506, 67507, 67508, 67509, 67510, 67511, 67512, 67513, 67514 and 67515 of the Resolutions of the City of San Diego, California, as passed and adopted by the Council of said City on the 27th day of April, 1938. FRED W. SICK

Acting City Clerk of the City of San Diego, California.

Le lan M. Willin Ву____ Deputy.

RESOLUTION NO. 67516

BE IT RESOLVED by the Council of the City of San Diego, as follows:

That a committee of citizens is hereby authorized to be formed for considering sewer matters; the Mayor and each member of the Council to appoint three members, and the Council as a whole to nominate three members; Councilman John S. Siebert to be an ex-officio member.

The Committee is to be given the power to add to its number upon its own motion.

RESOLUTION NO. 67517

BE IT RESOLVED by the Council of the City of San Diego, as follows: The Council hereby appoints Admiral Sinclair Gannon and Captain John E. Porter

(or their nominees) and the chairman of the Chamber of Commerce Engineering Committee as the Council's three appointees on the committee of citizens for considering sewer matters.

RESOLUTION NO. 67518

WHEREAS, the Civil Service Commission of the City of San Diego, by its communi-cation of April 27, 1938, filed in the office of the City Clerk under Document No.307739, has requested that Richard H. Smith, Secretary of the Commission and Personnel Director, be authorized to attend the annual meeting of the Western Regional Conference of the Civil Service Assembly at Sacramento on May 2, 3 and 4, 1938, for the purpose of obtaining data and information for the Civil Service Commission in its work of developing and improving civil service procedure in the city, together with information regarding new developments in personnel work for application in solving local personnel problems; NOW, THEREFORE,

BE IT RESOLVED by the Council of the City of San Diego, as follows: That Richard H. Smith be, and he is hereby authorized and directed to proceed to Sacramento for the purposes set forth in the preamble of this resolution, and to incur the necessary traveling and maintenance expenses in connection with such trip.

BE IT FURTHER RESOLVED that Resolution No. 67514, adopted by this Council April 27, 1938, be, and the same is hereby recinded.

Approved as to form by: H.B.DANIEL

Passed and adopted by the said Council of the said City of San Diego, California, this 29th day of April, 1938, by the following vote, to-wit: YEAS-Councilmen: Crandall, Wansley, Housh, Fish, Siebert and Mayor Benbough NAYS-Councilmen: None ABSENT-Councilman: Stannard

ATTEST: P.J.BENBOUGH

Mayor of the City of San Diego, California

FRED W. SICK

Acting City Clerk of the City of San Diego, California

-By-Clark-M-F00TE-JR-

Deputy

(SEAL)

I HEREBY CERTIFY that the above and foregoing resolution was passed by the Council of the said City of San Diego, at the time and by the vote, above stated. FRED W. SICK

(SEAL)

Acting City Clerk of the City of San Diego, California. By CLARK M. FOOTE, JR

Deputy.

5

RESOLUTION NO, 67519

BE IT RESOLVED by the Council of the City of San Diego, as follows:

WHEREAS, the Charter provides that members of the Harbor Commission are to be appointed by the Mayor, with the approval of the Council, to serve for four years, and that the Council may at any time by a vote of at least five of their members remove from office any and all of said Harbor Commissioners; and

WHEREAS, the term of Mr. Rufus Choate as Harbor Commissioner expired on May 2. 1936; and

WHEREAS, the failure of the Mayor to appoint a successor to Mr. Choate amounts to an evasion of the procedure provided for by the Charter and deprives the Council of the exercise of its approval or disapproval of the Mayor's appointments, as provided for in the Charter, and deprives the member whose term has expired of his full independence of action by making him subject to immediate removal by the Mayor;

NOW, THEREFORE BE IT RESOLVED By the Council that Mr. Rufus Choate is hereby removed from the office of Harbor Commissioner, said removal to be effective immediately.

RESOLUTION NO. 67520

BE IT RESOLVED by the Council of the City of San Diego, as follows:

That the Acting City Clerk is hereby authorized and directed to write a requisition from the Promotional Advertising Fund in the amount of \$45.00 to cover advertising in the San Diego Union, in a special edition featuring traffic safety.

RESOLUTION NO. 67521

BE IT RESOLVED by the Council of the City of San Diego, as follows: That the Acting City Clerk is hereby instructed to leave the sewer and water bond matter off the docket list for next Tuesday, May 3rd, 1938.

RESOLUTION NO. 67522

BE IT RESOLVED by the Council of the City of San Diego, as follows: That a majority of the members of the Council are hereby authorized to enter into a lease with the San Diego Water Supply Company for 1.7 acres of land in Hodges Grove, together with improvements, for a period of three years at \$25.00 per month rental.

I HEREBY CERTIFY that the above and foregoing is a full, true and correct copy of Resolutions Nos. 67516, 67517, 67518, 67519, 67520, 67521, 67522, 67 the Resolutions of the City of San Diego, California, as passed and adopted by the Council of said City on the 29th day of April, 1938.

FRED W. SICK Acting City Clerk of the City of San Diego, California.

By_____ He Im Willig_____ Deputy.

RESOLUTION ORDERING WORK NO. 67523 ALLEY IN BLOCK 112, MISSION BEACH.

RESOLVED, by the Council of the City of San Diego, California, that the public interest and convenience of said City require the work hereinafter described to be done, and the time prescribed during which objections to said work and improvement might be made having expired, and no objection thereto having been made, and said Council hereby finding that no assessment is necessary therefor:

NOW, THEREFORE, the said Council hereby orders the following work to be done in

said City, to-wit: The closing of the Alley in BLOCK 112, MISSION BEACH, in the City of San Diego, California;

And the said alley is hereby closed.

Passed and adopted by the said Council of the said City of San Diego, California. this 3rd day of May, 1938, by the following vote, to-wit:

YEAS-Councilmen: Crandall, Wansley, Housh, Fish and Mayor Benbough NAYS-Councilmen: None

ABSENT-Councilman: Stannard ATTEST: P.J.BENBOUGH Mayor of the City of San Diego, California FRED W. SICK (SEAL) Acting City Clerk of the City of San Diego, California By CLARK M. FOOTE, JR Deputy. I HEREBY CERTIFY that the above and foregoing resolution was passed by the Council of the said City of San Diego, at the time and by the vote, above stated. FRED W. SICK (SEAL) Acting City Clerk of the City of San Diego, California By CLARK M. FOOTE, JR Deputy. RESOLUTION NO. 67524 BE IT RESOLVED by the Council of the City of San Diego, as follows: That the County League of Municipalities is hereby cordially invited to hold its meeting of June 3rd, 1938, in the City of San Diego. R E S O L U T I O N NO. 67525LOMA PORTAL LIGHTING DISTRICT NO. 1. BE IT RESOLVED by the Council of the City of San Diego, as follows: That the proposed assessment of the total amount of the costs and expenses of the work or improvement of furnishing electric current for the lighting of LOCUST STREET, EVER-GREEN STREET, WILLOW STREET, PLUM STREET, CLOVE STREET, DUMAS STREET, ELLIOTT STREET, FREE-MAN STREET, GOLDSMITH STREET, CHATSWORTH BOULEVARD, LYTTON STREET, ROSECRANS STREET, POIN-SETTIA DRIVE, JONQUIL DRIVE, NARCISSUS DRIVE, HYACINTH DRIVE, AZALEA DRIVE, WISTERIA DRIVE,

LOTUS DRIVE, PLUMOSA DRIVE and AMARYLLIS DRIVE, within the limits and as particularly described in Resolution of Intention No. 67306, adopted by said Council March 15, 1938, made and filed with the Clerk of said Council by the City Engineer of said City of San Diego, and which said proposed assessment is contained in the document entitled, "Engineer's Report and Assessment for Loma Portal Lighting District No. 1", filed in the office of said City Clerk April 2, 1938, be, and the same is hereby confirmed. BE IT FURTHER RESOLVED that the report of said City Engineer, heretofore made and

filed with the Clerk of said Council, being contained in said document hereinabove referred to, be, and the same is hereby adopted as a whole.

RESOLUTION OF AWARD NO. 67526

KENSINGTON MANOR LIGHTING DISTRICT NO. 1.

RESOLVED, that the Council of the City of San Diego, California, having in open session on the 12th day of April, 1938, opened, examined and publicly declared all sealed proposals or bids offered for doing the following work, to-wit:

The furnishing of electric current for the lighting of the ornamental street lights located on:

KENSINGTON DRIVE, between Jefferson Avenue and Hilldale Road;

CANTERBURY DRIVE, for its entire length;

SUSSEX DRIVE, for its entire length;

WESTMINSTER TERRACE, for its entire length;

NORFOLK TERRACE, between Kensington Drive and the easterly line of Kensington Manor Unit No. 1;

ROCHESTER ROAD, for its entire length;

LYMER DRIVE, for its entire length;

MARLBOROUGH DRIVE, between Jefferson Avenue and Palisades Road;

EDGEWARE ROAD, between the westerly prolongation of the southerly line of Lot 10, Block 13, Kensington Park and Canterbury Drive and between Middlesex Drive and Bedford Drive;

HEMPSTEAD CIRCLE, for its entire length; HILLDALE ROAD, for its entire length; MIDDLESEX DRIVE, for its entire length; BEDFORD DRIVE, for its entire length; HASTINGS ROAD, for its entire length; BRISTOL ROAD, for its entire length; ROXBURY ROAD, for its entire length; BRAEBURN ROAD, for its entire length; PALISADES ROAD, for its entire length; and RIDGEWAY, for its entire length.

Such furnishing of electric current shall be for a period of one year, from and including May 1, 1938, to-wit, to and including April 30, 1939.

All of said work shall be done strictly in accordance with the plans and specifications contained in the report of the City Engineer of said City, being document entitled, "Engineer's Report and Assessment for Kensington Manor Lighting District No. 1," filed February 3, 1938, in the office of the City Clerk of said City.

Said Council hereby rejects all of said proposals or bids, except the next herein mentioned, and hereby awards the contract for said work to the lowest responsible bidder, to-wit: To SAN DIEGO CONSOLIDATED GAS & ELECTRIC COMPANY, at the prices specified in its bid for said work, on file in the office of the Clerk of said City of San Diego, to-wit: ONE THOUSAND EIGHT HUNDRED EIGHTY-ONE AND 60/100 DOLLARS (\$1881.60).

And said Council does hereby require and fix the sum of FOUR HUNDRED SEVENTY-ONE DOLLARS (\$471.00) as the penal sum of the undertaking to be given for the faithful performance of the contract for the doing of said work.

The Clerk of said City of San Diego is hereby directed to serve written notice upon the said SAN DIEGO CONSOLIDATED GAS & ELECTRIC COMPANY, the bidder depositing the said lowest responsible bid, that the contract has been awarded to said bidder, for the doing of said work.

AND BE IT FURTHER RESOLVED that a majority of the members of the Council of said City of San Diego be, and they are, authorized and directed to enter into said contract with said SAN DIEGO CONSOLIDATED GAS & ELECTRIC COMPANY on behalf of said City of San Diego.

Passed and adopted by the said Council of the said City of San Diego, California, this 3rd day of May, 1938, by the following vote, to-wit: YEAS-Councilmen: Crandall, Wansley, Housh, Fish, Siebert and ^Mayor Benbough

YEAS-Councilmen: Crandall, Wansley, Housh, Fish, Siebert and Mayor Benbough NAYS-Councilmen: None ABSENT-Councilman: Stannard

ATTEST: P.J.BENBOUGH

Mayor of the City of San Diego, California. FRED W. SICK

Deputy.

(SEAL)

6

Acting City Clerk of the City of San Diego, California By CLARK M. FOOTE, JR

I HEREBY CERTIFY that the above and foregoing resolution was passed by the Council of the said City of San Diego, at the time and by the vote, above stated. FRED W. SICK (SEAL) Acting City Clerk of the City of San Diego, Cahifornia By CLARK M. FOOTE, JR Deputy.

RESOLUTION OF AWARD NO. 67527

ALLEY IN BLOCK 48, PARK VILLAS.

RESOLVED, that the Council of the City of San Diego, California, having in open session on the 26th day of April, 1938, opened, examined and publicly declared all sealed proposals or bids for the following work to be done and improvement to be made in said City, to-wit:

All the street work described in Resolution of Intention No. 67237, adopted by the Council on March 1, 1938, and on file in the office of the City Clerk of said City for the grading and paving of the ALLEY IN BLOCK 48, PARK VILLAS, in the City of San Diego, Califor nia, within the limits and as particularly described in said Resolution of Intention.

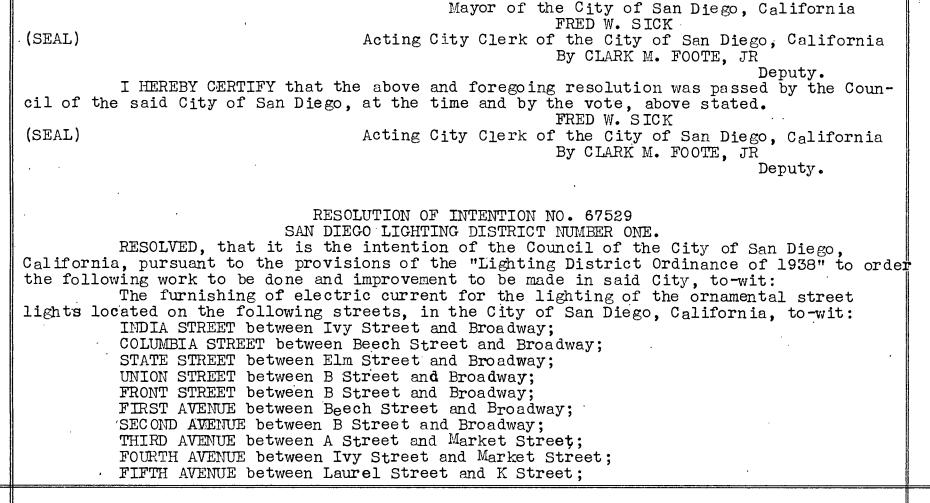
For a particular description of the work reference is hereby made to said Resolution of Intention.

The costs and expenses of said work and improvement are to be assessed upon the district which is more particularly described in said Resolution of Intention.

The said Council determined that serial bonds extending over a period ending nine years from the second day of January next succeeding the fifteenth day of the next October following their date, bearing interest at the rate of six per cent. per annum, shall be issued to represent assessments of twenty-five dollars or more for the expenses of said work and improvement, as provided by the Improvement Act of 1911, and amendments thereto.

For further particulars, reference is hereby made to said Resolution of Intention

Said Council hereby rejects all of said proposals or bids, except the next herein mentioned, and hereby awards the contract for said work or improvement to the lowest, regular responsible bidder, to-wit: To HARRY L. FOSTER at the prices named in his bid, for said work, on file in the office of the Clerk of said City of San Diego, to-wit: Excavation, per cubic yard, \$0.72 Preparation of subgrade, per square foot, \$0.015 Pavement, per square foot, \$0.175 The City Clerk of said City is hereby directed to cause a notice of this award to be published twice in the San Diego Sun, a daily newspaper published and circulated in said City, and hereby designated for that purpose by said Council. Passed and adopted by the said Council of the said City of San Diego, California, this 3rd day of May, 1938, by the following vote, to-wit: YEAS-Councilmen: Crandall, Wansley, Housh, Fish, Siebert and Mayor Benbough NAYS-Councilmen: None ABSENT-Councilman: Stannard ATTEST: P.J.BENBOUGH Mayor of the City of San Diego, California FRED W. SICK (SEAL) Acting City Clerk of the City of San Diego, California By CLARK M. FOOTE, JR Deputy. I HEREBY CERTIFY that the above and foregoing resolution was passed by the Council of the said City of San Diego, at the time and by the vote, above stated. FRED W. SICK Acting City Clerk of the City of San Diego, California (SEAL) By CLARK M. FOOTE, JR Deputy. RESOLUTION OF AWARD NO. 67528 ALLEY IN BLOCK 4, AMENDED MAP OF SUBDIVISION OF LOTS 7 TO 17, INCLUSIVE, BLOCK N, TERALTA. RESOLVED, that the Council of the City of San Diego, California, having in open session on the 26th day of April, 1938, opened, examined and publicly declared all sealed proposals or bids for the following work to be done and improvement to be made in said City to-wit: All the street work and improvement described in Resolution of Intention No.67239 adopted by the Council on March 1, 1938, and on file in the office of the City Clerk of said City for the grading, paving and otherwise improving of the ALLEY IN BLOCK 4, AMENDED MAP OF SUBDIVISION OF LOTS 7 TO 17, INCLUSIVE, BLOCK N, TERALTA, in the City of San Diego, California, within the limits and as particularly described in said Resolution of Intention For a particular description of the work reference is hereby made to said Resolution of Intention. The costs and expenses of said work and improvement are to be assessed upon the district which is more particularly described in said Resolution of Intention. The said Council determined that serial bonds extending over abperiod ending nine years from the second day of January next succeeding the fifteenth day of the next October following their date, bearing interest at the rate of six per cent. per annum, shall be issued to represent assessments of twenty-five dollars or more for the expenses of said work and improvement, as provided by the Improvement Act of 1911, and amendments thereto. For further particulars, reference is hereby made to said Resolution of Intention Said Council hereby rejects all of said proposals or bids, except the next herein mentioned, and hereby awards the contract for said work or improvement to the lowest, regular responsible bidder, to-wit: To V.R.Dennis at the prices named in his bid, for said work on file in the office of the Clerk of said City of San Diego, to-wit: Excavation, per cubic yard, \$ 0.50 \$ 0.01 Preparation of subgrade, per square foot Pavement, per square foot \$ 0.21 4" cast iron water main, with connections, fittings and appurtenances, as shown on the plans, laid per lineal foot, \$ 1.00 \$12.00 Copper water service connection and appurtenances, EACH The City Clerk of said City is hereby directed to cause a notice of this award to be published twice in the San Diego Sun, a daily newspaper published and circulated in said City, and hereby designated for that purpose by said Council. Passed and adopted by the said Council of the said City of San Diego, California, this 3rd day of May, 1938, by the following vote, to-wit: YEAS-Councilmen: Crandäll, Wansley, Housh, Fish, Siebert and Mayor Benbough NAYS-Councilmen: None ABSENT-Councilman: Stannard ATTEST: P.J.BENBOUGH



· · · ·

SIXTH AVENUE between A Street and Island Avenue; SEVENTH AVENUE between Beech Street and F Street; EIGHTH AVENUE between Beech Street and Market Street; NINTH AVENUE between B Street and Market Street; TENTH AVENUE between B Street and Market Street; ELEVENTH AVENUE between B Street and Market Street; TWELFTH AVENUE between Russ Boulevard and Imperial Avenue; SIXTEENTH STREET between C Street and the south line of Sherman's Addition; ASH STREET between Seventh Avenue and Eighth Avenue; A STREET between India Street and Eighth Avenue; B STREET between Kettner Boulevard and Twelfth Avenue; C STREET between Kettner Boulevard and Twelfth Avenue; BROADWAY between Pacific Highway and Sixteenth Street; E STREET between India Street and Sixteenth Street; F STREET between Columbia Street and Sixteenth Street; MARKET STREET between the east line of State Street produced south and Sixteenth

Street;

IMPERIAL AVENUE between National Avenue and Thirteenth Street; and NATIONAL AVENUE between Twelfth Avenue and Sixteenth Street.

Such furnishing of electric current shall be for the period of one year from and including July 1, 1938, to-wit, to and including June 30, 1939.

Said work of improvement shall be done in all respects according to, at the places shown by, and of the materials provided for, in the plans and specifications therefor to be hereafter prepared by the City Engineer of said City and furnished to this Council, as here inafter set forth.

That the exterior boundaries of the district in said City of San Diego to be benefited by said improvement, and to be assessed to pay the costs and expenses thereof, and to be known as the assessment district, are hereby specified as follows, to-wit:

Beginning at a point on the south line of Beech Street distant 100 feet east of the east line of Eighth Avenue; thence west along the south line of Beech Street to a point distant 100 feet west of the west line of Seventh Avenue; thence south along a line paralle to and distant 100 feet west of the west line of Seventh Avenue to a point distant 50 feet north of the north line of A Street; thence west along a line parallel to and distant 50 feet north of the north line of A Street to a point distant 100 feet east of the east line of Fifth Avenue; thence north along a line parallel to and distant 100 feet east of the east line of Fifth Avenue to the south line of Laurel Street; thence west along the south line of Laurel Street to a point distant 100 feet west of the west line of Fifth Avenue; thence south along a line parallel to and distant 100 feet west of the west line of Fifth Avenue to the south line of Ivy Street; thence west along the south line of Ivy Street to a point distant 100 feet west of the west line of Fourth Avenue; thence south along a line parallel to and distant 100 feet west of the west line of Fourth Avenue to a point distant 50 feet north of the north line of A Street; thence west along a line parallel to and distant 50 feet north of the north line of A Street to the east line of Second Avenue; thence south along the east line of Second Avenue to a point distant 50 feet south of the south line of A Street; thence east along a line parallel to and distant 50 feet south of the south line of A Street to a point distant 100 feet east of the east line of Second Avenue; thence south along a line parallel to and distant 100 feet east of the east line of Second Avenue to a point distant 50 feet north of the north line of B Street; thence west along a line parallel to and distant 50 feet north of the north line of B Street to a point distant 100 feet west of the west line of Second Avenue; thence north along a line parallel to and distant 100 feet west from the west line of Second Avenue to a point distant 50 feet south of the south line of A Street; thence east along a line parallel to and distant 50 feet south of the south line of A Street to the west line of Second Avenue; thence north along the west line of Second Avenue to a point distant 50 feet north of the north line of A Street; thence west along a line parallel to and distant 50 feet north of the north line of A Street to a point distant 100 feet east of the east line of First Avenue; thence north along a line parallel to and distant 100 feet east of the east line of First Avenue to the south line of Beech Street; thence west along the south line of Beech Street to a point distant 100 feet west of the west line of First Avenue; thence south along a line parallel to and distant 100 feet west of the west line of First Avenue to a point distant 50 feet north of the north line of A Street; thence west along a line parallel to and distant 50 feet north of the north line of A Street to the east line of Front Street; thence south along the east line of Front Street to a point distant 50 feet south of the south line of A Street; thence east along a line parallel to and distant 50 feet south of the south line of A Street to a point distant 100 feet east of the east line of Front Street; thence south along a line parallel to and distant 100 feet east of the east line of Front Street to a point distant 50 feet north of the north line of B Street; thence west along a line parallel to and distant 50 feet north of the north line of Front Street to a point distant 100 feet east of the east line of State Street; thence north along a line parallel to and distant 100 feet east of the east line of State Street to a point distant 50 feet south of the south line of A Street; thence east along a line parallel to and distant 50 feet south of the south line of A Street to the west line of Front Street; thence north along the west line of Front Street to a point distant 50 feet north of the north line of A Street; thence west along a line parallel to and distant 50 feet north of the north line of A Street to a point distant 100 feet east of the east line of State Street; thence north along a line parallel to and distant 100 feet east of the east line of State Street to the south line of Date Street; thence northerly in a direct line to a point on the north line of Date Street distant 99.64 feet easterly from the easterly line of Date Street; thence northerly on a line parallel to and distant 97.80 feet easterly from the easterly line of State Street and its southerly production, to the southerly line of Elm Street; thence westerly along the southerly line of Elm Street to a point distant .97.80 feet westerly from the westerly line of State Street; thence southerly along a line parallel to and distant 97.80 feet westerly from the westerly line of State Street to the north line of Date Street; thence southerly in a direct line to a point on the south line of Date Street distant 100 feet west of the west line of State Street; thence south along a line parallel to and distant 100 feet west of the west line of State Street to the south line of Beech Street; thence west along the south line of Beech Street to a point dis tant 100 feet east of the east line of India Street; thence north along a line parallel to and distant 100 feet east of the east line of India Street to the south line of Date Street thence northerly in a direct line to a point on the north line of Date Street distant 99.17 feet easterly from the easterly line of India Street; thence northerly along a line parallel to and distant 97.80 feet easterly from the easterly line of India Street and its southerly and northerly productions, to the southeasterly line of Fir Street; thence northwesterly in a direct line to a point on the northwesterly line of Fir Street distant 100 feet northeast# erly from the northeasterly line of India Street; thence northwesterly along a line parallel to and distant 100 feet northeasterly from the northeasterly line of India Street to the southeasterly line of Ivy Street; thence southwesterly along the southeasterly line of Ivy Street to a point distant 100 feet southwesterly from the southwesterly line of India Street; thence southeasterly along a line parallel to and distant 100 feet southwesterly from the southwesterly line of India Street to the northwesterly line of Fir Street; thence southeasterly in a direct line to a point on the southeasterly line of FirStreet distant 99.48 feet

8

southwesterly from the westerly line of India Street; thence southerly along a line parallel to and distant 97.80 feet westerly from the westerly line of India Street to the north line of Date Street; thence southerly in a direct line to a point on the south line of Date Street distant 100 feet west of the west line of India Street; thence south along a line parallel to and distant 100 feet west of the west line of India Street to a point distant 50 feet north of the north line of C Street; thence west along a line parallel to and distant 50 feet north of the north line of C Street and its westerly prolongation to the west line of Kettner Boulevard; thence south along the westerly line of Kettner Boulevard a distance of 180 feet to a point; thence east along a line parallel to and distant 50 feet south of the south line of C Street and its westerly prolongation, to a point distant 100 feet west of the west line of India Street; thence south along a line parallel to and distant 100 feet west of the west line of India Street to a point distant 50 feet north of the north line of Broadway; thence west along a line parallel to and distant 50 feet north of the north line of Broadway to a point distant 510 feet west of the east line of Kettner Boulevard; thence south along a line parallel to and distant 510 feet west of the east line of Kettner Boulevard to a point distant 50 feet south of the south line of Broadway; thence east along a line parallel to and distant 50 feet south of the south line of Broadway to the west line of Front Street; thence easterly in a direct line to a point on the east line of Front Street distant 35 feet south of the south line of Broadway; thence east along a line parallel to and distant 35 feet south of the south line of Broadway to a point distant 100 feet west of the west line of Third Avenue; thence south along a line parallel to and distant 100 feet west of the west line of Third Avenue to a point distant 50 feet north of the north line of E Street; thence west along a line parallel to and distant 50 feet north of the north line of E Street to the east line of India Street; thence south along the east line of India Street to a point distant 50 feet south of the south line of E Street; thence east along a line parallel to and distant 50 feet south of the south line of E Street to a point distant 100 feet west of the west line of Third Avenue; thence south along a line parallel to and distant 100 feet west of the west line of Third Avenue to a point distant 50 feet north of the north line of F Street; thence west along a line parallel to and distant 50 feet north of the north line of F Street to the east line of Columbia Street; thence south along the east line of Columbia Street to a point distant 50 feet south of the south line of F Street; thence east along a line parallel to and distant 50 feet south of the south line of F Street to the east line of State Street; thence north along the east line of State Street to the south line of F Street; thence east along the south line of F Street to the west line of Union Street; thence south along the west line of Union Street a distance of 50 feet to a point; thence east along a line parallel to and distant 50 feet south of the south line of F Street to a point distant 100 feet west of the west line of 3rd Avenue; thence south along a line parallel to and distant 100 feet west of the west line of Third Avenue to a point distant 50 feet north of the north line of Market Street; thence west along a line parallel to and distant 50 feet north of the north line of Market Street to the east line of State Street; thence south along the east line of State Street and its southerly production, to a point distant 50 feet south of the south line of Market Street; thence east along a line parallel to and distant 50 feet south of the south line of Market Street to a point distant 100 feet west of the west line of Fifth Avenue; thence south along a line parallel to and distant 100 feet west of the west line of Fifth Avenue to the north line of K Street; thence east along the north line of K Street to a point distant 100 feet east of the east line of Fifth Avenue; thence north along a line parallel to and distant 100 feet east of the east line of Fifth. Avenue to the north line of Island Avenue; thence east along the north line of Island Avenue to a point distant 100 feet east of the east line of Sixth Avenue; thence north along a line parallel to and distant 100 feet east of the east line of Sixth Avenue to a point distant 50 feet south of the south line of Market Street; thence east along a line parallel to and distant 50 feet south of the south line of Market Street to the west line of Seventh Avenue; thence north along the west line of Seventh Avenue to a point distant 50 feet north of the north line of Market Street; thence west along a line parallel to and distant 50 feet north of the north line of Market Street a distance of 100 feet to a point; thence north along a line parallel to and distant 100 feet west of the west line of Seventh Avenue to a point distant 50 feet south of the south line of F Street; thence east along a line parallel to and distant 50 feet south of the south line of F Street to a point distant 100 feet east of the east line of Seventh Avenue; thence south along a line parallel to and distant 100 feet east of the east line of Seventh Avenue to a point distant 50 feet north of the north line of Market Street; thence west along a line parallel to and distant 50 feet north of the north line of Market Street to the east line of Seventh Avenue; thence south along the east line of Seventh Avenue to a point distant 50 feet south of the south line of Market Street; thence east along a line parallel to and distant 50 feet south of the south line of Market Street to a point distant 100 feet west of the west line of Twelfth Avenue; thence south ahong a line parallel to and distant 100 feet west of the west line of Twelfth Avenue to the north line of Imperial Avenue; thence southeasterly in a direct line to the northwest cornerrof Lot L, Block 154, Horton's Addition; thence south along the west line of Lots L and K, Block 154, Horton's Addition to the southwest corner of said Lot K; thence east along the south line of said Lot K to the southeast corner thereof; thence southeasterly in a direct line to the southwest corner of Lot E, Block 153, Horton's Addition; thence east along the south line of said Lot E to the southeast corner thereof; thence south along the west line of Lot G, Block 153, Horton's Addition; to the southwest corner thereof; thence southeasterly in a direct line to the point of intersection of the original center line of Fourteenth Street with the south line of CommercialnAvenue; thence south along said center line of Fourteenth Street a distance of 100 feet to a point; thence east in a direct line to the northwest corner of Lot J, Block 168, Horton's Addition; thence south along the west line of said Lot J to the southwest corner thereof; thence southeasterly in a direct line to the point of intersection of the west line of Pueblo Lot 1157 with a line parallel to and distant 150 feet southwesterly from the southwesterly line of National Avenue; thence southeasterly along said parallel line to the northwesterly line of Sixteenth Btreet; thence northeasterly along the northwesterly line of Sixteenth Street to a point distant 140 feet northeasterly from the northeasterly line of National Avenue; thence northwesterly along a line parallel to and distant 140 feet northeasterly from the northeasterly line of National Avenue to the south line of Sherman's Addition; thence west along the south line of Sherman's Addition to the original center line of Fifteenth Street; thence north along the said center line of Fifteenth Street a distance of 33.30 feet to a point; thence west in a direct line to the southeast corner of Lot 2, Block 72, Sherman's Addition; thence north along the east lines of Lots 2 and 1, Block 72, Sherman's Addition; to the northeast corner of said Lot 1; thence northwesterly in a direct line to the southeast corner of Lot F, Block 169, Horton's Addition; thence north along the east line of said Lot F to the northeast corner thereof; thence west along the north line of said Lot F to the northwest corner thereof; thence northwesterly in a direct line to the northeast corner of Lot J, Block 153 Horton's Addition; thence west along the north line of said Lot J to the northwest corner thereof; thence north in a direct line to the northeast corner of Lot A, Block 153, Horton's Addition; thence northwesterly in a direct line to the northeast corner of Lot G, Block 151, Horton's Addition; thence west along the north line of said Lot G to the northwest corner thereof; thence north along a line parallel to and distant 100 feet east of the east line of Twelfth Avenue to a point distant 50 feet south of the south line of Market Street; thence east along a line

parallel to and distant 50 feet south of the south line of Market Street to the west line of Sherman's Addition; thence south along the west line of Sherman's Addition to the southwest corner of Lot 1, Block 18, Sherman's Addition; thence east along the south lines of Lots 1,2,3 and 4, Block 18, Sherman's Addition, to the southeast corner of said Lot 4; thence northeasterly in a direct line to the southwest corner of Lot 1, Block 17, Sherman's Addition; thence east along the south line of said Lot 1 to the southeast corner thereof; thence south along a line parallel to and distant 100 feet west of the west line of Sixteenth Street to the south line of Sherman's Addition; thence east along the south line of Sherman's Addition to the northwesterly corner of Lot 25, Block 137, Mannasse and Schiller's Subdivision of Pueblo Lot 1157; thence southwesterly along the northwesterly line of said Lot 25 to the most westerly corner thereof; thence southeasterly along the southwesterly line of said Lot 25 to the most southerly corner thereof; thence northeasterly in a direct line to the point of intersection of the southerly line of Sherman's Addition with the southeasterly line of Sixteenth Street; thence northerly in a direct line to the point of intersection of the east line of Sixteenth Street with the South line of Commercial Avenue; thence north easterly in a direct line to the southeast corner of Lot 6, Block 57, Sherman's Addition; thence north along a line parallel to and distant 100 feet east of the east line of Sixteenth Street to the south line of C Street; thence west along the south line of C Street to a point distant 100 feet west of the west line of Sixteenth Street; thence south along a line paral [e] to and distant 100 feet west of the west line of Sixteenth Street to a point distant 33.33 feet north of the north line of Broadway; thence west along a line parallel to and distant 33.33 feet north of the north line of Broadway to the east line of Fifteenth Street; thence south along the east line of Fifteenth Street to a point distant 50 feet south of the south line of Broadway; thence east along a line parallel to and distant 50 feet south of the south line of Broadway to a point distant 100 feet west of the west line of Sixteenth Street; thence south along a line parallel to and distant 100 feet west of the west line of Sixteenth Street to a point distant 50 feet north of the north line of E Street; thence west along a line parallel to and distant 50 feet north of the north line of E Street to the west line of Fifteenth Street: thence north along the west line of Fifteenth Street to a point distant 100.30 feet north of the north line of Broadway; thence west along a line parallel to and distant 100.30 feet north of the north line of Broadway a distance of 125 feet to a point; thence north along a line parallel to and distant 125 feet west of the west line of Fifteenth Street a distance of 40.20 feet to a point; thence west along a line parallel to and distant 140.50 feet north of the north line of Broadway to the east line of Horton's Addition; then e south along the east line of Horton's Addition a distance of 40.50 feet to a point; thence west along a line parallel to and distant 100 feet north of the north line of Broadway to the east line of Fourteenth Street; thence westerly in a direct line to a point on the west line of Fourteenth Street distant 90 feet north of the north line of Broadway; thence west along a line parallel to and distant 90 feet north of the north line of Broadway to the east line of Thirteenth Street; thence south along the east line of Thirteenth Street to a point distant 50 feet south of the south line of Broadway; thence east along a line parallel to and distant 50 feet south of the south line of Broadway to the east line of Horton's Addition; thence south along the east line of Horton's Addition a distance of 200 feet to a point; thence west along a line parallel to and distant 50 feet north of the north line of E Street to the east line of Thirteenth Street; thence south along the east line of Thirteenth Street to a point distant 50 feet south of the south line of E Street; thence east along a line parallel to and distant 50 feet south of the south line of E Street to the west line of Fourteenth Street; thence easterly in a driect line to a point on the east line of Fourteenth Street distant 46.67 feet south of the south line of E Street; thence east along a line parallel to and distant 46.67 feet south of the south line of E Street a distance of 104.25 feet to a point; thence south along a line parallel to and distant 104.25 feet east of the east line of Fourteenth Street to a point distant 140 feet north of the north line of F Street; thence west along a line parallel to and distant 140 feet north of the north line of F Street to the east line of Fourteenth Street; thence southwesterly in a direct line to a point on the west line of Fourteenth Street distant 50 feet north of the north line of F Street; thence west along a line parallel to and distant 50 feet north of the north line of F Street to the east line of Thirteenth Street; thence south along the east line of Thirteenth Street to a point distant 50 feet south of the south line of F Street; thence east along a line parallel to and distant 50 feet south of the south line of E Street to the west line of Sherman's Addition; thence south along the west line of Sherman's Addition a distance of 90 feet to a point; thence east along a line parallel to and distant 140 feet south of the south line of F Street to the west line of Fifteenth Street; thence northeasterly in a direct line to the southwest corner of Lot 12, Block 14, Sherman's Addition; then e east along the south line of said Lot 12 to the southeast corner thereof; thence south along a line parallel to and distant 100 feet west of the west line of Sixteenth Street to a point distant 50 feet north of the north line of Market Street; thence west along a line parallel to and distant 50 feet north of the north line of Market Street to the west line of Sherman's Addition; thence north along the west line of Sherman's Addition to a point distant 50 feet north of the north line of Market Street in Horton's Addition; thence west along a line parallel to and distant 50 feet north of the north line of Market Street to a point distant 100 feet east of the east line of Twelfth Avenue; thence north along a line parallel to and distant 100 feet east of the east line of Twelfth Avenue to a point distant 50 feet south o the south line of F Street, thence east along a line parallel to and distant 50 feet south of the south line of F Street to the west line of Thirteenth Street; thence north along the west line of Thirteenth Street to a point distant 50 feet north of the north line of F Street; thence west along a line parallel to and distant 50 feet north of the north line of F Street a distance of 100 feet to a point; thence north along a line parallel to and distant 100 feet east of the east line of Twelfth Avenue a distance of 200 feet to a point; thence east along a line parallel to and distant 50 feet south of the south line of E Street to the west line of Thirteenth Street; thence north along the west line of Thirteenth Street to a point distant 50 feet north of the north line of E Street; thence west along a line parallel to and distant 50 feet north of the north line of E Street addistance of 100 feet to a point; thence north along a line parallel to and distant 100 feet east of the east line of Twelfth Avenue a distance of 200 feet to a point; thence east along a line parallel to and distant 50 feet south of the south line of Broadway to the west line of Thirteenth Street; thence north along the west line of Thirteenth Street to a point distant 50 feet north of the north line of Broadway; thence west along a line parallel to and distant 50 feet north of the north line of Broadway a distance of 100 feet to a point; thence north along a line parallel to and distant 100 feet east of the east line of Tweifth Avenue to the south line of Russ Boulevard; thence west along the south line of Russ Boulevard to a point distant 100 feet west of the west line of Twelfth Avenue; thence south along a line parallel to and distant 100 feet west of the west line of Twelfth Avenue to a point distant 50 feet north of the north line of B Street; thence west along a line parallel to and distant 50 feet north of the north line of B Street to a point distant 100 feet east of the east line of Eighth Avenue; thence north along a line parallel to and distant 100 feet east of the east line of Eighth Avenue to the south line of Beech Street, which is the point of beginning; excepting therefrom all public streets, roads, alleys, avenues and highways. Said Council does hereby order that the entire amount of the costs and expenses of said improvement shall be assessed upon the district above described.

10

That the proposed improvement is hereby referred to the City Engineer of said City, and said City Engineer is hereby directed to make and file, with the Clerk of said Council, a report in writing, presenting the following:

Council, a report in writing, presenting the following: 1. Plans and specifications for the work required in order to make said improvements;

2. An estimate of the cost of said improvement and of the incidental expenses in connection therewith;

3. A diagram showing the district referred to, and also the boundaries and dimensions of the respective subdivisions of the land within said district, each of which subdivisions shall be given a separate number in red ink upon said diagram.

4. A proposed assessment of the total amount of the costs and expenses of the proposed improvement upon the several subdivisions of land in said district in proportion to the estimated benefits to be received by such subdivisions, respectively, from said improvement. Said assessment shall refer to such subdivisions upon said diagram by the respective red ink numbers thereof, and shall show the names of the owners, if known, otherwise designating them as unknown. No mistake in the name of the owner of any parcel of land shall affect the validity of the assessment thereon.

BE IT FURTHER RESOLVED, that this ^Council by virtue of authority vested in it by provisions of "Lighting District Ordinance of 1938" does hereby determine to exercise the right, to the exclusion of all other bidders, to acquire in the name of the City of San Diego, C_alifornia, at the sale of any delinquency arising from the non-payment of any assessment which shall be made and levied in these proceedings, any lien which shall accrue, or any property which is required to be sold, under the provisions of said ordinance appertaining to said proceedings, for the non-payment of any such assessment or any delinquency incurred by the non-payment thereof.

That the Auditor and Controller of the City of San Diego, California, be, and he is hereby designated for the purpose, and is hereby directed to attend at any sale of property to be made for any delinquency of any assessment to be made and levied in this proceeding and at such sale he is hereby empowered to bid and acquire, in the name of the City of San Diego, California, to the exclusion of other bidders, all liens and delinquent property at such delinquent sales.

This proceeding shall be designated as San Diego Lighting District Number One.

Passed and adopted by the said Council of the said City of San Diego, California, this 3rd day of May, 1938, by the following vote, to-wit: YEAS-Councilmen: Crandall, Wansley, Housh, Fish, Siebert and Mayor Benbough NAYS-Councilmen: None ABSENT-Councilman: Stannard

ATTEST: P.J.BENBOUGH

Mayor of the City of San Diego, California

FRED W. SICK Acting City Clerk of the City of San Diego, California

(SEAL)

(SEAL)

By CLARK M. FOOTE, JR Deputy. 11

I HEREBY CERTIFY that the above and foregoing resolution was passed by the Council of the said City of San Diego, at the time and by the vote, above stated.

FRED W. SICK

Acting City Clerk of the City of San Diego, California By CLARK M. FOOTE, JR

Deputy.

RESOLUTION NO. 67530

WHEREAS, there is now pending in the Superior Court of San Diego County an action, entitled, "Lee R. Cass vs. the County of San Diego," in which action it is sought to recover a portion of the taxes paid to the City of San Diego for the fiscal year 1934-35, upon the alleged ground that said tax levy was illegal and excessive in numerous particulars, and which said action is typical of several thousand claims filed by other taxpayers, which said claims will be largely dependent upon the outcome of said pending litigation; and

WHEREAS, in order properly to prepare the City's defense to said action it is necessary to examine, analyze and audit certain accounts in the office of the Auditor and Comptroller involved in and affected by the claims of plaintiff in said action, and said work can best be done by a disinterested certified public accountant, who will be in a position later to testify in said action; and

WHEREAS, the City Manager and the City Attorney have recommended that Leslie S. Evarts, Certified Public Accountant, be employed to perform said work at a rate of three dollars (\$3.00) per hour for said Evarts, and two dollars (\$2.00) per hour for his assistant, while actually engaged in performing said services; and

WHEREAS, in view of the short time available within which to prepare said data, said Evarts and his assistant have already started upon the work, subject to the ratification and approval by the Council of such employment; NOW, THEREFORE,

BE IT RESOLVED by the Council of the City of San Diego, as follows: That the City Manager be, and he is hereby authorized to employ Leslie S. Evarts, for the purpose of making an examination, analysis and audit of certain accounts in the office of the Auditor and Comptroller, and preparing, under the direction of the City Attorney, such data and exhibits as may be necessary in order to prepare and present the defense of the City to the pending action in the Superior Court hereinabove referred to, at a compensation of three dollars (\$3.00) per hour for said Evarts, and two dollars (\$2.00) per hour for his assistant, during the time they are actually engaged in performing such services. BE IT FURTHER RESOLVED that the action of the City Attorney and City Manager in requesting said Evarts to start upon said work pending and subject to the approval by this Council of such employment, be, and the same is hereby ratified and confirmed, and payment at the above rates of compensation for services heretofore rendered pursuant to said request by the said Evarts is hereby authorized. Approved as to form by: H.B.DANIEL Passed and adopted by the said Council of the said City of San Diego, California, this 3rd day of May, 1938, by the following vote, to-wit: YEAS-Councilmen: Crandall, Wansley, Housh, Fish, Siebert and Mayor Benbough NAYS-Councilmen: None ABSENT-Councilman: Stannard ATTEST: P.J.BENBOUGH Mayor of the City of San Diego, California FRED W. SICK Acting City Clerk of the City of San Diego, California (SEAL) By CLARK M. FOOTE, JR Deputy. I HEREBY CERTIFY that the above and foregoing resolution was passed by the Council of the said City of San Diego, at the time and by the vote, above stated. FRED W. SICK Acting City Clerk of the City of San Diego, California (SEAL) By CLARK M. FOOTE, JR Deputy.

BE IT RESOLVED by the Council of the City of San Diego, as follows: That the deed of San Diego Securities Company, a corporation, executed in favor of the City of San Diego, bearing date April 21, 1938, conveying to said City an easement

and right of way for street purposes through, along and across a portion of Pueblo Lot 210 of the Pueblo Lands of San Diego, according to Map thereof made by James Pascoe in 1870, a copy of which map is filed as Miscelaneous Map No. 36, in the office of the County Recorder of San Diego County, California, be, and the same is hereby accepted on the conditions therein expressed; and the lands therein conveyed are hereby set aside and dedicated to the public use as and for a public street, and the same are hereby named WISTERIA DRIVE; And the City Clerk of said City is hereby authorized and directed to file the said

And the City Clerk of said City is hereby authorized and directed to file the said deed of record in the office of the County Recorder of San Diego County, California, together er with a certified copy of this resolution.

RESOLUTION NO. 67532

BE IT RESOLVED by the Council of the City of San Diego, as follows:

That the deed of Gabriella Jacobson and Ceasar Jacobson, executed in favor of the City of San Diego, bearing date April 25, 1938, conveying to said City an easement and right of way for street purposes through, along and across a portion of Pueblo Lot 210 of the Pueblo Lands of San Diego, according to Map thereof made by James Pascoe in 1870, a copy of which map is filed as Miscellaneous Map No. 36 in the office of the County Recorder of San Diego County, California, be, and the same is hereby accepted on the conditions therein expressed; and the lands therein conveyed are hereby set aside and dedicated to the public use as and for a public street, and the same are hereby named WISTERIA DRIVE;

as and for a public street, and the same are hereby named WISTERIA DRIVE; And the City Clerk of said City is hereby authorized and directed to file the said deed of record in the office of the County Recorder of San Diego County, California, togeth er with a certified copy of this resolution.

RESOLUTION NO. 67533

BE IT RESOLVED by the Council of the City of San Diego, as follows:

That the deed of William Ramsey and Ruth Ramsey, executed in favor of the City of San Diego, bearing date February 14, 1938, conveying to said City an easement and right of way for sewer purposes through, along and across a portion of Lot 30, Block B, Subdivision of Villa Lots 117 to 127, both inclusive, and a portion of 116, Normal Heights, according to Map thereof No. 1156, filed in the office of the County Recorder of San Diego County, California, be, and the same is hereby accepted on the conditions therein expressed;

And the City Clerk of said City is hereby authorized and directed to file the said deed of record in the office of the County Recorder of San Diego County, California, together with a certified copy of this resolution.

RESOLUTION NO. 67534

BE IT RESOLVED by the Council of the City of San Diego, as follows: That any liability under the bond of Allen H. Wright executed by the said Allen H. Wright and the Fireman's Fund Indemnity Company to the City of San Diego dated May 5, 1937, for any acts of said Allen H. Wright in the performance of his duty as City Clerk, on and after May 2, 1938, be considered as not covered by the terms of said bond; and that from and after said date of May 2, 1938, said Fireman's Fund Indemnity Company as surety, be released from future liability for any act committed by the said Allen H. Wright subsequent to said date.

Approved as to form by: J.H.MCKINNEY.

. :

RESOLUTION NO. 67535

WHEREAS, Mrs. Julia S.G.Porter, Escondido, California, is desirous of leasing certain lands owned by The City of San Diego, hereinafter described, for stock grazing and/ or agricultural purposes; and

WHEREAS, the lands proposed to be leased are described as follows:

Beginning at the intersection of the northerly line of M. Barnett tract of the Rancho San Bernardo, in the County of San Diego, State of California, according to the map thereof in Book 2, page 462 of Patents, filed in the office of the County Recorder of said County of San Diego, with the center line of the County Road known as County Highway Mission Road No. 1-A; thence South 6° 42' East along the center line of Mission Road No. 1-A, a dis tance of 808.73 feet; thence leaving the center line of Mission Road No. 1-A and running South 84° 05' East 473.85 feet; thence North 05° 55' East, a distance of 425.2 feet; thence North 84° 05' West 80.0 feet; thence North 5° 55' East a distance of 364.0 feet to a point on the north line of said M. Barnett tract; thence North 84° 05' West along the north line of said M. Barnett tract a distance of 571.6 feet to the point of beginning, being 8 acres of land more or less; and

12

WHEREAS, said lands are not at present being put to any productive use by the City, and the leasing of the same will provide some revenue not otherwise obtainable therefrom; and WHEREAS, the Auditor and Comptroller of said City has appraised the value of said lands at the sum of \$16,820.00; NOW, THEREFORE,

BE IT RESOLVED, by the Council of the City of San Diego, as follows:

That the City Manager of said City be, and he is hereby authorized and empowered to execute a sublease with Mrs. Julia S.G.Porter for said above-described lands for a period of two and one-half (2-1/2) years, commencing on the 1st day of May, 1938, at a rental of \$20.00 per year, payable annually in advance; the form of which said lease is attached hereto, marked "Exhibit A" and made a part of this resolution.

EXHIBIT "A"

LEASE

THIS AGREEMENT OF LEASE, made and entered into this day of May, 1938, by and between THE CITY OF SAN DIEGO, a municipal corporation in the County of San Diego, State of California, hereinafter designated as the Lessor, and MRS. JULIA S.G.PORTER, hereinafter designated as the Lessee, WITNESSETH:

That the Lessor, for and in consideration of the payment of the rents to be paid by the Lessee as hereinafter set forth, and in consideration of the covenants of the Lessee hereinafter set out, and their faithful performance by such Lessee, and upon and subject to the terms, conditions and reservations herein set forth, hereby sublets unto the Lessee that certain real property situated in the County of San Diego, State of California, and particularly described as follows, to-wit:

Beginning at the intersection of the northerly line of M. Barnett tract of the Rancho San Bernardo, in the County of San Diego, State of California, according to the Map thereof in Book 2, page 462 of Patents, filed in the office of the County Recorder of said County of San Diego, with the center line of the County Road known as County Highway Mission Road No.1-A; thence South 6° 42' East along the center line of Mission Road No. 1-A, a distance of 808.73 feet; thence leaving the center line of Mission Road No. 1-A and running South 84° 05' East 473.85 feet; thence North 05° 55' East, a distance of 425.2 feet; thence North 84° 05' West 80.0 feet; thence North 5° 55' East a distance of 364.0 feet to a point on the north line of said M. Barnett tract; thence North 84° 05' West along the north line of said M. Barnett tract a distance of 571.6 feet to the point of beginning; excepting all public highways and subject to all liens and encumbrances whatsoever; being 8 acres of land, more or less;

For a term of two and 1/2 (2-1/2) years, beginning on the 1st day of May, 1938, and ending on the 30th day of October, 1940, at the following rentals: Twenty Dollars (\$20,00) payable in advance at the office of the Lessor annually during said term.

In consideration of the covenants herein contained the parties hereto agree as follows:

First. That the above described premises are leased to said lessee for agricultur al and/or stock grazing purposes only, and for no other purpose or purposes.

Second. That this lease shall not be assigned or transferred, nor shall the said lessee have the right to sublet the leased premises, or any part thereof, without the consent in writing of the Council of said City.

Third. That the City reserves all gas, oil and mineral rights in and on said premises herein leased, with the right to go upon said property and prospect or drill for oil, gas and minerals.

Fourth. That the lessee shall keep and maintain said premises in as good repair and condition as he may receive them at his own expense (ordinary wear and tear and the acts of God excepted) and the said City shall not be called upon to make any expenditures or repairs on said premises.

Fifth. The City reserves and shall always have the right to enter said premises for the purpose of viewing and ascertaining the condition of same, and/or for the purpose of drilling, operating and maintaining wells and pipelines on said premises, and for the purpose of making repairs to or developing the water system of said City; but the City shall not be required to furnish any water on said premises, except for domestic purposes, where mains and connections are installed, and then only according to the terms of Ordinances No'd. 8210, 817 (New Series), 861 (New Series), and amendments thereto.

Sixth. That the said lessee, paying the said rent and performing the covenants and agreements aforesaid, shall and may at all times during the said term, peaceably and quietly have, hold and enjoy the said premises for the term aforesaid.

Seventh. Said lessee agrees that on the last day of said term, or other sooner termination of this lease, the said lessee shall and will peaceably and quietly leave, surrender and yield up unto said City the said premises, in as good state and condition as the same are now in or may be put into, reasonable use and wear thereof and damage by the elements excepted.

Eighth. It is understood and agreed by the said parties that the said City may terminate this lease at any time by giving sixty (60) days' notice of such termination to the lessee, and by tendering to said lessee a proportionate part of any rentals paid in advance by said lessee.

Ninth. It is further agreed by and between the parties hereto that in case of the violation by the lessee of any of the terms and conditions of this lease, the City may either terminate this lease upon notice and take possession of the premises, or may enter and possess the same as the agent of the lessee and for its account.

It is understood and agreed that a waiver by the City of any default hereunder shall not be considered, nor held to be, a waiver of any subsequent or other default, and also that consent to the subletting of said premises or any part thereof, or to the assignment of this lease, shall not be construed or considered as a consent to any other or subse quent subletting or assignment.

It is understood and agreed that if the Lessee shall make default in the performance of any of the terms, conditions or covenants of this lease by the Lessee to be kept, observed or performed, Lessee will in such case pay to the City the expenses and costs incurred by the City in any action which may be commenced by the City based on, or arising out of, any such default, including a reasonable attorney's fee.

IN WITNESS WHEREOF, this agreement is executed by the City of San Diego, acting by and through the City Manager of said City, under and pursuant to Resolution No. of the Council, authorizing such execution, and said Lessee has hereunto subscribed her name, the day and year first hereinabove written.

THE CITY OF SAN DIEGO, By ______City Manager ______Lessee I HEREBY APPROVE the form of the foregoing Lease this _____day of May, 1938. D.L.AULT, City Attorney By _____Deputy City Attorney. Presented by: R.W.FLACK Approved as to form by: H.B.DANIEL

Passed and adopted by the said Council of the said City of San Diego, California,

13

this 3rd day of May, 1938, by the following vote, to-wit: YEAS-Councilmen: Crandall, Wansley, Housh, Fish, Seibert and Mayor Benbough NAYS-Councilmen: None ABSENT-Councilman: Stannard ATTEST: P.J.BENBOUGH Mayor of the City of San Diego, California FRED W. SICK (SEAL) Acting City Clerk of the City of San Djego, California By CLARK M. FOOTE, JR Deputy I HEREBY CERTIFY that the above and foregoing resolution was passed by the Council of the said City of San Diego, at the time and by the vote, above stated. FRED W. SICK Acting City Clerk of the City of San Djego, California (SEAL) By CLARK M. FOOTE, JR Deputy.

RESOLUTION NO. 67536

BE IT RESOLVED by the Council of the City of San Diego, as follows: That permission be, and it is hereby granted to George M. Peck, to erect a residence with a rear yard of eight (8) feet and not closer to the property line on Natalie Drive than thirteen (13) feet, on Lot 682, Talmadge Park No. 3. That the provisions of Ordinance No. 12321 of the Ordinances of the City of San

That the provisions of Ordinance No. 12321 of the Ordinances of the City of San Diego, California, be and they are hereby suspended, in so far as they relate to the property mentioned above.

BE IT RESOLVED by the Council of the City of San Diego, as follows;

That permission be, and it is hereby granted to Justin Hammond, 3862 Fifth Avenue, to erect and operate a third dwelling unit in Zone R-2 on Lots 19, 20 and 21, Block 181, University Heights; with the understanding that no additional buildings will be constructed on these lots.

That a variance to the restrictions of Ordinance No. 12988, of the ordinances of the City of San Diego, California, be and it is hereby granted, in so far as said restrictions relate to the property mentioned above.

RESOLUTION NO. 67538

BE IT RESOLVED by the Council of the City of San Diego, as follows: That permission be, and it is hereby granted to Mrs. Lillian Normile, Room 309, Commonwealth Building, to erect an Apartment Building not closer to the property line on Sixth Avenue than six and one-half ($6\frac{1}{2}$) feet on Lots A to F and G to L, Block 228, Horton's Addition.

That the provisions of Setback Ordinance No. 12321 of the ordinances of the City of San Diego, California, be and they are hereby suspended, in so far as they relate to the property mentioned above.

RESOLUTION NO. 67539

BE IT RESOLVED by the Council of the City of San Diego, as follows:

That permission be, and it is hereby granted to W.A. McLeod, Box 325, East San Diego, to erect and operate a second dwelling in Zone R-1 on a parcel of unsubdivided land known as NE_{4}^{1} of NE_{4}^{1} of NE_{4}^{1} of Section 33, Township 16 South, Range 2 West, S.B.M. containing ten acres.

That a variance to the restrictions of Ordinance No. 184, New Series of the Ordinances of the City of San Diego, California, be and it is hereby granted, in so far as said restrictions relate to the property mentioned above.

RESOLUTION NO. 67540

BE IT RESOLVED by the Council of the City of San Diego, as follows: That permission be, and it is hereby granted to Albert Peterson, 4654 Hamilton Street, to operate a home for the aged in Zone R-2, on Lots 45 & 46, Block 64, Park Villas, for a period of one year from the date of this resolution.

That a variance to the restrictions of Ordinance No. 12889, of the ordinances of the City of San Diego, California, be and it is hereby granted to Albert Peterson, for a period of one year from the date of this resolution, in so far as said restrictions relate to the property mentioned above.

RESOLUTION NO. 67541

BE IT RESOLVED by the Council of the City of San Diego, as follows: That Councilmen Raymond M. Wansley and Wesley C. Crandall are hereby requested to draft a letter of answer, for the Council's approval, to Document No. 307457; a communication from the County Grand Jury with reference to the recommendations of 1937.

RESOLUTION NO. 67542

BE IT RESOLVED by the Council of the City of San Diego, as follows: That the Council concurs in the sending of a communication from the Beach Improve ment Club of Ocean Beach, by Jean A. Rittenhouse, Secretary, to Major Theodore Wyman; and joins in the request that he make an informal visit to Ocean Beach, and suggest a plan whereby the beach and property adjacent thereto may be saved from the ravages of the sea.

RESOLUTION NO. 67543

BE IT RESOLVED by the Council of the City of San Diego, as follows: That the Veterans of Foreign Wars, and allied organizations, are hereby granted permission, through the Social Welfare Department, under Ordinance 111, New Series, to sell poppies for a period of four days prior to Memorial Day, 1938.

RESOLUTION NO. 67544

BE IT RESOLVED by the Council of the City of San Diego, as follows: That Councilman Herbert E. Fish is hereby authorized to attend the annual convention of the Broadway of America Highway Association to be held on May 22nd and 23rd, 1938, at Roanoke, Virginia; the trip to be made at the City's expense.

RESOLUTION NO. 67545

BE IT RESOLVED by the Council of the City of San Diego, as follows:

That the claim of Cora B. Bogue, 7073 Saranac Avenue, filed on April 12, 1938, against the City of San Diego, in the amount of \$46.04; claimed to be due on account of property damage caused by a car driven by a member of the Fire Department, be and said claim is hereby granted.

The City Auditor is hereby authorized to arrange for the payment of \$46.04 to Cora B. Bogue, in full settlement of this claim, from the Small Claims Payment Fund.

RESOLUTION NO. 67546

BE IT RESOLVED by the Council of the City of San Diego, as follows:

That the City Engineer, in conjunction with Mr. E. E. Wallace, District Engineer of the State Division of Highways, is hereby authorized and directed to immediately file a project for a total grant to construct a subway and/or viaduct, depending upon which of the two projects is more feasible, to handle additional traffic when the Civic Center buildings are occupied.

I HEREBY CERTIFY that the above and foregoing is a full, true and correct copy of Resolutions Nos. 67523, 67524, 67525, 67526, 67527, 67528, 67529, 67530, 67531, 67532, 67533, 67534, 67535, 67536, 67537, 67538, 67539, 67540, 67541, 67542, 67543, 67544, 67545 and 67546 of the Resolutions of the City of San Diego, California, as passed and adopted by the Council of said City on the 3d day of May, 1938.

> FRED W. SICK Acting City Clerk of the City of San Diego, California.

> > Deputy.

Helen m. Un

BE IT RESOLVED by the Council of the City of San Diego, as follows:

That the bids received this date for completion of the Civic Center Administration Building are hereby referred to the Building Committee, Associated Architects, and the City and County Legal Departments for checking and recommendation.

RESOLUTION NO. 67548

BE IT RESOLVED by the Council of the City of San Diego, as follows:

That any liability under the bond of Percy J, Benbough executed by the said Percy J. Benbough and the New Amsterdam Casualty Company to the City of San Diego dated April 23, 1937, for any acts of said Percy J. Benbough in the performance of his duty as Mayor, on and after May 1, 1938, be considered as not covered by the terms of said bond; and that from and after said date of May 1, 1938, said New Amsterdam Casualty Company as surety, be released from future liability for any act committed by the said Percy J. Benbough subsequent to said date.

Approved as to form by: J.H.McKINNEY.

RESOLUTION NO. 67549

BE IT RESOLVED by the Council of the City of San Diego, as follows:

That any liability under the bond of Ray Bartlett executed by the said Ray Bartlett and the United States Fidelity & Guaranty Company to the City of San Diego dated April 21, 1937, for any acts of said Ray Bartlett in the performance of his duty as Assistant Storekeeper, on and after April 29, 1938, be considered as not covered by the terms of said bond; and that from and after said date of April 29, 1938, said United States Fidelity & Guaranty Company as surety, be released from future liability for any act committed by the said Ray Bartlett subsequent to said date.

Approved as to form by: J.H.MCKINNEY

RESOLUTION NO. 67550

BE IT RESOLVED by the Council of the City of San Diego, as follows: That any Diability under the bond of Evan Lawrence Burk executed by the said Evan Lawrence Burk and the United States Fidelity & Guaranty Company to the City of San Diego dated April 16, 1937, for any acts of said Evan Lawrence Burk in the performance of his duty as General Clerk in the Water Department, on and after May 1, 1938, be considered as not covered by the terms of said bond; and that from and after said date of May 1, 1938, said United States Fidelity & Guaranty Company as surety, be released from future liability for any act committed by the said Evan Lawrence Burk subsequent to said date. Approved as to form: J.H.MCKINNEY.

RESOLUTION OF INTENTION NO. 67551

FIVE POINTS LIGHTING DISTRICT NUMBER ONE.

RESOLVED, that it is the intention of the Council of the City of San Diego, California, pursuant to the provisions of the "Lighting District Ordinance of 1938" to order the following work to be done and improvement to be made in said City, to-wit:

The furnishing of electric current for the lighting of the ornamental street lights located on the following streets, in the City of San Diego, California, to-wit:

INDIA STREET between Andrews Street and Chalmers Street;

KETTNER BOULEVARD between Winder Street and Chalmers Street;

CALIFORNIA STREET between the southwesterly prolongation of the northwesterly line of Pringle Street and the southwesterly prolongation of the northwesterly line of Winder Street;

> MOORE STREET between Noell Street and California Street; HANCOCK STREET between Harasthy Street and Chalmers Street; HARASTHY STREET between Pacific Highway and California Street; ANDREWS STREET between California Street and India Street; and WINDER STREET between Hancock Street and Kettner Boulevard. Such furnishing of electric current shall be for a period of one

Such furnishing of electric current shall be for a period of one year from and including August 5, 1938, to and including August 4, 1939.

Said work of improvement shall be done in all respects according to, at theplaces shown by, and of the materials provided for in the plans and specifications therefor to be hereafter prepared by the City Engineer of said City, and furnished to this Council, as hereinafter set forth.

That the exterior boundaries of the district in said City of San Diego to be bene fited by said improvement, and to be assessed to pay the costs and expenses thereofy and to be known as the assessment district, are hereby specified as follows, to-wit:

Beginning at the intersection of the northeasterly line of India Street with the southeasterly line of Andrews Street; thence northeasterly along the southeasterly line of Andrews Street a distance of 100 feet to a point; thence southeasterly along a line paral to and distant 100 feet northeasterly from the northeasterly line of India Street to the northwesterly line of Chalmers Street; thence southwesterly along the northwesterly line of Chalmers Street to a point distant 100 feet southwesterly from the southwesterly line of India Street; thence northwesterly along a line parallel to and distant 100 feet southwesterly from the southwesterly line of India Street to the most easterly corner of Lot 1, Block 175, Middletown; thence southwesterly along a line parallel to and distant 50 feet southeast-erly from the southeasterly line of Andrews Street to the most easterly corner of Lot 1, Block 174, Middletown; thence southeasterly along a line parallel to and distant 100 feet northeasterly from the northeasterly line of Galifornia Street to the most easterly corner of Lot 6, Block 174, Middletown; thence northeasterly along a line parallel to and distant 50 feet northwesterly from the northwesterly line of Winder Street to the northeasterly line of Kettner Boulevard; thence southeasterly along the northeasterly line of Kettner Boulevard to the northwesterly line of Chalmers Street; thence southwesterly along the northwesterly line of Chalmers Street to a point distant 58.54 feet southwesterly from the southwesterly line of Hancock Street; thence northwesterly in a direct line to a point on the southwester ly line of Lot 7, Block 168, Middletown, distant 26.41 feet southeasterly from the most westerly corner of said Lot 7; thence northwesterly along the southwesterly lines of Lots 7 and 8, Block 168, Middletown, to the most westerly corner of said Lot 8; thence southwest erly along the southeasterly line of Lot 4, Block 168, Middletown, a distance of 46.52 feet to a point; thence northwesterly along a line parallel to and distant 50 feet southwesterly from the southwesterly line of Hancock Street to the northeasterly line of California Street; thence northwesterly along the northeasterly line of California Street to the southwesterly line of Hancock Street; thence westerly in a direct line to the most easterly corner of Lot 7, Blöck 172, Middletown; thence southwesterly along the southeasterly line of said Lot 7 to the most southerly corner thereof; thence northwesterly along a line parallel to and distant 100 feet southwesterly from the southwesterly line of Hancock Street to the most easterly corner of Lot 1, Block 172, Middletown; thence southwesterly along a line parallel to and distant 50 feet southeasterly from the southeasterly line of Harasthy Street to the north-

15

easterly line of Pacific Highway; thence northwesterly along the northeasterly line of Pacific Highway to a point distant 50 feet northwesterly from the northwesterly line of Harasthy Street; thence northeasterly along a line parallel to and distant 50 feet northwesterly from the northwesterly line of Harasthy Street to the most northerly corner of Lot 6, Bhock 181, Middletown; thence northwesterly along a line parallel to and distant 100 feet southwesterly from the southwesterly line of Moore Street to the southeasterly line of Noell Street; thence northeasterly along the southeasterly line of Noell Street to the most northerly cor ner of Lot 1, Block 194, Middletown; thence southeasterly along a line parallel to and distant 100 feet northeasterly from the northeasterly line of Moore Street to the most westerly corner of Lot 7, Block 187, Middletown; thence northeasterly along the northwesterly line of said Lot 7 to the most northerly corner thereof; thence northeasterly in a direct line to the most northerly corner of Lot 1, Block 188, Middletown; thence southeasterly along a ling parallel to and distant 100 feet northeasterly from the northeasterly line of California Street to the most easterly corner of Lot 5, Block 179, Middletown; thence northeasterly along a line parallel to and distant 50 feet northwesterly from the northwesterly line of Andrews Street to the southwesterly line of India Street; thence southeasterly in a direct line to the point or place of beginning; excepting therefrom all public streets, avenues, alleys, highways and roads.

Said Council does hereby order that the entire amount of the costs and expenses of said improvement shall be assessed upon the district above described.

That the proposed improvement is hereby referred to the City Engineer of said City, and said City Engineer is hereby directed to make and file, with the Clerk of said Council, a report, in writing, presenting the following:

1. Plans and specifications for the work required in order to make said improvements;

2. An estimate of the cost of said improvement and of the incidental expenses in connection therewith;

3. A diagram showing the district referred to, and also the boundaries and dimensions of the respective subdivisions of the land within said district, each of which subdivisions shall be given a separate number in red ink upon said diagram.

4. A proposed assessment of the total amount of the costs and expenses of the proposed improvement upon the several subdivisions of land in said district in proportion to the estimated benefits to be received by such subdivisions, respectively, from said improvement. Said assessment shall refer to such subdivisions upon said diagram by the respective red ink numbers thereof, and shall show the names of the owners, if known, otherwise designating them as unknown. No mistake in the name of the owner of any parcel of land shall affect the validity of the assessment thereon.

5. BE IT FURTHER RESOLVED, that this Council by virtue of authority vested in it by provisions of "Lighting District Ordinance of 1938" does hereby determine to exercise the right, to the exclusion of all other bidders, to acquire in the name of the City of San Diego, California, at the sale for any delinquency arising from the non-payment of any assessment which shall be made and levied in these proceedings, any tien which shall accrue, or any property which is required to be sold, under the provisions of said ordinance appertaining to said proceedings; for the non-payment of any such assessment or any delinquency incurred by the non-payment thereof.

6. That the Auditor and Controller of the City of San Diego, California, be, and he is hereby designated for the purpose and is hereby directed to attend at any sale of property to be made for any delinquency of any assessment to be made and levied in this proceeding and at such sale he is hereby empowered to bid in and acquire, in the name of the City of San Diego, California, to the exclusion of other bidders, all liens and delinquent property at such delinquent sales.

This proceeding shall be designated as Five Points Lighting District Number One. Passed and adopted by the said Council of the said City of San Diego, California, this 10th day of May, 1938, by the following vote, to-wit: YEAS-Councilmen: Crandall, Wansley, Housh, Fish, Siebert and Mayor Benbough NAYS-Councilmen: None ABSENT-Councilmen; Stannard

> ATTEST: P.J.BENBOUGH Mayor of the City of San Diego, C_alifornia FRED W. SICK Acting City Clerk of the City of San Diego, California. By CLARK M. FOOTE, JR

Deputy. I HEREBY CERTIFY that the above and foregoing resolution was passed by the Council of the said City of San Diego, at the time and by the vote, above stated. FRED W.SICK

(SEAL)

(SEAL)

16

Acting City Clerk of the City of San Diego, California. By CLARK M. FOOTE, JR

Deputy.

RESOLUTION NO. 67552

BE IT RESOLVED by the Council of the City of San Diego, as follows:

That the bid of the Daley Corporation for the disposal of garbage collected by the Public Works Department of the City of San Diego and delivered at hoppers where said garbage is to be transferred to disposal contractor, is hereby accepted at the following prices:

> Price of 150 to 200 pound hogs on foot, Bid price per ton for garbage as shown by Los Angeles Market Reports

| 4 | cents | and | less | than | 6 | cents | per | pound | \$ 0.10 |
|-----|-------|-------|------|-------|----|-----------|-----|----------|---------|
| 6 | 11 | 11 | 11 | 11 | 7 | 11 | 11 | 11 11 | .25 |
| 7 | ** | 11 | ** | ** ** | 8 | ** | ** | ** | •40 |
| 8 | ** | ** | 11 | ** | 9 | †† | ** | 11 | •50 |
| 9 | ** | ** | ** | | 10 | 11 | ** | 11 | .60 |
| 10 | ** | 11 | ** | ** | 11 | 11 | ** | 11 | .70 |
| 11 | ** | ** | ** | ** | 12 | tt | ** | ** | •80 |
| 12 | tt | ** | ** | ** | 13 | 11 | ** | ** | •90 |
| 13 | ** | ** | ** | ** | 14 | ** | ** | tt . | 1.10 |
| 14 | ** | ** | 11 | ** | 15 | f1 | ** | ** | 1.20 |
| 15 | ** | ** | 11 | ** | 16 | tt | ** | tt_ | 1.35 |
| 0ve | r 16 | cents | 3 | | | | ~ | | 1.50 |

BE IT FURTHER RESOLVED that the City Manager of the City of San Diego is authorized and empowered to enter into and execute on behalf of the City of San Diego, a contract with said Daley Corporation, for the disposal of garbage hoppers, pursuant to plans and specifi cations on file in the office of the City Clerk. Approved as to form: H.B.DANIEL

RESOLUTION NO. 67553 WHEREAS, the contract between The City of San Diego, as Owner, and Pittsburgh-Des Moines Steel Company, as Contractor, for the construction of Schedule I, College Reser-voir and Pipe Line, which said contract is contained in Document No. 305384, on file in the office of the City Clerk of said City, provides for the completion thereof 175 calendar days from and after the date of such contract; and WHEREAS, said contractor has requested the extension of the time of completion for an additional thirty (30) calendar days, or until May 30, 1938, for the reasons set forth in the communication from the Hydraulic Engineer, as contained in Document No. 307923, on file in the office of the City Clerk of said City; NOW, THEREFORE, BE IT RESOLVED by the Council of the City of San Diego, as follows: That the request of the Pittsburgh-Des Moines Steel Company, Contractor, for an extension of time for thirty (30) additional calendar days, to-wit, to and including May 30, 1938, for the completion of Schedule I, College Reservoir and Pipe Line, be, and the same is hereby granted. Approved as to form by: H.B.DANIEL. Passed and adopted by the said Council of the said City of San Diego, California, this 10th day of May, 1938, by the following vote, to-wit: YEAS-Councilmen: Crandall, Wansley, Housh, Fish, Siebert and Mayor Benbough NAYS-Councilmen: None ABSENT-Councilman: Stannard ATTEST: P.J.BENBOUGH Mayor of the City of San Diego, California. FRED W. SICK (SEAL) Acting City Clerk of the City of San Diego, California By CLARK M. FOOTE, JR Deputy. I HEREBY CERTIFY that the above and foregoing resolution was passed by the Council of the said City of San Diego, at the time and by the vote, above stated. FRED W. SICK (SEAL) Acting City Clerk of the City of San Diego, California By CLARK M. FOOTE, JR Deputy. RESOLUTION NO. 67554 BE IT RESOLVED by the Council of the City of San Diego, as follows: That permission be, and it is hereby granted to John R. Turner, to operate a private officers' club at 1203 Sunset Cliffs Boulevard, on Lots 17, 18 and 19, Block 11, Sunset Cliffs, in Zone R-1, for a period of five years from the date of this resolution; said club to be exclusively for active or retired officers of the U.S.Army, Navy or Marine Corps. That a variance to the restrictions of Ordinance No. 32, N.S., of the ordinances of the City of San Diego, California, be and it is hereby granted for a period of five years from the date of this resolution, in so far as said restrictions relate to the property mentioned above. RESOLUTION NO. 67555 BE IT RESOLVED by the Council of the City of San Diego, as follows: That permission be, and it is hereby granted to D.D.Williams, 3594 - 28th Street, to erect a service station and store building to the property line on University Avenue, on Lot 9, Block 239, Subdivision of Block 239, University Heights. That the provisions of Setback Ordinance No. 13001, of the ordinances of the City of San Diego, California, be and they are hereby suspended, in so far as they relate to the property mentioned above.

17

RESOLUTION NO. 67556

BE IT RESOLVED by the Council of the City of San Diego, as follows:

That, providing there are no advertising signs on the premises, and the property is occupied by present tenant, permission is hereby granted to Leon Shook, 3984 Oregon Street, to operate a sports goods store and repair shop for a period of three years from the date of this resolution, in Zone R-4, on the East 65 feet of Lots 21 and 22, and the East 40 feet of Lots 23 and 24, Block 168, University Heights.

That a variance to the restrictions of Ordinance No. 12889, of the ordinances of the City of San Diego, California, be and it is hereby granted, in so far as said restrictions relate to the property mentioned above, for a period of three years.

BE IT RESOLVED by the Council of the City of San Diego, as follows: That Resolution No. 16594, adopted March 2nd, 1914, be and it is hereby rescinded. That the permission heretofore granted to the Union Oil Company of California to lay and maintain a four inch oil pipe line across National Avenue and across N Street, at a point approximately 78 feet east of the intersection of said streets, be and said permission is hereby revoked.

RESOLUTION NO. 67558

BE IT RESOLVED by the Council of the City of San Diego, as follows: That the Acting City Clerk is hereby authorized and directed to send to Harry C. Clark a copy of the letter contained in Document No. 307946, relative to the construction of a police headquarters and jail at the Market Street site at the earliest feasible date.

RESOLUTION NO. 67559

BE IT RESCLVED by the Council of the City of San Diego, as follows:

That the recommendation of the City Attorney, contained in Document No. 307908, relative to the conditional easement tendered by Charles P. Brenner and Marie E. Brenner to the City of San Diego is hereby adopted.

The Acting City Clerk is hereby authorized and directed to return said written instrument forthwith to Mr. and Mrs. Brenner.

RESOLUTION NO. 67560

BE IT RESOLVED by the Council of the City of San Diego, as follows: That the City Manager is hereby authorized to execute a form of permit to operate a Pony Ring Concession in Balboa Park on the ground south of the Merry-go-round; with the provisions enumerated in Document No. 307919.

R E S O L U T I O N NO. 67561 BE IT RESOLVED by the Council of the City of San Diego, as follows: That the City Auditor is hereby authorized and directed to pay \$15.00 to J.M. Roberts, 4252 Nordica Avenue, from the Small Claims Payment Fund, in full settlement of his claim filed on May 2nd, 1938, against the City of San Diego, in the amount of \$32.10; claimed to be due on account of property damage caused when a City owned truck backed into his automobile.

R E S O L U T I O N NO. 67562 BE IT RESOLVED by the Council of the City of San Diego, as follows:

That the Council hereby approves the project sponsored by Frank Lowe, as outlined in Document No. 307947, to emphasize at services in Balboa Park on May 29th, the matter of traffic safety. This date is hereby designated as "Safety Sunday", and as a community-wide, official affair.

The Mayor is hereby requested to appoint a committee to work with the San Diego County Ministerial Association in connection with the program to be conducted on May 29th.

I HEREBY CERTIFY that the above and foregoing is a full, true and correct copy of Resolutions Nos. 67547, 67548, 67549, 67550, 67551, 67552, 67553, 67554, 67555, 67556, 67557, 67558, 67559, 67560, 67561, 67562, 6ff the Résolutions of the City of San Diego, California, as passed and adopted by the Council of said City on the 10th day of May, 1938. FRED W. SICK

Acting City Clerk of the City of San Diego, California.

By_____Aklen m. Willig_____ Deputy.

RESOLUTION NO. 67563

SPECIAL ASSESSMENT PROCEEDINGS FOR THE IMPROVEMENT OF A PORTION OF DWIGHT STREET.

WHEREAS, this Council did by its Resolution No. 67397, do and determine all the things required by Sections 2 and 13 of the "Special Assessment Investigation, Limitation and Majority Protest Act of 1931"; and

WHEREAS, the owners of more than fifteen per cent of the area of the proposed assessment district, as described in said Resolution No. 67397, did by their return post

cards demand the investigation provided for by said Act, NOW, THEREFORE, BE IT RESOLVED by the Council that it be, and it is hereby determined that the owners of more than fifteen per cent of the area of said assessment district by their return post cards did demand the making of the investigation as provided by said Act.

BE IT FURTHER RESOLVED, that the City Engineer of said City be, and he is hereby authorized and directed to prepare a written report upon the proposed improvement of DWIGHT STREET, between the west line of 41st Street and the west line of Central Avenue, in the City of San Diego, California, which report shall contain, in addition to the matters mentioned in Section 2 of said Act, the following information, to-wit:

A. Map, plat or diagram showing:

1. The nature, location and extent of the improvement.

2. Each separate lot or parcel of land to be assessed.

B. The total estimated improvement cost:

1. Incidental expenses to be separately shown.

2. Cost of each class of construction must be separately shown.

C. Assessed value as per latest equalized County Assessment Roll.

1. Of each parcel to be assessed.

2. The total assessed value of all lands to be assessed.

D. The total assessed value of improvements within the district.

E. Total true value of all lands to be assessed, determined as per Section 2 of said Act.

F. The true value of each parcel of the lands to be assessed.

G. The per parcel, and the total outstanding special assessments (exclusive of interest and penalties); showing:

1. Direct special assessments (as under 1911 Street Act).

2. Unpaid, levied advalorem special assessments.

H. Unlevied advalorem special assessments which will be levied upon each parcel of land to be assessed to pay principal of bonds theretofore issued.

1. Estimated on each parcel of land to be assessed.

2. Total estimated amount of such special assessments upon all the lands to be assessed. Said estimates to be proportioned according to the assessed value on said last equalized assessment roll, and also proportioned according to zones (if any), and the percentages of such zones.

I. Estimated direct and advalorem special assessments in all proceedings in which a resolution ordering work has been adopted, but assessment unlevied, showing n 1. Such estimates against each parcel of land to be assessed. 2. Total upon all the parcels of land to be assessed. The advalorem assessments to be computed in the manner provided in paragraph (i) of Section 3 of said Limitation Act. J. Estimated assessments to be levied in this proceeding as follows: 1. Estimated assessments upon each parcel of land to be assessed. 2. Total assessment to be levied upon all the lands to be assessed. K. Serial bonds to be issued to represent assessments of \$25.00 or over. 1. Number of years to run. 2. Actual rate of interest. The full report to be made in conformity with the provisions of the "Special Assessment Investigation, Limitation and Majority Protest Act of 1931," and particularly with Section 3 thereof, and delivered to the Council. Passed and adopted by the said Council of the said City of San Diego, California, this 17th day of May, 1938, by the following vote, to-wit: YEAS-Councilmen: Crandall, Wansley, Housh and Siebert NAYS-Councilmen: None ABSENT-Councilmen: Fish, Stannard and Mayor Benbough ATTEST: ADDISON E. HOUSH Vice Mayor of the City of San Diego, California. FRED W. SICK Acting City Clerk of the City of San Diego, California (SEAL) By CLARK M. FOOTE, JR Deputy. I HEREBY CERTIFY that the above and foregoing Resolution was passed by the Council of the said City of San Diego, at the time and by the vote, above stated. FRED W. SICK Acting City Clerk of the City of San Diego, California. (SEAL) By CLARK M. FOOTE, JR Deputy.

SPECIAL ASSESSMENT PROCEEDINGS FOR THE IMPROVEMENT OF

THE ALLEY IN BLOCK "B", STERLENGWORTH. WHEREAS, this Council did by its Resolution No. 67394, do and determine all the things required by Sections 2 and 13 of the "Special Assessment Investigation, Limitation and Majority Protest Act of 1931"; and

WHEREAS, the owners of more than fifteen per cent of the area of the proposed assessment district, as described in said Resolution No. 67394, did by their return post cards demand the investigation provided for by said Act, NOW, THEREFORE,

BE IT RESOLVED by this Council that it be, and it is hereby determined that the owners of more than fifteen per cent of the area of said assessment district by their return post cards did demand the making of the investigation as provided by said Act.

BE IT FURTHER RESOLVED, that the City Engineer of said City be, and he is hereby authorized and directed to prepare a written report upon the proposed improvement of the ALLEY IN BLOCK "B", STERLINGWORTH, between the north line of El Cajon Boulevard and the south line of Meade Avenue, in the City of San Diego, California, which report shall contain, in addition to the matters mentioned in Section 2 of said Act, the following information tion. to-wit:

A. Map, plat or diagram showing:

1. The nature, location and extent of the improvement.

2. Each separate lot or parcel of land to be assessed.

B. The total estimated improvement cost:

1. Incidental expenses to be separately shown.

2. Cost of each class of construction must be separately shown.

C. Assessed value as per latest equalized County Assessment Roll.

1. Of each parcel to be assessed.

2. The total assessed value of all lands to be assessed.

D. The total assessed value of improvements within the district.

E. Total true value of all lands to be assessed, determined as per Section 2 of

said Act.

F. The true value of each parcel of the lands to be assessed.

G. The per parcel, and the total outstanding special assessments (exclusive of interest and penalties); showing:

1. Direct special assessments (as under 1911 Street Act).

2. Unpaid, levied advalorem special assessments.

H. Unlevied advalorem special assessments which will be levied upon each parcel of land to be assessed to pay principal of bonds theretofore issued.

1. Estimated on each parcel of land to be assessed.

2. Total estimated amount of such special assessments upon all the lands to be assessed. Said estimates to be proportioned according to the assessed value on said last equalized assessment roll, and also proportioned according to zones (if any), and the percentages of such zones.

I. Estimated direct and advalorem special assessments in all proceedings in which a resolution ordering work has been adopted, but assessment unlevied, showing:

1. Such estimates against each parcel of land to be assessed.

2. Total upon all the parcels of land to be assessed. The advalorem assessments to be computed in the manner provided in paragraph (i) of Section 3 of said Limitation Act.

J. Estimated assessments to be levied in this proceeding as follows:

1. Estimated assessments upon each parcel of land to be assessed.

2. Total assessment to be levied upon all the lands to be assessed.

K. Serial bonds to be issued to represent assessments of \$25.00 or over.

1. Number of years to run.

2. Actual rate of interest.

The full report to be made in conformity with the provisions of the "Special Assessment Investigation, Limitation and Majority Protest Act of 1931", and particularly with Section 3 thereof, and delivered to the Council.

Passed and adopted by the said Council of the said City of San Diego, California, this 17th day of May, 1938, by the following vote, to-wit:

YEAS-Councilmen: Crandall, Wansley, Housh and Siebert NAYS-Councilmen: None

ABSENT-Councilmen: Fish, Stannard and Mayor Benbough

ATTEST: ADDISON E. HOUSH Vice Mayor of the City of San Diego, California. FRED W. SICK Acting City Clerk of the City of San Diego, California (SEAL) By CLARK M. FOOTE, JR Deputy. I HEREBY CERTIFY that the above and foregoing Resolution was passed by the Council of the said City of San Diego, at the time and by the vote, above stated. FRED W. SICK

(SEAL) Acting City Clerk of the City of San Diego, California. By CLARK M. FOOTE, JR Deputy. RESOLUTION NO. 67565 SPECIAL ASSESSMENT PROCEEDINGS FOR THE IMPROVEMENT OF A PORTION OF THE ALLEY IN BLOCK 55, UNIVERSITY HEIGHTS. WHEREAS, this Council did by its Resolution No. 67313, do and determine all the things required by Sections 2 and 13 of the "Special Assessment Investigation, Limitation and Majority Protest Act of 1931"; and WHEREAS, the owners of more than fifteen per cent of the area of the proposed assessment district, as described in said Resolution No. 67313, did by their return post cards demand the investigation provided for by said Act, NOW, THEREFORE, BE IT RESOLVED by the Council that it be, and it is hereby determined that the owners of more than fifteen per cent of the area of said assessment district by their return post cards did demand the making of the investigation as provided by said Act. BE IT FURTHER RESOLVED, that the City Engineer of said City be, and he is hereby authorized and directed to prepare a written report upon the proposed improvement of the ALLEY IN BLOCK 55, UNIVERSITY HEIGHTS, between the north line of Monroe Avenue and the south line of Madison Avenue, in the City of San Diego, California, which report shall contain, in addition to the matters mentioned in Section 2 of said Act, the following information, to-wit: A. Map, plat or diagram showing:

1. The nature, location and extent of the improvement.

2. Each separate lot or parcel of land to be assessed.

B. The total estimated improvement cost:

1. Incidental expenses to be separately shown.

2. Cost of each class of construction must be separately shown.

C. Assessed value as per latest equalized County Assessment Roll. 1. Of each parcel to be assessed. 2. The total assessed value of all lands to be assessed. D. The total assessed value of improvements within the district. E. Total true value of all lands to be assessed, determined as per Section 2 of said Act. F. The true value of each parcel of the lands to be assessed. G. The per parcel, and the total outstanding special assessments (exclusive of interest and penalties); showing: 1. Direct special assessments (as under 1911 Street Act). 2. Unpaid, levied advalorem special assessments. H. Unlevied advalorem special assessments which will be levied upon each parcel of land to be assessed to pay principal of bonds theretofore issued. 1. Estimated on each parcel of land to be assessed. 2. Total estimated amount of such special assessments upon all the lands to Said estimates to be proportioned according to the assessed value on said be assessed. last equalized assessment roll, and also proportioned according to zones (if any), and the percentages of such zones. I. Estimated direct and advalorem special assessments in all proceedings in which a resolution ordering work has been adopted, but assessment unlevied, showing: 1. Such estimates against each parcel of land to be assessed. 2. Total upon all the parcels of land to be assessed. The advalorem assessments to be computed in the manner provided in paragraph (i,) of Section 3 of said Limitation Act. J. Estimated assessments to be levied in this proceeding as follows: 1. Estimated assessments upon each parcel of land to be assessed. 2. Total assessment to be levied upon all the lands to be assessed. K. Serial Bonds to be issued to represent assessments of \$25.00 or over. 1. Number of years to run. 2. Actual rate of interest. The full report to be made in conformity with the provisions of the "Special Assessment Investigation, Limitation and Majority Protest Act of 1931", and particularly with Section 3 thereof, and delivered to the Council. Passed and adopted by the said Council of the said City of San Diego, California, this 17th day of May, 1938, by the following vote, to-wit: YEAS-Councilmen: Crandall, Wansley, Housh and Siebert NAYS-Councilmen: None ABSENT-Councilmen: Fish, Stannard and Mayor Benbough ATTEST: ADDISON E. HOUSH Vice Mayor of the City of San Diego, California. FRED W. SICK Acting City Clerk of the City of San Diego, California. (SEAL) By CLARK M. FOOTE, JR Deputy. I HEREBY CERTIFY that the above and foregoing Resolution was passed by the Council of the said City of San Diego, at the time and by the vote, above stated. FRED W. SICK Acting City Clerk of the City of San Diego, California. (SEAL) BY CLARK M. FOOTE, JR Deputy. RESOLUTION NO. 67566 RELATING TO DEMAND OF PROPERTY OWNERS FOR REPORT UNDER THE SPECIAL ASSESSMENT INVESTIGATION, LIMITATION AND MAJORITY PROTEST ACT OF 1931 - ALLEY IN BLOCK 145, UNIVERSITY HEIGHTS. It appearing to the Council that more than thirty (30) days have elapsed since the postcard notices have been served on the property owners in the proposed district to be assessed to pay the costs and expenses of grading, paving and otherwise improving the ALLEY IN BLOCK 145, UNIVERSITY HEIGHTS, between the north line of Polk Avenue and the south line of Howard Avenue, in said City; and that the return postcards of such property owners demanding an investigation and report under said Act have been by this Council fully consider ed and computed; NOW, THEREFORE, BE IT RESOLVED, and it is hereby ordered and determined that the owners of 15% of the area of the proposed district have not demanded such investigation and report.

BE IT FURTHER RESOLVED, that the City Engineer is hereby authorized and directed to prepare the necessary plans and specifications for the grading, paving and otherwise improving of the ALLEY IN BLOCK 145, UNIVERSITY HEIGHTS, between the north line of Polk Avenue and the south line of Howard Avenue, in said City. Passed and adopted by the said Council of the said City of San Diego, California,

to-wit:

20

this 17th day of May, 1938, by the following vote, YEAS-Councilmen: Crandall, Wansley, Housh and Siebert NAYS-Councilmen: None ABSENT-Councilmen: Fish, Stannard and Mayor Benbough ATTEST: ADDISON E. HOUSH Vice Mayor of the City of San Diego, California. FRED W. SICK Acting City Clerk of the City of San Diego, California (SEAL) By CLARK M. FOOTE, JR Deputy. I HEREBY CERTIFY that the above and foregoing resolution was passed by the Council of the said City of San Diego, at the time and by the vote, above stated. FRED W. SICK Acting City Clerk of the City of San Diego, California. By CLARK M. FOOTE, JR (SEAL) Deputy. RESOLUTION NO. 67567 RELATING TO PROPOSED ASSESSMENT FOR IMPROVEMENTS IN ALLEY IN BLOCK "A", STERLINGWORTH. BE IT RESOLVED by the Council of the City of San Diego, California, that it con-templates the passage of a resolution of intention to make certain improvements for which an assessment will be levied, and that it is hereby determined as follows: 1. That the proposed improvement consists of the grading and paving of the ALLEY IN BLOCK "A", STERLINGWORTH, between the north line of El Cajon Boulevard and the south line of Meade Avenue, in the City of San Diego, California. 2. That the boundary of the proposed district of lands to be assessed to pay the costs and expenses of said contemplated improvement is shown upon that certain plat on file

Ś

in the office of the City Clerk of said City under Document No. 307802. Reference is hereby made to said plat for a particular description of such district.

3. That said proposed improvement and said proposed assessment is to be done and made under the provisions of that certain act of the legislature of California commonly known and designated as the "Improvement Act of 1911" (Statutes of 1911, p. 730), and amendments thereto.

4. That, after considering the preliminary report of the City Engineer thereon and having determined the above matters, the initial view of this Council is that the said contemplated improvement is one in which the probable assessments will not exceed the limitations set up by the "Special Assessment, Investigation, Limitation and Majority Protest Act of 1931."

BE IT FURTHER RESOLVED, that the City Clerk of said City of San Diego be, and he is hereby authorized and directed to mail, prepaid, post cards, each with an addressed reply post card attached thereto, with the return postage thereon guaranteed, giving notice of said contemplated action, by addressing and mailing said cards to each person to whom land in the proposed assessment district is assessed on the last equalized County Assessment Roll, at his address as shown upon such roll, and to any person, whether owner in fee or having a lien upon, or legal or equitable interest in any land within said proposed district, who has filed his name and address and the designation of the land in which he is interested with the said City Clerk. Said return post card, as sent out shall be addressed to the City Clerk of San Diego; said Clerk shall file his affidavit of mailing such notices and must include therein a list of the names and addresses to whom such notices were sent, all in manner and form as provided by law.

Passed and adopted by the said Council of the said City of San Diego, California, this 17th day of May, 1938, by the following vote, to-wit: YEAS-Councilmen: Crandall, Wansley, Housh and Siebert NAYS-Councilmen: None ABSENT-Councilmen: Fish, Stannard and Mayor Benbough

> ATTEST: ADDISON E. HOUSH Vice Mayor of the City of San Diego, California FRED W. SICK Acting City Clerk of the City of San Diego, California

(SEAL)

(SEAL)

By CLARK M. FOOTE, JR

Deputy.

I HEREBY CERTIFY that the above and foregoing resolution was passed by the Council of the said City of San Diego, at the time and by the vote, above stated.

FRED W. SICK

Acting City Clerk of the City of San Diego, California By CLARK M. FOOTE, JR

Deputy.

RESOLUTION NO. 67568

RELATING TO PROPOSED ASSESSMENT FOR IMPROVEMENTS IN PORTION OF SORIA DRIVE.

BE IT RESOLVED by the Council of the City of San Diego, California, that it contemplates the **pa**ssage of a resolution of intention to make certain improvements for which an assessment will be levied, and that it is hereby determined as follows:

1. That the proposed improvement consists of the grading, paving and otherwise improving of SORIA DRIVE, in said City, between the westerly line of College Avenue and the southerly line of Arosa Street.

2. That the boundary of the proposed district of lands to be assessed to pay the costs and expenses of said contemplated improvement is shown upon that certain plat on file in the office of the City Clerk of said City under Document No. 307697. Reference is hereby made to said plat for a particular description of such district.

3. That said proposed improvement and said proposed assessment is to be done and made under the provisions of that certain act of the legislature of California commonly known and designated as the "Improvement Act of 1911" (Statutes of 1911, p. 730), and amendments thereto.

4. That, after considering the preliminary report of the City Engineer thereon and having determined the above matters, the initial view of this Council is that the said contemplated improvement is one in which the probable assessments will not exceed the limitations set up by the "Special Assessment, Investigation, Limitation and Majority Protest Act of 1931."

BE IT FURTHER RESOLVED that the City Clerk of said City of San Diego be, and he is hereby authorized and directed to mail, prepaid, post cards, each with an addressed reply post card attached thereto, with the return postage thereon guaranteed, giving notice of said contemplated action, by addressing and mailing said cards to each person to whom land in the proposed assessment district is assessed on the last equalized County Assessment Roll, at his address as shown upon such roll, and to any person, whether owner in fee or having a lien upon, or legal or equitable interest in any land within said proposed district who has filed his name and address and the designation of the land in which he is interested with the said City Clerk. Said return post card as sent out shall be addressed to the City Clerk of San Diego; said Clerk shall file his affidavit of mailing such notices and must in clude therein a list of the names and addresses to whom such notices were sent, all in the manner and form as provided by law. Passed and adopted by the said Council of the said City of San Diego, California, this 17th day of May, 1938, by the following vote, to-wit: YEAS-Councilmen: Crandall, Wansley, Housh, and Siebert NAYS-Councilmen: None ABSENT-Councilmen: Fish, Stannard and Mayor Benbough ATTEST: ADDISON E. HOUSH Vice Mayor of the City of San Diego, California. FRED W. SICK (SEAL) Acting City Clerk of the City of San Diego, California By CLARK M. FOOTE, JR Deputy. I HEREBY CERTIFY that the above and foregoing resolution was passed by the Council of the said City of San Diego, at the time and by the vote, above stated. RRED W. SICK Acting City Clerk of the City of San Diego, California (SEAL) By CLARK M. FOOTE, JR Deputy.

21

RELATING TO PROPOSED ASSESSMENT FOR IMPROVEMENTS IN

PORTION OF GUY STREET.

BE IT RESOLVED, by the Council of the City of San Diego, California, that it contemplates the passage of a resolution of intention to make certain improvements for which an assessment will be levied, and that it is hereby determined as follows:

1. That the proposed improvement consists of the grading, surfacing with rock and oil, and otherwise improving of GUY STREET, between the northwesterly line of Pringle Street and the northwesterly line of Mission Hills Boulevard, in the City of San Diego, California.

2. That the boundary of the proposed district of lands to be assessed to pay the costs and expenses of said contemplated improvement is shown upon that certain plat on file in the office of the City Clerk of said City under Document No. 307696. Reference is hereby made to said plat for a particular description of such district.

3. That said proposed improvement and said proposed assessment is to be done and made under the provisions of that certain act of the legislature of California commonly known and designated as the "Improvement Act of 1911" (Statutes of 1911, p. 730), and amend ments thereto.

4. That, after considering the preliminary report of the City Engineer thereon and having determined the above matters, the initial view of this Council is that the said contemplated improvement is one in which the probable assessments will not exceed the limitations set up by the "Special Assessment, Investigation, Limitation and Majority Protest Act of 1931."

BE IT FURTHER RESOLVED, that the City Clerk of said City of San Diego be, and he is hereby authorized and directed to mail, prepaid, post cards, each with an addressed reply post card attached thereto, with the return postage thereon guaranteed, giving notice of said contemplated action, by addressing and mailing said cards to each person to whom land in the proposed assessment district is assessed on the last equalized County Assessment Roll, at his address as shown upon such roll, and to any person, whether owner in fee or having a lien upon, or legal or equitable interest in any land within said proposed district, who has filed his name and address and the designation of the land in which he is interested with the said City Clerk. Said return post card as sent out shall be addressed to the City Clerk of San Diego; said Clerk shall file his affidavit of mailing such notices and must include therein a list of the names and addresses to whom such notices were sent, all in manner and form as provided by law.

Passed and adopted by the said Council of the said City of San Diego, California, this 17th day of May, 1938, by the following vote, to-wit: YEAS-Councilmen: Crandall, Wansley, Housh and Siebert NAYS-Councilmen: None ABSENT-Councilmen: Fish, Stannard and Mayor Benbough

ATTEST: ADDISON E. HOUSH

Vice Mayor of the City of San Diego, California. FRED W. SICK

(SEAL)

Acting City Clerk of the City of San Diego, California

By CLARK M. FOOTE, JR Deputy.

I HEREBY CERTIFY that the above and foregoing resolution was passed by the Council of the said City of San Diego, at the time and by the vote, above stated.

FRED W. SICK

(SEAL)

Acting City Clerk of the City of San Diego, California By CLARK M: FOOTE, JR

Deputy.

RESOLUTION NO. 67570

RESOLUTION DETERMINING THAT THE PROPOSED ASSESSMENT FOR THE IMPROVEMENT OF THE NORTH AND SOUTH ALLEY IN BLOCK 109, UNIVERSITY HEIGHTS, IN THE CITY OF SAN DIEGO, WILL NOT EXCEED THE LIMITATIONS OF THE SPECIAL ASSESSMENT IN-VESTIGATION, LIMITATION AND MAJORITY PROTEST ACT OF 1931 AND AMENDMENTS THERETO.

WHEREAS, The City Engineer of the City of San Diego, California, did on the 26th day of March, 1938, file with the Clerk of the Council of said City a written report on the proposed improvement of the NORTH AND SOUTH ALLEY IN BLOCK 109, UNIVERSITY HEIGHTS, within the limits and as particularly described in Resolution No. 66600, adopted by the Council of said City October 5, 1937, in conformity with the provisions of the Special Assessment Investigation, Limitation and Majority Protest Act of 1931 and amendments thereto; and

WHEREAS, all investigations and reports provided for by said Act in connection with the said proposed improvement have been completed; NOW, THEREFORE,

BE IT RESOLVED by the Council of the City of San Diego, as follows:

That the proposed assessment for the improvement of the NORTH AND SOUTH ALLEY IN BLOCK 109, UNIVERSITY HEIGHTS, within the limits and as particularly described in said Reso lution No. 66600, will not exceed the limitations of the Special Assessment Investigation, Limitation and Majority Protest Act of 1931 and amendments thereto. Passed and adopted by the said Council of the said City of San Diego, California, this 17th day of May, 1938, by the following vote, to-wit: YEAS-Councilmen: Crandall, Wansley, Housh and Siebert NAYS-Councilmen: None ABSENT-Councilmen: Fish, Stannard and Mayor Benbough ATTEST: ADDISON E. HOUSH Vice Mayor of the City of San Diego, California. FRED W. SICK Acting City Clerk of the City of San Diego, California (SEAL) By CLARK M. FOOTE, JR Deputy. I HEREBY CERTIFY that the above and foregoing resolution was passed by the Council of the said City of San Diego, at the time and by the vote, above stated. FRED W. SICK Acting City Clerk of the City of San Diego, California (SEAL) By CLARK M. FOOTE, JR Deputy. RESOLUTION NO. 67571 BE IT RESOLVED by the Council of the City of San Diego, as follows: That the City Engineer is hereby authorized and directed to prepare the necessary plans and specifications for paving and otherwise improving the North and South ALLEY IN BLOCK 109, UNIVERSITY HEIGHTS. And said City Engineer is further directed to prepare a plat showing the exterior boundaries of the district of lands in said City to be affected and benefited by, and to be assessed to pay the costs and expenses of said improvement.

RESOLUTION DETERMINING THAT THE PROPOSED ASSESSMENT FOR THE IMPROVEMENT OF A PORTION OF LANDIS STREET, IN THE CITY OF SAN DIEGO, WILL NOT EXCEED THE LIMITATIONS OF THE SPECIAL ASSESSMENT INVESTIGATION, LIMITATION AND MAJORITY PROTEST ACT OF 1931 AND AMENDMENTS THERETO.

WHEREAS, The City Engineer of the City of San Diego, California, did on the 21st day of March, 1938, file with the Clerk of the Council of said City a written report on the proposed improvement of LANDIS STREET, within the limits and as particularly described in Resolution No. 67105, adopted by the Council of said City January 25, 1938, in conformity with the provisions of the Special Assessment Investigation, Limitation and Majority Protest Act of 1931 and amendments thereto; and

WHEREAS, all investigations and reports provided for by said Act in connection with the said proposed improvement have been completed; NOW, THEREFORE,

BE IT RESOLVED by the Council of the City of San Diego, as follows:

That the proposed assessment for the improvement of LANDIS STREET, within the limits and as particularly described in said Resolution No. 67105, will not exceed the limitations of the Special Assessment Investigation, Limitation and Majority Protest Act of 1931 and amendments thereto.

Eassed and adopted by the said Council of the said City of San Diego, California, this 17th day of May, 1938, by the following vote, to-wit: YEAS-Councilmen: Crandall, Wansley, Housh and Siebert NAYS-Councilmen: None

ABSENT-Councilmen: Fish, Stannard and Mayor Benbough

ATTEST: ADDISON E. HOUSH

Vice Mayor of the City of San Diego, California FRED W. SICK

(SEAL)

Acting City Clerk of the City of San Diego, California By CLARK M. FOOTE, JR

Deputy.

I HEREBY CERTIFY that the above and for egoing resolution was passed by the Council of the said City of San Diego, at the time and by the vote, above stated. FRED W. SICK

(SEAL)

Acting City Clerk of the City of San Diego, California. By CLARK M. FOOTE, JR Deputy.

RESOLUTION NO. 67573

BE IT RESOLVED by the Council of the City of San Diego, as follows:

That the City Engineer is hereby authorized and directed to prepare the necessary plans and specifications for paving and otherwise improving LANDIS STREET, between the east line of Villa Terrace and the west line of Pershing Avenue.

And said City Engineer is further directed to prepare a plat showing the exterior boundaries of the district of lands in said City to be affected and benefited by, and to be assessed to pay the costs and expenses of said improvement.

RESOLUTION NO. 67574

WHEREAS, by Resolution No. 67226, adopted by this Council February 23, 1938, and a similar resolution adopted by the Board of Supervisors of San Diego County on or about said date, the joint custodians of the Civic Center Construction Fund, together with the City Auditor and Comptroller and the County Auditor and Comptroller, were authorized and directed to make final payment of any moneys due to B.O.Larsen under his contract for the construction of the City and County Administration Building on the Civic Center Site on the tidelands between Ash and Grape Streets, in the City of San Diego, save and except the sum of \$15,977.31 withheld from said B.O.Larsen on account of claims aggregating \$12,781.85 filed by W.C.Gill, doing business under the fictitious name of Gill Electric Company, a sub contractor, against said B.O.Larsen, for alleged labor performed on and alleged materials furnished and used in the construction of said building; and

WHEREAS, the said W.^C.Gill has filed with the City of San Diego and the County of San Diego his authorization to release to the said B.O.Larsen the funds withheld on account of said claims heretofore filed by the said W.C.Gill; NOW, THEREFORE,

BE IT RESOLVED by the Council of the City of San Diego, as follows:

That the joint custodians, to-wit, the City Treasurer and the County Treasurer, respectively, of the Civic Center Construction Fund, together with the City Auditor and Comptroller and the County Auditor and Comptroller, be, and they are authorized and directed to pay over to said B.O.Larsen the remainder, to-wit, \$15,977.31, of the final payment due to said B.O.Larsen under his contract with said City and said County for the construction of the Administration Building on the Civic Center Site, upon the execution and delivery by the said BoO.Larsen of a proper release, the form of which shall be approved by the City At torney and the District Attorney. BE IT FURTHER RESOLVED that this resolution shall be null and void and of no force and effect unless and until the Board of Supervisors of the County of San Diego shall pass and adopt a resolution identical in substance and effect. Approved as to form by: H.B.DANIEL. Passed and adopted by the said Council of the said City of San Diego, California, this 17th day of May, 1938, by the following vote, to-wit: MEAS-Councilmen: Crandall, Wansley, Housh and Siebert NAYS-Councilmen: None ABSENT-Councilmen: Fish, Stannard and Mayor Benbough ATTEST: ADDISON E. HOUSH Vice Mayor of the City of San Diego, California FRED W. SICK (SEAL) Acting City Clerk of the City of San Diego, California By CLARK M. FOOTE, JR Deputy. I HEREBY CERTIFY that the above and foregoing resolution was passed by the Council of the said City of San Diego, at the time and by the vote, above stated. FRED W. SICK Acting City Clerk of the City of San Diego, California (SEAL) BY CLARK M. FOOTE, JR Deputy. RESOLUTION OF AWARD NO. 67575 MISSION BEACH LIGHTING DISTRICT NO.1. RESOLVED, that the Council of the City of San Diego, California, having in open session on the 10th day of May, 1938, opened, examined and publicly declared all sealed proposals or bids offered for doing the following work, to-wit:

-23

The furnishing of electric current for the lighting of the street lamps on bracket arms attached to the poles between the street railway tracks on MISSION BOULEVARD; between the southerly line of Ventura Place and the southerly line of Pacific Beach Drive, in the City of San Diego, California; together with the maintenance of said bracket arms, wires and lamps on said Mission Boulevard, within the limits above mentioned, Such furnishing of electric current and such maintenance of appliances shall be for a period of one year from and including May 15, 1938, to-wit, to and inclusing May 14, 1939.

All of said work shall be done strictly in accordance with the plans and specifications contained in the report of the City Engineer of said City, being document entitled "Engineer's Report and Assessment for Mission Beach Lighting District No. 1", filed March 7, 1938 in the office of the City Clerk of said City.

Said Council hereby rejects all of said proposals or bids, except the next herein mentioned, and hereby awards the contract for said work to the lowest responsible bidder, to-wit: To SAN DIEGO CONSOLIDATED GAS & ELECTRIC COMPANY, at the prices specified in its bid for said work, on file in the office of the Clerk of said City of San Diego, to-wit: TWO THOUSAND FIVE HUNDRED TWENTY DOLLARS (\$2520.00).

And said Council does hereby require and fix the sum of SIX HUNDRED THIRTY DOLLARS (\$630.00) as the penal sum of the undertaking to be given for the faithful performance of the contract for the doing of said work.

The Clerk of said City of San Diego is hereby directed to serve written notice upon the said SAN DIEGO CONSOLIDATED GAS & ELECTRIC COMPANY, the bidder depositing the said lowest responsible bid, that the contract has been awarded to said bidder, for the doing of said work.

AND BE IT FURTHER RESOLVED, THAT A MAJORITY OF THE MEMBERS OF THE Council of said City of San Diego be, and they are, authorized and directed to enter into said contract with said SAN DIEGO CONSOLIDATED GAS & ELECTRIC COMPANY on behalf of said City of San Diego.

Passed and adopted by the said Council of the said City of San Diego, California, this 17th day of May, 1938, by the following vote, to-wit:

YEAS-Councilmen: Crandall, Wansley, Housh and Siebert NAYS-Councilmen: None ABSENT-Councilmen: Fish, Stannard and Mayor Benbough

ATTEST: ADDISON E. HOUSH

Vice Mayor of the City of San Diego, California. FRED W. SICK

Acting City Clerk of the City of San Diego, California.

(SEAL)

(SEAL)

By CLARK M. FOOTE, JR

Deputy.

I HEREBY CERTIFY that the above and foregoing resolution was passed by the Council of the said City of San Diego, at the time and by the vote, above stated. FRED W. SICK

Acting City Clerk of the City of San Diego, California.

By CLARK M. FOOTE, JR Deputy.

RESOLUTION ORDERING IMPROVEMENT NO. 67576 LOMA PORTAL LIGHTING DISTRICT NO. 1.

RESOLVED by the Council of the City of San Diego, California, that the public interest and convenience of said City require that the following improvement be made within said City, and therefore the said Council hereby orders the said following improvement to be made, to-wit:

The furnishing of electric current for the lighting of the ornamental street lights located on the following streets, in the City of San Diego, California, to-wit:

At the intersection of LOCUST STREET with Curtis Street, Dumas Street, Elliott Street, Freeman Street, Goldsmith Street, Homer Street, Ibsen Street, James Street and Kingsley Street;

At the intersection of EVERGREEN STREET with Curtis Street, Dumas Street, Elliott Street, Freeman Street, Goldsmith Street, Homer Street, Ibsen Street, James Street and Kingsley Street;

At the intersection of WILLOW STREET with Curtis Street, Dumas Street, Elliott Street and Freeman Street;

At the intersection of PLUM STREET with Curtis Street;

At the intersection of CLOVE STREET with Curtis Street, Dumas Street and Elliott

Street;

On DUMAS STREET between Clove Street and Willow Street;

On ELLIOTT STREET between Willow Street and the northwesterly line of Plumosa

Park;

On FREEMAN STREET between Chatsworth Boulevard and Willow Street;

On GOLDSMITH STREET between Chatsworth Boulevard and Evergreen Street;

On CHATSWORTH BOULEVARD between the southwesterly line of Curtis Street produced northwesterly and its termination in Lytton Street;

On LYTTON STREET between its termination in Chatsworth Boulevard and Rosecrans Street (excepting the northeasterly side of said Lytton Street between Evergreen Street and Rosecrans Street;

On the northwesterly side of ROSECRANS STREET between the northeasterly line of Curtis Street produced southeasterly and Lytton Street;

On POINSETTIA DRIVE between Elliott Street and Amaryllis Drive;

On JONQUIL DRIVE between Elliott Street and Lotus Drive;

On NARCISSUS DRIVE between Elliott Street and Lotus Drive;

On HYACINTH DRIVE between the northerly line of Wing Street produced westerly and the northeasterly line of Plumosa Park;

On AZALEA DRIVE between Hyacinth Drive and the northeasterly line of Plumosa Park; On WISTERIA DRIVE between Azalea Drive and the northeasterly line of Plumosa Park; On LOTUS DRIVE between Poinsetta Drive and Hyacinth Drive;

On PLUMOSA DRIVE between Hyacinth Drive and Chatsworth Boulevard; and

On AMARYLLIS DRIVE between Poinsettia Drive and Lotus Drive.

Such furnishing of electric current shall be for a period of one year from and including June 28, 1938, to-wit, to and including June 27, 1939. All of said work shall be done strictly in accordance with the plans and specifi-

cations contained in the report of the City Engineer of said City, being document entitled, "Engineer's Report and Assessment for Loma Portal Lighting District No. 1", filed April 2, 1938 in the office of the City Clerk of said City.

AND BE IT FURTHER RESOLVED that said Council declares, and said Council does hereby declare, that on the 3rd day of May, 1938, said Council did by Resolution No. 67525 confirm the proposed assessment of the total amount of the costs and expenses of said proposed improvement, heretofore made and filed with the Clerk of said Council by the City Engineer of said City; and which said proposed assessment is contained in document entitled, "Engineer's Report and Assessment for Loma Portal Lighting District No. 1," on file in the office of said City Clerk; and adopted as a whole the report of said City Engineer, as contained in said document.

AND BE IT FURTHER RESOLVED that the said assessment is hereby levied upon the respective subdivisions of land in the assessment district, more particularly described in said assessment and report, and the diagram attached thereto, and made a part thereof. That the Clerk of said City of San Diego is hereby directed to transmit to the Treasurer of the said City of San Diego, the diagram and assessment contained in said report of said City Engineer. Passed and adopted by the said Council of the said City of San Diego, California, this 17th day of May, 1938, by the following vote, to-wit: YEAS-Councilmen: Crandall, Wansley, Housh and Siebert NAYS-Councilmen: None ABSENT-Councilmen: Fish, Stannard and Mayor Benbough ATTEST: ADDISON E. HOUSH Vice Mayor of the City of San Diego, California. FRED W. SICK Acting City Clerk of the City of San Diego, California (SEAL) By CLARK M. FOOTE, JR Deputy. I HEREBY CERTIFY that the above and foregoing resolution was passed by the Council of the said City of San Diego, at the time and by the vote above stated. FRED W. SICK Acting City Clerk of the City of San Diego, California. (SEAL) By CLARK M. FOOTE, JR., Deputy. RESOLUTION ORDERING WORK NO. 67577 ALLEY IN BLOCK 166, UNIVERSITY HEIGHTS. RESOLVED by the Council of the City of San Diego, California, that the public interest and convenience require the work hereinafter described to be done, and therefore the said Council hereby orders the following work to be done and improvement to be made in said City, to-wit: All the street work described in Resolution of Intention No. 67402, adopted by the Council on April 5, 1938, and on file in the office of the City Clerk of said City for the grading and paving of the ALLEY IN BLOCK 166, UNIVERSITY HEIGHTS, in the City of San Diego, California, within the limits and as particularly described in said Resolution of Intention For a particular description of the work reference is hereby made to said Resolution of Intention. The costs and expenses of said work and improvement are to be assessed upon the district which is more particularly described in said Resolution of Intention. The said Council determined that serial bonds extending over a period ending nine years from the second day of January next succeeding the fifteenth day of the next October following their date, bearing interest at the rate of six per cent per annum, shall be issued to represent assessments of twenty-five dollars or more for the expenses of said work and im-provement, as provided by the Improvement Act of 1911, and amendments thereto. For further particulars, reference is hereby made to said Resolution of Intention. The City Clerk of said City is hereby directed to post conspicuously for five (5) days, on or near the Council chamber door of the said Countil, in the manner and form re-quired by law, a notice, with specifications, together with a copy of the prevailing wage adopted by Resolution No. 67350, adopted on the 29th day of March, 1938, all of which is more particularly set forth in the Resolution of Intention, inviting sealed proposals or bids for doing the work ordered; and said Clerk is hereby directed to publish twice in the San Diego Sun, a daily newspaper published and circulated in said City, and hereby designated for that purpose by said Council a notice inviting such proposals for doing the said work, and referring to the specifications and prevailing wage schedule posted or on file. Passed and adopted by the said Council of the said City of San Diego, California, this 17th day of May, 1938, by the following vote, to-wit: YEAS-Councilmen: Crandall, Wansley, Housh and Siebert NAYS-Councilmen: None ABSENT-Councilmen: Fish, Stannard and Mayor Benbough ATTEST: ADDISON E. HOUSH Vice Mayor of the City of San Diego, California FRED W. SICK Acting City Clerk of the City of San Diego, California. (SEAL) By CLARK M. FOOTE, JR Deputy. I HEREBY CERTIFY that the above and foregoing resolution was passed by the Council of the said City of San Diego, at the time and by the vote, above stated. FRED W. SICK (SEAL) Acting City Clerk of the City of San Diego, California. By CLARK M. FOOTE, JR

Deputy.

25

RESOLUTION ORDERING WORK NO. 67578

LOWELL STREET

RESOLVED, by the Council of the City of San Diego, California, that the public interest and convenience of said City require the work hereinafter described to be done, and the time prescribed during which objections to said work and improvement might be made having expired, and no objection thereto having been made, and said Council hereby finding that no assessment is necessary therefor:

NOW, THEREFORE, the said Council hereby orders the following work to be done in

said City, to-wit: The closing of all that portion of LOWELL STREET, in the City of San Diego, California, bounded and described as follows:

Beginning at the intersection of the northeasterly line of Lowell Street with the northwesterly line of Roseville, according to map thereof No. 165, on file in the office of the Recorder of San Diego County, California; thence south 54° 17' east, along the northeast-erly line of said Lowell Street a distance of 118.27 feet to a point; thence northwesterly along the arc of a curve concave to the southwest, the radius of which is 840 feet and the center of which bears south 29° 27' 44" west from said last described point, a distance of 72.52 feet to an intersection with a line parallel to and distant 11 feet southwesterly from the northeasterly line of said Lowell Street; thence north 54° 17' west along said last described parallel line a distance of 46.67 feet to an intersection with the northwest erly line of said Roseville; thence north 36° 02' east along the northwesterly line of said Roseville a distance of 11 feet to the point of beginning;

And the said portion of said street is hereby closed.

Passed and adopted by the said Council of the said City of San Diego, California, this 17th day of May, 1938, by the following vote, to-wit: YEAS-Councilmen: Crandall, Wansley, Housh and Siebert NAYS-Councilmen: None ABSENT-Councilmen: Fish, Stannard and Mayor Benbough ATTEST: ADDISON E. HOUSH Vice Mayor of the City of San Diego, California. FRED W. SICK (SEAL) Acting City Clerk of the City of San Diego, California By CLARK M. FOOTE, JR Deputy. I HEREBY CERTIFY that the above and foregoing resolution was passed by the Council of the said City of San Diego, at the time and by the vote, above stated. FRED W. SICK (SEAL) Acting City Clerk of the City of San Diego, California By CLARK M. FOOTE, JR Deputy. RESOLUTION ORDERING WORK NO. 67579 KEATS STREET RESOLVED by the Council of the City of San Diego, California, that the public interest and convenience of said City require the work hereinafter described to be done, and the time prescribed during which objections to said work and improvement might be made having expired, and no objection thereto having been made, and said Council hereby finding that no assessment is necessary therefor: NOW, THEREFORE, the said Council hereby orders the following work to be done in said City, to-wit: The closing of the northeasterly 20 feet of KEATS STREET, between the northwesterly line of Plum Street and the northwesterly line of Roseville, according to Map thereof No. 165, on file in the office of the Recorder of San Diego County, California; And the said portion of said Street is hereby closed. Passed and adopted by the said Council of the said City of San Diego, California, this 17th day of May, 1938, by the following vote, to-wit: YEAS-Councilmen® Crandall, Wansley, Housh and Siebert NAYS-Councilmen: None ABSENT-Councilmen: Fish, Stannard and Mayor Benbough ATTEST: ADDISON E . HOUSH Vice Mayor of the City of San Diego, California FRED W. SICK (SEAL) Acting City Clerk of the City of San Diego, California By CLARK M. FOOTE, JR Deputy. I HEREBY CERTIFY that the above and foregoing resolution was passed by the Council of the said City of San Diego, at the time and by the vote, above stated. FRED W. SICK Acting City Clerk of the City of San Diego, California (SEAL) By CLARK M. FOOTE, JR Deputy. RESOLUTION OF INTENTION NO. 67580 GOODLAND ROAD BE IT RESOLVED by the Council of the City of San Diego, that the public interest and convenience of said City require the closing up of a portion of the street hereinafter mentioned; and BE IT FURTHER RESOLVED, that it is the intention of said Council to order the closing of that portion of GOODLAND ROAD in Marcellena Tract, according to Map thereof No. 828, on file in the office of the Recorder of San Diego County, California, lying between the easterly line of 54th Street, as now located and established, and the easterly termination of said Goodland Road in said Marcellena Tract, excepting therefrom the intersection of said Goodland Road with 55th Street, as now located and established.

That it is not deemed necessary that any land be taken therefor. That the exterior boundaries of the district of lands in said City to be affected by said work and improvement, and to be assessed to pay the damages, costs and expenses thereof, are described as follows: Beginning at the intersection of the south line of Goodland Road with the east line of Marcellena Tract, according to Map thereof No. 828, on file in the office of the Recorder of San Diego County, California; thence southerly along the east line of said Marcellena Tract to an intersection with a line parallel to an distant 50 feet southerly from the southerly line of said Goodland Road; thence westerly along said parallel line to an intersection with the westerly line of Lot 6, Marcellena Tract; thence southerly along the westerly line of said Lot 6 to the southwest corner thereof; thence southwesterly in a direct line to a point on the easterly line of 54th Street, as now located and established, distant thereon 150 feet southerly from the intersection of the easterly o line of said 54th Street with the southeasterly line of said Goodland Road; thence northerly along the easterly line of said 54th Street to a point distant 50 feet northerly from the intersection of the easterly line of said 54th Street with the northwesterly line of said Goodland Road; thence northeasterly on a direct line to a point on the westerly line of Lot 7, said Marcellena Tract distant thereon 50 feet northerly from the north line of said Goodland Road; thence easterly along a line parallel to and distant 50 feet north of the north line of said Goodland Road to an intersection with the east line of said Marcellena Tract; thence southerly along the east line of said Marcellena Tract to the point of beginning; excepting therefrom all public streets, roads, alleys, avenues and highways. That THE SAN DIEGO SUN, a daily newspaper published and circulated, and of general circulation, in the said City of San Diego, be, and it is hereby designated as the newspaper in which the Director of Public Works of said City shall cause to be published, in the manner and form required by law, notice of the passage of this Resolution of Intention, and the said Director of Public Works is hereby directed to cause notices of the passage of this resolution to be posted in the manner and form required by law, and to cause a notice similar in substance to be published in said newspaper for a period of ten days in the manner required by law. Passed and adopted by the said Council of the said City of San Diego, California, this 17th day of May, 1938, by the following vote, to-wit: YEAS-Councilmen: Crandall, Wansley, Housh and Siebert NAYS-Councilmen: None ABSENT-Councilmen: Fish, Stannard and Mayor Benbough ATTEST: ADDISON E. HOUSH Vice Mayor of the City of San Diego, California. FRED W. SICK Acting City Clerk of the City of San Diego, California (SEAL) By CLARK M. FOOTE, JR Deputy

 $\mathbf{26}$

I HEREBY CERTIFY that the above and foregoing resolution was passed by the Council of the said City of San Diego, at the time and by the vote, above stated. FRED W. SICK

(SEAL)

Acting City Clerk of the City of San Diego, California By CLARK M. FOOTE, JR

Deputy.

RESOLUTION OF INTENTION NO. 67581

UNIVERSITY AVENUE LIGHTING DISTRICT NUMBER ONE.

RESOLVED, that it is the intention of the Council of the City of San Diego, California, pursuant to the provisions of the "Lighting District Ordinance of 1938" to order the following work to be done and improvement to be made in said City, to-wit:

The furnishing of electric current for the lighting of the ornamental street lights located on the following streets in the City of San Diego, California, to-wit:

UNIVERSITY AVENUE between the northerly prolongation of the east line of Texas Street and the southerly prolongation of the east line of the alley in Block 209, University Heights, and

30th STREET between Lincoln Avenue and Wightman Street.

Such furnishing of electric current shall be for a period of one year from and including August 7, 1938, to-wit, to and including August 6, 1939.

Said work of improvement shall be done in all respects according to, at the places shown by, and of the materials provided for, in the plans and specifications therefor to be hereafter prepared by the City Engineer of said City, and furnished to this Council, as hereinafter set forth.

That the exterior boundaries of the district in said City of San Diego to be benefited by said improvement, and to be assessed to pay the costs and expenses thereof, and to be known as the assessment district, are hereby specified as follows, to-wit: Beginning at the point of intersection of the south line of University Avenue with

the east line of Texas Street; thence northeasterly in a direct line to a point on the east line of Texas Street distant 25 feet north of the north line of University Avenue; then ce east along a line parallel to and distant 25 feet north of the north line of University Ave nue to a point distant 140 feet west of the west line of 30th Street; thence north along a line parallel to and distant 140 feet west of the west line of 30th Street to the south line of Lincoln Avenue; thence east along the south line of Lincoln Avenue to a point distant 140 feet east of the east line of 30th Street; thence south along a line parallel to and distant 140 feet east of the east line of 30th Street to a point distant 25 feet north of the north line of University Avenue; thence east along a line parallel to and distant 25 feet north of the north line of University Avenue to the northeast corner of Lot 24, Block 209, University Heights; thence southeasterly in a direct line to the northeast conner of Lot 9, Block 3, Hartley's North Park; thence south along the east line of said Lot 9 to the southeast corner thereof; thence westerly along the southerly line of Lots 9 and 10, Block 3, Hartley's North Park to the southwest corner of said Lot 10; thence westerly in a direct line to a point on the west line of 31st Street distant 100 feet south of the south line of University Avenue; thence west along a line parallel to and distant 100 feet south of the south line of University Avenue to the east line of Ray Street; thence northwesterly in a direct line to the southeast corner of Lot 1, Block 1, West End; thence west along the south line of said Lot 1, to the southwest corner thereof; thence south along a line parallel to and distant 100 feet east of the east line of 30th Street to the north line of Wightman Street; thence west along the north line of Wightman Street to a point distant 100 feet west of the west line of 30th Street; thence north along a line parallel to and distant 100 feet west of the west line of 30th Street to a point distant 50 feet south of the south line of University Avenue; thence west along a line parallel to and distant 50 feet south of the south line of University Avenue to the east line of 28th Street; thence northwesterly in a direct line to a point on the west line of 28th Street distant 25 feet south of the south line of University Avenue; thence west along a line parallel to and distant 25 feet south of the south line of University Avenue to the east line of Texas Street; thence north along the east line of Texas Street to the point or place of beginning; excepting therefrom all public streets, roads, alleys, avenues and highways.

Said Council does hereby order that the entire amount of the costs and expenses of said improvement shall be assessed upon the district above described.

That the proposed improvement is hereby referred to the City Engineer of said City, and said City Engineer is hereby directed to make and file, with the Clerk of said Council, a report, in writing, presenting the following:

1. Plans and specifications for the work required in order to make said improvements;

2. An estimate of the cost of said improvement and of the incidental expenses in connection therewith;

3. A diagram showing the district referred to, and also the boundaries and dimensions of the respective subdivisions of the land within said district, each of which subdivisions shall be given a separate number in red ink upon said diagram. 27

4. A proposed assessment of the total amount of the costs and expenses of the proposed improvement upon the several subdivisions of land in said district in proportion to the estimated benefits to be received by such subdivisions, respectively, from said improvement. Said assessment shall refer to such subdivisions upon said diagram by the respective red ink numbers thereof, and shall shown the names of the owners, if known, otherwise designating them as unknown. No mistake in the name of the owner of any parcel of land shall affect the validity of the assessment thereon.

5. BE IT FURTHER RESOLVED, that this Council by virtue of authority vested in it by provisions of "Lighting District Ordinance of 1938" does hereby determine to exercise the right, to the exclusion of all other bidders, to acquire in the name of the City of San Diego, California, at the sale for any delinquency arising from the non-payment of any assessment which shall be made and levied in these proceedings, any lien which shall accrue, or any property which is required to be sold, under the provisions of said ordinance appertaining to said proceedings, for the non-payment of any such assessment or any delinquency incurred by the non-payment thereof.

6. That the Auditor and Controller of the City of San Diego, California, be, and he is hereby designated for the purpose and is hereby directed to attend at any sale of property to be made for any delinquency of any assessment to be made and levied in this proceeding and at such sale he is hereby empowered to bid in and acquire, in the name of the City of San Diego, California; to the exclusion of other bidders, all liens and delinquent property at such delinquent sales.

This proceeding shall be designated as University Avenue Lighting District Number One.

(SEAL)

(SEAL)

Passed and adopted by the aaid Council of the said City of San Diego, California, this 17th day of May, 1938, by the following vote, to-wit: YEAS-Councilmen: Crandall, Wansley, Housh and Siebert NAYS-Councilmen: None ABSENT-Councilmen: Fish, Stannard and Mayor Benbough ATTEST: ADDISON E. HOUSH

Vice Mayor of the City of San Diego, California.

FRED W. SICK Acting City Clerk of the City of San Diego, California

> By CLARK M. FOOTE, JR Deputy.

I HEREBY CERTIFY that the above and foregoing resolution was passed by the Council of the said City of San Diego, at the time and by the vote, above stated. FRED W.SICK

> Acting City Clerk of the City of San Diego, California By CLARK M. FOOTE, JR

> > Deputy.

RESOLUTION OF INTENTION NO. 67582 JEFFERSON STREET

BE IT RESOLVED by the Council of the City of San Diego, that the public interest and convenience of said City require the closing up of a portion of the street hereinafter mentioned; and

BE IT FURTHER RESOLVED that it is the intention of said Council to order the closing of the southwesterly 29.00 feet and the northeasterly 11.00 feet of JEFFERSON STREET, between the southeasterly line of Trias Street and a line parallel to and distant 7.50 feet southwesterly from the southwesterly line of La Jolla Avenue.

That it is not deemed necessary that any land be taken therefor.

That the exterior boundaries of the district of lands in said City to be affected by said work and improvement, and to be assessed to pay the damages, costs and expenses thereof, are described as follows:

Beginning at a point on the southeasterly line of Trias Street distant thereon 50.00 feet northeasterly from the northeasterly line of Jefferson Street; thence southeasterly along a line parallel to the northeasterly line of said Jefferson Street to the southwesterly line of La Jolla Avenue; thence southeasterly along the southwesterly line of said La Jolla Avenue to the northwesterly line of Hortensia Street; thence southwesterly along the northwesterly line of said Hortensia Street to an intersection with a line parallel to and distant 50.00 feet southwesterly from the southwesterly line of said Jefferson Street and its southeasterly prolongation; thence northwesterly along the last described parallel line to the southeasterly line of Trias Street; thence northeasterly along the southeasterly line of said Trias Street to/thepoint of beginning; excepting therefrom all public streets, roads, alleys, avenues and highways.

That THE SAN DIEGO SUN, a daily newspaper published and circulated, and of general circulation, in the said City of San Diego, be, and it is hereby designated as the newspaper in which the Director of Public Works of said City shall cause to be published, in the manner and form required by law, notice of the passage of this Resolution of Intention, and the said Director of Public Works is hereby directed to cause notices of the passage of this resolution to be posted in the manner and form required by law, and to cause a notice similar in substance to be published in said newspaper for a period of ten days in the manner required by law.

Passed and adopted by the said Council of the said City of San Diego, California, this 17th day of May, 1938, by the following vote, to-wit: YEAS-Councilmen: Crandall, Wansley, Housh and Siebert NAYS-Councilmen: None ABSENT-Councilmen: Fish, Stannard and Mayor Benbough

> Vice Mayor of the City of San Diego, California. FRED W. SICK Acting City Clerk of the City of San Diego, California

(SEAL)

By CLARK M. FOOTE, JR Deputy.

I HEREBY CERTIFY that the above and foregoing resolution was passed by the Council of the said City of San Diego, at the time and by the vote, above stated. FRED W. SICK

(SEAL)

Acting City Clerk of the City of San Diego, California. By CLARK M. FOOTE, JR

ATTEST: ADDISON E. HOUSH

Deputy.

RESOLUTION OF INTENTION NO. 67583

PACIFIC HIGHWAY

RESOLVED that it is the intention of the Council of the City of San Diego, California, to change the grade of PACIFIC HIGHWAY, between the northwesterly line of Bean Street and the southwesterly prolongation of the northwesterly line of Bean Street, and the northeasterly prolongation of the northwesterly line of Barnett Avenue, in said City, as follows, to-wit:

At the intersection of the northeasterly line of Pacific Highway with the northwesterly line of Bean Street, change the grade elevation from 6.00 feet to 8.50 feet; at the intersection of the southwesterly line of Pacific Highway with the northwesterly line of Bean Street, change the grade elevation from 5.00 to 8.20 feet.

At a point on the southwesterly line of Pacific Highway, distant 73.28 feet south easterly from the southeasterly line of Emory Street, change the grade elevation from 8.78 feet to 9.10 feet; at a point on the northeasterly line of Pacific Highway, distant 73.28 feet southeasterly from the southeasterly line of Emory Street, change the grade elevation from 9.78 feet to 9.40 feet.

At the intersection of Pacific Highway with Emory Street; at the easterly corner, change the grade elevation from 11.00 feet to 9.70 feet; at the northerly corner, change the grade elevation from 11.50 feet to 10.00 feet; at the westerly corner, change the grade elevation from 10.50 feet to 9.70 feet; at the southerly corner, change the grade elevation from 10.00 feet to 9.40 feet.

At a point on the southwesterly line of Pacific Highway, distant 100.00 feet southeasterly from the southeasterly line of Harasthy Street, change the grade elevation from 9.83 feet to 10.50 feet; at a point on the northeasterly line of Pacific Highway, distant 100.00 feet southeasterly from the southeasterly line of Harasthy Street, change the grade elevation from 10.83 feet to 10.90 feet.

At the intersection of Pacific Highway with Harasthy Street; at the easterly corner, change the grade elevation from 10150 feet to 11.30 feet; at the northerly corner, change the grade elevation from 10.00 feet to 10.20 feet; at the westerly corner, change the grade elevation from 9.00 feet to 8.90 feet; at the southerly corner, change the grade elevation from 9.50 feet to 10.00 feet.

At a point on the southwesterly line of Pacific Highway, distant 114.00 feet northwesterly from the northwesterly line of Harasthy Street, change the grade elevation from 7.48 feet to 7.76 feet; at a point on the southwesterly line of Pacific Highway, distant 32.00 feet northwesterly from the last named point, change the grade elevation from 7.05 feet to 7.48 feet; at a point on the northeasterly line of Pacific Highway, distant 114.00 feet northwesterly from the northwesterly line of Harasthy Street, change the grade elevation from 8.48 feet to 9.22 feet; at a point on the northeasterly line of Pacific High way, distant 32.00 feet northwesterly from the last named point, change the grade elevation from 8005 feet to 8.94 feet.

At the intersection of Pacific Highway with Clayton Street; at the easterly corner, change the grade elevation from 6.00 feet to 6.10 feet; at the northerly corner, change the grade elevation from 5.50 feet to 5.90 feet; at the westerly corner, change the grade elevation from 4.50 feet to 5.85 feet; at the southerly corner, change the grade elevation from 5.00 feet to 6.10 feet.

At the intersection of Pacific Highway with Sutherland Street; at the easterly corner, change the grade elevation from 2.00 feet to 4.65 feet; at the northerly corner, change the grade elevation from 2.00 feet to 4.35 feet; at the westerly corner, change the grade elevation from 1.00 feet to 4.35 feet; at the southerly corner, change the grade elevation from 1.00 feet to 4.65 feet.

At the intersection of Pacific Highway with Noell Street; at the easterly corner, change the grade elevation from 1.00 feet to 3.35 feet; at the northerly corner, change the grade elevation from 1.00 feet to 3.40 feet; at the westerly corner, change the grade elevation from 0.00 feet to 3.45 feet; at the southerly corner, change the grade elevation from 0.00 feet to 3.45 feet; at the southerly corner, change the grade elevation from 0.00 feet to 3.45 feet; at the southerly corner, change the grade elevation from 0.00 feet to 3.45 feet; at the southerly corner, change the grade elevation from 0.00 feet to 3.45 feet.

At a point on the southwesterly line of Pacific Highway, distant 150.00 feet northwesterly from the northwesterly line of Noell Street, change the grade elevation from 0.00 feet to 4.40 feet; at a point on the northeasterly line of Pacific Highway, distant 150.00 feet northwesterly from the northwesterly line of Noell Street, change the grade elevation from 1.00 feet to 4.12 feet.

At the intersection of Pacific Highway with Estudillo Street; at the easterly corner, change the grade elevation from 1.00 feet to 3.75 feet; at the northerly corner, change the grade elevation from 1.00 feet to 3.50 feet; at the westerly corner, change the grade elevation from 0.00 feet to 3.60 feet; at the southerly corner, change the grade elevation from 0.00 feet to 3.90 feet.

At the intersection of Pacific Highway with Wright Street; at the easterly corner, change the grade elevation from 1.00 feet to 2.70 feet; at the northerly corner, change the grade elevation from 1.00 feet to 2.45 feet; at the westerly corner, change the grade elevation from 0.00 feet to 2.40 feet; at the southerly corner, change the grade elevation from 0.00 feet to 2.70 feet.

At the intersection of Pacific Highway with Bandini Street; at the easterly corner, change the grade elevation from 1.00 feet to 1.70 feet; at the northerly corner, change the grade elevation from 1.00 feet to 1.65 feet; at the westerly corner, change the grade elevation from 0.00 feet to 1.60 feet; at the southerly corner, change the grade elevation from 0.00 feet to 1.60 feet.

At a point on the southwesterly line of Pacific Highway, distant 150.00 feet northwesterly from the northwesterly line of Bandini Street, change the grade elevation from 0.00 feet to 1.95 feet; at a point on the northeasterly line of Pacific Highway, distant 150.00 feet northwesterly from the northwesterly line of Bandini Street, change the grade elevation from 1.00 feet to 2.10 feet.

At the intersection of Pacific Highway with Couts Street; at the easterly corner, change the grade elevation from 1.00 feet to 2.40 feet; at the northerly corner, change the grade elevation from 1.00 feet to 2.45 feet; at the westerly corner, change the grade elevation from 0.00 feet to 1.85 feet; at the southerly corner, change the grade elevation from 0.00 feet to 1.60 feet.

At a point on the northeasterly line of Pacific Highway, distant 200.00 feet northwesterly from the northwesterly line of Couts Street, change the grade elevation from 1.00 feet to 1.65 feet; at a point on the northeasterly line of Pacific Highway, distant 75.00 feet northwesterly from the last named point, change the grade elevation from 1.00 feet to 1.48 feet; at a point on the southwesterly line of Pacific Highway, distant 200.00 feet northwesterly from the northwesterly line of Couts Street, change the grade elevation from 0.00 feet to 1.80 feet; at a point on the southwesterly line of Pacific Highway, distant 75.00 feet northwesterly from the last named point, change the grade elevation from 0.00 feet to 1.78 feet.

At the intersection of Pacific Highway with Witherby Street; at the easterly corner, change the grade elevation from 1.00 feet to 1.10 feet; at the northerly corner, change the grade elevation from 1.00 feet to 1.06 feet; at the westerly corner, change the grade elevation from 0.00 feet to 1.18 feet; at the southerly corner, change the grade elevation from 0.00 feet to 1.42 feet.

At a point on the northeasterly line of Pacific Highway, distant 50.00 feet north westerly from the northwesterly line of Witherby Street, change the grade elevation from 1.36 feet to 1.07 feet; at the intersection of the northeasterly line of Pacific Highway with the southerly line of Subway Street, change the grade elevation from 1.29 feet to 1.07 feet: at the intersection of the northeasterly line of Pacific Highway with the northerly line of Subway Street, change the grade elevation from 1.00 feet to 1.10 feet; at a point on the northeasterly line of Pacific Highway, distant 359.08 feet northwesterly from the in tersection of the northeasterly line of Pacific Highway with the northerly line of Subway Street. change the grade elevation from 0.71 feet to 1.80 feet; at the intersection of the northeasterly line of Pacific Highway with the northeasterly prolongation of the southeasterly line of Barnett Avenue, change the grade elevation from 0.69 feet to 2.11 feet. At a point on the southwesterly line of Pacific Highway, distant 50.00 feet north westerly from the northwesterly line of Witherby Street, change the grade elevation from 1.52 feet to 1.07 feet; at a point on the southwesterly line of Pacific Highway, distant 270.00 feet northwesterly from the last named point, change the grade elevation from 1.00 feet to 0.50 feet; at a point on the southwesterly line of Pacific Highway, distant 148.91 feet northwesterly from the last named point, change the grade elevation from 0.84 feet to 0.75 feet; at a point on the southwesterly line of Pacific Highway, distant 169.47 feet northwesterly from the last hamed point, change the grade elevation from 0.65 feet to 0.85 feet; at a point on the southwesterly line of Pacific Highway, distant 70.54 feet northwest erly from the last named point, change the grade elevation from 0.57 feet to 0.98 feet; at the intersection of the southwesterly line of Pacific Highway with the southeasterly line of Barnett Avenue, change the grade elevation from 0.50 feet to 1.10 feet. At the intersection of the southwesterly line of Pacific Highway with the northwesterly line of BarnettAvenue, the grade elevation to remain at 2.36 feet; at the inter-section of the northeasterly line of Pacific Highway with the northeasterly prolongation of the northwesterly line of Barnett Avenue, the grade elevation to remain at 2.45 feet.

29

And the grade of said Pacific Highway between the points hereinbefore mentioned, shall have a uniform ascent and descent; all of said grade elevations to be above the datum line of levels as fixed by Ordinance No. 3950 of the Ordinances of said City.

And the said Council hereby elects to proceed, in making said change of grade, under the provisions of the "Change of Grade Act of 1909."

That the SAN DIEGO SUN, a daily newspaper published and circulated, and of general circulation, in the said City of San Diego be, and it is hereby designated as the newspaper in which this Resolution of Intention shall be published for two days, and the notice of the passage thereof shall be published for six days in the manner and by the persons required by law.

That the Clerk of the said City of San Diego be, and he is hereby directed to post this Resolution of Intention conspicuously for two days on or near the chamber door of the said Council, and to cause the same to be published by two insertions in said daily newspaper in the manner required by law.

That the Director of Public Works of the City of San Diego shall thereupon cause to be conspicuously posted along the street designated in this Resolution of Intention where said change or modification of grade is proposed to be made, at not more than one hundred feet in distance apart, but not less than three in all, notices of the passage of this Reso lution of Intention, in the manner and in the form required by law, and shall also cause a notice similar in substance to be published for six days in said daily newspaper in the manner required by law.

Passed and adopted by the said Council of the said City of San Diego, California, this 17th day of May, 1938, by the following vote, to-wit: YEAS-Councilmen: Crandall, Wansley, Housh and Siebert NAYS-Councilmen: None

ABSENT-Councilmen: Fish, Stannard and Mayor Benbough

ATTEST: ADDISON E. HOUSH

Vice Mayor of the City of San Diego, California. FRED W. SICK

(SEAL)

Acting City Clerk of the City of San Diego, California By CLARK M. FOOTE, JR

Deputy.

I HEREBY CERTIFY that the above and foregoing resolution was passed by the Council of the said City of San Diego, at the time and by the vote, above stated. FRED W. SICK

(SEAL)

Acting City Clerk of the City of San Diego, California By CLARK M. FOOTE, JR

Deputy.

RESOLUTION OF INTENTION NO. 67584 PACIFIC HIGHWAY

RESOLVED that it is the intention of the Council of the City of San Diego, California, to change the grade of PACIFIC HIGHWAY, between the north line of Market Street and the westerly prolongation of the north line of Market Street, and the northwesterly line of Laurel Street and the southwesterly prolongation of the northwesterly line of Laurel Street in said City, as follows, to-wit:

At the intersection of the east line of Pacific Highway with the north line of Market Street, change the grade elevation from 3.40 feet to 2.80 feet; at the intersection of the west line of Pacific Highway with the westerly prolongation of the north line of Mar ket Street, change the grade elevation from 3.40 feet to 3.10 feet; at a point on the east line of Pacific Highway, distant 150.00 feet north of the intersection of the east line of Pacific Highway with the north line of Market Street, change the grade elevation from 4.10 feet to 3.05 feet; at a point on the west line of Pacific Highway at right angles to the east line of said highway from the last named point, change the grade elevation from 3.70 feet to 3.38 feet.

At the intersection of the east line of Pacific Highway with the south line of G Street, change the grade elevation from 3.40 feet to 3.30 feet; at the intersection of the west line of Pacific Highway with the westerly prolongation of the south line of G Street, change the grade elevation from 4.00 feet to 3.65 feet; at the intersection of the west line of Pacific Highway with the westerly prolongation of the north line of G Street, change the grade elevation from 4.00 feet to 3.85 feet; at the intersection of the east line of Pacific Highway with the north line of G Street, the grade elevation to remain at 3.40 feet;

At a point on the east line of Pacific Highway, distant 150.00 feet north of the intersection of the east line of Pacific Highway with the north line of G Street, change the grade elevation from 4.25 feet to 3.65 feet; at a point on the west line of Pacific Highway at right angles to the east line of said highway from the last named point, change the grade elevation from 4.25 feet to 4.20 feet.

At the intersection of the east line of Pacific Highway with the south line of F Street, change the grade elevation from 3.75 feet to 3.90 feet; at the intersection of the west line of Pacific Highway with the south line of F Street, change the grade elevation from 4.00 feet to 4.55 feet; at the intersection of the west line of Pacific Highway with the north line of F Street, change the grade elevation from 4.50 feet to 4.91 feet; at the intersection of the east line of Pacific Highway with the north line of F Street, the grade elevation to remain at 4.00 feet. At a point on the east line of Pacific Highway, distant 150.00 feet horth of the intersection of the east line of Pacific Highway with the north line of F Street, change the grade elevation from 4.50 feet to 4.35 feet; at a point on the west line of Pacific Highway at right angles to the east line of said highway from the last named point, change the grade elevation from 4.75 feet to 5.22 feet. At the intersection of the east line of Pacific Highway with the south line of E Street, change the grade elevation from 5.00 feet to 4.70 feet; at the intersection of the west line of Pacific Highway with the westerly prolongation of the south line of E Street, change the grade elevation from 5.00 feet to 5.54 feet; at the intersection of the west line of Pacific Highway with the westerly prolongation of the north line of E Street, the grade elevation to remain at 5.00 feet; at the intersection of the east line of Pacific Highway with the north line of E Street, change the grade elevation from 5.00 feet to 4.80 feet.

30

At a point on the east line of Pacific Highway, distant 150.00 feet north of the intersection of the east line of Pacific Highway with the north line of E Street, change the grade elevation from 4.55 feet to 4.38 feet; at a point on the west line of Pacific Highway at right angles to the east line of said highway from the last named point, change the grade elevation from 4.55 feet to 4.65 feet.

At the intersection of Pacific Highway with Broadway, at the southeasterly corner, change the grade elevation from 4.10 feet to 3.95 feet; at the southwesterly corner, change the grade elevation from 4.10 feet to 4.30 feet; at the northwesterly corner, change the grade elevation from 4.10 feet to 4.20 feet; at the northeasterly corner, change the grade elevation from 3.40 feet to 4.50 feet.

At a point on the east line of Pacific Highway, distant 50.00 feet north of the intersection of the east line of Pacific Highway with the north line of Broadway, change the grade elevation from 3.66 feet to 5.00 feet; at a point on the east line of Pacific Highway distant 10.00 feet north of the last named point, change the grade elevation from 3.71 feet to 5.00 feet; at a point on the east line of Pacific Highway, distant 75.00 feet north of the last named point, change the grade elevation from 4.10 feet to 4.82 feet; at a point on the east line of Pacific Highway, distant 135.00 feet north of the last named point, change the grade elevation from 4.10 feet to 4.49 feet; at a point on the east line of Paci fic Highway, distant 80.00 feet north from the last named point, change the grade elevation from 4.10 feet to 4.29 feet; at a point on the east line of Pacific Highway, distant 59.00 feet north from the last named point, change the grade elevation from 4.10 feet to 4.14 feet; at a point on the east line of Pacific Highway, distant 91.00 feet north from the last name point, change the grade elevation from 4.10 feet to 4.46 feet; at a point on the east line of Pacific Highway, distant 150.00 feet north from the last named point, change the grade elevation from 3.40 feet to 5.00 feet; at a point on the east line of Pacific Highway, distant 80.00 feetmorth from the last named point, change the grade elevation from 3.40 feet to 5.00 feet; at a point on the east line of Pacific Highway, distant 150.00 feet north from the last named point, change the grade elevation from 4.10 feet to 4.00 feet; at the intersection of the east line of Pacific Highway with the south line of A Street, the grade elevation to remain at 3.00 feet.

At a point on the west line of Pacific Highway', distant 50.00 feet north from the interesection of the west line of Pacific Highway with the north line of Broadway, change the grade elevation from 4.14 feet to 4.80 feet; at a point on the west line of Pacific Highway, distant 10.00 feet north from the last named point, change the grade elevation from 4.15 feet to 4.80 feet; at a point on the west line of Pacific Highway, distant 75.00 feet north from the last named point, change the grade elevation from 4.20 feet to 4.53 feet; at a point on the west line of Pacific Highway, distant 135.00 feet north from the last named point, change the grade elevation from 4.25 feet to 4.04 feet; at a point on the west line of Pacific Highway, distant 80.00 feet north from the last named point, change the grade elevation from 4.30 feet to 3.75 feet; at a point on the west line of Pacific Highway, distant 59.00 feet north from the last named point, change the grade elevation from 4.38 feet to 3.52 feet; at a point on the west line of Pacific Highway, distant 91.00 feet north from the last named point, change the grade elevation from 4.50 feet to 3.89 feet; at a point on the west line of Pacific Highway distant 99.40 feet north from the last named point, change the grade elevation from 3.77 feet to 4.30 feet; at a point on the westerly line of Pacific Highway, distant 49.90 feet northerly from the last named point, change the grade elevation from 3.40 feet to 4.50 feet; at a point on the westerly line of Pacific Highway, distant 80.11 feet northerly from the last named point, change the grade elevation from 3.40 feet to 4.50 feet; at a point on the westerly line of Pacific Highway, distant 150.21 feet northerly from the last named point, change the grade elevation from 4.10 feet to 3.95 feet; at the intersection of the westerly line of Pacific Highway with the westerly prolongation of the south line of A Street, change the grade elevation from 3.50 feet to 3.40 feet.

At the intersection of the west line of Pacific Highway with the westerly prolongation of the north line of A Street, change the grade elevation from 3.50 feet to 3.20 feet; at the intersection of the east line of Pacific Highway with the north line of A Street, change the grade elevation from 3.00 feet to 2.80 feet; at a point on the east line of Pacific Highway, distant 150.00 feet north from the intersection of the east line of Pacific Highway with the north line of A Street, change the grade elevation 3.38 feet to 3.50 feet; at a point on the west line of Pacific Highway, distant 150.00 feet north from the intersection of the west line of Pacific Highway with the westerly prolongation of the north line of A Street, change the grade elevation from 3.75 feet to 3.90 feet.

At the intersection of the west line of Pacific Highway with the westerly prolongation of the south line of Ash Street, change the grade elevation from 4.00 feet to 4.60 feet; at the intersection of the east line of Pacific Highway with the south line of Ash Street, change the grade elevation from 3.75 feet to 4.20 feet; at the intersection of the east line of Pacific Highway with the north line of Ash Street, change the grade elevation from 4.00 feet to 4.40 feet; at the intersection of the west line of Pacific Highway with the westerly prolongation of the north line of Ash Street, change the grade elevation from 4.50 feet to 4.90 feet.

At a point on the west line of Pacific Highway, distant 150.00 feet north from the intersection of the west line of Pacific Highway with the westerly prolongation of the north line of Ash Street, change the grade elevation from 4.75 feet to 5.20 feet; at a point on the east line of Pacific Highway distant 150.00 feet north from the intersection of the east line of Pacific Highway with the north line of Ash Street, change the grade elevation from 4.38 feet to 4.65 feet.

At the intersection of the east line of Pacific Highway with the south line of Beech Street, change the grade elevation from 4.75 feet to 4.90 feet; at the intersection of the west line of Pacific Highway with the westerly prolongation of the south line of Beech Street, change the grade elevation from 5.00 feet to 5.50 feet; at the intersection of the west line of Pacific Highway with the westerly prolongation of the north line of Beech Street, change the grade elevation from 5.50 feet to 5.70 feet; at the intersection 31

of the east line of Pacific Highway with the north line of Beech Street, change the grade elevation from 5.00 feet to 5.10 feet.

At a point on the east line of Pacific Highway, distant 150.00 feet north from the intersection of the east line of Pacific Highway with the north line of Beech Street, change the grade elevation from 6.00 feet to 5.35 feet; at a point on the east line of Pacific Highway, distant 94.44 feet north from the last named point, change the grade elevation from 5.68 feet to 5.50 feet; at a point on the west line of Pacific Highway, distant 150.00 feet north from the intersection of the west line of Pacific Highway with the westerly prolongation of the north line of Beech Street, change the grade elevation from 6.25 f feet to 5.27 feet; at a point on the west line of Pacific Highway, distant 94.44 feet north from the last named point, change the grade elevation from 5.93 feet to 5.00 feet.

At the intersection of the west line of Pacific Highway with the westerly prolongation of the south line of Cedar Street, change the grade elevation from 5.75 feet to 4.84 feet; at the intersection of the east line of Pacific Highway with the south line of Cedar Street, change the grade elevation from 5.50 feet to 5.32 feet; at the intersection of the easterly line of Pacific Highway with the north line of Cedar Street, change the grade elee vation from 5.00 feet to 5.06 feet; at the intersection of the westerly line of Pacific Highway with the westerly prolongation of the north line of Cedar Street, change the grade elevation from 5.50 feet to 4.62 feet.

At a point on the westerly line of Pacific Highway, distant 202.00 feet northerly from the intersection of the westerly line of Pacific Highway with the westerly prolongation of the north line of Cedar Street, change the grade elevation from 4.75 feet to 4.06 feet; at a point on the easterly line of Pacific Highway, distant 210.00 feet northerly from the intersection of the easterly line of Pacific Highway with the north line of Cedar Street, change the grade elevation from 4.25 feet to 4.38 feet.

At the intersection of the easterly line of Pacific Highway with the southerly line of Elm Street, change the grade elevation from 3.50 feet to 3.70 feet; at the intersection of the westerly line of Pacific Highway with the westerly prolongation of the south-

erly line of Elm Street, change the grade elevation from 4.00 feet to 3.50 feet; at the intersection of the westerly line of Pacific Highway with the westerly prolongation of the northerly line of Elm Street, change the grade elevation from 4.00 feet to 3.50 feet; at the intersection of the easterly line of Pacific Highway with the northerly line of Elm Street, change the grade elevation from 3.50 feet to 3.70 feet.

At a point on the easterly line of Pacific Highway, distant 210.00 feet northerly from the intersection of the easterly line of Pacific Highway with the northerly line of Elm Street, change the grade elevation from 4.20 feet to 4.95 feet; at a point on the westerly line of Pacific Highway, distant 202.00 feet northerly from the intersection of the westerly line of Pacific Highway with the westerly prolongation of the northerly line of Elm Street, the grade elevation to remain at 4.62 feet.

At the intersection of the westerly line of Pacific Highway with the southwesterly prolongation of the southeasterly line of Grape Street, change the grade elevation from 3.75 feet to 5.70 feet; at the intersection of the easterly line of Pacific Highway with the southeasterly line of Grape Street, change the grade elevation from 3.40 feet to 6.20 feet; at the intersection of the northeasterly line of Pacific Highway with the northwesterly line of Grape Street, change the grade elevation from 3.40 feet to 6.50 feet; at the intersection of the southwesterly line of Pacific Highway with the southwesterly prolongation of the northwesterly line of Grape Street, change the grade elevation from 4.00 feet to 6.00 feet.

At the intersection of the southwesterly line of Pacific Highway with the south-westerly prolongation of the southeasterly line of Hawthorn Street, change the grade elevation from 5.00 feet to 8.10 feet; at the intersection of the northeasterly line of Pacific Highway with the southeasterly line of Hawthorn Street, change the grade elevation from 4.50 feet to 8.90 feet; at the intersection of the northeasterly line of Pacific Highway with the northwesterly line of Hawthorn Street, change the grade elevation from 4.75 feet to 9,20 feet; at the intersection of the southwesterly line of Pacific Highway with the southwesterly prolongation of the northwesterly line of Hawthorn Street, change the grade elevation from 5.25 feet to 8.30 feet.

At the intersection of the southwesterly line of Pacific Highway with the south-westerly prolongation of the southeasterly line of Ivy Street, change the grade elevation from 6.50 feet to 9.10 feet; at the intersection of the northeasterly line of Pacific Highway with the southeasterly line of Ivy Street, change the grade elevation from 6.00 feet to 10.00 feet; at the intersection of the northeasterly line of Pacific Highway with the north westerly line of Ivy Street, change the grade elevation from 6.00 feet to 10.20 feet; at the intersection of the southwesterly line of Pacific Highway with the southwesterly prolonga-tion of the northwesterly line of Ivy Street, change the grade elevation from 6.50 feet to 9.30 feet.

At a point on the southwesterly line of Pacific Highway, distant 60.00 feet north westerly from the intersection of the southwesterly line of Pacific Highway with the southwesterly prolongation of the northwesterly line of Ivy Street, change the grade elevation from 6.32 feet to 9.48 feet; at a point on the southwesterly line of Pacific Highway, distant 40.00 feet northwesterly from the last named point, change the grade elevation from 6.20 feet to 9.54 feet; at a point on the southwesterly line of Pacific Highway, distant 40.00 feet northwesterly from the last named point, change the grade elevation from 6.08 feet to 9.48 feet.

At a point on the northeasterly line of Pacific Highway, distant 60.00 feet north westerly from the intersection of the northeasterly line of Pacific Highway with the northwesterly line of Ivy Street, change the grade elevation from 5.80 feet to 10.38 feet; at a point on the northeasterly line of Pacific Highway, distant 40.00 feet northwesterly from the last named point, change the grade elevation from 5.67 feet to 10.44 feet; at a point on the northeasterly line of Pacific Highway, distant 40.00 feet northwesterly from the last named point, change the grade elevation from 5.54 feet to 10.38 feet.

At the intersection of the northeasterly line of Pacific Highway with the southeasterly line of Juniper Street, change the grade elevation from 5.00 feet to 9.90 feet; at the intersection of the southwesterly line of Pacific Highway with the southwesterly prolongation of the southeasterly line of Juniper Street, change the grade elevation from 5.50 feet to 9.00 feet; at the intersection of the southwesterly line of Pacific Highway with the southwesterly prolongation of the northwesterly line of Juniper Street, change the grade elevation from 5.00 feet to 9.00 feet; at the intersection of the northeasterly line of Pacific Highway with the northwesterly line of Juniper Street, change the grade elevation from 4.50 feet to 9.80 feet.

At a point on the northeasterly line of Pacific Highway, distant 175.00 feet north westerly from the intersection of the northeasterly line of Pacific Highway with the northwesterly line of Juniper Street, change the grade elevation from 3.50 feet to 8.96 feet; at a point on the northeasterly line of Pacific Highway, distant 125.00 feet northwesterly from the last named point, change the grade elevation from 4.12 feet to 8.35 feet; at a point on the northeasterly line of Pacific Highway, distant 80.00 feet northwesterly from the last named point, change the grade elevation from 4.51 feet to 7.97 feet; at a point on the northeasterly line of Pacific Highway, distant 138.12 feet northwesterly from the last named point, change the grade elevation from 5.20 feet to 7330 feet.

At a point on the southwesterly line of Pacific Highway, distant 175.00 feet north westerly from the intersection of the southwesterly line of Pacific Highway with the southwesterly prolongation of the northwesterly line of Juniper Street, change the grade elevation from 4.00 feet to 8.19 feet; at a point on the southwesterly line of Pacific Highway, distant 125.00 feet northwesterly from the last named point, change the grade elevation from 4.37 feet to 7.61 feet; at a point on the southwesterly line of Pacific Highway, distant 80.00 feet northwesterly from the last named point, change the grade elevation from 4.61 feet to 7.24 feet; at a point on the southwesterly line of Pacific Highway, distant 138.17 feet northwesterly from the last named point, change the grade elevation from 5.02 feet to 6.60 feet.

At the intersection of the southwesterly line of Pacific Highway with the south-westerly prolongation of the southeasterly line of Laurel Street, change the grade elevation from 5.50 feet to 7.40 feet; at the intersection of the northeasterly line of Pacific Highway with the southeasterly line of Laurel Street, change the grade elevation from 6.00 feet to 8.10 feet; at the intersection of the northeasterly line of Pacific Highway with the northwesterly line of Laurel Street, change the grade elevation from 6.50 feet to 8.80 feet; at the intersection of the southwesterly line of Pacific Highway with the southwest-erly prolongation of the northwesterly line of Laurel Street, change the grade elevation from 6.00 feet to 7.80 feet.

And the grade of said Pacific Highway, between the points hereinbefore mentioned, shall have a uniform ascent and descent; all of said grade elevations to be above the datum line of levels as fixed by Ordinance No. 3950 of the Ordinances of said City.

And the said Council hereby elects to proceed, in making said change of grade under the provisions of the "Change of Grade Act of 1909."

That the SAN DIEGO SUN, a daily newspaper published and circulated, and of general circulation, in the said City of San Diego, be, and it is hereby designated as the newspaper in which this Resolution of Intention shall be published for two days, and the notice of the passage thereof shall be published for six days in the manner and by the persons required by law.

That the Clerk of the said City of San Diego be, and he is hereby directed to post this Resolution of Intention conspicuously for two days on or near the chamber door of the said Council, and to cause the same to be published by two insertions in said daily newspaper in the manner required by law. That the Director of Public Works of the City of San Diego shall thereupon cause to be conspicuously posted along the street designated in this Resolution of Intention where said change or modification of grade is proposed to be made, at not more than one hundred feet in distance apart, but not less than three in all, notices of the passage of this Reso lution of Intention, in the manner and in the form required by law, and shall also cause a notice similar in substance to be published for six days in said daily newspaper in the manner required by law. Passed and adopted by the said Council of the said City of San Diego, California, this 17th day of May, 1938, by the following vote, to-wit: YEAS-Councilmen: Crandall, Wansley, Housh and Siebert NAYS-Councilmen: None ABSENT-Councilmen: Fish, Stannard and Mayor Benbough ATTEST: ADDISON E. HOUSH Vice Mayor of the City of San Diego, California. FRED W. SICK (SEAL) Acting City Clerk of the City of San Diego, California. By CLARK M. FOOTE, JR Deputy. I HEREBY CERTIFY that the above and foregoing resolution was passed by the Council of the said ^City of San Diego, at the time and by the vote, above stated. FRED W. SICK (SEAL) Acting City Clerk of the City of San Diego, California By CLARK M. FOOTE, JR Deputy. RESOLUTION NO. 67585 SPECIAL ASSESSMENT PROCEEDINGS FOR THE IMPROVEMENT OF A PORTION OF ALLEY IN BLOCK 4, WILSHIRE PLACE. WHEREAS, this Council did by its Resolution No. 67312, do and determine all the things required by Sections 2 and 13 of the "Special Assessment Investigation, Limitation and Majority Protest Act of 1931"; and WHEREAS, the owners of more than fifteen per cent of the area of the proposed assessment district, as described in said Resolution No. 67312, did by their return post cards demand the investigation provided for by said Act, NOW, THEREFORE, BE IT RESOLVED By this Council that it be, and it is hereby determined that the owners of more than fifteen per cent of the area of said assessment district by their return post cards did demand the making of the investigation as provided by said Act. BE IT FURTHER RESOLVED, that the City Engineer of said City be, and he is hereby authorized and directed to prepare a written report upon the proposed improvement of the ALLEY IN BLOCK 4, WILSHIRE PLACE, between the north line of El Cajon Boulevard and the south line of Meade Avenue, in the City of San Diego, California, which report shall contain, in addition to the matters mentioned in Section 2 of said Act, the following informantion, towit: A. Map, plat or diagram showing: 1. The nature, location and extent of the improvement. 2. Each separate lot or parcel of land to be assessed. B. The total estimated improvement cost: 1. Incidental expenses to be separately shown. 2. Cost of each class of construction must be separately shown. C. Assessed value as per latest equalized County Assessment Roll. 1. Of each parcel to be assessed. 2. The total assessed value of all lands to be assessed. D. The total assessed value of improvements within the district. E. Total true value of all lands to be assessed, determined as per Section 2 of said Act. F. The true value of each parcel of the lands to be assessed. G. The per parcel, and the total outstanding special assessments (exclusive of interest and penalties); showing: 1. Direct special assessments (as under 1911 Street Act). 2. Unpaid, levied advalorem special assessments. H. Unlevied advalorem special assessments which will be levied upon each parcel of land to be assessed to pay principal of bonds thereforore issued. 1. Estimated on each parcel of land to be assessed. 2. Total estimated amount of such special assessments upon all the lands to be assessed. Said estimates to be proportioned according to the assessed value on said last equalized assessment roll, and also proportioned according to zones (if any), and the percentages of such zones. I. Estimated direct and advalorem special assessments in all proceedings in which a resolution ordering work has been adopted, but assessment unlevied, showing: 1. Such estimates against each parcel of land to be assessed. 2. Total upon all the parcels of land to be assessed. The advalorem assessments to be computed in the manner provided in paragraph (i) of Section 3 of said Limitation Act. J. Estimated assessments to be levied in this proceeding as follows: 1. Estimated assessments upon each parcel of land to be assessed. 2. Total assessment to be levied upon all the lands to be assessed. K. Serial bonds to be issued to represent assessments of \$25.00 or over. 1. Number of years to run. 2. Actual rate of interest. The full report to be made in conformity with the provisions of the "Special Assessment Investigation, Limitation and Majority Protest Act of 1931", and particularly with Section 3 thereof, and delivered to the Council. Passed and adopted by the said Council of the said City of San Diego, California, this 17th day of May, 1938, by the following vote, to-wit: YEAS-Councilmen: Crandall, Wansley, Housh and Siebert NAYS-Councilmen: None ABSENT-Councidmen: Fish, Stannard and Mayor Benbough ATTEST: ADDISON E. HOUSH Vice Mayor of the City of San Diego, California. FRED W. SICK, Cott Acting City Clerk of the City of San Diego, California. (SEAL) By CLARK M. FOOTE, JR Deputy.

<u>33</u>

I HEREBY CERTIFY that the above and foregoing Resolution was passed by the Council of the said City of San Diego, at the time and by the vote, above stated. FRED W. SICK

(SEAL)

Acting City Clerk of the City of San Diego, California By CLARK M. FOOTE, JR

Deputy.

RESOLUTION NO. 67586

BE IT RESOLVED by the Council of the City of San Diego, as follows: The City Auditor is hereby authorized and directed to transfer the sum of One Hun dred Seventy-five & OO/100 Dollars (\$175.00) from Maintenance & Support, Account No. 311, Police Department, to Outlay, Account No. 551, Police Department. APPROVED MAY 12 1938 R.W.FLACK, City Manager. May 13, 1938. Approved as to funds available G.F.WATERBURY, City Auditor and Comptroller.

RESOLUTION NO. 67587

BE IT RESOLVED by the Council of the City of San Diego, as follows:

That the deed of F.A.Fares, Helen Fares and Margaret Fares, executed in favor of the City of San Diego, bearing date May 5, 1938, conveying to said City an easement and right of way for sewer purposes through, along and across the south 4 feet of Lot 5, Fractional Block 7, Sherman Addition, according to map thereof No. 856 filed in the Office of t the County Recorder of San Diego County, California, February 18, 1899, be, and the same is hereby accepted on the conditions therein expressed;

And the City Clerk of said City is hereby authorized and directed to file the said deed of record in the office of the County Recorder of San Diego County, California, togeth er with a certified copy of this resolution.

RESOLUTION NO. 67588

BE IT RESOLVED by the Council of the City of San Diego, as follows: That the deed of Joseph Zehner, Jane Greenfield, John T. Sparks and Patricia Sparks, executed in favor of the City of San Diego, bearing date May 13, 1938, conveying to said City an easement and right of way for sewer purposes through, along and across a portion of Lots 14, 15 and 16, Block 201, of City Heights, according to Amended Map thereof No 1007, filed in the office of the County Recorder of San Diego County, California, October 3, 1906, be, and the same is hereby accepted on the conditions therein expressed;

And the City Clerk of said City is hereby authorized and directed to file the said deed of record in the office of the County Recorder of San Diego County, California, together with a certified copy of this resolution.

RESOLUTION NO. 67589

BE IT RESOLVED by the Council of the City of San Diego, as follows:

That the deed of Joseph Filippi, Carmel Filippi and B.J.Filippi, executed in favor of the City of San Diego, bearing date May 12, 1938, conveying to said City an easement and right of way for sewer purposes through, along and across Lots 1 and 2, Block 179, of the Subdivision of Pueblo Lot 1156, commonly known as Manasse and Schiller's Addition, according to Map thereof No. 209 filed in the office of the County Recorder of San Diego County, California, July 11, 1870, be, and the same is hereby accepted on the conditions therein expressed;

And the City Clerk of said City is hereby authorized and directed to file the said deed of record in the office of the County Recorder of San Diego County, California, togeth er with a certified copy of this resolution.

RESOLUTION NO. 67590

BE IT RESOLVED by the Council of the City of San Diego, as follows:

That the deed of Walter S. Kieber, Edith Osenton Lieber, Gordon K. Hazeltine and L. Rae Hazeltine, La Jolla Federal Savings and Loan Association, Union Trust Company of San Diego, Security Trust & Savings Bank of San Diego and La Jolla Federal Savings and Loan Association, executed in favor of the City of San Diego, bearing date December 4, 1937, con veying to said City an easement and right of way for street purposes through, along and ae cross a portion of Center Addition to La Jolla Park, according to Map thereof No. 915, filed in the office of the County Recorder of San Diego County, including portions of said Outlook Drive, Pepita Street, Mar Avenue, the Alley in Block 12 and the Alley in Block 5, be, and the same is hereby accepted on the conditions therein expressed; and the lands therein conveyed are hereby set aside and dedicated to the public use as and for public streets; and the lands therein particularly described as Parcel 1 are hereby named OUTLOOK DRIVE; and the lands therein particularly described as Parcel 2 are hereby hamed MAR AVENUE; and the lands

34

therein particularly described as Parcel 3 are hereby named MIRAMAR AVENUE.

And the City Clerk of said City is hereby authorized and directed to file the said deed of record in the office of the County Recorder of San Diego County, California, together with a certified copy of this resolution.

RESOLUTION NO. 67591

BE IT RESOLVED by the Council of the City of San Diego, as follows:

That the deed of Herman H. Remple and Frances L. Remple, executed in favor of The City of San Diego, bearing date May 12, 1938, conveying to said City an easement and right of way for sewer purposes through, along and across the north 6.00 feet of Lot 32, Block 2, Cullen's Westland Terrace, according to Map thereof No. 1052-1/2, filed in the office of the County Recorder of San Diego County, California, be, and the same is hereby accepted on the conditions therein expressed;

And the City Clerk of said City is hereby authorized and directed to file the said deed of record in the office of the County Recorder of San Diego County, California, together with a certified copy of this resolution.

RESOLUTION NO. 67592

BE IT RESOLVED by the Council of the City of San Diego, as follows:

That, providing easements are given for two short sewer laterals in the portion of street to be closed, the petition for closing Lark Street, between a line 125 feet north of the north line of Montecito Way and the center line of the former Hunter Street, is hereby granted.

The City Engineer is hereby authorized and directed to furnish a description of the lands to be closed, and a description of the district of lands to be assessed for this proposed closing.

BE IT RESOLVED by the Council of the City of San Diego, as follows:

That, providing the owner of the adjacent lot agrees in writing never to build a structure closer than six feet of the proposed building, permission is hereby granted to Mrs. B.A.Gildea and Earl G. Gildea, 7745 Girard Street, to erect an addition to a residence in Zone C, with a side yard of six inches, with a rear yard of 15 feet and with a lot coverage of 50 per cent; on Lot 9, Block 29, La Jolla Park.

That a variance to the restrictions of Section 8a of Ordinance No. 8924, as amended, of the Ordinances of the City of San Diego, California, be and it is hereby granted, in so far as said restrictions relate to the property mentioned above.

RESOLUTION NO. 67594

BE IT RESOLVED by the Council of the City of San Diego, as follows:

That Document No. 307916, a petition of Residents for locating a channel for Chollas Creek, between Imperial Avenue and Ocean View Boulevard, is hereby referred to the City Engineer with instructions to locate the channel and, regarding the right of way, contact the owners and ascertain if they will grant an easement to the City without cost flor said channel.

RESOLUTION NO. 67595

BE IT RESOLVED by the Council of the City of San Diego, as follows:

That permission be, and it is hereby granted to Antonio Francisco and M.G.Francisco, 2945 Dickens Street, to construct a second single family dewlling on the SW¹/₂ of Lots 4,5 and ... 6, Block 21, Roseville, in Zone R-1.

Their request for a setback suspension on the Byron Street facing of these lots is hereby denied.

A variance to the restrictions of Ordinance No. 32 N.S., of the ordinances of the City of San Diego, California, be and it is hereby granted, in so far as said restrictions relate to the property mentioned above.

RESOLUTION NO. 67596

BE IT RESOLVED by the Council of the City of San Diego, as follows:

That permission be, and it is hereby granted to Dr. F.D. Ullrich, 7788 Lookout Drive, to erect a garage to the front property line on Lot 15, La Jolla Hills, His request to build said garage with a side yard of one foot and six inches on this property is hereby denied.

That the provisions of Ordinance No. 12321, of the Ordinances of the City of San Diego, California, be and they are hereby suspended, in so far as they relate to the property mentioned above.

RESOLUTION NO. 67597

BE IT RESOLVED by the Council of the City of San Diego, as follows:

That permission be, and it is hereby granted to W.T.Crower, 1946 Moore Street, to construct and operate a 13-unit auto trailer camp in the 3800 Block on Ingraham Street on a portion of Pueblo Lot 243, near the intersection of West Point Loma Boulevard, subject to the following conditions:

(1) That each trailer site shall contain at least 600 sq.ft.

(2) That landscaping shall be installed and maintained in accordance with a plan submitted to the Planning Commission.

(3) That the camp shall be subject to any additional regulations contained in the proposed ordinance on Trailer Camps now pending; if and when it is adopted by the City Council.

RESOLUTION NO. 67598

BE IT RESOLVED by the Council of the City of San Diego, as follows:

That permission be, and it is hereby granted to Mercy Hospital of San Diego, by Nicholas J. Martin, Attorney, to erect and operate a Rest Home for aged and Sanitarium in Zone R-1, on Pueblo Lot 267 and unnumbered Pueblo Lot of approximately ten acres adjoining said Pueblo Lot 267 on the west, in Tecolote Valley.

That a variance to the restrictions of Ordinance No. 85, N.S. of the Ordinances of the City of San Diego, California, be and it is hereby granted, in so far as said restrictions relate to the property mentioned above.

RESOLUTION NO. 67599

BE IT RESOLVED by the Council of the City of San Diego, as follows:

35

That the matter of the annual check up by the Planning Commission on requirements of landscaping etc. in connection with auto trailer camps, be and it is hereby referred to the Planning Commission; as stipulated in the permits.

RESOLUTION NO. 67600

BE IT RESOLVED by the Council of the City of San Diego, as follows:

That the Acting City Clerk be, and he is hereby authorized and directed to strike out the provisions for the Director of Public Health from the proposed ordinance establishing a schedule of compensation for certain officers and employees of the Unclassified Service for the Fiscal Year 1938-1939.

RESOLUTION NO. 67601

BE IT RESOLVED by the Council of the City of San Diego, as follows:

That the City Attorney is hereby authorized and directed to draft an ordinance in settlement of the judgment in favor of George Washington, plaintiff, vs. The City of San Diego and H.?R.Woodward, defendants, in the sum of \$50.80, together with costs in the sum of \$9.50, making a total of \$60.30; as recommended by the legal department under Document No. 307964.

RESOLUTION NO. 67602

BE IT RESOLVED by the Council of the City of San Diego, as follows:

That the Manager's reply to Document N. 307973 is hereby adopted as the Council's reply to said Document. This communication is from San Diego Aerie No. 244, Eagles Convention Committee, requesting special permits, concessions and provileges during the first half of June, 1938.

BE IT RESOLVED by the Council of the City of San Diego, as follows: That the Acting City Clerk is hereby authorized to notify the Southeastern Chamber of Commerce that the City will assist with such street decorations as it is able to furnish, but is not in a position to make any appropriation toward the expense of a Pier Celebration to be held on June 17th and 18th in the Logan Heights section.

R, E S O L U T. I O N NO. 67604

BE IT RESOLVED by the Council of the City of San Diego, as follows: That the claim of the California Theatre, filed on May 2nd, 1938, against the City of San Diego, in the amount of \$54.99; said amount claimed to be due on account of damage to a Neon sign caused by a City truck; be and said claim is hereby denied.

R E S O L U T I O N, NO. 67605

WHEREAS, pursuant to the due and proper publication of notice inviting bids for completing the construction and the finishing of the San Diego City and County Administration Building, Civic Center, San Diego, California, nine (9) sealed bids were filed in the office of the City Clerk prior to ten o'clock A.M., May 10, 1938, as required by said notice; and

WHEREAS, at the hour of ten o'clock A.M. on said day the City Council convened in regular meeting, at which meeting a majority of the members of the Board of Supervisors of San Diego County were present, said bids were opened and publicly read, to-wit: The bids of Chas. L. Hoskins, M.H.Golden, H.Mayson, Ford J. Twaits, B.O.Larsen, J.K.Thomas, Weymouth-Crowell Co., Hunt & Curry and Theo A. Beyer Corpl; and thereupon referred to the Building Committee of the City and County, the Architects in charge of the project, and to the City Attorney and District Attorney for checking and recommendation; NOW, THEREFORE,

BE IT RESOLVED by the Council of the City of San Diego, as follows:

That the bid submitted by Chas. L. Hoskins for completing the construction and the finishing of the San Diego City and County Administration Building, Civic Center, San Diego, California, filed with the City Clerk and bearing Document No. 307938, be, and the same is hereby declared the lowest bid received, and that the said Chas. L. Hoskins is the lowest, responsible and reliable bidder.

BE IT FURTHER RESOLVED, that this Council hereby rejects all bids received for doing said work, except that next herein mentioned, and hereby awards the contract for the performance of the said work to the lowest, responsible and reliable bidder, to-wit; Chas. L. Hoskins, at the prices named in his bid for doing said work, which bid is on file in the office of the City Clerk of the City of San Diego, and bears Document No. 307938, and which said prices are as follows:

| #1 | BASIC BID, | \$313,881.00 | |
|-----|---|--------------|--|
| #2 | SEGREGATED BID for finished flooring - asphalt tile, | 14,000;00 | |
| #3 | BASIC BID, SEGREGATED BID for finished flooring - asphalt tile, SEGREGATED BID for finished flooring, air-pad sheet | | |
| | rubber in Council and Supervisors' Chambers, | 800.00 | |
| #4 | SEGREGATED BID for Venetian blinds, | 4,600.00 | |
| #5 | SEGREGATED BID for Venetian blinds, SEGREGATED BID for flood lighting, ALTERNATE BID, substituting Acoustic Plaster for | 8,404.00 | |
| #8 | ALTERNATE BID, substituting Acoustic Plaster for | · | |
| | Hardwall Plaster on ceilings, | 4,300.00 | |
| #9 | ALTERNATE BID for making, finishing and installing | | |
| | woodwork in Council and Supervisors' Chambers, | 200.00 | |
| #10 | ALTERNATE BID for making, finishing and installing | | |
| | sectional partitions. | 2,000.00 | |

TOTAL,

\$348,185.00

BE IT FURTHER RESOLVED that a majority of the members of this Council be, and they are hereby authorized to execute for and on behalf of the City of San Diego the contract with the said Chas. L. Hoskins for the doing of said work, upon the execution by the said Chas. L. Hoskins for said contract, and upon the execution, delivery, filing and approval of the bonds required thereunder; duplicate originals of which said contract are on file in the office of the City Clerk of the City of San Diego and the office of the Clerk of the Board of Supervisors of the County of San Diego.

BE IT FURTHER RESOLVED that this resolution shall be null and void, and of no force and effect, unless and until the Board of Supervisors of the County of San Diego shall have passed and adopted a resolution identical in substance and effect. Approved as to form by: H.B.DANIEL

CERTIFICATE OF AUDITOR AND COMPTROLLER. I HEREBY CERTIFY that the indebtedness and obligation to be incurred by the contract for completing the construction and the finish ing of the San Diego City and County Administration Building on the Civic Center site, authorized to be awarded jointly by the City and the County of San Diego by Resolution No.67605, passed by the Council of the City of San Diego May 17, 1938, can be incurred without the violation of any of the provisions of the Charter of the City of San Diego; and I do hereby further certify, in conformity with the requirements of Section 80 of said Charter, that sufficient moneys to meet the obligations of said contract have been appropriated and placed to the credit of the fund in the City Treasury from which the same are to be drawn pursuant to the provisions of Ordinance No. 1266 (New Series) of the ordinances of the City of San Diego, duly passed byd the City Council and in effect November 13, 1937; and that said moneys are otherwise unencumbered. Dated this 17 day of May, 1938. G.F.WATERBURY City Auditor and Comptroller of the City of San Diego, California. Passed and adopted by the said Council of the said City of San Diego, California, this 17th day of May, 1938, by the following vote, to-wit: YEAS-Councilmen: Crandall, Wansley, Housh, Siebert and Mayor Benbough NAYS-Councilmen: None ABSENT-Councilmen: Fish and Stannard ATTEST: P.J.BENBOUGH Mayor of the City of San Diego, California FRED W. SICK (SEAL) Acting City Clerk of the City of San Diego, California By CLARK M. FOOTE, JR Deputy. I HEREBY CERTIFY that the above and foregoing resolution was passed by the Council of the said City of San Diego, at the time and by the vote, above stated. FRED W. SICK Acting City Clerk of the City of San Diego, California (SEAL) By CLARK M. FOOTE, JR Deputy.

RESOLUTION NO. 67606

BE IT RESOLVED by the Council of the City of San Diego, as follows:

A committee of the Civic Center building committee and Associated Architects is hereby authorized to go to Los Angeles for the purpose of making investigations for types of construction of partitions for the Civic Center Administration building, and to incur the necessary expense incident thereto.

RESOLUTION NO. 67607

BE IT RESOLVED by the Council of the City of San Diego, as follows:

Councilman Herbert E. Fish, now in Roanoke, Va., is authorized and directed to proceed to Washington, D.C. for the purpose of investigating Federal grants and appropriations pending for the City of San Diego, including water, sewer, jail and harbor. He is advised that until the committee has acted it is not advisable to submit

data.

Councilman Fish is authorized to incur the expense necessary to making such investigation.

The Acting City Clerk is authorized and directed to telegraph the substance of this resolution to Mr. Fish.

RESOLUTION NO. 67608

BE IT RESOLVED by the Council of the City of San Diego, as follows:

That the action of the Council taken May 10, 1938, in adopting proposed Ordinance 1379 New Series, amending Building code Ordinance 13375 by adding Section $702\frac{1}{2}$ thereto, be, and it is hereby rescinded.

I HEREBY CERTIFY that the above and foregoing is a full, true and correct copy of Resolutions Nos. 67563, 67564, 67565, 67566, 67567, 67568, 67569, 67570, 67571, 67572, 67573, 67574, 67575, 67576, 67577, 67578, 67579, 67580, 67581, 67582, 67583, 67584, 67585, 67586, 67587, 67588, 67589, 67590, 67591, 67592, 67593, 67594, 67595, 67596, 67597, 67598, 67599, 67600, 67601, 67602, 67603, 67604, 67605, 67606, 67607, 67608 of the Resolutions of City of San Diego, California, as passed and adopted by the Council of said Øity on the 17th day of May, 1938.

> FRED W. SICK Acting City Clerk of the City of San Diego, California.

By_____ Helen m. Willig Deputy.

RESOLUTION NO. 67609

BE IT RESOLVED by the Council of the City of San Diego, as follows: That the protests against the paving of the Alley in Block 7, Hartley's North Park and Block B, McFadden and Buxton's North Park, are hereby sustained. The proceedings for paving this Alley are hereby abandoned.

RESOLUTION ORDERING WORK NO. 67610 WALNUT AVENUE

RESOLVED, by the Council of the City of San Diego, California, that the public interest and convenience of said City require the work hereinafter described to be done, and the time prescribed during which objections to said work and improvement might be made having expired, and no objection thereto having been made, and said Council hereby finding that no assessment is necessary therefor:

NOW, THEREFORE, the said Council hereby orders the following work to be done in said City, to-wit:

The closing of that portion of WAINUT AVENUE described as follows:

Beginning at the intersection of the north line of Walnut Avenue with the west line of Kite Street; thence south along the southerly production of the west line of Kite Street to an intersection with a line parallel to and distant 15 feet south of the north line of Walnut Avenue; thence west along the last described parallel line a distance of 183.00 feet to a point of curve; thence northwesterly along the arc of a tangent curve, concave to the northeast, the radius of which is 17 feet, a distance of 24.70 feet to an intersection with the north line of Walnut Avenue; thence east along the north line of Walnut Avenue to the point of beginning;

And the said portion of said street is hereby closed.

Passed and adopted by the said Council of the said City of San Diego, California, this 24th day of May, 1938, by the following vote, to-wit:

YEAS-Councilmen: Crandall, Wansley, Housh, Siebert and Mayor Benbough NAYS-Councilmen: None ABSENT-Councilmen: Fish and Stannard ATTEST: P.J.BENBOUGH Mayor of the City of San Diego, California FRED W. SICK (SEAL) Acting City Clerk of the City of San Diego, California By CLARK M. FOOTE, JR Deputy. · I HEREBY CERTIFY that the above and for egoing resolution was passed by the Council of the said City of San Diego, at the time and by the vote, above stated. FRED W. SICK Acting City Clerk of the City of San Diego, California (SEAL) By CLARK M. FOOTE, JR Deputy.

RESOLUTION ORDERING WORK NO. 67611

A STREET AND 17TH STREET

RESOLVED, by the Council of the City of San Diego, California, that the public interest and convenience require the work hereinafter described to be done, and therefore the said Council hereby orders the following work to be done and improvement to be made in said City, to-wit: work

All the street/and improvement described in Resolution of Intention No. 67449, adopted by the Council on April 19, 1938, and on file in the office of the City Clerk of said City for the grading, paving and otherwise improving of A STREET and 17TH STREET, in the City of San Diego, California, within the limits and as particularly described in said Resolution of Intention. For a particular description of the work reference is hereby made to said Resolution of Intention.

The costs and expenses of said work and improvement are to be assessed upon the district which is more particularly described in said Resolution of Intention.

The said Council determined that serial bonds extending over a period ending nine years from the second day of January next succeeding the fifteenth day of the next October following their date, bearing interest at the rate of six per cent per annum, shall be issued to represent assessments of twenty-five dollars or more for the expenses of said work and improvement, as provided by the Improvement Act of 1911, and amendments thereto. For further particulars, reference is hereby made to said Resolution of Intention.

The City Clerk of said City is hereby directed to post conspicously for five (5) days, on or near the Council chamber door of the said Council, in the manner and form required by law, a notice, with specifications, together with a copy of the prevailing wage adopted by Resolution No. 67424, adopted on the 12th day of April, 1938, all of which is more particularly set forth in the Resolution of Intention, inviting sealed proposals or bids for doing the work ordered; and said Clerk is hereby directed to publish twice in the San Diego Sun a daily newspaper published and circulated in said City, and hereby designated for that purpose by said Council a notice inviting such proposals for doing the said work, and referring to the specifications and prevailing wage schedule posted or on file.

Passed and adopted by the said Council of the said City of San Diego, California, this 24th day of May, 1938, by the following vote,to-wit: YEAS-Councilmen: Crandall, Wansley, Housh, Siebert and Mayor Benbough NAYS-Councilmen: None

ABSENT-Councilmen: Fish and Stannard

ATTEST: P.J.BENBOUCH

Mayor of the City of San Diego, California.

(SEAL)

FRED W. SICK Acting City Clerk of the City of San Djego, California

> By CLARK M. FOOTE, JR Deputy

ed by the

I HEREBY CERTIFY that the above and foregoing resolution was passed by the Council of the said City of San Diego, at the time and by the vote, above stated. FRED W. SICK

(SEAL)

Acting City Clerk of the City of San Diego, California By CLARK M. FOOTE, JR

Deputy.

RESOLUTION ORDERING WORK NO. 67412 PLUM STREET

RESOLVED by the Council of the City of San Diego, California, that the public interest and convenience require the work hereinafter described to be done, and therefore the said Council hereby orders the following work to be done and improvement to be made in said City, to-wit:

All the street work and improvement described in Resolution of Intention No.67451, adopted by the Council on April 19, 1938, and on file in the office of the City Clerk of said City for the grading, paving and otherwise improving of PLUM STREET, in the City of San Diego, California, within the limits and as particularly described in said Resolution of Intention.

For a particular description of the work reference is hereby made to said Resolution of Intention.

The costs and expenses of said work and improvement are to be assessed upon the district which is more particularly described in said Resolution of Intention.

The said Council determined that serial bonds extending over a period ending nine years from the second day of January next succeeding the fifteenth day of the next October following their date, bearing interest at the rate of six per cent per annum, shall be issued to represent assessments of twenty-five dollars or more for the expenses of said work and improvement, as provided by the Improvement Act of 1911, and amendments thereto.

For further particulars, reference is hereby made to said Resolution of Intention.

The City Clerk of said City is hereby directed to post conspicuously for five (5) days, on or near the Council chamber door of the said Council, in the manner and form required by law, a notice, with specifications, together with a copy of the prevailing wage adopted by Resolution No. 67425, adopted on the 12th day of April, 1938, all of which is more particularly set forth in the Resolution of Intention, inviting sealed proposals or bids for doing the work ordered; and said Clerk is hereby directed to publish twice in the San Diego Sun a daily newspaper published and circulated in said City, and hereby designated for that purpose by said Council a notice inviting such proposals for doing the said work, and referring to the specifications and prevailing wage schedule posted or on file.

Passed and adopted by the said Council of the said City of San Diego, California, this 24th day of May, 1938, by the following vote, to-wit:

YEAS-Councilmen: Crandall, Wansley, Housh, Siebert and Mayor Benbough

NAYS-Councilmen: None ABSENT-Councilmen: Fish and Stannard ATTEST: P.J.BENBOUGH Mayor of the City of San Diego, California. FRED W. SICK Acting City Clerk of the City of San Diego, California. (SEAL) By CLARK M. FOOTE, JR Deputy. I HEREBY CERTIFY that the above and foregoing resolution was passed by the Council of the said City of San Diego, at the time and by the vote, above stated. FRED W. SICK (SEAL) Acting City Clerk of the City of San Diego, California. By CLARK M. FOOTE, JR Deputy. RESOLUTION OF INTENTION NO. 67613 UNIVERSITY AVENUE LIGHTING DISTRICT NUMBER THREE. RESOLVED, that it is the intention of the Council of the City of San Diego, California, pursuant to the provisions of the "Lighting District Ordinance of 1938" to order the following work to be done and improvement to be made in said City, to-wit: The furnishing of electric current for the lighting of the ornamental street lights located on the following streets, ih the City of San Diego, California, to-wit: UNIVERSITY AVENUE between Boundary Street and Euclid Avenue; 34TH STREET between the westerly prolongation of the north line of University Avenue and the westerly prolongation of the south line of Lot 4, Block 192, Amended Map of City Heights; and

43RD STREET between the south line of University Avenue and a line parallel to and distant 150 feet south of the south line of University Avenue.

Such furnishing of electric current Shall be for a period of one year from and including August 7, 1938, to-wit, to and including August 6, 1939.

Said work of improvement shall be done in all respects according to, at the places shown by, and of the materials provided for, in the plans and specifications therefor to be hereafter prepared by the City Engineer of said City, and furnished to this Council, as hereinafter set forth.

That the exterior boundaries of the district in said City of San Diego to be bene fited by said improvement, and to be assessed to pay the costs and expenses thereof, and to be known as the assessment district, are hereby specified as follows, to-wit:

Beginning at a point on the northeasterly line of Boundary Street distant 31.4 feet southeasterly from the southeasterly line of University Avenue; thence northwesterly along the northeasterly line of Bouhdary Street to a point distant 25 feet northwesterly from the northwesterly line of University Avenue; thence northeasterly along a line parallel to and distant 25 feet northwesterly from the northwesterly line of University Avenue, and its northeasterly prolongation, to the southwesterly line of Wabash Avenue; thence northerly, in a direct line to the northwesterly corner of the unnamed park lying between Wabash Avenue, 34th Street, Lincoln Avenue and University Avenue; thence northeasterly in a direct line to a point on the east line of 34th Street distant 25 feet north of the north line of University Avenue; thence east along a line parallel to and distant 25 feet north of the north line of University Avenue to the west line of Euclid Avenue; thence south along the west line of Euclid Avenue to a point distant 25 feet south of the south line of University Avenue; thence west along a line parallel to and distant 25 feet south of the south line of University Ave nue to a point distant 125 feet east of the east line of 43rd Street; thence south along a line parallel to and distant 125 feet east of the east line of 43rd Street a distance of 125 feet to a point; thence west along a line parallel to and distant 150 feet south of the south line of University Avenue to a point distant 140 feet west of the west line of 43rd Street; thence north along a line parallel to and distant 140 feet west of the west line of 43rd Street a distance of 125 feet to a point; then ce west along a line parallel to and dis tant 25 feet south of the south line of University Avenue to the northeast corner of Lot 2, Block 192, Amended Map of City Heights; thence south along the east lines of Lots 2, 3 and 4, in said Block 192, to the southeast corner of said Lot 4; thence west along the south line of said Lot 4 to the southwest corner thereof; thence southwesterly in a direct line to a point on the southwesterly line of Wabash Avenue distant 31.4 feet southeasterly from the southeasterly line of University Avenue; thence southwesterly along a line parallel to and distant 31.4 feet southeasterly from the southeasterly line of University Avenue to the point or place of beginning; excepting therefrom all public streets, roads, alleys, avenues and highways.

Said Council does hereby order that the entire amount of the costs and expenses of said improvement shall be assessed upon the district above described.

That the proposed improvement is hereby referred to the City Engineer of said City, and said City Engineer is hereby directed to make and file, with the Clerk of said Council, a report, in writing, presenting the following:

1. Flans and specifications for the work required in order to make said improvements;

2. An estimate of the cost of said improvement and of the incidental expenses in connection therewith;

3. A diagram showing the district referred to, and also the boundaries and dimensions of the respective subdivisions of the land within said district, each of which subdivisions shall be given a separate number in red ink upon said diagram.

4. A proposed assessment of the total amount of the costs and expenses of the proposed improvement upon the several subdivisions of land in said district in proportion to the estimated benefits to be received by such subdivisions, respectively, from said improvement. Said assessment shall refer to such subdivisions upon said diagram by the respective red ink numbers thereof, and shall show the names of the owners, if known, otherwise designating them as unknown. No mistake in the name of the owner of any parcel of land shall affect the validity of the assessment thereon.

5. BE IT FURTHER RESOLVED, that this Council by virtue of authority vested in it by provisions of "Lighting District Ordinance of 1938" does hereby determine to exercise the right, to the exclusion of all other bidders, to acquire in the name of the City of San Diego, California, at the sale for any delinquency arising from the non-payment of any assessment which shall be made and levied in these proceedings, any lien which shall accrue, or any property which is required to be sold, under the provisions of said ordinance appertaining to said proceedings, for the non-payment of any such assessment or any delinquency incurred by the non-payment thereof.

6. That the Auditor and Controller of the City of San Diego, California, be, and he is hereby designated for the purpose and is hereby directed to attend at any sale of property to be made for any delinquency of any assessment to be made and levied in this proceeding and at such sale he is hereby empowered to bid in and acquire, in the name of the City of San Diego, California, to the exclusion of other bidders, all liens and delinquent property at such delinquent sales. This proceeding shall be designated as University Avenue Lighting District Number Three. Passed and adopted by the said Council of the said City of San Diego, California, this 24th day of May, 1938, by the following vote, to-wit: YEAS-Councilmen: Crandall, Wansley, Housh, Siebert and Mayor Benbough NAYS-Councilmen: None ABSENT-Councilmen: Fish and Stannard ATTEST: P.J.BENBOUGH Mayor of the City of San Diego, California. FRED W. SICK (SEAL) Acting City Clerk of the City of San Diego, California By CLARK M. FOOTE, JR Deputy. I HEREBY CERTIFY that the above and foregoing resolution was passed by the Council of the said City of San Diego, at the time and by the vote, above stated. FRED W. SICK (SEAL) Acting City Clerk of the City of San Diego, California By CLARK M. FOOTE, JR Deputy. RESOLUTION OF INTENTION NO. 67614 LARK STREET BE IT RESOLVED by the Council of the City of San Diego, that the public interest and convenience of said City require the closing up of a portion of the street hereinafter mentioned; and,

BE IT FURTHER RESOLVED, that it is the intention of said Council to order the closing of LARK STREET, between a line parallel to and distant 125.00 feet north of the north line of Montecito Way and the original center line of Hunter Street, now closed to public use, including the intersection of Arbor Drive, (formerly known as Stockton Street) with said Lark Street, and a portion of the intersection of said Hunter Street with said Lark Street lying within the above described limits.

That it is not deemed necessary that any land be taken therefor. That the exterior boundaries of the district of lands in said City to be affected by said work and improvement, and to be assessed to pay the damages, costs and expenses thereof, are described as follows:

Beginning at a point on the east line of Lark Street distant 125.00 feet north of the north line of Montecito Way; thence east parallel to the north line of said Montecito Way a distance of 50.00 feet to a point; thence north parallel to the east line of said Lark Street to the original center line of Hunter Street, now closed to public use; thence west along said original center line of said Hunter Street to the easterly line of Plumosa Way; thence southerly and southwesterly along the easterly and southeasterly lines of said Plumosa Way to an intersection with a line parallel to and distant 50.00 feet west of the west line of Lark Street; thence south along said parallel line to a point distant 125.00 feet north of the north line of said Montecito Way; thence east parallel to the north line of said Montecito Way to the point of beginning; excepting therefrom all public streets, roads, alleys, avenues and highways.

That THE SAN DIEGO SUN, a daily newspaper published and circulated, and of general circulation, in the said City of San Diego, be, and it is hereby designated as the news-paper in which the Director of Public Works of said City shall cause to be published, in the manner and form required by law, notice of the passage of this Resolution of Intention, and the said Director of Public Works is hereby directed to cause notices of the passage of this resolution to be posted in the manner and form required by law, and to cause a notice similar in substance to be published in said newspaper for a period of ten days in the manner required by law.

Passed and adopted by the said Council of the said City of San Diego, California, this 24th day of May, 1938, by the following vote, to-wit: YEAS-Councilmen: Crandall, Wansley, Housh, Siebert and Mayor Benbough NAYS-Councilmen: None ABSENT-Councilmen: Fish and Stannard

> ATTEST: P.J.BENBOUGH Mayor of the City of San Diego, California. FRED W. SICK

Acting City Clerk of the City of San Diego, California By CLARK M. FOOTE, JR

Deputy.

I HEREBY CERTIFY that the above and foregoing resolution was passed by the Council of the said City of San Diego, at the time and by the vote, above stated. FRED W. SICK

> Acting City Clerk of the City of San Diego, California By CLARK M. FOOTE, JR

Deputy.

RESOLUTION NO. 67615 DIRECTING NOTICE INVITING SEALED PROPOSALS. LOMA

PORTAL LIGHTING DISTRICT NO. 1.

BE IT RESOLVED By the Council of the City of San Diego, California, as follows: That the City Clerk of the City of San Diego, California, be, and he hereby is, directed to publish for two days, in the newspaper hereinafter designated, in the manner and form required by law, notice inviting sealed proposals or bids for doing all of the following work, to-wit:

The furnishing of electric current for the lighting of the ornamental street lights located on the following streets, in the City of San Diego, California, to-wit: At the intersection of LOCUST STREET with Curtis Street, Dumas Street, Elliott

Street, Freeman Street, Goldsmith Street, Homer Street, Ibsen Street, James Street and Kingsley Street;

At the intersection of EVERGREEN STREET with Curtis Street, Dumas Street, Elliott Street, Freeman Street, Goldsmith Street, Homer Street, Ibsen Street, James Street and Kingsley Street;

At the intersection of WILLOW STREET with Curtis Street, Dumas Street, Elliott Street and Freeman Street;

At the intersection of PLUM STREET with Curtis Street;

At the intersection of CLOVE STREET with Curtis Street, Dumas Street and Elliott

Street:

(SEAL)

(SEAL)

On DUMAS STREET between Clove Street and Willow Street;

On ELLIOTT STREET between Willow Street and the northwesterly line of Plumosa

Park:

On FREEMAN STREET between Chatsworth Boulevard and Willow Street;

On GOLDSMITH STREET between Chatsworth Boulevard and Evergreen Street;

On CHATSWORTH BOULEVARD between the southwesterly line of Curtis Street produced northwesterly and its termination in Lytton Street;

On LYTTON STREET between its termination in Chatsworth Boulevard and Rosecrans Street (excepting the northeasterly side of said Lytton Street between Evergreen Street and Rosecrans Street;

On the northwesterly side of ROSECRANS STREET between the northeasterly line of Curtis Street produced southeasterly and Lytton Street;

On POINSETTIA DRIVE between Elliott Street and Amaryllis Drive;

On JONQUIL DRIVE between Elliott Street and Lotus Drive;

On NARCISSUS DRIVE between Elliott Street and Lotus Drive;

On HYACINTH DRIVE between the northerly line of Wing Street produced westerly and the northeasterly line of Plumosa Park;

On AZALEA DRIVE between Hyacinth Drive and the northeasterly line of Plumosa Park On WISTERIA DRIVE between Azalea Drive and the northeasterly line of Plumosa Park On LOTUS DRIVE between Poinsettia Drive and Hyacinth Drive;

On PLUMOSA DRIVE between Hyacinth Drive and Chatsworth Boulevard; and

On AMARYLLIS DRIVE between Poinsettia Drive and Lotus Drive;

Such furnishing of electric current shall be for a period of one year from and including June 28, 1938, to-wit, to and including June 27, 1939. All of said work shall be done strictly in accordance with the plans and specifi-

cations contained in the report of the City Engineer of said City, being document entitled "Engineer's Report and Assessment for Loma Portal Lighting District No. 1", filed April 2, 1938 in the office of the City Clerk of said City.

That THE SAN DIEGO SUN, a daily newspaper, published and circulated and of gener-al circulation in said City of San Diego, is hereby designated as the newspaper in which said notice inviting sealed proposals for doing the said work, shall be published, in the

this 24th day of May, 1938, by the following vote, to-wit: YEAS-Councilmen: Crandall, Wansley, Housh, Siebert and Mayor Benbough NAYS-Councilmen: None ABSENT-Councilmen: Fish and Stannard ATTEST: P.J.BENBOUGH Mayor of the City of San Diego, California. FRED W. SICK Acting City Clerk of the City of San Diego, California (SEAL) By CLARK M. FOOTE, JR Deputy. I HEREBY CERTIFY that the above and foregoing resolution was passed by the Council of the said City of San Diego, at the time and by the vote above stated. FRED W. SICK Acting City Clerk of the City of San Diego, California (SEAL) By CLARK M. FOOTE, JR Deputy. RESOLUTION NO. 67616 APPOINTING TIME AND PLACE FOR HEARING PROTESTS, AND DIRECTING CLERK TO GIVE NOTICE OF SAID HEARING. UNIVERSITY AVENUE LIGHTING DISTRICT NO.1. WHEREAS, the City Engineer of the City of San Diego, California, having made and filed on the 20th day of May, 1938, with the Clerk of the Council of said City of San Diego, a report, in writing, as required by Resolution of Intention No. 67581, adopted by said Council on the 17th day of May, 1938, and on file in the office of the City Clerk of said City, and said Clerk having presented the said report to said Council for consideration, and said report appearing in all particulars to be in the form and substance required by law, NOW, THEREFORE, BE IT RESOLVED by the Council of the City of San Diego, as follows: That Tuesday, the 21st day of June, 1938, at 10:00 o'clock in the fore noon of said day, and the Council Chamber on the second floor of the City Hall, situate on the southwest corner of Fifth Avenue and G Street, in said City of San Diego, be, and the same hereby are, appointed as the time and place for hearing protests in relation to the following proposed improvement, to-wit: The furnishing of electric current for the lighting of the ornamental street lights located on the following streets in the City of San Diego, California, to-wit: UNIVERSITY AVENUE between the northerly prolongation of the east line of Texas Street and the southerly prolongation of the east line of the Alley in Block 209, University Heights; and 30TH STREET between Lincoln Avenue and Wightman Street. Such furnishing of electric current shall be for a period of one year from and in cluding August 7, 1938, to-wit, to and including August 6, 1939. And said Clerk of said Council is hereby directed to cause to be conspicuously posted along all streets and parts of streets and other public places and rights of way own ed or held by said City where any work or improvement described in said Resolution of Inten tion is to be done or made, notices of the passage of said Resolution of Intention and of the filing of said report, in the manner and in the form required by law, and shall also cause a notice similar in substance to be published by two consecutive insertions in The San Diego Sun, a daily newspaper published and circulated in the City of San Diego, said newspaper being hereby designated by said Council for that purpose. And said Clerk is hereby further directed to post and publish the said notice, as above provided, at least ten days before the date set for the hearing of said protests. Passed and adopted by the said Council of the said City of San Diego, California, this 24th day of May, 1938, by the following vote, to-wit: YEAS-Councilmen: Crandall, Wansley, Housh, Siebert and Mayor Benbough NAYS-Councilmen: None ABSENT-Councilmen: Fish and Stannard ATTEST: P.J.BENBOUGH Mayor of the City of San Diego, California. FRED W. SICK Acting City Clerk of the City of San Diego, California (SEAL) By CLARK M. FOOTE, JR Deputy. I HEREBY CERTIFY that the above and foregoing resolution was passed by the Council of the said City of San Diego, at the time and by the vote, above stated. FRED W. SICK (SEAL) Acting City Clerk of the City of San Diego, California By CLARK M. FOOTE, JR Deputy.

Passed and adopted by the said Council of the said City of San Diego, California,

manner and form, and by the persons required by law.

41

RESOLUTION NO. 67617

APPOINTING TIME AND PLACE FOR HEARING PROTESTS, AND DIRECTING CLERK TO GIVE NOTICE OF SAID HEARING. FIVE POINTS LIGHTING DISTRICT NO. 1.

WHEREAS, the City Engineer of the City of San Diego, California, having made and filed on the 14th day of May, 1938, with the Clerk of the Council of said City of San Diego, a report, in writing, as required by Resolution of Intention No. 67551, adopted by said Council on the 10th day of May, 1938, and on file in the office of the City Clerk of said City, and said Clerk having presented the said report to said Council for consideration, and said report appearing in all particulars to be in the form and substance required by law, NOW, THEREFORE,

BE IT RESOLVED by the Council of the City of San Diego, as follows:

That Tuesday, the 21st day of June, 1938, at 10:00 o'clock in the fore noon of said day, and the Council Chamber on the second floor of the City Hall, situate on the southwest corner of Fifth Avenue and G Street, in said City of San Diego, be, and the same hereby are, appointed as the time and place for hearing protests in relation to the following proposed improvement, to-wit:

The furnishing of electric current for the lighting of the ornamental street lights located on the following streets, in the City of San Diego, California, to-wit:

INDIA STREET between Andrews Street and Chalmers Street;

KETTNER BOULEVARD between Winder Street and Chalmers Street;

CALIFORNIA STREET between the southwesterly prolongation of the northwesterly line of Pringle Street and the southwesterly prolongation of the northwesterly line of Winder Street;

MOORE STREET between Noell Street and California Street;

HANCOCK STREET between Harasthy Street and Chalmers Street; HARASTHY STREET between Pacific Highway and California Street; ANDREWS STREET, between California Street and India Street; and WINDER STREET, between Hancock Street and Kettner Boulevard. Such furnishing of electric current shall be for a period of one year from and including August 5, 1938, to and including August 4, 1939. And said Clerk of said Council is hereby directed to cause to be conspicuously posted along all streets and parts of streets and other public places and rights of way owned or held by said City where any work or improvement described in said Resolution of Intention is to be done or made, notices of the passage of said Resolution of Intention and of the filing of said report, in the manner and in the form required by law, and shall also cause a notice similar in substance to be published by two consecutive insertions in The San Diego Sun, a daily newspaper published and circulated in the City of San Diego, said newspaper being hereby designated by said Council for that purpose. And said Clerk is herebyfurther directed to post and publish the said notice, as above provided, at least ten days before the date set for the hearing of said protests. Passed and adopted by the said Council of the said City of San Diego, California, this 24th day of May, 1938, by the following vote, to-wit: YEAS-Councilmen: Crandall, Wansley, Housh, Siebert and Mayor Benbough NAYS-Councilmen: None ABSENT-Councilmen: Fish and Stannard ATTEST: P.J.BENBOUGH Mayor of the City of San Diego, California ERED W. SICK Acting City Clerk of the City of San Diego, California (SEAL) By CLARK M. FOOTE, JR Deputy. I HEREBY CERTIFY that the above and foregoing resolution was passed by the Council of the said City of San Diego, at the time and by the vote, above stated. FRED W. SICK (SEAL) Acting City Clerk of the City of San Diego, California By CLARK M. FOOTE, JR Deputy. RESOLUTION NO. 67618 RELATING TO DEMAND OF PROPERTY OWNERS FOR REPORT UNDER THE SPECIAL ASSESSMENT INVESTIGATION, LIMITATION AND MAJORITY PORTEST ACT OF 1931-ALLEY IN BLOCK 8, CITY HEIGHTS ANNEX NO.2. It appearing to the Council that more than thirty (30) days have elapsed since the postcard notices have been served on the Property Owners in the proposed district to be assessed to pay the costs and expenses of grading, paving and otherwise improving the ALLEY IN BLOCK 8, CITY HEIGHTS ANNEX NO. 2, in the City of San Diego, California, between the south line of Dwight Street and the north line of Myrtle Avenue; and that the return postcards of such property owners demanding an investigation and report under said Act have been by this Council fully considered and computed; NOW, THEREFORE, BE IT RESOLVED, and it is hereby ordered and determined that the owners of 15% of the area of the proposed district have not demanded such investigation and report. BE IT FURTHER RESOLVED that the City Engineer is hereby authorized and directed to prepare the necessary plans and specifications for the improvement of said alley. Passed and adopted by the said Council of the said City of San Diego, California, this 24th day of May, 1938, by the following vote, to-wit: YEAS-Councilmen: Crandall, Wansley, Housh, Siebert and Mayor Benbough NAYS-Councilmen: None ABSENT-Councilmen: Fish and Stannard ATTEST: P.J.BENBOUGH Mayor of the City of San Diego, California FRED W. SICK (SEAL) Acting City Clerk of the City of San Diego, California By CLARK M. FOOTE, JR Deputy. I HEREBY CERTIFY that the above and for egoing resolution was passed by the Council of the said City of San Diego, at the time and by the vote, above stated. FRED W. SICK (SEAL) Acting City Clerk of the City of San Diego, California By CLARK M. FOOTE, JR Deputy.

42

RESOLUTION NO. 67619

BE IT RESOLVED by the Council of the City of San Diego, as follows:

That the City Engineer is hereby directed to furnish the Council with a diagram of the property affected and benefited by the work and improvement on Alley in Block 48, Park Villas, as particularly described in Resolution of Intention No. 67237 and to be assessed to pay the expenses thereof.

RESOLUTION NO. 67620

BE IT RESOLVED by the Council of the City of San Diego, as follows:

That the Purchasing Agent of the City of San Diego be, and he is hereby authorized and directed to advertise for sealed proposals or bids for furnishing the City of San Diego with its requirements of asphaltic base; asphalt wearing surface, San Diego type; sheet asphalt wearing surface; and plant mixed surfacing, for street patching and repairs, for the period from July 1, 1938 to July 1, 1939, in accordance with Notice to Bidders, Specifications, Bidding Instructions and Requirements, on file in the office of the City Clerk bearing Document No. 308108. Approved as to form: H.B.DANIEL.

RESOLUTION NO. 67621

A RESOLUTION AUTHORIZING THE CITY MANAGER OF THE CITY OF SAN DIEGO TO FILE A PRELIMINARY APPLICATION WITH THE UNITED STATES OF AMERICA, THROUGH THE FEDERAL EMERGENCY ADMINISTRATION OF PUBLIC WORKS FOR A GRANT TO AID IN FINANCING THE CONSTRUCTION OF A POLICE HEADQUARTERS, CITY JAIL, AND COURTJROOMS, TOGETHER WITH FACILITIES NECESSARY AND CONVENIENT IN CONNECTION THEREWITH, AND DESIGNATING THE CITY MANAGER TO FURNISH SUCH INFORMATION AS THE GOVERNMENT MAY REQUEST.

BE IT RESOLVED by the Council of the City of San Diego, as follows: Section 1. That the City Manager of the City of San Diego be, and he is hereby authorized to execute and file a preliminary application on behalf of the City of San Diego, a municipal corporation, in the County of San Diego, State of California, with the United States of America, for a grant to aid in financing the construction of a Police Headquarters, City Jail, and Court Rooms, together with facilities necessary and convenient in connection therewith. Section 2. That R.W.Flack, City Manager of the City of San Diego, be, and he is hereby authorized and directed to submit such records, files, information or data as the United States of America, through the Federal Emergency Administration of Public Works, may reasonably request in connection with the application which is hereby authorized to be file. Presented by: R.W.FLACK Approved as to form by: H.B.Daniel. Passed and adopted by the said Council of the said City of San Diego, California, this 24th day of May, 1938, by the following vote, to-wit: YEAS-Councilmen: Crandall, Wansley, Housh, Siebert and Mayor Benbough NAYS-Councilmen: None ABSENT-Councilmen: Fish and Stannard ATTEST: P.J.BENBOUGH Mayor of the City of San Diego, California FRED W. SICK Acting City Clerk of the City of San Diego, California (SEAL) By CLARK M. FOOTE, JR Deputy. I HEREBY CERTIFY that the above and foregoing resolution was passed by the Council of the said City of San Diego, at the time and by the vote, above stated...t. but. FRED W. SICK Acting City Clerk of the City of San Diego, California (SEAL) By CLARK M. FOOTE, JR Deputy. RESOLUTION NO. 67622 A RESOLUTION AUTHORIZING THE CITY MANAGER OF THE CITY OF SAN DIEGO TO FILE AN APPLICATION TO THE UNITED STATES OF AMERICA, THROUGH THE FEDERAL EMERGENCY AD-MINISTRATION OF PUBLIC WORKS FOR A GRANT TO AID IN FINANCING THE CONSTRUCTION OF A SANITARY SEWERAGE SYSTEM AND SEWAGE TREATMENT PLANTS, AND DESIGNATING SAID CITY MANAGER TO FURNISH SUCH INFORMATION AS THE GOVERNMENT MAY REQUEST. BETT RESOLVED by the Council of the City of San Diego, as follows: Section 1. That the City Manager of the City of San Diego be, and he is hereby authorized to execute and file an application on behalf of the City of San Diego, a municipal corporation in the County of San Diego, State of California, to the United States of America for a grant to aid in financing the construction of a sanitary sewerage system and sewage treatment plants. Section 2. That said City Manager be, and he is hereby authorized and directed to furnish such information as the United States of America through the Federal Emergency Administration of Public Works may reasonably request in connection with the application which is herein authorized to be filed. Presented by: R.W.FLACK Approved as to form by: H.B.DANIEL Passed and adopted by the said Council of the said City of San Diego, California, this 24th day of May, 1938, by the following vote, to-wit: YEAS-Councilmen: Crandall, Wansley, Housh, Siebert and Mayor Benbough NAYS-Councilmen: None ABSENT-Councilmen: Fish and Stannard ATTEST: P.J.BENBOUGH Mayor of the City of San Diego, California FRED W. SICK Acting City Clerk of the City of San Diego, California (SEAL) By CLARK M. FOOTE, JR Deputy. I HEREBY CERTIFY that the above and for egoing resolution was passed by the Council of the said City of San Diego, at the time and by the vote, above stated. FRED W. SICK Acting City Clerk of the City of San Diego, California (SEAL) By CLARK M. FOOTE, JR

43

Deputy.

RESOLUTION NO. 67623

A RESOLUTION AUTHORIZING THE CITY MANAGER OF THE CITY OF SAN DIEGO TO FILE A PRELIMINARY APPLICATION TO THE UNITED STATES OF AMERICA THROUGH THE FEDERAL EMERGENCY ADMINISTRATION OF PUBLIC WORKS FOR A GRANT TO AID IN FINANCING CONSTRUCTION OF THE SAN VICENTE DAM AND PIPE LINE AND DESIGNATING THE HYDRAULIC ENGINEER TO FURNISH SUCH INFORMATION AS THE GOVERNMENT MAY REQUEST.

BE IT RESOLVED by the Council of the City of San Diego, as follows:

Section 1. That the City Manager of the City of San Diego be, and he is hereby authorized to execute and file a preliminary application on behalf of the City of San Diego, a municipal corporation in the County of San Diego, State of California, to the United States of America, for a grant to aid in financing the construction of San Vicente Dam and Pipe Line.

Section 2. That Fred D. Pyle, Hydraulic Engineer of the City of San Diego be, and he is hereby authorized and directed to submit and furnish such records, files, information or data as the United States of America, through the Federal Emergency Administration of Public Works, may reasonably request in connection with the application which is herein authorized to be filed.

Presented by: R.W.FLACK

Approved as to form: H.B.DANIEL.

Passed and adopted by the said Council of the said City of San Diego, California, this 24th day of May, 1938, by the following vote, to-wit: YEAS-Councilmen: Crandall, Wansley, Housh, Siebert and Mayor Benbough NAYS-Councilmen: None ABSENT-Councilmen: Fish and Stannard ATTEST: P.J.BENBOUGH Mayor of the City of San Diego, California. FRED W. SICK Acting City Clerk of the City of San Diego, California (SEAL) By CLARK M. FOOTE, JR Deputy. I HEREBY CERTIFY that the above and foregoing resolution was passed by the Council of the said City of San Diego, at the time and by the vote, above stated. FRED W. SICK Acting City Clerk of the City of San Diego, California (SEAL) By CLARK M. FOOTE, JR Deputy. RESOLUTION NO. 67624 WHEREAS, the Council of the City of San Diego by Resolution No. 67541, adopted May 3, 1938, authorized and requested Councilmen Raymond M. Wansley and Wesley C. Crandall to draft a letter or report for the approval of the City Council of said City in answer to a communication from the 1938 Grand Jury with reference to other communications from the 1937 Grand Jury, all in connection with Document No. 307457, on file in the office of the City Clerk of said City; and WHEREAS, on the 24th day of May, 1938, Councilmen Wansley and Crandall submitted the letter or report for approval by the said Council; NOW, THEREFORE, BE IT RESOLVED by the Council of the City of San Diego, as follows: That the report of Councilmen Raymond M. Wansley and Wesley C. Crandall, to-wit, Document No. 308149, be, and the same is hereby accepted and approved; and the City Clerk be, and he is hereby authorized and instructed to transmit to the said Grand Jury a copy of said report, together with the exhibits accompanying the same; and that he also furnish to each member of said Grand Jury a copy of said report. Presented by: R.W.FLACK Approved as to form by: D.L.AULT Passed and adopted by the said Council of the said City of San Diego, California, this 24th day of May, 1938, by the following vote, to-wit: MEAS-Councilmen: Crandall, Housh, Wansley and Siebert NAYS-Mayor Benbough ABSENT-Councilmen: Fish and Stannard ATTEST: P.J.BENBOUGH Mayor of the City of San Diego, California. FRED W. SICK Acting City Clerk of the City of San Djego, California (SEAL) By CLARK M. FOOTE, JR Deputy. I HEREBY CERTIFY that the above and foregoing resolution was passed by the Council of the said City of San Diego, at the time and by the vote, above stated. FRED W. SICK Acting City Clerk of the City of San Diego, California (SEAL) By CLARK M. FOOTE, JR Deputy. RESOLUTION NO. 67625 APPOINTING TIME AND PLACE FOR HEARING PROTESTS, AND DIRECTING CLERK TO GIVE NOTICE OF SAID HEARING. SAN DIEGO LIGHTING DISTRICT NO. 1. WHEREAS, the City Engineer of the City of San Diego, California, having made and filed on the 7th day of May, 1938, with the Clerk of the Council of said City of San Diego, a report, in writing, as required by Resolution of Intention No. 67529, adopted by said Council on the 3rd day of May, 1938, and on file in the office of the City Clerk of said City, and said Clerk having presented the said report to said Council for consideration, and said report appearing in all particulars to be in the form and substance required by law, NOW THEREFORE. BE IT RESOLVED, by the Council of the City of San Diego as follows: That Tuesday, the 21st day of June, 1938, at 10:00 o'clock in the fore noon of said day, and the Council Chamber on the second floor of the City Hall, situate on the

 $\underline{44}$

ing proposed improvement, to-wit: The furnishing of electric current for the lighting of the ornamental street lights located on the following streets, in the City of San Diego, California, to-wit: INDIA STREET, between Ivy Street and Broadway; COLUMBIA STREET, between Beech Street and Broadway; STATE STREET, between Elm Street and Broadway; UNION STREET, between B Street and Broadway; FRONT STREET, between B Street and Broadway; FIRST AVENUE, between Beech Street and Broadway; SECOND AVENUE, between B Street and Broadway; THIRD AVENUE, between A Street and Market Street; FOURTH AVENUE, between Ivy Street and Market Street; FIFTH AVENUE, between Laurel Street and K Street; SIXTH AVENUE, between A Street and Island Avenue; SEVENTH AVENUE, between Beech Street and F Street; EIGHTH AVENUE, between Beech Street and Market Street; NINTH AVENUE, between B Street and Market Street; TENTH AVENUE, between B Street and Market Street; ELEVENTH AVENUE, between B Street and Market Street; TWELFTH AVENUE, between Russ Boulevard and Imperial Avenue; SIXTEENTH STREET, between C Street and the south line of Sherman's Addition; ASH STREET, between Seventh Avenue and Eighth Avenue; A STREET, between India Street and Eighth Avenue: B STREET, between Kettner Boulevard and Twelfth Avenue; C STREET, between Kettner Boulevard and Twelfth Avenue; BROADWAY, between Pacific Highway and Sixteenth Street; E STREET, between India Street and Sixteenth Street; F STREET, between Columbia Street and Sixteenth Street;

· • 4 • 1 · • • • •

southwest corner of Fifth Avenue and G Street, in said City of San Diego, be, and the same hereby are, appointed as the time and place for hearing protests in relation to the follow-

MARKET STREET, between the east line of State Street produced south and Sixteenth Street; IMPERIAL AVENUE, between National Avenue and Thirteenth Street; and NATIONAL AVENUE, between Twelfth Avenue and Sixteenth Street. Such furnishing of electric current shall be for the period of one year from and including July 1, 1938, to-wit, to and including June 30, 1939. And said Clerk of said Council is hereby directed to cause to be conspicuously posted along all streets and parts of streets and other public places and rights of way owned or held by said City where any work or improvement described in said Resolution of Intention is to be done or made, notices of the passage of said Resolution of Intention and of the filing of said report, in the manner and in the form required by law, and shall also cause a notice similar in substance to be published by two consecutive insertions in The San Diego Sun, a daily newspaper published and circulated in the City of San Diego; said newspaper being hereby designated by said Council for that purpose. And said Clerk is hereby further directed to post and publish the said notice, as above provided, at least ten days before the date set for the hearing of said protests. Passed and adopted by the said Council of the said City of San Diego, California, this 24th day of May, 1938, by the following vote, to-wit: YEAS-Councilmen: Crandall, Wansley, Housh, Siebert and Mayor Benbough NAYS-Councilmen: None ABSENT-Councilmen: Fish and Stannard ATTEST: P.J.BENBOUGH Mayor of the City of San Diego, California FRED W. SICK Acting City Clerk of the City of San Diego, California. (SEAL) By CLARK M. FOOTE, JR Deputy. I HEREBY CERTIFY that the above and foregoing resolution was passed by the Council of the said City of San Diego, at the time and by the vote, above stated. FRED W. SICK Acting City Clerk of the City of San Diego, California (SEAL) By CLARK M. FOOTE, JR Deputy. RESOLUTION NO. 67626 BE IT RESOLVED by the Council of the City of San Diego, as follows: That Councilmen Raymond M. Wansley and Wesley C. Crandall are hereby extended a vote of thanks for their efforts in drafting a letter or report in answer to a communication from the 1938 Grand Jury, in connection with Document No. 397457, on file in the office of the City Clerk. RESOLUTION NO. 67627 BE IT RESOLVED by the Council of the City of San Diego, as follows: That the petition contained in Document No. 308033, for paving the north and south Alley in Block 38, Normal Heights, is hereby granted. The City Engineer is hereby authorized and directed to furnish a description of the district of lands to be assessed for the proposed improvement. RESOLUTION NO. 67628 BE IT RESOLVED by the Council of the City of San Diego, as follows: That the petition of the Southern Title & Trust Company for permission to grade, surface and otherwise improve 60TH STREET, between El Cajon Boulevard and Estelle Street; CAROL and BRADFORD STREETS, between 60th Street and Gilcher Street; and the north one half of ESTELLE STREET, between 60th Street and the east boundary of the Gilcher Tract; as contained in Document No. 308106, is hereby granted; subject to the submission of approved plans for the improvement. RESOLUTION NO. 67629 BE IT RESOLVED by the Council of the City of San Diego, as follows: That permission be, and it is hereby granted to O.D.Arnold, 4190 Norfolk Terrace to erect and operate two dwellings with an eight-foot set back from the original street line on Torrence Street on Fractional Block 68, Middletown Addition, and portion of Freemont Street closed, adjacent to said Block 68. That variances to the restrictions of Ordinance No. 12990 and No. 12321, of the ordinances of the City of San Diego, California, be and they are hereby granted, in so far

15

RESOLUTION NO. 67630

as said restrictions relate to the property mentioned above.

BE IT RESOLVED by the Council of the City of San Diego, as follows:

That permission be, and it is hereby granted to R. Victor Venberg, Bank of America Building, to erect a two story duplex not closer to the property line on Island Court than twelve (12) feet, on Lots A and B, Block 97, Mission Beach.

twelve (12) feet, on Lots A and B, Block 97, Mission Beach. That the provisions of Setback Ordinance No. 12321, of the Ordinances of the City of San Diego, California, be and they are hereby suspended, in so far as they relate to the property mentioned above.

RESOLUTION NO. 67631

BE IT RESOLVED by the Council of the City of San Diego, as follows:

That permission be, and it is hereby granted to Carl Hays, to erect three residences not closer to the property line on T Street than ten (10) feet on Lots 18 to 20, Block E, Southlook.

That the provisions of Setback Ordinance No. 12321, of the Ordinances of the City of San Diego, California, be and they are hereby suspended, in so far as they relate to the property mentioned above.

RESOLUTION NO. 67632

BE IT RESOLVED by the Council of the City of San Diego, as follows:

That the application for license to conduct Public Dance on premises where intoxi cating liquor is sold at the La Jolla Beach Club, filed by Elizabeth S. Ferguson and Walter S. Stitt under the provisions of Ordinance No. 898, New Series, is hereby granted.

RESOLUTION NO. 67633

BE IT RESOLVED by the Council of the City of San Diego, as follows: That Resolution No. 67596, adopted May 17th, 1938, is hereby repealed. The petition of Dr. F. D. Ullrich, contained in Document No. 307992, for a variance to restrictions at 7788 Lookout Drive, is hereby referred to the City Planning Commission.

RESOLUTION NO. 67634

BE IT RESOLVED by the Council of the City of San Diego, as follows: That the Mayor is hereby authorized to write a letter to the Governor of California, regarding matters outlined by the Employees Benefit Association in Document No. 308112, inf cluding a request that payments to individuals of unemployment allowances be made promptly.

RESOLUTION NO. 67635

BE IT RESOLVED by the Council of the City of San Diego, as follows:

That the City Attorney is hereby notified that the Council will budget the necessary funds for the City's participation in work to be done by the Colorado River Board during the fiscal year 1938-1939. It is understood that San Diego's portion of the expense will be \$2340.00.

RESOLUTION NO. 67636

BE IT RESOLVED by the Council of the City of San Diego, as follows: That the plans and specifications submitted by the Atchison, Topeka and Santa Fe Railway Company, under date of May 11th, 1938, for paving and otherwise improving E STREET between the east line of Pacific Highway and the easterly line of the Company's right of way, are hereby approved.

RESOLUTION NO. 67637

BE IT RESOLVED by the Council of the City of San Diego, as follows: That the request of the San Diego Sun for the City's participation in the Greater San Diego edition of the paper, to be published May 29th, is hereby granted. An advertisement in this edition at a total cost of \$243.00, to be paid from the promotional advertising fund is hereby authorized. The City Manager is hereby requested to prepare copy for this advertisement.

RESOLUTION NO. 67638

BE IT RESOLVED by the Council of the City of San Diego, as follows: That the claim of Farmers' Automobile Inter-Insurance Exchange, 4680 Wilshire Boulevard, Los Angeles, California, filed on May 12, 1938, against the City of San Diego, in the amount of \$10.00; alleged to be due on account of property damage caused to an automobile owned by the International Hod Carriers Bldg. & Common Laborers Union in a collision by a City owned truck, be and said claim is hereby granted.

The City Auditor is hereby authorized and directed to pay the claimant the amount of \$10.00 from the Small Claims Payment Fund in full settlement of the alleged damage.

RESOLUTION NO. 67639

BE IT RESOLVED by the Council of the City of San Diego, as follows: That the claim of Claude M. Barnes, filed on May 23, 1938, against the City of San Diego, in the amount of \$282.25; said amount claimed to be due on account of property damage caused to his automobile in a collision with an automobile driven by a police officer, and his expenses incurred through personal injuries sustained by Mrs. Barnes as a result of the aforementioned collision; be and said claim is hereby granted in full.

av statistics of a statistic statistic for free free free free free statistics of a statistic statistic will be The statistic statistics of the statistic statistic statistics of the statistic statistics of the statistic stati

RESOLUTION NO. 67640

BE IT RESOLVED by the Council of the City of San Diego, as follows:

That the claim of A.W.May, 4076 - 32nd Street, filed on April 27th, 1938, against the City of San Diego, in the amount of \$35.68; claimed on account of property damage caused to his automobile through a collision with an automobile driven by a member of the Police Department; be and said claim is hereby granted.

The City Auditor is hereby authorized and directed to pay A.W.May \$35.68, in full settlement of said alleged damage, from the small claims payment fund. RESOLUTION NO. 67641

BE IT RESOLVED by the Council of the City of San Diego, as follows:

That the recommendation of the City Auditor, contained in Document No. 308136, for settlement of the claim of Hubert A. George filed on April 26, 1938, against the City of San Diego, in the amount of \$2140.26, alleged to be due on account of personal injury, property damage, and loss of time, caused by stumbling and falling on the defective sidewalk at 4027 Lark Street; said settlement to be for the sum of \$250.00; be and said recommendation is hereby adopted.

46

The City Attorney is hereby authorized and directed to prepare an ordinance for \$250.00, in full settlement of this claim.

RESOLUTION NO. 67642

RESOLUTION ACCEPTING THE WORK PERFORMED UNDER SCHEDULE

I, COLLEGE RESERVOIR PIPE LINE CONTRACT.

WHEREAS, it appears by communication from the Hydraulic Engineer, dated May 16, 1938, on file with the City Clerk as Document No. 308146, that the work to be performed by the Pittsburgh-Des Moines Steel Company under Schedule I of the contract for the construction of the College Reservoir and Pipeline, which said contract is dated November 6, 1937, and is on file with the City Clerk as Document No. 305384, has been performed and completed in accordance with the plans, drawings and specifications therefor to the satisfaction of the City's Hydraulic Engineer, who, together with the City Manager, recommends the acceptance thereof by the City; NOW, THEREFORE,

BE IT RESOLVED by the Council of the City of San Diego, as follows:

That the materials furnished and the work performed in the construction of the College Reservoir and Pipeline under Schedule I, by the Pittsburgh-Des Moines Steel Company, the contractor under said contract, be, and the same are accepted by the City of San Diego; and that any and all moneys withheld from said contractor under the provisions of said contract shall be payable at the time, in the manner, upon the conditions, and subject to the provisions, all as set forth in paragraph numbered 51 of the contract-specifications.

BE IT FURTHER RESOLVED, that the City Clerk be, and he is hereby instructed forth with to file for record, or cause to be filed for record on behalf of the City of San Diego with the County Recorder of the County of San Diego a notice of completion and acceptance of said contract work. Presented by: R.W.FLACK Approved as to form by: H.B.DANIEL Passed and adopted by the said Council of the said City of San Diego, California, this 24th day of May, 1938, by the following vote, to-wit: YEAS-Councilmen: Crandall, Wansley, Housh, Siebert and Mayor Benbough NAYS-Councilmen: None ABSENT-Councilmen: Fish and Stannard ATTEST: P.J.BENBOUGH Mayor of the City of San Diego, California. FRED W. SICK Acting City Clerk of the City of San Diego, California (SEAL)

By CLARK M. FOOTE, JR Deputy. I HEREBY CERTIFY that the above and foregoing resolution was passed by the Council of the said City of San Diego, at the time and by the vote, above stated. FRED W. SICK

(SEAL)

Acting City Clerk of the City of San Diego, California By CLARK M. FOOTE, JR Deputy. 47

RESOLUTION NO. 67643

BE IT RESOLVED by the Council of the City of San Diego, as follows: That the deed of Aleutian Development Company, executed in favor of the City of San Diego, bearing date March 7, 1938, conveying to said City certain lands lying within the Rancho Janal, according to map thereof made by Lew B. Harris No. 989, filed in the office of the Recorder of San Diego County, California, May 21, 1906, be, and the said deed is hereby accepted on the conditions therein expressed. APPROVED MAY 24 1938 R.W.FLACK, City Manager.

RESOLUTION NO. 67644

BE IT RESOLVED by the Council of the City of San Diego, as follows:

That the deed of Stephen Birch, as guardian of estate of Mary Marshall Rand Birch, a minor, executed in favor of the City of San Djego, bearing date March 18, 1938, conveying to said City all that portion of land lying within the Rancho Janal, in the County of San Diego, State of California, described as follows: Commencing at the northwest corner of Tract "A", as said Tract "A" is described in deed recorded in Book 389, page 259 of Deeds; thence south 38° 30' east 400.05 feet to an intersection with the outer boundary of the 100 foot strip adjoining and being above the 150 foot contour of the Lower Otay Reservoir, as shown on Map of Rancho Janal made by Lew B. Harris, being Map No. 989, filed in the office of the Recorder of said San Djego County; thence following the meander of said outer boundary of said 100 foot strip south 10° 23' west 145.38 feet; thence south 46° 37' east 149.52 feet; thence leaving the meander line of said outer boundary of said 100 foot strip north 70° 42' west 351.45 feet; thence North 0° 04' east 442.73 feet to the true point of beginning, containing 1.6 acres, be, and the said deed is hereby accepted on the conditions there in expressed.

RESOLUTION NO. 67645

BE IT RESOLVED by the Council of the City of San Diego, as follows: That permission be, and it is hereby granted to the U.S.Grant Hotel, by Orrin Chaffin, Manager, to place a band on 4th Avenue for a few hours; also to display lights (Kleig), on June 11th, 1938, to celebrate the opening of their new Rendezvous; all as petitioned for under Document No. 308153.

RESOLUTION NO. 67646

BE IT RESOLVED by the Council of the City of San Diego, as follows: That the Mayor and City Manager are hereby authorized to send a telegram to Messrs. Ed Izac and Wm. G. McAdoo to the effect that the Council favors the House Relief Bill as against the proposed Senate Committee amendments; for the reasons outlined in wire from the U.S.Conference of Mayors contained in Document No. 308154.

I HEREBY CERTIFY that the above and foregoing is a full, true and correct copy of Resolutions Nos. 67609, 67610, 67611, 67612, 67613, 67614, 67615, 67616, 67617, 67618, 67619, 67620, 67621, 67622, 67623, 67624, 67625, 67626, 67627, 67628, 67629, 67630, 67631, 67632, 67633, 67634, 67635, 67636, 67637, 67638, 67639, 67640, 67641, 67642, 67643, 67644, 67645 and 67646 of the Resolutions of the City of San Diego, California, as passed and adopted by the Council of said City on the 24th day of May, 1938.

FRED W. SICK

Acting City Clerk of the City of San Diego, California

By. Helen m. Willig Deputy.

RESOLUTION NO. 67647

BE IT RESOLVED by the Council of the City of San Diego, as follows:

That the City Attorney is hereby authorized to wire Representative Ed Izac as to the status of the tidelands property conveyed to the Government in Block 19, municipal tide lands, upon which there is a lease; pointing out that the Roscoe C. Bulger lease does not constitute an encumbrance.

RESOLUTION NO. 67648

RELATING TO PROPOSED ASSESSMENT FOR IMPROVEMENTS IN

PORTION OF DWIGHT STREET.

BE IT RESOLVED, By the Council of the City of San Diego, California, that it contemplates the passage of a resolution of intention to make certain improvements for which an assessment will be levied, and that it is hereby determined as follows:

1. That the proposed improvement consists of the grading, paving and otherwise improving of DWIGHT STREET, between the southerly prolongation of the east line of the Alley in Block 85, Amended Map of City Heights and the west line of Cherokee Avenue, in the City of San Diego, California.

2. That the boundary of the proposed district of lands to be assessed to pay the costs and expenses of said contemplated improvement is shown upon that certain plat on file in the office of the City Clerk of said City under Document No. 308111.

3. That said proposed improvement and said proposed assessment is to be done and made under the provisions of that certain act of the legislature of California commonly known and designated as the "Improvement Act of 1911" (Statutes of 1911, p. 730), and amend ments thereto.

4. That, after considering the preliminary report of the City Engineer thereon and having determined the above matters, the initial view of this Council is that the said contemplated improvement is one in which the probable assessments will not exceed the limitations set up by the "Special Assessment, Investigation, Limitation and Majority Protest Act of 1931."

BE IT FURTHER RESOLVED, that the City Clerk of said City of San Diego be, and he is hereby authorized and directed to mail, prepaid, post cards, each with an addressed reply post card attached thereto, with the return postage thereon guaranteed, giving notice of said contemplated action, by addressing and mailing said cards to each person to whom land in the proposed assessment district is assessed on the last equalized County Assessment Roll, at his address as shown upon such roll, and to any person, whether owner in fee or having a lien upon, or legal or equitable interest in any land within said proposed district, who has filed his name and address and the designation of the land in which he is interested with the said City Clerk. Said return post card as sent out shall be addressed to the City Clerk of San Diego; said Clerk shall file his affidavit of mailing such notices and must in clude therein a list of the names and addresses to whom such notices were sent, all in manner and form as provided by law.

Passed and adopted by the said Council of the said City of San Diego, California, this 31st day of May, 1938, by the following vote, to-wit: YEAS-Councilmen: Crandall, Wansley, Housh, Siebert and Mayor Benbough NAYS-Councilmen: None

ABSENT-Councilmen: Fish and Stannard

ATTEST: P.J.BENBOUGH

Mayor of the City of San Diego, California. FRED W. SICK

(SEAL)

Acting City Clerk of the City of San Diego, California. By CLARK M. FOOTE, JR

Deputy.

I HEREBY CERTIFY that the above and foregoing resolution was passed by the Council of the said City of San Diego, at the time and by the vote, above stated. FRED W. SICK

(SEAL)

Acting City Clerk of the City of San Diego, California By CLARK M. FOOTE, JR

Deputy.

RESOLUTION NO. 67649 LANDIS STREET.

WHEREAS, the Council of the City of San Diego proposes to adopt a resolution of intention under the Improvement Act of 1911, Stat. 1911, p. 730, and amendments thereto, for the grading, paving and otherwise improving of LANDIS STREET, between the east line of Villa Terrace and the west line of Pershing Avenue, in the City of San Diego, California; and

WHEREAS, the Council of the City of San Diego, pursuant to the authority vested in them by the provisions of the Improvement Act of 1911, and amendments thereto, will invite sealed proposals or bids for doing all of the work hereinbefore described, within said above described limits; NOW, THEREFORE, BE IT RESOLVED by the Council of the City of San Diego, as follows:

That in connection with said work and in accordance with the provisions of Art. XII of the Charter of the City of San Diego, this Council does hereby ascertain and declare that the prevailing rate of per diem wages paid by private employers in the City of San Diego for the same quality of service for a day of eight (8) hours for each craft, laborer, type of workman or mechanic needed to execute said work is as follows:

| Per 8 hour dayPer HourAsphalt raker $$5.00$ $$0.625$ Asphalt spreader 5.00 0.625 Auto mechanic 6.00 0.75 Backfill machine operator 6.00 0.75 Blacksmith 6.00 0.75 Blademan 6.00 0.75 Bricklayer 12.00 1.50 Bricklayer tender 7.00 0.875 Bulldozer operator 6.00 0.75 Bulldozer operator over 50 HP 10.00 1.25 Carpenter 8.00 1.00 Caulker 6.00 0.75 Line 10.00 1.25 | |
|--|--|
| Asphalt spreader 5.00 0.625 Auto mechanic 6.00 0.75 Backfill machine operator 6.00 0.75 Blacksmith 6.00 0.75 Blademan 6.00 0.75 Bricklayer 12.00 1.50 Bricklayer tender 7.00 0.875 Bulldozer operator 6.00 0.75 Bulldozer operator over 50 HP 10.00 1.25 Carpenter 8.00 1.00 Caulker 6.00 0.75 | |
| Auto mechanic 6.00 0.75 Backfill machine operator 6.00 0.75 Blacksmith 6.00 0.75 Blademan 6.00 0.75 Bricklayer 12.00 1.50 Bricklayer tender 7.00 0.875 Bulldozer operator 6.00 0.75 Bulldozer operator over 50 HP 10.00 1.25 Carpenter 8.00 1.00 Caulker 6.00 0.75 | |
| Backfill machine operator 6.00 0.75 Blacksmith 6.00 0.75 Blademan 6.00 0.75 Bricklayer 12.00 1.50 Bricklayer tender 7.00 0.875 Bulldozer operator 6.00 0.75 Bulldozer operator 6.00 0.75 Carpenter 8.00 1.00 Caulker 6.00 0.75 | |
| Blacksmith 6.00 0.75 Blademan 6.00 0.75 Bricklayer 12.00 1.50 Bricklayer tender 7.00 0.875 Bulldozer operator 6.00 0.75 Bulldozer operator over 50 HP 10.00 1.25 Carpenter 8.00 1.00 Caulker 6.00 0.75 | |
| Blademan 6.00 0.75 Bricklayer 12.00 1.50 Bricklayer tender 7.00 0.875 Bulldozer operator 6.00 0.75 Bulldozer operator over 50 HP 10.00 1.25 Carpenter 8.00 1.00 Caulker 6.00 0.75 | |
| Bricklayer 12.00 1.50 Bricklayer tender 7.00 0.875 Bulldozer operator 6.00 0.75 Bulldozer operator over 50 HP 10.00 1.25 Carpenter 8.00 1.00 Caulker 6.00 0.75 | |
| Bricklayer tender 7.00 0.875 Bulldozer operator 6.00 0.75 Bulldozer operator over 50 HP 10.00 1.25 Carpenter 8.00 1.00 Caulker 6.00 0.75 | |
| Bulldozer operator 6.00 0.75 Bulldozer operator over 50 HP 10.00 1.25 Carpenter 8.00 1.00 Caulker 6.00 0.75 | |
| Bulldozer operator over 50 HP 10.00 1.25 Carpenter 8.00 1.00 Caulker 6.00 0.75 | |
| Carpenter 8.00 1.00 Caulker 6.00 0.75 | |
| Caulker 6.00 0.75 | |
| | |
| | |
| $\begin{array}{c} \text{Clerk} \\ \text{Clerk} \\ \end{array} \begin{array}{c} 10.00 \\ 0.75 \\ \end{array}$ | |
| | |
| Compressor operator10.001.25Concrete mixerman10.001.25 | |
| Concrete spreader 5.00 0.625 | |
| Concrete tamper 5.00 0.625 | |
| Crane operator 9.00 1.125 | |
| $\begin{array}{c} \text{Driller} \\ \hline \end{array} \\ \\ \hline \end{array} \\ \\ \hline \end{array} \\ \hline \end{array} \\ \\ \hline \end{array} \\ \hline \\ \\ \hline \end{array} \\ \hline \end{array} \\ \hline \\ \\ \hline \end{array} \\ \hline \end{array} \\ \hline \\ \\ \hline \end{array} \\ \hline \\ \\ \hline \end{array} \\ \hline \end{array} \\ \\ \\ \hline \end{array} \\ \\ \hline \end{array} \\ \\ \\ \hline \end{array} \\ \\ \hline \end{array} \\ \\ \\ \\$ | |
| Drill sharpener 6.00 0:75 | |
| Electrician 10.00 1.25 | |
| Engineer, hoisting 10.00 1.25 | |
| Engineer, asphalt plant 10.00 1.25 | |
| Finish machine operator 6.00 0.75 | |
| Form setter 6:00 0.75 | |
| Jackhammer man 7.00 0.875 | |
| Kettleman, asphalt or lead 6.00 0.75 | |
| Laborer, common 5.00 0.625 | |
| Materialman 6.00 0.75 | |
| Pipelayer 6.00 0.75 | |
| Plumber 10.00 1.25 | |
| Powderman 6.00 0.75 | |
| Pumpman 6.00 0.75 | |
| Reinforcing steel worker 9.00 1.125 | |
| Road grader operator 6.00 0.75 | |
| Roller operator 10.00 1.25 | |
| Shovel operator, 1 yard and over 10.00 1.25 | |
| Shovel operator, less than 1 yard 8.00 1.00 | |

• .

Shovel fireman and watchman 7.00 0.875 Shovel oiler 6.00 0.75 . 5.00 Teamster 0.625 Tractor operator, over 50 HP 10.00 . 1.25 Tractor operator, 50 HP and under 6.00 0.75 Timekeeper 6.00 0.75 Trenching machine operator 1.25 10:00 Truck driver, 15,500 lbs and under 5.44 0.68 Truck driver, over 15,500 lbs 6.00 0.75 Watchman 5.00 -0.625 1.375 Welder 11.00 1.00 Skilled labor not above listed 8.00 Legal holidays, including Sundays and Saturdays where crafts work a five day week, and other overtime when permitted by law, to be paid for at the rate of time and one half. The foregoing schedule of prevailing rates of per diem wages and rates for overtime and legal holidays, is based, unless otherwise specified, upon a working day of eight hours. In the event that laborers, workmen and mechanics are employed less than eight hours per day, or other basis specified, the per diem wages shall be deemed to be that fraction of the foregoing rates that the number of hours of employment bears to eight hours, or other basis specified. Passed and adopted by the said Council of the said City of San Diego, California, this 31st day of May, 1938, by the following vote, to-wit: YEAS-Councilmen: Crandall, Wansley, Housh, Siebert and Mayor Benbough NAYS-Councilmen: None ABSENT-Councilmen: Fish and Stannard ATTEST: P.J.BENBOUGH Mayor of the City of San Diego, California. FRED W. SICK Acting City Clerk of the City of San Diego, California (SEAL) · By CLARK M. FOOTE, JR Deputy. I HEREBY CERTIFY that the above and foregoing resolution was passed by the Council of the said City of San Diego, at the time and by the vote, above stated. FRED W. SICK (SEAL) Acting City Clerk of the City of San Diego, California By CLARK M. FOOTE, JR Deputy. R E S O L U T I O N NO. 67650NORTH AND. SOUTH ALLEY IN BLOCK 109, UNIVERSITY HEIGHTS WHEREAS, the Council of the City of San Diego proposes to adopt a resolution of intention under the Improvement Act of 1911, Stat. 1911, p. 730, and amendments thereto, for the grading, paving and otherwise improving of the NORTH AND SOUTH ALLEY IN BLOCK 109, UNIVERSITY HEIGHTS, between the south line of Meade Avenue and the north line of the east and west alley in said Block 109, University Heights, in the City of San Diego, California; and WHEREAS, the Council of the City of San Diego, pursuant to the authority vested in them by the provisions of the Improvement Act of 1911, and amendments thereto, will invite sealed proposals or bids for doing all of the work hereinbefore described, within said above described limits; NOW, THEREFORE, BE IT RESOLVED by the Council of the City of San Diego, as follows: That in connection with said work and in accordance with the provisions of Art. XII of the Charter of the City of San Diego, this Council does hereby ascertain and declare that the prevailing rate of per diem wages paid by private employers in the City of San Diego for the same quality of service for a day of eight (8) hours for each craft, laborer, type of workman or mechanic needed to execute said work is as follows: Per hour Per B hour day \$0.625 Asphalt raker \$ 5.00 5.00 Asphalt spreader 0.625 Auto mechanic 6.00 . 0.75 Backfill machine operator 6.00 0.75 Blacksmith 6.00 0.75 Blademan 6.00 0.75 Bricklayer 12.00 1.50 Bricklayer tender 7.00 0.875 Bulldozer operator 6.00

49

| Cement finisher | 10.00 | 1.25 |
|-----------------------------------|-------|--------|
| Clerk | 6.00 | 0.75 |
| Compressor operator | 10.00 | 1.25 |
| Concrete mixerman | 10.00 | 1.25 |
| Concrete spreader | 5.00 | 0.625 |
| Concrete tamper | 5.00 | 0.625 |
| Crane operator | 9.00 | 1.125 |
| Driller | 7.00 | .0.875 |
| Drill sharpener | 6.00 | 0.75 |
| Electrician | 10.00 | 1.25 |
| Engineer, hoisting | 10.00 | 1.25 |
| Engineer, asphalt plant | 10.00 | 1.25 |
| Finish machine operator | 6.00 | 0.75 |
| Form setter | 6.00 | 0.75 |
| Jackhammer man | 7.00 | 0.875 |
| Kettleman, asphalt or lead | 6.00 | 0.75 |
| Laborer, common | 5.00 | 0.625 |
| Materialman | 6.00 | 0.75 |
| Pipelayer · | 6.00 | 0.75 |
| Plumber | 10.00 | 1.25 |
| Powderman | 6.00 | 0.75 |
| Pumpman | 6.00 | 0.75 |
| Reinforcing steel worker | 9.00 | 1.125 |
| Road grader operator | 6.00 | 0.75 |
| Roller operator | 10.00 | 1.25 |
| Shovel operator, 1 yard and over | 10.00 | 1.25 |
| Shovel operator, less than 1 yard | 8.00 | 1.00 |
| Shovel fireman and watchman | 7.00 | 0.875 |
| | | |

10.00

8.00

6.00

Bulldozer operator over 50 HP

Carpenter

Caulker

0.75

1.25

1.00

0.75

6.00 0.75 Shovel oiler 0.625 5.00 Teamster -Tractor operator, over 50 HP 10.00 1.25 Tractor operator, 50 HP and under 6.00 0.75 Timekeeper 6.00 0.75 10.00 1.25 Trenching machine operator Truck driver, 15,500 lbs and under 5.44 0.68 Truck driver, over 15,500 lbs 6.00 0..75 5.00 . 0.625 Watchman 11.00 1.375 Welder Skilled laboranot above listed -8100 1.00 Legal holidays, including Sundays and Saturdays where crafts work a five day week and other overtime when permitted by law, to be paid for at the rate of time and one half. The foregoing schedule of prevailing rates of per diem wages and rates for overtime and legal holidays, is based, unless otherwise specified, upon a working day of eight hours. In the event that laborers, workmen and mechanics are employed less than eight hours per day, or other basis specified, the per diem wages shall be deemed to be that fraction of the foregoing rates that the number of hours of employment bears to eight hours, or other basis specified. Passed and adopted by the said Council of the saidCity of San Diego, California, this 31st day of May, 1938, by the following vote, to-wit: YEAS-Councilmen: Crandall, Wansley, Housh, Siebert and Mayor Benbough NAYS-Councilmen: None ABSENT-Councilmen: Fish and Stannard ATTEST: P.J.BENBOUGH Mayor of the City of San Djego, California FRED W. SICK Acting City Clerk of the City of San Diego, California (SEAL) By CLARK M. FOOTE, JR Deputy. I HEREBY CERTIFY that the above and foregoing resolution was passed by the Council of the said City of San Diego, at the time and by the vote, above stated. FRED W. SICK (SEAL) Acting City Clerk of the City of San Diego, California By CLARK M. FOOTE, JR Deputy. RESOLUTION NO. 67651 ALLEY IN BLOCK 145, UNIVERSITY HEIGHTS WHEREAS, the Council of the City of San Diego proposes to adopt a resolution of intention under the Improvement Act of 1911, Stat. 1911, p. 730, and amendments thereto, for the grading, paving and otherwise improving of the ALLEY IN BLOCK 145, UNIVERSITY HEIGHTS, between the north line of Polk Avenue and the south line of Howard Avenue; and WHEREAS, the Council of the City of San Diego, pursuant to the authority vested in them by the provisions of the Improvement Act of 1911, and amendments thereto, will invite sealed proposals or bids for doing all of the work hereinbefore described, within said above described limits; NOW, THEREFORE, BE IT RESOLVED by the Council of the City of San Diego, as follows: That in connection with said work and in accordance with the provisions of Art. XII of the Charter of the City of San Djego, this Council does hereby ascertain and declare that the prevailing rate of per diem wages paid by private employers in the City of San Diego for the same quality of service for a day of eight (8) hours for each craft, laborer, type of workman or mechanic needed to execute said work is as follows: Per 8 hour day Per hour \$0.625 \$ 5.00 Asphalt raker 0.625 5.00 Asphalt spreader 0.75 6.00 Auto mechanic 6.00 0.75 Backfill machine operator 6.00 0.75 Blacksmith 6.00 0.75 Blademan 12.00 1.50 Bricklayer 7.00 0.875 Bricklayer tender 6.00 0.75 Bulldozer operator 1.25 Bulldozer operator over 50 HP 10.00 1.00 8.00 Carpenter 0.75 6.00 Caulker 1.25 10.00 Cement finisher 0.75 6.00 Clerk

50

| Concrete spreader | 5.00 | 0.625 |
|-----------------------------------|-------|-------|
| Concrete tamper | 5.00 | 0.625 |
| Crane operator | 9.00 | 1.125 |
| Driller | 7.00 | 0.875 |
| Drill sharpener | 6.00 | 0.75 |
| Electrician | 10.00 | 1.25 |
| Engineer, hoisting | 10.00 | 1.25 |
| Engineer, asphalt plant | 10.00 | 1.25 |
| Finish machine operator | 6.00 | 0.75 |
| Form setter | 6.00 | 0.75 |
| Jackhammer man | 7.00 | 0.875 |
| Kettleman, asphalt or lead | 6.00 | 0.75 |
| Laborer, common | 5.00 | 0.625 |
| Materialman | 6.00 | 0.75/ |
| Pipelayer | 6.00 | 0.75 |
| Plumber | 10.00 | 1.25 |
| Powderman | 600 | 0.75 |
| Pumpman | 6.00 | 0.75 |
| Reinforcing steel worker | 9.00 | 1.125 |
| Road grader operator | 6.00 | 0.75 |
| Roller operator | 10.00 | 1.25 |
| Shovel operator, 1 yard and over | 10.00 | 1.25 |
| Shovel operator, less than 1 yard | 8.00 | 1.00 |
| Shovel fireman and watchman | 7.00 | 0:875 |
| Shovel oiler | 6.00 | 0.75 |
| Teamster | 5.00 | 0.625 |
| Tractor operator, over 50 HP | 10.00 | 1.25 |
| Tractor operator, 50 HP and under | 6.00 | 0.75 |
| racion operator, of mathematic | | |

Compressor operator

Concrete mixerman

10.00

10:00

1.25

1.25

Timekeeper 6.00 0.75 Trenching machine operator 10.00 1.25 Truck driver, 15,500 lbs and under 5.44 0.68 Truck driver, over 15,500 lbs 6.00 0.75 Watchman 5.00 0.625 Welder 1.375 11.00 Skilled labor not above listed 8.00 • 1.00 Legal holidays, including Sundays and Saturdays where crafts work a five day week, and other overtime when permitted by law, to be paid for at the rate of time and one half. The foregoing schedule of prevailing rates of per diem wages and rates for overtime and legal holidays, is based, unless otherwise specified, upon a working day of eight hours. In the event that laborers, workmen and mechanics are employed less than eight hours per day, or other basis specified, the per diem wages shall be deemed to be that fraction of the foregoing rates that the number of hours of employment bears to eight hours, or other basis specified. Passed and adopted by the said Council of the said City of San Diego, California, this 31st day of May, 1938, by the following vote, to-wit: YEAS-Councilmen: Crandall, Wansley, Housh, Siebert and Mayor Benbough NAYS-Councilmen: None ABSENT-Councilmen: Fish and Stannard ATTEST: P.J.BENBOUGH Mayor of the City of San Djego, California FRED W. SICK Acting City Clerk of the City of San Diego, California (SEAL) By CLARK M. FOOTE, JR Deputy. I HEREBY CERTIFY that the above and foregoing resolution was passed by the Council of the said City of San Diego, at the time and by the vote, above stated. FRED W. SICK Acting City Clerk of the City of San Diego, California (SEAL) By CLARK M. FOOTE, JR Deputy. RESOLUTION NO. 67652 APPOINTING TIME AND PLACE FOR HEARING PROTESTS, AND DIRECTING CLERK TO GIVE NOTICE OF SAID HEARING. UNIVERSITY AVENUE LIGHTING DISTRICT NO.3. WHEREAS, the City Engineer of the City of San Diego, California, having made and filed on the 27th day of May, 1938, with the Clerk of the Council of said City of San Diego a report, in writing, as required by Resolution of Intention No. 67613, adopted by said Council on the 24th day of May, 1938, and on file in the office of the City Clerk of said City. and said Clerk having presented the said report to said Council for consideration, and said report appearing in all particulars to be in the form and substance required by law, NOW THEREFORE, BE IT RESOLVED by the Council of the City of San Diego as follows: That Tuesday, the 28th day of June, 1938, at 10:00 o'clock in the forenoon of said day, and the Council Chamber on the second floor of the City Hall, situate on the southwest corner of Fifth Avenue and G Street, in said City of San Diego, be, and the same hereby are, appointed as the time and place for hearing protests in relation to the following proposed improvement, to-wit: The furnishing of electric current for the lighting of the ornamental street lights located on the following streets, in the City of San Diego, California, to-wit: UNIVERSITY AVENUE between Boundary Street and Euclid Avenue; 34TH STREET between the westerly prolongation of the north line of University Avenue and the westerly prolongation of the south line of Lot 4, Block 192, Amended Map of City Heights; and 43RD STREET between the south line of University Avenue and a line parallel to and distant 150 feet south of the south line of University Avenue. Such furnishing of electric current shall be for a period of one year from and including August 7, 1938, to-wit, to and including August 6, 1939. And said Clerk of said Council is hereby directed to cause to be conspicuously posted along all streets and parts of streets and other public places and rights of way owned or held by said City where any work or improvement described in said Resolution of

51

Intention is to be done or made, notices of the passage of said Resolution of Intention and of the filing of said report, in the manner and in the form required by law, and shall also cause a notice similar in substance to be published by two consecutive insertions in The San Diego Sun, a daily newspaper published and circulated in the City of San Diego, said newspaper being hereby designated by said Council for that purpose.

And said Clerk is hereby further directed to post and publish the said notice, as above provided, at least ten days before the date set for the hearing of said protests. Passed and adopted by the said Council of the said City of San Diego, California, this 31st day of May, 1938, by the following vote, to-wit: YEAS-Councilmen: Crandall, Wansley, Housh, Siebert and Mayor Benbough NAYS-Councilmen: None ABSENT-Councilmen: Fish and Stannard ATTEST: P.J.BENBOUGH Mayor of the City of San Diego, California FRED W. SICK (SEAL) Acting City Clerk of the City of San Diego, California By CLARK M. FOOTE, JR Deputy. I HEREBY CERTIFY that the above and foregoing resolution was passed by the Council of the said City of San Diego, at the time and by the vote, above stated. FRED W. SICK Acting City Clerk of the City of San Diego, California (SEAL) By CLARK M. FOOTE, JR Deputy. RESOLUTION OR INTENTION NO. 67653 OCEAN BEACH LIGHTING DISTRICT NUMBER ONE RESOLVED that it is the intention of the Council of the City of San Diego, California, pursuant to the provisions of the "Lighting District Ordinance of 1938", to order the following work to be done and improvement to be made in said City, to-wit: The furnishing of electric current for the lighting of the ornamental street lights located on the following streets, in the City of San Diego, California, to-wit:

ABBOTT STREET between Newport Avenue and West Point Loma Boulevard; NEWPORT AVENUE between Abbott Street and Sunset Cliffs Boulevard; SANTA MONICA AVENUE between Abbott Street and Bacon Street; BACON STREET between Newport Avenue and Santa Monica Avenue; and VOLTAIRE STREET between Abbott Street and Froude Street.

Such furnishing of electric current shall be for the period of one year, from and including August 14, 1938, to-wit, to and including August 13, 1939. Said work of improvement shall be done in all respects according to, at the

places shown by and of the materials provided for, in the plans and specifications therefor to be hereafter prepared by the City Engineer and furnished to this Council, as hereinafter set forth.

That the exterior boundaries of the district in said City of San Diego to be bene fited by said improvement, and to be assessed to pay the costs and expenses thereof, and to be known as the assessment district, are hereby specified as follows, to-wit:

Beginning at the intersection of the northeasterly line of Santa Monica Avenue with the northwesterly line of Bacon Street; thence southeasterly in a direct line to a point on the southwesterly line of Santa Monica Avenue distant 25 feet southeasterly from the southeasterly line of Bacon Street; thence southwesterly along a line parallel to and distant 25 feet southeasterly from the southeasterly line of Bacon Street to a point dis-tant 140 feet northeasterly from the northeasterly line of Newport Avenue; thence southeasterly along a line parallel to and distant 140 feet northeasterly from the northeasterly line of Newport Avenue to the northwesterly line of Sunset Cliffs Boulevard; thence south-westerly along the northwesterly line of Sunset Cliffs Boulevard to a point distant 140 feet southwesterly from the southwesterly line of Newport Avenue; thence northwesterly along a line parallel to and distant 140 feet southwesterly from the southwesterly line of Newport Avenue to the most westerly corner of Lot 46, Block 72, Ocean Beach; thence northeasterly in a direct line to the most southerly corner of Lot 1, Block 72, Ocean Beach; thence northwesterly along the southwesterly line of said Lot 1, and its northwesterly prolongation, to an intersection with the southwesterly prolongation of the northwesterly mline of Abbott Street; thence northeasterly, in a direct line to the most southerly corner of Block 80, Ocean Beach; thence northeasterly along the southwesterly line of said Block 80 to the northwesterly corner thereof; thence easterly in a direct line to the most westerly corner of Lot 14, Block 79, Ocean Beach; thence northeasterly along a line parallel to and distant 25 feet northwesterly from the northwesterly line of Abbott Street to the southwesterly line of Brighton Avenue; thence northeasterly in a direct line to the most westerly corner of Lot 17, Block 85, Ocean Beach Extension; thence northeasterly along a line parallel to and dis-tant 40 feet northwesterly from the northwesterly line of Abbott Street to the southwesterly line of Ocean Bay Beach; thence northwesterly along the southwesterly line of Ocean Bay Beach to the most westerly corner of Lot 19, Block 91, Ocean Bay Beach; thence northeasterly along a line parallel to and distant 100 feet northwesterly from the northwesterly line of Abbott Street to the southwesterly line of the alley in Block 96, Ocean Bay Beach; thence southeasterly in a direct line to the most westerly corner of Lot 18, Block 96, Ocean Bay Beach; thence northeasterly along a line parallel to and distant 25 feet northwesterly from the northwesterly line of Abbott Street to the southwesterly line of Lot 14, Block 105, Wonder-land Beach; thence northwesterly along the southwesterly line of said Lot 14, to the most westerly corner thereof; thence northeasterly along a line parallel to and distant 75 feet northwesterly from the northwesterly line of Abbott Street to the southerly line of West Point Loma Boulevard; thence easterly along the southerly line of West Point Loma Boulevard to an intersection with the northwesterly prolongation of the northeasterly line of Lot 5, Block 102, Ocean Bay Beach; thence southeasterly in a direct line to the northeasterly corner of said Lot 5; thence southerly along the easterly line of said Lot 5 to the most south-erly corner thereof; thence southwesterly along a line parallel to and distant 100 feet southeasterly from the southeasterly line of Abbott Street to the most easterly corner of Lot 4, Block 98, Ocean Bay Beach; thence southeasterly along a line parallel to and distant 100 feet northeasterly from the northeasterly line of Voltaire Street to the northwesterly line of Froude Street; thence southwesterly along the northwesterly line of Froude Street to the northeasterly line of the alley in Block 14, Ocean Beach Park; thence northwesterly along the northeasterly line of said alley and its northwesterly prolongation to the northwesterly line of Ocean Beach Park; thence northeasterly along the northwesterly line of Ocean Beach Park to the most southerly corner of Lot 8, Block 94, Ocean Bay Beach; thence northwesterly along the southwesterly line of said Lot 8 to the most westerly corner thereof; thence southwesterly in a direct line to the most southerly corner of Lot 25, Block 95, Ocean Bay Beach; thence northwesterly along a line parallel to and distant 100 feet southwesterly from the southwesterly line of Voltaire Street to a point distant 100 feet southeasterly from the southeasterly line of Abbott Street; thence southwesterly, along a line parallel to and distant 100 feet southeasterly from the southeasterly line of Abbott Street to the southwesterly line of Ocean Bay Beach; thence northwesterly along the southwesterly line of Ocean Bay Beach to the most easterly corner of Lot 1, Block 87, Ocean Beach Exten-sion No. 2; thence southwesterly along a line parallel to and distant 40 feet southeasterly from the southeasterly line of Abbott Street to the northeasterly line of Brighton Avenue; thence southwesterly in a direct line to the most easterly corner of Lot 48, Block 76, Ocean Beach; thence southwesterly along a line parallel to and distant 25 feet southeasterly the southeasterly line of Abbott Street to the most easterly corner of Lot 1, Block 74, Ocean Beach; thence southeasterly along a line parallel to and distant 140 feet northeaster ly from the northeasterly line of Santa Monica Avenue to the northwesterly line of Bacon Street; thence southwesterly along the northwesterly line of Bacon Street to the northeasterly line of Santa Monica Avenue, which point is the place of beginning; excepting therefrom all public streets, roads, alleys, avenues and highways. Said Council does hereby order that the entire amount of the costs and expenses

of said improvement shall be assessed upon the district above described.

That the proposed improvement is hereby referred to the City Engineer of said City, and said City Engineer is hereby directed to make and file, with the Clerk of said Council, a report, in writing, presenting the following:

1. Plans and specifications for the work required in order to make said improvements;

2. An estimate of the cost of said improvement and of the incidental expenses in connection therewith;

3. A diagram showing the district referred to, and also the boundaries and dimensions of the respective subdivisions of the land within said district, each of which subdivisions shall be given a separate number in red ink upon said diagram.

4. A proposed assessment of the total amount of the costs and expenses of the proposed improvement upon the several subdivisions of land in said district in proportion to the estimated benefits to be received by such subdivisions, respectively, from said improvement. Said assessment shall refer to such subdivisions upon said diagram by the respective red ink numbers thereof, and shall show the names of the owners, if known, otherwise designating them as unknown. No mistake in the name of the owner of any parcel of land shall affect the validity of the assessment thereon.

5. BE IT FURTHER RESOLVED that this Council by virtue of authority vested in it by provisions of "Lighting District Ordinance of 1938" does hereby determine to exercise the right, to the exclusion of all other bidders, to acquire in the name of the City of San Diego, California, at the sale for any delinquency arising from the non-payment of any assessment which shall be made and levied in these proceedings, any lien which shall accrue, or any property which is required to be sold, under the provisions of said ordinance appertaining to said proceedings, for the non-payment of any such assessment or any delinquency incurred by the non-payment thereof. 6. That the Auditor and Controller of the City of San Diego, California, be, and he is hereby designated for the purpose and is hereby directed to attend at any sale of property to be made for any delinquency of any assessment to be made and levied in this proceeding and at such sale he is hereby empowered to bid in and acquire, in the name of the City of San Diego, California, to the exclusion of other bidders, all liens and delinquent property at such delinquent sales. This proceeding shall be designated as Ocean Beach Lighting District Number One. Passed and adopted by the said Council of the said City of San Diego, California, this 31st day of May, 1938, by the following vote, to-wit: YEAS-Councilmen: Crandall, Wansley, Housh, Siebert and Mayor Benbough NAYS-Councilmen: None ABSENT-Councilmen: Fish and Stannard ATTEST: P.J.BENBOUGH Mayor of the City of San Diego, California FRED W. SICK Acting City Clerk of the City of San Diego, California (SEAL) By CLARK M. FOOTE, JR Deputy. I HEREBY CERTIFY that the above and foregoing resolution was passed by the Council of the said City of San Diego, at the time and by the vote, above stated. FRED W. SICK Acting City Clerk of the City of San Diego, California (SEAL) By CLARK M. FOOTE, JR Deputy. RESOLUTION NO. 67654 BE IT RESOLVED by the Council of the City of San Diego, as follows: That the City Engineer is hereby directed to furnish the Council with a diagram of the property affected and benefited by the work and improvement on Alley in Block 4, Amended Map of Subdivision of Lots 7 to 17, Inclusive, Block N, Teralta, as particularly described in Resolution of Intention No. 67239 and to be assessed to pay the expenses thereof. RESOLUTION NO. 67655 BE IT RESOLVED by the Council of the City of San Diego, as follows: That a passenger loading zone of eighteen (18) feet be and it is hereby establish ed at the entrance to the First Presbyterian Church, on the west side of Fourth Avenue, north of Date Street. RESOLUTION NO. 67656 BE IT RESOLVED by the Council of the City of San Diego, as follows: That a loading and unloading zone of eighteen (18) feet be and it is hereby authorized at the rear entrance to the Colonial Apartment Hotel, on the northerly side of Jenner Street, westerly of Prospect Street. That a red set back zone of fifteen (15) feet be and it is hereby established on the northerly side of Jenner Street, at its intersection with Prospect Street. RESOLUTION NO. 67657 BE IT RESOLVED by the Council of the City of San Diego, as follows: That the deed of James J. Jackson, executed in favor of the City of San Diego, bearing date May 24, 1938, conveying to said City an easement and right of way for sewer

h

bearing date May 24, 1938, conveying to said City an easement and right of way for sewer purposes through, along and across the westerly 40 feet of Lots 40, 41 and 42, in Block 75, of University Heights, according to Amended Map thereof made by G.A.d'Hemecourt in Book 8, page 36, et seq. of Lis Pendens, in the office of the County Recorder of San Diego County, California, be, and the same is hereby accepted on the conditions therein expressed; And the City Clerk of said City is hereby authorized and directed to file the

said deed of record in the office of the County Recorder of San Diego County, California, together with a certified copy of this resolution.

RESOLUTION NO. 67658

BE IT RESOLVED by the Council of the City of San Diego, as follows:

That the interested City Departments are hereby authorized and directed to stop the property owner and building contractor at 4393 Santa Monica Avenue temporarily from proceeding with the construction. The matter of the distance this structure is being built from the property line is hereby referred to the City Planning Commission.

RESOLUTION NO. 67659

BE IT RESOLVED by the Council of the City of San Diego, as follows: That the petition of Merchants for one-hour parking, or longer, on Fifth Avenue, between Market and G Streets, as contained in Document No. 307518, be and it is hereby denied.

RESOLUTION NO. 67660

BE IT RESOLVED by the Council of the City of San Diego, as follows: That, providing the dry weeds and grass close to where the tent will be located is cleared, so as to be safe from fire, and providing all construction and electrical installation is erected in a safe and approved manner, and providing that interested citizens retain their right to protest, and providing that no musical wind instruments shall be used and the closing hour for the services shall be 9:30 P.M., permission is hereby granted to the Seventh Day Advantist Church, by R.Allan Anderson, Box 584, Arlington, California, to erect and operate a tent with a seating capacity of about 1200 on the northeast corner of Lincoln Avenue and Ohio Street; holding Bible and health lectures from June 20th to September 10th, 1938.

RESOLUTION NO. 67661

BE IT RESOLVED by the Council of the City of San Diego, as follows: That, providing the weeds and grass are cleaned off the lot close to where the tent is to be located, so as to be safe from fire, and further provided that all work, arrangement, construction and electrical installation is erected in a safe and approved manner, permission is hereby granted to the First Brethren Church, by Paul R. Bauman, to erect and operate a tent for religiousservices at the northwest corner of Georgia Street and El Cajon Boulevard, conducting services from June 5th to July 4th, 1938. Permission is also granted for the use of temporary wiring and lighting equipment. It is understood that the tent will be 40 X 70 feet in size.

RESOLUTION NO. 67662

BE IT RESOLVED by the Council of the City of San Diego, as follows: That Document No. 308190, a petition from Gutierrez Brothers for permission to operate a tent show at the corner of Logan Avenue and Crosby Street on June 9th, 10th, 11th and 12th, 1938, with a seating capacity of 300; and Document No. 308191, requesting a city license at the rate of \$10.00 per day for this show; are hereby referred to the City Manager with power to act.

RESOLUTION NO. 676633

BE IT RESOLVED by the Council of the City of San Diego, as follows: That the petition of the Full Gospel Tabernacle, 6th Avenue and Fir Street, for street meeting permit at either the northwest or southeast corners of 6th Avenue and Broadway, on Saturday evenings, is hereby denied.

RESOLUTION NO. 67664

BE IT RESOLVED by the Council of the City of San Diego, as follows: That the City Attorney is hereby authorized and directed to draft an ordinance establishing a fifteen-minute parking zone on the east side of Third Avenue, for 100 feet north of Cedar Street, and on the north side of Cedar Street, between Third and Fourth Avenues.

RESOLUTION NO. 67665

BE IT RESOLVED by the Council of the City of San Diego, as follows: That the petition of the Germany Building, by Max Mayer, 2165 Albatross Street, for a loading and unloading zone of eighteen feet on the south side of G Street, just west of Ninth Avenue, be and it is hereby denied.

RESOLUTION NO. 67666

BE IT RESOLVED by the Council of the City of San Diego, as follows: That the petition of the Davis Bait House, 439 - Fifth Avenue, for a loading and unloading zone at the address mentioned, be and it is hereby denied.

RESOLUTION NO. 676677

BE IT RESOLVED by the Council of the City of San Diego, as follows: That permission be, and it is hereby granted to Leslie J. Jackson and Mertie L. Jackson, 4376 Maryland Street, to erect a one-car garage in Zone R-4 with no side yard and with no rear yard, on the west sixty feet of Lot 1, Block 22, Normal Heights.

That a variance to the restrictions of Section 8a of Ordinance No. 8924 as amended of the Ordinances of the City of San Diego, California, be and it is hereby granted, in so far as said restrictions relate to the property mentioned above.

RESOLUTION NO. 67668

BE IT RESOLVED by the Council of the City of San Diego, as follows: That, providing a setback of twenty (20) feet is maintained on Evergreen Street, permission is hereby granted to Harold L. Caulkins, 1265 Lincoln Avenue, to build houses facing on Evergreen Street on Lots 5 and 6, Block 49, Roseville, in Zone R-1, with a ten (10) foot setback on Emerson Street.

That a variance to the restrictions of Ordinance No. 32, New Series, of the Ordinances of the City of San Diego, California, be and it is hereby granted, in so far as said restrictions relate to the property mentioned above.

RESOLUTION NO. 67669

BE IT RESOLVED by the Council of the City of San Diego, as follows:

54

That the petition for a special setback ordinance on Wilshire Terrace, contained in Document No. 308248, to allow building construction to the front property line on portions of Wilshire Terrace; also, adjacent to a portion of Florida Street; be and said petition is hereby denied.

RESOLUTION NO. 67670

BE IT RESOLVED by the Council of the City of San Diego, as follows: That the claim of Mrs. Adeline B. Thomas, 839 East Seventh Street, National City, filed on April 26, 1938, against the City of San Diego, in the amount of \$1500.00; alleged to be due on account of damage by excess water which flowed down Chollas Valley causing refuse, trash, lumber, mud, silt and other substances to be deposited upon property owned by her; be and said claim is hereby denied.

RESOLUTION NO. 67671

BE IT RESOLVED by the Council of the City of San Diego, as follows:

That the claim of Robert McPherson, represented by Stanley A. Phipps, 1023 Rowan Building, Los Angeles, California, filed on May 17, 1938, against the City of San Diego, in the amount of \$80.25; alleged to be due on account of property damage by a City-owned truck colliding with claimant's automobile; be and said claim is hereby denied.

RESOLUTION NO. 67672

BE IT RESOLVED by the Council of the City of San Diego, as follows:

That the request of the City Planning Commission, by H.B.Yakel, President, that Glenn Rick, City Planning Engineer, be sent to the National Planning Conference in Minneapolis on June 20th to 22nd, 1938, with expenses paid by the City, be and said request is hereby denied.

RESOLUTION NO. 67673

BE IT RESOLVED by the Council of the City of San Diego, as follows: That the request of the Union and Tribune, by A.K.Whyte, that the City arrange for a full page advertisement in their special Vacation Edition, at a total cost of \$504.00, is hereby granted. The requisition for this amount is to be drawn on the Promotional Advertising Fund.

RESOLUTION NO. 67674 BE IT RESOLVED by the Council of the City of San Diego, as follows: That the City Manager is hereby instructed to present a proposal on the matter of the annual audit; to be submitted to the Council at the next regular meeting.

RESOLUTION NO. 67675

BE IT RESOLVED by the Council of the City of San Diego, as follows: That the City Auditor and Comptroller of said City be, and he is hereby authorized and directed to transfer the sum of \$65.00 from "Maintenance and Support," to "Outlay," City Auditor and Comptroller's Fund, as provided by Section 7 of Ordinance No. 1188 (New Series) of the ordinances of said City.

May 28, 1938. Approved as to funds available G.F.WATERBURY, CityAuditor and Comptroller.

R E S O L U T I O N NO. 67676 BE IT RESOLVED by the Council of the City of San Diego, as follows: That Councilman John S. Siebert is hereby appointed as Vice Mayor.

RESOLUTION NO. 67677

BE IT RESOLVED by the Council of the City of San Diego, as follows: That Councilman Herbert E. Fish is hereby appointed as a member of the City Planning Commission.

 $\mathbf{R} \in \mathbf{S} \circ \mathbf{L} \cup \mathbf{T} \mathbf{I} \circ \mathbf{N} \circ \mathbf{NO} \cdot \mathbf{67678}$

BE IT RESOLVED by the Council of the City of San Diego, as follows: That Councilman Bruce R. Stannard is hereby appointed on the Municipal Traffic Commission, to succeed himself.

I HEREBY CERTIFY that the above and foregoing is a full, true and correct copy of Resolutions Nos. 67647, 67648, 67649, 67650, 67651, 67652, 67653, 67654, 67655, 67656, 67657, 67658, 67659, 67660, 67661, 67662, 67663, 67664, 67665, 67666, 67667, 67668, 67669, 67670, 67671, 67672, 67673, 67674, 67675, 67676, 67677 and 67678 of the Resolutions of the City of San Diego, California, as passed and adopted by the Council of said City on the 31st day of May. 1938;

> FRED W. SICK Acting City Clerk of the City of San Diego, California

Helen m. Willig DEPUTY.

RESOLUTION NO. 67679

BE IT RESOLVED by the Council of the City of San Diego, as follows: That the Chief Inspector of the joint City-County Administration Building on the Civic Center Site be, and he is hereby authorized and directed to employ a consulting landscape architect to act jointly for the City and County of San Diego, and assist said Chief Inspector in supervising the Civic Center Landscaping Project now in progress at the Civic Center Site, at a total compensation of not to exceed \$500.00, which compensation shall be paid from the San Diego Civic Center Completion Construction Fund; and one-half of which said compensation shall be paid by The City of San Diego and one-half by the County of San Diego.

BE IT FURTHER RESOLVED that this resolution shall be null and void and of no

force and effect unless and until the Board of Supervisors of the County of San Diego shall have passed and adopted a resolution identical in substance and effect. Presented by: JOHN S. SIEBERT Approved as to form by: H.B.DANIEL Passed and adopted by the said Council of the said City of San Diego, California. this 7th day of June, 1938, by the following vote, to-wit: YEAS-Councilmen: Crandall, Wansley, Housh, Siebert and Mayor Benbough NAYS-Councilmen: None ABSENT-Councilmen: Fish and Stannard ATTEST: P.J.BENBOUGH Mayor of the City of San Diego, California FRED W. SICK (SEAL) Acting City Clerk of the City of San Diego. California By CLARK M. FOOTE, JR Deputy. I HEREBY CERTIFY that the above and foregoing resolution was passed by the Council of the said City of San Diego, at the time and by the vote, above stated. FRED W. SICK (SEAL) Acting City Clerk of the City of San Djego, California By CLARK M. FOOTE, JR Deputy. RESOLUTION NO. 67680 LANDIS STREET BE IT RESOLVED by the Council of the City of San Diego, as follows: That the plans, drawings, typical cross-sections, profiles and specifications for the grading and paving of LANDIS STREET, in said City, between the east line of Villa Terrace and the west line of Pershing Avenue, as prepared by the City Engineer of the City

of San Diego and filed in the office of the City Clerk of said City on May 20, 1938, under Document No. 308098, be, and the same are hereby approved and adopted as the official plans, drawings, typical cross-sections, profiles and specifications for said work and improvement.

BE IT FURTHER RESOLVED that that certain Plat No. 1726, showing the exterior boundaries of the district to be included in the assessment for the work and improvement upon the said alley hereinabove mentioned, be, and the same is hereby approved; and the City Clerk of said City is hereby directed to file said plat in the office of the City Engineer of said City.

> RESOLUTION OF INTENTION NO. 67681 LANDIS STREET

RESOLVED that it is the intention of the Council of the City of San Diego, California, to order the following work to be done and improvement to be made in said City, to-wit:

That portions of LANDIS STREET in the City of San Diego, between the east line of Villa Terrace and the west line of Pershing Avenue, be graded, and the subgrade prepared and paved with a Portland cement concrete pavement.

All of the said work hereinbefore generally described shall be constructed in the manner, at the locations, within the limits, of the materials, and of the dimensions as shown upon and in accordance with the plans, profiles, drawings, typical cross-sections and specifications therefor contained in Document No. 308098, on file in the office of the City Clerk of said City, and copies of which are on file in the office of the City Engineer of said City, and by this reference thereto all said plans, profiles, drawings, typical cross-sections and specifications are made a part hereof.

The said Council hereby determines and declares that serial bonds shall be issued to represent each assessment of twenty-five dollars or more remaining unpaid after the full expiration of thirty days from the date of the warrant, to represent the expenses of said work and improvement. Said serial bonds shall extend over a period ending nine years from the second day of January next succeeding the fifteenth day of the next October following their date, and an even annual proportion of the principal sum thereof shall be payable by coupon on the second day of January every year after the fifteenth day of the next October following their date until the whole is paid. Said bonds shall bear interest at the rate of six per cent per annum, interest payable semi-annually by coupon, on all sums unpaid until the whole of said principal and interest are paid. Said bonds shall be issued and the principal and interest thereof shall be paid under and in pursuance of the Improvement Act of 1911, and amendments thereto.

That the contemplated work and improvement hereinbefore mentioned is in the opinion of said Council of more than local and ordinary public benefit, and the expenses of such work and improvement are made chargeable upon the district hereinafter described, and said Council does hereby declare said district to be the district benefited by said work and improvement, and to be assessed to pay the costs and expenses thereof. Said district is described as follows, to-wit: All that real property in the said City of San Diego included within the exterior boundary lines of said district, as shown upon that certain plat No. 1726, indicating the exterior boundary lines of such district, which plat, approved by the Council, is on file in the office of the City Engineer of said City; excepting therefrom all public streets, roads, alleys, avenues and highways. Reference is hereby made to said plat for a particular description of such district.

The Council in accordance with the provisions of Art. XII of the Charter of said City, have ascertained and declared by the adoption of Resolution No. 67649, adopted on the 31st day of May, 1938, that the prevailing rate of per diem wages paid by private employers in the said City of San Diego, for the same quality of service for a day of eight (8) hours for each craft, labor, type of workman or mechanic needed to execute said work, is as follows:

| | Per 8 hour day | Per hour |
|-----------------------------------|-------------------|-----------------------------|
| Asphalt raker | \$ 5.00 | \$0.625 |
| Asphalt spreader | [~] 5.00 | [°] 0 .6 25 |
| Auto mechanic | 6.00 | 0.75 |
| Backfill machine operator | 6.00 | 0.75 |
| Blacksmith | 6.00 | 0.75 |
| Blademan | 6.00 | 0.75 |
| Bricklayer | 12.00 | 1.50 |
| Bricklayer tender | 7.00 | 0.875 |
| Bulldozer operator | 6.00 | 0;75 |
| Bulldozer operator over 50 HP | 10.00 | 1.25 |
| Carpenter | 8.00 | 1.00 |
| Caulker | 6.00 | 0.75 |
| Cement finisher | 10.00 | 1.25 |
| Clerk | 6.00 | 0.75 |
| Compressor operator | 10.00 | 1.25 |
| Concrete mixerman | 10.00 | 1.25 |
| Concrete spreader | 5.00 | 0.625 |
| Concrete tamper | 5.00 | 0.625 |
| Crane operator | 9.00 | 1.125 |
| Driller | 7.00 | 0.875 |
| Drill sharpener | 6.00 | 0.75 |
| Electrician | 10.00 | 1.25 |
| Engineer, hoisting | 10.00 | 1.25 |
| Engineer, asphalt plant | 10.00 | 1.25 |
| Finish machine operator | 6.00 | 0.75 |
| Form setter | 6.00 | 0.75 |
| Jackhammer man | 7.00 | 0.875 |
| Kettleman, asphalt or lead | 6.00 | 0.75 |
| Laborer, common | 5.00 | 0.625 |
| Materialman | 6.00 | 0.75 |
| Pipelayer | 6.00 | 0.75 |
| Plumber | 10.00 | 1.25 |
| Powderman | 6.00 | 0.75 |
| Pumpman | 6.00 | 0.75 |
| Reinforcing steel worker | 9.00 | 1.125 |
| Road grader operator | 6.00 | 0.75 |
| Roller operator | 10.00 | 1.25 |
| Shovel operator, 1 yard and over | 10.00 | 1.25 |
| Shovel operator, less than 1 yard | 8.00 | 1.00 |
| Shovel fireman and watchman | 7.00 | 0.875 |
| Shovel diler | 6.00 | 0.75 |
| Teamster | 5.00 | 0.625 |
| Tractor operator, over 50 HP | 10.00 | 1.25 |
| Tractor operator, 50 HP and under | 6.00 | 0.75 |
| ridobor oporator, oo mi ana anaor | | |

56

57

| Timekeeper | 6.00 | 0.75 |
|------------------------------------|-------|-------|
| Trenching machine operator | 10.00 | 1.25 |
| Truck driver, 15,500 lbs and under | 5.44 | 0.68 |
| Truck driver, over 15,500 lbs | 6.00 | 0.75 |
| Watchman | 5.00 | 0.625 |
| Welder | 11.00 | 1.375 |
| Skilled labor not above listed | 8.00 | 1.00 |

Legal holidays, including Sundays and Saturdays where crafts work a five day week, and other overtime when permitted by law, to be paid for at the rate of time and one half. NOTICE IS HEREBY GIVEN, that on Tuesday, the 5th day of July, 1938, at 10:00

o'clock A.M., in the Council Chamber of the City Hall of said The City of San Diego, any and all persons having any objections to the proposed work or improvement, to the grade at which said work is to be done, or to the extent of the district to be assessed to pay the costs and expenses of said proposed work or improvement, may appear before saidCouncil and show cause why said proposed improvement should not be carried out in accordance with this Resolution.

That the Clerk of said City be, and he is hereby directed to cause this Resolution of Intention to be published twice in the SAN DIEGO SUN, a daily newspaper published and circulated in said City, and hereby designated for that purpose by the Council. That the City Engineer of said City shall, after the adoption of this Resolution

That the City Engineer of said City shall, after the adoption of this Resolution of Intention, cause to be conspicuously posted along the line of said contemplated work or improvement, at not more than three hundred feet in distance apart, but not less than three in all, notices of the passage of this Resolution of Intention, and when the work to be done is only upon an entire crossing or intersection, or any part thereof, he shall cause such notices to be conspicuously posted in front of each quarter block or irregular block liable to be assessed, and when the work is chargeable upon a district, he shall cause such notices to be conspicuously posted upon all open streets within such district at not more than three hundred feet in distance apart on each street so posted; all in the time, form and manner required by law; and thereupon said City Engineer shall cause to be filed in the office of the City Clerk of said City, an affidavit showing the posting of said notices of improvement.

The Council does not deem it advisable that the Clerk mail copies of the notice of improvement to owners or reputed owners, and he is not required to mail the same.

All of the herein proposed work shall be done in pursuance of an Act of the Legis lature of the State of California, designated as the "Improvement Act of 1911," approved April 7, 1911, and amendments thereto.

Passed and adopted by the said Council of the said City of San Diego, California, this 7th day of June, 1938, by the following vote, to-wit: YEAS-Councilmen: Crandall, Wansley, Housh, Siebert and Mayor Benbough NAYS-Councilmen: None

ABSENT-Councilmen: Fish and Stannard

ATTEST: P.J.BENBOUGH

By CLARK M. FOOTE, JR

Mayor of the City of San Diego, California FRED W. SICK Acting City Clerk of the City of San Diego, California

(SEAL)

Deputy. I HEREBY CERTIFY that the above and foregoing resolution was passed by the Council of the said City of San Diego, at the time and by the vote, above stated. FRED W. SICK (SEAL) Acting City Clerk of the City of San Diego, California

Acting City Clerk of the City of San Diego, California By CLARK M. FOOTE, JR Deputy,

RESOLUTION NO. 67682

NORTH AND SOUTH ALLEY IN BLOCK 109, UNIVERSITY HEIGHTS BE IT RESOLVED by the Council of the City of San Diego, as follows: That the plans, drawings, typical cross-sections, profiles and specifications for the grading, paving and otherwise improving of the NORTH AND SOUTH ALLEY IN BLOCK 109, UNIVERSITY HEIGHTS, between the south line of Meade Avenue and the north line of the east and west alley in said Block 109, in said City, as prepared by the City Engineer of the City of San Diego and filed in the office of the City Clerk of said City on May 20, 1938, under Document No. 308096, be, and the same are hereby approved and adopted as the official plans, drawings, typical cross-sections, profiles and specifications for said work and improvement.

BE IT FURTHER RESOLVED that that certain Plat No. 1719, showing the exterior boundaries of the district to be included in the assessment for the work and improvement upon the said alley hereinabove mentioned, be, and the same is hereby approved; and the City Clerk of said City is hereby directed to file said plat in the office of the City Engineer of said City.

RESOLUTION OF INTENTION NO. 67683

NORTH AND SOUTH ALLEY IN BLOCK 109, UNIVERSITY HEIGHTS

RESOLVED, that it is the intention of the Council of the City of San Diego, California, to order the following work to be done and improvement to be made in said City, towit:

That the NORTH AND SOUTH ALLEY IN BLOCK 109, UNIVERSITY HEIGHTS, in said City, be tween the south line of Meade Avenue and the north line of the east and west alley in said Block 109, be graded, and the subgrade prepared and paved with a Portland cement concrete pavement, and that a cement concrete sewer lateral and appurtenances be constructed therein.

All of the said work hereinbefore generally described shall be constructed in the manner, at the locations, within the limits, of the materials, and of the dimensions as shown upon and in accordance with the plans, profiles, drawings, typical cross-sections and specifications therefor contained in Document No. 308096, on file in the office of the City Clerk of said City, and copies of which are on file in the office of the City Engineer of said City, and by this reference thereto all said plans, profiles, drawings, typical cross-sections and specifications are made a part hereof.

The said Council hereby determines and declares that serial bonds shall be issued to represent each assessment of twenty-five dollars or more remaining unpaid after the full expiration of thirty days from the date of the warrant, to represent the expenses of said work and improvement. Said serial bonds shall extend over a period ending nine years from the second day of January next succeeding the fifteenth day of the next October following their date, and an even annual proportion of the principal sum thereof shall be payable by coupon on the second day of January every year after the fifteenth day of the next October following their date until the whole is paid. Said bonds shall bear interest at the rate of six per cent per annum, interest payable semi-annually by coupon, on all sums unpaid until the whole of said principal and interest are paid. Said bonds shall be issued and the principal and interest thereof shall be paid under and in pursuance of the Improvement Act of 1911, and amendments thereto. That the contemplated work and improvement hereinbefore mentioned is in the opinion of said Council of more than local and ordinary public benefit, and the expenses of such work and improvement are made chargeable upon the district hereinafter described, and said Council does hereby declare said district to be the district benefited by said work and improvement, and to be assessed to pay the costs and expenses thereof. Said district is described as follows, to-wit: All that real property in the said City of San Diego included within the exterior boundary lines of said district, as shown upon that certain plat No. 1719, indicating the exterior boundary lines of such district, which plat, approved by the Council, is on file in the office of the City Engineer of said City; excepting therefrom all public streets, roads, alleys, avenues and highways. Reference is hereby made to said plat for a particular description of such district.

The Council in accordance with the provisions of Art. XII of the Charter of said City, have ascertained and declared by the adoption of Resolution No. 67650, adopted on the 31st day of May, 1938, that the prevailing rate of per diem wages paid by private employers in the said City of San Diego, for the same quality of service for a day of eight (8) hours for each craft, labor, type of workman or mechanic needed to execute said work, is as follows: Per 8 hour day Per hour

| TOTTOMS: | | Don 9 hour dor | Per hour |
|-----------|---------------------------------------|---------------------|---------------------|
| | A sub = 14 malaom | Per 8 hour day | \$ 0.625 |
| | Asphalt raker | \$ 5.00 | |
| | Asphalt spreader | 5.00 | 0.625 |
| | Auto mechanic | 6.00 | 0.75 |
| | Backfill machine operator | 6.00 | 0.75 |
| | Blacksmith | 6.00 | 0.75 |
| | Blademan | 6.00 | 0.75 |
| | Bricklayer | 12.00 | 1.50 |
| | Bricklayer tender | 7.00 | 0.875 |
| | Bulldozer operator | 6.00 | 0.75 |
| | Bulldozer operator over 50 HP | 10.00 | 1.25 |
| | Carpenter | 8.00 | 1.00 |
| | Caulker | 6.00 | 0.75 |
| | Cement finisher | 10.00 | 1.25 |
| | Clerk | 6.00 | 0.75 |
| | Compressor operator | 10.00 | 1.25 |
| | Concrete mixerman | 10.00 | 1.25 |
| | Concrete spreader | 5 00 | 0.625 |
| | - | 5.00 | 0.625 |
| | Concrete tamper | 9.00 | 1.125 |
| | Crane operator | | 0.875 |
| | Driller | 7.00 | 0.75 |
| | Drill sharpener | 6.00 | |
| | Electrician | 10.00 | 1.25 |
| | Engineer, hoisting | 10.00 | 1.25 |
| | Engineer, asphalt plant | 10.00 | 1.25 |
| | Fihish machine operator | 6.00 | 0.75 |
| | Form setter | 6.00 | 0.75 |
| | Jackhammer man | 7.00 | 0.875 |
| | Kettleman, asphalt or lead | 6.00 | 0.75 |
| | Laborer, common | 5.00 | 0.625 |
| | Materialman | 6.00 | 0.75 |
| | Pipelayer | 6.00 | 0.75 |
| | Plumber | 10.00 | 1.25 |
| | Powderman | 6.00 | 0.75 |
| | Pumpman | 6.00 | 0.75 |
| | Reinforcing steel worker | 9.00 | 1.125 |
| | Road grader operator | 6.00 | 0.75 |
| | Roller operator | 10.00 | 1.25 |
| | Shovel operator, 1 yard and over | 10.00 | 1.25 |
| | Shovel operator, less than 1 yard | 8.00 | 1.00 |
| | Shovel fireman and watchman | 7.00 | 0.875 |
| | Shovel oiler | 6.00 | 0.75 |
| | Teamster | 5.00 | 0.625 |
| | | 10.00 | 1.25 |
| | Tractor operator, over 50 HP | 6.00 | 0.75 |
| | Tractor operator, 50 HP and under | | |
| | Timekeeper | 6.00 | 0.75 |
| | Trenching machine operator | 10.00 | 1.25 |
| | Truck driver, 15,500 lbs and under | 5.44 | 0.68 |
| • | Truck driver, over 15,500 lbs | 6.00 | 0.75 |
| | Watchman | 5.00 | 0.625 |
| | Welder | 11.00 | 1.375 |
| | Skilled labor not above listed | 8.00 | 1.00 |
| | Legal holidays, including Sundays and | Saturdays where cra | fts work a five day |
| week, and | other overtime when permitted by law, | to be paid for at t | he rate of time and |
| one holf | | | |

one half.

NOTICE IS HEREBY GIVEN, that on Tuesday, the 5th day of July, 1938, at 10:00 o'clock A.M., in the Council Chamber of the City Hall of said The City of San Diego, any and all persons having any objections to the proposed work or improvement, to the grade at which said work is to be done, or to the extent of the district to be assessed to pay the costs and expenses of said proposed work or improvement, may appear before said Council and show cause why said proposed improvement should not be carried out in accordance with this Resolution.

That the Clerk of said City be, and he is hereby directed to cause this Resolution of Intention to be published twice in the SAN DIEGO SUN, a daily newspaper published and circulated in said City, and hereby designated for that purpose by the Council.

That the City Engineer of said City shall, after the adoption of this Resolution of Intention, cause to be conspicuously posted along the line of said contemplated work or improvement, at not more than three hundred feet in distance apart, but not less than three in all, notices of the passage of this Resolution of Intention, and when the work to be done is only upon an entire crossing or intersection, or any part thereof, he shall cause such notices to be conspicuously posted in front of each quarter block or irregular block liable to be assessed, and when the work is chargeable upon a district, he shall cause such notices to be conspicuously posted upon all open streets within such district at not more than three hundred feet in distance apart on each street so posted; all in the time, form and manner required by law; and thereupon said City Engineer shall cause to be filed in the office of the City Clerk of said City, an affidavit showing the posting of said notices of improvement.

The Council does not deem it advisable that the Clerk mail copies of the notice of improvement to owners or reputed owners, and he is not required to mail the same.

All of the herein proposed work shall be done in pursuance of an Act of the Legislature of the State of California, designated as the "Improvement Act of 1911", approved April 7, 1911, and amendments thereto.

Passed and adopted by the said Council of the said City of San Diego, California, this 7th day of June, 1938, by the following vote, to-wit: YEAS-Councilmen: Crandall, Wansley, Housh, Siebert and Mayor Benbough NAYS-Councilmen: None ABSENT-Councilmen: Fish and Stannard ATTEST: P.J.BENBOUGH Mayor of the City of San Diego, California FRED W. SICK Acting City Clerk of the City of San Diego, California (SEAL) By CLARK M. FOOTE, JR Deputy. I HEREBY CERTIFY that the above and foregoing resolution was passed by the Council of the said City of San Diego, at the time and by the vote, above stated. FRED W. SICK (SEAL) Acting City Clerk of the City of San Diego, California By CLARK M. FOOTE, JR Deputy.

RESOLUTION NO. 67684 ALLEY IN BLOCK 145, UNIVERSITY HEIGHTS.

BE IT RESOLVED by the Council of the City of San Diego, as follows:

That the plans, drawings, typical cross-sections, profiles and specifications for the grading, paving and otherwise improving of the ALLEY IN BLOCK 145, UNIVERSITY HEIGHTS, in said City, between the north line of Polk Avenue and the south line of Howard Avenue, as prepared by the City Engineer of the City of San Diego and filed in the office of the City Clerk of said City on May 20, 1938, under Document No. 308094, be, and the same are hereby approved and adopted as the official plans, drawings, typical cross-sections, profiles and specifications for said work and improvement.

BE IT FURTHER RESOLVED that that certain Plat No. 1731, showing the exterior boundaries of the district to be included in the assessment for the work and improvement upon the said alley hereinabove mentioned, be, and the same is hereby approved; and the City Clerk of said City is hereby directed to file said plat in the office of the City Engineer of said City.

RESOLUTION OF INTENTION NO. 67685

ALLEY IN BLOCK 145, UNIVERSITY HEIGHTS.

RESOLVED, that it is the intention of the Council of the City of San Diego, California, to order the following work to be done and improvement to be made in said City, to-wit:

That the ALLEY IN BLOCK 145, UNIVERSITY HEIGHTS, in said City, between the north line of Polk Avenue and the south line of Howard Avenue, be graded, and the subgrade prepared and paved with a Portland cement concrete pavement; and that cement concrete sewer laterals and appurtenances be constructed therein.

All of the said work hereinbefore generally described shall be constructed in the manner, at the locations, within the limits, of the materials, and of the dimensions as shown upon and in accordance with the plans, profiles, drawings, typical cross-sections and specifications therefor contained in Document No. 308094, on file in the office of the City Clerk of said City, and copies of which are on file in the office of the City Engineer of said City, and by this reference thereto all said plans, profiles, drawings, typical crosssections and specifications are made a part hereof.

The said Council hereby determines and declares that serial bonds shall be issued to represent each assessment of twenty-five dollars or more remaining unpaid after the full expiration of thirty days from the date of the warrant, to represent the expenses of said work and improvement. Said serial bonds shall extend over a period ending nine years from the second day of January next succeeding the fifteenth day of the next October following their date, and an even annual proportion of the principal sum thereof shall be payable by coupon on the second day of January every year after the fifteenth day of the next October following their date until the whole is paid. Said bonds shall bear interest at the rate of six per cent per annum, interest payable semi-annually by coupon, on all sums unpaid until the whole of said principal and interest are paid. Said bonds shall be issued and the principal and interest thereof shall be paid under and in pursuance of the Improvement Act of 1911, and amendments thereto.

That the contemplated work and improvement hereinbefore mentioned is in the opinion of said Council of more than local and ordinary public benefit, and the expenses of such work and improvement are made chargeable upon the district hereinafter described, and said Council does hereby declare said district to be the district benefited by said work and improvement, and to be assessed to pay the costs and expenses thereof. Said district is described as follows, to-wit: All that real property in the said City of San Diego included within the exterior boundary lines of said district, as shown upon that certain plat No. 1731, indicating the exterior boundary lines of such district, which plat, approved by the Council, is on file in the office of the City Engineer of said City; excepting therefrom all public streets, roads, alleys, avenues and highways. Reference is hereby made to said plat for a particular description of such district. 59

The Council in accordance with the provisions of Art. XII of the Charter of said City, have ascertained and declared by the adoption of Resolution No. 67651, adopted on the 31st day of May, 1938, that the prevailing rate of per diem wages paid by private employers in the said City of San Diego, for the same quality of service for a day of eight (8) hours for each craft, labor, type of workman or mechanic needed to execute said work, is as follows:

| | Per 8 hour day | Per hour |
|-------------------------------|----------------|--------------|
| Asphalt raker | \$ 5.00 | \$ 0.625 |
| Asphalt spreader | 5.00 | 0.625 |
| Auto mechanic | 6.00 | 0.75 |
| Backfill machine operator | 6.00 | 0.75 |
| Blacksmith | 6.00 | 0.75 |
| Blademan | 6.00 | 0.75 |
| Bricklayer | 12.00 | 1 .50 |
| Bricklayer tender | 7.00 | 0.875 |
| Bulldozer operator | 6.00 | 0.75 |
| Bulldozer operator over 50 HP | 10.00 | 1.25 |
| Carpenter | 8.00 | 1.00 |
| Caulker | 6.00 | 0.75 |
| Cement finisher | 10.00 | 1.25 |
| Clerk | 6.00 | 0.75 |
| Compressor operator | 10.00 | 1.25 |
| Concrete mixerman | 10.00 | 1.25 |
| Concrete spreader | 5.00 | 0.625 |
| Concrete tamper | 5.00 | 0.625 |
| Crane operator | 9.00 | 1.125 |
| | | |

60

| | , <u> </u> | 0.075 | | |
|--------------------------------------|------------|-------|--------------|-----------|
| Driller | 7.00 | 0.875 | | |
| Drill sharpener | 6.00 | 0.75 | | |
| Electrician | 10.00 | -1.25 | | |
| Engineer, hoisting | 10.00 | 1.25 | | |
| Engineer, asphalt plant | 10.00 | 1.25 | | |
| Finish machine operator | 6.00 | 0.75 | | |
| Form setter | 6.00 | 0.75 | | |
| Jackhammer man | 7.00 | 0;875 | | |
| Kettleman, asphalt or lead | 6.00 | 0.75 | | |
| Laborer, common | 5.00 | 0.625 | | |
| Materialman | 6.00 | 0.75 | | |
| Pipelayer | 6.00 | 0.75 | | |
| Plumber | 10.00 | 1.25 | | |
| Powderman | 6.00 | 0.75 | | |
| Pumpman | 6.00 | 0.75 | | |
| Reinforcing steel worker | 9.00 | 1.125 | | |
| Road grader operator | 6.00 | 0.75 | | |
| Roller operator | 10.00 | 1.25 | | |
| Shovel operator, 1 yard and over | 10.00 | 1.25 | | |
| Shovel operator, less than 1 yard | 8.00 | 1.00 | | |
| Shovel fireman and watchman | 7.00 | 0.875 | | |
| Shovel oiler | 6.00 | 0.75 | | |
| Teamster | 5.00 - | 0.625 | | |
| Tractor operator, over 50 HP | 10.00 | 1.25 | | |
| Tractor operator, 50 HP and under | 6.00 | 0.75 | · · | |
| Timekeeper | 6.00 | 0.75 | | |
| Trenching machine operator | 10.00 | 1.25 | | |
| Truck driver, 15,500 lbs and under | 5.44 | 0.68 | | |
| Tručk driver, over 15,500 lbs | 6.00 | 0.75 | | |
| Watchman | 5.00 | 0.625 | | |
| Welder | 11.00 | 1.375 | | |
| Skilled labor not above listed | 8.00 | 1.00 | | |
| Togel belidere including Sundarg and | | | monte o fine | a dour wo |

Legal holidays, including Sundays and Saturdays where crafts work a five day week and other overtime when permitted by law, to be paid for at the rate of time and one half. NOTICE IS HEREBY GIVEN, that on Tuesday, the 5th day of July, 1938, at 10:00

o'clock A.M., in the Council Chamber of the City Hall of said The City of San Diego, any and all persons having any objections to the proposed work or improvement, to the grade at which said work is to be done, or to the extent of the district to be assessed to pay the costs and expenses of said proposed work or improvement, may appear before said Council and show cause why said proposed improvement should not be carried out in accordance with this Resolution.

That the Clerk of said City be, and he is hereby directed to cause this Resolution of Intention to be published twice in the SAN DIEGO SUN, a daily newspaper published and circulated in said City, and hereby designated for that purpose by the Council. That the City Engineer of said City shall, after the adoption of this Resolution

of Intention, cause to be conspicuously posted along the line of said contemplated work or improvement, at not more than three hundred feet in distance apart, but not less than three in all, notices of the passage of this Resolution of Intention, and when the work to be done is only upon an entire crossing or intersection, or any part thereof, he shall cause such notices to be conspicuously posted in front of each quarter block or irregular block liable to be assessed, and when the work is chargeable upon a district, he shall cause such notices to be conspicuously posted upon all open streets within such district at not more than three hundred feet in distance apart on each street so posted; all in the time, form and manner required by law; and thereupon said City Engineer shall cause to be filed in the office of the City Clerk of said City, an affidavit showing the posting of said notices of improvement.

The Council does not deem it advisable that the Clerk mail copies of the notice of improvement to owners or reputed owners, and he is not required to mail the same.

All of the herein proposed work shall be done in pursuance of an Act of the Legislature of the State of California, designated as the "Improvement Act of 1911", approved April 7, 1911, and amendments thereto.

Passed and adopted by the said Council of the said City of San Diego, California, this 7th day of June, 1938, by the following vote, to-wit: YEAS-Councilmen: Crandall, Wansley, Housh, Siebert and Mayor Benbough

NAYS-Councilmen: None

ABSENT-Councilmen: Fish and Stannard

ATTEST: P.J.BENBOUGH Mayor of the City of San Diego, California FRED W. SICK Acting City Clerk of the City of San Diego, California

(SEAL)

By AUGUST M. WADSTROM

Deputy. I HEREBY CERTIFY that the above and foregoing resolution was passed by the Council of the said City of San Diego, at the time and by the vote, above stated. FRED W. SICK Acting City Clerk of the City of San Diego, California (SEAL) By AUGUST M. WADSTROM Deputy.

RESOLUTION NO. 67686

ALLEY IN BLOCK 8, CITY HEIGHTS ANNEX NO. 2

WHEREAS, the Council of the City of San Diego proposes to adopt a resolution of intention under the Improvement Act of 1911, Stat. 1911, p. 730, and amendments thereto, for the grading, paving and otherwise improving the ALLEY IN BLOCK 8, CITY HEIGHTS ANNEX NO. 2, between the south line of Dwight Street and the north line of Myrtle Avenue, in the

City of San Diego, California; and WHEREAS, the Council of the City of San Diego, pursuant to the authority vested in them by the provisions of the Improvement Act of 1911, and amendments thereto, will invite sealed proposals or bids for doing all of the work hereinbefore described, within said above described limits; NOW, THEREFORE, BE IT RESOLVED by the Council of the City of San Diego, as follows:

That in connection with said work and in accordance with the provisions of Art. XII of the Charter of the City of San Diego, this Council does hereby ascertain and declare that the prevailing rate of per diem wages paid by private employers in the City of San Diego for the same quality of service for a day of eight (8) hours for each craft, laborer, type of workman or mechanic needed to execute said work is as follows:

| | | | _ |
|---------------|---------------------------------------|-----------------|------------------|
| | | Per 8 hour da | |
| | Asphalt raker | \$ 5.00 | \$ 0.625 |
| | Asphalt spreader | 5.00 | 0.625 |
| | Auto mechanic | 6.00 | 0.75 |
| | Backfill machine operator | 6.00 | 0.75 |
| | Blacksmith | 6.00 | 0.75 |
| | Blademan | 6.00 | 0;75 |
| | Bricklayer | 12.00 | 1.50 |
| | Bricklayer tender | 7.00 | 0.875 |
| | Bulldozer operator | 6.00 | 0.75 |
| | Bulldozer operator over 50 HP | 10.00 | 1.25 |
| | Carpenter | 8.00 | 1.00 |
| | Caulker | 6.00 | 0.75 |
| | Cement finisher | 10.00 | 1.25 |
| | Clerk | 6.00 | 0.75 |
| | Compressor operator | 10.00 | 1.25 |
| | Concrete mixerman | 10.00 | 1.25 |
| | Concrete spreader | 5.00 | 0.625 |
| | Concrete tamper | 5.00 | 0.625 |
| | Crane operator | 9.00 | 1.125 |
| | Driller | 7.00 | 0.875 |
| | Drill sharpener | 6.00 | 0.75 |
| | Electrician | 10.00 | 1.25 |
| | Engineer, hoisting | 10.00 | 1.25 |
| | Engineer, asphalt plant | 10.00 | 1.25 |
| | Finish machine operator | 6.00 | 0.75 |
| | Form setter | 6.00 | 0.75 |
| | Jackhammer man | 7.00 | 0.875 |
| | Kettleman, asphalt or lead | 6.00 | 0.75 |
| | Laborer, common | 5.00 | 0.625 |
| | Materialman | 6.00 | 0.75 |
| | Pipelayer | 6.00 | 0.75 |
| | Plumber | 10.00 | 1.25 |
| | Powderman | 6.00 | 0.75 |
| | Pumpman | 6.00 | 0.75 |
| | Reinforcing steel worker | 9.00 | 1.125 |
| | Road grader operator | 6.00 | 0.75 |
| | Roller operator | 10.00 | 1.25 |
| | Shovel operator, 1 yard and over | 10.00 | 1.25 |
| | Shovel operator, less than 1 yard | 8.00 | 1.00 |
| | Shovel fireman and watchman | 7.00 | 0.875 |
| | Shovel oiler | 6.00 | 0.75 |
| | Teamster | 5.00 | 0.625 |
| | Tractor operator, over 50 HP | 10.00 | 1.25 |
| | Tractor operator, 50 HP and under | 6.00 | 0.75 |
| | Timekeeper | 6.00 | 0:75 |
| | Trenching machine operator | 10.00 | 1.25 |
| | Truck driver, 15,500 lbs and under | 5.44 | 0.68 |
| | Truck driver, over 15,500 lbs | 6.00 | 0.75 |
| | Watchman | 5.00 | 0.625 |
| | Welder | 11.00 | 1.375 |
| | Skilled labor not above listed | 8.00 | 1.00 |
| | Legal holidays, including Sundays and | | |
| \mathbf{er} | overtime when permitted by law, to be | nald for at the | rete of time and |

Legal holidays, including Sundays and Saturdays where crafts work a five day week, and other overtime when permitted by law, to be paid for at the rate of time and one half. The foregoing schedule of prevailing rates of per diem wages and rates for overtime and legal holidays, is based, unless otherwise specified, upon a working day of eight hours. In the event that laborers, workmen and mechanics are employed less than eight hours per day, or other basis specified, the per diem wages shall be deemed to be that fraction of the foregoing rates that the number of hours of employment bears to eight hours, or other basis specified.

Passed and adopted by the said Council of the said City of San Diego, California, this 7th day of June, 1938, by the following wote, to-wit: YEAS-Councilmen: Crandall, Wansley, Housh, Siebert and Mayor Benbough NAYS-Councilmen: None ABSENT-Councilmen: Fish and Stannard

ATTEST: P.J.BENBOUGH Mayor of the City of San Diego, California FRED W. SICK

(SEAL)

Acting City Clerk of the City of San Diego, California By AUGUST M. WADSTROM

Deputy.

61

I HEREBY CERTIFY that the above and foregoing resolution was passed by the Council of the said City of San Diego, at the time and by the vote, above stated. FRED W. SICK (SEAL) Acting City Clerk of the City of San Diego, California By AUGUST M. WADSTROM Deputy.

RESOLUTION NO. 67687

BE IT RESOLVED by the Council of the City of San Diego, as follows: That the Diagram of the property affected or benefited by the work of improvement to be done on the ALLEY IN BLOCK 4, Amended Map of Subdivision of Lots 7 to 17, inclusive, Block N, Teralta, in said City of San Diego, as described in Resolution of Intention No. 67239, and to be assessed to pay the expenses thereof, which said diagram has been made by the City Engineer of the City of San Diego, California, pursuant to directions from this Council, and which said diagram is dated June 6th, 1938, be, and the same is hereby approved. And the Clerk of said City is directed at the same time of this approval, to certify the fact and date thereof, and to immediately deliver said diagram so certified to the City Engineer of said City.

RESOLUTION NO. 67688

BE IT RESOLVED by the Council of the City of San Diego, as follows:

That the Diagram of the property affected or benefited by the work of improvement to be done on The ALLEY IN BLOCK 48, PARK VILLAS, in said City of San Diego, as described in Resolution of Intention No. 67237, and to be assessed to pay the expenses thereof, which said diagram has been made by the City Engineer of the City of San Diego, California, pursuant to directions from this Council, and which said diagram is dated June 1st, 1938, be, and the same is hereby approved. And the Clerk of said City is directed at the same time of this approval, to certify the fact and date thereof, and to immediately deliver said diagram so certified to the City Engineer of said City.

RESOLUTION NO. 67689

APPROVING ENGINEER'S REPORT AND FIXING TIME AND PLACE

FOR HEARING THEREON. ALLEY IN BLOCK 55, UNIVERSITY HEIGHTS.

WHEREAS, the City Engineer of the City of San Diego, California, having made and filed on the 28th day of May, 1938, with the Clerk of the Council of said City of San Diego, a report in writing, on the proposed improvement of ALLEY IN BLOCK 55, UNIVERSITY HEIGHTS, between the north line of Monroe Avenue and the south line of Madison Avenue, in the City of San Diego, California, in conformity with the provisions of the Special Assessment, Investigation, Limitation and Majority Protest Act of 1931; and

WHEREAS, this Council has duly considered said report; NOW, THEREFORE,

BE IT RESOLVED, By the Council of the City of San Diego, as follows:

That said report of the City Engineer be, and the same is hereby approved by this

Council.

BE IT FURTHER RESOLVED, that Tuesday, the 12th day of July, 1938, at 10:00 o'clock in the fore noon of said day and the Council Chamber on the second floor of the City Hall, in said City of San Diego, be, and the same hereby are appointed as the time and place for hearing on said report; that it be, and it is hereby ordered that such hearing shall be held before the Council of said City; and that the City Clerk of said City be, and he is hereby authorized and directed to mail notice, with postage thereon prepaid, to each person to whom land in the proposed assessment district is assessed on the last equalized assessment County assessment roll, at his address as shown on said roll, and to any person, whether owner in fee or having a lien upon or legal or equitable interest in any land within the proposed district, who has filed his name and address and a designation of the lands in which he is interested with said Clerk; said notice to be mailed at least thirty (30) days prior to the date of said hearing.

Passed and adopted by the said Council of the said City of San Diego, California, this 7th day of June, 1938, by the following vote, to-wit: YEAS-Councilmen: Crandall, Wansley, Housh, Siebert and Mayor Benbough NAYS-Councilmen: None ABSENT-Councilmen: Fish and Stannard

ATTEST: P.J.BENBOUGH Mayor of the City of San Diego, California FRED W. SICK (SEAL) Acting City Clerk of the City of San Diego, California By AUGUST M. WADSTROM Deputy I HEREBY CERTIFY that the above and foregoing resolution was passed by the Council of the said City of San Diego, at the time and by the vote, above stated. FRED W. SICK

(SEAL)

Acting City Clerk of the City of San Diego, California

By AUGUST M. WADSTROM

¢

Deputy.

RESOLUTION NO. 67690

WHEREAS, the Harbor Commission of the City of San Diego, pursuant to the powers vested in said Commission by Section 54 of the Charter of said City, is about to enter into a lease with Maurice Weinberger of a portion of the building on the 28th Street Landing, located on the tidelands at the foot of 28th Street, in said City, being approximately 1450 square feet of the easterly portion of the aforementioned building, for a term beginning on the 15th day of June, 1938, and ending on the 14th day of June, 1943, upon the terms and conditions contained in the form of lease, copy of which is hereto attached and made a part of this resolution; NOW, THEREFORE,

BE IT RESOLVED by the Council of the City of San Diego, as follows:

That said lease, copy of which is hereto attached, between the Harbor Commission and Maurice Weinberger, be, and the same is hereby in all respects ratified, confirmed and approved.

BE IT FURTHER RESOLVED that the City Clerk be, and he is hereby directed to cause certified copies of this resolution to be attached to the original and duplicate original of said lease.

Approved as to form by: H"B.DANIEL

LEASE

THIS INDENTURE OF LEASE, made and entered into this _____ day of ____, 1938, t and between THE CITY OF SAN DIEGO, a municipal corporation in the County of San Diego, , 1938, by State of California, acting by and through the Harbor Commission of said City, hereinafter sometimes called the City, and MAURICE WEINBERGER, hereinafter designated as the Lessee, WITNESSETH: That the City, Lessor, as aforesaid, does by these presents demise and let unto the Lessee, upon the terms and conditions, and for the purposes and uses hereinafter recited, and the Lessee hereby hires and accepts from the City, upon the terms and conditions and for the uses and purposes hereinafter recited, that portion of the building on the 28th Street Landing Located on the tidelands at the foot of 28th Street, in said City, being approximately 1450 square feet of the easterly portion of the aforementioned building, for a period of five (5) years, beginning on the ______ day of _____, 1938, and ending on the ______ day of ______, 1943, unless sooner terminated as herein provided, at the following rentals: Forty dollars (\$40.00) per month, payable in advance on the first day of each and every month, for the first two (2) years of said term, and not less than sixty dollars (\$60.00) nor more than seventy-five dollars (\$75.00) per month for the next three years of said term. The right of the Harbor Commission of said City to adjust the rental above provided at the end of said two-year period, and /or at any time thereafter during the remainder of said term, is hereby expressly reserved to said City, and said Lessee in accepting this lease acknowledges the right of the Harbor Commission of said City to readjust and increase the rental of said premises as herein provided; provided, however, that the rental shall not be increased to exceed seventy-five dollars (\$75.00) per month during the last three years of said term. At the expiration of said five-year term, provided the Lessee shall have faithfully performed and complied with all of the covenants, terms and conditions of this lease, and shall not be in any respect in default hereunder, the Lessee shall have the right and option to renew this lease for an additional period of five (5) years, at a rental to be fixed and determined by the Harbor Commission when and if said option for renewal shall be exercised; provided, however, that the rental for said extended term shall be not less than one hundred dollars (\$100.00) nor more than one hundred and fiftey dollars (\$150.00) per month.

62

It is expressly understood and agreed by and between the parties hereto that this lease is upon the following conditions and covenants, all of which the Lessee, his legal representatives and assigns, hereby covenant and agree to and with the Lessor fully to observe, keep and perform:

(1) That this lease shall not be assignable or transferable, nor shall the Lessee have the right to sublet the leased premises, or any part thereof, without the consent of the Harbor Commission evidenced by resolution duly and regularly passed and adopted; and there is hereby reserved to the Council of said City and the Harbor Commission of said City, and the people of said City of San Diego the right and privilege to terminate, change or modify this lease on such terms, reservations and conditions as are stipulated herein.

(2) It is understood and agreed that the Lessee accepts the premises in the condition that the same now are, and that the Lessor shall not be required to make any repairs, alterations or improvements of any character whatsoever thereto or thereupon.

(3) That if the rent herein reserved shall be due and unpaid for a period of ten (10) days after the same shall become due and payable, this lease shall at the option of the Lessor become null and void.

(4) That the Lessee shall not keep or permit to be kept by any one on the demised premises any article which the insurance companies may deem extra hazardous, or which increases the rate of insurance.

(5) That said Lessee shall pay for all electric current and gas used by him upon said premises.

(6) That said premises are to be used by said Lessee for the purpose of conducting a cafe and restaurant therein, including the sale of tobacco, candies, notions, newspapers, magazines, kodak films and drug sundries; also on and off sale beer, wines and liquors.

(7) Reference is hereby made to all laws as now existing, and as hereafter amended or enacted, applicable to the leasing of tidelands by the City of San Diego, and by such reference all restrictions or conditions imposed or reservations made therein are made a part of this lease with like effect as though the same were expressly set forth herein; and the Lessee does hereby expressly covenant that he will in all respects abide by all such laws; and further that he will in the use and occupancy of said leased premises, and in all business conducted therein, strictly comply with and abide by all Federal and State laws and municipal ordinances as now existing and as hereafter amended or enacted applicable thereto.

(8) That the Lessee shall keep and maintain the demised premises in good repair, and at the termination of this lease surrender the same to the Lessor in as good condition as reasonable and proper use thereof will permit, damage by the elements alone excepted.

(9) That in case of a violation by the Lessee of any of the terms and conditions of this lease the Lessor may either terminate this lease upon ______ days' notice, and take possession of the premises, or may enter and possess the same as the agent of the Lessee and for his account.

IN WITNESS WHEREOF, a majority of the members of the Harbor Commission of the City of San Diego have hereunto subscribed their names as and for the act of said City, and the said Lessee has hereunto subscribed his name, the day and year first hereinabove written.

THE CITY OF SAN DIEGO, Lessor

Ву _____

Members of the Harbor Commission of the City of San Diego. I hereby approve the form of the foregoing Lease, this 26 day of May, 1938. D.L.AULT,City Attorney

By H.B.DANIEL, Assistant City Attorney.

Passed and adopted by the said Council of the said City of San Djego, California, this 7th day of June, 1938, by the following vote, to-wit: YEAS-Councilmen: Crandall, Wansley, Housh, Siebert and Mayor Benbough NAYS-Councilmen: None ABSENT-Councilmen: Fish and Stannard

ATTEST: P.J.BENBOUGH Mayor of the City of San Diego, California. FRED W. SICK (SEAL) Acting City Clerk of the City of San Diego, California By CLARK M. FOOTE, JR Deputy.

I HEREBY CERTIFY that the above and foregoing resolution was passed by the Council of the said City of San Diego, at the time and by the vote, above stated. FRED W. SICK

Acting City Clerk of the City of San Diego, California By CLARK M. FOOTE, JR

Deputy.

63

RESOLUTION NO. 67691

WHEREAS, the Harbor Commission of the City of San Diego, pursuant to the powers vested in said Commission by Section 54 of the Charter of said City, is about to enter into a lease of certain portions of the tidelands with American Products, Inc., a corporation, for for a period of five (5) years, beginning on the 15th day of June, 1938, and ending on the 14th day of June, 1943, upon the terms and conditions contained in the form of lease, copy of which is hereto attached and made a part of this resolution; NOW, THEREFORE,

BE IT RESOLVED by the Council of the City of San Diego, as follows:

That said lease, copy of which is hereto attached, between the Harbor Commission and American Products, Inc., a corporation, be, and the same is hereby in all respects ratified, confirmed and approved.

BE IT FURTHER RESOLVED that the City Clerk be, and he is hereby directed to cause certified copies of this resolution to be attached to the original and duplicate original of said lease.

Approved as to form by: H.B.DANIEL.

(SEAL)

LEASE

THIS INDENTURE OF LEASE, made and entered into this ______ day of _____, 1938, by and between THE CITY OF SAN DIEGO, a municipal corporation in the County of San Diego, State of California, acting by and through the Harbor Commission of said City, as Lessor, hereinafter called the City, and AMERICAN PRODUCTS, INC., a corporation, as Lessee, WIT-NESSETH:

That the City, lessor, as aforesaid, does by these presents demise and let unto the lessee, upon the terms and conditions and for the purposes and uses hereinafter recited, and the lessee hereby hires and accepts from the City, upon the terms and conditions and for the uses and purposes hereinafter recited, all those lands bordering and extending into the Bay of San Diego, and being a portion of those lands conveyed to the City of San Diego by the State of California under the provisions of that certain Act of the Legislature, entitled, "An Act conveying certain tidelands and lands lying under inland navigable waters situated in the Bay of San Diego to the City of San Diego in furtherance of navigation and commerce and the fisheries, and providing for the government, management and control thereof," approved on the first day of May, 1911, and as subsequently amended, particularly described as follows, to-wit:

Beginning at a point on the U.S.Bulkhead Line, as said bulkhead line is now established for the Bay of San Diego, distant 1698.02 feet northwesterly from Station 183 on said bulkhead line; thence north 70° 50' east a distance of 380.97 feet to the true point or place of beginning; thence north 50° 50' west a distance of 528.70 feet to a point; thence north 70° 50' east a distance of 213.84 feet to a point; thence south 50° 50' east a distance of 528.70 feet to a point; thence south 70° 50' west a distance of 213.84 feet to the true point or place of beginning, containing approximately 96,000 square feet of area.

The lands hereinabove described being shown on the map or plat attached hereto, marked Exhibit "A", and made a part of this lease.

TO HAVE AND TO HOLD the said premises and each and every part hereof unto the lessee for a period of five (5) years, beginning on the _____ day of _____, 1938, and ending on the _____ day of _____, 1943, unless sooner terminated as herein provided, at the following rentals:

For the first three (3) years of the term of said lease, at the rate of one cent $(l\phi)$ per square foot per year;

For the last two (2) year period of said term, at the rate of two cents (2ϕ) per square foot per year.

All rentals hereunder shall be due and payable monthly in advance upon the first day of each and every month during the term of this lease.

Neither the whole, nor any part of this lease shall be assignable or transferable, nor shall the lessee have the right to sublet the leased premises, or any part thereof, without the consent of the Harbor Commission, evidenced by resolution duly and regularly passed and adopted.

The Council of said City and the Harbor Commission of said City, and the people of said City, hereby reserve the right and privilege to annul, change or modify this lease in such manner as may seem proper, upon the payment to said lessee of reasonable compensation for damages occasioned by said annulment, change or modification. The reasonable compensation herein provided to be paid to the lessee shall be based upon and limited to compensation for the actual value of such buildings, structures and physical improvements placed upon the demised premises by the lessee as are required, authorized or permitted under the terms of this lease, and shall not be held to include compensation to said lessee for any damage to, interference with, or loss of business or franchise occasioned by any such annulment, change or modification.

In addition to the foregoing provisions, it is hereby agreed by the parties to this lease that the same is granted and accepted upon the further terms and conditions hereinafter provided, to-wit:

(1) That the demised premises shall be used for the purpose of conducting and maintaining thereon the business of selling lumber and allied construction materials at wholesale. The lessee shall have the right to construct an office and warehouse, and such other building or buildings as may be necessary or convenient for conducting and carrying on said business.

(2) That said lessee shall at the expiration or termination of this lease have the right, and shall be required to remove all improvements placed upon said premises by it.

(3) That all plans for buildings and improvements to be erected or placed upon said leased premises shall comply with all the ordinances of the City of San Diego, and shall be subject to the approval of the said Harbor Commission.

(4) That said City reserves the right to lay water pipes across said lands, and to make such other improvements for the development of the facilities of the Bay of San Diego for the purpose of navigation and commerce and the fisheries, at such time and in such manner as may be provided in any general plan of harbor improvement adopted by the Council of said City, and that the lessee will remove any structures nor buildings from said demised premises as shall interfere with carrying out of the adopted harbor plan in any way whatsoever, at its own cost and expense, and without any claim or right to damages or compensation therefor; provided, only, that said lessee shall not be disturbed in the possession and use of said premises to any greater degree than is necessary in the carrying out and completion of said general plan of improvement.

(5) At no time during the life of this lease shall The City of San Diego be required to make any improvement on or for the benefit of the said leased lands hereinabove described.

(6) In the event the Lessee shall fail to fulfill in any manner the uses and purposes for which the said premises are leased as above set forth, or shall fail or refuse to perform any of the obligations undertaken by it under this lease, or shall violate any of the terms or conditions herein expressed, including the prompt payment when the same shall be due of all rentals reserved herein, then and in that event this lease shall terminate, and said lessee shall have no further rights hereunder, and the said lessee shall remove from said demised premises and shall have no further right or claim thereto, and the said City shall immediately thereupon, without recourse to the courts, have the right to take possession of said premises, and said lessee shall forfeit all rights and claims thereto and hereunder; and said lessee, in accepting this lease hereby acknowledges the right of said City to take possession of said premises immediately upon the neglect or refusal of said lessee to comply with the terms and conditions hereinbefore mentioned. (7) Reference is hereby made to all laws as now existing, and as hereafter amended or enacted, applicable to the leasing of tidelands by the City of San Diego, and by such reference all restrictions or conditions imposed, or reservations made thereto, are made a part of this lease with like effect as though the same were expressly set forth herein. IN WITNESS WHEREOF, a majority of the members of the Harbor Commission of the City of San Diego have hereunto subscribed their names as and for the act of said City, and the said Lessee has caused this instrument to be executed, and its corporate name and seal to be hereunto affixed, by its proper officers thereunto duly authorized, the day and year first hereinabove written.

| · | THE CITY OF SAN DIEGO, Lessor. BY |
|--|--|
| | Lessee |
| I hereby approve the form of the foregoing | Lease, this 26 day of May, 1938. D.L.AULT, City Attorney By H.B.DANIEL, Assistant City Attorney. |
| | |

ATTEST:

Passed and adopted by the said Council of the said City of San Diego, California, this 7th day of June, 1938, by the following vote, to-wit: YEAS-Councilmen: Crandall, Wansley, Housh, Siebert and Mayor Benbough NAYS-Councilmen: None ABSENT-Councilmen: Fish and Stannard

ATTEST: P.J.BENBOUGH Mayor of the City of San Diego, California. FRED W. SICK (SEAL) I HEREBY CERTIFY that the above and foregoing resolution was passed by the Council of the said City of San Diego, at the time and by the vote, above stated. FRED W. SICK (SEAL) Acting City Clerk of the City of San Diego, California By CLARK M. FOOTE, JR

RESOLUTION NO. 67692

BE IT RESOLVED by the Council of the City of San Diego, as follows: That the deed of Mary G. Hutchison, executed in favor of the City of San Diego, bearing date April 26, 1938, conveying to said City an easement and right of way for drainage purposes through, along and across a portion of Villa Lot 85, Normal Heights, according to Map thereof No. 985, filed in the office of the County Recorder of San Diego County, California, be, and the same is hereby accepted on the conditions therein expressed;

And the City Clerk of said City is hereby authorized and directed to file the said deed of record in the office of the County Recorder of San Diego County, California, together with a certified copy of this resolution. APPROVED JUN 6 1938 R.W.FLACK, City Manager.

RESOLUTION NO. 67693

BE IT RESOLVED by the Council of the City of San Diego, as follows:

That the deed of Elmer Grant Kramer and Hazel Evelyn Kramer, executed in favor of the City of San Diego, bearing date June 1, 1938, conveying to said City an easement and right of way for sewer purposes through, along and across the south 4 feet of the west 52 feet of Lot 13, Block "I", Lexington Park, according to Map No. 1696 filed in the office of the County Recorder of San Diego County, California, June 15, 1917, be, and the same is hereby accepted on the conditions therein expressed;

And the City Clerk of said City is hereby authorized and directed to file the said deed of record in the office of the County Recorder of San Diego County, California, togeth er with a certified copy of this Resolution.

RESOLUTION NO. 67694

BE IT RESOLVED by the Council of the City of San Diego, as follows:

That the deed of A.S.Hulden and Jodie L. Hulden, executed in favor of the City of San Diego, bearing date June 1, 1938, conveying to said City an easement and right of way for sewer purposes through, along and across the south 4 feet of the east 53 feet of Lots 1 and 2, Block 3-1/2 of Subdivision of Blocks 3,6,9,12 of City Heights Annex No. 1, according to Map No. 1027 filed in the office of the County Recorder of San Diego County, Califor nia, January 12, 1907, be, and the same is hereby accepted on the conditions therein expressed;

And the City Clerk of said City is hereby authorized and directed to file the said deed of record in the office of the County Recorder of San Diego County, California, together with a certified copy of this resolution.

RESOLUTION NO. 67695

BE IT RESOLVED by the Council of the City of San Diego, as follows: That the deed of Ed Fletcher Company, executed in favor of the City of San Diego, bearing date May 25, 1938, conveying to said City an easement and right of way for sewer purposes through, along and across a portion of Lot 14, Aurora Heights, according to Map thereof No: 1489 filed in the office of the County Recorder of San Diego County, California, November 6, 1912, be, and the same is hereby accepted on the conditions therein expressed;

And the City Clerk of said City is hereby authorized and directed to file the said deed of record in the office of the County Recorder of San Diego County, California, togeth er with a certified copy of this resolution.

65

Deputy.

RESOLUTION NO. 67696

BE IT RESOLVED by the Council of the City of San Diego, as follows:

That the City Auditor and Comptroller be and he hereby is authorized to make the following transfer of funds in the accounts of the San Diego Museum:

\$52.00 from Account 551, Outlay,

\$52.00 to Account 194, Maintenance & Support

June 6, 1938 Approved as to funds available G.F.WATERBURY, City Auditor and Comptroller. APPROVED JUN 3 1938 R.W.FLACK, City Manager.

RESOLUTION NO. 67697

BE IT RESOLVED by the Council of the City of San Diego, as follows:

That any liability under the bond of Fred A. Rhodes executed by the said Fred A. Rhodes and the National Surety Corporation to the City of San Diego dated May 4, 1937, for any acts of said Fred A. Rhodes in the performance of his duty as Director of Public Works, on and after June 5, 1938, be considered as not covered by the terms of said bond; and that from and after said date of June 5, 1938, said National Surety Corporation as Surety, be released from future liability for any act committed by the said Fred A. Rhodes subsequent to said date.

Approved as to form by: HARRY S. CLARK.

RESOLUTION NO. 67698

BE IT RESOLVED by the Council of the City of San Diego, as follows:

The City Manager is hereby authorized to enter into a contract with Carl M. Esenoff for an audit of the books of the City of San Diego for the period ending June 30, 1938; at a cost to the City of not to exceed the sum of \$1,700.00.

RESOLUTION NO. 67699

BE IT RESOLVED by the Council of the City of San Diego, as follows:

That the application for license to conduct Public Dance on premises where intoxi cating liquor is sold at 2001 Logan Avenue, filed by Anita Yriarte, under the provisions of Ordinance No. 898, New Series, is hereby granted.

RESOLUTION NO. 67700

BE IT RESOLVED by the Council of the City of San Diego, as follows: That the petition of the Catholic Youth Organization, by Joseph P. Whalen, 412 A Street, for permission to stage a bicycle race on June 12th, 1938, from San Diego to El Monte Park, using certain City streets, is hereby referred to the City Manager with power to act.

RESOLUTION NO. 67701

BE IT RESOLVED by the Council of the City of San Diego, as follows: That, providing the corner of the property is cut off and the curbs and sidewalks replaced as shown on the plan contained in Document No. 308340; and providing the use of the property is confined to service station purposes only and no garage or repair work is done on the premises; permission is hereby granted to the General Petroleum Corporation of California, to erect and operate a service station in Zone R-4, on Lot 1, Block 1, Bay View Homestead.

That a variance to the restrictions of Ordinance No. 12987, of the Ordinances of the City of San Diego, California, be and it is hereby granted, subject to the above provisions, in so far as said restrictions relate to the property mentioned above.

RESOLUTION NO. 67702

BE IT RESOLVED by the Council of the City of San Diego, as follows: That the proceedings for the proposed improvement of DWIGHT STREET, between the west line of 41st Street and the west line of Central Avenue, are hereby abandoned.

RESOLUTION NO. 67703

BE IT RESOLVED by the Council of the City of San Diego, as follows: That the City Attorney is hereby requested to communicate with the County Board of Supervisors, securing for the Council the following information relative to the recently enacted Resolution of the Supervisors regarding the Hall of Justice and Utility Building; A rough estimate of the cost of the buildings; their plan for financing the sponsors' share; an indication of the amount of facilities of the City and County to be housed therein; and what they consider to be the City's just share of contribution.

RESOLUTION NO. 67704

BE IT RESOLVED by the Council of the City of San Diego, as follows: That Councilman John S. Siebert is hereby authorized to bring in a suggestion for revising the Board of Examiners and Appeals set up, through the Legal Department.

RESOLUTION NO. 67705

BE IT RESOLVED by the Council of the City of San Diego, as follows: That the Mayor is hereby authorized to write a letter to the California Christian Endeavor Union, cordially inviting the Union to hold its annual Convention in San Diego in June, 1939.

RESOLUTION NO. 67706

BE IT RESOLVED by the Council of the City of San Diego, as follows: That, pursuant to the provisions of Section 71 of the City Charter, the Council of the City of San Diego will hold public hearings in the Council Chamber of the City Hall on Tuesday, the 28th day of June, 1938 at 2:00 o'clock P.M., and on Wednesday the 29th day of June, 1938, at 10:00 o'clock A.M., for the purpose of affording the public opportunity to be present, and there express themselves, if they so desire, with reference to the Annual Appropriation Ordinance porposed to be adopted for the fiscal year 1938-39. Said ordinance will not be adopted until after said public hearings have been held.

I HEREBY CERTIFY that the above and foregoing is a full, true and correct copy of Resolutions Nos. 67679, 67680, 67681, 67682, 67683, 67684, 67685, 67686, 67687, 67688, 67689, 67690, 67691, 67692, 67693, 67694, 67695, 67696, 67697, 67698, 67699, 67700, 67701, 67702, 67703, 67704, 67705 and 67706 of the Resolutions of the City of San Diego, California, as passed and adopted by the Council of the said City on the 7th day of June, 1938. FRED W. SICK

66

Acting City Clerk of the City of San Diego, California.

By Kelen m. Willig Deputy.

RESOLUTION NO. 67707

DIRECTING NOTICE OF FILING OF ASSESSMENT AND OF THE

TIME AND PLACE OF HEARING THEREOF.

RESOLVED by the Council of the City of San Diego, California:

That the City Clerk of said City be, and he is hereby, authorized and directed to give notice of the filing by the City Engineer of said City of his assessment No. 1665, made to cover the costs and expenses of the work done upon Alley in Block 4, Amended Map of Sub-Division of Lots 7 to 17 INCLUSIVE, Block N, Teralta, in said City, under Resolution of Intention No. 67239, adopted March 1, 1938, by said Council and also of the time and the place, to be therein fixed by said Clerk, when all persons interested in said work or assessment will be heard by said Council, by posting, mailing and publishing such notice in manner and form required by law, requiring all persons interested therein and feeling aggrieved thereby, to file in writing their appeals therefrom, prior to the day fixed for said hearing. Such notice shall be published twice in the San Diego Sun, a newspaper published and circulated daily in said City and hereby designated for that purpose. The first publication of such notice shall be not less than fifteen (15) days before the time fixed for such hearing.

R E S O L U T I O N NO. 67708 DIRECTING NOTICE OF FILING OF ASSESSMENT AND OF THE

TIME AND PLACE OF HEARING THEREOF.

RESOLVED, By the Council of the City of San Diego, California:

That the City Clerk of said City be, and he is hereby, authorized and directed to give notice of the filing by the City Engineer of said City of his assessment No. 1664, made to cover the costs and expenses of the work done upon Alley in Block 48, Park Villas in said City, under Resolution of Intention No. 67237, adopted March 1, 1938, by said Council and also of the time and the place, to be therein fixed by said Clerk, when all persons interested in said work or assessment will be heard by said Council, by posting, mailing and publishing such notice in manner and form required by law, requiring all persons interested therein and feeling aggrieved thereby, to file in writing their appeals therefrom, prior to the day fixed for said hearing. Such notice shall be published twice in the San Diego Sun, a newspaper published and circulated daily in said City and hereby designated for that purpose. The first publication of such notice shall be not less than fifteen (15) days before the time fixed for such hearing.

RESOLUTION OF INTENTION NO. 67709

MISSION BEACH LIGHTING DISTRICT NUMBER TWO. RESOLVED, that it is the intention of the Council of the City of San Diego, California; pursuant to the provisions of the "Lighting District Ordinance of 1938" to order the following work to be done and improvement to be made in said City, to-wit:

The furnishing of electric current for the lighting of the street lamps on mast arms attached to the poles located in MISSION BOULEVARD between the southerly extremity of said Mission Boulevard and the southerly line of San Fernando Place, in Mission Beach, in the City of San Diego, California, together with the maintenance of said mast arms, wires and lamps on said Mission Boulevard, between the limits above mentioned. Such furnishing of electric current and such maintenance of appliances shall be for a period of one year from and including August 17, 1938, to-wit, to and including August 16, 1939.

Said work of improvement shall be done in all respects according to, at the places shown by, and of the materials provided for, in the plans and specifications therefor to be hereafter prepared by the City Engineer of said City, and furnished to this Council, as hereinafter set forth.

That the exterior boundaries of the district in said City of San Diego to be benefited by said improvement, and to be assessed to pay the costs and expenses thereof, and to be known as the assessment district, are hereby specified as follows, to-wit:

Beginning at the most southerly corner of Lot D, Block 7, Mission Beach; thence northwesterly and northerly along the northeasterly and easterly lines of Ocean Front Walk and its northerly prolongation to the northerly line of San Fernando Place; thence easterly along the northerly line of San Fernando Place and its easterly prolongation to the westerly line of Bayside Walk; thence in a general southerly direction along the westerly line of Bayside Walk to a point distant 14.21 feet northeasterly from the most southerly corner of Lot D, Block 1, Mission Beach; thence southwesterly in a direct line to the intersection of the southeasterly line of San Djego Place with the northeasterly line of Mission Boulevard; thence southeasterly along the northeasterly line of Mission Boulevard to the southerly extremity of said Mission Boulevard; thence south 78 degrees 59 minutes and 41 seconds west to a point distant 10 feet southwesterly from the southwesterly line of Mission Boulevard; thence northwesterly on a line parallel to and distant 10 feet southwesterly from the south westerly line of Mission Boulevard to an intersection with a line parallel to and distant 10 feet southwesterly from the southwesterly line of Ocean Front Walk; thence northwesterly along a line parallel to and distant 10 feet southwesterly from the southwesterly line of Ocean Front Walk to an intersection with the southwesterly prolongation of the southeasterly line of Lot D. Block 7, Mission Beach; thence northeasterly in a direct line to the point or place of beginning; excepting therefrom all public streets, avenues, alleys, highways or roads.

Said Council does hereby order that four-fifths of the costs and expenses of said improvement shall be assessed upon the district above described, and one fifth of the costs and expenses of said improvement shall be paid out of the Treasury of said City, from the Street Light Fund of said City.

That the proposed improvement is hereby referred to the City Engineer of said City, and said City Engineer is hereby directed to make and file, with the Clerk of said Council, a report, in writing, presenting the following:

1. Plans and specifications for the work required in order to make said improvements;

2. An estimate of the cost of said improvement and of the incidental expenses in connection therewith;

3. A diagram showing the district referred to, and also the boundaries and dimensions of the respective subdivisions of the land within said district, each of which subdivisions shall be given a separate number in red ink upon said diagram.

4. A proposed assessment of the total amount of the costs and expenses of the proposed improvement upon the several subdivisions of land in said district in proportion to the estimated benefits to be received by such subdivisions, respectively, from said improvement. Said assessment shall refer to such subdivisions upon said diagram by the respective red ink numbers thereof, and shall show the names of the owners, if known, otherwise designating them as unknown. No mistake in the name of the owner of any parcel of land shall affect the validity of the assessment thereon. 5. BE IT FURTHER RESOLVED, that this Council by virtue of authority vested in it by provisions of "Lighting District Ordinance of 1938" does hereby determine to exercise the right, to the exclusion of all other bidders, to acquire in the name of the City of San Diego, California, at the sale for any delinquency arising from the non-payment of any assessment which shall be made and levied in these proceedings, any lien which shall accrue, or any property which is required to be sold, under the provisions of said ordinance appertaining to said proceedings, for the non-payment of any such assessment or any delinquency incurred by the non-payment thereof. 6. That the Auditor and Controller of the City of San Diego, California, be, and he is hereby designated for the purpose and is hereby directed to attend at any sale of property to be made for any delinquency of any assessment to be made and levied in this proceeding and at such sale he is hereby empowered to bid in and acquire, in the name of the City of San Diego, California, to the exclusion of other bidders, all liens and delinquent property at such delinquent sales. This proceeding shall be designated as Mission Beach Lighting District Number Two. Passed and adopted by the said Council of the said City of San Diego, California, this 14th day of June, 1938, by the following vote, to-wit: YEAS-Councilmen: Crandall, Wansley, Housh, Fish, Stannard, Siebert and Mayor Benbough NAYS-Councilmen: None ABSENT-Councilmen: None

67

ATTEST: P.J.BENBOUGH Mayor of the City of San Diego, California.

FRED W. SICK (SEAL) Acting City Clerk of the City of San Diego, California By A.M.WADSTROM Deputy. I HEREBY CERTIFY that the above and foregoing resolution was passed by the Council of the said City of San Diego, at the time and by the vote, above stated. FRED W. SICK (SEAL) Acting City Clerk of the City of San Diego, California By A.M.WADSTROM Deputy. RESOLUTION ORDERING WORK NO. 67710 STATE STREET RESOLVED, by the Council of the City of San Diego, California, that the public interest and convenience of said City require the work hereinafter described to be done, and the time prescribed during which objections to said work and improvement might be made having expired, and no objection thereto having been made, and said Council hereby finding that no assessment is necessary therefor: NOW, THEREFORE, the said Council hereby orders the following work to be done in said City, to-wit: The closing of the northeasterly 12.5 feet of STATE STREET, between a line parallel to and distant 205.73 feet northwesterly from the northeasterly prolongation of the northwesterly line of Nutmeg Street, as it now exists, and the southwesterly prolongation of the southeasterly line of Lot 4, Block 95, Middletown, according to the map thereof made by John E. Jackson, C.E., in January, 1874 and filed in the office of the County Clerk of San Diego County, California, October 19, 1874. And the said portion of said street is hereby closed. Passed and adopted by the said Council of the said City of San Diego, California, this 14th day of June, 1938, by the following vote, to-wit: YEAS-Councilmen: Crandall, Wansley, Housh, Fish, Stannard, Siebert and Mayor Benbough NAYS-Councilmen: None ABSENT-Councilmen: None ATTEST: P.J.BENBOUGH Mayor of the City of San Diego, California FRED W. SICK (SEAL) Acting City Clerk of the City of San Diego, California By A.M.WADSTROM Deputy. I HEREBY CERTIFY that the above and foregoing resolution was passed by the Council of the said City of San Diego, at the time and by the vote, above stated. FRED W. SICK Acting City Clerk of the City of San Diego, California (SEAL) By AMM.WADSTROM Deputy. RESOLUTION NO. 67711 APPROVING ENGINEER'S REPORT AND FIXING TIME AND PLACE FOR HEARING THEREON. ALLEY IN BLOCK 4, WILSHIRE PLACE. WHEREAS, the City Engineer of the City of San Diego, California, having made and filed on the 4th day of June, 1938, with the Clerk of the Council of said City of San Diego a report in writing, on the proposed improvement of the ALLEY IN BLOCK 4, WILSHIRE PLACE, between the north line of El Cajon Boulevard and the south line of Meade Avenue, in the City of San Diego, California, in conformity with the provisions of the Special Assessment, Investigation, Limitation and Majority Protest Act of 1931; and WHEREAS, this Council has duly considered said report; NOW, THEREFORE, BE IT RESOLVED, by the Council of the City of San Diego, as follows: That said report of the City Engineer be, and the same is hereby approved by this Council. BE IT FURTHER RESOLVED, that Tuesday, the 19th day of July, 1938, at 10:00 o'clock in the fore noon of said day and the Council Chamber on the second floor of the City Hall, in said City of San Diego, be, and the same hereby are appointed as the time and place for hearing on said report; that it be, and it is hereby ordered that such hearing shall be held before the Council of said City; and that the City Clerk of said City be, and he is hereby authorized and directed to mail notice, with postage thereon prepaid, to each person to whom land in the proposed assessment district is assessed on the last equalized assessment County Assessment Roll, at his address as shown on said roll, and to any person, whether owner in fee or having a lien upon or legal or equitable interest in any land within the proposed district, who has filed his name and address and a designation of the lands in which he is interested with said Clerk; said notice to be mailed at least thirty (30) days prior to the date of said hearing. Passed and adopted by the said Council of the said City of San Diego, California, this 14th day of June, 1938, by the following vote, to-wit: YEAS-Councilmen: Crandall, Wansley, Housh, Fish, Stannard, Siebert and Mayor Benbough NAYS-Councilmen: None ABSENT-Councilmen: None ATTEST: P.J.BENBOUGH Mayor of the City of San Diego, California FRED W. SICK (SEAL) Acting City Clerk of the City of San Diego, California By A.M.WADSTROM, Deputy. I HEREBY CERTIFY that the above and foregoing resolution was passed by the Council of the said City of San Diego, at the time and by the vote, above stated. FRED W. SICK (SEAL) Acting City Clerk of the City of San Diego, California By A.M.WADSTROM Deputy. RESOLUTION OF AWARD NO. 67712 ALLEY IN BLOCK 166, UNIVERSITY HEIGHTS. RESOLVED, that the Council of the City of San Diego, California, having in open session on the 7th day of June, 1938, opened, examined and publicly declared all sealed proposals or bids for the following work to be done and improvement to be made in said City to-wit: All the street work described in Resolution of Intention No. 67402, adopted by the Council on April 5, 1938, and on file in the office of the City Clerk of said City for the grading and paying of the ALLEY IN BLOCK 166, UNIVERSITY HEIGHTS, in the City of San

68

Intention. For a particular description of the work reference is hereby made to said Resolution of Intention. The costs and expenses of said work and improvement are to be assessed upon the district which is more particularly described in said Resolution of Intention. The said Council determined that serial bonds extending over a period ending nine years from the second day of January next succeeding the fifteenth day of the next October following their date, bearing interest at the rate of six per cent. per annum, shall be issued to represent assessments of twenty-five dollars or more for the expenses of said work and improvement, as provided by the Improvement Act of 1911, and amendments thereto. For further particulars, reference is hereby made to said Resolution of Intention Said Council hereby rejects all of said proposals ormbids, except the next herein mentioned, and hereby awards the contract for said work or improvement to the lowest, regular responsible bidder, to-wit: To V.R.DENNIS, an individual doing business as V.R.DENNIS CONSTRUCTION COMPANY, at the prices named in his bid, for said work, on file in the office of the Clerk of said City of San Diego, to-wit: Excavation, per cubic yard, \$0.20 \$0.01 Preparation of subgrade, per square foot, Pavement, per square foot, \$0.18 The City Clerk of said City is hereby directed to cause a notice of this award to be published twice in the San Diego Sun, a daily newspaper published and circulated in said City, and hereby designated for that purpose by said Council. Passed and adopted by the said Council of the said City of San Diego, California, this 14th day of June, 1938, by the following vote, to-wit: YEAS-Councilmen: Crandall, Wansley, Housh, Fish, Stannard, Siebert and Mayor Benbough NAYS-Councilmen: None ABSENT-Councilmen: None ATTEST: P.J.BENBOUGH Mayor of the City of San Diego, California FRED W. SICK (SEAL) Acting City Clerk of the City of San Diego, California By A.M.WADSTROM Deputy. I HEREBY CERTIFY that the above and foregoing resolution was passed by the Council of the said City of San Diego, at the time and by the vote, above stated. FRED W. SICK (SEAL) Acting City Clerk of the City of San Djego, California By A.M.WADSTROM Deputy. RESOLUTION NO. 67713 A RESOLUTION AUTHORIZING THE CITY MANAGER OF THE CITY OF SAN DIEGO TO FILE AN APPLICATION TO THE UNITED STATES OF AMERICA THROUGH THE FEDERAL EMERGENCY AD-MINISTRATION OF PUBLIC WORKS FOR A GRANT TO ALD IN FINANCING THE CONSTRUCTION OF SAN VICENTE DAM, RESERVOIR AND PIPELINE PROJECT AND DESIGNATING THE HYDRAULIC ENGINEER TO FURNISH SUCH INFORMATION AS THE GOVERNMENT MAY REQUEST. BE IT RESOLVED by the Council of the City of San Diego, as follows: Section 1. That the City Manager of the City of San Diego be, and he is hereby authorized to execute and file an application on behalf of the City of San Diego, a municipal corporation in the County of San Diego, State of California, to the United States of America for a grant to aid in financing the construction of San Vicente Dam, Reservoir and Pipeline Project. Section 2. That Fred D. Pyle, Hydraulic Engineer of the City of San Diego be, and he is hereby authorized and directed to furnish such information as the United States of America through the Federal Emergency Administration of Public Works may reasonably request in connection with the application which is herein authorized to be filed. Presented by: R.W.FLACK Approved as to form by: H.B.DANIEL Passed and adopted by the said Council of the said City of San Diego, California, this 14th day of June, 1938, by the following vote, to-wit: YEAS-Councilmen: Crandall, Wansley, Housh, Fish, Stannard, Siebert and Mayor Benbough NAYS-Councilmen: None ABSENT-Councilmen: None ATTEST: P.J.BENBOUGH Mayor of the City of San Djego, California

Diego, California, within the limits and as particularly described in said Resolution of

69

| (SEAL) | FRED W. SICK Acting City Clerk of the City of San Diego, California By A.M.WADSTROM |
|--------|---|
| | Dy A.M.WADSINOM Deputy. |
| | I HEREBY CERTIFY that the above and foregoing resolution was passed by the Coun- |
| cil of | the said City of San Diego, at the time and by the vote, above stated. FRED W. SICK |
| (SEAL) | Acting City Clerk of the City of San Diego, California |
| | By A.M.WADSTROM |
| | Deputy. |

RESOLUTION NO. 67714

BE IT RESOLVED by the Council of the City of San Diego, as follows: That the deed of J.S.Perry, executed in favor of the City of San Diego, bearing date May 9, 1938, conveying an easement and right of way for street purposes through, along and across portions of Lots 4,7 and 10, Marcellena Tract, according to map thereof No.828, filed in the office of the County Recorder of San Diego County, California; a portion of Lot 21, Partition of Rancho Mission of San Diego, according to Map thereof No. 330 filed in the office of said County Recorder; and portions of Lots 4 and 7, said Marcellena Tract, be, and the same is hereby accepted on the conditions therein expressed; and the lands therein conveyed are hereby set aside and dedicated to the public use as and for public streets; and said portions of Lots 4,7 and 10, Marcellena Tract, referred to in said deed as "Parcel 1" are hereby named MISSION VALLEY ROAD; and said portion of Lot 21, Partition of Rancho Mission of San Diego, referred to in said deed as "Parcel 2" is hereby named MISSION VALLEY ROAD; and said portions of Lots 4 and 7, said Marcellena Tract, referred to in said deed as "Parcel 3" are hereby named 54TH STREET.

And the City Clerk of said City is hereby authorized and directed to file the said deed of record in the office of the County Recorder of San Diego County, California, together with a certified copy of this resolution.

R E S O L U T I O N NO, 67715 BE IT RESOLVED by the Council of the City of San Diego, as follows:

That the deed of Michael Rieder and Mattie Rebecca Rieder, executed in favor of the City of San Diego, bearing date May 19, 1938, conveying to said City an easement and right of way for street purposes through, along and across a portion of Lot 2, Marcellena Tract, according to Map thereof No. 828, filed in the office of the County Recorder of San Diego County, California, be, and the same is hereby accepted on the conditions therein expressed; and the land therein conveyed is hereby set aside and dedicated to the public use as and for a public street, and the same is hereby named MISSION VALLEY ROAD:

And the City Clerk of said City is hereby authorized and directed to file the said deed of record in the office of the County Recorder of San Diego County, California, together with a certified copy of this resolution.

RESOLUTION NO. 67716

BE IT RESOLVED by the Council of the City of San Diego, as follows: That the deed of J.S.Perry, executed in favor of the City of San Diego, bearing date April 22, 1938, conveying to said City an easement and right of way for street purposes through, along and across a portion of Lot 3, Marcellena Tract, according to Map thereof No. 828, filed in the office of the County Recorder of San Diego County, California be, and the same is hereby accepted on the conditions therein expressed; and the land there in conveyed is hereby set aside and dedicated to the public use as and for a public street, and the same is hereby named MISSION VALLEY ROAD;

And the City Clerk of said City is hereby authorized and directed to file the said deed of record in the office of the County Recorder of San Diego County, California, together with a certified copy of this resolution.

RESOLUTION NO. 67717

BE IT RESOLVED by the Council of the City of San Diego, as follows:

That the deed of San Diego Trust and Savings Bank, executed in favor of the City of San Diego, bearing date June 3, 1938, conveying to said City an easement and right of way for street purposes through, along and across portions of Lot 1, Block 4, and Lot 1, Block 8, College Park, Unit No. 1, according to map thereof No. 2196, filed in the office of the County Recorder of San Diego County, California, be, and the same is hereby accepted on the conditions therein expressed; and the lands therein conversed are borohy active. on the conditions therein expressed; and the lands therein conveyed are hereby set aside and dedicated to the public use as and for a public street, and the same are hereby named MISSION VALLEY ROAD;

And the City Clerk of said City is hereby authorized and directed to file the said deed of record in the office of the County Recorder of San Diego County, California, together with a certified copy of this resolution.

RESOLUTION NO. 67718

WHEREAS, Otay Agricultural Corporation, a corporation, successor to Aleutian Development Company, a corporation, is desirous of leasing certain lands owned by The City of San Diego, hereinafter described, for stock grazing and agricultural purposes; and

WHEREAS, the lands proposed to be leased are described as follows: SW 1/4 of SE 1/4, E 1/2 of SW 1/4, SW 1/4 of SW 1/4 (Lot 4), in Sec. 19, Twp. 17 So., R.1 E. S.B.B.M.; W 1/2 of NW 1/4 (Lots 1 and 2), SE 1/4 of NW 1/4, in Sec. 30, Twp. 17 So. R.1 E, S.B.B.M; NE 1/4 of SE 1/4, SE 1/4 of NE 1/4, S 1/2 of SE 1/4, in Sec. 25, Twp. 17 So., R. 1 W. S.B.B.M;

Also, that portion of the SE 1/4 of SW 1/4 of said Sec. 25, described as follows: Beginning at the southeast corner of the SE 1/4 of SW 1/4 of said Section 25; thence North 738.5 feet; thence North 47° 25' West 146.4 feet; thence North 39° 04' West 170.00 feet; thence North 58° 55' West 109.70 feet; thence North 7° West 79.3'; thence North 82° 30' West 99.00 feet; thence North 47° 07' West 209.40 feet; thence South 19° 17' East 67.90 feet; thence South 27° 37' East 214.80 feet; thence South 18° 28' East 74.50 feet; thence South 35° 55' East 112.00 feet; thence South 3° 55' East 127.50 feet; thence South 25° 23' East 134.70 feet; thence South 21° 52' West 67.90 feet; thence South 72° 54' West 89.30 feet; thence North 58° 21' West 159.50 feet; thence South 28° 26' East 173.70 feet; thence South 69° 07' East 88.70 feet; thence South 36° East 291.50 feet; thence South 57° 41' East 67.10 feet; thence South 74° 16' East 92.50 feet; thence South 6° 08' West 107.30 feet; thence South 88° 49' East 68.50 feet to the point of beginning;

And, ALSO, that portion of the NW 1/4 of SE 1/4 of Sec. 25, Twp. 17 So. R.1

W., S.B.B.M., described as follows:

Beginning at the southeast corner of NW 1/4 of SE 1/4 of said Section 25; thence North along the east line of said NW 1/4 of SE 1/4 of said Section 25; thence North along the east line of said NW 1/4 of SE 1/4 of said Sec. 25, 596.50 feet; thence South 23° 30' West 228 feet; thence South 13° 20' West 398 feet to the south line of said NW 1/4 of the SE 1/4 of said Section 25; thence East 182 feet to the point of beginning; EXCEPTING from the above described lands all those portions thereof lying below a line drawn a horizontal distance of 50.00 feet above and parallel with the 72 foot reservoir contour line;

and

WHEREAS, said lands are not at present being put to any productive use by the City, and the leasing of the same will provide some revenue not otherwise obtainable therefrom; and

WHEREAS, the Auditor and Comptroller of said City has appraised the value of said lands at the sum of \$20,000.00; NOW, THEREFORE,

BE IT RESOLVED, By the Council of the City of San Diego, as follows:

That the City Manager of said City be, and he is hereby authorized and empowered to execute a lease with the Otay Agricultural Corporation, successor to the Aleutian Develop ment Company, a corporation, for said above-described lands, for a period of five (5) years, commencing on the date of execution of said lease, at a rental of \$75.00 per year, payable annually in advance; the form of which said lease is attached hereto, marked "Exhibit A", and made a part of this resolution. Approved as to form by: H.B.DANIEL

EXHIBIT "A"

LEASE

THIS AGREEMENT, made and entered into this day of June, 1938, by and between THE CITY OF SAN DIEGO, a municipal corporation of the County of San Diego, State of California, hereinafter designated as the City, and the OTAY AGRICULTURAL CORPORATION, a corporation, successor to the Aleutian Development Company, hereinafter designated as the Lessee; WITNESSETH;

That the City, for and in consideration of the payment of the rents to be paid by the Lessee, as hereinafter set forth, and in consideration of the covenants of the Lessee hereinafter set out and their faithful performance by such Lessee, and upon and subject to the terms, conditions and reservations herein set forth, does by these presents lease, demise and let unto the said Lessee the following described property, situate in the County of San Diego, State of California, to-wit:

SW 1/4 of SE 1/4, E 1/2 of SW 1/4, SW 1/4 of SW 1/4 (Lot 4), in Sec. 19, Twp. 17 So., R.1 E, S.B.B.M; W 1/2 of NW 1/4 (Lots 1 and 2), SE 1/4 of NW 1/4, in Sec. 30, Twp. 17 So., R. 1 E, S.B.B.M; NE 1/4 of SE 1/4, SE 1/4 of NE 1/4, S 1/2 of SE 1/4, in Sec. 25, Twp. 17 So., R. 1 W, S.B.B.M;

ALSO, that portion of the SE 1/4 of SW 1/4 of said Sec. 25, described as follows: Beginning at the southeast corner of the SE 1/4 of SW 1/4 of said Section 25; thence North 738.5 feet; thence North 47° 25' West 146.4 feet; thence North 39° 04' West 170.00 feet; thence North 58° 55' West 109.70 feet; thence North 7° West 79.3'; thence North 82° 30' West 99.00 feet; thence North 47° 07' West 209.40 feet; thence South 19° 17' East 67.90 feet; thence South 27° 37' East 214.80 feet; thence South 18° 28' East 74.50 feet; thence South 35° 55' East 112.00 feet; thence South 3° 55' East 127.50 feet; thence South 25° 23' East 134.70 feet; thence South 21° 52' West 67.90 feet; thence South 72° 54' West 89.30 feet; thence North 58° 21' West 159.50 feet; thence South 28° 26' East 173.70 feet; thence South 69° 07' East 88.70 feet; thence South 36° East 291.50 feet; thence South 57° 41' East 67.10 feet; thence South 74° 16' East 92.50 feet; thence South 6° 08' West 107.30 feet; thence South 88° 49' East 68.50 feet to the point of beginning;

And, ALSO, that portion of the NW 1/4 of SE 1/4 of Sec. 25, Twp. 17, So. R. 1 W., S.B.B.M., described as follows:

Beginning at the southeast corner of NW 1/4 of SE 1/4 of said Section 25; thence North along the east line of said NW 1/4 of SE 1/4 of said Sec. 25, 596.50 feet; thence South 23° 30' West 228 feet; thence South 13° 20' West 398 feet to the south line of said NW 1/4 of the SE 1/4 of said Section 25; thence East 182 feet to the point of beginning; EXCEPTING from the above described lands all those portions thereof lying below a line drawn a horizontal distance of 50.00 feet above and parallel with the 72 foot reservoir contour line;

being 375 acres of land, more or less.

For a term of five (5) years, beginning on the _____ day of _____, 1938 and ending on the ______ day of ______, 1943, at the following rental: Seventy-five Dollars

(\$75.00) per year, payable yearly in advance at the office of the Lessor during said term. In consideration of the covenants herein contained the parties hereto agree as follows:

First. That the above described premises are leased to said Lessee for agricultural and/or stock grazing purposes only, and for no other purpose or purposes.

Second. That this lease shall not be assigned or transferred, nor shall the said Lessee have the right to sublet the leased premises, or any part thereof, without the consent in writing of the Council of said City.

Third. That the City reserves all gas, oil and mineral rights in and on said premises herein leased, with the right to go upon said property and prospect or drill for oil, gas and minerals.

Fourth. That the Lessee shall keep and maintain said premises in as good repair and condition as it may receive them at its own expense (ordinary wear and tear and the acts of God excepted) and the said City shall not be called upon to make any expenditures or repairs on said premises.

Fifth. The City reserves and shall always have the right to enter said premises for the purpose of viewing and ascertaining the condition of same, and/or for the purpose of drilling, operating and maintaining wells and pipelines on said premises, and for the purpose of making repairs to or developing the water system of said City; but the City shall not be required to furnish any water on said premises, except for domestic purposes, where mains and connections are installed, and then only according to the terms of Ordinances No' d 8210, 817 (New Series), 861 (NewSeries), and amendments thereto.

Sixth. That the said Lessee, paying the said rent and performing the covenants and agreements aforesaid, shall and may at all times during the said term, peaceably and quietly have, hold and enjoy the said premises for the term aforesaid.

Seventh. Said Lessee agrees that on the last day of said term, or other sooner termination of this lease, the said Lessee shall and will peaceably and quietly leave, surrender and yield up unto said City the said premises, in as good state and condition as the same are now in or may be put into, reasonable use and wear thereof and damage by the elements excepted.

Eighth. It is understood and agreed by the said parties that the said City may terminate this lease at any time by giving sixty (60) days' notice of such termination to the Lessee, and by tendering to said Lessee a proportionate part of any rentals paid in advance by said Lessee.

71

Ninth. It is further agreed by and between the parties hereto that in case of the violation by the Lessee of any of the terms and conditions of this lease, the City may either terminate this lease upon notice and take possession of the premises, or may enter and possess the same as the agent of the Lessee and for its account.

Tenth. That the Lessee shall construct, at its own expense, a 6.50 foot aluminum striped, iron post fence around the lake on the boundary line of the herein-leased property, posts thereof to be spaced 15 feet apart with four strands of four-pronged rustless galvanealed barbed wire; such fence to become the property of the City upon the termination of this lease.

Eleventh. That the City shall not be liable for any damage resulting from injury to stock grazed on said leased land.

It is understood and agreed that a waiver by the City of any default hereunder shall not be considered, nor held to be, a waiver of any subsequent or other default, and also that consent to the subletting of said premises or any part thereof, or to the assignment of this lease, shall not be construed or considered as a consent to any other or subsequent subletting or assignment.

It is understood and agreed that if the Lessee shall make default in the performance of any of the terms, conditions or covenants of this lease by the Lessee to be kept, observed or performed, Lessee will in such case pay to the City the expenses and costs incurred by the City in any action which may be commenced by the ^City based on, or arising out of, any such default, including a reasonable attorney's fee.

IN WITNESS WHEREOF, this agreement is executed by The City of San Diego, acting by and through the City Manager of said City, under and pursuant to Resolution No. of the Council, authorizing such execution, and said Lessee has caused this instrument to be executed by its proper officers thereunto duly authorized and its corporate name and seal to be hereunto affixed the day and year in this agreement first above written.

THE CITY OF SAN DIEGO,

By _____ City Manager.

OTAY AGRICULTURAL CORPORATION Successor to Aleutian Development Company ATTEST: Bу I HEREBY APPROVE the form of the foregoing Lease this day of June, 1938. D.L.AULT, City Attorney Ву ___Deputy City Attorney. Passed and adopted by the said Council of the said City of San Diego, California, this 14th day of June, 1938, by the following vote, to-wit: YEAS-Councilmen: Crandall, Wansley, Housh, Fish, Stannard, Siebert and Mayor Benbough NAYS-Councilmen: None ABSENT-Councilmen: None ATTEST: P.J.BENBOUGH Mayor of the City of San Diego, California. FRED W. SICK Acting City Clerk of the City of San Diego, California (SEAL) By A.M.WADSTROM Deputy. I HEREBY CERTIFY that the above and foregoing resolution was passed by the Council of the said City of San Diego, at the time and by the vote, above stated. FRED W. SICK Acting City Clerk of the City of San Diego, California (SEAL) By A.M. WADSTROM Deputy. RESOLUTION NO. 67719 WHEREAS, the County of San Diego proposes to realign and reconstruct a portion of the present road running through the Rancho Janal and known as the San Diego County Highway Commission Route 9, Division 2, according to County Road Survey No. 558; and WHEREAS, the improvement of said road is a part of a major project started some time ago and which began at Highland Avenue, National City, at the Sweetwater High School, and ran thence easterly through Bonita and the Otay and Janal Ranchos to a connection with the Campo Highway, State Highway No. 200, near Jamul; and WHEREAS, the realignment and reconstruction of said highway will run through certain lands now owned by The City of San Diego in the vicinity of the Lower Otay Reservoir and will be of great benefit to the City of San Diego and to all the inhabitants thereof; and WHEREAS, the County of San Diego desires an easement for a right of way sixty (60) feet wide over, across and through the lands of the City of San Diego, as aforesaid, for the improvement of said road; and WHEREAS, the Hydraulic Engineer of the City of San Diego, in a communication dated the 24th day of May, 1938, addressed to the City Manager of said City, recommends that such an easement be granted, as aforesaid, reference to which communication is hereby made for further particulars; and

WHEREAS, the City Manager of said City of San Diego recommends to this Council that said easement be granted for purposes as aforesaid; NOW, THEREFORE,

BE IT RESOLVED by the Council of the City of San Diego, as follows:

That the said easement be granted and that the Mayor of the City of San Diego and the City Clerk and/or Acting City Clerk of said City be, and they are hereby authorized and directed to execute and acknowledge for and on behalf of, and as the act and deed of, The City of San Diego, a municipal corporation, in the County of San Diego, State of California, a deed conveying and dedicating to the County of San Diego for a public highway an easement for a right of way over, across and through that portion only of the lands of the City of San Diego included in Rancho Janal according to Map thereof No. 989, of the records of said County of San Diego; also Sections 4, 5 and 6, T. 18 S., R. 1 E., S.B.B.& M., and which pro posed highway is more particularly described as follows:

A strip of land 60 feet wide, 30 feet each side of the following described center line: Beginning at a point in the westerly line of said Rancho Janal, being also the easter ly line of Section 34, T. 17 S., R. 1 W., S.B.B.& M., from which a 2-1/2 inch capped pipe marking the southeast corner of said Section 34 bears S. 0° 16' W. 2741.39 feet, said point being on the arc of a curve concave northwesterly the radius of which bears N. 16° 10' 50" W. 1000 feet from said point; thence northeasterly along said curve through a central angle of 8° 17' 10" a distance of 144.62 feet; thence No 65° 32' E. 194.82 feet to the beginning of a curve to the right having a radius of 1000 feet; thence along said curve through a central angle of 14° 00' a distance of 244.35 feet; thence N. 79° 32' E. 1296.44 feet to the beginning of a curve to the right having a radius of 1000 feet; thence along said curve through a central angle of 28° 30' a distance of 497.42 feet; thence S. 71° 58' E. 120.45 feet to the beginning of a curve to the right having a radius of 1000 feet; thence along said curve through a central angle of 34° 20' a distance of 599.23 feet; thence S. 37° 38' E. 961.04 feet to the beginning of a curve to the left having a radius of 800 feet; thence along said curve through a central angle of 30° 20' a distance of 423.53 feet; thence S. 67 58' E. 73.57 feet to the beginning of a curve to the right having a radius of 1000 feet; thence along said curve through a central angle of 19° 24' a distance of 338.59 feet; thence S. 48° 34' E. 271.79 feet to the beginning of a curve to the left having a radius of 600 feet; thence along said curve through a central angle of 32° 06' a distance of 336.15 feet; thence S. 80° 40' E. 2105.74 feet to the beginning of a curve to the right having a radius of 5000 feet; thence along said curve through a central angle of 2° 27' a distance of 213.80 feet; thence S. 78° 13' E. 1503.73 feet to the beginning of a curve to the left having a radius of 500. feet; thence along said curve through a central angle of 75° 53' a distance of 662.21 feet; thence N. 25° 54' E. 843.20 feet to the beginning of a curve to the right having a radius of 1000 feet; thence along said curve through a central angle of 22° 20' a distance of 389.79 feet; thence through an equation in bearing of N. 48° 14' E. back equals N. 48° 16' E. ahead a distance of 433.91 feet to the beginning of a curve to the right having a radius of 5000feet; thence along said curve through a central angle of 111° 14' a dis tance of 970.69 feet to a point in said Rancho Janal from which Station 101 of the Upper Otay Contour Survey, as shown on Map 988, records of said County, bears N. 28° 42' 30" W. 1569.51 feet; thence, tangent to said last mentioned curve, S. 20° 30' E. 540.49 feet to the beginning of a curve to the left having a radius of 1000 feet; thence along said curve through a central angle of 12° 23' a distance of 216.13 feet; thence S. 32° 53' E. 2264.04 feet to the beginning of a curve to the right having a radius of 1000 feet; thence along said curve through a central angle of 36° 26' a distance of 635.88 feet; thence S. 3° 33' W. 638.13 feet to the beginning of a curve to the left having a radius of 500 feet; thence along said curve through a central angle of 63° 50' a distance of 557.05 feet; thence S. 60 17' E. 286.53 feet to the beginning of a curve to the left having a radius of 1000 feet; thence along said curve through a central angle of 19° 06' a distance of 333.36 feet; thence S. 79° 23' E. 913.45 feet to the beginning of a curve to the left having a radius of 1000 feet; thence along said curve through a central angle of 14° 22' a distance of 250.74 feet;

72

thence N. 86° 15' E. 277.50 feet to the beginning of a curve to the left having a radius of 1000 feet; thence along said curve through a central angle of 11° 10' a distance of 194.90 feet; thence N. 75° 05' E. 197.53 feet to the beginning of a curve to the left having a radius of 1000 feet; thence along said curve through a central angle of 20° 20' a distance of 354.88 feet; thence N. 54° 45' E. 165.77 feet to the beginning of a curve to the right having a radius of 500 feet; thence easterly along said curve through a central angle of 15° 09' 40" a distance of 132.31 feet to a point in the easterly line of said Rancho Janal from which the intersection of said easterly line with the line between T. 17 S., R. 1 E. and T. 18 S., R. 1 E., bears North 2149.64 feet; thence continuing easterly along said last mentioned curve through a central angle of 32° 24' 20" a distance of 282.79 feet; thence tangent to said curve S. 77° 41' E. 1422.07 feet to the beginning of a curve to the right having a radius of 1000 feet; thence along said curve through a central angle of 21° 00' a distance of 366.52 feet; thence S. 56° 41' E. 428.79 feet to the beginning of a curve to the left having a radius of 500 feet; thence along said curve through a central angle of 43° 30' a distance of 379.61 feet; thence N. 79° 49' E. 991.42 feet to the beginning of a curve to the left having a radius of 1500 feet; thence along said curve through a central angle of 16° 48' a distance of 439.82 feet; thence N. 63° 01' E. 1467.39 feet to the beginn ing of a curve to the right having a radius of 500 feet; thence along said curve through a central angle of 28° 50' a distance of 251.62 feet; thence S. 88° 09' E. 116.42 feet to a point in the westerly line of said Section 4, T. 18 S., R. 1 E. from which the northwest corner of said Section bears N. 0° 55' E. 1864.68 feet; thence continuing S. 88° 09' E. 847.21 feet to the beginning of a curve to the right having a radius of 500 feet; thence along said curve through a central angle of 25° 00' a distance of 218.17 feet; thence S. 63° 09' E. 583.30 feet to the beginning of a curve to the left having a radius of 500 feet; thence along said curve through a central angle of 66° 54' a distance of 583.81 feet; thence N. 49° 57' E. 426.87 feet to the beginning of a curve to the right having a radius of 1200 feet; thence along said curve through a central angle of 12° 42' a distance of 265.99 feet; thence N. 62° 39' E. 16.97 feet to a point in the north and south centerlline of said Section 4 from which the intersection of said center line with the line between Corners 1 and 20 of Rancho Jamul, according to Map thereof recorded in Book 2, page 121 of Patents, records of said County bears N. 1° 04' 30" W. 324.14 feet. The side lines of said above described strip of land shall be prolonged or shortened so as to terminate in the said westerly line of Rancho Janal and in the said north and south center line of Section 4, T. 18 S., R. 1 E., S.B.B.& M. Approved as to form by: JAMES J. BRECKENRIDGE Passed and adopted by the said Council of the said City of San Diego, California, this 14th day of June, 1938, by the following vote, to-wit: YEAS-Councilmen: Crandall, Wansley, Housh, Fish, Stannard, Siebert and Mayor Benbough NAYS-Councilmen: None ABSENT-Councilmen: None ATTEST: P.J.BENBOUGH Mayor of the City of San Diego, California FRED W. SICK Acting City Clerk of the City of San Diego, California (SEAL) By A.M. WADSTROM

Deputy. I HEREBY CERTIFY that the above and foregoing resolution was passed by the Council of the said City of San Djego, at the time and by the vote, above stated. FRED W. SICK

(SEAL)

Acting City Clerk of the City of San Diego, California By A.M. WADSTROM

Deputy.

RESOLUTION NO. 67720

BE IT RESOLVED by the Council of the City of San Diego, as follows: The request of the Del Mar Turf Club, by W.A.Quigley, Vice President and General Manager, for permission to extend a banner across Broadway in front of the U.S.Grant Hotel for the purpose of advertising its Second Annual Meeting, be, and it is hereby denied.

RESOLUTION NO. 67721

BE IT RESOLVED by the Council of the City of San Diego, as follows:

That the offer of 60 flat for Bond 107, Series 1076, Chatsworth et al., January 2, 1933 and subsequent coupons attached, made by K.L.Mark, is hereby accepted. It is understood that the unpaid principal on this bond is \$634.41, and 60% of this amount to be paid by Mr. Mark equals \$380.65.

The interested City Departments are hereby authorized to accept \$380.65 in full payment for this bond.

| RESOLUTION NO. 67722 |
|--|
| WHEREAS, pursuant to Section 107 of the Charter of the City of San Diego, and |
| Section 12.01 of Ordinance No. 258 (New Series), as amended, which said ordinance is common- |
| ly known and referred to as the Administrative Code, the City Council is required from time |
| to time to determine the officers and employees of the City who shall give bonds for the |
| faithful performance of their duties, and to fix the amount of such bonds; NOW, THEREFORE, |
| Iaithiul performance of their duties, and to fix the amount of such bonds, Now, interestore, |
| BE IT RESOLVED by the Council of the City of San Diego, as follows: |
| That until the further action of this Council the following named officers and |
| employees of the City of San Diego shall give bonds for the faithful performance of their |
| duties in the penal sums set opposite the titles of said officers and employees, to-wit: |
| LEGISLATIVE |
| Mayor |
| Councilmen (6), each |
| EXECUTIVE AND ADMINISTRATIVE |
| Legal Department: |
| City Attorney |
| Manager's Control Department |
| Purchasing Agent |
| Assistant Purchasing Agent |
| |
| |
| |
| Storekeeper |
| Assistant Storekeepers (2), each 1,000.00 |
| 5 000 00 |
| City Engineer |
| Right of Way Agent |
| |

Approve

this 14

| | City Treasurer Department | |
|-----|--|-----------|
| | City Treasurer | |
| | Accountant | |
| | Assistant Cashier | |
| | Chief Deputy City Treasurer | |
| | Collector | |
| | License Collectors (4), each | |
| | License Collectors (4), each | |
| | City Auditor and Comptroller Department City Auditor and Comptroller | |
| | City Auditor and Comptroller 10,000.00 | |
| | Chief Deputy City Auditor | |
| | City Clerk Department | |
| | City Clerk Department City Clerk | |
| | Department of Public Heatth | |
| | Director of Public Health | |
| | City Plumbing and Housing Inspector and Acting | |
| | Assistant Director of Public Health 5,000.00 | |
| | Playground and Recreation Department | |
| | Superintendent of Playgrounds and Recreation 1,000.00 | |
| | Swimming Pool Supervisor 1.000.00 | |
| | Swimming Pool Attendant, also acting as | |
| | Ticket Seller, Swimming Pool 1,000.00 | |
| | Harbor Department | |
| | Port Director | |
| | Port Director 5,000.00 Account Clerk 2,000.00 Harbor Master 2,000.00 | |
| | Harbor Master | |
| | Inspection Department | |
| | Chief Inspector | |
| | City Boiler Inspector | |
| | City Electrical Inspector | |
| | Police Department | |
| | Chief of Police | |
| | Water Department, Division of Accounting | |
| | Chief Clerk - Accountant | |
| | Water Department Division of Development and Conservation | |
| | Water Department, Division of Development and Conservation Keepers (Dams) (5), each | |
| | Water Department - Division of Distribution | |
| | | |
| | | |
| | Assistant Cashier (Water Bills Collection)(3), each . 10,000.00 Permit Clerk | |
| | Permit Clerk | |
| | Permit Clerk (East San Diego) | |
| | Permit Clerk (La Jollà) | |
| | General Clerk (3), each | |
| | Record-Clerk, also acting as Relief Permit Clerk 1,000.00 | |
| | Skilled Laborer, also acting as Water | |
| | Turn-on and Shut-off Man | |
| | Field Complaint Adjuster, also acting as | |
| | Water Turn-on and Shut-off Man | |
| | District Water Bill Collector, Pacific Beach (2), each 1,000.00 | |
| | District Water Bill Collector, Mission Beach 1,000.00 | |
| | District Water Bill Collector, Encanto 1,000.00 | |
| | District Water Bill Collector, Ocean Beach 2,000.00 | |
| | District Water Bill Collector, Normal Heights 3,000.00 | |
| | Park Department, Park Division | |
| | Park Director | |
| | Assistant Park Director | |
| | Cashier, Golf Course | |
| | Starter and Caddy Master, also acting as | |
| | Assistant and Relief Cashier, Golf Course 1,000.00 | • |
| | Checker, Golf Course | |
| | Park Department, Cemetery Division | |
| | Superintendent of Cemeteries | |
| | Assistant Superintendent (Cemetery Division) 1,000.00 | |
| | Library Department | |
| | City Librarian | |
| | Public Works Department | |
| | Director of Public Works | |
| | Assessment Clerk | |
| | General Clerk | |
| ∋đ | as to form by: H.B.DANIEL | |
| | Passed and adopted by the said Council of the said City of San Diego, Ca | Lifornia. |
| 1th | day of June, 1938, by the following vote, to-wit: | |

YEAS-Councilmen: Crandall, Wansley, Housh, Fish, Stannard, Siebert and Mayor Benbough NAYS-Councilmen: None ABSENT-Councilmen: None ATTEST: P.J.BENBOUGH Mayor of the City of San Diego, California FRED W. SICK Acting City Clerk of the City of San Diego, California By A.M. WADSTROM (SEAL) Deputy. I HEREBY CERTIFY that the above and foregoing resolution was passed by the Coun-cil of the said ^City of San Diego, at the time and by the vote, above stated. FRED W. SICK Acting City Clerk of the City of San Diego, California By A.M. WADSTROM (SEAL) Deputy.

R E S O L U T I O N NO. 67723 BE IT RESOLVED by the Council of the City of San Diego, as follows: That the claim of Anna R. Chiles, 3995 Fourth Avenue, filed on June 3, 1938, against the City of San Diego, in the amount of \$2250.00; claimed to be due on account of personal injuries alleged to have been caused by defective sidewalk at Fifth Avenue and Broadway; be and said claim is hereby denied.

· ·

RESOLUTION NO. 67724

BE IT RESOLVED by the Council of the City of San Diego, as follows: The matter of enforcement of existing regulations covering the discharge of fireworks in prohibited areas is hereby referred to the City Manager.

RESOLUTION NO. 67725

BE IT RESOLVED by the Council of the City of San Diego, as follows: The San Diego Consolidated Gas and Electric Company is hereby authorized and directed to install thirteen (13) 400 c.p. overhead street lights on the center poles in Mission Boulevard, through the Mission Beach Amusement Center.

RESOLUTION NO. 67726

BE IT RESOLVED by the Council of the City of San Diego, as follows: The matter of regulating the keeping of chickens, ducks, pigeons, rabbits, etc., is referred to the City Planning Commission, to work with the Health Department and City Attorney for the purpose of effecting better control. The Planning Commission is requested to submit its suggestions to the City Council.

RESOLUTION NO. 67727

BE IT RESOLVED by the Council of the City of San Diego, as follows: The Civic Center Building Committee is requested to contact the contractor on the completion contract and request him to urge sub-contractors to employ San Diego workmen on the project.

RESOLUTION NO. 67728

BE IT RESOLVED by the Council of the City of San Diego, as follows: The City Attorney is requested to draft a bill to provide means for employing local contractors and workmen on Municipal construction projects; for possible presentation to the next session of the Legislature.

RESOLUTION NO. 67729

BE IT RESOLVED by the Council of the City of San Diego, as follows: Fred D. Pyle, Hydraulic Engineer, is hereby authorized to attend a Colorado River water conference in Phoenix, Arizona, and to incur the necessary expense.

I HEREBY CERTIFY that the above and foregoing is a full, true and correct copy of Resolutions Nos. 67707, 67708, 67709, 67710, 67711, 67712, 67713, 67714, 67715, 67716, 67717, 67718, 67719, 67720, 67721, 67722, 67723, 67724, 67725, 67726, 67727, 67728, 67729, of the Resolutions of the City of San Diego, California, as passed and adopted by the ^Council of said City on the 14th day of June, 1938.

FRED W. SICK Acting City Clerk of the City of San Diego, California

By_____ Helen m. Willig_____ Deputy.

R E S O L U T I O N NO. 67730 A RESOLUTION AUTHORIZING THE CITY MANAGER OF THE CITY OF SAN DIEGO TO FILE AN APPLICATION TO THE UNITED STATES OF AMERICA THROUGH THE FEDERAL EMER-GENCY ADMINISTRATION OF PUBLIC WORKS FOR A GRANT TO AID IN FINANCING THE CONSTRUCTION AND IMPROVE-MENT OF WASHINGTON STREET EXTENSION, FROM SIXTH AVENUE TO EL CAJON BOULEVARD, IN THE CITY OF SAN DIEGO, AND DESIGNATING THE CITY ENGINEER TO FUR-NISH SUCH INFORMATION AS THE GOVERNMENT MAY REQUEST. BE IT RESOLVED by the Council of the City of San Diego, as follows:

Section 1. That the C_ity Manager of the City of San Diego be, and he is hereby authorized to execute and file an application on behalf of the City of San Diego, a municipal corporation in the County of San Diego, State of California, tonthe United States of America for a grant to aid in financing the construction and improvement of Washington Street Extension, from Sixth Avenue to El Cajon Boulevard, in the City of San Diego. Section 2. That the City Engineer of the City of San Diego be, and he is hereby

authorized and directed to furnish such information as the United States of America through the Federal Emergency Administration of Public Works may reasonably request in connection with the application which is herein authorized to be filed. Presented by: R.W.FLACK Approved as to form by: H.B.DANIEL. Passed and adopted by the said Council of the said City of San Diego, California, this 17th day of June, 1938, by the following vote, to-wit: YEAS-Councilmen: Crandall, Wansley, Housh, Fish, Stannard, Siebert and Mayor Benbough NAYS-Councilmen: None ABSENT-Councilmen: None ATTEST: P.J.BENBOUGH Mayor of the City of San Diego, California. FRED W. SICK (SEAL) Acting City Clerk of the City of San Diego, California By A.M.WADSTROM Deputy. I HEREBY CERTIFY that the above and foregoing resolution was passed by the Council of the said City of San Diego, at the time and by the vote, above stated. FRED W. SICK Acting City Clerk of the City of San Diego, California (SEAL) By A'M. WADSTROM Deputy.

75

RESOLUTION NO. 67731 A RESOLUTION AUTHORIZING THE CITY MANAGER OF THE CITY. OF SAN DIEGO TO FILE AN APPLICATION TO THE UNITED STATESOF AMERICA THROUGH THE FEDERAL EMERGENCY ADMIN-ISTRATION OF PUBLIC WORKS FOR A GRANT TO AID IN FINANC-ING THE CONSTRUCTION AND IMPROVEMENT OF ROSECRANS STREET, FROM LYTTON STREET TO CANON STREET, IN THE CITY OF SAN DIEGO, AND DESIGNATING THE CITY ENGINEER TO FURNISH SUCH INFORMATION AS THE GOVERNMENT MAY REQUEST. BE IT RESOLVED by the Council of the City of San Diego, as follows: Section 1. That the City Manager of the City of San Diego be, and he is hereby authorized to execute and file an application on behalf of the City of San Diego, a municipal corporation in the County of San Diego, State of California, to the United States of America for a grant to aid in financing the construction and improvement of Rosecrans Street, from Lytton Street to Canon Street, in the City of San Diego. Section 2. That the City Engineer of the City of San Diego be, and he is hereby authorized and directed to furnish such information as the United States of America through the Federal Emergency Administration of Public Works may reasonably request in connection with the application which is herein authorized to be filed. Presented by: R.W.FLACK Approved as to form by: H.B.DANIEL Passed and adopted by the said Council of the said City of San Diego, California, this 17th day of June, 1938, by the following vote, to-wit: YEAS-Councilmen: Crandall, Wansley, Housh, Fish, Stannard, Siebert and Mayor Benbough NAYS-Councilmen: None ABSENT-Councilmen: None ATTEST: P.J.BENBOUGH Mayor of the City of San Diego, California FRED W. SICK (SEAL) Acting City Clerk of the City of San Diego, California By A.M.WADSTROM Deputy. I HEREBY CERTIFY that the above and foregoing resolution was passed by the Council of the said City of San Diego, at the time and by the vote, above stated. FRED W. SICK (SEAL) Acting City Clerk of the City of San Diego, California By A.M. WADSTROM Deputy. I HEREBY CERTIFY that the above and foregoing is a full, true and correct copy of ResolutionsNos. 67730 and 67731 of the City of San Diego, California, as passed and adopted by the Council of said City on the 17th day of June, 1938. FRED W. SICK Acting City Clerk of the City of San Diego, California By Allen M. Willig Deputy. R E S O L U T I O N NO. 67732 BE IT RESOLVED by the Gouncil of the City of San Diego, as follows: The Building Inspector is hereby advised that a re-zoning procedure is to be initiated involving property on El Cerrito Drive, et al in Redland Gardens. He is further advised that objections are being made to issuance of permits for use of property for purposes conflicting with the requested zoning. RESOLUTION NO. 67733 UNIVERSITY AVENUE LIGHTING DISTRICT NO.1. BE IT RESOLVED by the Council of the City of San Diego, as follows: That the proposed assessment of the total amount of the costs and expenses of the work or improvement of furnishing electric current for the lighting of UNIVERSITY AVENUE, between the northerly prolongation of the east line of Texas Street and the south-erly prolongation of the east line of the Alley in Block 209, University Heights; and 30th

STREET, between Lincoln Avenue and Wightman Street, in the City of San Diego, California, made and filed with the Clerk of said Council by the City Engineer of said City of San Diego, and which said proposed assessment is contained in the document entitled, "Engineer's Report and Assessment for University Avenue Lighting District No. 1", filed in the office of said City Clerk May 20, 1938, be, and the same is hereby confirmed. BE IT FURTHER RESOLVED that the report of said City Engineer, heretofore made and filed with the Clerk of said Council, being contained in said document hereinabove re-

76

ferred to, be, and the same is hereby adopted as a whole.

RESOLUTION NO. 67734

FIVE POINTS LIGHTING DISTRICT NO. 1.

BE IT RESOLVED by the Council of the City of San Diego, as follows: That the proposed assessment of the total amount of the costs and expenses of the work or improvement of furnishing electric current for the lighting of INDIA STREET KETTNER BOULEVARD, CALIFORNIA STREET, MOORE STREET, HANCOCK STREET, HARASTHY STREET, ANDREWS STREET and WINDER STREET, within the limits and as particularly described in Resolution of Intention No. 67551, adopted by said Council on May 10, 1938, made and filed with the Clerk of said Council by the City Engineer of said City of San Diego, and which said proposed assessment is contained in the document entitled, "Engineer's Report and Assessment for Five Points Lighting District No. 1," filed in the office of said City Clerk May 14, 1938, be, and the same is hereby confirmed.

BE IT FURTHER RESOLVED that the peport of said City Engineer, heretofore made and filed with the Clerk of said Council, being contained in said document hereinabove referred to, be, and the same is hereby adopted as a whole.

RESOLUTION NO. 67735

SAN DIEGO LIGHTING DISTRICT NO. 1.

BE IT RESOLVED by the Council of the City of San Diego, as follows:

That the proposed assessment of the total amount of the costs and expenses of the work or improvement of furnishing electric current for the lighting of INDIA STREET, COLUM-BIA STREET, STATE STREET, UNION STREET, FRONT STREET, FIRST AVENUE, SECOND AVENUE, THIRD AVENUE, FOURTH AVENUE, FIFTH AVENUE, SIXTH AVENUE, SEVENTH AVENUE, EIGHTH AVENUE, NINTH AVENUE, TENTH AVENUE, ELEVENTH AVENUE, TWELFTH AVENUE, SIXTEENTH STREET, ASH STREET, A STREET, B STREET, C STREET, EROADWAY, E STREET, F STREET, MARKET STREET, IMPERIAL AVENUE,

and NATIONAL AVENUE, within the limits and as particularly described in Resolution of Inten tion No. 67529, adopted by said Council on May 3, 1938, made and filed with the Clerk of said Council by the City Engineer of said City of San Diego, and which said proposed assess ment is contained in the document entitled, "Engineer's Report and Assessment for San Diego Lighting District No. 1", filed in the office of said City Clerk May 7, 1938, be, and the same is hereby confirmed.

BE IT FURTHER RESOLVED that the report of said City Engineer, heretofore made and filed with the Clerk of said Council, being contained in said document hereinabove referred to, be, and the same is hereby adopted as a whole.

RESOLUTION ORDERING WORK NO. 67736 GOODLAND ROAD

RESOLVED by the Council of the City of San Diego, California, that the public interest and convenience of said City require the work hereinafter described to be done. and the time prescribed during which objections to said work and improvement might be made having expired, and no objection thereto having been made, and said Council hereby finding that no assessment is necessary therefor:

NOW, THEREFORE, the said Council hereby orders the following work to be done in

said City, to-wit: The closing of that portion of GOODLAND ROAD in Marcellena Tract, according to Map thereof No. 828, on file in the office of the Recorder of San Diego County, California. lying between the easterly line of 54th Street, as now located and established, and the easterly termination of said Goodland Road in said Marcellena Tract, excepting therefrom the intersection of said Goodland Road with 55th Street, as now located and established.

And the said portion of said street is hereby closed. Passed and adopted by the said Council of the said City of San Diego, California, this 21st day of June, 1938, by the following vote, to-wit: YEAS-Councilmen: Crandall, Wansley, Housh, Fish, Stannard, Siebert and Mayor Benbough NAYS-Councilmen: None

ABSENT-Councilmen: None

ATTEST: P.J.BENBOUGH

By CLARK M. FOOTE, JR

Deputy.

Mayor of the City of San Diego, California

(SEAL)

FRED W. SICK Acting City Clerk of the City of San Diego, California

By CLARK M. FOOTE, JR Deputy.

I HEREBY CERTIFY that the above and foregoing resolution was passed by the Council of the said City of San Diego, at the time and by the vote, above stated. FRED W. SICK Acting City Clerk of the City of San Diego, California

(SEAL)

RESOLUTION OF AWARD NO. 67737

PLUM STREET

RESOLVED that the Council of the City of San Diego, California, having in open session on the 14th day of June, 1938, opened, examined and publicly declared all sealed proposals or bids for the following work to be done and improvement to be made in said City, to-wit:

All the street work and improvement described in Resolution of Intention No. 67451, adopted by the Council on April 19, 1938, and on file in the office of the City Clerk of said City for the grading, paving and otherwise improving of PLUM STREET, in the City of San Diego, California, within the limits and as particularly described in said Reso lution of Intention.

For a particular description of the work reference is hereby made to said Resolution of Intention.

The costs and expenses of said work and improvement are to be assessed upon the district which is more particularly described in said Resolution of Intention.

The said Council determined that serial bonds extending over a period ending nine years from the second day of January next succeeding the fifteenth day of the next October following their date, bearing interest at the rate of six per cent. per annum, shall be issued to represent assessments of twenty-five dollars or more for the expenses of said work and improvement, as provided by the Improvement Act of 1911, and amendments thereto.

For further particulars, reference is hereby made to said Resolution of Intention Said Council hereby rejects all of said proposals or bids, except the next herein mentioned, and hereby awards the contract for said work or improvement to the lowest, regular responsible bidder, to-wit: To Griffith Company at the prices named in its bid, for said work, on file in the office of the Clerk of said City of San Diego, to-wit:

Excavation, per cubic yard,

\$ 0.45

Embankment, per cubic yard, 0.10 Preparation of subgrade, per square foot, 0.01 0.163 Pavement, per square foot, 4" sewer laterals, EACH \$18.00 The City Clerk of said City is hereby directed to cause a notice of this award to be published twice in the SAN DIEGO SUN, a daily newspaper published and circulated in said City, and hereby designated for that purpose by said Council. Passed and adopted by the said Council of the said City of San Diego, California, this 21st day of June, 1938, by the following vote, to-wit: YEAS-Councilmen: Crandall, Wansley, Housh, Fisy, Stannard, Siebert and Mayor Benbough NAYS-Councilmen: None ABSENT-Councilmen: None ATTEST: P.J.BENBOUGH Mayor of the City of San Diego, California. FRED W. SICK (SEAL) Acting City Clerk of the City of San Diego, California By CLARK M. FOOTE, JR Deputy. I HEREBY CERTIFY that the above and foregoing resolution was passed by the Council of the said City of San Diego, at the time and by the vote, above stated. FRED W. SICK (SEAL) Acting City Clerk of the City of San Diego, California By CLARK M. FOOTE, JR Deputy.

RESOLUTION OF AWARD NO. 67738 A STREET AND 17TH STREET

RESOLVED that the Council of the City of San Diego, California, having in open session on the 14th day of June, 1938, opened examined and publicly declared all sealed proposals or bids for the following work to be done and improvement to be made in said City, to-wit:

All the street work and improvement described in Resolution of Intention No. 67449, adopted by the Council on April 19, 1938, and on file in the office of the City Clerk of said City for the grading, paving and otherwise improving of A STREET and 17TH STREET, in the City of San Diego, California, within the limits and as particularly described in said Resolution of Intention.

For a particular description of the work reference is hereby made to said Resolution of Intention.

The costs and expenses of said work and improvement are to be assessed upon the district which is more particularly described in said Resolution of Intention.

The said Council determined that serial bonds extending over a period ending nine years from the second day of January next succeeding the fifteenth day of the next October following their date, bearing interest at the rate of six per cent. per annum, shall be issued to represent assessments of twenty-five dollars or more for the expenses of said work and improvement, as provided by the Improvement Act of 1911, and amendments thereto.

For further particulars, reference is hereby made to said Resolution of Intention.

Said Council hereby rejects all of said proposals or bids, except the next herein mentioned, and hereby awards the contract for said work or improvement to the lowest, regular responsible bidder, to-wit: To V.R.DENNIS, an individual doing business as V.R.DENNIS CONSTRUCTION COMPANY, at the prices named in his bid, for said work, on file in the office of the Clerk of said City of San Diego, to-wit:

Excavation, per cubic yard,\$ 0.10Embankment, per cubic yard,\$ 0.10Preparation of subgrade, per square foot\$ 0.01Pavement, per square foot,\$ 0.165Sidewalk, per square foot,\$ 0.16Curb, per lineal foot,\$ 0.50The City Clerk of said City is hereby directed to cuase a notice of this award to

The City Clerk of said City is hereby directed to cuase a notice of this award to be published twice in the SAN DIEGO SUN, a daily newspaper published and circulated in said City, and hereby designated for that purpose by said Council.

Passed and adopted by the said Council of the said City of San Diego, California, this 21st day of June, 1938, by the following vote, to-wit: YEAS-Councilmen: Crandall, Wansley, Housh, Fish, Stannard, Siebert and Mayor Benbough

NAYS-Councilmen: None ABSENT-Councilmen: None

ATTEST: P.J.BENBOUGH

Mayor of the City of San Djego, California. FRED W. SICK

(SEAL)

Acting City Clerk of the City of San Diego, California By CLARK M. FOOTE, JR

Deputy:

I HEREBY CERTIFY that the above and foregoing resolution was passed by the Council of the said City of San Diego, at the time and by the vote, above stated.

FRED W. SICK Acting City Clerk of the City of San Diego, California

By CLARK M. FOOTE, JR

(SEAL)

Deputy.

RESOLUTION OF AWARD NO. 67739

LOMA PORTAL LIGHTING DISTRICT NO.1.

RESOLVED, that the Council of the City of San Diego, California, having in open session on the 14th day of June, 1938, opened, examined and publicly declared all sealed proposals or bids offered for doing the following work, to-wit:

The furnishing of electric current for the lighting of the ornamental street lights located on the following streets, in the City of San Diego, California, to-wit: At the intersection of DOCUST STREET with Curtis Street, Dumas Street, Elliott

At the intersection of MOCUST STREET with Curtis Street, Dumas Street, Elliott Street, Freeman Street, Goldsmith Street, Homer Street, Ibsen Street, James Street and Kingsley Street;

At the intersection of EVERGREEN STREET with Curtis Street, Dumas Street, Elliott Street, Freeman Street, Goldsmith Street, Homer Street, Ibsen Street, James Street and Kingsley Street;

At the intersection of WILLOW STREET with Curtis Street, Dumas Street, Elliott Street and Freeman Street;

At the intersection of PLUM STREET with Curtis Street;

At the intersection of CLOVE STREET with Curtis Street, Dumas Street and Elliott

 $\mathbf{78}$

| Street; | | | |
|---|------|--|--|
| On DUMAS STREET between Clove Street and Willôw Street | | | |
| On ELLIOTT STREET between Willow Street and the northwesterly line of Plumosa | | | |
| Park; | | | |
| On FREEMAN STREET between Chatsworth Boulevard and Willow Street; | | | |
| On GOLDSMITH STREET between Chatsworth Boulevard and Evergreen Street; | | | |
| On CHATSWORTH BOULEVARD between the southwesterly line of Curtis Street produc | ed 🛛 | | |
| northwesterly and its termination in Lytton Street; | | | |
| On LYTTON STREET between its termination in Chatsworth Boulevard and Rosecrans | | | |
| Street (excepting the northeasterly side of said Lytton Street between Evergreen Street | | | |
| and Rosecrans Street; | | | |
| On the northwesterly side of ROSECRANS STREET between the northeasterly line o | f | | |
| Curtis Street produced southeasterly and Lytton Street; | | | |
| On POINSETTIA DRIVE between Elliott Street and Amaryllis Drive; | | | |
| On JJONQUIL DRIVE between Elliott Street and Lotus Drive; | | | |
| On NARCISSUS DRIVE between Elliott Street and Lotus Drive; | | | |
| On HYACINTH DRIVE between the northerly line of Wing Street produced westerly | | | |
| and the northeasterly line of Plumosa Park; | | | |
| On AZALEA DRIVE between Hyacinth Drive and the northeasterly line of Plumosa | | | |
| Park: | | | |
| On WISTERIA DRIVE between Azalea Drive and the northeasterly line of Plumosa | | | |
| Park; | | | |
| On LOTUS DRIVE between Poinsettia Drive and Hyacinth Drive; | | | |
| On PLUMOSA DRIVE between Hyacinth Drive and Chatsworth Boulevard; and | | | |
| On AMARYLLIS DRIVE between Poinsettia Drive and Lotus Drive. | | | |
| Such furnishing of electric current shall be for a period of one year from and | | | |
| including June 28, 1938, to-wit, to and including June 27, 1939. | | | |
| Including sume so, 1900, so with, so and including sume st, 1900. | | | |
| | | | |

All of said work shall be done strictly in accordance with the plans and specifications contained in the report of the City Engineer of said City, being document entitled "Engineer's Report and Assessment for Loma Portal Lighting District No. 1", filed April 2, 1938 in the office of the City Clerk of said City.

Said Council hereby rejects all of said proposals or bids, except the next herein mentioned, and hereby awards the contract for said work to the lowest responsible bidder, to-wit: To:SAN DIEGO CONSOLIDATED GAS & ELECTRIC COMPANY at the prices specified in its bid for said work, on file in the office of the Clerk of said City of San Diego, to-wit: ONE THOUSAND SEVEN HUNDRED NINETY-THREE AND 40/100 DOLLARS (\$1,793.40).

And said Council does hereby require and fix the sum of FOUR HUNDRED FORTY-NINE DOLLARS (\$449.00) as the penal sum of the undertaking to be given for the faithful perform-ance of the contract for the doing of said work.

The Clerk of said City of San Diego is hereby directed to serve written notice upon the said SAN DIEGO CONSOLIDATED GAS & ELECTRIC COMPANY, the bidder depositing the said lowest responsible bid, that the contract has been awarded to said bidder, for the doing of said work.

AND BE IT FURTHER RESOLVED, that a majority of the members of the Council of said City of San Diego be, and they are, authorized and directed to enter into said contract with said SAN DIEGO CONSOLIDATED GAS & ELECTRIC COMPANY on behalf of said City of San Diego.

Passed and adopted by the said Council of the said City of San Diego, California, this 21st day of June, 1938, by the following vote, to-wit:

YEAS-Councilmen: Crandall, Wansley, Housh, Fish, Stannard, Siebert and Mayor Benbough NAYS-Councilmen: None ABSENT-Councilmen: None

ATTEST: P.J.BENBOUGH Mayor of the City of San Diego, California.

(SEAL)

FRED W. SICK Acting City Clerk of the City of San Diego, California By CLARK M. FOOTE, J.R.

Deputy.

I HEREBY CERTIFY that the above and foregoing resolution was passed by the Council of the said City of San Diego, at the time and by the vote, above stated. FRED W. SICK

(SEAL)

Acting City Clerk of the City of San Diego, California. By CLARK M. FOOTE, JR

Deputy.

RESOLUTION NO. 67740

APPOINTING TIME AND PLACE FOR HEARING PROTESTS, AND DIRECTING CLERK TO GIVE NOTICE OF SAID HEARING. OCEAN BEACH LIGHTING DISTRICT NO. 1.

WHEREAS, the City Engineer of the City of San Diego, California, having made and filed on the 17th day of June, 1938, with the Clerk of the Council of said City of San Diego, a report, in writing, as required by Resolution of Intention No. 67653, adopted by said Council on the 31st day of May, 1938, and on file in the office of the City Clerk of said City, and said Clerk having presented the said report to said Council for consideration, and said report appearing in all particulars to be in the form and substance required by law, NOW THEREFORE,

BE IT RESOLVED by the Council of the City of San Diego, as follows: That Tuesday, the 19th day of July, 1938, at 10:00 o'clock in the fore noon of said day, and the Council Chamber on the second floor of the City Hall, situate on the southwest corner of Fifth Avenue and G Street, in said City of San Diego, be, and the same hereby are, appointed as the time and place for hearing protests in relation to the following proposed improvement, to-wit:

The furnishing of electric current for the lighting of the ornamental street lights located on the following streets, in the City of San Diego, California, to-wit: ABBOTT STREET, between Newport Avenue and West Point Loma Boulevard; NEWPORT AVENUE between Abbott Street and Sunset Cliffs Boulevard;

SANTA MONICA AVENUE, between Abbott Street and Bacon Street;

BACON STREET, between Newport Avenue and Santa Monica Avenue; and

VOLTAIRE STREET, between Abbott Streetand Froude Street.

Such furnishing of electric current shall be for the period of one year, from and including August 14, 1938, to-wit, to and including August 13, 1939.

And said Clerk of said Council is hereby directed to cause to be conspicuously posted along all streets and parts of streets and other public places and rights of way owned or held by said City where any work or improvement described in said Resolution of Intention is to be done or made, notices of the passage of said Resolution of Intention and of the filing of said report, in the manner and in the form required by law, and shall also cause a notice similar in substance to be published by two consecutive insertions in The San Diego Sun, a daily newspaper published and circulated in the City of San Diego, said newspaper being hereby designated by said Council for that purpose. And said Clerk is hereby further directed to post and publish the said notice, as above provided, at least ten days before the date set for the hearing of said protests. Passed and adopted by the said Council of the said City of San Diego, California, this 21st day of June, 1938, by the following vote, to-wit: YEAS-Councilmen: Crandall, Wansley, Housh, Fish, Stannard, Siebert and Mayor Benbough NAYS-Councilmen: None ABSENT-Councilmen: None ATTEST: P.J.BENBOUGH Mayor of the City of San Diego, California FRED W. SICK Acting City Clerk of the City of San Djego, California (SEAL) By CLARK M. FOOTE, JR Deputy. I HEREBY CERTIFY that the above and foregoing resolution was passed by the Council of the said City of San Diego, at the time and by the vote, above stated. FRED W. SICK Acting City Clerk of the City of San Diego, California (SEAL) By CLARK M. FOOTE, JR Deputy. RESOLUTION NO. 67741 BE IT RESOLVED by the Council of the City of San Diego, as follows: That the City Auditor and Comptroller be and he hereby is authorized to make the following transfers of funds in the accounts of the Division of Water Distribution: \$299.64 from Account FA-B-381, Maintenance & Support Repairs to Mains \$299.64 to Account FA-B-5413, Outlay

\$1,600.00 from FA-B-561, Meter & Service Installation Account, Outlay \$1,600.00 to FA-B-4, Salaries & Wages

June 21, 1938 Approved as to funds available G.F.WATERBURY, City Auditor and Comptroller. APPROVED JUN 20 1938 R.W.FLACK, City Manager.

RESOLUTION NO. 67742

BE IT RESOLVED by the Council of the City of San Diego, as follows:

That the application for license to conduct Public Dance on premises where intoxi cating liquor is sold at 845 Coast Boulevard, La Jolla, filed by Mrs. I.M.Hopkins, d.b.a. Casa de Manana, under the provisions of Ordinance No. 898, New Series, is hereby granted.

RESOLUTION NO. 67743

BE IT RESOLVED by the Council of the City of San Diego, as follows: That the petition of Mr. and Mrs. J.P.Spiller, 1946 Titus Street, contained in Document No. 308527, for permission to operate a Boarding and Lodging House in Zone R-1, on Lots 1 and 2, Block 25, Middletown Addition, street address 1946 Titus, is hereby denied.

RESOLUTION NO. 67744

BE IT RESOLVED by the Council of the City of San Diego, as follows:

That permission be, and it is hereby granted to Christian N. Brown, Route #2, Box 191, City, to erect and operate a second residence in Zone R-1, on a five acre tract known as Lot 8, Pueblo Lot 1113.

That a variance to the restrictions of Ordinance No. 13594, of the Ordinances of the City of San Diego, California, be and it is hereby granted, in so far as said restrictions relate to the property mentioned above.

RESOLUTION NO. 67745

BE IT RESOLVED by the Council of the City of San Diego, as follows: ThetBuilding Inspector is hereby advised that a re-zoning procedure is to be initiated involving portions of Block 5, Hillcrest, and portions of Block 1, Florence Heights. He is further advised that objections are being made to issuance of permits for use of property in these blocks for purposes conflicting with the requested new zoning.

RESOLUTION NO. 67746

BE IT RESOLVED by the Council of the City of San Diego, as follows:

That permission be, and it is hereby granted to Mary M. Griffiths and Foster L. Griffiths to erect a one story dwelling over a cement garage, not closer to the property line on Kettner Boulevard than ten (10) feet on the westerly fifty feet of Lot 6, Block 189, Middletown.

That the provisions of Setback Ordinance No. 12321 of the Ordinances of the City of San Diego, California, be and they are hereby suspended, in so far as they relate to the property mentioned above.

RESOLUTION NO. 67747

BE IT RESOLVED by the Council of the City of San Diego, as follows: That permission be, and it is hereby granted to Carey S. Watson and Margaret Watson, 1644 University Avenue, to erect a dwelling not closer to the property line on 34th Street than twenty-two (22) feet, on the west half of Lot K, Block 15, Combination Land Company's Subdivision of Teralta.

That the provisions of Setback Ordinance No. 12321 of the Ordinances of the City of San Diego, California, be and they are hereby suspended, in so far as they relate to the property mentioned above.

RESOLUTION NO. 67748

BE IT RESOLVED by the Council of the City of San Diego, as follows:

That permission be, and it is hereby granted to S.M.Straus and H.F.Erb to construct apartments and residences not closer to the property line on Union Street than five (5) feet, on Lots 11 and 12, Block 152, Middletown.

That the provisions of Setback Ordinance No. 12321 of the Ordinances of the City of San Diego, California, be and they are hereby suspended, in so far as they relate to the property mentioned above.

RESOLUTION NO. 67749

80

BE IT RESOLVED by the Council of the City of San Diego, as follows:

That permission be, and it is hereby granted to Alice Arnold Thelen, 828 Contra Costa Avenue, Berkeley, California, to operate a boarding home for the aged in Zone R-2, at 1525 - 28th Street, on Lot 4 and the north half of Lot 5, Block 10, South Park Addition, for a period of three years from the date of this resolution.

That a variance to the restrictions of Ordinance No. 8924 of the Ordinances of the City of San Diego, California, be and it is hereby granted for a period of three years from the date of this resolution, in so far as said restrictions relate to the property mentioned above.

RESOLUTION NO. 67750

BE IT RESOLVED by the Council of the City of San Diego, as follows:

That Resolution No. 67701, adopted June 7th, 1938, is hereby repealed.

That, providing the corner of the property is cut off and the curbs and sidewalks placed as shown on the plan contained in Document No. 308340; and providing the use of the property is confined to service station purposes only and no garage or repair work is done on the premises; permission is hereby granted to the General Petroleum Corporation of California, to erect and operate a service station in Zone R-4, on Lot 1, Block 1, Bayview Home stead and Lots K and L, Block 214, Horton's Addition.

That a variance to the restrictions of Ordinance No. 12987, of the Ordinances of the City of San Diego, California, be and it is hereby granted, subject to the above provisions, in so far as said restrictions relate to the property mentioned above.

RESOLUTION NO. 67751

BE IT RESOLVED by the Council of the City of San Diego, as follows: That the petition of the Socialist Labor Party, by Carl H. Vetter, 2220 South Union Street, Los Angeles, California, contained in Document No. 308544, for permission to conduct public lectures in New Town Park on Tuesday, June 21st, and on Tuesday, June 28th, 1938, from 7:30 P.M. to 10:00 P.M., is hereby granted.

RESOLUTION NO. 67752

BE IT RESOLVED by the Council of the City of San Diego, as follows: That Document No. 308502, a communication from the City Engineer containing a sketch of a proposed grade separation on Ash Street, between India Street and Harbor Drive, is hereby referred to the City Manager and the City Attorney for preparation of an application to the State Highway Department for an outright grant for this proposed construction.

RESOLUTION NO. 67753

BE IT RESOLVED by the Council of the City of San Diego, as follows: That the claim of Wallace G. Chandler, 1653 Fourth Avenue, filed on May 20th,1938, against the City of San Diego, in the amount of \$28.92; alleged to be due on account of property damage caused when a police car skidded into claimant's automobile which was parked at the time; be and said claim is hereby granted.

The City Auditor is hereby authorized and directed to pay Wallace G. Chandler \$28.92 from the Small Claims Payment Fund, in full settlement of this claim.

RESOLUTION NO. 67754

BE IT RESOLVED by the Council of the City of San Diego, as follows: That the petitions of the Contracting Plasterers Association of San Diego County, and the Operative Plasterers and Cement Finishers International Association, for the appointment of a special plastering inspector, be and said petitions are hereby denied; as recommended by the Board of Examiners and Appeals.

RESOLUTION NO. 67755

BE IT RESOLVED by the Council of the City of San Diego, as follows: That the City Prosecutor is hereby requested to investigate the complaints concerning the operation of a Boarding Home for Aged located at 4069 First Avenue; and if a violation of zoning actually exists at this address, to proceed immediately to correct the violation.

RESOLUTION NO. 67756

BE IT RESOLVED by the Council of the City of San Diego, as follows:

That the deed of the M. Hall Company, executed in favor of The City of San Diego, bearing date June 18, 1938, conveying to said City an easement and right of way for street purposes through, along and across a portion of Lot 3, Block 539, Old San Diego, according to the map thereof made by James Pascoe in the year 1870, filed as Miscellaneous Map No. 40 in the office of the County Recorder of San Diego County, California, be, and the same is hereby accepted on the conditions therein expressed; and the land therein conveyed is here-by set aside and dedicated to the public use as and for a public street, and the same is hereby named LA JOLLA AVENUE;

And the City Clerk of said City is hereby authorized and directed to file the said deed of record in the office of the County Recorder of San Diego County, California, together with a certified copy of this resolution.

RESOLUTION NO. 67757

BE IT RESOLVED by the Council of the City of San Diego, as follows:

That the deed of Leon H. Fish and Esther H. Fish, executed in favor of the City of San Diego, bearing date June 18, 1938, conveying to said City an easement and right of way for street purposes through, along and across a portion of Lots 1 and 4, Block 538, Old San Diego, according to the map thereof made by James Pascoe in the year 1870, filed as Mis cellaneous Map No. 40, in the office of the County Recorder of San Diego County, California be, and the same is hereby accepted on the conditions therein expressed; and the lands therein conveyed are hereby set aside and dedicated to the public use as and for a public street, and the same are hereby named LA JOLLA AVENUE;

And the City Clerk of said City is hereby authorized and directed to file the said deed of record in the office of the County Recorder of San Diego County, California, together with a certified copy of this resolution.

81

RESOLUTION ORDERING WORK NO. 67758 JEFFERSON STREET

RESOLVED, by the Council of the City of San Diego, California, that the public interest and convenience of said City require the work hereinafter described to be done, and the time prescribed during which objections to said work and improvement might be made having expires, and no objection thereto having been made, and said Council hereby finding that no assessment is necessary therefor:

NOW, THEREFORE, the said Council hereby orders the following work to be done in said City, to-wit; The closing of the southwesterly 29.00 feet and the northeasterly 11.00 feet of

JEFFERSON STREET, between the southeasterly line of Trias Street and a line parallel to and distant 7.50 feet southwesterly from the southwesterly line of La Jolla Avenue, in the City of San Diego, California. And the said portions of said street are hereby closed.

Passed and adopted by the said Council of the said City of San Diego, California, this 21st day of June, 1938, by the following vote, to-wit: YEAS-Councilmen: Crandall, Wansley, Housh, Fish, Stannard, Siebert and Mayor Benbough NAYS-Councilmen: None ABSENT-Councilmen: None

> ATTEST: P.J.BENBOUGH Mayor of the City of San Diego, California. FRED W. SICK Acting City Clerk of the City of San Diego, California By CLARK M. FOOTE, JR Deputy.

(SEAL)

<u>_</u> (\cdot, \cdot) 82 I HEREBY CERTIFY that the above and foregoing resolution was passed by the Council of the said City of San Diego, at the time and by the vote, above stated. FRED W. SICK (SEAL) Acting City Clerk of the City of San Diego, California. By CLARK M. FOOTE, JR . Deputy! I HEREBY CERTIFY that the above and foregoing is a full, true and correct copy of Resolutions Nos. 67732, 67733, 67734, 67735, 67736, 67737, 67738, 67739, 67740, 67741, 67742, 67743, 67744, 67745, 67746, 67747, 67748, 67749, 67750, 67751, 67752, 67753, 67754, 67755, 67756, 67757 and 67758 of the Resolutions of the City of San Diego, as passed and adopted by the Council of said City on the 21st day of June, 1938. FRED W. SICK Acting City Clerk of the City of San Diego, California By_____ Nelen m. Willig____ Deputy. RESOLUTION NO. 67759 BE IT RESOLVED by the Council of the City of San Diego, as follows: That the recommendation of the Civic Center Building Committee recommending the placing of Insurance on the Civic Center Administration Building during the present construction contract is hereby adopted; as contained in Document No. 308634. This calls for \$150,000 fire insurance at an annual premium of \$468.00; also, a premium of \$264.00 for pub lic liability insurance to February 23, 1939. It is understood that the County will pay one half of each of the premiums mentioned. RESOLUTION NO. 67760 BE IT RESOLVED by the Council of the City of San Diego, as follows: That the matter of regulating the operation of homes for the aged is hereby referred to the City Manager for investigation. TINTE TOTATION RE'S OFERU THE OCN NO. 67761 MDR. (DO SDR OF 2 ST THE TOTAT of Recount BE MT RESOLVED by the Council of the City of San Diego, as follows: and adopte That the matter of the construction of a fishing pier at Ocean Beach is hereby referred to the Harbor Commission for serious and immediate consideration and recommendation. RESOLUTION NO. 67762 BE IT RESOLVED by the Council of the City of San Diego, as follows: That increases in the Budget estimates totalling \$201,503.50 are hereby authorize; as recommended by the City Manager. RESOLUTION NO. 67763 BE IT RESOLVED by the Council of the City of San Diego, as follows: That the City Attorney and the City Auditor are hereby authorized to prepare the annual appropriation ordinance for the fiscal year 1938-1939. RESOLUTION NO. 67764 BE IT RESOLVED by the Council of the City of San Diego, as follows: That the City Manager is hereby instructed to expedite the matter of widening Euclid Avenue, between El Cajon Boulevard and Monroe Avenue, with the cooperation of the City Planning Engineer. RESOLUTION NO. 67765 BE IT RESOLVED by the Council of the City of San Diego, as follows: That Fred D. Pyle, or some other person who shall be designated by the Manager, is hereby authorized to go to Washington, D.C., regarding the appeal from the Rivers and Harbors Board ruling on San Diego River matters. Said person is further authorized to incur the necessary expense in connection with the trip.

RESOLUTION NO. 67766

BE IT RESOLVED by the Council of the City of San Diego, as follows: That the City Manager is hereby authorized to send a letter to the County Board

of Supervisors regarding the proposed construction of a Hall of Justice and Utility Build. ing at the Civic Center site on the tidelands. A copy of this authorized letter is contained in Document No. 308633.

I HEREBY CERTIFY that the above and foregoing is a full, true and correct copy of Resolutions Nos. 67759, 67760, 67761, 67762, 67763, 67764, 67765 and 67766 of the Resolutions of the City of San Diego, California, as passed and adopted by the Council of said City on the 24th day of June, 1938.

FRED W. SICK Acting City Clerk of the City of San Diego, California.

Helen In Willig Deputy.

RESOLUTION NO. 67767

By

UNIVERSITY AVENUE LIGHTING DISTRICT NO.3.

BE IT RESOLVED by the Council of the City of San Diego, as follows: That the proposed assessment of the total amount of the costs and expenses of the work or improvement of furnishing electric current for the lighting of UNIVERSITY AVENUE, between Boundary Street and Euclid Avenue; 34TH STREET, between the westerly prolongation of the north line of University Avenue and the westerly prolongation of the south line of Lot 4, Block 192, Amended Map of City Heights; and 43RD STREET, between the south line of University Avenue and a line parallel to and distant 150 feet south of the south line of University Avenue, in the City of San Diego, California, made and filed with the Clerk of said Council by the City Engineer of said City of San Diego, and which said proposed assess ment is contained in the document entitled, "Engineer's Report and Assessment for University Avenue Lighting District No. 3", filed in the office of said City Clerk May 27, 1938, be, and the same is hereby confirmed.

BE IT EURTHERDRESOLVED, that the report of said City E_n gineer, heretofore made and filed with the Clerk of said Council, being contained in said document hereinabove referred to, be, and the same is hereby adopted as a whole.

RESOLUTION CHANGING GRADE NO. 67768 PACIFIC HIGHWAY

WHEREAS, all the acts and things required by law to confer jurisdiction upon the Council of the City of San Diego, California, to order the change of the grade of PACIFIC HIGHWAY, between the northwesterly line of Bean Street and the southwesterly prolongation of the northwesterly line of Bean Street, and the northeasterly prolongation of the northwesterly line of Barnett Avenue, in said City, as described in Resolution of Intention No. 67583 on file in the office of the City Clerk of said City, have been done, and no protests against such proposed change or modification of grade having been filed with the Clerk of said Council within the time provided by law, NOW, THEREFORE,

BE IT RESOLVED that the Council of the City of San Diego, California, hereby orders the change and modification of the grade of said PACIFIC HIGHWAY, between said points, to be made as proposed and described in said Resolution of Intention, as follows, to-wit:

At the intersection of the northeasterly line of Pacific Highway with the northwesterly line of Bean Street, change the grade elevation from 6.00 feet to 8.50 feet; at the intersection of the southwesterly line of Pacific Highway with the northwesterly line of Bean Street, change the grade elevation from 5.00 to 8.20 feet.

At a point on the southwesterly line of Pacific Highway, distant 73.28 feet south easterly from the southeasterly line of Emory Street, change the grade elevation from 8.78 feet to 9.10 feet; at a point on the northeasterly line of Pacific Highway, distant 73.28 feet southeasterly from the southeasterly line of Emory Street, change the grade elevation from 9.78 feet to 9.40 feet.

At the intersection of Pacific Highway with Emory Street: at the easterly corner, change the grade elevation from 11.00 feet to 9.70 feet; at the northerly corner, change the grade elevation from 11.50 feet to 10.00 feet; at the westerly corner, change the grade elevation from 10.50 feet to 9.70 feet; at the southerly corner, change the grade elevation from 10.00 feet to 9.40 feet.

At a point on the southwesterly line of Pacific Highway, distant 100.00 feet southeasterly from the southeasterly line of Harasthy Street, change the grade elevation from 9.83 feet to 10.50 feet; at a point on the northeasterly line of Pacific Highway, distant 100.00 feet southeasterly from the southeasterly line of Harasthy Street, change the grade elevation from 10.83 feet to 10.90 feet.

At the intersection of Pacific Highway with Harasthy Street: at the easterly corner, change the grade elevation from 10.50 feet to 11.30 feet; at the northerly corner, change the grade elevation from 10.00 feet to 10.20 feet; at the westerly corner, change the grade elevation from 9.00 feet to 8.90 feet; at the southerly corner, change the grade elevation from 9.50 feet to 10.00 feet.

At a point on the southwesterly line of Pacific Highway, distant 114.00 feet northwesterly from the northwesterly line of Harasthy Street, change the grade elevation from 7.48 feet to 7.76 feet; at a point on the southwesterly line of Pacific Highway, distant 32.00 feet northwesterly from the last named point, change the grade elevation from 7.05 feet to 7.48 feet; at a point on the northeasterly line of Pacific Highway, distant 114.00 feet northwesterly from the northwesterly line of Harasthy Street, change the grade elevation from 8.48 feet to 9.22 feet; at a point on the northeasterly line of Pacific High way, distant 32.00 feet northwesterly from the last named point, change the grade elevation from 8.05 feet to 8.94 feet.

At the intersection of Pacific Highway with Clayton Street: at the easterly corner, change the grade elevation from 6.00 feet to 6.10 feet; at the northerly corner, change the grade elevation from 5.50 feet to 5.90 feet; at the westerly corner, change the grade elevation from 4.50 feet to 5.85 feet; at the southerly corner, change the grade elevation from 5.00 feet to 6.10 feet.

At the intersection of Pacific Highway with Sutherland Street; at the easterly corner, change the grade elevation from 2.00 feet to 4.65 feet; at the northerly corner, change the grade elevation from 2.00 feet to 4.35 feet; at the westerly corner, change the grade elevation from 1.00 feet to 4.35 feet; at the southerly corner, change the grade elevation from 1.00 feet to 4.65 feet.

At the intersection of Eacific Highway with Noell Street: at the easterly corner, change the grade elevation from 1.00 feet to 3.35 feet; at the northerly corner, change the grade elevation from 1.00 feet to 3.40 feet; at the westerly corner, change the grade elevation from 0.00 feet to 3.45 feet; at the southerly corner, change the grade elevation from 0.00 feet to 3.45 feet; at the southerly corner, change the grade elevation from 0.00 feet.

At a point on the southwesterly line of Pacific Highway, distant 150.00 feet northwesterly from the northwesterly line of Noell Street, change the grade elevation from 0.00 feet to 4.40 feet; at a point on the northeasterly line of Pacific Highway, distant 150.00 feet northwesterly from the northwesterly line of Noell Street, change the grade 83

elevation from 1.00 feet to 4.12 feet.

At the intersection of Pacific Highway with Estudillo Street: at the easterly corner, change the grade elevation from 1.00 feet to 3.75 feet; at the northerly corner, change the grade elevation from 1.00 feet to 3.50 feet; at the westerly corner, change the grade elevation from 0.00 feet to 3.60 feet; at the southerly corner, change the grade elevation from 0.00 feet to 3.90 feet.

At the intersection of Pacific Highway with Wright Street: at the easterly corner, change the grade elevation from 1.00 feet to 2.70 feet; at the northerly corner, change the grade elevation from 1.00 feet to 2.45 feet; at the westerly corner, change the grade elevation from 0.00 feet to 2.40 feet; at the southerly corner, change the grade elevation from 0.00 feet to 2.70 feet.

At the intersection of Pacific Highway with Bandini Street: at the easterly corner, change the grade elevation from 1.00 feet to 1.70 feet; at the northerly corner, change the grade elevation from 1.00 feet to 1.65 feet; at the westerly corner, change the grade elevation from 0.00 feet to 1.60 feet; at the southerly corner, change the grade elevation from 0.00 feet to 1.60 feet.

At a point on the southwesterly line of Pacific Highway, distant 150.00 feet northwesterly from the northwesterly line of Bandini Street, change the grade elevation from 0.00 feet to 1.95 feet; at a point on the northeasterly line of Pacific Highway, distant 150.00 feet northwesterly from the northwesterly line of Bandini Street, change the grade elevation from 1.00 feet to 2.10 feet.

At the intersection of Pacific Highway with Couts Street: at the easterly corner, change the grade elevation from 1.00 feet to 2.40 feet; at the northerly corner, change the grade elevation from 1.00 feet to 2.45 feet; at the westerly corner, change the grade elevation from 0.00 feet to 1.85 feet; at the southerly corner, change the grade elevation from 0.00 feet to 1.60 feet.

At a point on the northeasterly line of Pacific Highway, distant 200.00 feet northwesterly from the northwesterly line of Couts Street, change the grade elevation from 1.00 feet to 1.65 feet; at a point on the northeasterly line of Pacific Highway, distant 75.00 feet northwesterly from the last named point, change the grade elevation from 1.00 feet to 1.48 feet; at a point on the southwesterly line of Pacific Highway, distant 200.00 feet northwesterly from the northwesterly line of Couts Street, change the grade elevation from 0.00 feet to 1.80 feet; at a point on the southwesterly line of Pacific Highway, distant 75.00 feet northwesterly from the last named point, change the grade elevation from 0.00 feet to 1.78 feet.

At the intersection of Pacific Highway with Witherby Street: at the easterly cornue, change the grade elevation from 1.00 feet to 1.10 feet; at the northerly corner, change the grade elevation from 1.00 feet to 1.06 feet; at the westerly corner, change the grade elevation from 0.00 feet to 1.18 feet; at the southerly corner, change the grade elevation from 0.00 feet to 1.42 feet.

At a point on the northeasterly line of Pacific Highway, distant 50.00 feet north westerly from the northwesterly line of Witherby Street, change the grade elevation from 1.36 feet to 1.07 feet; at the intersection of the northeasterly line of Pacific Highway with the southerly line of Subway Street, change the grade elevation from 1.29 feet to 1.07 feet; at the intersection of the northeasterly line of Pacific Highway with the northerly line of Subway Street, change the grade elevation from 1.00 feet to 1.10 feet; at a point on the northeasterly line of Pacific Highway, distant 359.08 feet northwesterly from the in tersection of the northeasterly line of Pacific Highway with the northerly line of Subway Street, change the grade elevation from 0.71 feet to 1.80 feet; at the intersection of the northeasterly line of Pacific Highway with the northeasterly prolongation of the southeasterly line of Barnett Avenue, change the grade elevation from 0.69 feet to 2.11 feet.

At a point on the southwesterly line of Pacific Highway, distant 50.00 feet north westerly from the northwesterly line of Witherby Street, change the grade elevation from 1.52 feet to 1.07 feet; at a point on the southwesterly line of Pacific Highway, distant 270.00 feet northwesterly from the last named point, change the grade elevation from 1.00 feet to 0.50 feet; at a point on the southwesterly line of Pacific Highway, distant 148.91 feet northwesterly from the last named point, change the grade elevation from 0.84 feet to 0.75 feet; at a point on the southwesterly line of Pacific Highway, distant 169.47 feet northwesterly from the last named point, change the grade elevation from 0.65 feet to 0.85 feet; at a point on the southwesterly line of Pacific Highway, distant 169.47 feet erly from the last named point, change the grade elevation from 0.65 feet to 0.85 feet; at a point on the southwesterly line of Pacific Highway, distant 70.54 feet northwest erly from the last named point, change the grade elevation from 0.57 feet to 0.98 feet; at the intersection of the southwesterly line of Pacific Highway with the southeasterly line of Barnett Avenue, change the grade elevation from 0.50 feet to 1.10 feet.

At the intersection of the southwesterly line of Pacific Highway with the northwesterly line of Barnett Avenue, the grade elevation to remain at 2.36 feet; at the intersection of the northeasterly line of Pacific Highway with the northeasterly prolongation of the northwesterly line of Barnett Avenue, the grade elevation to remain at 2.45 feet.

And the grade of said Pacific Highway, between the points hereinbefore mentioned, shall have a uniform ascent and descent; all of said grade elevations to be above the datum line of levels as fixed by Ordinance No. 3950 of the Ordinances of said City.

That the San Diego Sun, a daily newspaper published and circulated, and of general circulation, in the said City of San Diego, be, and it is hereby designated as the newspaper in which this resolution ordering change of grade shall be published for two days, in the manner and by the persons required by law.

That the Clerk of the said City of San Diego be, and he is hereby directed to cause this resolution ordering change of grade to be published by two insertions in said daily newspaper in the manner required by law.

Passed and adopted by the said Council of the said City of San Diego, California, this 28th day of June, 1938, by the following vote, to-wit: YEAS-Councilmen: Crandall, Housh, Fish, Stannard, and Mayor Benbough NAYS-Councilmen: None ABSENT-Councilmen: Wansley and Siebert

ATTEST: P.J.BENBOUGH Mayor of the City of San Diego, California. FRED W. SICK (SEAL) Acting City Clerk of the City of San Diego, California By CLARK M. FOOTE, JR. Deputy. I HEREBY CERTIFY that the above and foregoing resolution was passed by the Council of the said City of San Diego, at the time and by the vote, above stated. FRED W. SICK (SEAL) Acting City Clerk of the City of San Diego, California By CLARK M. FOOTE, JR Deputy. Deputy.

RESOLUTION CHANGING GRADE NO. 67769

PACIFIC HUGHWAY

WHEREAS, all the acts and things required by law to confer jurisdiction upon the Council of the City of San Diego, California, to order the change of the grade of PACIFIC HIGHWAY, between the north line of Market Street and the westerly prolongation of the north line of Market Street, and the northwesterly line of Laurel Street and the southwesterly prolongation of the northwesterly line of Laurel Street, as described in Resolution of Inten tion No. 67584, on file in the office of the City Clerk of said City, have been done, and no protests against such proposed change or modification of grade having been filed with the Clerk of said Council within the time provided by law, NOW, THEREFORE, BE IT RESOLVED that the Council of the City of San Diego, California, hereby orders the change and modification of the grade of said PACIFIC HIGHWAY, between said points, to be made as proposed and described in said Resolution of Intention, as follows, to-wit: At the intersection of the east line of Pacific Highway with the north line of Market Street, change the grade elevation from 3.40 feet to 2.80 feet; at the intersection of the west line of Pacific Highway with the westerly prolongation of the north line of Mar-ket Street, change the grade elevation from 3.40 feet to 3.10 feet; at a point on the east line of Pacific Highway, distant 150.00 feet north of the intersection of the east line of Pacific Highway with the north line of Market Street, change the grade elevation from 4.10 feet to 3.05 feet; at a point on the west line of Pacific Highway at right angles to the east line of said highway from the last named point, change the grade elevation from 3.70 feet to 3.38 feet. At the intersection of the east line of Pacific Highway with the south line of G Street, change the grade elevation from 3.40 feet to 3.30 feet; at the intersection of the west line of Pacific Highway with the westerly prolongation of the south line of G Street, change the grade elevation from 4.00 feet to 3.65 feet; at the intersection of the west line of Pacific Highway with the westerly prolongation of the north line of G Street, change the grade elevation from 4.00 feet to 3.85 feet; at the intersection of the east line of Pacific Highway with the north line of G Street, the grade elevation to remain at 3.40 feet;

84

At a point on the east line of Pacific Highway, distant 150.00 feet north of the intersection of the east line of Pacific Highway with the north line of G Street, change the grade elevation from 4.25 feet to 3.65 feet; at a point on the west line of Pacific Highway at right angles to the east line of said highway from the last named point, change the grade elevation from 4.25 feet to 4.20 feet.

At the intersection of the east line of Pacific Highway with the south line of F Street, change the grade elevation from 3.75 feet to 3.90 feet; at the intersection of the west line of Pacific Highway with the south line of F Street, change the grade elevation from 4.00 feet to 4.55 feet; at the intersection of the west line of Pacific Highway with the intersection from 4.50 feet to 4.91 feet; at the intersection of the ast line of Pacific Highway with the north line of F Street, the grade elevation to remain at 4.00 feet.

At a point on the east line of Pacific Highway, distant 150.00 feet north of the intersection of the east line of Pacific Highway with the north line of F Street, change the grade elevation from 4.50 feet to 4.35 feet; at a point on the west line of Pacific Highway at right angles to the east line of said highway from the last named point, change the grade elevation from 4.75 feet to 5.22 feet.

At the intersection of the east line of Pacific Highway with the south line of E Street, change the grade elevation from 5.00 feet to 4.70 feet; at the intersection of the west line of Pacific Highway with the westerly prolongation of the south line of E Street, change the grade elevation from 5.00 feet to 5.54 feet; at the intersection of the west line of Pacific Highway with the westerly prolongation of the north line of E Street, the grade elevation to remain at 5.00 feet; at the intersection of the east line of Pacific Highway with the north line of E Street, change the grade elevation from 5.00 feet to 4.80 feet.

At a point on the east line of Pacific Highway, distant 150.00 feet north of the intersection of the east line of Pacific Highway with the north line of E Street, change the grade elevation from 4.55 feet to 4.38 feet; at a point on the west line of Pacific Highway at right angles to the east line of said Highway from the last named point, change the grade elevation from 4.55 feet to 4.65 feet.

At the intersection of Pacific Highway with Broadway, at the southeasterly corner, change the grade elevation from 4.10 feet to 3.95 feet; at the southwesterly corner, change the grade elevation from 4.10 feet to 4.30 feet; at the northwesterly corner, change the grade elevation from 4.10 feet to 4.20 feet; at the northeasterly corner, change the grade elevation from 3.40 feet to 4.50 feet.

At a point on the east line of Pacific Highway, distant 50.00 feet north of the intersection of the east line of Pacific Highway with the north line of Broadway, change the grade elevation from 3.66 feet to 5.00 feet; at a point on the east line of Pacific Highway distant 10.00 feet north of the last named point, change the grade elevation from 3.71 feet to 5.00 feet; at a point on the east line of Pacific Highway, distant 75.00 feet north of the last named point, change the grade elevation from 4.10 feet to 4.82 feet; at a point on the east line of Pacific Highway, distant 135.00 feet north of the last named point, change the grade elevation from 4.10 feet to 4.49 feet; at a point on the east line of Pacific Highway, distant 80.00 feet north from the last named point, change the grade elevation from 4.10 feet to 4.29 feet; at a point on the east line of Pacific Highway, distant 59.00 feet north from the last named point, change the grade elevation from 4.10 feet to 4.14 feet; at a point on the east line of Pacific Highway, distant 91.00 feet north from the last named point, change the grade elevation from 4.10 feet to 4.46 feet; at a point on the east line of Pacific Highway, distant 150.00 feet north from the last named point, change the grade elevation from 3.40 feet to 5.00 feet; at a point on the east line of Pacific Highway, distant 80.00 feet north from the last named point, change the grade elevation from 3.40 feet to 5.00 feet; at a point on the east line of Pacific Highway, distant 150.00 feet north from the last named point, change the grade elevation from 3.40 feet to 5.00 feet; at a point on the east line of Pacific Highway, distant 150.00 feet north from the last named point, change the grade elevation from 3.40 feet to 5.00 feet; at a point on the east line of Pacific Highway, distant 150.00 feet north from the last named point, change the grade elevation from 4.10 feet to 4.00 feet; at the intersection of the dast line of Pacific Highway with the south line of A Street, the grade elevation t

At a point on the west line of Pacific Highway, distant 50.00 feet north from the intersection of the west line of Pacific Highway with the north line of Broadway, change the grade elevation from 4.14 feet to 4.80 feet; at a point on the west line of Pacific Highway, distant 10.00 feet north from the last named point, change the grade elevation from 4.15 feet to 4.80 feet; at a point on the west line of Pacific Highway, distant 75.00 feet north from the last named point, change the grade elevation from 4.20 feet to 4.53 feet; at a point on the west line of Pacific Highway, distant 135.00 feet north from the last named point, change the grade elevation from 4.25 feet to 4.04 feet; at a point on the west line of Pacific Highway, distant 80.00 feet north from the last named point, change the grade elevation from 4.30 feet to 3.75 feet; at a point on the west line of Pacific Highway, distant 59.00 feet north from the last named point, change the grade elevation from 4.38 feet to 3.52 feet; at a point on the west line of Pacific Highway, distant 91.00 feet north from the last named point, change the grade elevation from 4.50 feet to 3.89 feet; at a point on the west line of Pacific Highway distant 99.40 feet north from the last named point, change the grade elevation from 3.77 feet to 4.30 feet; at a point on the westerly line of Pacific Highway, distant 49.90 feet northerly from the last named point, change the grade elevation from 3.40 feet to 4.50 feet; at a point on the westerly line of Pacific Highway, distant 80.11 feet northerly from the last named point, change the grade elevation from 3.40 feet to 4.50 feet; at a point on the westerly line of Pacific Highway, distant 150.21 feet north erly from the last named point, change the grade elevation from 4.10 feet to 3.95 feet; at the intersection of the westerly line of Pacific Highway with the westerly prolongation of the south line of A Street, change the grade elevation from 3.50 feet to 3.40 feet. At the intersection of the west line of Pacific Highway with the westerly prolong tion of the north line of A Street, change the grade elevation from 3.50 feet to 3.20 feet; at the intersection of the east line of Pacific Highway with the north line of A Street, change the grade elevation from 3.00 feet to 2.80 feet; at a point on the east line of Pacific Highway, distant 150.00 feet north from the intersection of the east line of Pacific Highway with the north line of A Street, change the grade elevation from 3.38 feet to 3.50 feet; at a point on the west line of Pacific Highway, distant 150.00 feet north from the intersection of the west line of Pacific Highway with the westerly prolongation of the north line of A Street, change the grade elevation from 3.75 feet to 3.90 feet. At the intersection of the west line of Pacific Highway with the westerly prolongation of the south line of Ash Street, change the grade elevation from 4.00 feet to 4.60 feet; at the intersection of the east line of Pacific Highway with the south line of Ash Street, change the grade elevation from 3.75 feet to 4.20 feet; at the intersection of the east line of Pacific Highway with the north line of Ash Street, change the grade elevation from 4.00 feet to 4.40 feet; at the intersection of the west line of Pacific Highway with the westerly prolongation of the north line of Ash Street, change the grade elevation from 4.50 feet to 4.90 feet. At a point on the west line of Pacific Highway, distant 150.00 feet north from the intersection of the west line of Pacific Highway with the westerly prolongation of the north line of Ash Street, change the grade elevation from 4.75 feet to 5.20 feet; at a point on the east line of Pacific Highway distant 150.00 feet north from the intersection of the east line of Pacific Highway with the north line of Ash Street, change the grade elevation from 4,38 feet to 4.65 feet.

85

At the intersection of the east line of Pacific Highway with the south line of Beech Street, change the grade elevation from 4.75 feet to 4.90 feet; at the intersection of the west line of Pacific Highway with the westerly prolongation of the south line of Beech Street, change the grade elevation from 5.00 feet to 5.50 feet; at the intersection of the west line of Pacific Highway with the westerly prolongation of the north line of Beech Street, change the grade elevation from 5.50 feet to 5.70 feet; at the intersection of the east line of Pacific Highway with the north line of Seech Street, change the grade elevation from 5.50 feet to 5.70 feet; at the intersection of the east line of Pacific Highway with the north line of Beech Street, change the grade elevation from 5.00 feet to 5.10 feet.

At a point on the east line of Pacific Highway, distant 150.00 feet north from the intersection of the east line of Pacific Highway with the north line of Beech Street, change the grade elevation from 6.00 feet to 5.35 feet; at a point on the east line of Pacific Highway, distant 94.44 feet north from the last named point, change the grade elevation from 5.68 feet to 5.50 feet; at a point on the west line of Pacific Highway, distant 150.00 feet north from the intersection of the west line of Pacific Highway with the westerly prolongation of the north line of Beech Street, change the grade elevation from 6.25 feet to 5.27 feet; at a point on the west line of Pacific Highway, distant 94.44 feet north from the last named point, change the grade elevation from 5.93 feet to 5.00 feet.

At the intersection of the west line of Pacific Highway with the westerly prolongation of the south line of Cedar Street, change the grade elevation from 5.75 feet to 4.84 feet; at the intersection of the east line of Pacific Highway with the south line of Cedar Street, change the grade elevation from 5.50 feet to 5.32 feet; at the intersection of the easterly line of Pacific Highway with the north line of Cedar Street, change the grade elevation from 5.00 feet to 5.06 feet; at the intersection of the westerly line of Pacific Highway with the westerly prolongation of the north line of Cedar Street, change the grade elevation from 5.50 feet to 4.62 feet.

At a point on the westerly line of Pacific Highway, distant 202.00 feet northerly from the intersection of the westerly line of Pacific Highway with the westerly prolongation of the north line of Cedar Street, change the grade elevation from 4.75 feet to 4.06 feet; at a point on the easterly line of Pacific Highway, distant 210.00 feet northerly from the intersection of the easterly line of Pacific Highway with the north line of Cedar Street, change the grade elevation from 4.25 feet to 4.38 feet.

At the intersection of the easterly line of Pacific Highway with the southerly line of Elm Street, change the grade elevation from 3.50 feet to 3.70 feet; at the intersection of the westerly line of Pacific Highway with the westerly prolongation of the southerly line of Elm Street, change the grade elevation from 4.00 feet to 3.50 feet; at the intersection of the westerly line of Pacific Highway with the westerly prolongation of the northerly line of Elm Street, change the grade elevation from 4.00 feet to 3.50 feet; at the intersection of the westerly line of Pacific Highway with the westerly prolongation of the northerly line of elevation from 4.00 feet to 3.50 feet; at the intersection of the easterly line of Pacific Highway with the northerly line of Elm Street, change the grade elevation from 3.50 feet to 3.70 feet.

At a point on the easterly line of Pacific Highway, distant 210.00 feet northerly from the intersection of the easterly line of Pacific Highway with the northerly line of Elm Street, change the grade elevation from 4.20 feet to 4.95 feet; at a point on the westerly line of Pacific Highway, distant 202.00 feet northerly from the intersection of the westerly line of Pacific Highway with the westerly prolongation of the northerly line of Elm Street, the grade elevation to remain at 4.62 feet.

At the intersection of the westerly line of Pacific Highway with the southwesterly prolongation of the southeasterly line of Grape Street, change the grade elevation from 3.75 feet to 5.70 feet; at the intersection of the easterly line of Pacific Highway with the southeasterly line of Grape Street, change the grade elevation from 3.40 feet to 6.20 feet; at the intersection of the northeasterly line of Pacific Highway with the northwesterly line of Grape Street, change the grade elevation from 3.40 feet to 6.50 feet; at the intersection of the southwesterly line of Pacific Highway with the southwesterly prolongation of the northwesterly line of Grape Street, change the grade elevation from 4.00 feet to 6.00 feet.

At the intersection of the southwesterly line of Pacific Highway with the southwesterly prolongation of the southeasterly line of Hawthorn Street, change the grade elevation from 5.00 feet to 8.10 feet; at the intersection of the northeasterly line of Pacific Highway with the southeasterly line of Hawthorn Street, change the grade elevation from 4.50 feet to 8.90 feet; at the intersection of the northeasterly line of Pacific Highway with the northwesterly line of Hawthorn Street, change the grade elevation from 4.75 feet to 9.20 feet; at the intersection of the southwesterly line of Pacific Highway with the southwesterly prolongation of the northwesterly line of Hawthorn Street, change the grade elevation from 5.25 feet to 8.30 feet.

At the intersection of the southwesterly line of Pacific Highway with the southwesterly prolongation of the southeasterly line of Ivy Street, change the grade elevation from 6.50 feet to 9.10 feet; at the intersection of the northeasterly line of Pacific Highway with the southeasterly line of Ivy Street, change the grade elevation from 6.00 feet to 10.00 feet; at the intersection of the northeasterly line of Pacific Highway with the northwesterly line of Ivy Street, change the grade elevation from 6.00 feet; at the intersection of the southwesterly line of Pacific Highway with the southwesterly prolongation of the northwesterly line of Ivy Street, change the grade elevation from 6.50 feet to 9.30 feet.

At a point on the southwesterly line of Pacific Highway, distant 60.00 feet northwesterly from the intersection of the southwesterly line of Pacific Highway with the southwesterly prolongation of the northwesterly line of Ivy Street, change the grade elevation from 6.32 feet to 9.48 feet; at a point on the southwesterly line of Pacific Highway, distant 40.00 feet northwesterly from the last named point, change the grade elevation from 6.20 feet to 9.54 feet; at a point on the southwesterly line of Pacific Highway, distant 40.00 feet northwesterly from the last named point, change the grade elevation from 6.08 feet to 9.48 feet.

At a point on the northeasterly line of Pacific Highway, distant 60.00 feet northwesterly from the intersection of the northeasterly line of Pacific Highway with the northwesterly line of Ivy Street, change the grade elevation from 5.80 feet to 10.38 feet; at a point on the northeasterly line of Pacific Highway, distant 40.00 feet northwesterly from the last named point, change the grade elevation from 5.67 feet to 10.44 feet; at a point on the northeasterly line of Pacific Highway, distant 40.00 feet northwesterly from the northeasterly line of Pacific Highway, distant 40.00 feet northwesterly from the last named point, change the grade elevation from 5.54 feet to 10.38 feet.

At the intersection of the northeasterly line of Pacific Highway with the southeasterly line of Juniper Street, change the grade elevation from 5.00 feet to 9.90 feet; at the intersection of the southwesterly line of Pacific Highway with the southwesterly prolongation of the southeasterly line of Juniper Street, change the grade elevation from 5.50 feet to 9.00 feet; at the intersection of the southwesterly line of Pacific Highway with the southwesterly prolongation of the northwesterly line of Juniper Street, change the grade elevation from 5.00 feet to 9.00 feet; at the intersection of the northeasterly line of Pacific Highway with the northwesterly line of Juniper Street, change the grade elevation 9.80 feet.

At a point on the northeasterly line of Pacific Highway, distant 175.00 feet northwesterly from the intersection of the northeasterly line of Pacific Highway with the northwesterly line of Juniper Street, change the grade elevation from 3.50 feet to 8.96 feet; at a point on the northeasterly line of Pacific Highway, distant 125.00 feet northwesterly from the last named point, change the grade elevation from 4.12 feet to 8.35 feet; at a point on

the northeasterly line of Pacific Highway, distant 80.00 feet northwesterly from the last named point, change the grade elevation from 4.51 feet to 7.97 feet; at a point on the northeasterly line of Pacific Highway, distant 138.17 feet northwesterly from the last named point. change the grade elevation from 5.20 feet to 7.30 feet.

At a point on the southwesterly line of Pacific Highway, distant 175.00 feet northwesterly from the intersection of the southwesterly line of Pacific Highway with the southwesterly prolongation of the northwesterly line of Juniper Street, change the grade elevation from 4.00 feet to 8.19 feet; at a point on the southwesterly line of Pacific Highway, distant 125.00 feet northwesterly from the last named point, change the grade elevation from 4.37 feet to 7.61 feet; at a point on the southwesterly line of Pacific Highway, distant 80.00 feet northwesterly from the last named point, change the grade eleva tion from 4.61 feet to 7.24 feet; at a point on the southwesterly line of Pacific Highway, distant 138.17 feet northwesterly from the last named point, change the grade elevation from 5.02 feet to 6.60 feet.

At the intersection of the southwesterly line of Pacific Highway with the south-westerly prolongation of the southeasterly line of Laurel Street, change the grade elevation from 5.50 feet to 7.40 feet; at the intersection of the northeasterly line of Pacific Highway with the southeasterly line of Laurel Street, change the grade elevation from 6.00 feet to 8.10 feet; at the intersection of the northeasterly line of Pacific Highway with the northwesterly line of Laurel Street, change the grade elevation from 6.50 feet to 8.80 feet, at the intersection of the southwesterly line of Pacific Highway with the southwesterly prolongation of the northwesterly line of Laurel Street, change the grade elevation from 6.00 feet to 7.80 feet.

And the grade of said Pacific Highway, between the points hereinbefore mentioned, shall have a uniform ascent and descent; all of said grade elevations to be above the datum line of levels as fixed by Ordinance No. 3950 of the ordinances of said City.

That The San Diego Sun, a daily newspaper published and circulated, and of general circulation, in the said City of San Diego, be, and it is hereby designated as the newspaper in which this resolution ordering change of grade shall be published for two days, in the manner and by the persons required by law.

That the Clerk of the said City of San Diego be, and he is hereby directed to cause this resolution ordering change of grade to be published by two insertions in said daily newspaper in the manner required by law.

Passed and adopted by the said Council of the said City of San Diego, California, this 28th day of June, 1938, by the following vote, to-wit: YEAS-Councilmen: Crandall, Housh, Fish, Stannard and Mayor Benbough

NAYS-Councilmen: None

ABSENT-Councilmen: Wansley and Siebert

ATTEST: P.J.BENBOUCH

Mayor of the City of San Diego, California

FRED W. SICK

(SEAL)

(SEAL)

(SEAL)

(SEAL)

Acting City Clerk of the City of San Diego, California By CLARK M. FOOTE, JR

Deputy.

87

I HEREBY CERTIFY that the above and foregoing resolution was passed by the Council of the said City of San Diego, at the time and by the vote, above stated.

FRED W. SICK Acting City Clerk of the City of San Diego, California. By CLARK M. FOOTE, JR

Deputy.

RESOLUTION ORDERING IMPROVEMENT NO. 67770 UNIVERSITY AVENUE LIGHTING DISTRICT NO. 1.

Ξ.

RESOLVED by the Council of the City of San Diego, California, that the public interest and convenience of said city require that the following improvement be made within said City, and therefore the said Council hereby orders the said following improvement to be made, to-wit:

The furnishing of electric current for the lighting of the ornamental street

lights located on the following streets in the City of San Diego, California, to-wit: UNIVERSITY AVENUE between the northerly prolongation of the east line of Texas Street and the southerly prolongation of the east line of the Alley in Block 209, University Heights; and

30TH STREET between Lincoln Avenue and Wightman Street.

Such furnishing of electric current shall be for a period of one year from and including August 7, 1938, to-wit, to and including August 6, 1939.

All of said work shall be done strictly in accordance with the plans and specifications contained in the report of the City Engineer of said City, being document entitled, "Engineer's Report and Assessment for University Avenue Lighting District No. 1", filed May 20, 1938, in the office of the City Clerk of said City.

AND BE IT FURTHER RESOLVED that said Council declares, and said Council does here

by declare, that on the 21st day of June, 1938, said Council did by Resolution No. 67733 confirm the proposed assessment of the total amount of the costs and expenses of said proposed improvement, heretofore made and filed with the Clerk of said Council by the City Engineer of said City, and which said proposed assessment is contained in document entitled, "Engineer's Report and Assessment for University Avenue Lighting District No. 1", on file in the office of said City Clerk; and adopted as a whole the report of said City Engineer, as contained in said document. AND BE IT FURTHER RESOLVED that the said assessment is hereby levied upon the re-

spective subdivisions of land in the assessment district, more particularly described in said assessment and report, and the diagram attached thereto, and made a part thereof.

That the Clerk of said City of San Diego is hereby directed to transmit to the Treasurer of the said City of San Diego, the diagram and assessment contained in said report of said City Engineer.

Passed and adopted by the said Council of the said City of San Diego, California, this 28th day of June, 1938, by the following vote, to-wit: YEAS-Councilmen: Crandall, Housh, Fish, Stannard and Mayor Benbough NAYS-Councilmen: None

ABSENT-Councilmen: Wansley and Siebert

ATTEST: P.J.BENBOUGH

Mayor of the City of San Diego, California FRED W. SICK Acting City Clerk of the City of San Diego, California By CLARK M. FOOTE, JR Deputy. I HEREBY CERTIFY that the above and foregoing resolution was passed by the Coun-

cil of the said City of San Diego, at the time and by the vote above stated. FRED W. SICK

Acting City Clerk of the City of San Diego, California By CLARK M. FOOTE, JR

-Deputy---

RESOLUTION ORDERING IMPROVEMENT NO. 67771

FIVE POINTS LIGHTING DISTRICT NO. 1.

RESOLVED by the Council of the City of San Diego, California, that the public in terest and conventience of said City require that the following improvement be made within. said City, and therefore the said Council hereby orders the said following improvement to be made, to-wit:

The furnishing of electric current for the lighting of the ornamental street lights located on the following streets, in the City of San Diego, California, to-wit:

INDIA STREET between Andrews Street and Chalmers Street;

KETTNER BOULEVARD between Winder Street and Chalmers Street;

CALIFORNIA STREET between the southwesterly prolongation of the northwesterly line of Pringle Street and the southwesterly prolongation of the northwesterly line of Winder Street;

MOORE STREET between Noell Street and California Street;

HANCOCK STREET between Harasthy Street and Chalmers Street;

HARASTHY STREET between Pacific Highway and California Street;

ANDREWS STREET between California Street and India Street; and

WINDER STREET between Hancock Street and Kettner Boulevard.

Such furnishing of electric current shall be for a period of one year from and including August 5, 1938, to and including August 4, 1939.

All of said work shall be done strictly in accordance with the plans and specifications contained in the report of the City Engineer of said City, being document entitled, "Engineer's Report and Assessment for Five Points Lighting District No. 1", filed May 14, 1938 in the office of the City Clerk of said City.

AND BE IT FURTHER RESOLVED that said Council declares, and said Council does hereby declare, that on the 21st day of June, 1938, said Council did by Resolution No. 67734 confirm the proposed assessment of the total amount of the costs and expenses of said proposed improvement, heretofore made and filed with the Clerk of said Gouncil by the City Engineer of said City, and which said proposed assessment is contained in document entitled, "Engineer's Report and Assessment for Five Points Lighting District No. 1," on file in the office of said City Clerk; and adopted as a whole the report of said City Engineer, as contained in said document.

AND BE IT FURTHER RESOLVED that the said assessment is hereby levied upon the respective subdivisions of land in the assessment district, more particularly described in said assessment and report, and the diagram attached thereto, and made a part thereof.

That the Clerk of said City of San Diego is hereby directed to transmit to the Treasurer of the said City of San Diego, the diagram and assessment contained in said report of said City Engineer.

Passed and adopted by the said Council of the said City of San Diego, California, this 28th day of June, 1938, by the following vote, to-wit:

YEAS-Councilmen: Crandall, Housh, Fish, Stannard and Mayor Benbough NAYS-Councilmen: None

ABSENT-Councilmen: Wansley and Siebert

ATTEST: P.J.BENBOUGH

Mayor of the City of San Diego, California. FRED W. SICK

(SEAL)

Acting City Clerk of the City of San Diego, California By CLARK M. FOOTE, JR

Deputy.

I HEREBY CERTIFY that the above and foregoing resolution was passed by the Council of the said City of San Diego, at the time and by the vote above stated.

FRED W. SICK

(SEAL)

Acting City Clerk of the City of San Diego, California By CLARK M. FOOTE, JR

Deputy.

RESOLUTION ORDERING IMPROVEMENT NO. 67772 SAN DIEGO LIGHTING DISTRICT NO. 1.

RESOLVED by the Council of the City of San Diego, California, that the public interest and convenience of said City require that the following improvement be made within said City, and therefore the said Council hereby orders the said following improvement to be made, to-wit: The furnishing of electric current for the lighting of the ornamental street

lights located on the following streets, in the City of San Diego, California, to-wit: INDIA STREET, between Ivy Street and Broadway;

COLUMBIA STREET, between Beech Street and Broadway;

STATE STREET, between Elm Street and Broadway; UNION STREET, between B Street and Broadway;

- FRONT STREET, between B Street and Broadway;

FIRST AVENUE, between Beech Street and Broadway; SECOND AVENUE, between B Street and Broadway; THIRD AVENUE, between A Street and Market Street; FOURTH AVENUE, between Ivy Street and Market Street; FIFTH AVENUE, between Laurel Street and K Street; SIXTH AVENUE, between A Street and Island Avenue; SEVENTH AVENUE, between Beech Street and F Street; EIGHTH AVENUE, between Beech Street and Market Street; NINTH AVENUE, between B Street and Market Street; TENTH AVENUE, between B Street and Market Street; ELEVENTH AVENUE, between B Street and Market Street; TWELFTH AVENUE, between Russ Boulevard and Imperial Avenue; SIXTEENTH STREET, between C Street and the south line of Sherman's Addition; ASH STREET, betweenSeventh Avenue and Eighth Avenue; A STREET, between India Street and Eighth Avenue; B STREET, between Kettner Boulevard and Twelfth Avenue; C STREET, between Kettner Boulevard and Twelfth Avenue; BROADWAY, between Pacific Highway and Sixteenth Street; E STREET, between India Street and Sixteenth Street; F STREET, between Columbia Street and Sixteenth Street; MARKET STREET, between the east line of State Street produced south and Sixteenth Street; IMPERIAL AVENUE, between National Avenue and Thirteenth Street; and NATIONAL AVENUE, between Twelfth Avenue and Sixteenth Street. Such furnishing of electric current shall be for the period of one year from and including July 1, 1938, to-wit, to and including June 30, 1939. All of said work shall be done strictly in accordance with the plans and specifications contained in the report of the City Engineer of said City, being document entitled, "Engineer's Report and Assessment for San Diego Lighting District No. 1" filed May 7, 1938, in the office of the City Clerk of said City.

AND BE IT FURTHER RESOLVED that said Council declares, and said Council does here by declare, that on the 21st day of June, 1938, said Council did by Resolution No. 67735, confirm the proposed assessment of the total amount of the costs and expenses of said proposed improvement, heretofore made and filed with the Clerk of said Council by the City Engineer of said City, and which said proposed assessment is contained in document entitled, "Engineer's Report and Assessment for San Diego Lighting District No. 1", on file in the office of said City Clerk; and adopted as a whole the report of said City Engineer, as contained in said document. AND BE IT FURTHER RESOLVED that the said assessment is hereby levied upon the respective subdivisions of land in the assessment district, more particularly described in said assessment and report, and the diagram attached thereto, and made a part thereof. That the Clerk of said City of San Diego is hereby directed to transmit to the Treasurer of the said City of San Diego, the diagram and assessment contained in said report of said City Engineer. Passed and adopted by the said Council of the said City of San Diego, California, this 28th day of June, 1938, by the following vote, to-wit: YEAS-Councilmen: Crandall, Housh, Fish, Stannard and Mayor Benbough NAYS-Councilmen: None ABSENT-Councilmen: Wansley and Siebert ATTEST: P.J.BENBOUGH Mayor of the City of San Diego, California. FRED W. SICK Acting City Clerk of the City of San Diego, California (SEAL) By CLARK M. FOOTE, JR Deputy. I HEREBY CERTIFY that the above and for egoing resolution was passed by the Council of the said City of San Diego, at the time and by the vote above stated. FRED W. SICK (SEAL) Acting City Clerk of the City of San Diego, California By CLARK M. FOOTE, JR Deputy. RESOLUTION NO. 67773 APPOINTING TIME AND PLACE FOR HEARING PROTESTS, AND DIRECTING CLERK TO GIVE NOTICE OF SAID HEARING. MISSION BEACH LIGHTING DISTRICT 2. WHEREAS, the City Engineer of the City of San Diego, California, having made and filed on the 24th day of June, 1938, with the Clerk of the Council of said City of San Diego, a report, in writing, as required by Resolution of Intention No. 67709, adopted by said Council on the 14th day of June, 1938, and on file in the office of the City Clerk of said City, and said Clerk having presented the said report to said Council for consideration, and said report appearing in all particulars to be in the form and substance required by law. NOW, THEREFORE, BE IT RESOLVED, by the Council of the City of San Diego, as follows: That Tuesday, the 26th day of July, 1938, at 10:00 o'clock in the fore noon of said day, and the Council Chamber on the second floor of the City Hall, situate on the southwest corner of Fifth Avenue and G Street, in said City of San Diego, be, and the same hereby are, appointed as the time and place for hearing protests in relation to the following proposed improvement, to-wit: The furhishing of electric current for the lighting of the street lamps on mast arms attached to the poles located in MISSION BOULEVARD, between the southerly extremity of said Mission Boulevard and the southerly line of San Fernando Place, in Mission Beach, in the City of San Diego, California, together with the maintenance of said mast arms, wires and lamps on said Mission Boulevard, between the limits above mentioned. Such furnishing of electric current and such maintenance of appliances shall be for a period of one year from and including August 17, 1938, to-wit, to and including August 16, 1939. And said Clerk of said Council is hereby directed to cause to be conspicuously posted along all streets and parts of streets and other public places and rights of way owned or held by said City where any work or improvement described in said Resolution of Intention is to be done or made, notices of the passage of said Resolution of Intention and of the filing of said report, in the manner and in the form required by law, and shall also cause a notice similar in substance to be published by two consecutive insertions in The San Diego Sun, a daily newspaper published and circulated in the City of San Diego, said newspaper being hereby designated by said Council for that purpose. And said Clerk is hereby further directed to post and publish the said notice, as above provided, at least ten days before the date set for the hearing of said protests. Passed and adopted by the said Council of the said City of San Diego, California, this 28th day of June, 1938, by the following vote, to-wit: YEAS-Councilmen: Crandall, Housh, Fish, Stannard and Mayor Benbough NAYS-Councilmen: None ABSENT-Councilmen: Wansley and Siebert ATTEST: P.J. BENBOUGH Mayor of the City of San Diego, California. FRED W. SICK Acting City Clerk of the City of San Diego, California (SEAL) By CLARK M. FOOTE, JR Deputy. I HEREBY CERTIFY that the above and foregoing resolution was passed by the Council of the said City of San Diego, at the time and by the vote, above stated. FRED W. SICK (SEAL) Acting City Clerk of the City of San Diego, California By CLARK M. FOOTE, JR Deputy. RESOLUTION NO. 67774 SPECIAL ASSESSMENT PROCEEDINGS FOR THE IMPROVEMENT OF A PORTION OF GUY STREET. WHEREAS, this Council did by its Resolution No. 67569, do and determine all the things required by Section 2 and 13 of the "Special Assessment Investigation, Limitation and Majority Protest Act of 1931"; and WHEREAS, the owners of more than fifteen per cent of the area of the proposed assessment district, as described in said Resolution No. 67569, did by their return post cards demand the investigation provided for by said Act, NOW, THEREFORE, BE IT RESOLVED By this Council that it be, and it is hereby determined that the owners of more than fifteen per cent of the area of said assessment district by their return post cards did demand the making of the investigation as provided by said Act.

89

BE IT FURTHER RESOLVED, that the City Engineer of said City be, and he is hereby authorized and directed to prepare a written peport upon the proposed improvement of GUY STREET, between the northwesterly line of Pringle Street and the northwesterly line of Mission Hills Boulevard, in the City of San Diego, California, which report shall contain, in addition to the matters mentioned in Section 2 of said Act, the following information, to-wit: A. Map, plat or diagram showing: 1. The nature, location and extent of the improvement. 2. Each separate lot or parcel of land to be assessed. B. The total estimated improvement cost: 1. Incidental expenses to be separately shown. 2. Cost of each class of construction must be separately shown. C. Assessed value as per latest equalized County Assessment Roll. 1. Of each parcel to be assessed. 2. The total assessed value of all lands to be assessed. D. The total assessed value of improvements within the district. E. Total true value of all lands to be assessed, determined as per Section 200f said Act. F. The true value of each parcel of the lands to be assessed. G. The per parcel, and the total outstanding special assessments (exclusive of interest and penalties); showing: 1. Direct special assessments (as under 1911 Street Act). 2. Unpaid, levied advalorem special assessments. H. Unlevied advalorem special assessments which will be levied upon each parcel of land to be assessed to pay principal of bonds theretofore issued. 1. Estimated on each parcel of land to be assessed. 2. Total estimated amount of such special assessments upon all the lands to be assessed. Said estimates to be proportioned according to the assessed value on said last equalized assessment roll, and also proportioned according to zones (if any), and the percentages of such zones. I. Estimated direct and advalorem special assessments in all proceedings in which a resolution ordering work has been adopted, but assessment unlevied, showing: 1. Such estimates against each parcel of land to be assessed. 2. Total upon all the parcels of land to be assessed. The advalorem assessments to be computed in the manner provided in paragraph (i) of Section 3 of said Limitation Act. J. Estimated assessments to be levied in this proceeding as follows: 1. Estimated assessments upon each parcel of land to be assessed. 2. Total assessment to be levied upon all the lands to be assessed. K. Serial bonds to be issued to represent assessments of \$25.00 or over. 1. Number of years to run. 2. Actual rate of interest. The full report to be made in conformity with the provisions of the "Special Assessment Investigation, Limitation and Majority Protest Act of 1931," and particularly with Section 3 thereof, and delivered to the Council. Passed and adopted by the said Council of the said City of San Diego, California, this 28th day of June, 1938, by the following vote, to-wit: YEAS-Councilmen: Crandall, Housh, Fish, Stannard and Mayor Benbough NAYS-Councilmen: None ABSENT-Councilmen: Wansley and Siebert ATTEST: P.J.BENBOUGH Mayor of the City of San Diego, California. FRED W. SICK (SEAL) Acting City Clerk of the City of San Diego, California By CLARK M. FOOTE, JR Deputy. I HEREBY CERTIFY that the above and foregoing resolution was passed by the Council of the said City of San Diego, at the time and by the vote, above stated. FRED W. SICK (SEAL) Acting City Clerk of the City of San Diego, California. By CLARK M. FOOTE, JR Deputy. RESOLUTION NO. 67775 RELATING TO DEMAND OF PROPERTY OWNERS FOR REPORT UNDER THE SPECIAL ASSESSMENT INVESTIGATION, LIMITATION AND MAJORITY PROTEST ACT OF 1931 - SORIA DRIVE. It appearing to the Council that more than thirty (30) days have elapsed since the postcard notices have been served on the property owners in the proposed district to be assessed to pay the costs and expenses of grading, paving and otherwise improving of SORIA DRIVE, in the City of San Diego, California, between the westerly line of College Avenue and the southerly line of Arosa Street; and that the return postcards of such property owners demand ing an investigation and report under said Act have been by this Council dully considered and computed; NOW, THEREFORE, BE IT RESOLVED, and it is hereby ordered and determined that the owners of 15% of the area of the proposed district have not demanded such investigation and report. BE IT FURTHER RESOLVED, that the City Engineer is hereby authorized and directed to prepare the necessary plans and specifications for the grading, paving and otherwise improving of SORIA DRIVE, within the above described limits. Passed and adopted by the said Council of the said City of San Diego, California, this 28th day of June, 1938, by the following vote, to-wit: YEAS-Councilmen: Crandall, Housh, Fish, Stannard and Mayor Benbough NAYS-Councilmen: None ABSENT-Councilmen: Wansley and Siebert ATTEST: P.J.BENBOUGH Mayor of the City of San Diego, California. FRED W. SICK Acting City Clerk of the City of San Diego, California (SEAL) By CLARK M. FOOTE, JR Deputy. I HEREBY CERTIFY that the above and foregoing resolution was passed by the Council of the said City of San Diego, at the time and by the vote, above stated. FRED W. SICK Acting City Clerk of the City of San Diego, California (SEAL) By CLARK M. FOOTE, JR Deputy.

90

RESOLUTION NO. 67776

RELATING TO DEMAND OF PROPERTY OWNERS FOR REPORT UNDER THE SPECIAL ASSESSMENT INVESTIGATION, LIMITATION AND MAJORITY PROTEST ACT OF 1931 - ALLEY IN BLOCK "A", STERLINGWORTH.

It appearing to the Council that more than thirty (30) days have elapsed since the postcard notices have been served on the property owners in the proposed district to be assessed to pay the costs and expenses of grading and paving the ALLEY IN BLOCK "A", STERLINGWORTH, between the north line of El Cajon Boulevard and the south line of Meade Avenue, in the City of San Diego, California, and that the return postcards of such property owners demanding an investigation and report under said Act have been by this Council fully considered and computed; NOW, THEREFORE,

BE IT RESOLVED, and it is hereby ordered and determined that the owners of 15% of the area of the proposed district have not demanded such investigation and report.

BE IT FURTHER RESOLVED, that the City Engineer is hereby authorized and directed to prepare the necessary plans and specifications for the grading and paving of said Alley in Block "A", Sterlingworth, within the above described limits.

Passed and adopted by the said Council of the said City of San Diego, California, this 28th day of June, 1938, by the following vote, to-wit: YEAS-Councilmen: Crandall, Wansley, Housh, Fish, Stannard, Siebert and Mayor Benbough NAYS-Councilmen: None

ABSENT-Councilmen: None

ATTEST: P.J.BENBOUGH

Mayor of the City of San Diego, California FRED W. SICK

(SEAL)

By CLARK M. FOOTE, JR Deputy. 91

I HEREBY CERTIFY that the above and foregoing resolution was passed by the Council of the said City of San Diego, at the time and by the vote, above stated. FRED W. SICK

(SEAL)

)

Acting City Clerk of the City of San Diego, California

Acting City Clerk of the City of San Diego, California

By CLARK M. FOOTE, JR Deputy.

RESOLUTION OF INTENTION NO. 67777

ADAMS AVENUE LIGHTING DISTRICT NUMBER ONE.

RESOLVED, that it is the intention of the Council of the City of San Diego, California, pursuant to the provisions of the "Lighting District Ordinance of 1938", to order the following work to be done and improvement to be made in said City, to-wit: The furnishing of electric current for the lighting of the ornamental street

lights located on ADAMS AVENUE between Boundary Street and 36th Street, in the City of San Diego, California; such furnishing of electric current shall be for a period of one year from and including August 28, 1938, to-wit, to and including August 27, 1939.

Said work of improvement shall be done in all respects according to, at the places shown by, and of the materials provided for in the plans and specifications therefor to be hereafter prepared by the City Engineer of said City, and furnished to this Council, as hereinafter set forth.

That the exterior boundaries of the district in said City of San Diego to be benefited by said improvement, and to be assessed to pay the costs and expenses thereof, and to be known as the assessment district, are hereby specified as follows:

Beginning at a point on the easterly line of Boundary Street distant 25 feet northerly from the northerly line of Adams Avenue; thence easterly in a direct line to a point on the southwesterly line of Suncrest Drive distant 25 feet northwesterly from the northwesterly line of Adams Avenue; thence northeasterly in a direct line to the most westerly corner of Lot 6, Block A, Resubdivision of Villa Lots 1 to 11, Normal Heights; thence northeasterly along the northwesterly line of said Lot 6 to the most northerly corner thereof; thence southeasterly along the northeasterly line of said Lot 6 to the most easterly corner thereof; thence easterly on a direct line to the point of intersection of the southeasterly line of Mountain View Drive with a line parallel to and distant 25 feet north of the north line of Adams Avenue; thence east on a line parallel to and distant 25 feet north of the north line of Adams Avenue to the west line of 36th Street; thence south along the west line of 36th Street to a point distant 25 feet south of the south line of Adams Avenue; thence west along a line parallel to and distant 25 feet south of the south line of Adams Avenue to the west line of Iowa Street; thence southwesterly on a direct line to a to a point on the east line of 31st Street distant 25 feet south of the southeasterly line of Adams Avenue; thence southwesterly on a direct line to a point on the west line of 31st Street distant 50 feet south of the southeasterly line of Adams Avenue; thence westerly on a direct line to a point on the easterly line of Boundary Street distant 50 feet southerly from the southerly line of Adams Avenue; thence northerly along the easterly line of Boundary

Street to the point or place of beginning; excepting therefrom all public streets, roads, alleys, avenues and highways.

Said Council does hereby order that the entire amount of the costs and expenses of said improvement shall be assessed upon the district above described.

That the proposed improvement is hereby referred to the City Engineer of said City, and said City Engineer is hereby directed to make and file, with the Clerk of said Council, a report, in writing, presenting the following;

1. Plans and specifications for the work required in order to make said improvements;

2. An estimate of the cost of said improvement and of the incidental expenses in connection therewith;

3. A diagram showing the district referred to, and also the boundaries and dimensions of the respective subdivisions of the land within said district, each of which subdivisions shall be given a separate number in red ink upon said diagram.

4. A proposed assessment of the total amount of the costs and expenses of the proposed improvement upon the several subdivisions of land in said district in proportion to the estimated benefits to be received by such subdivisions, respectively, from said improvement. Said assessment shall refer to such subdivisions upon said diagram by the respective red ink numbers thereof, and shall show the names of the owners, if known, otherwise designating them as unknown. No mistake in the name of the owner of any parcel of land shall affect the validity of the assessment thereon.

5. BE IT FURTHER RESOLVED, that this Council by virtue of authority vested in it by provisions of "Lighting District Ordinance of 1938" does hereby determine to exercise the right, to the exclusion of all other bidders, to acquire in the name of the City of San Diego, California, at the sale for any delinquency arising from the non-payment of any assessment which shall be made and levied in these proceedings, any lien which shall accrue, or any property which is required to be sold, under the provisions of said ordinance appertaining to said proceedings, for the non-payment of any such assessment or any delinquency incurred by the non-payment thereof.

6. That the Auditor and Comptroller of the City of San Diego, California, be, and he is hereby designated for the purpose and is hereby directed to attend at any sale of property to be made for any delinquency of any assessment to be made and levied in this proceeding and at such sale he is hereby empowered to bid in and acquire, in the name of the City of San Diego, California, to the exclusion of other bidders, all liens and delinquent property at such delinquent sale's. This proceeding shall be designated as Adams Avenue Lighting District Number One. Passed and adopted by the said Council of the said City of San Diego, California, this 28th day of June, 1938, by the following vote, to-wit: YEAS-Councilmen: Crandall, Wansley, Housh, Fish, Stannard, Siebert and Mayor Benbough NAYS-Councilmen: None ABSENT-Councilmen: None ATTEST: P.J.BENBOUGH Mayor of the City of San Diego, California FRED W. SICK (SEAL) Acting City Clerk of the City of San Diego, California By CLARK M. FOOTE, JR Deputy. I HEREBY CERTIFY that the above and foregoing resolution was passed by the Council of the said City of San Diego, at the time and by the vote, above stated. FRED W. SICK Acting City Clerk of the City of San Diego, California (SEAL) By CLARK M. FOOTE, JR Deputy. RESOLUTION NO. 67778 WHEREAS, the Board of Supervisors of the County of San Diego did on the 13th day of June, 1938, pass a resolution relative to Cooperative Agreement between the County of San Diego and the City of San Diego for the oiling of Camp Kearney Road between Highway No. 101 and the Eastern City limits of the City of San Diego, a certified copy of which resolution is filed in the office of the City Clerk of the City of San Diego, bearing Document No. 308552. and which said resolution offered to extend aid to The City of San Diego for the improvement of Camp Kearney Road in said City, from the eastern City limits of the City of San Diego to its connection with U.S.Highway No. 101; NOW, THEREFORE, BE IT RESOLVED by the Council of the City of San Diego, as follows: The City of San Diego hereby accepts the offer of the County of San Diego, as set forth in said Document No. 308552, to extend aid by the furnishing of all labor, tools and equipment for improving Camp Kearney Road in said City, between the eastern City limits of the City of San Diego to its connection with U.S.Highway No. 101. BE IT FURTHER RESOLVED, that the Director of Public Works of said City be, and he is hereby authorized to notify the County of San Diego that the oil to be used in said work is ready for delivery. BE IT FURTHER RESOLVED, THAT THE City Clerk of said City be, and he is hereby authorized and directed to furnish a certified copy of this resolution to the Board of Supervisors of the County of San Diego. Approved as to form by: H.B.DANIEL. Passed and adopted by the said Council of the said City of San Diego, California, this 28th day of June, 1938, by the following vote, to-wit: YEAS-Councilmen: Crandall, Wansley, Housh, Fish, Stannard, Siebert and Mayor Benbough NAYS-Councilmen: None ABSENT-Councilmen: None ATTEST: P.J.BENBOUGH Mayor of the City of San Diego, California. FRED W. SICK (SEAL) Acting City Clerk of the City of San Diego, California By CLARK M. FOOTE, JR Deputy. I HEREBY CERTIFY that the above and foregoing resolution was passed by the Council of the said City of San Diego, at the time and by the vote, above stated. FRED W. SICK Acting City Clerk of the City of San Diego, California (SEAL) By CLARK M. FOOTE, JR Deputy. RESOLUTION NO. 67779 BE IT RESOLVED by the Council of the City of San Diego, as follows: That the Purchasing Agent of the City of San Diego be and he is hereby authorized and directed to advertise for sealed proposals or bids for furnishing the City of San Diego

92

with subscriptions to Magazines and Newspapers, in accordance with Notice to Bidders, Bidding Instructions and Requirements, on file in the office of the City Clerk, and bearing Document No. 308637.

Approved as to form: H.B.DANIEL.

RESOLUTION NO. 67780

WHEREAS, Otay Agricultural Corporation, a corporation, successor to Aleutian Development Company, a corporation, is desirous of leasing certain lands owned by The City of San Diego, hereinafter described, for stock grazing and agricultural purposes; and

Diego, hereinafter described, 15 distrots of result and soluted by the ofly of San Diego, hereinafter described, for stock grazing and agricultural purposes; and WHEREAS, the lands proposed to be leased are described as follows: SW 1/4 of SE 1/4, E 1/2 of SW 1/4, SW 1/4 of SW 1/4 (Lot 4), in Sec. 19, Twp. 17 So., R. 1 E. S.B.B.M.; W 1/2 of NW 1/4 (Lots 1 and 2), SE 1/4 of NW 1/4, in Sec. 30, Twp. 17 So., R. 1 E., S.B.B.M.; NE 1/4 of SE 1/4, SE 1/4 of NE 1/4, S 1/2 of SE 1/4, in Sec. 25, Twp. 17 So., R. 1 W., S.B.B.M.; Malso, that portion of the SE 1/4 of SW 1/4 of said Sec. 25, described as follows: Beginning at the southeast corner of the SE 1/4 of SW 1/4 of said Section 25; thence North 738.5 feet; thence North 47° 25' West 146.4 feet; thence North 39° 04' West 170.00 feet; thence North 58° 55' West 109.70 feet; thence North 7° West 79.3 feet; thence North 82° 30' West 99;00 thence North 47° 07' West 209.40 feet; thence South 19° 17' East 67.90 feet; thence South 27° 37' East 214.80 feet; thence South 18° 28' East 74.50 feet; thence South 35° 55' East 112.00 feet; thence South 3° 55' East 127.50 feet; thence South 25° 23' East 134.70 feet; thence South 21° 52' West 67.90 feet; thence South 72° 54' West 89.30 feet; thence North 58° 21' West 159.50 feet; thence South 28° 26' East 173.70 feet; thence South 69° 07' East 88.70 feet; thence South 36° East 291.50 feet; thence South 57° 41' East 67.10 feet; thence South 74° 16' East 92.50 feet; thence South 6° 08' West 107.30 feet; thence South 68° 49' East 68.50 feet to the point of beginning; And, ALSO, that portion of the NW 1/4 of SE 1/4 of Sec. 25, Twp. 17 So. R. 1 W., S.B.B.M., described as follows:

S.B.B.M., described as follows:

Beginning at the southeast corner of NW 1/4 of SE 1/4 of said Section 25; thence North along the east line of said NW 1/4 of SE 1/4 of said Sec. 25, 596.50 feet; thence South 23° 30' West 228 feet; thence South 13° 20' West 398 feet to the south line of said NW 1/4 of the SE 1/4 of said Section 25; thence East 182 feet to the point of beginning; EXCEPTING from the above described lands all those portions thereof lying below a line drawn a horizontal distance of 50.00 feet above and parallel with the 72 foot reservoir contour line: and

WHEREAS, said lands are not at present being put to any productive use by the City, and the leasing of the same will provide some revenue not otherwise obtainable therefrom; and

WHEREAS, the Auditor and Comptroller of said City has appraised the value of said lands at the sum of \$20,000.00; NOW, THEREFORE,

BE IT RESOLVED by the Council of the City of San Diego, as follows:

That the City Manager of said City be, and he is hereby authorized and empowered to execute a lease with the Otay Agricultural Corporation, successor to the Aleutian Development Company, a corporation, for said above-described lands, for a period of five (5) years, commencing on the date of execution of said lease, at a rental of \$75.00 per year, payable annually in advance, and providing for renewal of said lease for a further five-year period upon the expiration of said lease; the form of which said lease is attached hereto, marked "Exhibit A", and made a part of this resolution.

BE IT FURTHER RESOLVED, that Resolution No. 67718, adopted by the City Council of said City on June 14, 1938, authorizing execution of a lease with the Otay Agricultural Corporation, successor to the Aleutian Development Company, a corporation, for said above-described lands, be, and the same is hereby repealed. Approved as to form by: H.B.DANIEL.

EXHIBIT "A"

LEASE

THIS AGREEMENT, made and entered into this <u>day of</u>, 1938, by and between THE CITY OF SAN DIEGO, a municipal corporation of the County of San Diego, State of California, hereinafter designated as the City, and the OTAY AGRICULTURAL CORPORATION, a corporation, successor to the Aleutian Development Company, hereinafter designated as the Lessee; WITNESSETH:

That the City, for and in consideration of the payment of the rents to be paid by the Lessee, as hereinafter set forth, and in consideration of the convenants of the Lessee hereinafter set out and their faithful performance by such Lessee, and upon and subject to the terms, conditions and reservations herein set forth, does by these presents Lease, demise and let unto the said Lessee the following described property, situate in the County of San Diego, State of California, to-wit:

SW 1/4 of SE 1/4, E 1/2 of SW 1/4, SW 1/4 of SW 1/4 (Lot 4), in Sec. 19, Twp. 17 Sol, R. 1 E, S.B.B.M; W 1/2 of NW 1/4 (Lots 1 and 2), SE 1/4 of NW 1/4, in Sec. 30, Twp. 17 So. R. L E, S.B.B.M; NE 1/4 of SE 1/4, SE 1/4 of NE 1/4, S 1/2 of SE 1/4, in Sec. 25, Twp. 17 So., R. 1 W, S.B.B.M;

ALSO, that portion of the SE 1/4 of SW 1/4 of said Sec. 25, described as follows: Beginning at the southeast corner of the SE 1/4 of SW 1/4 of said Section 25; thence North 738.5 feet; thence North 47° 25' West 146.4 feet; thence North 39° 04' West 170.00 feet; thence North 58° 55' West 109.70 feet; thence North 7° West 79.3 feet; thence North 82° 30' West 99.00 feet; thence North 47° 07' West 209.40 feet; thence South 19° 17' East 67.90 feet; thence South 27° 37' East 214.80 feet; thence South 18° 28' East 74.50 feet; thence South 35° 55' East 112.00 feet; thence South 3° 55' East 127.50 feet; thence South 25° 23' East 134.70 feet; thence South 21° 52' West 67.90 feet; thence South 72° 54' West 89.30 feet; thence North 58° 21' West 159.50 feet; thence South 28° 26' East 173.70 feet; thence South 69° 07' East 88.70 feet; thence South 36° East 291.50 feet; thence South 57° 41' East 67.10 feet; thence South 74° 16' East 92.50 feet; thence South 6° 08' West 107.30 feet; thence South 88° 49' East 68.50 feet to the point of beginning;

And, ALSO, that portion of the NW 1/4 of SE 1/4 of Sec. 25, Twp. 17 So., R. 1 W., S.B.B.M., described as follows:

Beginning at the southeast corner of NW 1/4 of SE 1/4 of said Section 25; thence North along the east line of said NW 1/4 of SE 1/4 of said Sec. 25, 596.50 feet; thence South 23° 30' West 228 feet; thence South 13° 20' West 398 feet to the south line of said NW 1/4 of the SE 1/4 of said Section 25; thence East 182 feet to the point of beginning; EXCEPTING from the above described lands all those portions thereof lying below a line drawn a horizontal distance of 50.00 feet above and parallel with the 72 foot reservoir contour line;

being 375 acres of land, more or less.

For a term of five (5) years, beginning on the ______ day of _____, 1938, and ending on the ______ day of _____, 1943, at the following rental: Seventy-five Dollars (\$75.00) per year, payable yearly in advance at the office of the Lessor during said term. In consideration of the covenants herein contained the parties hereto agree as follows:

First. That the above described premises are leased to said Lessee for agricultural and/or stock grazing purposes only, and for no other purposes or purposes. Second. That this lease shall not be assigned or transferred, nor shall the said Lessee have the right to sublet the leased premises, or any part thereof, without the consent in writing of the Council of said City.

Third. That the City reserves all gas, oil and mineral rights in and on said premises herein leased, with the right to go upon said property and prospect or drill for oil, gas and minerals.

Fourth. That the lessee shall keep and maintain said premises in as good repair and condition as it may receive them at its own expense (Ordinary wear and tear and the acts of God excepted) and the said City shall not be called upon to make any expenditures or repairs on said premises.

Fifth. The City reserves and shall always have the right to enter said premises for the purpose of viewing and ascertaining the condition of same, and/or for the purpose of drilling, operating and maintaining wells and pipelines on said premises, and for the purpose of making repairs to or developing the water system of said City; but the City shall not be required to furnish any water on said premises, except for domestic purposes, where mains and connections are installed, and then only according to the terms of Ordinances No. d 8210, 817 (New Series), 861 (New Series), and amendments thereto.

Sixth. That the said Lessee, paying the said rent and performing the covenants and agreements aforesaid, shall and may at all times during the said term, peaceably and quietly have, hold and enjoy the said premises for the term aforesaid.

Seventh. Said Lessee agrees that on the last day of said term, or other sooner termination of this lease, the said Lessee shall and will peaceably and quietly leave, surrender and yield up unto said City the said premises, in as good state and condition as the same are now in or may be put into, reasonable use and wear thereof and damage by the elements excepted.

Eighth. It is further agreed by the parties hereto that whenever the City Council of said City in good faith determines that the lands leased herein are necessary to be occupied and used by the City for the preservation of its water rights or for the purpose of providing increased water storage capacity in connection with the City's Upper and Lower Otay Reservoirs, as recommended by the Hydraulic Engineer of said City, then and in that event this lease may be terminated by the City upon giving to the Lessee sixty (60) days notice, in writing, of such termination; and The City of San Diego shall not be liable in any manner whatsoever by reason thereof.

Ninth. It is further agreed by and between the parties hereto that in case of the violation by the Lessee of any of the terms and conditions of this lease, the City may either terminate this lease upon notice and take possession of the premises, or may enter and possess the same as the agent of the Lessee and for its account.

Tenth. That the Lessee shall construct, at its own expense, a 6.50 foot aluminum striped, iron post fence around the lake on the boundary line of the herein leased property, the posts thereof to be spaced 15 feet apart with four strands of four-pronged rustless galvanealed barbed wire; such fence to become the property of the City upon the termination of this lease.

Eleventh. That the City shall not be liable for any damage resulting from injury to stock grazed on said leased land.

It is understood and agreed that a waiver by the City of any default hereunder shall not be considered, nor held to be, a waiver of any subsequent or other default, and also that consent to the subletting of said premises or any part thereof, or to the assignment of this lease, shall not be construed or considered as a consent to any other or subsequent subletting or assignment.

It is understood and agreed that if the Lessee shall make default in the performance of any of the terms, conditions or covenants of this lease by the Lessee to be kept, observed or performed, Lessee will in such case pay to the City the expenses and costs incurred by the City in any action which may be commenced by the City based on, or arising out of, any such default, including a reasonable attorney's fee.

It is further understood and agreed between the parties hereto that upon the expiration of the term hereof, if said Lessee is not in default in any of the terms and coven ants herein, then, at the option of said Lessee and with the consent of the City Council of said City, evidenced by resolution, this lease may be renewed for another term of five (5) years, upon the same terms and conditions as herein expressed.

IN WITNESS WHEREOF, this agreement is executed by the City of San Diego, acting by and through the City Manager of said City, under and pursuant to Resolution No. of the Council, authorizing such execution, and said Lessee has caused this instrument to be executed by its proper officers thereunto duly authorized and its corporate name and seal to be hereunto affixed the day and year in this agreement first above written. THE CITY OF SAN DIEGO.

> \mathbf{By} City Manager. OTAY AGRICULTURAL CORPORATION, successor to ALEUTIAN DEVELOPMENT COMPANY,

ATTEST:

I HEREBY APPROVE the form of the foregoing Lease this day of , 193**8**. D.L.AULT, City Attorney __Deputy City Attorney. Bу Passed and adopted by the said Council of the said City of San Diego, California, this 28th day of June, 1938, by the following vote, to-wit: YEAS-Councilmen: Crandall, Wansley, Housh, Fish, Stannard, Siebert and Mayor Benbough NAYS-Councilmen: None ABSENT-Councilmen: None ATTEST: P.J.BENBOUGH Mayor of the City of San Diego;fCalifornia. FRED W. SICK Acting City Clerk of the City of San Diego, California

(SEAL)

(SEAL)

By CLARK M. FOOTE, JR Deputy. I HEREBY CERTIFY that the above and for egoing resolution was passed by the Council of the said City of San Diego, at the time and by the vote, above stated. FRED W. SICK

Acting City Clerk of the City of San Diego, California. By CLARK M. FOOTE, JR

By

Deputy.

RESOLUTION NO. 67781

A RESOLUTION ACCEPTING THE OFFER OF THE UNITED STATES TO THE CITY OF SAN DIEGO TO AID BY WAY OF GRANT IN FINANCING THE CONSTRUCTION OF POLICE HEADQUARTERS, CITY JAIL AND COURT ROOMS, TOGETHER WITH FACILITIÉS NECESSARY AND CONVENIENT IN CONNECTION THEREWITH. BE IT RESOLVED by the Council of the City of San Diego, as follows: Section 1. That the offer of the United States of America to the City of San Diego to aid by way of grant in financing the construction of Police Headquarters, City Jail and Court Rooms, together with facilities necessary and convenient in connection therewith, a copy of which offer reads as follows: "P.W. 81065-13 FEDERAL EMERGENCY ADMINISTRATION OF PUBLIC WORKS Washington, D.C. Dated: Jun 24 1938 Docket No. Calif. 1596-F. The City of San Diego, San Diego, San Diego County, California. 1. Subject to the Terms and Conditions (PWA Form No. 230, as amended to the date of this Offer) which are made a part hereof, the United States of America hereby offers to aid in financing the construction of a municipal building, including necessary jail equipment therefor (herein called the 'Project'), by making a grant to The City of San Diego (herein called the 'Applicant'), in the amount of 45 per cent of the cost of the Project upon completion, as determined by the Federal Emergency Administration of Public Works, but not to exceed, in any event, the sum of \$166,500. 2. By acceptance of this Offer the Applicant covenants to begin work on the Project as early as possible but in no event later than 8 weeks from the date of this Offer and to complete such Project with all practicable dispatch, and in any event within 6 months from the commencement of construction. UNITED STATES OF AMERICA Federal Emergency Administrator of Public Works By (sgd) H.A.GRAY <u>Assistant_Administrator."</u>

be, and the same is hereby in all respects accepted. Section 2. That said The City of San Diego agrees to abide by all the terms and conditions of said offer, including the terms and conditions annexed thereto and made a part thereof. Section 3. That the City Manager be, and he is hereby authorized and directed forthwith to send to the Federal Emergency Administration of Public Works three (3) certified copies of the proceedings of the City Council in connection with the adoption of this resolution, setting forth this resolution in full, and such further documents or proofs in connection with the acceptance of said offer as may be requested by the Federal Emergency Administration of Public Works. Presented by: R.W.FLACK Approved as to form by: H.B.DANIEL Passed and adopted by the said Council of the said City of San Diego, California, this 28th day of June, 1938, by the following vote, to-wit: YEAS-Councilmen: Drandall, Wansley, Housh, Fish, Stannard and Siebert NAYS-Mayor Benbough ABSENT-Councilmen: None ATTEST: P.J.BENBOUGH Mayor of the City of San Diego, California FRED W. SICK Acting City Clerk of the City of San Diego, California (SEAL) By CLARK M. FOOTE, JR Deputy. I HEREBY CERTIFY that the above and foregoing resolution was passed by the Coun-.cil of the said City of San Diego, at the time and by the vote, above stated. FRED W. SICK Acting City Clerk of the City of San Diego, California (SEAL) By CLARK M. FOOTE, JR Deputy. RESOLUTION NO. 67782 BE IT RESOLVED by the Council of the City of San Diego, as follows: That the petition contained in Document No. 308399, for closing a portion of Robinson Avenue adjacent to Lot 3, Block 4, La Canyada Villa Tract, to conform to the survey of the proposed extension of Robinson Avenue between 8th and 10th Avenues, is hereby granted. The City Engineer is hereby authorized and directed to furnish a description of the lands to be closed, and a description of the district of lands to be assessed for the proposed closing. RESOLUTION NO. 67783 BE IT RESOLVED by the Council of the City of San Diego, as follows: That, providing that approval is secured from the Fire and Electrical Departments; that services close at 9:00 P.M.; that no wind instruments are used, and that there is no solicitation of funds in the City in connection with the services; permission is hereby granted to the Seventh Day Adventist Church, by Antonio Fernandez, 2209 Kearney Avenue, to conduct religious services in a tent with a seating capacity of about 200 at the southeast corner of 30th Street and Logan Avenue, for a period of two and one half months, starting July 10th, 1938. Permission is also granted for the use of temporary electric wiring equip ment. RESOLUTION NO. 67784 BE IT RESOLVED by the Council of the City of San Diego, as follows: That permission is hereby granted to Percy Whitehead, c/o 836 Kennebeck Court, Mission Beach, to construct a residence in Zone R-1, on a portion of Lot 13, Muirlands, not closer than twenty-five (25) feet from the center line of Inspiration Drive, a private road. That the provisions of Setback Ordinance No. 12321, of the ordinances of the City of San Diego, California, be and they are hereby suspended, in so far as they relate to the property mentioned above.

95

RESOLUTION NO. 67785

BE IT RESOLVED by the Council of the City of San Diego, as follows: That, providing an agreement is signed to maintain a distance of forty feet between buildings for rear yards, permission is hereby granted to Percy Whitehead, c/o 836 Kernebeck Court, to erect a residence on a portion of Lot 13, Muirlands, with a rear yard of five (5) feet.

That a variance to the restrictions of Section 8a of Ordinance No. 8924, as amend

ed, of the Ordinances of the City of San Diego, California, be and it is hereby granted, in so far as said restrictions relate to the property mentioned above.

RESOLUTION NO. 67786

BE IT RESOLVED by the Council of the City of San Diego, as follows:

That the agreement of Percy Whitehead, dated June 28th, 1938, regarding the use of a portion of Block 13 of the Muirlands, and regarding the use of a portion of Pueblo Lot 1257, is hereby accepted on the conditions therein expressed.

The Acting City Clerk of said City is hereby authorized and directed to file the said agreement of record in the office of the County Recorder of San Diego County, California, together with a certified copy of this resolution.

RESOLUTION NO. 67787

BE IT RESOLVED by the Council of the City of San Diego, as follows: That permission be, and it is hereby granted to George B. Hayes, 5905 Camino De La Costa, La Jolla, to erect a private garage not closer to the property line on Chelsea Place than three (3) feet, on Lot 11, Block J, Bird Rock City by the Sea. That the provisions of Setback Ordinance No. 12321, of the Ordinances of the City

of San Diego, California, be and they are hereby suspended, in so far as they relate to the property mentioned above.

RESOLUTION NO. 67788

BE IT RESOLVED by the Council of the City of San Diego, as follows: That permission be, and it is hereby granted to the Royal Cleaners & Dyers, 3424 El Cajon Boulevard, to change the location of the boiler room from the west side of Lot 17, Block B, Teralta, about 50 feet north of El Cajon Boulevard, to a site on the east side of the lot mentioned approximately 163 feet from El Cajon Boulevard.

That the provisions of Zoning Ordinance No. 12989, of the Ordinances of the City of San Diego, California, be and they are hereby suspended, in so far as they relate to the property mentioned above.

RESOLUTION NO. 67789

BE IT RESOLVED by the Council of the City of San Diego, as follows: That permission be, and it is hereby granted to the San Diego Firemen's Relief Association, to establish small ticket booths on the following downtown street corners for the purpose of dispensing tickets to the Fourth of July Circus and Fireworks Celebration: 3rd and Broadway

4th and Broadway 5th and Broadway

6th and Broadway 5th and C Street Navy Landing, Harbor Street.

RESOLUTION NO. 67790

BE IT RESOLVED by the Council of the City of San Diego, as follows: That the application for license to conduct Public Dance on premises where intoxi cating liquor is sold at the Army and Navy Club of San Diego, 1203 Sunset Cliffs Boulevard, filed by Dr. May T. Riach, et al., under the provisions of Ordinance No. 898, New Series, is hereby granted.

RESOLUTION NO. 67791

BE IT RESOLVED by the Council of the City of San Diego, as follows: That the application for license to conduct Public Dance on premises where intoxicating liquor is sold at 942 Columbia Street, filed by Renee Ramey Kennedy, d.b.a. Mary Jane's Playhouse, under the provisions of Ordinance No. 898, New Series, is hereby granted.

RESOLUTION NO. 67792

BE IT RESOLVED by the Council of the City of San Diego, as follows: That the application for floor show license at 942 Columbia Street, filed by Renee Ramey Kennedy, d.b.a. Mary Jane's Playhouse, under the provisions of Ordinance No. 507, New Series, is hereby granted.

RESOLUTION NO. 67793

BE IT RESOLVED by the Council of the City of San Diego, as follows: That free license, permit and inspection under the provisions of Ordinance 111, New Series, subject to Police regulation, is hereby granted Pacific Beach Post #552, Ameri-can Legion, by Thomas C. Ryan, to conduct a carnival wherein games of skill are presented to the public, on July 2nd, 3rd and 4th, 1938, on property fronting Garnet Street, Pacific Beach. Permission is also granted for temporary open wiring, subject to approval of the City Electrical Inspector.

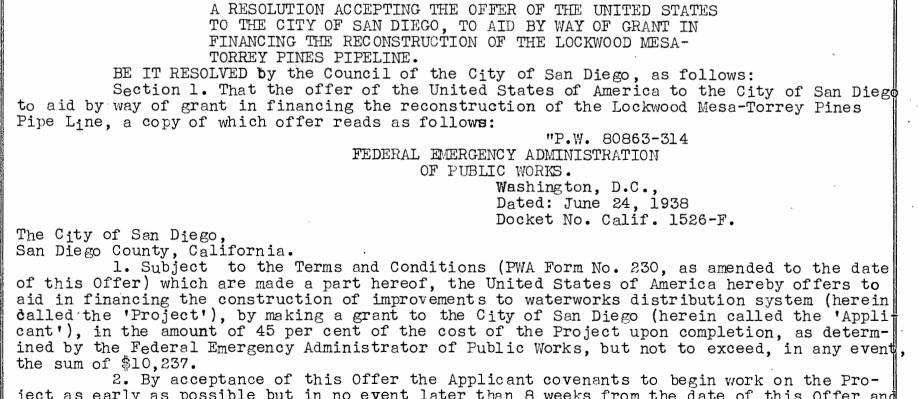
RESOLUTION NO. 67794

BE IT RESOLVED by the Council of the City of San Diego, as follows: That Document No. 308666, a communication from certain electrical contractors requesting a direct bid for electrical work in connection with the construction of the proposed City Jail, is hereby referred to the City Manager and the City Attorney for attention in drawing up bid specifications; with the request that they give such consideration as is possible under existing laws and P.W.A. regulations.

RESOLUTION NO. 67795

BE IT RESOLVED by the Council of the City of San Diego; as follows: That the matter of working out a method for taking advantage of the Federal grant on the sewer project is hereby referred to Councilman John S. Siebert, the City Manager and the City Attorney.

RESOLUTION NO. 67796



ject as early as possible but in no event later than 8 weeks from the date of this Offer and to complete such Project with all practicable dispatch, and in any event within 8 months from the commencement of construction.

UNITED STATES OF AMERICA

Federal Emergency Administrator of Public Works. By (Sgd) H.A.GRAY Assistant Administrator." be, and the same is hereby in all respects accepted. Section 2. That said The City of San Diego agrees to abide by all the terms and conditions of said offer, including the terms and conditions annexed thereto and made a part thereof. Section 3. That the City Manager be, and he is hereby authorized and directed forthwith to send to the Federal Emergency Administration of Public Works three (3) certified copies of the proceedings of the City Council in connection with the adoption of this resolution, setting forth this resolution in full, and such further documents or proofs in connection with the acceptance of said offer as may be requested by the Federal Emergency Administration of Fublic Works. Presented by: R.W.FLACK Approved as to form by: H.B.DANIEL. Passed and adopted by the said Council of the said City of San Diego, California, this 28th day of June, 1938, by the following vote, to-wit: YEAS-Councilmen: Crandall, Wansley, Housh, Fish, Stannard, Siebert and Mayor Benbough NAYS-Councilmen: None ABSENT-Councilmen: None ATTEST: P:J.BENBOUGH Mayor of the City of San Diego, California FRED W. SICK Acting City Clerk of the City of San Diego, California (SEAL) By AUGUST M. WADSTROM. Deputy. I HEREBY CERTIFY that the above and foregoing resolution was passed by the Council of the said City of San Diego, at the time and by the vote, above stated. FRED W. SICK Acting City Clerk of the City of San Diego, California (SEAL) By AUGUST M. WADSTROM Deputy. I HEREBY CERTIFY that the above and foregoing is a full, true and correct copy of Resolutions Nos. 67767, 67768, 67769, 67770, 67771, 67772, 67773, 67774, 67775, 67776, 67777, 67778, 67779, 67780, 67781, 67782, 67783, 67784, 67785, 67786, 67787, 67788, 67789, 67790, 67791, 67792, 67793, 67794, 67795 and 67796 of the Resolutions of the City of San Diego, California, as passed and adopted by the Council of said City on the 28th day of June, 1938. FRED W. SICK Acting City Clerk of the City of San Diego, California. By_____ Kelen m. Willig____ Deputy. RESOLUTION NO. 67797 BE IT RESOLVED by the Council of the City of San Diego, as follows: That John Martin Ashley is hereby appointed as City Clerk, effective as of July lst, 1938. RESOLUTION NO. 67798 BE IT RESOLVED by the Council of the City of San Diego, as follows: That the salary of the City Clerk for the fiscal year 1938-1939 is hereby fixed at \$3000.00 per year. RESOLUTION NO. 67799 BE IT RESOLVED by the Council of the City of San Diego, as follows: That the City Auditor and Comptroller be and he hereby is authorized to make the following transfers of funds: \$515.65 from Maintenance & Support, Police Department \$515.65 to Salaries & Wages, Police Department \$522.86 from Salaries & Wages, Presidio Park Division, Park Department \$522.86 to Salaries & Wages, Cemetery Division, Park Department. APPROVED JUN 27 1938 R.W.FLACK, City Manager June 29, 1938 Approved as to funds available G.F.WATERBURY, City Auditor and Comptroller.

RESOLUTION NO. 67800

97

BE IT RESOLVED by the Council of the City of San Diego, as follows:

It is the sense of the Council that such improvement as can reasonably be done shall be made in the next fiscal year at the Loma Portal Playground. The expense shall be allocated from such savings as have been made, on the condition that the Board of Education makes the site available.

I HEREBY CERTIFY that the above and foregoing is a full, true and correct copy of Resolutions Nos. 67797, 67798, 67799 and 67800 of the Resolutions of the City of San Diego, California, as passed and adopted by the Council of said City on the 29th day of June, 1938.

1

FRED W. SICK Acting City Clerk of the City of San Diego, California

By Helen M. Willig Deputy.

RESOLUTION NO. 67801

CONFIRMING THE CITY ENGINEER'S ASSESSMENT NO. 1664 FOR WORK UPON ALLEY IN BLOCK 48, PARK VILLAS IN THE CITY OF SAN DIEGO, CALIFORNIA, UNDER RESOLUTION OF INTENTION NO. 67237.

Notice of the time and place fixed for the hearing of appeals in the matter of Assessment No. 1664, made by the City Engineer of said City to cover the cost and expenses of the work done upon Alley in Block 48, Park Villas in said City, under Resolution of Intention No. 67237, adopted by the Council on the 1st day of March, 1938, having been duly given and made in the manner required by law, and the legal time for filing such appeals and the time fixed for hearing thereon having passed and elapsed, and no appeals in the matter of said assessment having been filed, and the Council being satisfied with the correctness of said assessment; NOW, THEREFORE,

BE IT RESOLVED by the Council of the City of San Diego, that the said Assessment No. 1664 of the said City Engineer made to cover the cost and expenses of the work done up-on Alley in Block 48 Park Villas within the limits as described in said Resolution of Intention No. 67237, be, and the same is hereby approved and confirmed, and the City Engineer is hereby authorized to attach his warrant thereto and record the same in the manner and form required by law. Said warrant shall bear date of this order.

RESOLUTION NO. 67802

BE IT RESOLVED by the Council of the City of San Diego, as follows: That the protest of T.S.Handsaker, contained in Document No. 308801, against the assessment for paving the Alley in Block 4, Amended Map of Sub-Division of Lots 7 to 17, Inclusive, Block N, Teralta, as described in Resolution of Intention No. 67239, adopted by the Council on the 1st day of March, 1938, be and said protest is hereby overruled.

> RESOLUTION NO. 67803 CONFIRMING THE CITY ENGINEER'S ASSESSMENT NO. 1665 FOR WORK UPON ALLEY IN BLOCK 4 AMENDED MAP OF SUBDIVISION OF LOTS 7 TO 17 INCLUSIVE, BLOCK N, TERALTA IN THE CITY OF SAN DIEGO, CALIFORNIA, UNDER RESOLUTION OF INTENTION NO. 67239.

Notice of the time and place fixed for the hearing of appeals in the matter of Assessment No. 1665, made by the City Engineer of said City to cover the cost and expenses of the work done upon Alley in Block 4 Amended Map of Subdivision of Lots 7 to 17, inclusive, Block N Teralta in said City, under Resolution of Intention No. 67239, adopted by the Council on the 1st day of March, 1938, having been duly given and made in the manner requir ed by law, and the legal time for filing such appeals and the time fixed for hearing thereon having passed and elapsed, and the Council being satisfied with the correctness of said assessment; NOW, THEREFORE,

BE IT RESOLVED by the Council of the City of San Diego, that the said Assessment No. 1665 of the said City Engineer of Circoss made to cover the cost and expenses of the work done upon Alley in Block 4 Amended Map of Subdivision of Lots 7 to 17 inclusive, Block N Teralta within the limits as described in said Resolution of Intention No. 67239, be, and the same is hereby approved and confirmed, and the City Engineer is hereby authorized to attach his warrant thereto and record the same in the manner and form required by law. Said warrant shall bear date of this order.

RESOLUTION NO. 67804

WHEREAS, the Federal Government made possible the Civic Center Building now nearing completion and

WHEREAS, the President of the United States will be in San Diego in the hear future and,

WHEREAS, Judge Ralph Jenney, more than any other local person, is responsible for the aid received from the Federal Government, thereby making possible the edifice; NOW, THEREFORE,

BE IT RESOLVED that the Council of the City of San Diego respectfully request the Board of Supervisors of San Diego County to join with it to invite and designate Judge Jenney to act as Chairman of a proper group of local officials and citizens to properly welcome the President and request the President to honor this County and City by dedicating the Civic Center:

AND FURTHER, in the event Judge Jenney is so designated, that the Clerk of the City Council and his staff especially, and the City Manager and all other City employees generally, aid him in every way possible to make effective this resolution;

AND FINALLY, that a copy of this document be forwarded immediately to the Board of Supervisors.

RESOLUTION NO. 67805

DIRECTING NOTICE INVITING SEALED PROPOSALS. UNIVERSITY AVENUE LIGHTING DISTRICT NO. 1.

BE IT RESOLVED by the Council of the City of San Diego, California, as follows: That the City Clerk of the City of San Diego, California, be, and he hereby is, directed to publish for two days, in the newspaper hereinafter designated, in the manner and form required by law, notice inviting sealed proposals or bids for doing all of the following work, to-wit:

The furnishing of electric current for the lighting of the ornamental street lights located on the following streets in the City of San Diego, California, to-wit:

UNIVERSITY AVENUE, between the northerly prolongation of the east line of Texas Street and the southerly prolongation of the east line of the Alley in Block 209, University Heights; and

30TH STREET, between Lincoln Avenue and Wightman Street.

Such furnishing of electric current shall be for a period of one year from and

including August 7, 1938, to-wit, to and including August 6, 1939. All of said work shall be done strictly in accordance with the plans and specifications contained in the report of the City Engineer of said City, being document entitled, "Engineer's Report and Assessment for University Avenue Lighting District No. 1", filed May 20, 1938 in the office of the City Clerk of said City.

That THE SAN DIEGO SUN, a daily newspaper, published and circulated and of general circulation in said City of San Diego, is hereby designated as the newspaper in which said notice inviting sealed proposals for doing the said work, shall be published, in the manner and form, and by the persons required by law.

Passed and adopted by the said Council of the said City of San Diego, California, this 5th day of July, 1938, by the following vote, to-wit:

YEAS-Councilmen: Crandall, Wansley, Housh, Fish, Stannard and Siebert

NAYS-Councilmen: None

ABSENT-Mayor Benbough

ATTEST: JOHN S. SIEBERT

Vice Mayor of the City of San Diego, California. J.M.ASHLEY

(SEAL)

City Clerk of the City of San Diego, California By CLARK M. FOOTE, JR

Deputy. I HEREBY CERTIFY that the above and foregoing resolution was passed by the Council of the said City of San Diego, at the time and by the vote above stated. J.M. ASHLEY City Clerk of the City of San Diego, California (SEAL)

-By-CLARK-M-FOOTE, JR

Deputy.

RESOLUTION NO. 67806

DIRECTING NOTICE INVITING SEALED PROPOSALS. FIVE

POINTS LIGHTING DISTRICT NO. 1.

BE IT RESOLVED by the Council of the City of San Diego, California, as follows: That the City Clerk of the City of San Diego, California, be, and he hereby is, directed to publish for two days, in the newspaper hereinafter designated, in the manner and form required by law, notice inviting sealed proposals or bids for doing all of the following work, to-wit:

The furnishing of electric current for the lighting of the ornamental street lights located on the following streets, in the City of San Diego, California, to-wit: INDIA STREET, between Andrews Street and Chalmers Street;

KETTNER BOULEVARD, between Winder Street and Chalmers Street; CALIFORNIA STREET, between the southwesterly prolongation of the northwesterly line of Pringle Street and the southwesterly prolongation of the northwesterly line of Winder Street:

MOORE STREET, between Noell Street and California Street; HANCOCK STREET, between Harasthy Street and Chalmers Street; HARASTHY STREET, between Pacific Highway and California Street; ANDREWS STREET, between California Street and India Street; and WINDER STREET, between Hancock Street and Kettner Boulevard.

Such furnishing of electric current shall be for a period of one year from and including August 5, 1938, to and including August 4, 1939. All of said work shall be done strictly in accordance with the plans and specifi-

cations contained in the report of the City Engineer of said City, being document entitled, "Engineer's Report and Assessment for Five Points Lighting District No. 1", filed May 14, 1938 in the office of the City Clerk of said City.

That THE SAN DIECO SUN, a daily newspaper, published and circulated and of general circulation in said City of San Diego, is hereby designated as the newspaper in which said notice inviting sealed proposals for doing the said work, shall be published, in the manner and form, and by the persons required by law. Passed and adopted by the said Council of the said City of San Diego, California,

this 5th day of July, 1938, by the following vote, to-wit: YEAS-Councilmen: Crandall, Wansley, Housh, Fish, Stannard and Siebert NAYS-Councilmen: None ABSENT-Mayor Benbough

ATTEST: JOHN S. SIEBERT

(SEAL)

;

J.M. ASHLEY City Clerk of the City of San Diego, California By CLARK M. FOOTE, JR

Vice Mayor of the City of San Diego, California.

Deputy.

99

I HEREBY CERTIFY that the above and foregoing resolution was passed by the Council of the said City of San Diego, at the time and by the vote above stated. J.M. ASHLEY (SEAL) City Clerk of the City of San Diego, California By CLARK M. FOOTE, JR

Deputy.

RESOLUTION NO. 67807 DIRECTING NOTICE INVITING SEALED PROPOSALS. SAN DIEGO LIGHTING DISTRICT NO. 1.

BE IT RESOLVED by the Council of the City of San Diego, California, as follows: That the City Clerk of the City of San Diego, California, be, and he hereby is, directed to publish for two days, in the newspaper hereinafter designated, in the manner and form required by law, notice inviting sealed proposals or bids for doing all of the following work, to-wit:

The furnishing of electric current for the lighting of the ornamental street lights located on the following streets, in the City of San Diego, California, to-wit: INDIA STREET, between Ivy Street and Broadway; COLUMBIA STREET, between Beech Street and Broadway; STATE STREET, between Elm Street and Broadway; UNION STREET, between B Street and Broadway; FRONT STREET, between B Street and Broadway; FIRST AVENUE, between Beech Street and Broadway; SECOND AVENUE, between B Street and Broadway; THIRD AVENUE, between A Street and Market Street; FOURTH AVENUE, between Ivy Street and Market Street; FIFTH AVENUE, between Laurel Street and K Street; SIXTH AVENUE, between A Street and Island Avenue:

SEVENTH AVENUE, between Beech Street and F Street; EIGHTH AVENUE, between Beech Street and Market Street; NINTH AVENUE, between B Street and Market Street; TENTH AVENUE, between B Street and Market Street; ELEVENTH AVENUE, between B Street and Market Street; TWELFTH AVENUE, between Russ Boulevard and Imperial Avenue; SIXTEENTH STREET, between C Street and the south line of Sherman's Addition; ASH STREET, between Seventh Avenue and Eighth Avenue; A STREET, between India Street and Eighth Avenue: B STREET, between Kettner Boulevard and Twelfth Avenue; C STREET, between Kettner Boulevard and Twelfth Avenue; BROADWAY, between Pacific Highway and Sixteenth Street; E STREET, between India Street and Sixteenth Street; F STREET, between Columbia Street and Sixteenth Street; MARKET STREET, between the east line of State Street produced south and Sixteenth Street; IMPERIAL AVENUE, between National Avenue and Thirteenth Street: and NATIONAL AVENUE, between Twelfth Avenue and Sixteenth Street. Such furnishing of electric current shall be for the period of one year from and including July 1, 1938, to-wit, to and including June 30, 1939. All of said work shall be done strictly in accordance with the plans and specifications contained in the report of the City Engineer of said City, being document entitled, "Engineer's Report and Assessment for San Diego Lighting District No. 1", filed May 7, 1938 in the office of the City Clerk of said City. That THE SAN DIEGO SUN, a daily newspaper, published and circulated and of general circulation in said City of San Diego, is hereby designated as the newspaper in which said notice inviting sealed proposals for doing the said work, shall be published, in the manner and form, and by the persons required by law.

100 Passed and adopted by the said Council of the said City of San Diego, California. this 5th day of July, 1938, by the following vote, to-wit: YEAS-Councilmen: Crandall, Wansley, Housh, Fish, Stannard and Siebert NAYS-Councilmen: None ABSENT-Mayor Benbough ATTEST: JOHN S. SIEBERT Vice Mayor of the City of San Diego, California. J.M.ASHLEY (SEAL) City Clerk of the City of San Diego, California By CLARK M. FOOTE, JR Deputy. I HEREBY CERTIFY that the above and foregoing resolution was passed by the Council of the said City of San Diego, at the time and by the vote, above stated. J.M.ASHLEY City Clerk of the City of San Diego, California (SEAL) By CLARK M. FOOTE, JR Deputy. RESOLUTION NO. 67808 APPOINTING TIME AND PLACE FOR HEARING PROTESTS, AND DIRECTING CLERK TO GIVE NOTICE OF SAID HEARING. ADAMS AVENUE LIGHTING DISTRICT NO. 1. WHEREAS, the City Engineer of the City of San Diego, California, having made and filed on the 1st day of July, 1938, with the Clerk of the Council of said City of San Diego a report, in writing, as required by Resolution of Intention No. 67777, adopted by said Council on the 28th day of June, 1938, and on file in the office of the City Clerk of said City, and said Clerk having presented the said report to said Council for consideration, and said report appearing in all particulars to be in the form and substance required by law. NOW THEREFORE, BE IT RESOLVED by the Council of the City of San Diego, as follows: That Tuesday, the 2nd day of August, 1938, at 10:00 o'clock in the fore noon of said day, and the Council Chamber on the second floor of the City Hall, situate on the southwest corner of Fifth Avenue and G Street, in said City of San Diego, be, and the same hereby are, appointed as the time and place for hearing protests in relation to the following proposed improvement, to-wit: The furnishing of electric current for the lighting of the ornamental street lights located on ADAMS AVENUE, between Boundary Street and 36th Street, in the City of San Diego, California; such furnishing of electric current shall be for a period of one year from and including August 28, 1938, to-wit, to and including August 27, 1939. And said Clerk of said Council is hereby directed to cause to be conspicuously posted along all streets and parts of streets and other public places and rights of way owned or held by said City where any work or improvement described in said Resolution of Intention is to be done or made, notices of the passage of said Resolution of Intention and of the filing of said report, in the manner and in the form required by law, and shall also cause a notice similar in substance to be published by two consecutive insertions in The San Diego Sun, a daily newspaper published and circulated in the City of San Diego, said newspaper being hereby designated by said Council for that purpose. And said Clerk is hereby further directed to post and publish the said notice, as above provided, at least ten days before the date set for the hearing of said protests. Passed and adopted by the said Council of the said City of San Diego, California, this 5th day of July, 1938, by the following vote, to-wit: YEAS-Councilmen: Crandall, Wansley, Housh, Fish, Stannard and Siebert NAYS-Councilmen: None ABSENT-Mayor Benbough ATTEST: JOHN S. SIEBERT Vice Mayor of the City of San Djego, California. J.M.ASHLEY (SEAL) City Clerk of the City of San Diego, California By CLARK M. FOOTE, JR Deputy. I HEREBY CERTIFY that the above and foregoing resolution was passed by the Council of the said City of San Diego, at the time and by the vote, above stated. J.M.ASHLEY (SEAL) City Clerk of the City of San Diego, California. By CLARK M. FOOTE, JR Deputy. **RESOLUTION OF INTENTION NO. 67809** SUNSET CLIFFS LIGHTING DISTRICT NUMBER ONE. RESOLVED that it is the intention of the Council of the City of San Diego, California, pursuant to the provisions of the "Lighting District Ordinance of 1938" to order the following work to be done and improvement to be made in said City, to-wit: The furnishing of electric current for the lighting of the ornamental street lights located on the following streets, in the City of San Diego, California: The southwesterly side of POINT LOMA AVENUE, between Sunset Cliffs Boulevard and Catalina Boulevard: ADAIR STREET between Sunset Cliffs Boulevard and Santa Barbara Street; TIVOLI STREET between Devonshire Drive and Santa Barbara Street; GRANGER STREET between Devonshire Drive and Novara Street; OSPREY STREET between Sunset Cliffs Boulevard and Cornish Drive; ALHAMBRA STREET between Devonshire Drive and Novara Street; TERRACE STREET between Devonshire Drive and Novara Street; VALENCIA DRIVE between Trieste Drive and Moana Drive; LA PALOMA STREET between Moana Drive and Catalina Boulevard; VARONA STREET between Moana Drive and Catalina Boulevard; SANTA BARBARA STREET between Point Loma Avenue and its termination in Hill Street and Catalina Boulevard; NOVARA STREET between Hill Street and Santa Barbara Street; EBERS STREET between Adair Street and Point Loma Avenue; FROUDE STREET between Sunset Cliffs Boulevard and Point Loma Avenue; GUIZOT STREET between Sunset Cliffs Boulevard and Point Loma Avenue; CORNISH DRIVE for its entire length; TRIESTE DRIVE between Santa Barbara Street and Point Loma Avenue; ALEXANDRIA DRIVE between Hill Street and Point Loma Avenue; MOANA DRIVE between Hill Street and Point Loma Avenue; TARENTO DRIVE between Hill Street and Savoy Street; SAVOY STREET between Catalina Boulevard and Varona Street, and between La Paloma Street and Point Loma Avenue;

The westerly side of CATALINA BOULEVARD between Hill Street and Varona Street, and between La Paloma Street and Point Loma Avenue; SORRENTO DRIVE for its entire length; BARCELONA DRIVE between Osprey Street and Alexandria Drive; CALAVERAS DRIVE between Osprey Street and Barcelona Drive; PIEDMONT DRIVE between Novara Street and Alexandria Drive; HILL STREET between Sunset Cliffs Boulevard and Catalina Boulevard, except the southerly side of said Hill Street between Cornish Drive and Catalina Boulevard; MARSEILLES STREET between Cordova Street and Cornish Drive; MONACO STREET between Sunset Cliffs Boulevard and Cornish Drive; BRINDISI STREET between Cordova Street and Cornish Drive; ALGECIRAS STREET between Cordova Street and Cornish Drive; CARMELO STREET between Sunset Cliffs Boulevard and Cornish Drive; CASITAS STREET between Cordova Street and Cornish Drive; The northerly side of LADERA STREET between Sunset Cliffs Boulevard and Cornish Drive; The easterly side of SUNSET CLIFFS BOULEVARD between Ladera Street and Point Loma Avenue; CORDOVA STREET between Ladera Street and Sunset Cliffs Boulevard; and DEVONSHIRE DRIVE between Hill Street and Adair Street. Such furnishing of electric current shall be for the period of one year from and including October 1, 1938, to-wit, to and including September 30, 1939. Said work of improvement shall be done in all respects according to, at the places shown by, and of the materials provided for, in the plans and specifications therefor to be hereafter prepared by the City Engineer of said City, and furnished to this Council, as hereinafter set forth. That the exterior boundaries of the district in said City of San Diego to be benefited by said improvement, and to be assessed to pay the costs and expenses thereof, and to be known as the assessment district, are hereby specified as follows, to-wit: Beginning at the intersection of the westerly line of Sunset Cliffs Boulevard with the southerly line of Ladera Street; thence northerly along the westerly line of Sunset Cliffs Boulevard to the northeasterly line of Pueblo Lot 192; thence southeasterly along the northeasterly lines of Pueblo Lots 192 and 191 to a point distant 40 feet easterly from the westerly line of Catalina Boulevard; thence southerly along a line parallel to and distant 40 feet easterly from the westerly line of Catalina Boulevard to an intersection with the easterly prolongation of the southerly line of La Paloma Street; thence westerly along the easterly prolongation of the southerly line of La Paloma Street and along the southerly line of La Paloma Street to the easterly line of Moana Drive; thence southerly along the easterly line of Moana Drive to the northerly line of Varona Street; thence easterly along the northerly line of Varona Street and its easterly prolongation to a point distant 40 feet easterly from the westerly line of Catalina Boulevard; thence southerly along a line parallel to and distant 40 feet easterly from the westerly line of Catalina Boulevard to an intersection with the easterly prolongation of the southerly line of Hill Street; thence westerly along the easterly prolongation of the southerly line of Hill Street and along the southerly line of Hill Street to the northeasterly corner of Lot 1, Block A, Azure Vista; thence southerly along the easterly line of Azure Vista to the southeasterly corner of Lot 4, Block D, Azure Vista; thence westerly along the southerly line of said Lot 4 and along the southerly line of Ladera Street to the point or place of beginning; excepting therefrom all public streets, roads, alleys, avenues and highways. Said Council does hereby order that the entire amount of the costs and expenses of said improvement shall be assessed upon the district above described. That the proposed improvement is hereby referred to the City Engineer of said City, and said City Engineer is hereby directed to make and file, with the Clerk of said Council, a report, in writing, presenting the following: 1. Plans and specifications for the work required in order to make said improvements; 2. An estimate of the cost of said improvement and of the incidental expenses in connection therewith; 3. A diagram showing the district referred to, and also the boundaries and dimensions of the respective subdivisions of the land within said district, each of which subdivisions shall be given a separate number in red ink upon said diagram.

101

4. A proposed assessment of the total amount of the costs and expenses of the proposed improvement upon the several subdivisions of land in said district in proportion to the estimated benefits to be received by such subdivisions, respectively, from said improvement. Said assessment shall refer to such subdivisions upon said diagram by the respective red ink numbers thereof, and shall show the names of the owners, if known, otherwise designating them as unknown. No mistake in the name of the owner of any parcel of land shall af fect the validity of the assessment thereon.

ι;

1

5. BE IT FURTHER RESOLVED, that this Council by virtue of authority vested in it by provisions of "Lighting District Ordinance of 1938" does hereby determine to exercise the right, to the exclusion of all other bidders, to acquire in the name of the City of San

Diego, California, at the sale for any delinquency arising from the non-payment of any assessment which shall be made and levied in these proceedings, any lien which shall accrue, or any property which is required to be sold, under the provisions of said ordinance appertaining to said proceedings, for the non-payment of any such assessment or any delinquency incurred by the non-payment thereof.

6. That the Auditor and Comptroller of the City of San Diego, California, be, and he is hereby designated for the purpose and is hereby directed to attend at any sale of property to be made for any delinquency of any assessment to be made and levied in this proceeding and at such sale he is hereby empowered to bid in and acquire, in the name of the City of San Diego, California, to the exclusion of other bidders, all liens and delinquent property at such delinquent sales.

This proceeding shall be designated as Sunset Cliffs Lighting District Number One Passed and adopted by the said Council of the said City of San Diego, California, this 5th day of July, 1938, by the following vote, to-wit: YEAS-Councilmen: Crandall, Wansley, Housh, Fish, Stannard and Siebert NAYS-Councilmen: None ABSENT-Mayor Benbough

ATTEST: JOHN S. SIEBERT Vice Mayor of the City of San Diego, California J.M.ASHLEY (SEAL) (SEAL) I HEREBY CERTIFY that the above and foregoing resolution was passed by the Council of the said City of San Diego, at the time and by the vote, above stated. J.M.ASHLEY (SEAL) City Clerk of the City of San Diego, California By CLARK M. FOOTE, JR City Clerk of the City of San Diego, California By CLARK M. FOOTE, JR Deputy

RESOLUTION NO. 67810

WHEREAS, for many years the City has been cooperating with the United States Forest Service to the extent of \$120.00 per month for six months in maintaining a lookout on Lyons Peak in order to reduce the fire hazard to both the area draining into Barrett Reservoir and to the Dulzura Conduit, and has likewise for the past three years contributed \$100.00 per month for six months to the Forest Service for the maintenance of the San Diego River Guard in the vicinity of El Capitan Dam in order to reduce the fire hazard to the areas draining into El Capitan Reservoir; and

WHEREAS, it is desirable and necessary to continue said arrangement and contribution for the fiscal year 1938-39; NOW, THEREFORE,

BE IT RESOLVED by the Council of the City of San Diego, as follows:

That the City Manager be, and he is hereby authorized and directed to enter into a cooperative agreement with the United States Forest Service, whereby the City agrees to contribute the sum of \$720.00 during the fiscal year 1938-39 toward the expense of the main tenance of the Lyons Peak fire lookout, and \$600.00 during said fiscal year toward the expense of maintaining the San Diego River Guard, and whereby the United States Forest Service agrees to select, supervise and equip the men for the positions of Lyons Peak Lookout and San Diego River Guard, and to maintain said service during the fire season of said fiscal year.

Presented by: R.W.Flack

Approved as to form by: H.B.DANIEL

CERTIFICATE OF CITY AUDITOR AND COMPTROLLER. I HEREBY CERTIFY that the indebtedness and obligation to be incurred by the contract or agreement authorized by the hereto attached resolution, can be incurred without the violation of any of the provisions of the Charter of the City of San Diego; and I do hereby further certify, in conformity with the requirements of Section 80 of the Charter of the City of San Diego, that sufficient moneys to meet the obligations of said contract are actually in the Treasury, or are anticipated to come into the Treasury, to the credit of the appropriation from which the same are to be drawn, and that the said moneys now actually in the Treasury, together with the moneys anticipated to come into the Treasury, to the credit of said appropriation, are otherwise unencumbered.

Dated July 5, 1938.

G.F. WATERBURY

AMERICANA TOINT O

Auditor and Comptroller of the City of San Diego, California. To be paid out of Series FA-A a/c 246. Limited to \$1320.00. Passed and adopted by the said Council of the said City of San Diego, California this 5th day of July, 1938, by the following vote, to-wit:

YEAS-Councilmen: Crandall, Wansley, Housh, Eish, Stannard and Siebert NAYS-Councilmen: None ABSENT-Mayor Benbough

| | ATTEST: JOHN S. SLEBERT | |
|--------|--|--|
| | Vice Mayor of the City of San Diego, California | |
| | J.M.ASHLEY | |
| (SEAL) | City Clerk of the ^C ity of San Diego, California | |
| | By CLARK M. FOOTE, JR | |
| | Deputy. | |
| | T UPDEDY CEDETEV that the chara and foregoing recolution was needed by the Coun- | |

I HEREBY CERTIFY that the above and foregoing resolution was passed by the Council of the said City of San Diego, at the time and by the vote, above stated. J.M.ASHLEY

(SEAL)

City Clerk of the City of San Diego, California By CLARK M. FOOTE, JR

Deputy.

OTITOTIO

RESOLUTION NO. 67811

BE IT RESOLVED by the Council of the City of San Diego, as follows: That the deed of Anna Hendrickson, executed in favor of the City of San Diego, bearing date March 28, 1938, conveying to said City an easement and right of way for sewer purposes through, along and across the east half of Lots 25 and 26, Block 13, Fifth Street Addition, according to the official map thereof filed in the office of the County Recorder of San Diego County, California, be, and the same is hereby accepted on the conditions therein expressed;

And the City Clerk of said City is hereby authorized and directed to file the said deed of record in the office of the County Recorder of San Diego County, California, together with a certified copy of this resolution.

RESOLUTION NO. 67812

BE IT RESOLVED by the Council of the City of San Diego, as follows: That the deed of Joel I. Shulack and Pearl Shulack, executed in favor of the City of San Diego, bearing date June 22, 1938, conveying to said City an easement and right of way for sewer purposes through, along and across Lot 2, Block 56, City Heights Addition, according to the amended map thereof No. 1007 filed in the office of the County Recorder of San Diego County October 3, 1906, be, and the same is hereby accepted on the conditions therein expressed; And the City Clerk of said City is hereby authorized and directed to file the said deed of record in the office of the County Recorder of San Diego County, California, together with a certified copy of this resolution.

102

RESOLUTION NO. 67813

BE IT RESOLVED by the Council of the City of San Diego, as follows:

That the deed of Mrs. Henrietta Draper, executed in favor of the City of San Diego, bearing date June 22, 1938, conveying to said City an easement and right of way for sewer purposes through, along and across the west half of Lots 22, 23, 24, 25 and 26, Block 13, Fifth Street Addition, according to official map thereof on file in the office of the County Recorder of San Diego County, California, be, and the same is hereby accepted on the conditions therein expressed;

And the City Clerk of said City is hereby authorized and directed to file the said deed of record in the office of the County Recorder of San Diego County, California, together with a certified copy of this resolution.

RESOLUTION NO. 67814

BE IT RESOLVED by the Council of the City of San Diego, as follows:

That the deed of Alfred Ji Balmforth and Rena Balmforth, executed in favor of The City of San Diego, bearing date June 29, 1938, conveying to said City an easement and right of way for sewer purposes through, along and across Lot 26, Block No. 62, Tract or Addition Ocean Beach, according to Map thereof No. 279, filed in the Office of the County Recorder of San Diego County, California, be, and the same is hereby accepted on the conditions therein expressed;

And the City Clerk of said City is hereby authorized and directed to file the said deed of record in the office of the County Recorder of San Diego County, California. together with a certified copy of this resolution.

103

RESOLUTION NO. 67815

BE IT RESOLVED by the Council of the City of San Diego, as follows: That the deed of James E. Restine, executed in favor of the City of San Diego, bearing date June 10, 1938, conveying to said City an easement and right of way for sewer purposes through, along and across Lot 12, Block 60, Park Villas according to Map thereof No. 438, filed in the office of the County Recorder of San Diego County, October 14, 1887, be, and the same is hereby accepted on the conditions therein expressed;

And the City Clerk of said City is hereby authorized and directed to file the said deed of record in the office of the County Recorder of San Diego County, California, together with a certified copy of this Resolution.

RESOLUTION NO. 67816

BE IT RESOLVED by the Council of the City of San Diego, as follows:

That the deed of Urva D. Maxson and Minna D. Stafhorst Maxson, executed in favor of the City of San Diego, bearing date June 29, 1938, conveying to said City an easement and right of way for sewer purposes through, along and across the west half of Lots 27 and 28, Block 13, Fifth Street, Addition, according to Map thereof on file in the office of the County Recorder of San Diego County, California, be, and the same is hereby accepted on the conditions therein expressed;

And the City Clerk of said City is hereby authorized and directed to file the said deed of record in the office of the County Recorder of San Diego County, California, together with a certified copy of this resolution.

RESOLUTION NO. 67817

BE IT RESOLVED by the Council of the City of San Diego, as follows:

That the bid of the Daley Corporation to furnish the City of San Diego with its requirements of asphaltic base; asphaltic wearing surface, San Diego type; sheet asphalt wearing surface; and plant mixed surfacing at prices in accordance with schedule submitted by said Daley Corporation, and this date reported to the Honorable Mayor and City Council by the Purchasing Agent be, and the same is hereby accepted; and the contract for furnish-ing same is hereby awarded to said Daley Corporation.

BE IT FURTHER RESOLVED that the City Manager of the City of San Diego is hereby authorized and instructed to enter into and execute on behalf of the City of San Diego, a contract with said Daley Corporation for furnishing of said asphaltic base; asphaltic wearing surface, San Diego type; sheet asphalt wearing surface; and plant mixed surfacing, pur-suant to the plans and specifications therefor on file in the office of the City Clerk. Approved as to form: H.B.DANIEL.

CERTIFICATE OF CITY AUDITOR AND COMPTROLLER. I HEREBY CERTIFY that the indebtedness and obligation to be incurred by the contract or agreement authorized by the hereto attached resolution, can be incurred without the violation of any of the provisions of the Charter of the City of San Diego; and I do hereby further certify, in conformity with the requirements of Section 80 of the Charter of the City of San Diego, that sufficient moneys to meet the obligations of said contract are actually in the Treasury, or are anticipated to come into the Treasury, to the credit of the appropriation from which the same are to be drawn, and that the said moneys now actually in the Treasury, together with the moneys anti-cipated to come into the Treasury, to the credit of said appropriation, are otherwise unencumbered.

Dated July 5, 1938.

G.F.WATERBURY

Auditor and Comptroller of the City of San Diego, California. To be paid out of Series ON-Account 208 - Street Improvement Fund. Limited to \$12,500.00.

RESOLUTION NO. 67818

BE IT RESOLVED by the Council of the City of San Diego, as follows: That the Purchasing Agent of the City of San Diego be, and he is hereby authorized and directed to advertise for sealed proposals or bids for furnishing the City of San Diego with twenty-five (25) Police Motorcycles, in accordance with Notice to Bidders, Specifications, Bidding Instructions and Requirements, on file in the office of the City Clerk bearing Document No. 308766. Approved as to form: H.B.DANIEL.

RESOLUTION NO. 67819

BE IT RESOLVED by the Council of the City of San Diego, as follows:

That any liability under the bond of Charles F. Atkinson executed by the said Charles F. Atkinson and the Maryland Casualty Company to the City of San Diego, dated July 8, 1937, for any acts of said Charles F. Atkinson in the performance of his duty as Chairman, Board of Administration City Employees Retirement Fund, on and after July 11, 1938, be considered as not covered by the terms of said bond; and that from and after said date of July 11, 1938, said Maryland Casualty Company as surety, be released from future liability for any act committed by the said Charles F. Atkinson subsequent to said date. Approved as to form by: J.H.McKINNEY.

RESOLUTION NO. 67820

BE IT RESOLVED by the Council of the City of San Diego, as follows: That any liability under the bond of Fred W. Sick executed by the said Fred W. Sick and the Glens Falls Indemnity Company, dated April 29, 1938, for any acts of said Fred W. Sick in the performance of his duty as Acting City Clerk, on and after July 1, 1938, be considered as not covered by the terms of said bond; and that from and after said date of July 1, 1938, said Glens Falls Indemnity Company as surety, be released from future liability for any act committed by the said Fred W. Sick subsequent to said date. Approved as to form by: J.H.MCKINNEY.

RESOLUTION NO. 67821

BE IT RESOLVED by the Council of the City of San Diego, as follows: That a majority of the members of the Council be, and they are hereby authorized and empowered to enter into a contract with the San Diego Consolidated Gas & Electric Company for the furnishing of all poles, wires, conduits, lamps, arms, and other appliances, and the electric current for the lighting of the streets, avenues, boulevards, places, drives and ways in the City of San Diego, together with the maintenance of such poles,

n

wires, conduits, lamps, arms and appliances, for a period of one year from and after the lst day of July, 1938, to-wit, to and including the 30th day of June, 1939, for all lights that were installed and burning as of July 1, 1938, for the prices as in said contract specified, and in strict compliance with the terms and conditions of said contract and in accord ance with the specifications contained in Document No. 308288, on file in the office of the City Clerk of said City, and as shown on the plans on file in the office of the City Engineer of said City; which said agreement shall be based upon said specifications contained in Document No. 308288, and schedule of rates of the Railroad Commission, a copy of which is filed in the office of said City Clerk, under Document No. 308735. Approved as to form: H.B.DANIEL.

RESOLUTION NO. 67822

BE IT RESOLVED by the Council of the City of San Diego, as follows: That Assistant City Attorney H.B.Daniel, or such person as may be designated by the City Manager, is hereby authorized to go to San Francisco at City expense, to take the Police Headquarters Plans to the P.W.A.Regional Office.

RESOLUTION NO. 67823

BE IT RESOLVED by the Council of the City of San Diego, as follows: That the petition of the San Diego Unified School District, et al., for closing Wunderlin Avenue, beginning at 65th Street and extending west two hundred feet, be and it is hereby denied.

RESOLUTION NO. 67824

BE IT RESOLVED by the Council of the City of San Diego, as follows:

That the permit, heretofore granted by the Council, to the Seventh Day Adventist Church, by R. Allen Anderson, Box 584, Arlington, California, for holding Bible and health lectures from June 20th to September 10th, 1938, at the northeast corner of Lincoln Avenue and Ohio Street, is hereby changed to cover the time between August 30th and December 19th, 1938.

RESOLUTION NO. 67825

BE IT RESOLVED by the Council of the City of San Diego, as follows:

That, providing the garage will not extend higher than fifteen inches above the existing patio wall, permission is hereby granted to Keith Ferguson, 1301 Park Row, La Jolla, to erect a private garage not closer to Torrey Pines Road than two feet and four inches on the Sly. 69.55 feet of Lot 9, Block 42, La Jolla Park.

That the provisions of Setback Ordinance No. 12321 of the Ordinances of the City of San Diego, California, be and they are hereby suspended, in so far as they relate to the property mentioned above.

RESOLUTION NO. 67826

BE IT RESOLVED by the Council of the City of San Diego, as follows: That the petition of Bert I. Raichart, 3121 Horton Avenue, contained in Document No. 308755, for permission to erect a duplex dwelling in Zone R-1, on Lots E and F, Block 369, Horton's Addition; be and said petition is hereby denied.

RESOLUTION NO. 67827

BE IT RESOLVED by the Council of the City of San Diego, as follows: That the following changes in the 1938-39 budget as originally filed are hereby authorized and approved, as requested by the City Manager under Document No. 308809:-City Clerk's Office, Salaries and Wages, less \$900.00 City Clerk's Office, Maintenance & Support, increase \$900.00 General Appropriations, Governmental Contributory Projects, less \$22,000.00 Police Pension Fund, increase \$1,300.00 Zoological Exhibits in Balboa Park, increase \$1,200.00 Delinquent Taxes, less \$55,000.00 Unexpended Revenue, increase \$32,917.77

RESOLUȚION NO. 67828

BE IT RESOLVED by the Council of the City of San Diego, as follows: That the Bureau of Mines is hereby granted a preferential, non-exclusive use and occupancy permit in Balboa Park, at the location where Police Headquarters were housed during the Exposition.

RESOLUTION NO. 67829

BE IT RESOLVED by the Council of the City of San Diego, as follows:

That the matter of the occupancy of the Federal Building in Balboa Park by W.P.A. Projects, as requested by W.P.A. Special representative, Captain John B. Elliott, is hereby referred to the City Manager with power to act.

RESOLUTION NO. 67830

BE IT RESOLVED by the Council of the City of San Diego, as follows: That the Santa Fe Bus Line is hereby requested to discontinue the use of the roadway at Second Avenue and Broadway for loading and unloading passengers. That the American Bus Line is hereby requested to discontinue the use of the roadway at First Avenue and Broadway for loading and unloading passengers. It is requested that all bus lines arrange for terminals inside private garages, of on parking lots; to avoid congestion in the business district.

RESOLUTION NO. 67831

BE IT RESOLVED by the Council of the City of San Diego, as follows: That the recommendation of a special committee consisting of E.E.Wallace, Edgar F. Hastings and Geo. M. Sears, relative to desirable posting of University Avenue Extension from Fourth Avenue to Goldfinch Street, is hereby referred to the City Attorney for the necessary ordinance, or other papers, to make this recommendation effective.

RESOLUTION NO. 67832

BE IT RESOLVED by the Council of the City of San Diego, as follows: That Document No. 308791, a communication from the Old Town Progressive Business Mens Club regarding a recent accident at Rosecrans Street where it is crossed by the Santa Fe tracks, is hereby referred to the Traffic Commission and the San Diego Safety Council, with the advice of the City Attorney.

RESOLUTION NO. 67833

BE IT RESOLVED by the Council of the City of San Diego, as follows: That the City Manager, the Harbor Commission, and the County Board of Supervisors are advised that the Council views the Ocean Beach fishing pier project as one to receive preference in the allocation of any surplus funds that may become available within the present budget; for use with the cooperation of the County officials and Harbor Commission, un der the best arrangement which may be worked out.

RESOLUTION NO. 67834

BE IT RESOLVED by the Council of the City of San Diego, as follows: That the claim of C.L.Neely, 1910 Kearney Avenue, filed on June 22nd, 1938, against the City of San Diego, in the amount of \$20.00, alleged to be due on account of property damage caused to his automobile in a collision with a car driven by a member of the City Fire Department, is hereby granted.

The City Auditor is hereby authorized and directed to pay C.L.Neely the sum of \$20.00, in full settlement of this claim; from the Small Claims Payment Fund.

RESOLUTION NO. 67835

BE IT RESOLVED by the Council of the City of San Diego, as follows: That a vote of commendation is hereby extended the San Diego Fire Department for the excellent show presented to the public in the Stadium on July 4th; and for having handled the program with such outstanding and complete success.

RESOLUTION NO. 67836

BE IT RESOLVED by the Council of the City of San Diego, as follows: That Change Order No. 1, in connection with the contract for completing the Civic Center Administration Building, is hereby approved. This change order is for Arrangement #1 & 2, So. Wing, as per plan \$245.12

For Arrangement #1 & 2, No. Wing, as per plan

Plus Contractor's Profit of 15%

RESOLUTION NO. 67837

BE IT RESOLVED by the Council of the City of San Diego, as follows: That Change Order No. 2, in connection with the contract for completing the Civic Center Administration Building, is hereby approved.

This change order is for:

Galvanized Duct as per Arrangement Plan

Furring in Place, as per Plan

Plus Contractor's Profit of 15%

| ş | 52.20 |
|---|----------|
| Ę | \$106.60 |
| | \$ 15.99 |
| | 3122.59 |

\$ 54.40

RESOLUTION NO. 67838

Total

BE IT RESOLVED by the Council of the City of San Diego, as follows:

That Change Order No. 3, in connection with the contract for completing the Civic Center Administration Building, is hereby approved.

This change order is for: Handrail Landing to Sub-basement: Install pipe handrail from Sub-Basement to Landing - North stair into sub-basement. Same to conform to specification and design of handrail leading up \$27.00 Plus Contractor's Profit of 15% \$ 4.05

Total

\$31.05

RESOLUTION NO. 67839

BE IT RESOLVED by the Council of the City of San Diego, as follows:

105

\$194.95 \$440.07

66.01 \$506.08

That Change Order No. 4, in connection with the contract for completing the Civic Center Administration Building, is hereby approved. This change order is for:

Changing Stairs & Landings from Cement Finish to Terrazzo, as specified in said Change Order No. 4. \$4,514.44.

RESOLUTION NO. 67840

BE IT RESOLVED by the Council of the City of San Diego, as follows:

That Change Order No. 5, in connection with the contract for completing the Civic Center Administration Building, is hereby approved. This change order is for:

Substituting Philippine Mahogany for Pine Partitions, Doors and Trim, as specified in said Change Order No. 5. \$7,610.10.

RESOLUTION NO. 67841

BE IT RESOLVED by the Council of the City of San Diego, as follows: That Change Order No. 6, in connection with the contract for completing the Civic Center Administration Building, is hereby approved.

This change order is for:

Substituting Accoustical for Hardwall Plaster in Open Corridor Ceilings First Floor. Ceilings of Departmental Spaces in Tower and Side Walls of Office of City Manager; all as specified for Accoustical Plaster. \$1,452.91.

106

RESOLUTION NO. 67842

BE IT RESOLVED by the Council of the City of San Diego, as follows:

That Change Order No. 7, in connection with the contract for completing the Civic Center Administration Building, is hereby approved. This change order is for:

Changing Steel Stud Partitions to Thermax, as specified in said Change Order No. 7. \$1,567.58

Per Credit approved by the Building Committee on June 30, 1938.

I HEREBY CERTIFY that the above and foregoing is a full, true and correct copy of Resolutions Nos. 67801, 67802, 67803, 67804, 67805, 67806, 67807, 67808, 67809, 67810, 67811, 67812, 67813, 67814, 67815, 67816, 67817, 67818, 67819, 67820, 67821, 67822, 67823, 67824, 67825, 67826, 67827, 67828, 67829, 67830, 67831, 67832, 67833, 67834, 67835, 67836, 67837, 67838, 67839, 67840, 67841 and 67842 of the Resolutions of the City of San Diego, California, as passed and adopted by the Council of said City on the 5th day of July, 1938. J.M.ASHLEY

City Clerk of the City of San Diego, California.

By_____ Kelen In Willig____ Deputy.

RESOLUTION NO. 67843

BE IT RESOLVED by the Council of the City of San Diego, as follows:

That the protests against the proposed paving of the Alley in Block 55, University Heights, are hereby sustained, and the proceedings are hereby abandoned; as owners of 52.18% of the area of the district object to the proposed improvement.

> RESOLUTION ORDERING IMPROVEMENT NO. 67844 UNIVERSITY AVENUE LIGHTING DISTRICT NO.3.

RESOLVED by the Council of the City of San Diego, California, that the public in-terest and convenience of said City require that the following improvement be made within a said City, and therefore the said Council hereby orders the said following improvement to be made, to-wit:

The furnishing of electric current for the lighting of the ornamental street lights located on the following streets, in the City of San Diego, California, to-wit: UNIVERSITY AVENUE, between Boundary Street and Euclid Avenue;

34TH STREET, between the westerly prolongation of the north line of University Avenue and the westerly prolongation of the south line of Lot 4, Block 192, Amended Map of City Heights; and

43RD STREET, between the south line of University Avenue and a line parallel to and distant 150 feet south of the south line of University Avenue.

Such furnishing of electric current shall be for a period of one year from and including August 7, 1938, to-wit, to and including August 6, 1939. All of said work shall be done strictly in accordance with the plans and specifi-cations contained in the report of the City Engineer of said City, being document entitled, "Engineer's Report and Assessment for University Avenue Lighting District No. 3", filed May 27, 1938, in the office of the City Clerk of said City. AND BE IT FURTHER RESOLVED that said Council declares, and said Council does here

by declare, that on the 28th day of June, 1938, said Council did by Resolution No: 67767 con-firm the proposed assessment of the total amount of the costs and expenses of said proposed improvement, heretofore made and filed with the Clerk of said Council by the City Engineer of said City, and which said proposed assessment is contained in document entitled, "Engineer's Report and Assessment for University Avenue Lighting District No. 3", on file in the office of said City Clerk; and adopted as a whole the report of said City Engineer, as contained in said document.

AND BE IT FURTHER RESOLVED that the said assessment is hereby levied upon the respective subdivisions of land in the assessment district, more particularly described in said assessment and report, and the diagram attached thereto, and made a part thereof.

That the Clerk of said City of San Diego is hereby directed to transmit to the Treasurer of the said City of San Diego, the diagram and assessment contained in said report of said City Engineer.

Passed and adopted by the said Council of the said City of San Diego, California, this 12th day of July, 1938, by the following vote, to-wit: YEAS-Councilmen: Crandall, Wansley, Housh, Fish, Stannard, Siebert and Mayor Benbough NAYS-Councilmen: None

ABSENT-Councilmen: None

(BEAL)

ATTEST: P.J.BENBOUGH Mayor of the City of San Diego, California. J.M.ASHLEY

City Clerk of the City of San Diego, California By CLARK M. FOOTE, JR Deputy.

I HEREBY CERTIFY that the above and foregoing resolution was passed by the Council of the said City of San Diego, at the time and by the vote above stated. J.M.ASHLEY

(SEAL)

City Clerk of the City of San Diego, California. By CLARK M. FOOTE, JR

Deputy.

RESOLUTION ORDERING WORK NO. 67845 LANDIS STREET

RESOLVED, by the Council of the City of San Diego, California, that the public interest and convenience require the work hereinafter described to be done, and therefore the said Council hereby orders the following work to be done and improvement to be made in said City, to-wit:

All the street work described in Resolution of Intention No. 67681, adopted by the Council on June 7, 1938, and on file in the office of the City Clerk of said City for the grading, and paving of LANDIS STREET, in the City of San Diego, California, within the limits and as particularly described in said Resolution of Intention.

For a particular description of the work reference is hereby made to said Resolution of Intention.

The costs and expenses of said work and improvement are to be assessed upon the district which is more particularly described in said Resolution of Intention.

The said Council determined that serial bonds extending over a period ending nine years from the second day of January next succeeding the fifteenth day of the next October following their date, bearing interest at the rate of six per cent per annum, shall be

issued to represent assessments of twenty-five dollars or more for the expenses of said work and improvement, as provided by the Improvement Act of 1911, and amendments thereto. For further particulars, reference is hereby made to said Resolution of Intention. The City Clerk of said City is hereby directed to post conspicuously for five (5) days, on or near the Council chamber door of the said Council, in the manner and form required by law, a notice, with specifications, together with a copy of the prevailing wage adopted by Resolution No. 67649, adopted on the 31st day of May, 1938, all of which is more particularly set forth in the Resolution of Intention, inviting sealed proposals or bids for doing the work ordered; and said Clerk is hereby directed to publish twice in the San Diego Sun a daily newspaper published and circulated in said City, and hereby designated for that purpose by said Council a notice inviting such proposals for doing the said work, and referring to the specifications and prevailing wage schedule posted or on file. Passed and adopted by the said Council of the said City of San Diego, California, this 12th day of July, 1938, by the following vote, to-wit: YEAS-Councilmen: Crandall, Wansley, Housh, Fish, Stannard, Siebert and Mayor Benbough NAYS-Councilmen: None ABSENT-Councilmen: None ATTEST: P.J.BENBOUGH Mayor of the City of San Diego, California. J.M.ASHLEY (SEAL) City Clerk of the City of San Diego, California By CLARK M. FOOTE, JR Deputy. I HEREBY CERTIFY that the above and foregoing resolution was passed by the Council of the said City of San Diego, at the time and by the vote, above stated. J.M.ASHLEY City Clerk of the City of San Diego, California (SEAL) By CLARK M. FOOTE, JR Deputy. R E S O L U T I O N NO. 67846RESOLUTION DIRECTING THE ASSESSMENT TO BE MADE AND SIGNED BY THE CITY ENGINEER - LANDIS STREET. WHEREAS, The Council of the City of San Diego, did on the 7th day of June, 1938, pass Resolution of Intention No. 67681, ordering certain work and improvements to be made in pursuance of proceedings taken under the "Improvement Act of 1911" and which are describ ed in said Resolution of Intention, reference to said Resolution being hereby expressly made for further particulars; and WHEREAS, said Council desires that the assessment hereafter to be made in the proceeding shall be made and signed by the City Engineer; NOW, THEREFORE, BE IT RESOLVED by the Council of the City of San Diego, as follows: That the assessment hereafter to be made, covering cost and expenses of the work to be done and improvement to be made, as described in said Resolution of Intention No. 67681, shall be made and signed by the City Engineer instead of by the Superintendent of Streets of said City. Passed and adopted by the said Council of the said City of San Diego, California, this 12th day of July, 1938, by the following vote, to-wit: YEAS-Councilmen: Crandall, Wansley, Housh, Fish, Stannard, Siebert and Mayor Benbough NAYS-Councilmen: None ABSENT-Councilmen: None ATTEST: P.J.BENBOUGH Mayor of the City of San Diego, California J.M. ASHLEY City Clerk of the City of San Diego, California (SEAL) By CLARK. M. FOOTE, JR Deputy. I HEREBY CERTIFY that the above and for egoing resolution was passed by the Council of the said City of San Diego, at the time and by the vote, above stated. J.M.ASHLEY City Clerk of the City of San Diego, California (SEAL) By CLARK M. FOOTE, JR Deputy. RESOLUTION NO. 67847 RESOLUTION DIRECTING THE WORK TO BE DONE UNDER DIRECTION OF THE CITY ENGINEER - LANDIS STREET. WHEREAS, the Council of the City of San Diego did, on the 7th day of June, 1938, pass its Resolution of Intention No. 67681 to order certain work to be done and improvement to be made in a portion of LANDIS STREET, which Resolution of Intention is hereby expressly

107

referred to for further particulars, and said Council did thereafter on the 12th day of July, 1938 duly pass its Resolution Ordering Work No. 67845, ordering said work to be done and said improvement to be made in said Landis Street, which said Resolution Ordering Work is also hereby referred to for further particulars; and

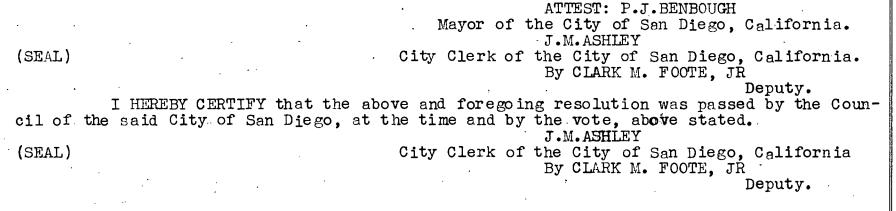
WHEREAS, said Council desires that said work be done under the direction of the City Engineer of said City; NOW, THEREFORE,

BE IT RESOLVED by the Council of the City of San Diego, as follows:

{

That said Council does hereby direct that the aforesaid work shall be done under the direction of the City Engineer of said City, and the materials used shall comply with said specifications and be to the satisfaction of said City Engineer, instead of the Superintendent of Streets of said City.

Passed and adopted by the said Council of the said City of San Diego, California, this 12th day of July, 1938, by the following vote, to-wit: YEAS-Councilmen: Crandall, Wansley, Housh, Fish, Stannard, Siebert and Mayor Benbough NAYS-Councilmen: None ABSENT-Councilmen: None



RESOLUTION ORDERING WORK NO. 67848

NORTH AND SOUTH ALLEY IN BLOCK 109, UNIVERSITY HEIGHTS

RESOLVED, by the Council of the City of San Diego, California, that the public interest and convenience require the work hereinafter described to be done, and therefore the said Council hereby orders the following work to be done and improvement to be made in said City, to-wit:

All the street work and improvement described in Resolution of Intention No. 67683, adopted by the Council on June 7, 1938, and on file in the office of the City Clerk of said City for the grading, paving and otherwise improving of the NORTH AND SOUTH ALLEY IN BLOCK 109, UNIVERSITY HEIGHTS, in the City of San Diego, California, within the limits and as particularly described in said Resolution of Intention.

For a particular description of the work reference is hereby made to said Resolution of Intention.

The costs and expenses of said work and improvement are to be assessed upon the district which is more particularly described in said Resolution of Intention.

The said Council determined that serial bonds extending over a period ending nine years from the second day of January next succeeding the fifteenth day of the next October following their date, bearing interest at the rate of six per cent per annum, shall be issued to represent assessments of twenty-five dollars or more for the expenses of said work and improvement, as provided by the Improvement Act of 1911, and amendments thereto.

For further particulars, reference is hereby made to said Resolution of Intention.

The City Clerk of said City is hereby directed to post conspicuously for five (5) days, on or near the Council chamber door of the said Council, in the manner and form required by law, a notice, with specifications, together with a copy of the prevailing wage adopted by Resolution No. 67650, adopted on the 31st day of May, 1938, all of which is more particularly set forth in the Resolution of Intention, inviting sealed proposals or bids for doing the work ordered; and said Clerk is hereby directed to publish twice in the SAN DIEGO SUN a daily newspaper published and circulated in said City, and hereby designated for that purpose by said Council a notice inviting such proposals for doing the said work, and referring to the specifications and prevailing wage schedule posted or on file.

Passed and adopted by the said Council of the said City of San Diego, California, this 12th day of July, 1938, by the following vote, to-wit: YEAS-Councilmen: Crandall, Wansley, Housh, Fish, Stannard, Siebert and Mayor Benbough

NAYS-Councilmen: None ABSENT-Councilmen: None

ATTEST: P.J.BENBOUGH

Mayor of the City of San Diego, California. J.M.ASHLEY

(SEAL)

108

City Clerk of the City of San Diego, California By CLARK M. FOOTE, JR

Deputy.

I HEREBY CERTIFY that the above and foregoing resolution was passed by the Council of the said City of San Diego, at the time and by the vote, above stated.

(SEAL)

J.M.ASHLEY City Clerk of the City of San Diego, California By CLARK M. FOOTE, JR

Deputy.

RESOLUTION NO. 67849

RESOLUTION DIRECTING THE ASSESSMENT TO BE MADE AND SIGNED BY THE CITY ENGINEER - NORTH AND SOUTH ALLEY IN BLOCK 109, UNIVERSITY HEIGHTS.

WHEREAS, the Council of the City of San Diego, did on the 7th day of June, 1938, pass Resolution of Intention No. 67683, ordering certain work and improvements to be made in pursuance of proceedings taken under the "Improvement Act of 1911" and which are described in said Resolution of Intention, reference to said Resolution being hereby expressly made for further particulars; and

WHEREAS, said Council desires that the assessment hereafter to be made in the proceeding shall be made and signed by the City Engineer; NOW, THEREFORE,

BE IT RESOLVED by the Council of the City of San Diego, as follows:

That the assessment hereafter to be made, covering cost and expenses of the work to be done and improvement to be made, as described in said Resolution of Intention No. 67683, shall be made and signed by the City Engineer instead of by the Superintendent of Streets of said City.

Passed and adopted by the said Council of the said City of San Diego, California, this 12th day of July, 1938, by the following vote, to-wit: YEAS-Councilmen: Crandall, Wansley, Housh, Fish, Stannard, Siebert and Mayor Benbough NAYS-Councilmen: None

ABSENT-Councilmen: None

ATTEST: P.J.BENBOUGH

| (SEAL) Mayor of the City of San Diego, California J.M.ASHLEY |
|---|
| City Clerk of the City of San Diego, California By CLARK M. FOOTE, JR |
| Deputy. |
| I HEREBY CERTIFY that the above and foregoing resolution was passed by the Coun- |
| cil of the said City of San Diego, at the time and by the vote, above stated. J.M.ASHLEY |
| (SEAL) City Clerk of the City of San Diego, California By CLARK M. FOOTE, JR |
| Deputy. |
| |
| |
| RESOLUTION NO. 67850 |
| RESOLUTION DIRECTING THE WORK TO BE DONE UNDER THE DIR- |
| ECTION OF THE CITY ENGINEER - NORTH AND SOUTH ALLEY IN |
| BLOCK 109, UNIVERSITY HEIGHTS. |
| WHEREAS, the Council of the City of San Diego did, on the 7th day of June, 1938, |
| pass its Resolution of Intention No. 67683 to order certain work to be done and improvement |
| to be made in the North and South Alley in Block 109, University Heights, which Resolution of Intention is hereby expressly referred to for further particulars, and said Council did |
| thereafter on the 12th day of July, 1938, duly pass its Resolution Ordering Work No. 67848, |
| ordering said work to be done and said improvement to be made in said North and South Alley |
| in Block 109, University Heights, which said Resolution Ordering Work is also hereby referred |
| to for further particulars; and |
| WHEREAS, said Council desires that said work be done under the direction of the |
| City Engineer of said City; NOW, THEREFORE, |
| or by Engineer of Salt of by, the found of the fity of San Diam on follows: |

BE IT RESOLVED by the Council of the City of San Diego, as follows:

That said Council does hereby direct that the aforesaid work shall be done under the direction of the City Engineer of said City, and the materials used shall comply with said specifications and to be to the satisfaction of said City Engineer, instead of the Superintendent of Streets of said City. Passed and adopted by the said Council of the said City of San Diego, California, this 12th day of July, 1938, by the following vote, to-wit: YEAS-Councilmen: Crandall, Wansley, Housh, Fish, Stannard, Siebert and Mayor Benbough NAYS-Councilmen: None ABSENT-Councilmen: None ATTEST: P.J.BENBOUGH Mayor of the City of San Diego, California. J.M.ASHLEY City Clerk of the City of San Diego, California (SEAL) · By CLARK M. FOOTE, JR Deputy. I HEREBY CERTIFY that the above and foregoing resolution was passed by the Council of the said City of San Diego, at the time and by the vote, above stated. J.M.ASHLEY (SEAL) City Clerk of the City of San Diego, California By CLARK M. FOOTE, JR Deputy. RESOLUTION ORDERING WORK NO. 67851 ALLEY IN BLOCK 145, UNIVERSITY HEIGHTS. RESOLVED, by the Council of the City of San Diego, California, that the public interest and convenience require the work hereinafter described to be done, and therefore the said Council hereby orders the following work to be done and improvement to be made in said City, to-wit: All the street work and improvement described in Resolution of Intention No. 67685, adopted by the Council on June 7, 1938, and on file in the office of the City Clerk of said City for the grading, paving and otherwise improving of the ALLEY IN BLOCK 145, UNIVERSITY HEIGHTS, in the City of San Diego, California, within the limits and as particularly described in said Resolution of Intention. For a particular description of the work reference is hereby made to said Resolution of Intention. The costs and expenses of said work and improvement are to be assessed upon the district which is more particularly described in said Resolution of Intention. The said Council determined that serial bonds extending over a period ending nine years from the second day of January next succeeding the fifteenth day of the next October following their date, bearing interest at the rate of six per cent per annum, shall be issued to represent assessments of twenty-five dollars or more for the expenses of said work and improvement, as provided by the Improvement Act of 1911, and amendments thereto. For further particulars, reference is hereby made to said Resolution of Intention. The City Clerk of said City is hereby directed to post conspicuously for five (5) days, on or near the Council chamber door of the said Council, in the manner and form required by law, a notice, with specifications, together with a copy of the prevailing wage adopted by Resolution No. 67651, adopted on the 31st day of May, 1938, all of which is more particularly set forth in the Resolution of Intention, inviting sealed proposals or bids for doing the work ordered; and said Clerk is hereby directed to publish twice in the San Diego Sun, a daily newspaper published and circulated in said City, and hereby designated for that purpose by said Council a notice inviting such proposals for doing the said work, and referring to the specifications and prevailing wage schedule posted or on file. Passed and adopted by the said Council of the said City of San Diego, California, this 12th day of July, 1938, by the following vote, to-wit: YEAS-Councilmen: Crandall, Wansley, Housh, Fish, Stannard, Siebert and Mayor Benbough NAYS-Councilmen: None ABSENT-Councilmen: None ATTEST: P.J.BENBOUGH Mayor of the City of San Diego, California J.M.ASHLEY (SEAL) City Clerk of the City of San Diego, California By CLARK M. FOOTE, JR Deputy. I HEREBY CERTIFY that the above and foregoing resolution was passed by the Council of the said City of San Diego, at the time and by the vote, above stated. J.M.ASHLEY (SEAL) City Clerk of the City of San Diego, California

By CLARK M. FOOTE, JR

Deputy.

109

RESOLUTION NO. 67852

RESOLUTION DIRECTING THE ASSESSMENT TO BE MADE AND

· SIGNED BY THE CITY ENGINEER - ALLEY IN BLOCK 145,

UNIVERSITY HEIGHTS.

WHEREAS, the Council of the City of San Diego, did on the 7th day of June, 1938, pass Resolution of Intention No. 67685, ordering certain work and improvements to be made in pursuance of proceedings taken under the "Improvement Act of 1911" and which are described in said Resolution of Intention, reference to said Resolution being hereby expressly made for further particulars; and

WHEREAS, said Council desires that the assessment hereafter to be made in the proceeding shall be made and signed by the City Engineer; NOW, THEREFORE, BE IT RESOLVED, by the Council of the City of San Diego, as follows:

That the assessment hereafter to be made, covering cost and expenses of the work to be done and improvement to be made, as described in said Resolution of Intention No. 67685, shall be made and signed by the City Engineer instead of by the Superintendent of Streets of said City.

Passed and adopted by the said Council of the said City of San Diego, California, this 12th day of July, 1938, by the following vote, to-wit: YEAS-Councilmen: Crandall, Wansley, Housh, Fish, Stannard, Siebert and Mayor Benbough NAYS-Councilmen: None ABSENT-Councilmen: None

> ATTEST: P.J.BENBOUGH Mayor of the City of San Diego, California J.M.ASHLEY City Clerk of the City of San Diego, California By CLARK M. FOOTE, JR Deputy.

(SEAL)

110I HEREBY CERTIFY that the above and foregoing resolution was passed by the Council of the said City of San Diego, at the time and by the vote, above stated. J.M.ASHLEY City Clerk of the City of San Diego; California. (SEAL) By CLARK M. FOOTE, JR Deputy. RESOLUTION NO. 67853 RESOLUTION DIRECTING THE WORK TO BE DONE UNDER THE DIRECTION OF THE CITY ENGINEER - ALLEY IN BLOCK 145, UNIVERSITY HEIGHTS. WHEREAS, the Council of the City of San Diego did, on the 7th day of June, 1938, pass its Resolution of Intention No. 67685 to order certain work to be done and improvement to be made in the ALLEY IN BLOCK 145, UNIVERSITY HEIGHTS, which Resolution of Intention is hereby expressly referred to for further particulars, and said Council did thereafter on the 12th day of July, 1938, duly pass its Resolution Ordering Work No. 67851, ordering said work to be done and said improvement to be made in said Alley in Block 145, University Heights, which said Resolution Ordering Work is also hereby referred to for further particulars; and WHEREAS, said Council desires that said work be done under the direction of the City Engineer of said City; NOW, THEREFORE, BE IT RESOLVED by the Council of the City of San Diego, as follows: That said Council does hereby direct that the aforesaid work shall be done under the direction of the City Engineer of said City, and the materials used shall comply with said specifications and be to the satisfaction of said City Engineer, instead of the Superintendent of Streets of said City. Passed and adopted by the said Council of the said City of San Diego, California, this 12th day of July, 1938, by the following vote, to-wit: YEAS-Councilmen: Crandall, Wansley, Housh, Fish, Stannard, Siebert and Mayor Benbough NAYS-Councilmen: None ABSENT-Councilmen: None ATTEST: P.J.BENBOUGH Mayor of the City of San Diego, California. J.M.ASHLEY (SEAL) City Clerk of the City of San Diego, California By CLARK M. FOOTE, JR Deputy.

I HEREBY CERTIFY that the above and foregoing resolution was passed by the Council of the said City of San Diego, at the time and by the vote, above stated. J.M.ASHLEY

> City Clerk of the City of San Diego, California By CLARK M. FOOTE, JR

> > Deputy.

(SEAL)

RESOLUTION NO. 67854

ALLEY IN BLOCK 8, CITY HEIGHTS ANNEX NO. 2.

BE IT RESOLVED by the Council of the City of San Diego, as follows:

That the plans, drawings, typical cross-sections, profiles and specifications for the grading, paving and otherwise improving of the ALLEY IN BLOCK 8, CITY HEIGHTS ANNEX NO. 2, in said City, as prepared by the City Engineer of the City of San Diego and filed in the office of the City Clerk of said City on May 28, 1938; under Document No. 308243, be, and the same are hereby approved and adopted as the official plans, drawings, typical cross-sections, profiles and specifications for said work and improvement.

BE IT FURTHER RESOLVED that that certain Plat No. 1713, showing the exterior boundaries of the district to be included in the assessment for the work and improvement upon the said alley hereinabove mentioned, be, and the same is hereby approved; and the City Clerk of said City is hereby directed to file said plat in the office of the City Engineer of said City.

RESOLUTION OF INTENTION NO. 67855

ALLEY IN BLOCK 8, CITY HEIGHTS ANNEX NO.2 RESOLVED that it is the intention of the Council of the City of San Diego, California, to order the following work to be done and improvement to be made in said City, towit:

That the ALLEY IN BLOCK 8, CITY HEIGHTS ANNEX NO. 2, in said City, between the south line of Dwight Street and the north line of Myrtle Avenue, be graded, and the subgrade prepared and paved with a Portland cement concrete pavement; and that a cast iron water main, connections, fittings and appurtenances; copper service connections and appur-

tenances; cement concrete sewer laterals and appurtenances, be constructed therein.

All of the said work hereinbefore generally described shall be constructed in the manner, at the locations, within the limits, of the materials, and of the dimensions as shown upon and in accordance with the plans, profiles, drawings, typical cross-sections and specifications therefor contained in Document No. 308243, on file in the office of the City Clerk of said City, and copies of which are on file in the office of the City Engineer of said City, and by this reference thereto all said plans, profiles, drawings, typical crosssections and specifications are made a part hereof.

The said Council hereby determines and declares that serial bonds shall be issued to represent each assessment of twenty-five dollars or more remaining unpaid after the full expiration of thirty days from the date of the warrant, to represent the expenses of said work and improvement. Said serial bonds shall extend over a period ending nine years from the second day of January next succeeding the fifteenth day of the next October following their date, and an even annual proportion of the principal sum thereof shall be payable by coupon on the second day of January every year after the fifteenth day of the next October following their date until the whole is paid. Said bonds shall bear interest at the rate of six per cent per annum, interest payable semi-annually by coupon, on all sums unpaid until the whole of said principal and interest are paid. Said bonds shall be issued and the principal and interest thereof shall be paid under and in pursuance of the Improvement Act of 1911, and amendments thereto.

That the contemplated work and improvement hereinbefore mentioned is in the opinion of said Council of more than local and ordinary public benefit, and the expenses of such work and improvement are made chargeable upon the district hereinafter described, and said Council does hereby declare said district to be the district benefited by said work and improvement, and to be assessed to pay the costs and expenses thereof. Said district is described as follows, to-wit: All that real property in the said City of San Diego included within the exterior boundary lines of said district, as shown upon that certain plat No. 1713, indicating the exterior boundary lines of such district, which plat, approved by the

Council, is on file in the office of the City Engineer of said City; excepting therefrom all public streets, roads, alleys, avenues and highways. Reference is hereby made to said plat for a particular description of such district.

The Council in accordance with the provisions of Art. XII of the Charter of said City, have ascertained and declared by the adoption of Resolution No. 67686, adopted on the 7th day of June, 1938, that the prevailing rate of per diem wages paid by private employers in the said City of San Diego, for the same quality of service for a day of eight (8) hours for each craft, labor, type of workman or mechanic needed to execute said work, is as follows:

| IOF each | crait, labor, type of workman or mechanic | Per 8 hour day | Per hour |
|-----------------------|---|-------------------------|-------------------|
| v | Asphalt raker | \$ 5.00 | \$ 0.625 |
| | Asphalt spreader | 5.00 | 0.625 |
| | Auto mechanic | 6.00 | 0.75 |
| · · | Backfill machine operator | 6.00 | 0.75 |
| | Blacksmith | 6.00 | 0.75 |
| | Blademan | 6.00 | 0.75 |
| | Bricklayer | 12.00 | 1.50 |
| · . | Bricklayer tender | 7.7. 00 | 0.875 |
| | Bulldozer operator | 6.00 | 0.75 |
| | Bulldozer operator over 50 HP | 10.00 | 1.25 |
| | Carpenter | 8.00 | 1.00 |
| | Caulker | 6.00 | 0.75 |
| | Cement finisher | 10.00 | 1.25 |
| | Clerk | 6.00 | 0.75 |
| | Compressor operator | 10.00 | 1.25 |
| | Concrete mixerman | 10.00 | 1.25 |
| | Concrete spreader | 5.00 | 0.625 |
| | Concrete tamper | . 5.00 | 0.625 |
| | Crane Operator | 9.00 | 1.125 |
| • | | 7.00 | 0.875 |
| | Driller Drill sherrorer | 6.00 | 0.75 |
| | Drill sharpener | 10.00 | 1.25 |
| | Electrician | 10.00 | 1.25 |
| | Engineer, hoisting | | |
| | Engineer, asphalt plant | 10.00 | 1.25 |
| | Finish machine operator | 6.00 | 0.75 |
| | Form setter | 6.00 | 0.75 |
| | Jackhammer man | 7.00 | 0.875 |
| | Kettleman, asphalt or lead | 6.00 | 0.75 |
| | Laborer, common | 5.00 | 0.625 |
| | Materialman | 6.00 | 0.75 |
| | Pipelayer | 6.00 | 0.75 |
| | Plumber | 10.00 | 1.25 |
| 4 | Powderman | 6.00 | 0.75 |
| | Pumpman | 6.00 | 0.75 |
| | Reinforcing steel worker | 9.00 | 1.125 |
| | Road grader operator | 6.00 | 0.75 |
| | Roller operator | 10.00 | 1.25 |
| | Shovel operator; 1 yard and over | 10.00 | 1.25 |
| | Shovel operator, less than 1 yard | 8.00 | 1.00 |
| | Shovel fireman and watchman | 7.00 | 0.875 |
| | Shovel oiler | 6.00 | . 0.75 |
| | Teamster | 5.00 | 0.625 |
| | Tractor operator, over 50 HP | 10.00 | 1.25 |
| | Tractor operator, 50 HP and under | 6.00 | 0.75 |
| | Timekeeper | 6.00 | 0.75 |
| | Trenching machine operator | 10.00 | 1.25 |
| | Truck driver, 15,500 lbs and under | 5.44 | 0.68 |
| | Truck driver, over 15,500 lbs | 6.00 | 0.75 |
| | Watchman | 5.00 | 0.625 |
| | | 11.00 | 1.375 |
| | Welder | 8.00 | 1.00 |
| | Skilled labor not above listed Legal holidays, including Sundays and Satu | | |
| and other | overtime when permitted by law, to be pain NOTICE IS HEREBY GIVEN, that on Tuesday, | d for at the rate of t | ime and one half. |
| | .M., in the Council Chamber of the City Ha | all of said The City of | San Diego, any |
| ord oll ~ | ersons having any objections to the propos | and work or improvement | to the grade at |
| anu all p | d work is to be done, or to the extent of | the district to be ass | essed to nev the |
| which sal | expenses of said proposed work or improve | ament may annear hefor | e said Council |
| costs and | cause why said proposed improvement should | not be corried out in | ecordence with |
| and show this Reso | | Into be carried out In | |

this Resolution. That the Clerk of said City be, and he is hereby directed to cause this Resolution of Intention to be published twice in the San Diego Sun, a daily newspaper published and

circulated in said City, and hereby designated for that purpose by the Council.

That the City Engineer of said City shall, after the adoption of this Resolution of Intention, cause to be conspicuously posted along the line of said contemplated work or improvement, at not more than three hundred feet in distance apart, but not less than three in all, notices of the passage of this Resolution of Intention, and when the work to be done is only upon an entire crossing or intersection, or any part thereof, he shall cause such notices to be conspicuously posted in front of each quarter block or irregular block liable to be assessed, and when the work is chargeable upon a district, he shall cause such notices to be conspicuously posted upon all open streets within such district at not more than three hundred feet in distance apart on each street so posted; all in the time, form and manner required by law; and thereupon said City Engineer shall cause to be filed in the office of the City Clerk of said City, an affidavit showing the posting of said notices of improvement. The Council does not deem it advisable that the Clerk mail copies of the notice of improvement to owners or reputed owners, and he is not required to mail the same. All of the herein proposed work shall be done in pursuance of an Act of the Legis lature of the State of California, designated as the "Improvement Act of 1911," approved

April 7, 1911, and amendments thereto.

Passed and adopted by the said Council of the said City of San Diego, California, this 12th day of July, 1938, by the following vote, to-wit: YEAS-Councilmen: Crandall, Wansley, Housh, Fish, Stannard, Siebert and Mayor Benbough NAYS-Councilmen: None

ABSENT-Councilmen: None

(SEAL)

ATTEST: P.J.BENBOUGH

Mayor of the City of San Diego, California. J.M.ASHLEY

City Clerk of the City of San Diego, California By CLARK M. FOOTE, JR

Deputy.

I HEREBY CERTIFY that the above and foregoing resolution was passed by the Council of the said City of San Diego, at the time and by the vote, above stated. J.M.ASHLEY

(SEAL)

112

City Clerk of the City of San Diego, California. By CLARK M. FOOTE, JR

Deputy.

RESOLUTION OF INTENTION NO. 67856 ROBINSON AVENUE

BE IT RESOLVED, by the Council of the City of San Diego, that the public interest and convenience of said City require the closing up of a portion of the street hereinafter mentioned; and

BE IT FURTHER RESOLVED, that it is the intention of said Council to order the closing of that portion of ROBINSON AVENUE bounded and described as follows:

Beginning at the intersection of the northerly line of said Robinson Avenue with the west line of Tenth Avenue; thence north along the west line of said Tenth Avenue a distance of 0.30 feet to a point on a curve concaved northerly having a radius of 470.00 feet, the radial line of which makes an angle of 1° 15' 53" to the right from said west line of Tenth Avenue from said point of curve; thence westerly along the arc of said curve through a central angle of 5° 01' 51" a distance of 41.27 feet to an intersection with the northeasterly line of said Robinson Avenue, said point being the true point of beginning; thence continuing westerly along the arc of said curve through a central angle of 7° 16' 37" a distance of 59.69 feet to a point on the southerly prolongation of the east line of Oneida Place distant thereon 9.05 feet southerly from the northerly line of said Robinson Avenue; thence north along the southerly prolongation of the east line of said Oneida Place to the northerly line of said Robinson Avenue; thence easterly and southeasterly along the northerly and northeasterly line of said Robinson Avenue to the true point of beginning.

That it is not deemed necessary that any land be taken therefor. That the exterior boundaries of the district of lands in said City to be affected by said work and improvement, and to be assessed to pay the damages, costs and expenses thereof, are described as follows:

Beginning at a point on the west line of Tenth Avenue distant thereon 80.00 feet southerly from the northeasterly corner of Lot 3, Block 4, La Canyada Villa Tract according to the map thereof No. 1005, on file in the office of the County Recorder of San Diego County, California; thence west parallel to the north line of said Lot 3 to the southerly prolongation of the east line of Oneida Place; thence north along the southerly prolongation of the east line of said Oneida Place and the east line thereof to the northwesterly corner of said Lot 3; thence east along the north line of said Lot 3 to the northeasterly corner thereof, said point being on the west line of said Tenth Avenue; thence south along the west line of said Tenth Avenue to the point of beginning; excepting therefrom all public streets, roads, alleys, avenues and highways.

That THE SAN DIEGO SUN, a daily newspaper published and circulated, and of general circulation, in the said City of San Diego, be, and it is hereby designated as the newspaper in which the Director of Public Works of said City shall cause to be published, in the manner and form required by law, notice of the passage of this Resolution of Intention, and the said Director of Public Works is hereby directed to cause notices of the passage of this resolution to be posted in the manner and form required by law, and to cause a notice similar in substance to be published in said newspaper for a period of ten days in the manner required by law.

Passed and adopted by the said Council of the said City of San Diego, California, this 12th day of July, 1938, by the following vote, to-wit: YEAS-Councilmen: Crandall, Wansley, Housh, Fish, Stannard, Siebert and Mayor Benbough NAYS-Councilmen: None ABSENT-Councilmen: None

ATTEST: P.J.BENBOUGH

Mayor of the City of San Diego, California J.M.ASHLEY

(SEAL)

(SEAL)

City Clerk of the City of San Diego, California By CLARK M. FOOTE, JR

Deputy.

I HEREBY CERTIFY that the above and foregoing resolution was passed by the Council of the said City of San Diego, at the time and by the vote, above stated.

J.M.ASHLEY

City Clerk of the City of San Diego, California By CLARK M. FOOTE, JR

Deputy.

RESOLUTION NO. 67857

WHEREAS, the Council of the City of San Diego proposes to adopt a resolution of

intention under the Improvement Act of 1911, Stat. 1911, p. 730, and amendments thereto, for the grading, paving and otherwise improving of SORIA DRIVE, in the City of San Diego, California, between the westerly line of College Avenue and the southerly line of Arosa Street; and

WHEREAS, the Council of the City of San Diego, pursuant to the authority vested in them by the provisions of the Improvement Act of 1911, and amendments thereto, will invite sealed proposals or bids for doing all of the work hereinbefore described, within said above described limits; NOW, THEREFORE,

BE IT RESOLVED by the Council of the City of San Diego, as follows:

That in connection with said work and in accordance with the provisions of Art. XII of the Charter of the City of San Diego, this Council does hereby ascertain and declare that the prevailing rate of per diem wages paid by private employers in the City of San Diego for the same quality of service for a day of eight (8) hours for each craft, laborer, type of workman or mechanic needed to execute said work is as follows:

| | Per 8 hour day | Per hour |
|-------------------------------|----------------|----------|
| Asphalt raker | \$ 5.00 | \$ 0.625 |
| Asphalt spreader | 5.00 | 0.625 |
| Auto mechanic | 6.00 | 0.75 |
| Backfill machine operator | 6.00 | 0.75 |
| Blacksmith | | 0.75 |
| Blademan | 6.00 | 0.75 |
| Bricklayer | 12.00 | 1.50 |
| Bricklayer tender | 7.00 | 0.875 |
| Bulldozer operator | 6.00 | 0.75 |
| Bulldozer operator over 50 HP | 10.00 | 1.25 |
| Carpenter | 8.00 | 1.00 |
| Caulker | 6.00 | 0.75 |
| Cement finisher | 10.00 | . 1.25 |
| Clerk | 6.00 | 0.75 |

113

| an a | Compressor operator | 10.00 | 1.25 |
|--|---|-------------------------|-------------------------|
| | Concrete mixerman | 10.00 | 1.25 |
| | Concrete spreader | 5.00 | 0.625 |
| | Concrete tamper | 5.00 | 0.625 |
| | Crane operator | 9.00 | 1.125 |
| | Driller | 7.00 | 0.875 |
| | Drill sharpener | 6.00 | 0.75 |
| | Electrician | 10.00 | 1.25 |
| | Engineer, hoisting | 10.00 | 1.25 |
| | Engineer, asphalt plant | 10.00 | 1.25 |
| | Finish machine operator | 6.00 | 0.75 |
| | Form setter | 6.00 | 0.75 |
| | Jackhammer man | 7.00 | 0.875 |
| | Kettleman, asphalt or lead | 6.00 | 0.75 |
| | Laborer, common | 5.00 | 0.625 |
| | Materialman | 6.00 | 0.75 |
| | Pipelayer | 6.00 | 0.75 |
| | Plumber | 10.00 | 1.25 |
| | Powderman | 6.00 | 0.75 |
| | Pumpman | 6.00 | 0.75 |
| | Reinforcing steel worker | 9.00 | 1.125 |
| | Road grader operator | · 6.00 | 0.75 |
| | Roller operator | 10.00 | 1.25 |
| | Shovel operator, 1 yard and over | 10.00 | 1.25 |
| | Shovel operator, less than 1 yard | 8.00 | 1.00 |
| | Shovel fireman and watchman | 7.00 | 0.875 |
| | Shovel oiler | 6.00 | 0.75 |
| | Teamster . | 5.00 | 0.625 |
| | Tractor operator, over 50 HP | 10.00 | 1:25 |
| | Tractor operator, 50 HP and under | 6.00 | 0.75 |
| • | Timekeeper | 6.00 | 0.75 |
| | Trenching machine operator | 10.00 | 1.25 |
| | Truck driver, 15,500 lbs and under | 5.44 | 0.68 |
| · · | Truck driver, over 15,500 lbs | 6.00 | 0.75 |
| | Watchman | 5.00 | 0.625 |
| | Welder | 11.00 | 1.375 |
| | Skilled labor not above listed | 8.00 | 1.00 |
| | Legal holidays, including Sundays and | | |
| and other | overtime when permitted by law, to be The foregoing schedule of prevailing | | |
| time and | legal holidays, is based, unless other | | |
| | n the event that laborers, workman and | wise specified, upon a | d loss than eight hours |
| | or other basis specified, the per diem | | |
| of the fo | regoing rates that the number of hours | of employment bears t | o eight hours or other |
| basis spe | | or emproymente bears e | e eight hears, or ether |
| Dasis she | Passed and adopted by the said Counci | l of the said City of | San Diego, California |
| this 12th | day of July, 1938, by the following v | | San Drogo, chirioinia, |
| YEAS-Coun | cilmen: Crandall, Wansley, Housh, Fish | . Stannard. Siebert an | d Mayor Benbough |
| | cilmen: None | , southard, stober o an | |
| | uncilmen: None | | |
| | | ATTEST: P.J.BE | NBOUGH |
| | May | or of the City of San | 0 |
| | | J.M.ASHLEY | |
| (SEAL) | City Cl | erk of the City of San | |
| | | By CLARK M. FO | |
| | | | Deputy. |

Deputy. I HEREBY CERTIFY that the above and foregoing resolution was passed by the Council of the said City of San Diego, at the time and by the vote, above stated.

(SEAL)

J.M.ASHLEY

City Clerk of the City of San Diego, California ByCLARK M. FOOTE, JR

Deputy.

RESOLUTION NO. 67858

WHEREAS, the Council of the City of San Diego proposes to adopt a resolution of intention under the Improvement Act of 1911, Stat. 1911, p. 730, and amendments thereto, for the grading, paving and otherwise improving of the ALLEY IN BLOCK "A", STERLINGWORTH, in the City of San Diego, California, between the north line of El Cajon Boulevard and the south line of Meade Avenue; and

WHEREAS, the Council of the City of San Diego, pursuant to the authority wested

in them by the provisions of the improvement Act of 1911, and amendments thereto, will invite sealed proposals or bids for doing all of the work hereinbefore described, within said above described limits; NOW, THEREFORE,

BE IT RESOLVED by the Council of the City of San Diego, as follows:

That in connection with said work and in accordance with the provisions of Art. XII of the Charter of the City of San Diego, this Council does hereby ascertain and declare that the prevailing rate of per diem wages paid by private employers in the City of San Diego for the same quality of service for a day of eight (8) hours for each craft, laborer, type of workman or mechanic needed to execute said work is as follows:

| | Per 8 hour day | Per hour |
|-------------------------------|----------------|----------|
| Asphalt raker | \$ 5.00 | \$ 0.625 |
| Asphalt spreader | 5.00 | 0.625 |
| Auto mechanic | 6.00 | 0.75 |
| Backfill machine operator | 6.00 | 0.75 |
| Blacksmith | 6.00 | 0.75 |
| Blademan | 6.00 | 0.75 |
| Bričklayer | 12.00 | 1.50 |
| Bricklayer tender | 7.00 | 0.875 |
| Bulldozer operator | 6.00 | 0.75 |
| Bulldozer operator over 50 HP | 10.00 | 1.25 |
| Carpenter | 8.00 | 1.00 |
| Caulker | 6.00 | 0.75 |
| Cement finisher | 10.00 | 1.25 |
| Clerk | 6.00 | 0.75 |
| Compressor operator | 10.00 | 1.25 |
| Concrete mixerman | 10.00 | 1.25 |
| Concrete spreader | 5.00 | 0.625 |
| Concrete tamper | 5.00 | 0.625 |
| Crane operator | 9.00 | 1.125 |
| | | |

| • | | |
|---------------------------------------|-----------------|-----------------------|
| Driller | 7.00 | 0.875 |
| Drill sharpener | 6.00 | 0.75 |
| Electrician | 10.00 | 1.25 |
| Engineer, hoisting | 10.00 | 1.25 |
| Engineer, asphalt plant | 10.00 | 1.25 |
| Finish machine operator | 6.00 | 0.75 |
| Form setter | 6.00 | |
| Jackhammer man | 7.00 | 0.875 |
| Kettleman, asphalt or lead | 6.00 | 0.75 |
| Laborer, common | 5.00 | 0.625 |
| Materialman | 6.00 | 0.75 |
| Pipelayer | 6.00 | 0.75 |
| Plumber | 10.00 | 1.25 |
| Powderman | 6.00 | 0.75 |
| Pumpman | 6.00 | |
| Reinforcing steel worker | 9.00 | 1.125 |
| Road grader operator | 6.00 | 0.75 |
| Roller operator | 10.00 | 1.25 |
| Shovel operator, 1 yard and over | 10.00 | 1.25 |
| Shovel operator, less than 1 yard | 8.00 | 1.00 |
| Shovel fireman and watchman | | 0.875 |
| Shovel oiler | 6.00 | 0.75 |
| Teamster | 5.00 | 0.625 |
| Tractor operator, over 50 HP | 10.00 | 1.25 |
| Tractor operator, 50 HP and under | 6.00 | 0.75 |
| Timekeeper | 6.00 | 0.75 |
| Trenching machine operator | 10.00 | 1.25 |
| Truck driver, 15,500 lbs and under | 5.44 | 0.68 |
| Truck driver, over 15,500 lbs | 6.00 | 0.75 |
| Watchman | 5.00 | 0.625 |
| Welder | 11.00 | 1.375 |
| Skilled labor not above listed | 8.00 | 1.00 |
| Legal holidays, including Sundays and | Saturdays where | crafts work a five da |

Legal holidays, including Sundays and Saturdays where crafts work a five day week, and other overtime when permitted by law, to be paid for at the rate of time and one half. The foregoing schedule of prevailing rates of per diem wages and rates for overtime and legal holidays, is based, unless otherwise specified, upon a working day of eight hours. In the event that laborers, workmen and mechanics are employed less than eight hours per day, or other basis specified, the per diem wagesbshall be deemed to be that fraction of the foregoing rates that the number of hours of employment bears to eight hours, or other

basis specified. Passed and adopted by the said Council of the said City of San Diego, California, this 12th day of July, 1938, by the following vote, to-wit: YEAS-Councilmen: Crandall, Wansley, Housh, Fish, Stannard, Siebert and Mayor Benbough NAYS-Councilmen: None ABSENT-Councilmen: None

> ATTEST: P.J.BENBOUGH Mayor of the City of San Diego, California J.M.ASHLEY City Clerk of the City of San Diego, California By CLARK M. FOOTE, JR

(SEAL)

Deputy.

I HEREBY CERTIFY that the above and foregoing resolution was passed by the Council of the said City of San Diego, at the time and by the vote, above stated. J.M.ASHLEY

(SEAL)

J.M.ASHLEY City Clerk of the City of San Diego, California By CLARK M. FOOTE, JR

Deputy.

R E S O L U T I O N NO. 67859 APPROVING ENGINEER'S REPORT AND FIXING TIME AND PLACE FOR HEARING THEREON - GUY STREET.

WHEREAS, the City Engineer of the City of San Diego, California, having made and filed on the 8th day of July, 1938, with the Clerk of the Council of said City of San Diego, a report in writing, on the proposed improvement of GUY STREET, between the northwesterly line of Pringle Street and the northwesterly line of Mission Hills Boulevard, in the City of San Diego, California, in conformity with the provisions of the Special Assessment, Investigation, Limitation and Majority Protest Act of 1931; and

WHEREAS, this Council has duly considered said report; NOW, THEREFORE, BE IT RESOLVED by the Council of the City of San Diego, as follows:

That said report of the City Engineer be, and the same is hereby approved by

. . . .

this Council.

BE IT FURTHER RESOLVED, that Tuesday, the 16th day of August, 1938, at 10:00 o'clock in the fore noon of said day and the Council Chamber on the second floor of the City Hall, in said City of San Diego, be, and the same hereby are appointed as the time and place for hearing on said report; that it be, and it is hereby ordered that such hearing shall be held before the Council of said City; and that the City Clerk of said City be, and he is hereby authorized and directed to mail notice, with postage thereon prepaid, to each person to whom land in the proposed assessment district is assessed on the last equalized assessment County assessment roll, at his address as shown on said roll, and to any person, whether owner in fee or having a lien upon or legal or equitable interest in any land within the proposed district, who has filed his name and address and a designation of the lands in which he is interested with said Clerk; said notice to be mailed at least thirty (30) days prior to the date of said hearing. Passed and adopted by the said Council of the said City of San Diego, California, this 12th day of July, 1938, by the following vote, to-wit: YEAS-Councilmen: Crandall, Wansley, Housh, Fish, Stannard, Siebert and Mayor Benbough NAYS-Councilmen: None ABSENT-Councilmen: None ATTEST: P.J.BENBOUGH Mayor of the City of San Diego, California. J.M.ASHLEY City Clerk of the City of San Diego, California (SEAL) By CLARK M. FOOTE, JR Deputy. I HEREBY CERTIFY that the above and foregoing resolution was passed by the Council of the said City of San Diego, at the time and by the vote, above stated. J.M.ASHLEY City Clerk of the City of San Diego, California (SEAL) By CLARK M. FOOTE, JR -Deputy-

RELATING TO PROPOSED ASSESSMENT FOR IMPROVEMENTS IN

NORTH AND SOUTH ALLEY IN BLOCK 38, NORMAL HEIGHTS.

BE IT RESOLVED by the Council of the City of San Diego, California, that it contemplates the passage of a resolution of intention to make certain improvements for which an assessment will be levied, and that it is hereby determined as follows:

1. That the proposed improvement consists of the grading, paving and otherwise improving of the NORTH AND SOUTH ALLEY IN BLOCK 38, NORMAL HEIGHTS, in said City, between the north line of Madison Avenue and the south line of the east and west alley in said Block 38.

2. That the boundary of the proposed district of lands to be assessed to pay the costs and expenses of said contemplated improvement is shown upon that certain plat on file in the office of the City Clerk of said City under Document No. 308874. Reference is hereby made to said plat for a particular description of such district.

3. That said proposed improvement and said proposed assessment is to be done and made under the provisions of that certain act of the legislature of California commonly known and designated as the "Improvement Act of 1911" (Statutes of 1911, p. 730), and amend ments thereto.

4. That, after considering the preliminary report of the City Engineer thereon and having determined the above matters, the initial view of this Council is that the said contemplated improvement is one in which the probable assessments will not exceed the limitations set up by the "Special Assessment, Investigation, Limitation and Majority Protest Act of 1931."

BE IT FURTHER RESOLVED, that the City Clerk of said City of San Diego be, and he is hereby authorized and directed to mail, prepaid, post cards, each with an addressed re-ply post card attached thereto, with the return postage thereon guaranteed, giving notice of said contemplated action, by addressing and mailing said cards to each person to whom land in the proposed assessment district is assessed on the last equalized County Assessment Roll, at his address as shown upon such roll, and to any person, whether owner in fee or having a lien upon, or legal or equitable interest in any land within said proposed district, who has filed his name and address and the designation of the land in which he is interested with the said City Clerk. Said return post card as sent out shall be addressed to the City Clerk of San Diego; said Clerk shall file his affidavit of mailing such notices and must include therein a list of the names and addresses to whom such notices were sent, all in manner and form as provided by law.

Passed and adopted by the said Council of the said City of San Diego, California, this 12th day of July, 1938, by the following vote, to-wit: YEAS-Councilmen: Crandall, Wansley, Housh, Fish, Stannard, Siebert and Mayor Benbough NAYS-Councilmen: None ABSENT-Councilmen: None

ATTEST: P.J.BENBOUGH

Mayor of the City of San Diego, California. J.M.ASHLEY

(SEAL)

City Clerk of the City of San Diego, California By CLARK M. FOOTE, JR

Deputy.

I HEREBY CERTIFY that the above and foregoing resolution was passed by the Council of the said City of San Diego, at the time and by the vote, above stated.

J.M. ASHLEY

(SEAL)

City Clerk of the City of San Diego, California By CLARK M. FOOTE, JR

Deputy.

RESOLUTION NO. 67861

RESOLUTION AUTHORIZING THE CITY ATTORNEY TO FILE NOTICE OF NON-RESPONSIBILITY AND TO TAKE SUCH OTHER LEGAL STEPS AS HE MAY DEEM NECESSARY TO PROTECT THE RIGHTS AND IN-TERESTS OF THE CITY IN AND TO THE PROPERTY HEREINAFTER REFERRED TO.

WHEREAS, the City did, on or about the 5th day of October, 1925, enter into a lease for certain parcels of property, with option to purchase the same, including the property hereinafter described; and

WHEREAS, the City, as lessor, on the 5th day of August, 1936, entered into a lease with the Golden State Livestock Corporation, as lessee, for certain portions of said proper ty as hereinafter described; and

WHEREAS, the said lessee has made certain improvements upon said property and has purchased lumber and building materials in connection therewith; and

WHEREAS, a mechanic's lien has been filed against said property by certain creditors of said lesseë; and

WHEREAS, the City received notice of the same on the 7th day of July, 1938; NOW,

THEREFORE,

BE IT RESOLVED by the Council of the City of San Diego, as follows:

That the City Attorney be, and he is hereby authorized and directed to file a notice of non-responsibility, in accordance with the provisions of Part 3, Title 4, Chapter 2, of the Code of Civil Procedure of the State of California, relating to liens of mechanics, builders and materialmen, and to take whatever additional legal steps he may deem necessary to protect the rights and interests of the City of San Diego in and to said property. Said property is located in the County of San Diego, State of California, and is

more particularly described as follows, to-wit:

All that portion of the Rancho San Bernardo, as setforth in Parcel 45 of that certain trust indenture between the San Dieguito Water Company and the Union Bank & Trust Company, Los Angeles, trustee, recorded in the office of the County Recorder of San Diego County, in Book 1020 of Deeds, at page 361, et seq., more particularly described as follows: Beginning at a stake marked "SB-1" on the map or plat of the survey of said rancho

made by Hayes; thence running North 77-1/3° West along the northerly boundary of said rancho 4861.5 feet; thence South 15-1/2% West 6370 feet; thence South 84-1/4° East 4913.2 feet to the easterly boundary of said rancho; thence North 15-1/2° East along the said rancho line 5799.1 feet to the point or place of beginning; EXCEPT that portion lying above the 395 foot contour line, U.S.G.S. datum;

EXCEPTING THEREFROM all that portion thereof conveyed by Fred H. Roberts and Elizabeth Roberts, his wife, to Elbert Ward, by deed dated February 14, 1911, and recorded in Book 528, page 58 of Deeds, in the office of the County Recorder of San Diego County, California.

(The foregoing property is sometimes known as a portion of the San Pasqual Ranch). Approved as to form by: JAMES J. BRECKENRIDGE

Passed and adopted by the said Council of the said City of San Diego, California, this 12th day of July, 1938, by the following vote, to-wit: YEAS-Councilmen: Crandall, Wansley, Housh, Fish, Stannard, Siebert and Mayor Benbough NAYS-Councilmen: None ABSENT-Councilmen: None ATTEST: P.J.BENBOUGH Mayor of the City of San Diego, California J.M.ASHLEY (SEAL) City Clerk of the City of San Diego, California By AUGUST M. WADSTROM Deputy. I HEREBY CERTIFY that the above and foregoing resolution was passed by the Council of the said City of San Diego, at the time and by the vote, above stated. J.M.ASHLEY City Clerk of the City of San Diego, California. (SEAL) By AUGUST M. WADSTROM Deputy. RESOLUTION NO. 67862 BE IT RESOLVED by the Council of the City of San Diego, as follows: That the contract documents, including the drawings and specifications, filed in the office of the City Clerk on the 11th day of July, 1938, and endorsed: "Notice to Contractors, Instructions to Bidders, Proposal, Drawings and Specifications, Cottage, Lower Otay Reservoir," bearing official Document No. 308897, be, and the same are hereby approved. BE IT FURTHER RESOLVED that the scale of per diem wages contained in said specifi cations is hereby found and declared by the Council to be the prevailing scale of wages to be paid under said contract. BE IT FURTHER RESOLVED that the Purchasing Agent of said City be, and he is hereby authorized and directed to proceed to publish in accordance with the law notice to contractors calling for bids for the construction of a frame cottage for The City of San Diego at the Lower Otay Reservoir, in the County of San Diego, State of California, all in accord ance with the contract documents, including the drawings and specifications, hereinabove re ferred to. Presented by: R.W.FLACK Approved as to form by: H.B.DANIEL Passed and adopted by the said Council of the said City of San Diego, California, this 12th day of July, 1938, by the following vote, to-wit: YEAS-Councilmen: Crandall, Wansley, Housh, Fish, Stannard, Siebert and Mayor Benbough NAYS-Councilmen: None ABSENT-Councilmen: None ATTEST: P.J.BENBOUGH Mayor of the City of San Diego, California J.M.ASHLEY City Clerk of the City of San Diego, California (SEAL) By AUGUST M. WADSTROM Deputy. I HEREBY CERTIFY that the above and for egoing resolution was passed by the Council of the said City of San Diego, at the time and by the vote, above stated. J.M.ASHLEY City Clerk of the City of San Diego, California (SEAL) By AUGUST M. WADSTROM Deputy. RESOLUTION NO. 67863 BE IT RESOLVED by the Council of the City of San Diego, as follows: That the deed of George F. McDermott and Virginia M. McDermott, husband and wife, executed in favor of the City of San Diego, bearing date June 30, 1938, granting to said City an easement and right of way for sewer purposes through, along and across the south 4 feet of all of Lots 1 and 2 in Block 52, of University Heights, according to the map there of made by G.A. d'Hemecourt, filed in the office of the County Recorder of San Diego County in Book 8, at page 36 of Lis Pendens, Records of said San Diego County, excepting therefrom

116

the west 99 feet of said Lots 1 and 2, be, and the said deed is hereby accepted. And the City Clerk of said City is hereby authorized and directed to file the said deed of record in the office of the County Recorder of San Diego County, California, togeth er with a certified copy of this resolution.

RESOLUTION NO. 67864

BE IT RESOLVED by the Council of the City of San Diego, as follows:

That the deed of George F. McDermott and Virginia M. McDermott, husband and wife, executed in favor of the City of San Diego, bearing date June 30, 1938, granting to said City an easement and right of way for sewer purposes through, along and across the south 4 feet of the east 44-1/2 feet of the west 99 feet of Lots 1 and 2, in Block 52, of University Heights, according to the Map thereof made by G.A. d'Hemecourt, filed in the office of the County Recorder of San Diego County in Book 8 at page 36, of Lis Pendens, Records of said San Diego County, be, and the said deed is hereby accepted.

And the City Clerk of said City is hereby authorized and directed to file the said deed of record in the office of the County Recorder of San Diego County, California, togeth er with a certified copy of this resolution.

RESOLUTION NO. 67865

BE IT RESOLVED by the Council of the City of San Diego, as follows: That the deed of Herbert D. Blount and Frieda P. Blount, husband and wife, as joint tenants, executed in favor of the City of San Diego, bearing date July 6, 1938, grant ing to said City an easement and right of way for sewer purposes through, along and across the west 70 feet of Lots 47 and 48, and the west 70 feet of the north 10 feet of Lot 46, Block Number 150, Tract or Addition of University Heights, according to Amended Map thereof made by G. A. d'Hemecourt in Book 8, page 36, et seq., of Lis Pendens, Records of said San Diego County, be, and the said deed is hereby accepted. And the City Clerk of said City is hereby authorized and directed to file the

And the City Clerk of said City is hereby authorized and directed to file the said deed of record in the office of the County Recorder of San Diego County, California, together with a certified copy of this resolution.

BE IT RESOLVED by the Council of the City of San Diego, as follows: That the City Manager is hereby authorized to sign a co-operative agreement with the U.S.Geological Survey for maintenance and repairs of certain gauging stations for the year ending June 30, 1939, as recommended by the Hydraulic Engineer under Document No. 308936 on file in the office of the City Clerk of said City. Presented by: R.W.FLACK

Approved as to form by: HARRY S. CLARK

RESOLUTION NO. 67867

BE IT RESOLVED by the Council of the City of San Diego, as follows: That sufficient funds are hereby authorized to be expended from the Promotional Advertising Fund for the incidental expenses due to the visit of the President of the United States. RWF

RESOLUTION NO. 67868

WHEREAS, by Resolution No. 67621 of the Council of the City of San Diego, adopted May 24, 1938, the City Manager of said City was authorized and directed to submit such records, files, information or data as the United States of America, through the Federal Emergency Administration of Public Works might request in connection with the application of said City to the United States of America for a grant to aid in financing the construction of a Police Headquarters, City Jail and Court Rooms, together with facilities necessary and convenient in connection therewith; and

WHEREAS, pursuant to said Resolution No. 67621 the contract documents, including the specifications, were prepared and submitted to the P.W.A. Regional Office in San Francisco; and

WHEREAS, said contract documents, including specifications, as amended to meet the requirements of said P.W.A. Regional Office have been approved by the City Attorney's Office; NOW, THEREFORE,

BE IT RESOLVED by the Council of the City of San Diego, as follows:

That the said contract documents, including the specifications, for the construction of a Police Headquarters, City Jail and Court Rooms, together with facilities necessary and convenient in connection therewith, as approved by the P.W.A. Regional Office at San Francisco, be, and the same are hereby approved.

BE IT FURTHER RESOLVED that the Purchasing Agent of said City be, and he is hereby authorized and directed to proceed to publish in accordance with the law notice to contractors calling for bids for the construction of a Police Headquarters, City Jail and Court Rooms, together with facilities necessary and convenient in connection therewith, for the City of San Diego, California, on lands at the foot of Market Street particularly described in Ordinance Nollo24 (New Series) of the ordinances of said City, adopted by the Council November 24, 1936; all in accordance with the contract documents, including the specifications, plans and drawings hereinabove referred to.

BE IT RURTHER RESOLVED, that Resolution No. 67389, passed and adopted by this Council on the 5th day of April, 1938, be, and the same is hereby recinded. Presented by: R.W.FLACK

Approved as to form by: D.L.AULT

Passed and adopted by the said Council of the said City of San Diego, California, this 12th day of July, 1938, by the following vote, to-wit: YEAS-Councilmen: Crandall, Wansley, Housh, Fish, Stannard and Siebert NAYS-Mayor Benbough ABSENT-Councilmen: None

ATTEST: P.J.BENBOUGH Mayor of the City of San Diego, California. J. M. ASHLEY (SEAL) I HEREBY CERTIFY that the above and foregoing resolution was passed by the Council of the said City of San Diego, at the time and by the vote, above stated. J.M.ASHLEY (SEAL) City Clerk of the City of San Diego, California By CLARK M. FOOTE, JR Deputy. Deputy. Deputy.

RESOLUTION NO. 67869

BE IT RESOLVED by the Council of the City of San Diego, as follows: That an advertisement is hereby authorized in the San Diego Union and Evening Tribune, as requested by the City Manager, regarding the visit of the President of the United States to San Diego. 117

RESOLUTION NO. 67870

BE IT RESOLVED by the Council of the City of San Diego, as follows: That the City Manager is hereby authorized to sign an agreement with the San Diego Consolidated Gas and Electric Company for changing direct current service to alternating current at the Police Station, under the terms outlined in a letter signed by P.P.Pine under date of June 2nd, 1938.

RESOLUTION NO. 67871

BE IT RESOLVED by the Council of the City of San Diego, as follows: That permission be, and it is hereby granted to Ruth B. Stowe, 4205 Trias Street, to erect and operate a residence with bay windows four (4) feet from the side lot lines in Zone R-1, on Lot 7, Block L, Flumosa Park.

That a variance to the restrictions of Section 8a of Ordinance No. 8924, as amended, of the Ordinances of the City of San Diego, California, be and it is hereby granted in so far as they relate to the property mentioned above.

RESOLUTION NO. 67872

BE IT RESOLVED by the Council of the City of San Diego, as follows: That permission be, and it is hereby granted to William A. Smith, 1824 Sunset Boulevard, to erect and operate a single family residence in Zone R-1, on the southerly portion of Lot 17, Block 11, Mission Hills, containing approximately 3320 square feet.

That a variance to the restrictions of Ordinance No. 12990, of the Ordinances of the City of San Diego, California, be and it is hereby granted, in so far as said restrictions relate to the property mentioned above.

RESOLUTION NO. 67873

BE IT RESOLVED by the Council of the City of San Diego, as follows:

That the petition of Oscar L. Thomas, 3130 Logan Avenue, for permission to construct a new foundation at the present location of a house in Zone R-4, at 3130 Logan Avenue, on Lot 30, Block 44, H.P.Whitney's Addition, with a side yard of one foot, is hereby granted.

That a variance to the restrictions of Section 8a of Ordinance No. 8924, as amend ed, of the Ordinances of the City of San Diego, California, be and it is hereby granted, in so far as said restrictions relate to the property mentioned above.

ETT RESOLUTION NO. 67874

BE IT RESOLVED by the Council of the City of San Diego, as follows:

That permission be, and it is hereby granted to Paul Beerman and Clarice Dewitz. 3758 Front Street, to erect and operate a second dwelling on Lot 95, Reynard Hills, in Zone R-1; street address 3006 Dove Street.

That a variance to the restrictions of Ordinance No. 12987, of the ordinances of the City of San Diego, California, be and it is hereby granted in so far as they relate to the property mentioned above.

RESOLUTION NO. 67875

BE IT RESOLVED by the Council of the City of San Diego, as follows: That, provided the setback line is maintained along both Olive Street and Albatross Street, permission is hereby granted to Charles F. Herreshoff, Ramona, to erect and operate two houses facing Olive Street in Zone R-1, on Lots G and H, Block 321, Horton's Addition. That a variance to the restrictions of Ordinance No. 12987, of the ordinances of the City of San Diego, California, be and it is hereby granted, in so far as said restrictions relate to the property mentioned above.

RESOLUTION NO. 67876

BE IT RESOLVED by the Council of the City of San Diego, as follows:

That, providing 9:30 P.M. shall be the closing hour, and that no wind instruments are used, and that grass is cleared from the property to the satisfaction of the Fire Department, and subject to inspection by the Electrical Department, permission is hereby granted to the Church of God in Christ, by Rev. J.A.Jackson, 1705 Logan Avenue, to hold tent meetings on Lots 7 and 8, Block 3, Reed's Central Addition, near 28th Street and Imperial Avenue, for a period of one month, starting July 10th, using their own electrical equipment.

RESOLUTION NO. 67877

BE IT RESOLVED by the Council of the City of San Diego, as follows: That the petition of Betty L. Clutinger regarding an alleged Chicken Nuisance in the 4400 Block on Hamilton Street, contained in Document No. 308847, is hereby referred to the Health Department to inspect, and report if the owners of the chickens are complying with the law.

RESOLUTION NO. 67878

BE IT RESOLVED by the Council of the City of San Diego, as follows: That City Manager Robert W. Flack is hereby appointed as a member of the Management Committee of the San Diego-California Club. This appointment is made in accordance with a request contained in Document No. 308852.

RESOLUTION NO. 67879

BE IT RESOLVED by the Council of the City of San Diego, as follows: That the San Diego Consolidated Gas and Electric Company is hereby authorized and directed to install 400 \bar{c} .p. overhead street lights at the following locations: Willow Street at Addison Street. On Pole 70517, El Cajon Boulevard near 58th Street.

Dwight Street at 37th Street.

Wightman Street at Chamoune Avenue.

Ingraham Street at Emerald Street.

RESOLUTION NO. 67880

BE IT RESOLVED by the Council of the City of San Diego, as follows: That the San Diego Consolidated Gas and Electric Company is hereby authorized and

directed to install 400 c.p. overhead street lights at the following locations:

Coast Boulevard at Cuvier Street.

25th Street at L Street. 8th Avenue at Date Street. 31st Street at L Street. Monroe Avenue at Copeland Avenue. Grand Avenue at Gresham Street.

RESOLUTION NO. 67881

BE IT RESOLVED by the Council of the City of San Diego, as follows: That the San Diego Consolidated Gas and Electric Company is hereby authorized and directed to install 400 c.p. overhead street lights at the following locations: Redwood Street at Curlew Street. Silverado Street at Eads Avenue.

Monroe Avenue at Idaho Street. Locust Street at Garrison Street. Newton Avenue at Sigsbee Street.

RESOLUTION NO. 67882 BE IT RESOLVED by the Council of the City of San Diego, as follows: That the San Diego Consolidated Gas and Electric Company is hereby authorized and directed to install overhead street lights at the following locations: On Jamacha Road at 72nd Street. On Akins Avenue at Stork Street. On 63rd Street at Madrone Street. On 69th Street at Brooklyn Avenue. On 69th Street at Wunderlin Avenue. RESOLUTION NO. 67883 BE IT RESOLVED by the Council of the City of San Diego, as follows: That the San Diego Consolidated Gas and Electric Company is hereby authorized and directed to install 400 c.p. overhead street lights at the following locations: Utah Street at Collier Avenue. Cedar Street at Front Street. Marine Street at Vista del Mar Avenue. In alley in Block 195, University Heights, on Pole A 3963. RESOLUTION NO. 67884 BE IT RESOLVED by the Council of the City of San Diego, as follows: That the San Diego Consolidated Gas and Electric Company is hereby authorized and directed to install 400 c.p. overhead street lights at the following locations: Douglass Street at Dove Street. Douglass Street at Falcon Street. RESOLUTION NO. 67885 BE IT RESOLVED by the Council of the City of San Diego, as follows: That the San Diego Consolidated Gas and Electric Company is hereby authorized and directed to install 600 c.p. overhead street lights at the following locations: Morena Boulevard at Ashton Street. Goldfield Street at Ashton Street. Erie Street at Ashton Street. Chicago Street at Napier Street. Denver Street at Napier Street. R E S O L U T I O N NO. 67886BE IT RESOLVED by the Council of the City of San Diego, as follows: That the petition contained in Document No. 308862, for re-zoning portions of Blocks 69, 70, 71 and 72, City Heights, into Zone R-4, be and it is hereby denied; as recommended by the City Planning Commission. R E S O L U T I O N NO. 67887BE IT RESOLVED by the Council of the City of San Diego, as follows: That, subject to the grading of Oliver Avenue full width, at a grade to be approved by the City Engineer, the proposed map of subdivision of Acre Lot 63, Pacific Beach, as contained in Document No. 308866, is hereby tentatively approved. RESOLUTION NO. 67888 BE IT RESOLVED by the Council of the City of San Diego, as follows: That the City Manager is hereby authorized to retain the sign calling attention to the dangerous condition of the highway in Rose Canyon as long as necessary; due to the traffic hazard while the present grading and paving project is under way. RESOLUTION NO. 67889 BE IT RESOLVED by the Council of the City of San Diego, as follows: That the City Attorney is hereby authorized to expend up to 25% of the appropriation for the Colorado River project. R E S O L U T I O N NO. 67890BE IT RESOLVED by the Council of the City of San Diego, as follows: That the new order of meetings at cities entertaining the San Diego County Division

Under this arrangement the Division will meet at San Diego next November.

I HEREBY CERTIFY that the above and foregoing is a full, true and correct copy of Resolutions Nos. 67843, 67844, 67845, 67846, 67847, 67848, 67849, 67850, 67851, 67852, 67853, 67854, 67855, 67856, 67857, 67858, 67859, 67860, 67861, 67862, 67863, 67864, 67865, 67866, 67867, 67868, 67869, 67870, 67871, 67872, 67873, 67874, 67875, 67876, 67877, 67878, 67879, 67880, 67881, 67882, 67883, 67884, 67885, 67886, 67887, 67888, 67889 and 67890 of the Resolutions of the City of San Diego, California, as passed and adopted by the Council of said City on the 12th day of July, 1938.

League of California Municipalities, listed in Document No. 308948, is hereby approved.

J.M.ASHLEY City Clerk of the City of San Diego, California. 119

By <u>Helen Milliq</u> Deputy.

RESOLUTION NO. 67891

OCEAN BEACH LIGHTING DISTRICT NO.1.

BE IT RESOLVED by the Council of the City of San Diego, as follows:

That the proposed assessment of the total amount of the costs and expenses of the work or improvement of furnishing electric current for the lighting of ABBOTT STREET, between Newport Avenue and West Point Loma Boulevard; NEWPORT AVENUE, between Abbott Street and Sunset Cliffs Boulevard; SANTA MONICA AVENUE, between Abbott Street and Bacon Street; BACON STREET, between Newport Avenue and Santa Monica Avenue; and VOLTAIRE STREET, between Abbott Street and Froude Street, in the City of San Diego, California, made and filed with the Clerk of said Council by the City Engineer of said City of San Diego, and which said proposed assessment is contained in the document entitled, "Engineer's Report and Assessment for Ocean Beach Lighting District No. 1," filed in the office of said City Clerk June 17, 1938, be, and the same is hereby confirmed. BE IT FURTHER RESOLVED, that the report of said City Engineer, heretofore made and filed with the Clerk of said Council, being contained in said document hereinabove referred to, be, and the same is hereby adopted as a whole.

RESOLUTION NO. 67892

BE IT RESOLVED by the Council of the City of San Diego, as follows: That the protests of Rev. I. Jarka, Dearina Kelly and Helen G. Culver, against the estimated cost of Paving the Alley in Block 4, Wilshire Place, be and said protests are hereby overruled.

The City Engineer is hereby authorized and directed to furnish plans, specifications and a plat of the assessment district for paving said Alley in Block 4, Wilshire Place.

R E S O L U T I O N NO. 67893 ALLEY IN BLOCK "A" STERLINGWORTH

BE IT RESOLVED by the Council of the City of San Diego, as follows:

That the plans, drawings, typical cross-sections, profiles and specifications for the grading and paving of the ALLEY IN BLOCK "A", STERLINGWORTH, in said City, between the north line of El Cajoh Boulevard and the south line of Meade Avenue, as prepared by the City Engineer of the City of San Diego and filed in the office of the City Clerk of said City on July 2, 1938, under Document No. 308771, be, and the same are hereby approved and adopted as the official plans, drawings, typical cross-sections, profiles and specifications for said work and improvement.

BE IT FURTHER RESOLVED that that certain Plat No. 1724, showing the exterior boundaries of the district to be included in the assessment for the work and improvement upon the said alley hereinabove mentioned, be, and the same is hereby approved; and the City Clerk of said City is hereby directed to file said plat in the office of the City E_n -gineer of said City.

RESOLUTION OF INTENTION NO. 67894 ALLEY IN BLOCK"A" STERLINGWORTH

RESOLVED, that it is the intention of the Council of the City of San Diego, California, to order the following work to be done and improvement to be made in said City, towit:

That the ALLEY IN BLOCK "A", STERLINGWORTH, in said City, between the north line of El Cajon Boulevard and the south line of Meade Avenue, be graded, and the subgrade prepared and paved with a Portland cement concrete pavement.

All of the said work hereinbefore generally described shall be constructed in the manner, at the locations, within the limits, of the materials, and of the dimensions as shown upon and in accordance with the plans, profiles, drawings, typical cross-sections and specifications therefor contained in Document No. 308771, on file in the office of the City Clerk of said City, and copies of which are on file in the office of the City Engineer of said City, and by this reference thereto all said plans, profiles, drawings, typical cross-sections and specifications are made a part hereof.

The said Council hereby determines and declares that serial bonds shall be issued to represent each assessment of twenty-five dollars or more remaining unpaid after the full expiration of thirty days from the date of the warrant, to represent the expenses of said work and improvement. Said serial bonds shall extend over a period ending nine years from the second day of January next succeeding the fifteenth day of the next October following their date, and an even annual proportion of the principal sum thereof shall be payable by coupon on the second day of January every year after the fifteenth day of the next October following their date until the whole is paid. Said bonds shall bear interest at the rate of six per cent per annum, interest payable semi-annually by coupon, on all sums unpaid until the whole of said principal and interest are paid. Said bonds shall be issued and the principal and interest thereof shall be paid under and in pursuance of the Improvement Act of 1911, and amendments thereto.

That the contemplated work and improvement hereinbefore mentioned is in the opinion of said Council of more than local and ordinary public benefit, and the expenses of such work and improvement are made chargeable upon the district hereinafter described, and said Council does hereby declare said district to be the district benefited by said work and improvement, and to be assessed to pay the costs and expenses thereof. Said district is described as follows, to-wit: All that real property in the said City of San Diego included within the exterior boundary lines of said district, as shown upon that certain plat No. 1724, indicating the exterior boundary lines of such district, which plat, approved by the Council, is on file in the office of the City Engineer of said City; excepting therefrom all public streets, roads, alleys, avenue and highways. Reference is hereby made to said plat for a particular description of such district.

The Council in accordance with the provisions of Art. XII of the Charter of said City, have ascertained and declared by the adoption of Resolution No. 67858, adopted on the

120

| 12th day of July, 1938, that the prevailing ra | | |
|--|---------------------------|-------------------------|
| in the said City of San Diego, for the same qu | | |
| for each craft, labor, type of workman or mech | anic needed to execute sa | id work, is as follows: |
| | Per 8 hour day | Per hour |
| Asphalt raker | \$ 5.00 | \$ 0.625 |
| Asphalt spreader | 5.00 | 0.625 |
| Auto mechanic | 6.00 | 0.75 |
| Backfill machine operator | 6.00 | 0.75 |
| Blacksmith | 6.00 | 0.75 |
| Blademan | . 6.00 | 0.75 |
| Bricklayer | 12.00 | 1.50 |
| Bricklayer tender | 7.00 | 0.875 |
| Bulldozer operator | 6.00 | 0.75 |
| Bulldozer operator over 50 HP | 10.00 | 1.25 |
| Carpenter | 8.00 | 1.00 |
| Caulker | 6.00 | 0.75 |
| Cement finisher | 10;00 | 1.25 |
| Clerk | 6.00 | 0.75 |
| Compressor operator | 10.00 | 1.25 |
| Concrete mixerman | 10.00 | 1.25 |
| Concrete spreader | 5.00 | 0.625 |
| Concrete tamper | 5.00 | 0.625 |
| Crane operator | 9.00 | 1.125 |
| Driller | 7.00 | 0.875 |
| Drill sharpener | 6.00 | 0.75 |
| Electrician | 10.00 | 1.25 |
| Engineer, hoisting | 10.00 | 1.25 |
| Engineer, asphalt plant | 10;00 | 1.25 |
| LIEINOI, abplato prano | | |

.

| Finish machine operator | 6.00 | 0.75 | |
|------------------------------------|---------|-------|---|
| Form setter | 6.00 | 0.75 | |
| Jackhammer man | 7.00 | 0.875 | |
| Kettleman, asphalt or lead | 6.00 | 0.75 | |
| Laborer, common | 5.00 | 0.625 | |
| Materialman | 6.00 | 0.75 | • |
| Pipelayer | 6.00 | 0.75 | |
| Plumber | | 1.25 | |
| Powderman | 6.00 | 0.75 | |
| Pumpman | 6.00 | 0.75 | |
| Reinforcing steel worker | 9.00 | 1.125 | |
| Road grader operator | 6.00 | 0.75 | |
| Roller operator | 10.00 | 1.25 | |
| Shovel operator, 1 yard and over | | 1.25 | |
| Shovel operator, less than 1 yard | 8.00 | 1.00 | |
| Shovel fireman and watchman | 7.00 | 0.875 | |
| Shovel oiler | 6.00 | 0.75 | |
| Teamster | 5.00 | 0.625 | |
| Tractor operator, over 50 HP | 10.00 | 1.25 | |
| Tractor operator, 50 HP and under | 6.00 | 0.75 | |
| Timekeeper | 6.00 | 0.75 | |
| Trenching machine operator | 10.00 | 1.25 | |
| Truck driver, 15,500 lbs and under | 5.44 | 0.68 | |
| Truck driver, over 15,500 lbs | 6.00 | 0.75 | |
| Watchman | 5.00 | 0.625 | |
| Welder | · 11.00 | 1.375 | |
| Skilled labor not above listed | 8.00 | 1.00 | |
| | | | |

Legal holidays, including Sundays and Saturdays where crafts work a five day week, and other overtime when permitted by law, to be paid for at the rate of time and one half. NOTICE IS HEREBY CIVEN, that on Tuesday, the 16th day of August, 1938, at 10:00 o'clock A.M., in the Council Chamber of the City Hall of said the City of San Diego, any and all persons having any objections to the proposed work or improvement, to the grade at

which said work is to be done, or to the extent of the district to be assessed to pay the costs and expenses of said proposed work or improvement, may appear before said Council and show cause why said proposed improvement should not be carried out in accordance with this Resolution.

That the Clerk of said City be, and he is hereby directed to cause this Resolution of Intention to be published twice in the SAN DIEGO SUN, a daily newspaper published and circulated in said City, and hereby designated for that purpose by the Council.

That the City Engineer of said City shall, after the adoption of this Resolution of Intention, cause to be conspicuously posted along the line of said contemplated work or improvement, at not more than three hundred feet in distance apart, but not less than three in all, notices of the passage of this Resolution of Intention, and when the work to be done is only upon an entire crossing or intersection, or any part thereof, he shall cause such notices to be conspicuously posted in front of each quarter block or irregular block liable to be assessed, and when the work is chargeable upon a district, he shall cause such notices to be conspicuously posted upon all open streets within such district at not more than three hundred feet in distance apart on each street so posted; all in the time, form and manner required by law; and thereupon said City Engineer shall cause to be filed in the office of the City Clerk of said City, an affidavit showing the posting of said notices of improvement.

The Council does not deem it advisable that the Clerk mail copies of the notice of improvement to owners or reputed owners, and he is not required to mail the same.

All of the herein proposed work shall be done in pursuance of an Act of the Legislature of the State of California, designated as the "Improvement Act of 1911", approved April 7, 1911, and amendments thereto.

Passed and adopted by the said Council of the said City of San Diego, California, this 19th day of July, 1938, by the following vote, to-wit: YEAS-Councilmen: Crandall, Housh, Fish, Stannard, Siebert and Mayor Benbough NAYS-Councilmen: None ABSENT-Councilmen: Wensley

ABSENT-Councilman: Wansley ATTEST: P.J.BENBOUGH Mayor of the City of San Diego, California J.M.ASHLEY (SEAL) (SEAL) City Clerk of the City of San Diego, California By CLARK M. FOOTE, JR Deputy. I HEREBY CERTIFY that the above and foregoing resolution was passed by the Council of the said City of San Diego, at the time and by the vote, above stated. J.M.ASHLEY

City Clerk of the City of San Diego, California

By CLARK M. FOOTE, JR

Deputy.

RESOLUTION NO. 67895

SORIA DRIVE

(SEAL)

BE IT RESOLVED by the Council of the City of San Diego, as follows:

That the plans, drawings, typical cross-sections, profiles and specifications for the grading, paving and otherwise improving of SORIA DRIVE, in said City, between the westerly line of College Avenue and the southerly line of Arosa Street, as prepared by the City Engineer of the City of San Diego and filed in the office of the City Clerk of said City on July 2, 1938, under Document No. 308773, be, and the same are hereby approved and adopted as the official plans, drawings, typical cross-sections, profiles and specifications for said work and improvement. BE IT FURTHER RESOLVED that that certain Plat No. 1729, showing the exterior boun daries of the district to be included in the assessment for the work and improvement upon the said street hereinabove mentioned, be, and the same is hereby approved; and the City Clerk of said City is hereby directed to file said plat in the office of the City Engineer of said City.

RESOLUTION OF INTENTION NO. 67896

SORIA DRIVE

RESOLVED that it is the intention of the Council of the City of San Diego, California, to order the following work to be done and improvement to be made in said City, to-wit:

That portions of SORIA DRIVE, in the City of San Diego, between the westerly line of College Avenue and the southerly line of Arosa Street, be graded, and the subgrade prepared and paved with a one and one-half inch asphalt wearing surface laid upon a two and one-half inch asphaltic base; and that cement concrete sewer laterals and appurtenances, copper water service connections and appurtenances, Portland cement concrete sidewalk, and Portland cement concrete curb, be constructed therein.

All of the said work hereinbefore generally described shall be constructed in the manner, at the locations, within the limits, of the materials, and of the dimensions as shown upon and in accordance with the plans, profiles, drawings, typical cross-sections and specifications therefor contained in Document No. 308773, on file in the office of the City Clerk of said City, and copies of which are on file in the office of the City Engineer of said City, and by this reference thereto all said plans, profiles, drawings, typical crosssections and specifications are made a part hereof.

The said Council hereby determines and declares that serial bonds shall be issued to represent each assessment of twenty-five dollars or more remaining unpaid after the full expiration of thirty days from the date of the warrant, to represent the expenses of said work and improvement. Said serial bonds shall extend over a period ending nine years from the see the second day of January next succeeding the fifteenth day of the next October following their date, and an even annual proportion of the principal sum thereof shall be payable by coupon on the second day of January every year after the fifteenth day of the next October following their date until the whole is paid. Said bonds shall bear interest at the rate of six per cent per annum, interest payable semi-annually by coupon, on all sums unpaid un-til the whole of said principal and interest are paid. Said bonds shall be issued and the principal and interest thereof shall be paid under and in pursuance of the Improvement Act of 1911, and amendments thereto.

That the contemplated work and improvement hereinbefore mentioned is in the opinion of said Countyl of more than local and ordinary public benefit, and the expenses of such work and improvement are made chargeable upon the district hereinafter described, and said Council does hereby declare said district to be the district benefited by said work and improvement, and to be assessed to pay the costs and expenses thereof. Said district is de-scribed as follows, to-wit: All that real property in the said City of San Diego included within the exterior boundary lines of said district, as shown upon that certain plat No. 1729, indicating the exterior boundary lines of such district, which plat, approved by the Council, is on file in the office of the City Engineer of said City; excepting therefrom all public streets, roads, alleys, avenues and highways. Reference is hereby made to said plat for a particular description of such district plat for a particular description of such district.

The Council in accordance with the provisions of Art. XII of the Charter of said City, have ascertained and declared by the adoption of Resolution No. 67857, adopted on the 12th day of July, 1938, that the prevailing rate of per diem wages paid by private employers in the said City of San Diego, for the same quality of service for a day of eight (8) hours for each craft, labor, type of workman or mechanic needed to execute said work, is as follows:

| for each craft, labor, type of workman or mechanic | | |
|---|-------------------------|---------------------|
| | Per 8 hour day | Per hour |
| Asphalt raker | \$ 5.00 | \$ 0.625 |
| Asphalt spreader | 5.00 | 0.625 |
| Auto mechanic | 6.00 | 0.75 |
| Backfill machine operator | 6.00 | 0.75 |
| Blacksmith | 6.00 | 0.75 |
| Blademan | 6.00 | 0.75 |
| Bricklayer | 12.00 | 1.50 |
| Bricklayer tender | 7.00 | 0.875 |
| Bulldozer operator | 6.00 | 0.75 |
| Bulldozer operator over 50 HP | 10.00 | 1.25 |
| Carpenter | 8.00 | 1.00 |
| Caulker | 6.00 | 0.75 |
| Cement finisher | 10.00 | 1.25 |
| Clerk | 6.00 | 0.75 |
| Compressor operator | 10.00 | 1.25 |
| Concrete mixerman | 10.00 | 1.25 |
| Concrete spreader | 5.00 | 0.625 |
| Concrete tamper | 5.00 | 0.625 |
| Crane operator | 9.00 | 1.125 |
| Driller | 7.00 | 0.875 |
| Drill sharpener | 6.00 | 0.75 |
| Electrician | 10.00 | 1.25 |
| Engineer, hoisting | 10.00 | 1.25 |
| Engineer, asphalt plant | 10.00 | 1.25 |
| Finish machine operator | 6.00 | 0.75 |
| Form setter | 6.00 | 0.75 |
| Jackhammer man | 7.00 | 0.875 |
| Kettleman, asphalt or lead | 6.00 | 0.75 |
| Laborer, common | 5.00 | 0.625 |
| Materialman | 6.00 | 0.75 |
| Pipelayer | 6.00 | 0.75 |
| Plumber | 10.00 | 1.25 |
| Powderman | 6.00 | 0.75 |
| Pumpman | 6.00 | 0.75 |
| Reinforcing steel worker | 9.00 | 1.125 |
| Road grader operator | 6.00 | 0.75 |
| Roller operator | 10.00 | 1.25 |
| Shovel operator, 1 yard and over | 10.00 | 1.25 |
| Shovel operator, less than 1 yard | 8.00 | 1.00 |
| Shovel fireman and watchman | 7.00 | 0.875 |
| Shovel oiler | 6.00 | 0.75 |
| Teamster | 5.00 | 0.625 |
| Tractor operator, over 50 HP | 10.00 | 1.25 |
| Tractor operator, 50 HP and under | 6.00 | 0.75 |
| Timekeeper | 6.00 | 0.75 |
| Trenching machine operator | 10.00 | 1.25 |
| Truck driver, 15,500 lbs and under | 5.44 | 0.68 |
| Truck driver, over 15,500 lbs | 6.00 | 0.75 |
| Watchman | 5.00 | 0.625 |
| Welder | 11.00 | 1.375 |
| Skilled labor not above listed | 8.00 | 1.00 |
| Legal holidays, including Sundays and Sat | turdays where crafts wo | rk a five day week, |
| and other overtime when permitted by law, to be pai | id for at the rate of t | ime and one half. |
| NOTICE IS HEREBY GIVEN, that on Tuesday, | the 16th day of August | , 1938, at 10:00 |
| o'clock A.M. in the Council Chamber of the City Hal | ll of said The City of | San Diego, any and |
| all persons having any objections to the proposed v | | |
| said work is to be done, or to the extent of the di | istrict to be assessed | to pay the costs |
| and expenses of said proposed work or improvement, | may appear before said | Council and show |
| cause why said proposed improvement should not be a | | |
| lution. | | |
| | | |

That the Clerk of said City be, and he is hereby directed to cause this Resolution of Intention to be published twice in the San Diego Sun, a daily newspaper published and circulated in said City, and hereby designated for that purpose by the Council. That the City Engineer of said City shall, after the adoption of this Resolution

of Intention, cause to be conspicuously posted along the line of said contemplated work or improvement, at not more than three hundred feet in distance apart, but not less than three in all, notices of the passage of this Resolution of Intention, and when the work to be done is only upon an entire crossing or intersection, or any part thereof, he shall cause such notices to be conspicuously posted in front of each quarter block or irregular block liable to be assessed, and when the work is chargeable upon a district, he shall cause such notices to be conspicuously posted upon all open streets within such district at not more than three hundred feet in distance apart on each street so posted; all in the time, form and manner required by law; and thereupon said City Engineer shall cause to be filed in the office of the City Clerk of said City, an affidavit showing the posting of said notices of improvement. The Council does not deem it advisable that the Clerk mail copies of the notice of

improvement to owners or reputed owners, and he is not required to mail the same. All of the herein proposed work shall be done in pursuance of an Act of the Legis

lature of the State of California, designated as the "Improvement Act of 1911", approved April 7, 1911, and amendments thereto.

Passed and adopted by the said Council of the said City of San Diego, California, this 19th day of July, 1938, by the following vote, to-wit: YEAS-Councilmen: Crandall, Housh, Fish, Stannard, Siebert and Mayor Benbough NAYS-Councilmen: None ABSENT-Councilman; Wansley

> ATTEST: P.J.BENBOUGH Mayor of the City of San Diego, California.

(SEAL)

J.M.ASHLEY City Clerk of the City of San Diego, California

(SEAL) I HEREBY CERTIFY that the above and foregoing resolution was passed by the Coun-cil of the said City of San Diego, at the time and by the vote, above stated. (SEAL) R E S O L U T I O N NO. 678977 By CLARK M. FOOTE, JR, Deputy. RELATING TO DEMAND OF PROPERTY OWNERS FOR REPORT UNDER THE SUPPORT ASSESSMENT TO DEMAND OF PROPERTY OWNERS FOR REPORT UNDER

(SEAL)

THE SPECIAL ASSESSMENT INVESTIGATION, LIMITATION AND

MAJORITY PROTEST ACT OF 1931 - PORTION DWIGHT STREET.

It appearing to the Council that more than thirty (30) days have elapsed since the postcard notices have been served on the property owners in the proposed district to be assessed to pay the costs and expenses of grading, paving and otherwise improving DWIGHT STREET, between the southerly prolongation of the east line of the Alley in Block 85, Amend ed Map of City Heights and the west line of Cherokee Avenue, in the City of San Diego, Cali fornia; and that the return postcards of such property owners demanding an investigation and report under said Act have been by this Council fully considered and computed; NOW, THERE-FORE.

BE IT RESOLVED, and it is hereby ordered and determined that the owners of 15% of the area of the proposed district have not demanded such investigation and report.

BE IT FURTHER RESOLVED, that the City Engineer is hereby authorized and directed to prepare the necessary plans and specifications for the grading, paving and otherwise improving of Dwight Street, within the above described limits.

Passed and adopted by the said Council of the said City of San Diego, California, this 19th day of July, 1938, by the following vote, to-wit: YEAS-Councilmen: Crandall, Housh, Fish, Stannard, Siebert and Mayor Benbough NAYS-Councilmen: None ABSENT-Councilman: Wansley

ATTEST: P.J.BENBOUGH

Mayor of the City of San Diego, California

J.M. ASHLEY City Clerk of the City of San Diego, California. By CLARK M. FOOTE, JR

Deputy. I HEREBY CERTIFY that the above and foregoing resolution was passed by the Council of the said City of San Diego, at the time and by the vote, above stated. J.M.ASHLEY (SEAL) City Clerk of the City of San Diego, California

By CLARK M. FOOTE, JR

Deputy.

RESOLUTION NO. 67898 APPOINTING TIME AND PLACE FOR HEARING PROTESTS, AND DIRECTING CLERK TO GIVE NOTICE OF SAID HEARING.

SUNSET CLIFFS LIGHTING DISTRICT NO. 1.

WHEREAS, the City Engineer of the City of San Diego, California, having made and filed on the 12th day of July, 1938, with the Clerk of the Council of said City of San Diego, a report, in writing, as required by Resolution of Intention No. 67809, adopted by said Coun-cil on the 5th day of July, 1938, and on file in the office of the City Clerk of said City, and said Clerk having presented the said report to said Council for consideration, and said report appearing in all particulars to be in the form and substance required by law, NOW, THEREFORE,

BE IT RESOLVED by the Council of the City of San Diego, as follows:

That Tuesday, the 16th day of August, 1938, at 10:00 o'clock in the fore noon of said day, and the Council Chamber on the second floor of the City Hall, situate on the southwest corner of Fifth Avenue and G Street, in said City of San Diego, be, and the same hereby are, appointed as the time and place for hearing protests in relation to the following proposed improvement, to-wit:

The furnishing of electric current for the lighting of the ornamental street lights located on the following streets, in the City of San Diego, California:

The southwesterly side of POINT LOMA AVENUE, between Sunset Cliffs Boulevard and Catalina Boulevard;

ADAIR STREET, between Sunset Cliffs Boulevard and Santa Barbara Street; TIVOLI STREET, between Devonshire Drive and Santa Barbara Street; GRANGER STREET, between Devonshire Drive and Novara Street; OSPREY STREET, between Sunset Cliffs Boulevard and Cornish Drive; ALHAMBRA STREET, between Devonshire Drive and Novara Street; TERRACE STREET, between Devonshire Drive and Novara Street; Valencia Drive, between Trieste Drive and Moana Drive; LA PALOMA STREET, between Moana Drive and Catalina Boulevard; VARONA STREET, between Moana Drive and Catalina Boulevard; SANTA BARBARA STREET, between Point Loma Avenue and its termination in Hill Street and Catalina Boulevard;

124

NOVARA STREET, between Hill Street and Santa Barbara Street: EBERS STREET, between Adair Street and Point Loma Avenue; FROUDE STREET, between Sunset Cliffs Boulevard and Point Loma Avenue; GUIZOT STREET, between Sunset Cliffs Boulevard and Point Loma Avenue; CORNISH DRIVE, for its entire length; TRIESTE DRIVE, between Santa Barbara Street and Point Loma Avenue; ALEXANDRIA DRIVE, between Hill Street and Point Loma Avenue; MOANA DRIVE, between Hill Street and Point Loma Avenue; TARENTO DRIVE, between Hill Street and Savoy Street; SAVOY STREET, between Catalina Boulevard and Varona Street; and between La Paloma Street and Point Loma Avenue; The westerly side of CATALINA BOULEVARD, between Hill Street and Varona Street, and between La Paloma Street and Point Loma Avenue; SORRENTO DRIVE, for its entire length; BARCELONA DRIVE, between Osprey Street and Alexandria Drive; CALAVERAS DRIVE, between Osprey Street and Barcelona Drive; PIEDMONT DRIVE, between Novara Street and Alexandria Drive; HILL STREET, between Sunset Cliffs Boulevard and Catalina Boulevard, except the southerly side of said Hill Street between Cornish Drive and Catalina Boulevard; MARSEILLES STREET, between Cordova Street and Cornish Drive; MONACO STREET, between Sunset Cliffs Boulevard and Cornish Drive: BRINDISI STREET, between Cordova Street and Cornish Drive; ALGECIRAS STREET, between Cordova Street and Cornish Drive; CARMELO STREET, between Sunset Cliffs Boulevard and Cornish Drive; CASETA STREET, between Cordova Street and Cornish Drive; The northerly side of LADERA STREET, between Sunset Cliffs Boulevard and Cornish Drive; The easterly side of SUNSET CLIFFS BOULEVARD, between Ladera Street and Point Loma Avenue; CORDOVA STREET, between Ladera Street and Sunset Cliffs Boulevard; and DEVONSHIRE DRIVE, between Hill Street and Adair Street. Such furnishing of electric current shall be for the period of one year from and including October 1, 1938, to-wit, to and including September 30, 1939. And said Clerk of said Council is hereby directed to cause to be conspicuously posted along all streets and parts of streets and other public places and rights of way owned or held by said City where any work or improvement described in said Resolution of Intention is to be done or made, notices of the passage of said Resolution of Intentionnand of the filing of said report, in the manner and in the form required by law, and shall also cause a notice similar in substance to be published by two consecutive insertions in The San Diego Sun, a daily newspaper published and circulated in the City of San Diego, said newspaper being hereby designated by said Council for that purpose. And said Clerk is hereby further directed to post and publish the said notice, as above provided, at least ten days before the date set for the hearing of said protests. Passed and adopted by the said Council of the said City of San Diego, California, this 19th day of July, 1938, by the following vote, to-wit: YEAS-Councilmen: Crandall, Housh, Fish, Stannard, Siebert and Mayor Benbough NAYS-Councilmen: None ABSENT-Councilman: Wansley ATTEST: P.J.BENBOUCH Mayor of the City of San Diego, California. J.M.ASHLEY City Clerk of the City of San Diego, California (SEAL) By CLARK M. FOOTE, JR Deputy. I HEREBY CERTIFY that the above and foregoing resolution was passed by the Council of the said City of San Diego, at the time and by the vote, above stated. J.M.ASHLEY City Clerk of the City of San Diego, California (SEAL) By CLARK M. FOOTE, JR Deputy. RESOLUTION NO. 67899 DIRECTING NOTICE INVITING SEALED PROPOSALS. UNIVERSITY AVENUE LIGHTING DISTRICT NO. 3. BE IT RESOLVED by the Council of the City of San Diego, California, as follows: That the City Clerk of the City of San Diego, California, be, and he hereby is, directed to publish for two days, in the newspaper hereinafter designated, in the manner and form required by law, notice inviting sealed proposals or bids for doing all of the following work, to-wit:

The furnishing of electric current for the lighting of the ornamental street

lights located on the following streets, in the City of San Diego, California, to-wit: UNIVERSITY AVENUE, between Boundary Street and Euclid Avenue;

34TH STREET, between the westerly prolongation of the north line of University Avenue and the westerly prolongation of the south line of Lot 4, Block 192, Amended Map of City Heights; and

43RD STREET, between the south line of University Avenue and a line parallel to and distant 150 feet south of the south line of University Avenue.

Such furnishing of electric current shall be for a period of one year from and including August 7, 1938, to-wit, to and including August 6, 1939.

All of said work shall be done strictly in accordance with the plans and specifications contained in the report of the City Engineer of said City, being document entitled, "Engineer's Report and Assessment for University Avenue Lighting District No. 3," filed May 27, 1938 in the office of the City Clerk of said City.

That The SAN DIEGO SUN, a daily newspaper, published and circulated and of general circulation in said City of San Diego, is hereby designated as the newspaper in which said notice inviting sealed proposals for doing the said work, shall be published, in the manner and form, and by the persons required by law.

Passed and adopted by the said Council of the said City of San Diego, California, this 19th day of July, 1938, by the following vote, to-wit: YEAS-Councilmen: Crandall, Housh, Fish, Stannard, Siebert and Mayor Benbough

NAYS-Councilmen: None

ABSENT-Councilman: Wansley

ATTEST: P.J.BENBOUGH Mayor of the City of San Diego, California J.M.ASHLEY City Clerk of the City of San Diego, California By CLARK M. FOOTE, JR Deputy.

(SEAL)

I HEREBY CERTIFY that the above and foregoing resolution was passed by the Council of the said City of San Diego, at the time and by the vote above stated. J.M.ASHLEY

(SEAL)

(SEAL)

City Clerk of the City of San Diego, California. By CLARK M. FOOTE, JR

Deputy.

125

RESOLUTION NO. 67900

BE IT RESOLVED by the Council of the City of San Diego, as follows: That the Purchasing Agent of the City of San Diego be, and he is hereby authorized in conjunction with the Purchasing Agent of the County of San Diego, to arrange for and obtain for the joint benefit of said City and said County, additional fire insurance upon the joint City and County Administration Building on the Civic Center Site, in such form as shall be approved by the City Attorney and the District Attorney, in an amount, which together with said insurance hitherto obtained and in force, shall be limited to \$150,000, at an annual premium of \$468.00; also additional public liability insurance in such form as shall be approved by the City Attorney and the District Attorney, in an amount limited to \$50,000 for one person in any one accident, and \$100,000 for two or more persons in any one accident.

BE IT FURTHER RESOLVED, that one-half the cost of obtaining said insurance shall be paid by the City of San Diego and one-half thereof shall be paid by the County of San Diego, from the Civic Center Completion Construction Fund.

BE IT FURTHER RESOLVED, that this resolution shall be null and void and of no force and effect unless and until the Board of Supervisors of the County of San Diego shall have passed and adopted a resolution identical in substance and effect. Approved as to form by: H.B.DANIEL

Passed and adopted by the said Council of the said City of San Diego, California, this 19th day of July, 1938, by the following vote, to-wit: YEAS-Councilmen: Crandall, Housh, Fish, Stannard, Siebert and Mayor Benbough NAYS-Councilmen: None ABSENT-Councilman: Wansley

ATTEST: P.J.BENBOUGH Mayor of the City of San Diego, California J.M.ASHLEY City Clerk of the City of San Diego, California By CLARK M. FOOTE, JR Deputy. I HEREBY CERTIFY that the above and foregoing resolution was passed by the Council of the said City of San Diego, at the time and by the vote, above stated. M AQUITV

| | | | J • M• ADRIE I |
|--------|---|---|---|
| (SEAL) | • | · | City Clerk of the City of San Diego, California |
| | | · | By CLARK M. FOOTE, JR |
| | | • | Deputy. |
| | | • | |

RESOLUTION NO. 67901

BE IT RESOLVED by the Council of the City of San Diego, as follows: That the Mayor of the City of San Diego and the City Clerk of the City of San Diego be, and they are hereby authorized and directed to execute for and on behalf of, and as the act and deed of the City of San Diego, a municipal corporation in the County of San Diego, State of California, an indenture of deed granting and conveying to the United States of America all that real property situated in the City of San Diego, County of San Diego, State of California, bounded and described as follows, to-wit:

PARCEL NO. 1: Beginning at the northeast corner of Block 18, according to Map of Municipal Tidelands Subdivision Tract No. 1, filed in the office of the City Clerk of the City of San Diego and numbered Document No. 100007; thence north 89° 58' 20" west along the northerly boundary of said Block 18, 200 feet to its northwesterly corner; thence south 0° 01' 40" West on a line paralleled to and distant 200 feet easterly from the existing U.S. Bulkhead line for the Bay of San Diego, a distance of 300.15 feet to a point; thence south 89° 58' 20" east atright angles to last described course a distance of 200 feet to a point; thence north 0° 01' 40" east at right angles to the last described course, a distance of 300.15 feet to the point or place of beginning, containing 60,030 square feet, or 1.3781 acres, of land.

PARCEL NO. 2: Beginning at the northwesterly corner of Block 19, according to Map of Municipal Tidelands Subdivision Tract No. 1, filed in the office of the City Clerk of The City of San Diego, and numbered Document No. 100007; thence south 0° 01' 40" west on a line paralleled to and distant 500 feet easterly from the existing U.S.Bulkhead Line for the Bay of San Diego a distance of 300.15 feet to a point; thence south 89° 58' 20" east at right angles to the last described course a distance of 180.16 feet to a point; thence north 0° Ol' 40" east on a line parallel to and distant 680.16 feet easterly from the said U.S.Bulk-head Line a distance of 300.15 feet to a point; thence north 89° 58' 20" west at right angles

to the last described course a distance of 180.18 feet to the point or place of beginning, containing 54,075 square feet, or 1.2414 acres, of land;

IN EXCHANGE for the reconveyance to the City of San Diego by the United States Government of a portion of the former military reservation heretofore known as the San Diego Barracks, situated in the City of San Diego, State of California, comprising Block 31 of New San Diego, according to the map of New San Diego made by A.B. Gray and J.D.Johns, and on file in the office of the County Recorder of San Diego County, said lot being also shown on P.W.drawing numbered NT4-4/N1-13(2), bearing the legend "Naval Operating Base, San Diego, California, Supply Depot, Block 31 -- New San Diego, Transferred from War Department to Navy Department by Executive Order 7451 dated September 17, 1936."

Said grant and conveyance was authorized and approved by vote of a majority of electors of said The City of San Diego, voting on the question of authorizing and approving said grant at the regular Municipal Election held in said City on the 27th day of April, 1937, pursuant to the authorization of that certain Act of the Legislature of the State of California, entitled, "An Act authorizing and empowering any municipal corporation to which tidelands and submerged lands, situated within the limits thereof, have been, or may hereafter be granted by the State of California, to grant all or any portion of such lands to the United States for public or governmental (including military or naval) purposes, and validating and confirming grants of such lands made by such municipal corporations to the United States," approved June 14, 1929, in Stats. 1929, Chap. 808; and pursuant to the authoriza-tion of that certain act of the Legislature of the State of California, entitled, "An Act to make available for the use of the United States government suitable places in this state for the public defense, and for that purpose authorizing any county or municipal corporation now or hereafter organized to incur indebtedness, issue nogotiable bonds, levy taxes to pay the principal and interest thereof, acquire by condemnation or otherwise land within the county or municipal corporation and in consideration of the benefits to be derived therefrom by such county or municipal corporation to convey the same to the United States; con-

ferring on such counties and municipal corporations the power of eminent domain for the purposes of this act and providing the procedure therefor; granting the consent of the state to such conveyance and ceding exclusive jurisdiction to the United States over the land so conveyed," approved May 27, 1921, in Stats. 1921, Chap. 459. Approved as to form by: H.B.DANIEL Passed and adopted by the said Council of the said City of San Diego, California, this 19th day of July, 1938, by the following vote, to-wit: YEAS-Councilmen: Crandall, Housh, Fish, Stannard, Siebert and Mayor Benbough NAYS-Councilmen: None ABSENT-Councilman: Wansley ATTEST: P.J.BENBOUGH Mayor of the City of San Diego, California. J.M.ASHLEY (SEAL) City Clerk of the City of San Diego, California By CLARK M. FOOTE, JR Deputy. I HEREBY CERTIFY that the above and foregoing resolution was passed by the Council of the said City of San Djego, at the time and by the vote. above stated. J.M.ASHLEY (SEAL) City Clerk of the City of San Diego, California By CLARK M. FOOTE, JR Deputy. RESOLUTION NO. 67902 WHEREAS, The City of San Diego in the immediate future will invite sealed proposals by advertising in a newspaper of general circulation in the City of San Diego, for the reconstruction of the Lockwood Mesa-Torrey Pines Pipeline; NOW, THEREFORE, BE IT RESOLVED by the Council of the City of San Diego, as follows: That in accordance with Section 193 of the Charter of the City of San Diego, the City Council has ascertained the general prevailing rate of per diem wages and rates for legal holidays and overtime work in the locality in which this work is to be performed, for each classification or type of workman or mechanic needed to execute the contract which will be awarded the successful bidder. The prevailing rates so determined are as follows: Classification: Eight Hour Hourly Rates for Legal Day. Per Wage Holidays and Diem Wage RateOvertime. Auto Mechanic \$ 6.00 \$.75 Time and 1/2Blacksmiths 6.00 .75 Time and 1/2Blade Men .75 6.00 Time and 1/2Backfill Machine Operator 6.00 .75 Time and 1/2Bulldozer Operators 6.00 .75 Time and 1/2Carpenters 8.00 Time and 1/21.00 Caulkers 6.00 •75 Time and 1/2 Cement Finishers 10.00 1.25 Time and 1/2Clerks 6.00 .75 Time and 1/2Compressor Operators 10.00 1.25 Time and 1/2Concrete Mixermen 10.00 1.25 Time and 1/2Concrete Spreaders .62-1/2 Time and 1/2 .5.00 Concrete Tampers .62-1/2 Time and 1/2 5.00 Crane Operators 9.00 1.12-1/2 Time and 1/2 Dragline Operators 10.00 1.25 Time and 1/2.87-1/2 Time and 1/2 Drillers 7.00 .75 Drill Sharpeners Time and 1/26.00 Electricians 10.00 1.25 Time and 1/2Hoist Operators 10.00 1.25 Time and 1/2Laborers, Common 5.00 .62-1/2 Time and 1/2 .75 Time and 1/2 Materialmen 6.00 .75 Mechanics 6.00 Time and 1/2Mechanic Trouble Shooters 6.00 .75 Time and 1/2Time and 1/2Painters 8.00 1.00 Pipe Layers 6.00 •75 Time and 1/2Pipe Fitters . 1.25 10.00 Time and 1/2Pipe Wrappers Time and 1/2 5.60 .70 .75 ' Time and 1/2 6.00 Powdermen 4 Time and 1/2 Pump Men 6.00 .75 Reinforcing Steel Workers (Placers and Tiers) 9.00 1.12-1/2 Time and 1/2 Road Grader Operators Time and 1/2 6.00 .75 Shovel Operators: 1 yard or over 1.25 Time and 1/210.00 Time and 1/2Under 1 yard 8.00 1.00 Shovel Cranesmen 1.12-1/2 Time and 9.00 Shovel Firemen 7.00 .87-1/2 Time and 1/2 Shovel Oilers .75 Time and 1/26.00 Structural Steel Workers 1.37-1/2 Time and 1/2 11.00 .62-1/2 Time and 1/2 Teamsters 5.00 Tractor Operators over 50 H.P. Time and 1/2 10.00 1.25 Tractor Operators under 50 H.P. 6.00 .75 Time and 1/2Timekeepers 6.00 n.75 Time and 1/2Trenching Machine Operators 10.00 Time and 1/21.25 Truck Drivers under 15,500# 5.44 Time and 1/2•68 Truck Drivers over 15,500# 6.00 •75 Time and 1/25.00 .62-1/2 Time and 1/2 Watchmen 1.37-1/2 Time and 1/2 Welders 11.00 Yarners Time and 1/25.60 .70 Legal holidays including Sundays, and Saturdays where crafts work a five-day work week. and other overtime when permitted by law, to be paid for at the rate of time and onehalf. Approved as to form by: H.B.DANIEL Passed and adopted by the said Council of the said City of San Diego, California, this 19th day of July, 1938, by the following vote, to-wit: YEAS-Councilmen: Crandall, Housh, Fish, Stannard and Siebert NAYS-Councilmen: None ABSENT-Councilman: Wansley and Mayor Benbough ATTEST: JOHN S. SIEBERT Vice Mayor of the City of San Diego, California. J.M.ASHLEY (SEAL) City Clerk of the City of San Diego, California By CLARK M. FOOTE, JR Deputy.

126

I HEREBY CERTIFY that the above and foregoing resolution was passed by the Council of the said City of San Diego, at the time and by the vote, above stated. J.M.ASHLEY City Clerk of the City of San Diego, California. (SEAL) By CLARK M. FOOTE, JR' Deputy. RESOLUTION NO. 67903 WHEREAS, the contract documents, including the drawings and specifications, for the reconstruction of the Lockwood Mesa-Torrey Pines Pipeline, have been filed in the office of the City Clerk of the City of San Diego on the 19th day of July, 1938, and endorsed: "Notice to Contractors, Instructions to Bidders, Proposal, Drawings and Specifications, Lockwood Mesa-Torrey Pines Pipeline Reconstruction, Federal Works Project California 1526-F, Public Works Administration"; and WHEREAS, said contract documents, together with said drawings and specifications, have been submitted to the Council for approval; NOW, THEREFORE, BE IT RESOLVED by the Council of the City of San Diego, as follows: That the contract documents, including the drawings and specifications, filed in the office of the City Clerk on the 19th day of July, 1938, and endorsed: "Notice to Contractors, Instructions to Bidders, Proposal, Drawings and Specifications, Lockwood Mesa-Torrey Pines Pipeline Reconstruction. Federal Works Project California 1526-F, Public Works Administration," bearing official Document No. 309045, be, and the same are hereby approved BE IT FURTHER RESOLVED that the Purchasing Agent be, and he is hereby authorized and directed to proceed to publish in accordance with the law notice to contractors calling for bids for the reconstruction of the Lockwood Mesa-Torrey Pines Pipeline, in accordance with the contract documents, including the drawings and specifications, hereinabove referred to. Presented by: R.W.FLACK Approved as to form by: H.B.DANIEL Passed and adopted by the said Council of the said City of San Diego, California, this 19th day of July, 1938, by the following vote, to-wit: YEAS-Councilmen: Crandall, Housh, Fish, Stannard and Siebert NAYS-Councilmen: None ABSENT-Councilman: Wansley and Mayor Benbough ATTEST: JOHN S. SIEBERT Vice Mayor of the City of San Diego, California. J.M.ASHLEY (SEAL) City Clerk of the City of San Diego, California By CLARK M. FOOTE, JR Deputy. I HEREBY CERTIFY that the above and foregoing resolution wasepassed by the Council of the said City of San Diego, at the time and by the vote, above stated. J.M.ASHLEY City Clerk of the City of San Diego, California (SEAL) By CLARK M. FOOTE, JR Deputy. RESOLUTION NO. 67904 WHEREAS, The City of San Diego and the County of San Diego in the immediate future will invite sealed proposals by advertising in a newspaper of general circulation in The City of San Diego for furnishing and installing complete the vault doors in the San Diego City and County Administration Building, Civic Center, San Diego, California; and likewise for the furnishing and installing complete therein the burglar alarm system; and likewise for the furnishing and installing complete therein the electrical fixtures; NOW, THEREFORE, BE IT RESOLVED by the Council of the City of San Diego, as follows: That in accordance with the Charter of the City of San Diego, and particularly Section 193 thereof, the City Council has ascertained the general prevailing rate of per diem wages and rates for legal holiday and overtime work in the locality in which this work is to be performed, for each classification or type of workman or mechanic needed to execute the contracts which will be awarded the successful bidders. The prevailing rates so determined are as follows: Position 8 Hour Day Pay Scale Day Asbestos Workers \$10.00 , 12.00

Bricklayer Bricklayers' Tenders Blacksmith Carpenter (Rough and Finish) Composition Floor Finisher <u>Pay Scale Day</u> \$10.00 12.00 7.00 6.00 8.00 10.00 127

| | Cement Finishers | | 10.00 | | |
|--------|---|---------|-------|--|--|
| ·· · , | Caulkers | | 6.00 | | |
| | Clerks | | 6.00 | | |
| | Compressor Operator | | 10.00 | | |
| | Concrete Mixermen | | 10.00 | | |
| | Concrete Spreaders | 1 | 5.00 | | |
| | Concrete Tampers | • | 5.00 | | |
| | Electrical Workers | | 10:00 | | |
| | Engineers - hoisting, portable, quarries, | | • | | |
| | tractors over 50 H.P. rollers, | mixers. | 10.00 | | |
| | Glass Workers | , | 8.00 | | |
| | Iron Workers: Ornamental, Structural, | • | | | |
| | Machinery Movers, etc. | | 11.00 | | |
| | Apprentices | | 6.00 | | |
| | Laborers, building and common | | 5.00 | | |
| | Laborers, cement | | 5.00 | | |
| | Millmen - Planing mill department | | 8.00 | | |
| | Millmen - sash and door | • | 7.00 | | |
| | Millwrights | | 9.00 | | |
| | Materialmen | | 6.00 | | |
| | Painters | | 8.00 | | |
| | Plasterers (6 Hour day) | | 9.00 | | |
| | Plasterers' Tenders (6 Hour Day) | | 8.10 | | |
| | Reinforcing Steel Workers | • | 9.00 | | |
| | Sheet Metal Workers | | 9.00 | | |
| | Teamsters | | 5.00 | | |
| | Tractor Operators - under 50 H.P. | | 6.00 | | |
| | Timekeepers | | 6.00 | | |
| | | | | | |
| | | | | | |

128Truck Driver - under 15,500 pounds 5.44 Truck Driver - over 15,500 pounds 6.00 Watchman 5.00 Welders 11.00 Skilled labor not hereinabove enumerated 8.00 Legal holidays, including Sundays, and Saturdays where crafts work a five day work week, and other overtime when permitted by law, to be paid for at the rate of time and one-half. BE IT FURTHER RESOLVED, that all of the above wage rates are based on an eighthour day, with the exception of the wage rates for plasterers and plasterers' tenders, which are based on a six-hour day. The hourly wage rate is the per diem rate hereinabove prescribed divided by the aforementioned number of hours constituting a working day. BE IT FURTHER RESOLVED that the above wage scale is applied only to public work done under contract, but said wage scale shall not apply to any work under contract ordered prior to the adoption of this resolution. Approved as to form by: H.B.DANIEL Passed and adopted by the said Council of the said City of San Diego, California, this 19th day of July, 1938, by the following vote, to-wit: YEAS-Councilmen: Crandall, Housh, Fish, Stannard and Siebert NAYS-Councilmen: None ABSENT-Councilman: Wansley and Mayor Benbough ATTEST: JOHN S. SIEBERT Vice Mayor of the City of San Diego, California. J.M.ASHLEY (SEAL) City Clerk of the City of San Diego, California By CLARK M. FOOTE, JR Deputy. I HEREBY CERTIFY that the above and foregoing resolution was passed by the Council of the said City of San Diego, at the time and by the vote, above stated. J.M.ASHLEY (SEAL) City Clerk of the City of San Diego, California By CLARK M. FOOTE, JR Deputy. RESOLUTION NO. 67905 WHEREAS, the contract documents, including specifications and drawings, for fur-nishing and installing complete the vault doors in the San Diego City and County Administration Building, Civic Center, San Diego, California, were filed in the office of the City Clerk of the City of San Diego on the 18th day of July, 1938, and endorsed: "CONTRACT DOCUMENTS INCLUDING SPECIFICATIONS FOR FURNISHING AND INSTALLING COMPLETE THE VAULT DOORS IN THE SAN DIEGO CITY AND COUNTY ADMINISTRATION BUILDING, CIVIC CENTER, SAN DIEGO, CALIFORNIA:" and which said contract documents, including specifications and drawings bear official Document No. 309032; and WHEREAS, said contract documents have been submitted to this Council for approval; NOW, THEREFORE, BE IT RESOLVED by the Council of the City of San Diego, as follows: That the contract documents, including Notice Inviting Bids, Information for Bidders, Proposal, Affidavit, Guaranty of Bonds, Bidder's Statement of Experience and References, Bidder's Statement of Equipment, Form of Contract, Performance Bond, Labor and Material Bond, together with the Specifications and Drawings, for furnishing and installing complete the Vault Doors in the San Diego City and County Administration Building, Civic Center, San Diego, California, filed and endorsed as aforesaid, be, and the same are hereby approved. BE IT FURTHER RESOLVED, that the City Purchasing Agent be, and he is hereby authorized and directed to proceed, jointly, with the Purchasing Agent of the County of San Diego, to publish in accordance with law notice to contractors calling for bids for furnighing and installing complete said vault doors in said building, in accordance with the contract documents, including the specifications and drawings, hereinabove referred to. BE IT FURTHER RESOLVED, that this resolution shall be null and void, and of no force and effect unless and until the Board of Supervisors of the County of San Diego shall have passed and adopted a resolution identical in substance and effect. Presented by: Approved as to form by: H.B.DANIEL. Passed and adopted by the said Council of the said City of San Diego, California, this 19th day of July, 1938, by the following vote, to-wit: YEAS-Councilmen: Crandall, Housh, Fish, Stannard and Siebert NAYS-Councilmen: None ABSENT-Councilman: Wansley and Mayor Benbough

ATTEST: JOHN S. SIEBERT

Vice Mayor of the City of San Diego, California. J.M.ASHLEY (SEAL) (SEAL) I HEREBY CERTIFY that the above and foregoing resolution was passed by the Council of the said City of San Diego, at the time and by the vote, above stated. J.M.ASHLEY (SEAL) City Clerk of the City of San Diego, California By CLARK M. FOOTE, JR City Clerk of the City of San Diego, California By CLARK M. FOOTE, JR Deputy. R E S O L U T I O N NO. 67906 WHEREAS, the contract documents, including specifications and drawings, for furnishing and installing complete the electrical fixtures in the San Diego City and County Ad-

nishing and installing complete the electrical fixtures in the San Diego City and County Administration Building, Civic Center, San Diego, California, were filed in the office of the City Clerk of the City of San Diego on the 18th day of July, 1938, and endorsed: "CONTRACT DOCUMENTS INCLUDING SPECIFICATIONS FOR FURNISHING AND INSTALLING COMPLETE

THE ELECTRICAL FIXTURES IN THE SAN DIEGO CITY AND COUNTY ADMINISTRATION BUILDING, CIVIC CEN-TER, SAN DIEGO, CALIFORNIA";

and which said contract documents, including specifications and drawings, bear official Document No. 309031; and

WHEREAS, said contract documents have been submitted to the Council for approval; NOW, THEREFORE,

BE IT RESOLVED by the Council of the City of San Diego, as follows:

That the Contract Documents, including Notice Inviting Bids, Information for Bidders, Proposal, Affidavit, Guaranty of Bonds, Bidder's Statement of Experience and References,

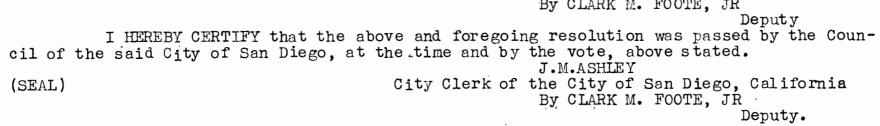
Bidder's Statement of Equipment, Form of Contract, Performance Bond, Labor and Material Bond, together with the Specifications and Drawings, for furnishing and installing complete the Electrical Fixtures in the San Diego City and County Administration Building, Civic Center, San Diego, California, filed and endorsed as aforesaid, be, and the same are hereby approved. BE IT FURTHER RESOLVED, that the City Purchasing Agent be, and he is hereby authorized and directed to proceed, jointly, with the Purchasing Agent of the County of San Diego, to publish in accordance with law notice to contractors calling for bids for furnishing and installing complete said electrical fixtures in said building, in accordance with the Contract Documents, including the specifications and drawings, hereinabove referred to. BE IT FURTHER RESOLVED, that this resolution shall be null and void, and of no force and effect unless and until the Board of Supervisors of the County of San Diego shall have passed and adopted a resolution identical in substance and effect. Approved as to form by: H.B.DANIEL Passed and adopted by the said Council of the said City of San Diego, California, this 19th day of July, 1938, by the following vote, to-wit: YEAS-Councilmen: Crandall, Housh, Fish, Stannard and Siebert NAYS-Councilmen: None ABSENT-Councilman: Wansley and Mayor Benbough ATTEST: JOHN S. SIEBERT Vice Mayor of the City of San Diego, California J.M.ASHLEY City Clerk of the City of San Diego, California (SEAL) By CLARK M. FOOTE, JR Deputy. I HEREBY CERTIFY that the above and foregoing resolution was passed by the Coundil of the said City of San Diego, at the time and by the vote, above stated. J.M.ASHLEY (SEAL) City Clerk of the City of San Diego, California By CLARK M. FOOTE, JR Deputy. RESOLUTION NO. 67907 WHEREAS, the contract documents, including specifications and drawings, for furnishing and installing complete the burglar alarm systems in the San Diego City and County Administration Building, Civic Center, San Diego, California, were filed in the office of the City Clerk of the City of San Diego on the 18th day of July, 1938, and endorsed: "CONTRACT DOCUMENTS INCLUDING SPECIFICATIONS FOR FURNISHING AND INSTALLING COMPLETE THE BURGLAR ALARM SYSTEMS IN THE SAN DIEGO CITY AND COUNTY ADMINISTRATION BUILDING, CIVIC CENTER, SAN DIEGO, CALIFORNIA"; and which said contract documents, including specifications and drawings bear official Docu ment No. 309030; and WHEREAS, said contract documents have been submitted to the Council for approval; NOW, THEREFORE. BE IT RESOLVED by the Council of the City of San Diego, as follows: That the Contract Documents, including Notice Inviting Bids, Information for Bidders, Proposal, Affidavit, Guaranty of Bonds, Bidder's Statement of Experience and Refer ences, Bidder's Statement of Equipment, Form of Contract, Performance Bond, Labor and Mater ial Bond, together with the Specifications and Drawings, for furnishing and installing complete the Burglar Alarm Systems in the San Diego City and County Administration Building, Civic Center, San Diego, California, filed and endorsed as aforesaid, be, and the same are hereby approved. BE IT FURTHER RESOLVED, that the City Purchasing Agent, be, and he is hereby authorized and directed to proceed, jointly, with the Purchasing Agent of the County of San Diego, to publish in accordance with law notice to contractors calling for bids for furnishing and installing complete said burglar alarm systems in said building, in accordance with the contract documents, including the specifications and drawings, hereinabove re ferred to. BE IT FURTHER RESOLVED, that this resolution shall be null and void, and of no force and effect unless and until the Board of Supervisors of the County of San Diego shall have passed and adopted a resolution identical in substance and effect. Approved as to form by: H.B.DANIEL Passed and adopted by the said Council of the said City of San Diego, California, this 19th day of July, 1938, by the following vote, to-wit: YEAS-Councilmen: Crandall, Housh, Fish, Stannard and Siebert NAYS-Councilmen: None ABSENT-Councilman: Wansley and Mayor Benbough ATTEST: JOHN S. SIEBERT Vice Mayor of the City of San Diego, California. J.M.ASHLEY

(SEAL)

)

City Clerk of the City of San Diego, California

129



RESOLUTION NO. 67908

BE IT RESOLVED by the Council of the City of San Diego, as follows: That the City Engineer is hereby directed to furnish the Council with a diagram of the property affected and benefited by the work and improvement on Alley in Block 166, University Heights, as particularly described in Resolution of Intention No. 67402 and to be assessed to pay the expenses thereof.

R E S O L U T I O N, NO. 67909.

BE IT RESOLVED by the Council of the City of San Diego, as follows:

That the City Engineer is hereby directed to furnish the Council with a diagram of the property affected and benefited by the work and improvement on Plum Street, between Dumas Street and Browning Street, as particularly described in Resolution of Intention No. 67451 and to be assessed to pay the expenses thereof. 130

RESOLUTION NO. 67910

BE IT RESOLVED by the Council of the City of San Diego, as follows: That the City Engineer is hereby directed to furnish the Council with a diagram of the property affected and benefited by the work and improvement on A Street and 17th Street, as particularly described in Resolution of Intention No. 67449 and to be assessed to pay the expenses thereof.

RESOLUTION NO. 67911

BE IT RESOLVED by the Council of the City of San Diego, as follows: That any liability under the bond of Frank Kimball executed by the said Frank Kimball and the Fidelity & Deposit Company of Maryland, dated August 26, 1937, for any acts of said Frank Kimball in the performance of his duty as Water Bill Collector, Normal Heights, on and after June 19, 1938, be considered as not covered by the terms of said bond; and that from and after said date of June 19, 1938, said Fidelity & Deposit Company of Maryland as Surety, be released from future liability for any act committed by the said Frank Kimball subsequent to said date. Approved as to form by: J.H.MCKINNEY.

RESOLUTION NO. 67912

BE IT RESOLVED by the Council of the City of San Diego, as follows: That the advertisement in the San Diego Sun, at a cost of \$12.00, is hereby authorized and approved. This advertisement was in the special edition of July 16th, in honor of the visit of the President of the United States to San Diego.

RESOLUTION NO. 67913

BE IT RESOLVED by the Council of the City of San Diego, as follows: That the bid of the Herman Goldberger Agency to furnish the City of San Diego with newspaper and magazine subscriptions for the Public Library, for the sum of \$1384.95 be, and the same is hereby accepted; and the contract for furnishing same is hereby awarded to said

Herman Goldberger Agency.

BE IT FURTHER RESOLVED that the City Manager of the City of San Diego is hereby authorized and instructed to enter into and execute on behalf of the City of San Diego, a contract with said Herman Goldberger Agency, for furnishing of said newspaper and magazine subscriptions, pursuant to the plans and specifications therefor on file in the office of the City Clerk.

Approved as to form: H.B.DANIEL

CERTIFICATE OF CITYTAUDITOR AND COMPTROLLER. I HEREBY CERTIFY that the indebtedness and obligation to be incurred by the contract or agreement authorized by the hereto a attached resolution, can be incurred without the violation of any of the provisions of the Charter of the City of San Diego; and I do hereby further certify, in conformity with the requirements of Section 80 of the Charter of the City of San Diego, that sufficient moneys to meet the obligations of said contract are actually in the Treasury, or are anticipated to come into the Treasury, to the credit of the appropriation from which the same are to be drawn, and that the said moneys now actually in the Treasury, together with the moneys anticipated to come into the Treasury, to the credit of said appropriation, are otherwise unencumbered.

Dated July 18, 1938.

G.F.WATERBURY

Auditor and Comptroller of the City of San Diego, California. To be paid out of Series F.D. Library Fund, Item 353. Periodicals. Limited to \$1,384.95.

R E S O L U T I O N NO. 67914

BE IT RESOLVED by the Council of the City of San Diego, as follows: That the Council hereby extends a vote of appreciation to Representative Ed. V. Izac for his efforts in forwarding the interests of the City of San Diego in Washington, D.C.

RESOLUTION NO. 67915

BE IT RESOLVED by the Council of the City of San Diego, as follows:

That permission be, and it is hereby granted to E.R.Applegate, 702 Forward Street, Bird Rock, to erect and operate a second dwelling on Lots 1 and 2, Block 12, Bird Rock Addition, in Zone R-1.

That a variance to the restrictions of Ordinance No. 13294, of the Ordinances of the City of San Diego, California, be and it is hereby granted, in so far as said restrictions relate to the property mentioned above.

RESOLUTION NO. 67916

BE IT RESOLVED by the Council of the City of San Diego, as follows: The Council hereby extends a vote of commendation for the efficient handling of details of the reception for President Franklin D. Roosevelt, on July 16, 1938, to the following: Rear Admiral Sinclair Gannon, U.S.N., his staff and men. Major General McC. Little, U.S.M.C., his staff and men. Captain Paul P. Blackburn, U.S.N. Major J.P.Jacobs, U.S.A., Fort Rosecrans, his staff and men. Mayor P.J.Benbough City Manager Robt. W. Flack, and his departments. The Park Department. Public Works Administration. Works Progress Administration. RESOLUTION NO. 67917 BE IT RESOLVED by the Council of the City of San Diego, as follows: That the City Engineer and right-of-way agent are hereby authorized to obtain, if possible, the easements for an extension of Scott Street and a portion of Bessemer Street, as shown on map contained in Document No. 309005. RESOLUTION NO. 67918 BE IT RESOLVED by the Council of the City of San Diego, as follows: That the question of a proposed election on sewer matters is hereby referred to Councilmen John S. Siebert, with the thought that the election might be held at the same time as the proposed election for school board bonds.

BE IT RESOLVED by the Council of the City of San Diego, as follows:

That the claim of Charles H. Adams, 4561 - 35th Street, filed on July 13th, 1938, against the City of San Diego, in the amount of \$5.00, alleged to be due on account of property damage caused by a police department horse which kicked and damaged the fender of claimant's automobile, is hereby granted.

The City Auditor is hereby authorized and directed to pay Charles H. Adams the sum of \$5.00, in full settlement of this claim, from the Small Claims Payment Fund.

RESOLUTION NO. 67920

BE IT RESOLVED by the Council of the City of San Diego, as follows: That the claim of Mrs. Earl W. Oates, filed on July 9th, 1938, against the City of San Diego, in the amount of \$2.10, alleged to be due on account of property damage caused by a ball from Central Playground breaking a window in her home, is hereby granted. The City Auditor is hereby authorized and directed to pay \$2.10 to Mrs. Earl W. Oates in full settlement of this claim, from the Small Claims Payment Fund.

RESOLUTION NO. 67921

BE IT RESOLVED by the Council of the City of San Diego, as follows: That the claim of Margaret Swanson, as Guardian of Betty Phillips, 2644 Logan Avenue, filed on July 1st, 1938, against the City of San Diego, in the amount of \$150.00; alleged to be due on account of personal injuries sustained by said Betty Phillips, and expenses incident thereto, allegedly caused by a pole or log rolling upon her foot; be and said claim is hereby denied.

RESOLUTION NO. 67922

WHEREAS, upon the execution of a certain contract between the City of San Diego and the San Diego Hog Producers Association on or about April 9, 1934, said Association, in lieu of a surety bond, provided for in said contract, delivered to the City \$5,000 in United States Government bonds guaranteeing the faithful performance of said contract; and WHEREAS, by act of the City Council on or about June 23, 1938 said contract was

terminated and is no longer in force and effect; and

WHEREAS, demand has been made upon The City of San Diego for the return of said bonds, no cause appearing why said bonds should not be returned to said Association; NOW, THEREFORE,

BE IT RESOLVED, by the Council of the City of San Diego, as follows:

That the City Treasurer of the City of San Diego be, and he is hereby authorized and directed to return all of said bonds to the San Diego Hog Producers Association upon receipt from said Association of a release relieving the City of San Diego from all liability of any nature for the retention of said bonds under the terms and conditions of said contract. Approved as to form by: D.L.AULI

Passed and adopted by the said Council of the said City of San Diego, California, this 19th day of July, 1938, by the following vote, to-wit: YEAS-Councilmen: Crandall, Housh, Fish, Stannard, Siebert and Mayor Benbough NAYS-Councilmen: None ABSENT-Councilman: Wansley

ATTEST: P.J.BENBOUGH Mayor of the City of San Diego, California J.M.ASHLEY (SEAL) City Clerk of the City of San Diego, California By CLARK M. FOOTE, JR Deputy. I HEREBY CERTIFY that the above and foregoing resolution was passed by the Council of the said City of San Diego, at the time and by the vote, above stated. J.M.ASHLEY (SEAL) City Clerk of the City of San Diego, California By CLARK M. FOOTE, JR

Deputy.

131

RESOLUTION NO. 67923

BE IT RESOLVED by the Council of the City of San Diego, as follows: That the petition of San Diego Lodge No. 168, B.P.O.E., by Henry E. Krutz, under date of July 19th, 1938, for permission to place booths at Fourth Avenue and Broadway, also at Sixth Avenue and Broadway, for one week beginning July 29th, for ticket sales for Charity Day at Del Mar Turf Club on August 4th, 1938, be and said petition is hereby referred to the Social Welfare Director with power to act.

I HEREBY CERTIFY that the above and foregoing is a full, true and correct copy of Resolutions Nos. 67891, 67892, 67893, 67894, 67895, 67896, 67897, 67898, 67899, 67900, 67901, 67902, 67903, 67904, 67905, 67906, 67907, 67908, 67909, 67910, 67911, 67912, 67913, 67914, 67915, 67916, 67917, 67918, 67919, 67920, 67921, 67922 and 67923 of the Resolutions of the City of San Diego, California, as passed and adopted by the Council of said City on the 19th day of Tuly 1939 the 19th day of July, 1938.

Ву

 $\sqrt{}$

J.M.ASHLEY City Clerk of the City of San Diego, California.

Helen m. Willig Deputy.

R E S O L U T I O N NO. 67924 MISSION BEACH LIGHTING DISTRICT NO.2.

BE IT RESOLVED by the Council of the City of San Diego, as follows: That the proposed assessment of four-fifths of the total amount of the costs and expenses of the work or improvement of furnishing electric current for the lighting of MISSION BOULEVARD, between the southerly extremity of said Mission Boulevard and the south-erly line of San Fernando Place, in Mission Beach, in the City of San Diego, California, to-gether with the maintenance of said mast arms, wires and lamps on said Mission Boulevard, between the limits above mentioned, made and filed with the Clerk of said Council by the City Engineer of said City of San Diego. City Engineer of said City of San Diego, and which said proposed assessment is contained in the document entitled, "Engineer's Report and Assessment for Mission Beach Lighting District No. 2," filed in the office of said City Clerk June 24, 1938, be, and the same is hereby confirmed.

BE IT FURTHER RESOLVED, that the report of said City Engineer, heretofore made and filed with the Clerk of said Council, being contained in said document hereinabove referred to, be, and the same is hereby adopted as a whole.

RESOLUTION OF INTENTION NO. 67925 ROSEVILLE LIGHTING DISTRICT NUMBER ONE.

RESOLVED that it is the intention of the Council of the City of San Diego, California, pursuant to the provisions of the "Lighting District Ordinance of 1938" to order the following work to be done and improvement to be made, in said City, to-wit:

The furnishing of electric current for the lighting of the ornamental street lights located on the following streets in the City of San Diego, California, to-wit:

VOLTAIRE STREET between Clove Street and Plum Street;

WHITTIER STREET between Clove Street and Locust Street;

XENOPHON STREET between Clove Street and Willow Street;

YONGE STREET, between Clove Street and Willow Street;

EDITH LANE for its entire length;

PLUM STREET between Udal Street and Yonge Street;

WILLOW STREET between Voltaire Street and Whittier Street;

Such furnishing of electric energy shall be for a period of one year from and including October 15, 1938, to-wit, to and including October 14, 1939.

Said work of improvement shall be done in all respects according to, at the places shown by, and of the materials provided for in the plans and specifications therefor to be hereafter prepared by the City Engineer of said City, and furnished to this Council, as hereinafter set forth.

That the exterior boundaries of the district in said City of San Diego to be benefited by said improvement, and to be assessed to pay the costs and expenses thereof, and to be known as the assessment district, are hereby specified as follows, to-wit:

Beginning at the most easterly corner of Lot 6, Block 208, Roseville; thence south westerly along the northwesterly line of Willow Street to the most southerly corner of Lot 7, Block 195, Roseville; thence northwesterly along the southwesterly lines of Lots 7 to 11 inclusive, in said Block 195, to the most westerly corner of said Lot 11; thence southwest-erly along a line parallel to and distant 50 feet southeasterly from the southeasterly line of Plum Street to a point distant 20 feet southwesterly from the northeasterly line of Whittier Street; thence southeasterly along a line parallel to and distant 20 feet southwesterly from the northeasterly line of Whittier Street to the southeasterly line of Willow Street; thence northeasterly along the southeasterly line of Willow Street to a point distant 100 feet northeasterly from the northeasterly line of Whittier Street; thence southeasterly along a line parallel to and distant 100 feet northeasterly from the northeasterly line of Whittier Street to the northwesterly line of Locust Street; thence southwesterly along the northwesterly line of Locust Street to the northeasterly line of Voltaire Street; thence northwesterly along the northeasterly line of Voltaire Street to the most westerly corner of Lot 19, Westcliffe; thence northeasterly along the northwesterly line of said Lot 19 and its northeasterly production to the northeasterly line of Edith Lane; thence northwesterly and northerly along the northeasterly and easterly lines of Edith Lane to an intersection with the easterly production of the southerly line of Lot 13, Westcliffe; thence westerly in a direct line to the southwesterly corner of said Lot 13; thence southerly along the easterly lines of Lot 11 and Lot 10, Westcliffe, to the most southerly corner of said Lot 10; thence northwesterly along the southwesterly line of said Lot 10 to the most westerly corner thereof; thence northwesterly in a direct line to the most westerly corner of Lot 6, Block 180, Roseville; thence northeasterly along a line parallel to and distant 50 feet northwesterly from the northwesterly line of Willow Street to a point distant 20 feet northeasterly from the southwesterly line of Whittier Street; thence northwesterly along a line parallel to and distant 20 feet northeasterly from the southwesterly line of Whittier Street to a point 50 feet southeasterly from the southeasterly line of Plum Street; thence southwesterly along a line parallel to and distant 50 feet southeasterly from the southeasterly line of Plum Street to a point distant 100 feet southwesterly from the southwesterly line of Voltaire Street; thence northwesterly along a line parallel to and distant 100 feet southwesterly from the southwesterly line of Voltaire Street to the southeasterly line of Clove Street; thence northeasterly along the southeasterly line of Clove Street to a point distant 100 feet northeasterly from the northeasterly line of Voltaire Street; thence southeasterly along a line parallel to and distant 100 feet northeasterly from the northeasterly line of Voltaire Street to a point distant 150 feet northwesterly from the northwesterly line of Flum Street; thence northeasterly along a line parallel to and distant 150 feet northwester ly from the northwesterly line of Plum Street to the southwesterly line of Yonge Street; thence southeasterly along the southwesterly line of Yonge Street a distance of 100 feet to a point; thence northeasterly along g line parallel to and distant 50 feet northwesterly from the northwesterly line of Plum Street to a point distant 100 feet northeasterly from the northeasterly line of Yonge Street; thence southeasterly along a line parallel to and distant 100 feet northeasterly from the northeasterly line of Yonge Street to the point or place of beginning; excepting therefrom all public streets, roads, alleys, avenues and high-

ways.

Said Council does hereby order that the entire amount of the costs and expenses of said improvement shall be assessed upon the district above described.

That the proposed improvement is hereby referred to the City Engineer of said City, and said City Engineer is hereby directed to make and file, with the Clerk of said Council, a report, in writing, presenting the following:

1. Plans and specifications for the work required in order to make said improvements;

2. An estimate of the cost of said improvement and of the incidental expenses in connection therewith;

3. A diagram showing the district referred to, and also the boundaries and dimensions of the respective subdivisions of the land within said district, each of which subdivisions shall be given a separate number in red ink upon said diagram.

4. A proposed assessment of the total amount of the costs and expenses of the proposed improvement upon the several subdivisions of land in said district in proportion to the estimated benefits to be received by such subdivisions, respectively, from said improvement. Said assessment shall refer to such subdivisions upon said diagram by the respective red ink numbers thereof, and shall show the names of the owners, if known, otherwise designating them as unknown. No mistake in the name of the ownerof any parcel of land shall affect the validity of the assessment thereon.

the validity of the assessment thereon. 5. BE IT FURTHER RESOLVED, that this Council by virtue of authority vested in it by provisions of "Lighting District Ordinance of 1938" does hereby determine to exercise the right, to the exclusion of all other bidders, to acquire in the name of the City of San Diego, California, at the sale for any delinquency arising from the non-payment of any assessment which shall be made and levied in these proceedings, any lien which shall accrue, or any property which is required to be sold, under the provisions of said ordinance appertaining to said proceedings, for the non-payment of any such assessment or any delinquency incurred by the non-payment thereof.

6. That the Auditor and Comptroller of the City of San Diego, California, be, and he is hereby designated for the purpose and is hereby directed to attend at any sale of property to be made for any delinquency of any assessment to be made and levied in this proceeding and at such sale he is hereby empowered to bid in and acquire, in the name of the City of San Diego, California, to the exclusion of other bidders, all liens and delinquent property at such delinquent sales. This proceeding shall be designated as Roseville Lighting District Number One. Passed and adopted by the said Council of the said City of San Diego, California, this 26th day of July, 1938, by the following vote, to-wit: YEAS-Councilmen: Crandall, Wansley, Housh, Fish, Stannard, Siebert and Mayor Benbough NAYS-Councilmen: None ABSENT-Councilmen: None ATTEST: P.J.BENBOUGH Mayor of the City of San Diego, California. J.M.ASHLEY City Clerk of the City of San Diego, California (SEAL) By CLARK M. FOOTE, JR Deputy. I HEREBY CERTIFY that the above and foregoing resolution was passed by the Council of the said City of San Diego, at the time and by the vote, above stated. J.M.ASHLEY City Clerk of the City of San Diego, California (SEAL) By CLARK M. FOOTE, JR Deputy. RESOLUTION ORDERING IMPROVEMENT NO. 67926 OCEAN BEACH LIGHTING DISTRICT NO.1.

RESOLVED by the Council of the City of San Diego, California, that the public interest and convenience of said City require that the following improvement be made within said City, and therefore the said Council hereby orders the said following improvement to be made, to-wit:

The furnishing of electric current for the lighting of the ornamental street lights located on the following streets, in the City of San Diego, California, to-wit:

ABBOTT STREET between Newport Avenue and West Point Loma Boulevard;

NEWPORT AVENUE between Abbott Street and Sunset Cliffs Boulevard;

SANTA MONICA AVENUE between Abbott Street and Bacon Street;

BACON STREET between Newport Avenue and Santa Monica Avenue; and

VOLTAIRE STREET between Abbott Street and Froude Street.

Such furnishing of electric current shall be for the period of one year, from and including August 14, 1938, to-wit, to and including August 13, 1939.

All of said work shall be done strictly in accordance with the plans and specifications contained in the report of the City Engineer of said City, being document entitled, "Engineer's Report and Assessment for Ocean Beach Lighting District No. 1," filed June 17, 1938 in the office of the City Clerk of said City.

AND BE IT FURTHER RESOLVED that said Council declares, and said Council does here by declare, that on the 19th day of July, 1938, said Council did by Resolution No. 67891 confirm the proposed assessment of the total amount of the costs and expenses of said proposed improvement, heretofore made and filed with the Clerk of said Council by the City Entineer of said City, and which said proposed assessment is contained in document entitled, "Engineer's Report and Assessment for Ocean Beach Lighting District No. 1," on file in the office of said City Clerk; and adopted as a whole the report of said City Engineer, as contained in said document.

AND BE IT FURTHER RESOLVED that the said assessment is hereby levied upon the respective subdivisions of land in the assessment district, more particularly described in said assessment and report, and the diagram attached thereto, and made a part thereof.

That the Clerk of said City of San Diego is hereby directed to transmit to the Treasurer of the said City of San Diego, the diagram and assessment contained in said report of said City Engineer.

Passed and adopted by the said Council of the said City of San Diego, California, this 26th day of July, 1938, by the following vote, to-wit: YEAS-Councilmen: Crandall, Wansley, Housh, Fish, Stannard, Siebert and Mayor Benbough NAYS-Councilmen: None ABSENT-Councilmen: None

ATTEST: P.J.BENBOUGH

Mayor of the City of San Diego, California. J.M.ASHLEY

City Clerk of the City of San Diego, California By CLARK M. FOOTE, JR

(SEAL)

Deputy.

I HEREBY CERTIFY that the above and foregoing resolution was passed by the Council of the said City of San Diego, at the time and by the vote above stated. J.M.ASHLEY City Clerk of the City of San Diego, California (SEAL) By CLARK M. FOOTE, JR Deputy. RESOLUTION NO. 67927 RESOLUTION DETERMINING THAT THE PROPOSED ASSESSMENT FOR THE IMPROVEMENT OF THE ALLEY IN BLOCK 4, WILSHIRE PLACE, IN THE CITY OF SAN DIEGO, WILL NOT EXCEED THE LIMITATIONS OF THE SPECIAL ASSESSMENT INVESTIGATION, LIMITATION AND MAJORITY PROTEST ACT OF 1931 AND AMENDMENTS THERETO. WHEREAS, The City Engineer of the ^City of San Diego, California, did on the 4th day of June, 1938, file with the Clerk of the Council of said City a written report on the proposed improvement of the ALLEY IN BLOCK 4, WILSHIRE PLACE, within the limits and as particularly described in Resolution No. 67312, adopted by the Council of said City March 15, 1938, in conformity with the provisions of the Special Assessment Investigation, Limitation and Majority Protest Act of 1931 and amendments thereto; and WHEREAS, all investigations and reports provided for by said Act in connection with the said proposed improvement have been completed; NOW, THEREFORE, BE IT RESOLVED by the Council of the City of San Diego, as follows: That the proposed assessment for the improvement of the ALLEY IN BLOCK 4, WILSHIRE PLACE, within the limits and as particularly described in said Resolution No. 67312. will not exceed the limitations of the Special Assessment Investigation, Limitation and Majority Protest Act of 1931 and amendments thereto.

Passed and adopted by the said Council of the said City of San Diego, California, this 26th day of July, 1938, by the following vote, to-wit: YEAS-Councilmen: Crandall, Wansley, Housh, Fish, Stannard, Siebert and Mayor Benbough NAYS-Councilmen: None ABSENT-Councilmen: None ATTEST: P.J.BENBOUGH Mayor of the City of San Diego, California. J.M. ASHLEY City Clerk of the City of San Diego, California (SEAL) By CLARK M. FOOTE, JR Deputy. I HEREBY CERTIFY that the above and foregoing resolution was passed by the Council of the said City of San Diego, at the time and by the vote, above stated. J.M.ASHLEY (SEAL) City Clerk of the City of San Diego, California By CLARK M. FOOTE, JR Deputy. RESOLUTION NO. 67928 BE IT RESOLVED by the Council of the City of San Diego, as follows: That Change Order No. 1 in connection with the contract for completing the Civic Center Administration Building, as recommended by the Building Committee, be, and the same is hereby approved. This Change Order is for Arrangement #1 and #2. South Wing, as per plan \$245.12 For Arrangement #1 and #2, North Wing, as per plan 194.95 \$440.07 Plus Contractor's Profit of 15% 66.01 \$506.08 Total That Change Order No. 2 in connection with the contract for completing the Civic Center Administration Building, as recommended by the Building Committee, be, and the same is hereby approved. This Change Order is for Galvanized Duct as per Arrangement Plan \$ 54.40 Furring in place, as per plan 52.20 \$106.60 Plus Contractor's Profit of 15% 15.99 Total \$122.59 That Change Order No. 3 in connection with the contract for completing the Civic Center Administration Building, as recommended by the Building Committee, be, and the same is hereby approved. This Change Order is for Handrail Landing to Subbasement: Install pipe handrail from Sub-basement to Landing - North Stair into sub-basement. Same to conform to specification and design of handrail \$ 27.00 leading up Plus Contractor's Profit of 15% 4.05 Total 31.05 That Change Order No. 4 in connection with the contract for completing the Civic Center Administration Building, as recommended by the Building Committee, be, and the same is hereby approved. This Change Order is for changing Stairs & Landings from Cement Finish to Terrazzo; Stairs 1,2,5,6 from and including Landing between ground floor and main floor to top floor. This includes treads, risers, landings, strings and a vein forced concrete curb wall on open side of stairway and continous around landings. Terrazzo to be carried up curb and to be finished on top of curb under bottom rail of stair railing. All treads to be made non-slip as per specifications. Both stair strings inside and outside to be of same height \$4,514.44 That Change Order No. 5 in connection with the contract for completing the Civic Center Administration Building, as recommended by the Building Committee, be, and the same

is hereby approved. This Change Order is for substituting Philippine

Mahogany for Pine Partitions, Doors and Trim; Demountable partitions within departmental spaces including all doors, sash, fronts of case work, etc. to be Philippine Mahogany, finished all as per specifications. Exception - Shelving in cases equipped with doors Changing all other pine finish and doors throughout the Building to Philippine Mahogany, finished all as per specifications. Exception - Kitchen cabinet and shower seat \$7,610.10 That Change Order No. 6 in connection with the contract for completing the Civic Center Administration Building, as recommended by the Building Committee, be, and the same is hereby approved. This Change Order is for substituting accoustical for Hardwall Plaster in open corridor ceilings first floor. Ceilings of Departmental Spaces in Tower and Side Walls of Office of City Manager: All as specified for Accoustical Plaster in the specifications \$1,452.91 _ _ _ _ That Change Order No. 7 in connection with the contract for completing the Civic Center Administration Building, as recommended by the Building Committee, be, and the same is hereby approved. This Change Order is for Changing Steel Stud Partitions to Thermax: From steel stud to Thermax on all partitions, except in corridors, on second, third and fourth floors.

134

135Usenspring clips for supporting lath on wall of addressograph room #111, first floor, for sound insulation. Use water proof paper and back lath on all building separation joints on first and second floors where steel stud partitions are to be installed \$1,567.58 BE IT FURTHER RESOLVED that this resolution shall be null and void and of no force and effect unless and until the Board of Supervisors of the County of San Diego shall have passed and adopted a resolution identical in substance and effect. Approved as to form by: H.B.DANIEL Passed and adopted by the said Council of the said City of San Diego, California, this 26th day of July, 1938, by the following vote, tp-wit: YEAS-Councilmen: Crandall, Wansley, Housh, Fish, Stannard, Siebert and Mayor Benbough NAYS-Councilmen: None ABSENT-Councilmen: None ATTEST: P.J.BENBOUGH Mayor of the City of San Diego, California. J.M.ASHLEY (SEAL) City Clerk of the City of San Diego, California By CLARK M. FOOTE, JR Deputy. I HEREBY CERTIFY that the above and foregoing resolution was passed by the Council of the said City of San Diego, at the time and by the vote, above stated. J.M.ASHLEY City Clerk of the City of San Diego, California (SEAL) By CLARK M. FOOTE, JR Deputy. RESOLUTION NO. 67929 WHEREAS, the contract documents for the furnishing and installing complete of the vault doors, burglar alarm systems and electrical fixtures in the City and County Administration Building on the Civic Center site, which said contract documents are on file in the office of the City Clerk of said City, under Document numbered 309030, 309031 and 309032, respectively, inadvertently provided in the notice inviting bids that proposals would be received until and opened at ten o'clock A.M., August 2, 1938; NOW, THEREFORE, BE IT RESOLVED by the Council of the City of San Diego, as follows: That said date is hereby changed from ten o'clock A.M., August 2, 1938, to ten o'clock A.M., August 9, 1938; and that in all other respects said notice inviting bids shall remain unchanged. Approved as to form by: H.B.DANIEL Passed and adopted by the said Council of the said City of San Diego, California, this 26th day of July, 1938, by the following vote, to-wit: YEAS-Councilmen? Crandall, Wansley, Housh, Fish, Stannard, Siebert and Mayor Benbough NAYS-Councilmen: None ABSENT-Councilmen: None ATTEST: P.J.BENBOUGH Mayor of the City of San Diego, California J.M.ASHLEY (SEAL) City Clerk of the City of San Diego, California By CLARK M. FOOTE, JR Deputy. I HEREBY CERTIFY that the above and foregoing resolution was passed by the Council of the said City of San Diego, at the time and by the vote, above stated. J.M.ASHLEY (SEAL) City Clerk of the City of San Diego, California By CLARK M. FOOTE, JR Deputy. RESOLUTION NO. 67930 BE IT RESOLVED by the Council of the City of San Diego, as follows: That the Fire Department of the City of San Diego, be, fand it: is hereby granted free use of the Stadium from June 28 to July 8, both days inclusive, of each year, for the purpose of preparing for and holding a "Sane Fourth Celebration," and restoring the Stadium to its normal condition; provided, however, that except on the day such celebration is held, the City Manager may authorize use of the Stadium for an event of City-wide interest. BE IT FURTHER RESOLVED that Resolution No. 67089, adopted January 25, 1938, be, and the same is hereby repealed. Passed and adopted by the said Council of the said City of San Diego, California, this 26th day of July, 1938, by the following vote, to-wit:

YEAS-Councilmen: Crandall, Wansley, Housh, Fish, Stannard, Siebert and Mayor Benbough NAYS-Councilmen: None ABSENT-Councilmen: None ATTEST: P.J.BENBOUGH Mayor of the City of San Diego, California J.M.ASHLEY (SEAL) City Clerk of the City of San Diego, California By CLARK M. FOOTE, JR Deputy. I HEREBY CERTIFY that the above and foregoing resolution was passed by the Council of the said City of San Diego, at the time and by the vote, above stated. J.M.ASHLEY (SEAL) City Clerk of the City of San Diego, California. By CLARK M. FOOTE, JR Deputy.

RESOLUTION NO. 67931

BE IT RESOLVED by the Council of the City of San Diego, as follows: That the Diagram of the property affected or benefited by the work of improvement to be done on A Street and 17th Street in said City of San Diego, as described in Resolution of Intention No. 67449, and to be assessed to pay the expenses thereof, which said diagram has been made by the City Engineer of the City of San Diego, California, pursuant to directions from this Council, and which said diagram is dated July 22nd, 1938, be, and the same is hereby approved.

And the Clerk of said City is directed at the same time of this approval, to certify the fact and date thereof, and to immediately deliver said diagram so certified to the City Engineer of said City.

BE IT RESOLVED by the Council of the City of San Diego, as follows:

That the Diagram of the property affected or benefited by the work of improvement to be done on Plum Street, between Dumas Street and Browning Street, in said City of San Diego, as described in Resolution of Intention No. 67451, and to be assessed to pay the expenses thereof, which said diagram has been made by the City Engineer of the City of San Diego, California, pursuant to directions from this Council, and which said diagram is dated July 22nd, 1938, be, and the same is hereby approved.

And the Clerk of said City is directed at the same time of this approval, to certify the fact and date thereof, and to immediately deliver said diagram so certified to the City Engineer of said City.

RESOLUTION NO. 67933

BE IT RESOLVED by the Council of the City of San Diego, as follows:

That the Diagram of the property affected or benefited by the work of improvement to be done on The Alley in Block 166, University Heights, in said City of San Diego, as described in Resolution of Intention No. 67402, and to be assessed to pay the expenses thereof, which said diagram has been made by the City Engineer of the City of San Diego, California, pursuant to directions from this Council, and which said diagram is dated July 22nd, 1938, be, and the same is hereby approved.

And the Clerk of said City is directed at the same time of this approval, to certify the fact and date thereof, and to immediately deliver said diagram so certified to the City Engineer of said City.

RESOLUTION NO. 67934

BE IT RESOLVED by the Council of the City of San Diego, as follows:

That the City Clerk be, and he is hereby authorized and directed to draw a requisition on the Promotional Advertising Fund in the sum of \$115.78 in favor of the San Diego Club, in payment for dinner entertainment of the San Diego County Division of the League of California Municipalities, held June 3rd, 1938.

RESOLUTION NO. 67935

BE IT RESOLVED by the Council of the City of San Diego, as follows:

That the deed of Tom J. Allen and Annie S. Allen, executed in favor of the City of San Diego; bearing date July 15, 1938, conveying to said City an easement and right of way for sewer purposes through, along and across a portion of the northerly 75.00 feet of the unnumbered Pueblo Lot lying westerly of Pueblo Lot 165, easterly of Pueblo Lot 166 and northerly of Pueblo Lot 163, according to Map of said Pueblo Lots made by Charles H. Poole, C.E., in the year 1856, filed as Miscellaneous Map No. 35 in the office of the County Recorder of San Diego County, California, be, and the same is hereby accepted on the conditions therein expressed;

And the City Clerk of said City is hereby authorized and directed to file the said deed of record in the office of the County Recorder of San Diego County, California, together with a certified copy of this resolution.

RESOLUTION NO. 67936

BE IT RESOLVED by the Council of the City of San Diego, as follows:

That the deed of Charles P. Brenner and Marie E. Brenner, executed in favor of the City of San Diego, bearing date July 5, 1938, conveying to said City an easement and right of way for sewer purposes through, along and across portions of the northeast quarter of Pueblo Lot 175 of the Pueblo Lands of San Diego, according to the Map thereof made by James Pascoe in the year 1870, filed as Miscellaneous Map No. 36 in the office of the County Recorder of San Daego County, California, be, and the same is hereby accepted on the conditions therein expressed;

And the City Clerk of said City is hereby authorized and directed to file the said deed of record in the office of the County Recorder of San Diego County, California, together with a certified copy of this resolution.

RESOLUTION NO. 67937

BE IT RESOLVED by the Council of the City of San Diego, as follows:

That the deed of Florence E. Chabot and Alfred E. Chabot, executed in favor of the City of San Diego, bearing date July 6, 1938, conveying to said City an easement and right of way for sewer purposes through, along and across a portion of the southeasterly quarter of Pueblo Lot 175 of the Pueblo Lands of San Diego, according to the Map thereof made by James Pascoe in the year 1870, filed as Miscellaneous Map No. 36 in the office of the County Recorder of San Diego County, California, lying easterly from Rosecrans Street and northerly from a line drawn parallel to and distant 100.00 feet at right angles northerly from the southerly line of said Pueblo Lot 175 and southerly from a line drawn parallel to and distant 50.00 feet at right angles southerly from the northerly line of said Pueblo Lot 175, be and the same is hereby accepted on the conditions therein expressed;

136

And the City Clerk of said City is hereby authorized and directed to file the said deed of record in the office of the County Recorder of San Diego County, California, together with a certified copy of this resolution.

R E S O L U T I O N NO. 67938

BE IT RESOLVED by the Council of the City of San Diego, as follows:

That the deed of Rufus Choate and Flora May Choate, executed in favor of the City of San Diego, bearing date July 15, 1938, conveying to said City an easement and right of way for sewer purposes through, along and across a portion of the northerly 50.00 feet of the southeasterly quarter of Pueblo Lot 175 of the Pueblo Lands of San Diego, according to the map thereof made by James Pascoe in the year 1870, filed as Miscellaneous Map No. 36, in the office of the County Recorder of San Diego County, California, be, and the same is hereby accepted on the conditions therein expressed;

And the City Clerk of said City is hereby authorized and directed to file the said deed of record in the office of the County Recorder of San Diego County, California, together with a certified copy of this resolution.

RESOLUTION NO. 67939

BE IT RESOLVED by the Council of the City of San Diego, as follows: That the subordination agreement signed by The First National Trust and Savings Bank of San Diego, bearing date July 19, 1938, wherein said Bank subordinates all its right,

137

title and interest under that certain deed of trust executed by Annie S. Allen and Tom J. Allen, dated May 7, 1938, recorded May 13, 1938, in Book 776 of Official Records, at Page 320, in the office of the County Recorder of San Diego County, to the easement and right of way for sewer purposes heretofore conveyed to The City of San Diego by said Annie S. Allen and Tom J. Allen through, along and across a portion of the northerly 75.00 feet of the unnumbered Pueblo Lot lying westerly of Pueblo Lot 165, easterly of Pueblo Lot 166 and north-erly of Pueblo Lot 163, according to Map of said Pueblo Lots made by Charles H. Poole, C.E. in the year 1856, filed as Miscellaneous Map No. 35 in the office of the County Recorder of San Diego County, California, be, and the same is hereby accepted on the conditions therein expressed; and the City Clerk of said City is hereby authorized and directed to file the said subordination agreement of record in the office of the County Recorder of San Diego County, California, together with a certified copy of this resolution.

RESOLUTION NO. 67940

BE IT RESOLVED by the Council of the City of San Diego, as follows:

That the subordination agreement signed by The First National Trust and Savings Bank of San Diego, bearing date July 15, 1938, wherein said First National Trust and Savings Bank of San Diego subordinates all its right, title and interest under that certain grant deed given as collateral security for a loan by Rufus Choate and Flora May Choate, dated April 6, 1936, recorded in Book 512 of Orricial Records, at page 418, records of County Recorder of County of San Diego, to the easement and right of way for sewer purposes given by said Rufus and Flora May Choate to the City of San Diego through, along and across a por tion of the northerly 50.00 feet of the southeasterly quarter of Pueblo Lot 175 of the Pueblo Lands of San Diego, according to Map thereof made by James Pascoe in the year 1870, filed as Miscellaneous Map No. 36 in the office of the County Recorder of San Diego County, California, be, and the same is hereby accepted on the conditions therein expressed; and the City Clerk of said City is hereby authorized and directed to file the said subordination agreement of record in the office of the County Recorder of San Diego County, California, together with a certified copy of this resolution.

RESOLUTION NO. 67941

BE IT RESOLVED by the Council of the City of San Diego, as follows: That the deed of John V. Fox and Mary C. Fox, executed in favor of the City of San Diego, bearing date July 20, 1938, conveying to said City an easement and right of way for sewer purposes through, along and across the East 50 feet of Lot 12, Block 10, Normal Heights Addition, according to Map thereof No. 985, filed in the office of the County Recorder of San Diego County, California, May 9, 1906, be, and the same is hereby accepted on the conditions therein expressed;

And the City Clerk of said City is hereby authorized and directed to file the said deed of record in the office of the County Recorder of San Diego County, California, togeth er with a certified copy of this resolution.

RESOLUTION NO. 67942

BE IT RESOLVED by the Council of the City of San Diego, as follows:

That the deed of Norman F. Maw and Elizabeth K. Maw, executed in favor of the City of San Diego, bearing date July 18, 1938, conveying to said City an easement and right of way for sewer purposes through, along and across a portion of the northerly 50.00 feet of the southerly 100.00 feet of the southeasterly quarter of Pueblo Lot 175 of the Pueblo Lands of San Diego, according to the Map thereof made by James Pascoe in the year 1870, filed as Miscellaneous Map No. 36 in the office of the County Recorder of San Diego County, California, be, and the same is hereby accepted on the conditions therein expressed; And the City Clerk of said City is hereby authorized and directed to file the

said deed of record in the office of the County Recorder of San Diego County, California, together with a certified copy of this resolution.

RESOLUTION NO. 67943

BE IT RESOLVED by the Council of the City of San Diego, as follows: That the deed of Henry T. Meriwether and Mary D. Meriwether, executed in favor of the City of San Diego, bearing date July 12, 1938, conveying to said City an easement and right of way for sewer purposes through, along and across a portion of the southerly 50.00 feet of the southeasterly quarter of Pueblo Lot 175, of the Pueblo Lands of San Diego, ac-cording to the Map thereof made by James Pascoe in the year 1870, filed as Miscellaneous Map thereof made by James Pascoe in the year 1870, filed as Miscellaneous Map No. 36, in the office of the County Recorder of San Diego County, California, be, and the same is hereby accepted on the conditions therein expressed;

And the City Clerk of said City is hereby authorized and directed to file the said deed of record in the office of the County Recorder of San Diego County, California, togeth with a certified copy of this resolution.

RESOLUTION NO. 67944

BE IT RESOLVED by the Council of the City of San Diego, as follows:

That the deed of George P. Seifert, also known as Geo. P. Seifert, and Mary B. Seifert, executed in favor of the City of San Diego, bearing date July 1, 1938, conveying to said City an easement and right of way for sewer purposes through, along and across a portion of the southerly 50.00 feet of the northerly 100.00 feet of Pueblo Lot 174 of the Pueblo Lands of San Diego, according to the map thereof made by James Pascoe in the year 1870, filed as Miscellaneous Map No. 36, in the office of the County Recorder of San Diego County, California, as described in deed from the Security Trust and Savings Bank of San Diego, a corporation, to George P. Seifert and Mary B. Seifert, husband and wife, dated May 4, 1935, recorded in Book No. 401 of Official Records, at page 4, in the office of said County Recorder, be, and the same is hereby accepted on the conditions therein expressed; And the City Clerk of said City is hereby authorized and directed to file the said deed of record in the office of the County Recorder of San Diego County, California, together with a certified copy of this resolution.

RESOLUTION NO. 67945

BE IT RESOLVED by the Council of the City of San Diego, as follows:

That the deed of Walter Trepte and Margaret Trepte, executed in favor of the City of San Diego, bearing date June 30, 1938, conveying to said City an easement and right of way for sewer purposes through, along and across a portion of the southwesterly quarter of Pueblo Lot 175 of the Pueblo Lands of San Diego, according to the Map thereof made by James Pascoe in the year 1870, filed as Miscellaneous Map No. 36 in the office of the County Recorder of San Diego County, California, as described in deed from G.A.Davidson and Rosetta

H. Davidson, husband and wife, to Walter Trepte and Margeret Trepte, husband and wife, dated January 20, 1937, recorded in Book No. 734 of Official Records, at page 432, in the office of said County Recorder, be, and the same is hereby accepted on the conditions therein expressed;

And the City Clerk of said City is hereby authorized and directed to file the said deed of record in the office of the County Recorder of San Diego County, California, together with a certified copy of this resolution.

RESOLUTION NO. 67946

BE IT RESOLVED by the Council of the City of San Diego, as follows:

That the deed of Henry B. Cramer and Susan Cramer, executed in favor of the City of San Diego, bearing date July 21, 1938, conveying to said City an easement and right of way for street purposes through, along and across a portion of Pueblo Lot 175, of the Pueblo Lands of San Diego, according to Map thereof made by James Pascoe in 1870, a copy of which map is filed as Miscellaneous Map No. 36 in the office of the County Recorder of San Diego County, California, be, and the same is hereby accepted on the conditions therein expressed; and the land therein conveyed is hereby set aside and dedicated to the public use as and for a public street, and the same is hereby named ROSECRANS STREET;

And the City Clerk of said City is hereby authorized and directed to file the said deed of record in the office of the County Recorder of San Diego County, California, together with a certified copy of this resolution.

RESOLUTION NO. 67947

BE IT RESOLVED by the Council of the City of San Diego, as follows:

That the action of the City Manager directing Assistant Engineer Paul Beerman, of the City Water Department, to travel to San Francisco on the 16th day of July, 1938, and to incur the necessary expenses therefor, for the purpose of expediting the approval by the Federal Emergency Administration of Public Works of the contract documents for the Lockwood Mesa-Torrey Pines Pipeline reconstruction, P.W.A. Docket No. 1526-F, be, and the same is hereby ratified, confirmed and approved.

Approved as to form by: H.B.DANIEL APPROVED JUL 25 1938 R.W.FLACK City Manager.

RESOLUTION NO. 67948

BE IT RESOLVED by the Council of the City of San Diego, as follows: That the petition contained in Document No. 308289, for grading and surfacing the Alley in Block 2, CITY HEIGHTS ANNEX NO. 1, is hereby denied.

RESOLUTION NO. 67949

BE IT RESOLVED by the Council of the City of San Diego, as follows: That the petition contained in Document No. 308610, for closing Kane Street, between Denver and Erie Streets, is hereby denied.

RESOLUTION NO. 67950

BE IT RESOLVED by the Council of the City of San Diego, as follows: That the petition contained in Document No. 308757, for closing a portion of Sutter Street, lying between Blocks 83 and 80, Middletown Addition, lying westerly from Wellborn Street and easterly from Andrews Street; be and said petition is hereby denied.

RESOLUTION NO. 67951

BE IT RESOLVED by the Council of the City of San Diego, as follows: That the petition contained in Document No. 309092, for closing portions of Coast Boulevard and Cuvier Street is hereby granted, as indicated on the plat accompanying the petition.

The City Engineer is hereby authorized and directed to furnish a description of the lands to be closed, and a description of the district of lands to be assessed for the proposed closing.

RESOLUTION NO. 67952

BE IT RESOLVED by the Council of the City of San Diego, as follows:

That the petition, contained in Document No. 309079, for paving the Alley in Block 146, University Heights, is hereby granted.

The City Engineer is hereby authorized and directed to furnish a description of the district of lands to be assessed for this proposed improvement.

RESOLUTION NO. 67953

BE IT RESOLVED by the Council of the City of San Diego, as follows:

That the petition of Charles F. Herreshoff, Ramona, California, for an amendment to Resolution No. 67875 to permit the construction of a garage and servant's quarters on the easterly one-half of Lots G, H, Block 321, Horton's Addition, with a setback of ten feet four inches, be and said petition is hereby denied.

RESOLUTION NO. 67954

BE IT RESOLVED by the Council of the City of San Diego, as follows:

That permission be, and it is hereby granted to Edward F. Pierce, to erect a residence not closer to the property line on Brighton Street than six (6) feet, on Lot 39, Block 77, Ocean Beach.

That the provisions of Setback Ordinance No. 12321, of the ordinances of the City of San Diego, California, be and they are hereby suspended in so far as they relate to the property mentioned above.

RESOLUTION NO. 67955

BE IT RESOLVED by the Council of the City of San Diego, as follows:

That permission be, and it is hereby granted to H_0 race Bradt, 3947 Louisiana Street, to erect and operate a four room apartment in Zone R-4, on L_0 ts 13 and 14, Block 199, University Heights, with a side yard of three (3) feet, with a rear yard of twelve and one-half $(12\frac{1}{2})$ feet, and with a lot coverage of 45 per cent.

That a variance to the restrictions of Section 8a of Ordinance No. 8924, as amended, of the Ordinances of the City of San Diego, California, be and it is hereby granted, in so far as said restrictions relate to the property mentioned above.

BE IT RESOLVED by the Council of the City of San Diego, as follows:

That the City Attorney is hereby authorized and directed to prepare an ordinance requiring the City Planning Commission to pass upon the exterior design of all new structures in a portion of La Jolla, and vicinity, as petitioned for under Document No. 307927.

RESOLUTION NO. 67957

BE IT RESOLVED by the Council of the City of San Diego, as follows: That the City Attorney is hereby authorized and directed to prepare an ordinance requiring the City Planning Commission to pass upon the exterior design of all new structures in a portion of Gilcher Tract and vicinity, as petitioned for under Document No. 309132.

RESOLUTION NO. 67958

BE IT RESOLVED by the Council of the City of San Diego, as follows:

That permission be, and it is hereby granted revocably for a period of two years from the date of this resolution, to Ralph L. Baskerville, Arlington, California, to erect and operate a store for the sale and repair of second hand goods in Zone R-4, on Lots 13 and 14, in Block 47, City Heights, street address 3841 - 43rd Street.

That a variance to the restrictions of Ordinance No. 13057, of the Ordinances of the City of San Diego, California, be and it is hereby granted, in so far as they relate to the property mentioned above, for a period of two years from the date of this resolution.

RESOLUTION NO. 67959

BE IT RESOLVED by the Council of the City of San Diego, as follows: That the petition contained in Document No. 308421, for changing a portion of Block 5, Hillcrest, and a portion of Block 1, Florence Heights, from Zone R-4 to Zone R-2, be and it is hereby denied.

RESOLUTION NO. 67960

BE IT RESOLVED by the Council of the City of San Diego, as follows: That permission be, and it is hereby granted to William Templeton Johnson, c/o San Diego Trust & Savings Bank Building, to erect and operate two houses on Lot 3, Block 139, La Playa, in Zone R-1. It is understood each residence will be on a plot of ground 75 feet by 150 feet in size.

That a variance to the restrictions of Ordinance No. 32, New Series, of the Ordinances of the City of San Diego, California, be and it is hereby granted, in so far as said restrictions relate to the property mentioned above.

RESOLUTION NO. 67961

WHEREAS, pursuant to the due and proper publication of Notice Inviting Bids for the construction of Police Headquarters, City Jail and Court Rooms, together with facilities necessary and convenient in connection therewith, in The City of San Diego, four (4) sealed bids were filed in the office of the City Clerk prior to ten o'clock A.M., July 26, 1938, as required by said notice; and

WHEREAS, at the hour of ten o'clock A.M. of said day Council convened in regular meeting and said bids were then and there opened and publicly mead, to-wit: The bids of M.H.Golden, B.O.Larsen, J:A.Hunt and I.C.Curry, doing business as Hunt and Curry, and Walter Trepte; and thereupon referred to the City Manager and the City Attorney for immediate checking and recommendation; and

WHEREAS, the Federal Emergency Administration of Public Works has heretofore approved the contract documents upon which said notice inviting bids was based; NOW, THERE-FORE,

BE IT RESOLVED by the Council of the City of San Diego, as follows:

That the bid submitted by M.H.Golden in the sum of \$405,000.00, less a deduction from basic bid of \$19,679.00 for Alternate No. 1, or a total of \$385,321.00, for the construction of Police Headquarters, City Jail and Court Rooms, together with facilities necessary or convenient in connection therewith, filed with the City Clerk and bearing Document No. 309170, be, and the same is hereby declared the lowest bid received, and that the said M.H.Golden is the lowest responsible and reliable bidder.

BE IT FURTHER RESOLVED that the Federal Emergency Administration of Public Works be, and it is hereby requested to approve the bid of said M.H.Golden, and authorize the City of San Diego to award said contract to said M.H.Golden, the lowest responsible and reliable bidder, as aforesaid.

Presented by: R.W.FLACK

Approved as to form by: D.L.AULT

Passed and adopted by the said Council of the said City of San Diego, California,

139

this 26th day of July, 1938, by the following vote, to-wit: YEAS-Councilmen: Crandall, Wansley, Housh, Fish, Stannard and Mayor Benbough NAYS-Councilmen: None ABSENT-Councilman: Siebert ATTEST: P.J.BENBOUGH Mayor of the City of San Diego, California J.M.ASHLEY (SEAL) City Clerk of the City of San Diego, California By FRED W. SICK Deputy. I HEREBY CERTIFY that the above and foregoing resolution was passed by the Council of the said City of San Diego, at the time and by the vote, above stated. J.M.ASHLEY (SEAL) City Clerk of the City of San Diego, California By FRED W. SICK Deputy.

RESOLUTION NO. 67962

BE IT RESOLVED by the Council of the City of San Diego, as follows: That a revocable permit for a period of six months, with the absolute understanding that there will be no extension, is hereby granted to Mary Belle Nave, 4036 Hillcrest Drive, to operate a rest home in Zone R-1, in Block B, Burlingame; street address 3127 Kalmia.

That a variance to the restrictions of Ordinance No. 13175, of the ordinances of the City of San Diego, California, be and it is hereby granted for a period of six months from the date of this resolution, in so far as said restrictions relate to the property mentioned above.

BE IT RESOLVED by the Council of the City of San Diego, as follows:

That the application for license to conduct public dance on premises where intoxi cating liquor is sold at Germania Hall, 666 - 9th Avenue, filed by Mrs. Kathleen M. Lightner and Max Riek, under the provisions of Ordinance No. 898, New Series, is hereby granted.

R E S O L U T I O N NO. 67964 BE IT RESOLVED by the Council of the City of San Diego, as follows: That the application for license to conduct public dance on premises where intoxi cating liquor is sold at 942 Columbia Street, filed by Miss Jeanne Standen, under the provisions of Ordinance No. 898, New Series, is hereby granted.

RESOLUTION NO. 67965

BE IT RESOLVED by the Council of the City of San Diego, as follows: That, subject to compliance with existing regulations, permission is hereby grant ed to W.C.Mills to hold an auction sale of books, etc., at 718 E Street, on or before July 29th, 1938; as petitioned for under Document No. 308996.

RESOLUTION NO. 67966 BE IT RESOLVED by the Council of the City of San Diego, as follows: That the proposal to re-open the Alley in Block 141, Mannasse & Schiller's Subdivision of Pueblo Lot 1157 is hereby approved.

A condition of the acceptance of the deed shall be that the curb be removed from the entrance to the Alley on Dewey Street and curb returns be constructed at that end of the Alley, and that a short piece of curb be constructed to complete the return on the southwesterly line of the Alley at Crosby Street.

RESOLUTION NO. 67967

BE IT RESOLVED by the Council of the City of San Diego, as follows: That Josephine Sciuto is hereby granted permission to withdraw her application, at her attorney's request, for a Dine and Dance license at the cafe known as the Roma Inn, located at 1753 India Street.

I HEREBY CERTIFY that the above and foregoing is a full, true and correct copy of Resolutions Nos. 67924, 67925, 67926, 67927, 67928, 67929, 67930, 67931, 67932, 67933, 67934, 67935, 67936, 67937, 67938, 67939, 67940, 67941, 67942, 67943, 67944, 67945, 67946, 67947, 67948, 67949, 67950, 67951, 67952, 67953, 67954, 67955, 67956, 67957, 67958, 67959, 67960, 67961, 67962, 67963, 67964, 67965, 67966 and 67967 of the Resolutions of the City of San Diego, California, as passed and adopted by the Council of said City on the 26th day of July, 1938.

> J.M.ASHLEY City Clerk of the City of San Diego, California.

By_____ Helen h. Willig____ Deputy.

RESOLUTION NO. 67968

A RESOLUTION AUTHORIZING THE CITY MANAGER OF THE CITY OF SAN DIEGO TO FILE A REVISED APPLICATION TO THE UNITED STATES OF AMERICA THROUGH THE FEDERAL EMERGENCY ADMINIS-TRATION OF PUBLIC WORKS FOR A GRANT TO AID IN FINANCING THE CONSTRUCTION OF SAN VICENTE DAM, RESERVOIR AND PIPE-LINE PROJECT AND DESIGNATING THE HYDRAULIC ENGINEER TO FURNISH SUCH INFORMATION AS THE COVERNMENT MAY REQUEST.

BE IT RESOLVED by the Council of the City of San Diego, as follows:

Section 1. That the City Manager of the City of San Diego be, and he is hereby authorized to execute and file a revised application on behalf of the City of San Diego, a municipal corporation in the County of San Diego, State of California, to the United States of America, for a grant to aid in financing the construction of San Vicente Dam, Reservoir and necessary connecting pipe line Project.

Section 2. That Fred D. Pyle, Hydraulic Engineer of the City of San Diego be, and he is hereby authorized and directed to furnish such information as the United States of America through the Federal Emergency Administration of Public Works may reasonably request in connection with the revised application which is herein authorized to be filed. Presented by: R.W.FLACK

Approved as to form by: H.B.DANIEL

140

Passed and adopted by the said Council of the said City of San Diego, California, this 29th day of July, 1938, by the following vote, to-wit: YEAS-Councilmen: Crandall, Wansley, Housh, Fish, Stannard, Siebert and Mayor Benbough NAYS-Councilmen: None ABSENT-Councilmen: None ATTEST: P.J.BENBOUGH Mayor of the City of San Diego, California J.M.ASHLEY (SEAL) City Clerk of the City of San Diego, California By FRED W. SICK Deputy. I HEREBY CERTIFY that the above and foregoing resolution was passed by the Council of the said City of San Diego, at the time and by the vote, above stated. J.M.ASHLEY City Clerk of the City of San Diego, California (SEAL) By FRED W. SICK Deputy.

RESOLUTION NO. 67969

BE IT RESOLVED by the Council of the City of San Diego, as follows: That the City Auditor and Comptroller of the City of San Diego be, and he is here by authorized and directed forthwith to transfer the sum of twenty-five thousand dollars (\$25,000.00) from Item 4, Outlay, Series JC, as provided by Section 34 of Ordinance No. 1415 (New Series) of the ordinances of said City, to the special fund known as "Police Headquarters, Acquisition and Construction Fund." Approved as to form by: H.B.DANIEL July 29, 1938 Approved as to funds available G.F.WATERBURY, City Auditor and Comptroller.

WHEREAS, this Council did on the 26th day of July, 1938, duly adopt a resolution finding and declaring M.H.Golden to be the lowest responsible and reliable bidder for the construction of Police Headquarters, City Jail and Court Rooms, together with facilities necessary and convenient in connection therewitn, in The City of San Diego; said proposed building and the construction thereof being otherwise designated as Federal Works Project Docket No. Calif. 1956-F; and

WHEREAS, this Council did in said resolution request the Federal Emergency Administration of Public Works to approve the bid of said M.H.Golden, and to authorize the City to award the contract for the doing of the work required under said bid to the said M.H.Golden; and

WHEREAS, said Federal Emergency Administration of Public Works has duly approved and authorized the award of said contract to said M.H.Golden; NOW, THEREFORE,

BE IT RESOLVED By the Council of the City of San Diego, as follows:

That this Council hereby rejects all bids received for doing said work except that next herein mentioned, and hereby awards the contract for the performance of the said work to the lowest responsible and reliable bidder, to-wit: M.H.Golden, at the price named in his bid for doing said work, which bid is on file in the office of the City Clerk of The City of San Diego, and bearing Document No. 309170, and which said price is as follows:

The sum of four hundred five thousand dollars (\$405,000.00), less a deduction from basic bid of nineteen thousand, six hundred seventy-nine dollars (\$19,679.00) for Alternate No. 1, or a total of three hundred eighty-five thousand, three hundred twenty-one dollars (\$385,321.00).

Approved as to form by: H.B.DANIEL

CERTIFICATE OF AUDITOR AND COMPTROLLER. I HEREBY CERTIFY that the indebtedness and obligation to be incurred by the contract for the construction of Police Headquarters, City Jail, and Court Rooms, together with facilities necessary or convenient in connection therewith, in the City of San Diego, California, authorized to be awarded by Resolution No. 67970, passed by the Council of the City of San Diego July 29th, 1938, can be incurred without the violation of any of the provisions of the Charter of the City of San Diego; and I do hereby further certify in conformity with the requirements of Section 80 of the Charter of the City of San Diego that sufficient moneys to meet the obligations of said contract are actually in the treasury, or are anticipated to come into the treasury from grant by the Federal Government, to the credit of the appropriation from which the same are to be drawn, and that the said moneys now actually in the treasury, together with the moneys anticipated to come into the treasury, to the credit of said appropriation, are otherwise unencumbered. Dated this 29th day of July, 1938.

G.F.WATERBURY

Auditor and Comptroller of the City of San Diego, California. Passed and adopted by the said Council of the said City of San Diego, California, this 29th day of July, 1938, by the following vote, to-wit: YEAS-Councilmen: Crandall, Wansley, Housh, Fish, Stannard and Siebert NAYS-Mayor Benbough ABSENT-Councilmen: None

> ATTEST: P.J.BENBOUGH Mayor of the City of San Diego, California J.M.ASHLEY City Clerk of the City of San Diego, California By FRED W. SICK

> > Deputy.

141

I HEREBY CERTIFY that the above and foregoing resolution was passed by the Council of the said City of San Diego, at the time and by the vote, above stated.

J.M.ASHLEY

(SEAL)

(SEAL)

City Clerk of the City of San Diego, California By FRED W. SICK

Deputy.

RESOLUTION NO. 67971

BE IT RESOLVED by the Council of the City of San Diego, as follows:

A majority of the members of the Council are hereby authorized to enter into contract with M.H.Golden, for construction of Police Headquarters, Jail and Court Rooms, pursuant to Resolution No. 67970 awarding said contract.

I HEREBY CERTIFY that the above and foregoing is a full, true and correct copy of Resolutions Nos. 67968, 67969, 67970, 67971 of the Resolutions of the City of San Diego, California, as passed and adopted by the Council of said City on the 29th day of July, 1938, J.M.ASHLEY

City Clerk of the City of San Diego, California

.

peputy.

1/0

RESOLUTION NO. 67972

BE IT RESOLVED by the Council of the City of San Diego, as follows: That the proposed assessment of the total amount of the costs and expenses of the work or improvement of furnishing electric current for the lighting of ADAMS AVENUE, between Boundary Street and 36th Street, in the City of San Diego, California, made and filed with the Clerk of said Council by the City Engineer of said City of San Diego, and which said proposed assessment is contained in the document entitled, "Engineer's Report and Assessment for Adams Avenue Lighting District No. 1," filed in the office of said City

Clerk July 1, 1938, be, and the same is hereby confirmed. BE IT FURTHER RESOLVED that the report of said City Engineer, heretofore made and filed with the Clerk of said Council, being contained in said document hereinabove referred to, be, and the same is hereby adopted as a whole.

RESOLUTION NO. 67973

BE IT RESOLVED by the Council of the City of San Diego, as follows:

The verbal request of Dr. J.C.A. Harding, representing the Southern California State Dental Association, that the week of September 12 be designated "Dental Health Week" is hereby referred to Mayor P.J.Benbough with power to act.

BE IT RESOLVED by the Council of the City of San Diego, as follows:

The Auto Wrecking license and Second-hand Automobile license heretofore issued, and now held by Harry Berger, 1040 Euclid Ave., be and it is hereby revoked. Mr. Berger's appeal in the matter of the license is hereby denied.

The City Attorney is authorized and directed to prepare an ordinance to provide an appropriation for a refund of the license fee on the said licenses.

> RESOLUTION OF AWARD NO. 67975 SAN DIEGO LIGHTING DISTRICT NO.1.

RESOLVED, that the Council of the City of San Diego, California, having in open session on the 26th day of July, 1938, opened, examined and publicly declared all sealed proposals or bids offered for doing the following work, to-wit;

The furnishing of electric current for the lighting of the ornamental street lights located on the following streets, in the City of San Diego, California, to-wit: INDIA STREET, between Ivy Street and Broadway; COLUMBIA STREET, between Beech Street and Broadway;

STATE STREET, between Elm Street and Broadway; UNION STREET, between B Street and Broadway;

FRONT STREET, between B Street and Broadway; FIRST AVENUE, between Beech Street and Broadway; SECOND AVENUE, between B Street and Broadway; THIRD AVENUE, between A Street and Market Street; FOURTH AVENUE, between Ivy Street and Market Street; FIFTH AVENUE, between Laurel Street and K Street; SIXTH AVENUE, between A Street and Island Avenue; SEVENTH AVENUE, between Beech Street and F Street; EIGHTH AVENUE, between Beech Street and Market Street; NINTH AVENUE, between B Street and Market Street; TENTH AVENUE, between B Street and Market Street; ELEVENTH AVENUE, between B Street and Market Street; TWELFTH AVENUE, between Russ Boulevard and Imperial Avenue; SIXTEENTH STREET, between C Street and the south line of Sherman's Addition; ASH STREET, between Seventh Avenue and Eighth Avenue; A STREET, between India Street and Eighth Avenue; B STREET, between Kettner Boulevard and Twelfth Avenue; C STREET, between Kettner Boulevard and Twelfth Avenue; BROADWAY, between Pacific Highway and Sixteenth Street; E STREET, between India Street and Sixteenth Street; F STREET, between Columbia Street and Sixteenth Street; MARKET STREET, between the east line of State Street produced south and Sixteenth

Street;

IMPERIAL AVENUE, between National Avenue and Thirteenth Street; and NATIONAL AVENUE, between Twelfth Avenue and Sixteenth Street.

Such furnishing of electric current shall be for the period of one year from and including July 1, 1938, to-wit, to and including June 30, 1939.

All of said work shall be done strictly in accordance with the plans and specifications contained in the report of the City Engineer of said City, being document entitled, "Engineer's Report and Assessment for San Diego Lighting District No. 1", filed May 7, 1938 in the office of the City Clerk of said City.

Said Council hereby rejects all of said proposals or bids, except the next herein mentioned, and hereby awards the contract for said work to the lowest responsible bidder, To SAN DIEGO CONSOLIDATED GAS & ELECTRIC COMPANY, at the prices specified in its to-wit: bid for said work, on file in the office of the Clerk of said City of San Diego, to-wit: THIRTY-ONE THOUSAND NINE HUNDRED NINETY-TWO AND 30/100 DOLLARS (\$31,992.30).

And said Council does hereby require and fix the sum of SEVEN THOUSAND NINE HUN-DRED NINETY-NINE DOLLARS (\$7,999.00) as the penal sum of the undertaking to be given for the faithful performance of the contract for the doing of said work.

The Clerk of said City of San Diego is hereby directed to serve written notice upon the said SAN DIEGO CONSOLIDATED GAS & ELECTRIC COMPANY, the bidder depositing the said lowest responsible bid, that the contract has been awarded to said bidder, for the doing of said work.

AND BE IT FURTHER RESOLVED, that a majority of the members of the Council of said City of San Diego be, and they are, authorized and directed to enter into said contract with said SAN DIEGO CONSOLIDATED GAS & ELECTRIC COMPANY on behalf of said City of San Diego.

Passed and adopted by the said Council of the said City of San Diego, California, this 2nd day of August, 1938, by the following vote, to-wit:

YEAS-Councilmen: Crandall, Wansley, Housh, Fish, Stannard, Siebert and Mayor Benbough NAYS-Councilmen: None 11, ABSENT-Councilmen: None

ATTEST: P.J.BENBOUGH Mayor of the City of San Diego, California J.M.ASHLEY (SEAL) City Clerk of the City of San Diego, California By A.M.WADSTROM Deputy. I HEREBY CERTIFY that the above and foregoing resolution was passed by the Council of the said City of San Diego, at the time and by the vote, above stated. J.M.ASHLEY (SEAL) City Clerk of the City of San Diego, California By A.M.WADSTROM Deputy. RESOLUTION OF AWARD NO. 67976 UNIVERSITY AVENUE LIGHTING DISTRICT NO.1. RESOLVED, "that the Council of the City of San Diego, California, having in open session on the 26th day of July, 1938, opened, examined and publicly declared all sealed proposals or bids offered for doing the following work, to-wit: The furnishing of electric current for the lighting of the ornamental street lights located on the following streets in the City of San Diego, California, to-wit: UNIVERSITY AVENUE, between the northerly prolongation of the east line of Texas Street and the southerly prolongation of the east line of the Alley in Block 209, University Heights; and 30TH STREET, between Lincoln Avenue and Wightman Street. Such furnishing of electric current shall be for a period of one year from and including August 7, 1938, to-wit, to and including August 6, 1939.

All of said work shall be done strictly in accordance with the plans and specifications contained in the report of the City Engineer of said City, being document entitled, "Engineer's Report and Assessment for University Avenue Lighting District No. 1", filed May 20, 1938, in the office of the City Clerk of said City.

Said Council hereby rejects all of said proposals or bids, except the next herein mentioned, and hereby awards the contract for said work to the lowest responsible bidder, to-wit: To SAN DIEGO CONSOLIDATED GAS & ELECTRIC COMPANY, at the prices specified in its bid for said work, on file in the office of the Clerk of said City of San Diego, to-wit: ONE THOUSAND NINETY-NINE AND 20/100 DOLLARS (\$1,099.20).

And said Council does hereby require and fix the sum of TWO HUNDRED SEVENTY-FIVE DOLLARS (\$275.00) as the penal sum of the undertaking to be given for the faithful performance of the contract for the doing of said work.

The Clerk of said City of San Diego is hereby directed to serve written notice upon the said SAN DIEGO CONSOLIDATED GAS & ELECTRIC COMPANY, the bidder depositing the said lowest responsible bid, that the contract has been awarded to said bidder, for the doing of said work.

AND BE IT FURTHER RESOLVED, that a majority of the members of the Council of said City of San Diego be, and they are, authorized and directed to enter into said contract with said SAN DIEGO CONSOLIDATED GAS & ELECTRIC COMPANY on behalf of said City of San Diego.

Passed and adopted by the said Council of the said City of San Diego, California, this 2nd day of August, 1938, by the following vote, to-wit: YEAS-Councilmen: Crandall, Wansley, Housh, Fish, Stannard, Siebert and Mayor Benbough

NAYS-Councilmen: None ABSENT-Councilmen: None

ATTEST: P.J.BENBOUGH

Mayor of the City of San Diego, California.

(SEAL)

J.M.ASHLEY City Clerk of the City of San Diego, California By A.M. WADSTROM

Deputy.

I HEREBY CERTIFY that the above and foregoing resolution was passed by the Council of the said City of San Diego, at the time and by the vote, above stated. J.M.ASHLEY

(SEAL)

City Clerk of the City of San Diego, California By A.M. WADSTROM

Deputy.

RESOLUTION OF AWARD NO. 67977

FIVE POINTS LIGHTING DISTRICT NO.1.

RESOLVED, that the Council of the City of San Diego, California, having in open session on the 26th day of July, 1938, opened, examined and publicly declared all sealed proposals or bids offered for doing the following work, to-wit:

The furnishing of electric current for the lighting of the ornamental street lights located on the following streets, in the City of San Diego, California, to-wit: INDDA STREET, between Andrews Street and Chalmers Street;

KETTNER BOULEVARD, between Winder Street and Chalmers Street;

CALIFORNIA STREET, between the southwesterly prolongation of the northwesterly line of Pringle Street and the southwesterly prolongation of the northwesterly line of Winder Street;

MOORE STREET, between Noell Street and California Street;

HANCOCK STREET, between Harasthy Street and Chalmers Street; HARASTHY STREET, between Pacific Highway and California Street;

ANDREWS STREET, between California Street and India Street; and

WINDER STREET, between Hancock Street and Kettner Boulevard.

Such furnishing of electric current shall be for a period of one year from and including August 5, 1938, to and including August 4, 1939.

All of said work shall be done strictly in accordance with the plans and specifications contained in the report of the City Engineer of said City, being document entitled, "Engineer's Report and Assessment for Five Points Lighting District No. 1", filed May 14, 1938 in the office of the City Clerk of said City.

Said C ouncil hereby rejects all of said proposals or bids, except the next herein mentioned, and hereby awards the contract for said work to the lowest responsible bidder, towwit: To: SAN DIEGO CONSOLIDATED GAS & ELECTRIC COMPANY, at the prices specified in its bid for said work, on file in the office of the Clerk of said City of San Diego, to-wit: ONE THOUSAND ONE HUNDRED NINETY-EIGHT AND 80/100 DOLLARS (\$1,198.80).

And said Council does hereby require and fix the sum of THREE HUNDRED DOLLARS (\$300.00) as the penal sum of the undertaking to be given for the faithful performance of the contract for the doing of said work.

The Clerk of said City of San Diego is hereby directed to serve written notice upon the said SAN DIEGO CONSOLIDATED GAS & ELECTRIC COMPANY, the bidder depositing the said lowest responsible bid, that the contract has been awarded to said bidder, for the doing of said work.

AND BE IT FURTHER RESOLVED, that a majority of the members of the Council of said City of San Diego be, and they are, authorized and directed to enter into said contract with said SAN DIEGO CONSOLIDATED GAS & ELECTRIC COMPANY on behalf of said City of San Diego Passed and adopted by the said Council of the said City of San Diego, California, this 2nd day of August, 1938, by the following vote, to-wit: YEAS-Councilmen: Crandall, Wansley, Housh, Fish, Stannard, Siebert and Mayor Benbough NAYS-Councilmen: None ABSENT-Councilmen: None

ATTEST: P.J.BENBOUGH Mayor of the City of San Diego, California. J.M.ASHLEY City Clerk of the City of San Diego, California By A.M.WADSTROM

By ALM.WADSTROM

(SEAL)

Deputy.

Deputy.

I HEREBY CERTIFY that the above and foregoing resolution was passed by the Council of the said City of San Diego, at the time and by the vote, above stated. J.M.ASHLEY City Clerk of the City of San Diego, California

(SEAL)

RESOLUTION ORDERING IMPROVEMENT NO. 67978 MISSION BEACH LIGHTING DISTRICT NO.2

RESOLVED by the Council of the City of San Diego, California, that the public interest and convenience of said city require that the following improvement be made within said City, and therefore the said Council hereby orders the said following improvement to be made, to-wit:

The furnishing of electric current for the lighting of the street lamps on mast arms attached to the poles located in MISSION BOULEVARD, between the southerly extremity of said Mission Boulevard and the southerly line of San Fernando Place, in Mission Beach, in the City of San Diego, California, together with the maintenance of said mast arms, wires and lamps on said Mission Boulevard, between the limits above mentioned. Such furnishing of electric current and such maintenance of appliances shall be for a period of one year from and including August 17, 1938, to-wit, to and including August 16, 1939.

All of said work shall be done strictly in accordance with the plans and specifications contained in the report of the City Engineer of said City, being document entitled, "Engineer's Report and Assessment for Mission Beach Lighting District No. 2," filed June 24, 1938, in the office of the City Clerk of said City.

AND BE IT FURTHER RESOLVED that said Council declares, and said Council does hereby declare, that on the 26th day of July, 1938, said Council did by Resolution No. 67924 confirm the proposed assessment of the total amount of the costs and expenses of said proposed improvement, heretofore made and filed with the Clerk of said Council by the City Engineer of said City, and which said proposed assessment is contained in document entitled, "Engineer's Report and Assessment for Mission Beach Lighting District No. 2," on file in the office of said City Clerk; and adopted as a whole the report of said City Engineer, as contained in said document.

AND BE IT FURTHER RESOLVED that the said assessment is hereby levied upon the respective subdivisions of land in the assessment district, more particularly described in said assessment and report, and the diagram attached thereto, andmade a part thereof. That the Clerk of said City of San Diego is hereby directed to transmit to the

That the Clerk of said City of San Diego is hereby directed to transmit to the Treasurer of the said City of San Diego, the diagram and assessment contained in said report of said City Engineer.

Passed and adopted by the said Council of the said City of San Diego, California, this 2nd day of August, 1938, by the following vote, to-wit: YEAS-Councilmen: Crandall, Wansley, Housh, Fish, Stannard, Siebert and Mayor Benbough NAYS-Councilmen: None ABSENT-Councilmen: None

ATTEST: P.J.BENBOUGH

Mayor of the City of San Diego, California J.M.ASHLEY City Clerk of the City of San Diego, California

(SEAL)

By A.M.WADSTROM Deputy.

I HEREBY CERTIFY that the above and foregoing resolution was passed by the Council of the said City of San Diego, at the time and by the vote above stated. J.M.ASHLEY

(SEAL)

City Clerk of the City of San Diego, California

By A.M. WADSTROM Deputy.

RESOLUTION NO. 67979

DIRECTING NOTICE INVITING SEALED PROPOSALS. OCEAN

BEACH LIGHTING DISTRICT NO. 1.

BE IT RESOLVED by the Council of the City of San Diego, California, as follows: That the City Clerk of the City of San Diego, California, be, and he hereby is, directed to publish for two days, in the newspaper hereinafter designated, in the manner and form required by law, notice inviting sealed proposals or bids for doing all of the following work, to-wit:

The furnishing of electric current for the lighting of the ornamental street lights located on the following streets, in the City of San Diego, California, to-wit:

ABBOTT STREET, between Newport Avenue and West Point Loma Boulevard;

NEWPORT AVENUE, between Abbott Street and Sunset Cliffs Boulevard; SANTA MONICA AVENUE, between Abbott Street and Bacon Street;

BACON STREET, between Newport Avenue and Santa Monica Avenue; and

VOLTAIRE STREET, between Abbott Street and Froude Street.

Such furnishing of electric current shall be for the period of one year, from and including August 14, 1938, to-wit, to and including August 13, 1939.

All of said work shall be done strictly in accordance with the plans and specifications contained in the report of the City Engineer of said City, being document entitled, "Engineer's Report and Assessment for Ocean Beach Lighting District No. 1," filed June 17, 1938 in the office of the City Clerk of said City.

144

That The San Diego Sun, a daily newspaper, published and circulated and of general circulation in said City of San Diego, is hereby designated as the newspaper in which said notice inviting sealed proposals for doing the said work, shall be published, in the manner and form, and by the persons required by law. Passed and adopted by the said Council of the said City of San Diego, California, this 2nd day of August, 1938, by the following vote, to-wit: YEAS-Councilmen: Crandall, Wansley, Housh, Fish, Stannard, Siebert and Mayor Benbough NAYS-Councilmen: None ABSENT-Councilmen: None ATTEST: P.J.BENBOUGH Mayor of the City of San Diego, California. J.M.ASHLEY City Clerk of the City of San Diego, California. (SEAL) By A.M.WADSTROM Deputy. I HEREBY CERTIFY that the above and foregoing resolution was passed by the Council of the said City of San Diego, at the time and by the vote above stated. J.M.ASHLEY City Clerk of the City of San Diego, California (SEAL) By A.M.WADSTROM Deputy.

RESOLUTION OF INTENTION NO. 67980

PACIFIC HIGHWAY LIGHTING DISTRICT NUMBER ONE.

RESOLVED, that it is the intention of the Council of the City of San Diego, California, pursuant to the provisions of the "Lighting District Ordinance of 1938" to order the following work to be done and improvement to be made in said City, to@wit: The furnishing of electric current for the lighting of the ornamental street

lights located on the following streets, in the City of San Diego, California, to-wit: PACIFIC HIGHWAY between the northerly line of Broadway and a line parallel to

and distant 25.00 feet northwesterly from the northeasterly prolongation of the northwesterly line of Barnett Avenue;

SUBWAY STREET between the northeasterly line of Pacific Highway and a line parallel to and distant 50.00 feet northeasterly from the northeasterly line of Pacific Highway. Such furnishing of electric energy shall be for a period of one year from and in-

cluding November 5, 1938, to-wit, to and including November 4, 1939.

Said work of improvement shall be done in all respects according to, at the places shown by, and of the materials provided, for, in the plans and specifications therefor to be hereafter prepared by the City Engineer of said City and furnished to this Council, as here inafter set forth.

That the exterior boundaries of the district in said City of San Diego to be benefited by said improvement, and to be assessed to pay the costs and expenses thereof, and to be known as the assessment district, are hereby specified as follows, to-wit:

Beginning at a point on the northerly line of Broadway distant 50.00 feet westerly from the westerly line of Pacific Highway; thence northerly and northwesterly along a line parallel to and distant 50.00 feet westerly and southwesterly from the westerly and southwesterly lines of Pacific Highway to an intersection with the southwesterly prolongation of the northwesterly line of Bean Street; thence northeasterly along the southwesterly prolongation of the northwesterly line of Bean Street and the northwesterly line of Bean Street to an intersection with the Mean High Tide Line of the Bay of San Diego; thence northwesterly along the Mean High Tide Line of the Bay of San Diego to an intersection with a line parallel to and distant 100.00 feet southwesterly from the southwesterly line of Pacific Highway; thence northwesterly along a line parallel to and distant 100.00 feet southwesterly from the southwesterly line of Pacific Highway to an intersection with the southeasterly line of Witherby Street; thence northwesterly in a direct line to the southerly corner of West Atlantic Street Addition, according to the map thereof No. 2070, on file in the office of the County Recorder of San Diego County, California; thence northwesterly along the south-westerly line of West Atlantic Street Addition, the southwesterly line of Pueblo Lot 327 and the southwesterly line of Pueblo Lot 328, to an intersection with a line parallel to and distant 50.00 feet northwesterly from the northwesterly line of Barnett Avenue; thence northeasterly along a line parallel to and distant 50.00 feet northwesterly from the northwesterly line of Barnett Avenue and the northeasterly prolongation of the northwesterly line of Barnett Avenue to a point distant 50.00 feet northeasterly from the northeasterly line of Pacific Highway; thence southeasterly in a direct line to a point on the northeasterly prolongation of the northwesterly line of Barnett Avenue distant 50.00 feet northeasterly from the northeasterly line of Pacific Highway; thence southeasterly along a line parallel to and distant 50.00 feet northeasterly from the northeasterly line of Pacific Highway to an inter section with the northeasterly prolongation of the southeasterly line of Barnett Avenue; thence southerly in a direct line to an intersection with the northeasterly line of West Atlantic Street Addition with the northeasterly line of Pacific Highway; thence southeasterly along the northeasterly line of West Atlantic Street Addition to the northeasterly cor ner of Lot 16, of said Addition; thence southwesterly along the southeasterly line of said Lot 16 to the southeasterly corner thereof; thence southeasterly in a direct line to the in tersection of the southerly line of Subway Street with the northwesterly line of Witherby Street; thence southeasterly in a direct line to the intersection of a line parallel to and distant 100.00 feet northeasterly from the northeasterly line of Pacific Highway with the southeasterly line of Witherby Street; thence southeasterly along said line parallel to and distant 100.00 feet northeasterly from the northeasterly line of Pacific Highway to the northerly corner of Lot 1, Block 257, Middletown; thence southeasterly along the northeasterly line of Lots 1 to 6, inclusive, Block 257, Middletown, to the northeasterly corner of said Lot 6; thence southeasterly in a direct line to the northerly corner of Lot 1, Block 258, Middletown; thence southeasterly along the northeasterly line of Lots 1 to 7, inclusive, Block 258, Middletown, to the most easterly corner of said Lot 7; thence southwesterly along the southeasterly line of said Lot 7 to an intersection with the Mean High Tide Line of the Bay of San Diego; thence southeasterly along the Mean High Tide Line of the Bay of San Diego to an intersection with the northwesterly line of Lot 3, Block 275, Middletown; thence northeasterly along the northwesterly line of said Lot 3 to the most northerly corner thereof; thence southeasterly along the northeasterly line of Lots 3 to 6, inclusive, Block 275, Middletown; to the most easterly corner of said Lot 6; thence southeasterly in a direct line to the most northerly corner of Lot 1, Block 276, Middletown; thence southeasterly along the northeasterly line of Lots 1 to 6, inclusive, Block 276, Middletown, to the most easterly corner of said Lot 6; thence southeasterly in a direct line to the most northerly corner of Lot 1, Block 279, Middletown; thence southeasterly along the northeasterly line of Lots 1 to 3, inclusive, Block 279, Middletown, to the most easterly corner of said Lot 3; thence southwesterly along the southeasterly line of said Lot 3 to an intersection with the Mean High Tide Line of the Bay of San Diego; thence southeasterly along the Mean High Tide Line of the Bay of San Diego to an intersection with the northwesterly line of Lot 3, Block 283, Middletown; thence northeasterly along the northwesterly line of said Lot 3 to the most northerly corner of said Lot 3; thence southeasterly along the northeasterly line of Lots 3 to 6, inclusive, Block 283, Middletown, to the most easterly corner of said Lot 6 thence southeasterly in a direct line to the northeasterly corner of Lot 1, Block 284, Middletown; thence southeasterly along the northeasterly line of Lots 1 to 9, inclusive, Block 284, Middletown, to the southeasterly corner of said Lot 9; thence southerly in a direct line to the northeasterly corner of Lot 1, Block 287, Middletown; thence southeasterly and southerly along the northeasterly and easterly line of Lots 1 to 9, inclusive, Block 287, Middletown, to the southeasterly corner of said Lot 9; thence southerly in a direct line to the northeasterly corner of Lot 1, Block 288, Middletown; thence southerly along the easterly line of Lots 1 to 6, inclusive, Block 288, Middletown, to the southeasterly corner of said Lot 6; thence southerly in a direct line to a point on the northerly line of Block 291, Middletown; distant 100.00 feet easterly from the easterly line of Pacific Highway; thence southerly along a line parallel to and distant 100.00 feet easterly from the easterly line of Pacific Highway to an intersection with the northerly line of Broadway; thence westerly along the northerly line of Broadway to the point of beginning; excepting therefrom all public streets, roads, alleys, avenues and highways. Said Council does hereby order that the entire amount of the costs and expenses of said improvement shall be assessed upon the district above described. That the proposed improvement is hereby referred to the City Engineer of said City, and said City Engineer is hereby directed to make and file, with the Clerk of said Council, a report, in writing, presenting the following:

145

1. Plans and specifications for the work required in order to make said improvements;

2. An estimate of the cost of said improvement and of the incidental expenses in connection therewith;

3. A diagram showing the district referred to, and also the boundaries and dimensions of the respective subdivisions of the land within said district, each of which subdivisions shall be given a separate number in red ink upon said diagram.

4. A proposed assessment of the total amount of the costs and expenses of the pro posed improvement upon the several subdivisions of land in said district in proportion to the estimated benefits to be received by such subdivisions, respectively, from said improve ment. Said assessment shall refer to such subdivisions upon said diagram by the respective red ink numbers thereof, and shall show the names of the owners, if known, otherwise desig-nating them as unknown. No mistake in the name of the owner of any parcel of land shall affect the validity of the assessment thereon.

5. BE IT FURTHER RESOLVED, that this Council by virtue of authority vested in it by provisions of "Lighting District Ordinance of 1938" does hereby determine to exercise the right, to the exclusion of all other bidders, to acquire in the name of the City of San Diego, California, at the sale for any delinquency arising from the non-payment of any assessment which shall be made and levied in these proceedings, any lien which shall accrue or any property which is required to be sold, under the provisions of said ordinance apper-taining to said proceedings, for the non-payment of any such assessment or any delinquency incurred by the non-payment thereof.

.6. That the Auditor and Comptroller of the City of San Diego, California, be, and he is hereby designated for the purpose and is hereby directed to attend at any sale of property to be made for any delinquency of any assessment to be made and levied in this proceed-ing and at such sale he is hereby empowered to bid in and acquire, in the name of the City of San Diego, California, to the exclusion of other bidders, all liens and delinquent property at such delinquent sales.

One.

This proceeding shall be designated as Pacific Highway Lighting District Number Passed and adopted by the said Council of the said City of San Diego, California, this 2nd day of August, 1938, by the following vote, to-wit:

YEAS-Councilmen: Crandall, Wansley, Housh, Fish, Stannard, Siebert and Mayor Benbough NAYS-Councilmen: None ABSENT-Councilmen: None

ATTEST: P.J.BENBOUGH

Mayor of the City of San Diego, California J.M.ASHLEY

(SEAL)

City Clerk of the City of San Diego, California

By A.M.WADSTROM Deputy.

I HEREBY CERTIFY that the above and for egoing resolution was passed by the Council of the said City of San Diego, at the time and by the vote, above stated. J.M.ASHLEY

(SEAL)

City Clerk of the City of San Diego, California By A.M.WADSTROM

Deputy.

RESOLUTION NO. 67981 DWIGHT STREET

WHEREAS, the Council of the City of San Diego proposes to adopt a resolution of intention under the Improvement Act of 1911, Stat. 1911, p. 730, and amendments thereto, for the grading, paving and otherwise improving of DWIGHT STREET, between the southerly prolongation of the east line of the Alley in Block 85, Amended Map of City Heights and the west line of Cherokee Ayenue, in said City; and

WHEREAS, the Council of the City of San Diego, pursuant to the authority vested in them by the provisions of the Improvement Act of 1911, and amendments thereto, will invite sealed proposals or bids for doing all of the work hereinbefore described, within said above described limits; NOW, THEREFORE, BE IT RESOLVED by the Council of the City of San Diego, as follows:

That in connection with said work and in accordance with the provisions of Art. XII of the Charter of the City of San Diego, this Council does hereby ascertain and declare that the prevailing rate of per diem wages paid by private employers in the City of San Diego for the same quality of service for a day of eight (8) hours for each craft, laborer, type of workman or mechanic needed to execute said work is as follows:

| · | MOLIERGE OF MOONAMILO MOOGOG OF ONOOGOO DE | Ta NOTE TO AD TOTTOND. | | |
|---|--|------------------------|--------------------|--|
| | | Per 8 hour day | Per hour | |
| | Asphalt raker | \$ 5.00 | \$ 0.625 | |
| | Asphalt spreader | 5.00 | ["] 0.625 | |
| | Auto mechanic | 6.00 | 0.75 | |
| | Backfill machine operator | 6.00 | 0.75 | |
| | Blacksmith | 6.00 | 0.75 | |
| | Blademan | 6.00 | 0.75 | |
| | Bricklayer | 12.00 | 1.50 | |
| | Bricklayer tender | 7.00 | 0.875 | |
| | Bulldozer operator | 6.00 | 0.75 | |
| | Bulldozer operator over 50 HP | 10.00 | 1.25 | |
| | Carpenter | 8.00 | 1.00 | |
| | Caulker | 6.00 | 0.75 | |
| | Cement finisher | 10.00 | 1.25 | |
| | Clerk, | 6.00 | 0.75 | |
| | Compressor operator | 10.00 | 1.25 | |
| | Concrete mixerman | 10.00 | 1.25 | |
| | Concrete spreader | 5.00 | 0.625 | |
| | Concrete tamper | 5.00 | 0.625 | |
| | Crane operator | 9.00 | 1.125 | |
| | Driller | · 7. 00 | 0.875 | |
| | Drill sharpener | 6.00 | 0.75 | |
| | Electrician | 10.00 | 1.25 | |
| | Engineer, hoisting | 10.00 | 1.25 | |
| | Engineer, asphalt plant | 10.00 | 1.25 | |
| | Finish machine operator | 6.00 | 0.75 | |
| | Form setter | 6.00 | 0.75 | |
| | Jackhammer man | 7.00 | · 0.875 | |
| | Kettleman, asphalt or lead | 6.00 | 0.75 | |
| | Laborer, common | 5.00 | 0.625 | |
| | Materialman | 6.00 | 0.75 | |
| | Pipelayer | 6.00 | 0.75 | |
| | Plumber | 10.00 | 1.25 | |
| | Powderman | 6.00 | 0.75 | |
| | Pumipman | 6.00 | 0.75 | |
| | | | | |

147

| · · | | | | |
|--|-------------------------------|--------------------------|-----|--|
| Reinforcing steel worker | 9.00 | 1.125 . | | |
| Road grader operator | 6.00 | 0.75 | 1 | |
| Roller operator | 10.00 | 1.25 | | |
| Shovel operator, 1 yard and over | 10.00 | 1.25 | | |
| Shovel operator, less than 1 yard | 8.00 | 1.00 | | |
| Shovel fireman and watchman | 7.00 | 0.875 | 8 | |
| Shovel oiler | 6.00 | 0.75 | ļ | |
| Teamster | 5.00 | 0.625 | | |
| Tractor operator, over 50 HP | 10.00 | 1.25 | | |
| Tractor operator, 50 HP and under | 6.00 | 0.75 | | |
| Timekeeper | 6.00 | 0.75 | | |
| Trenching machine operator | 10.00 | 1.25 | | |
| Truck driver, 15,500 lbs and under | 5.44 | 0.68 | | |
| Truck driver, over 15,500 lbs | 6.00 | 0.75 | | |
| Watchman | 5.00 | 0.625 | | |
| Welder | 11.00 | l.375 | | |
| Skilled labor not above listed | 8.00 | 1.00 | | |
| Legal holidays, including Sundays and | Saturdays where c | rafts work a five day we | ek, | |
| and other overtime when permitted by law, to be | paid for at the r | ate of time and one half | • | |
| The foregoing schedule of prevailing r | | | | |
| time and legal holidays, is based, unless otherw | | | | |
| hours. In the event that laborers, workmen and mechanics are employed less than eight hours | | | | |
| per day, or other basis specified, the per diem wages shall be deemed to be that fraction of | | | | |
| the foregoing rates that the number of hours of employment bears to eight hours, or other | | | | |
| basis specified. | | | | |
| Passed and adopted by the said Council of the said City of San Diego, California, | | | | |
| this 2nd day of August, 1938, by the following vote, to-wit: | | | | |
| YEAS-Councilmen: Crandall, Wansley, Housh, Fish, Stannard, Siebert and Mayor Benbough | | | | |
| NAYS-Councilmen: None | | | | |
| ABSENT-Councilmen: None | | | | |
| | | J.BENBOUGH | | |
| Mayo | or of the City of TMASHITY | San Diego, California | | |

(SEAL)

J.M.ASHLEY

City Clerk of the City of San Diego, California By A.M.WADSTROM

Deputy:

I HEREBY CERTIFY that the above and foregoing resolution was passed by the Council of the said City of San Diego, at the time and by the vote, above stated.

J.M.ASHLEY

(SEAL)

City Clerk of the City of San Diego, California By A.M.WADSTROM

Deputy.

RESOLUTION NO. 67982

ALLEY IN BLOCK 4, WILSHIRE PLACE. WHEREAS, the Council of the City of San Diego proposed to adopt a resolution of intention under the Improvement Act of 1911, Stat. 1911, p. 730, and amendments thereto, for the grading, paving and otherwise improving of the ALLEY IN BLOCK 4, WILSHIRE PLACE, between the north line of El Cajon Boulevard and the south line of Meade Avenue, in said City; and

WHEREAS, the Council of the City of San Diego, pursuant to the authority vested in them by the provisions of the Improvement Act of 1911, and amendments thereto, will invite sealed proposals or bids for doing all of the work hereinbefore described, within said above described limits; NOW, THEREFORE,

BE IT RESOLVED by the Council of the City of San Diego, as follows:

That in connection with said work and in accordance with the provisions of Art. XII of the Charter of the City of San Diego, this Council does hereby ascertain and declare that the prevailing rate of per diem wages paid by private employers in the City of San Diego for the same quality of service for a day of eight (8) hours for each craft, laborer, type of workman or mechanic needed to execute said work is as follows:

| workman of meenanic meeded to execute | | v5. |
|---------------------------------------|----------------|----------|
| | Per 8 hour day | Per hour |
| Asph alt raker | \$ 5.00 | \$ 0,625 |
| Asphalt spreader | 5.00 | 0.625 |
| Auto mechanic | 6.00 | 0.75 |
| Backfill machine operator | 6.00 | 0.75 |
| Blacksmith | 6.00 | 0.75 |
| Blademan | 6.00 | 0.75 |
| Bricklayer | 12.00 | 1.50 |
| Bricklayer tender | 7.00 | 0.875 |
| Bulldozer operator | 6.00 | 0.75 |
| Bulldozer operator over 50 HP | 10.00 | 1.25 |
| Carpenter | 8.00 | 1.00 |
| Caulker | 6.00 | 0.75 |
| Cement finisher | 10.00 | 1.25 |
| Clerk | 6.00 | 0.75 |
| Compressor operator | 10.00 | 1.25 |
| Concrete mixerman | 10.00 | 1.25 |
| Concrete spreader | 5.00 | 0.625 |
| Concrete tamper | 5.00 | 0.625 |
| Crane operator | 9.00 | 1.125 |
| Driller | 7.00 | 0.875 |
| Drill sharpener | 6.00 | 0.75 |
| Electrician | 10.00 | 1.25 |
| Engineer, hoisting | 10.00 | 1.25 |
| Engineer, asphalt plant | 10.00 | 1.25 |
| Finish machine operator | 6.00 | 0.75 |
| Form setter | 6.00 | 0.75 |
| Jackhammer man | 7.00 | 0.875 |
| Kettleman, asphalt or lead | 6.00 | 0.75 |
| Laborer, common | 5.00 | 0.625 |
| Materialman | 6.00 | 0.75 |
| Pipelayer | 6.00 | 0.75 |
| Plumber | 10.00 | 1.25 |
| Powderman | 6.00 | 0.75 |
| Pumpman | 6.00 | 0.75 |
| Reinforcing steel worker | 9.00 | 1.125 |
| Road grader operator | 6.00 | 0.75 |
| Roller operator | 10.00 | 1.25 |
| Shovel operator, 1 yard and over | 10.00 | 1.25 |
| | | |

| Shovel fireman and watchman 7.00 0.875 Shovel oiler 6.00 0.75 Teamster 5.00 0.625 Tractor operator, over 50 HP and under 6.00 0.75 Timekceper 6.00 0.75 Tractor operator, 50 HP and under 6.00 0.75 Timekceper 6.00 0.75 Truck driver, 15,500 lbs and under 5.44 0.68 Truck driver, over 15,500 lbs Watchman 5.00 0.625 Walder 11.00 1.375 Skilled labor not above listed 8.00 1.00 Legal holidays, including Sundays and Saturdays where orafts work a five day week and other overtime when permitted by law, to be paid for at the rate of time and one half. The foregoing schedule of prevailing rates of per diem wages and rates for overtime and legal holidays, including Sundays end Saturdays where orafts work a five day week and other overtime when permitted by law, to be paid for at the rate of time and one half. The foregoing schedule of prevailing rates of per diem wages and rates for overtime and legal holidays, is based, unless otherwise specified, upon a working day of eight hours of the event that laborers, workmen and mechanics are employed less than eight hours, or other basis specified. Passed and adopted by the said Council of the said City of San Diego, California, this 2nd day of August, 1938, by the following wote, to-wit: YEAS-Councilmen: None ABSENT-Councilmen: None (SEAL) City Clerk of the City of San Diego, California By A.M.WADSTROM Deputy. I HEREBY CERTIFY that the above and foregoing resolution was passed by the Coun- cil of the said City of San Diego, the time and by the vote, above stated. J.M.ASHLEY (SEAL) |
|--|
| Teamster 5.00 0.625 Tractor operator, s0 HP and under 10.00 1.25 Tractor operator, 50 HP and under 6.00 0.75 Timekeeper 6.00 0.75 Tractor driver, 15,500 lbs and under 5.44 0.68 Truck driver, over 15,500 lbs 6.00 0.75 Watchman 5.00 0.625 Welder 11.00 1.375 Skilled labor not above listed 8.00 1.00 Legel holidays, including Sundays and Saturdays where crafts work a five day week and other overtime when permitted by law, to be paid for at the rate of time and one half. The foregoing schedule of prevailing rates of per diem wages and rates for overtime and legal holidays, is based, unless otherwise specified, upon a working day of eight hours. In the event that laborers, workmen and mechanics are employed less than eight hours, or other basis specified. pressed and adopted by the said Council of the said City of San Diego, California. this 2nd day of August, 1938, by the following vote, to-wit: YEAS-Councilmen: None ABSENT-Councilmen: None ABSENT-Councilmen: None ABSENT-Councilmen: None ABSENT-Councilmen: None ABSENT-Cou |
| Tractor operator, over 50 HP10.001.25Tractor operator, 50 HP and under6.000.75Timekeeper6.000.75Truck driver, 15,500 lbs and under5.440.68Truck driver, over 15,500 lbs6.000.75Watchman5.000.625Watchman5.001.375Skilled labor not above listed8.001.00Legal holidays, including Sundays and Saturdays where crafts work a five day weekand other overtime when permitted by law, to be paid for at the rate of time and one half. The foregoing schedule of prevailing rates of per diem wages and rates for overtimeand elegal holidays, is based, unless otherwise specified, upon a working day of eight hours In the event that laborers, workmen and mechanics are employed less than eight hours per day, or other basis specified, the per diem wages shall be deemed to be that fraction of the foregoing rates that the number of hours of employment bears to eight hours, or other basis specified. Passed and adopted by the said Council of the said City of San Diego, California, this 2nd day of August, 1938, by the following vote, to-wit:YEAS-Councilmen: NoneATTEST: P.J.BENBOUCH Mayor of the City of San Diego, California. J.M.ASHLEY(SEAL)City Clerk of the City of San Diego, California By A.M.WADSTROM Deputy. I HEREBY CERTIFY that the above and foregoing resolution was passed by the Coun- cil of the said City of San Diego, at the time and by the vote, above stated. J.M.ASHLEY(SEAL)City Clerk of the City of San Diego, California By A.M.WADSTROM |
| Tractor operator, 50 HP and under Timekeeper Timekeeper 6.00 Trenching machine operator Truck driver, 15,500 lbs and under 5.44 0.66 Truck driver, over 15,500 lbs 6.00 Watchman Welder Skilled labor not above listed 11.00 1.375 Skilled labor not above listed and other overtime when permitted by law, to be paid for at the rate of time and one half. The foregoing schedule of prevailing rates of per diem wages and rates for overtime and legal holidays, is based, unless otherwise specified, upon a working day of eight hours. In the event that laborers, workmen and mechanics are employed less than eight hours per day, or other basis specified, the per diem wages shall be deemed to be that fraction of the foregoing rates that the number of hours of employment bears to eight hours, or other basis specified. Passed and adopted by the said Council of the said City of San Diego, California. this 2nd day of August, 1938, by the following vote, to-wit: YEAS-Councilmen: Crandall, Wansley, Housh, Fish, Stannard, Siebert and Mayor Benbough NAYS-Councilmen: None ABSENT-Councilmen: None ABSENT-Councilmen: None ABSENT-Councilmen: None ABSENT-Councilmen: None (SEAL) City Clerk of the City of San Diego, California By A.M.WADSTROM Deputy. I HEREEY CERTIFY that the above and foregoing resolution was passed by the Coun- cil of the said City of San Diego, at the time and by the vote, above stated. J.M.ASHLEY (SEAL) City Clerk of the City of San Diego, California By A.M.WADSTROM Deputy. I HEREEY CERTIFY that the above and foregoing resolution was passed by the Coun- cil of the said City of San Diego, at the time and by the vote, above stated. J.M.ASHLEY (SEAL) City Clerk of the City of San Diego, California |
| Tractor operator, 50 HP and under Timekeeper Timekeeper Timekeeper Truck driver, 15,500 lbs and under Truck driver, 0, 500 lbs and under Truck driver, 0, 500 lbs and under Truck driver, 0, 500 lbs Watchman Welder Skilled labor not above listed Legel holidays, including Sundays and Saturdays where crafts work a five day week and other overtime when permitted by law, to be paid for at the rate of time and one half. The foregoing schedule of prevailing rates of per diem wages and rates for overtime and legal holidays, is based, unless otherwise specified, upon a working day of eight hours. In the event that laborers, workmen and mechanics are employed less than eight hours per day, or other basis specified, the per diem wages shal l be deemed to be that fraction of the foregoing rates that the number of hours of employment bears to eight hours, or other basis specified. Passed and adopted by the seid Council of the said City of San Diego, California. this 2nd day of August, 1938, by the following vote, to-wit: YEAS-Councilmen: Crandall, Wansley, Housh, Fish, Stannard, Siebert and Mayor Benbough NAYS-Councilmen: None ABSENT-Councilmen: None ABSENT-Councilmen |
| Trenching machine operator 10.00 1.25 Truck driver, 15,500 lbs and under 5.44 0.68 Truck driver, over 15,500 lbs 6.00 0.75 Watchman 5.00 0.625 Watchman 11.00 1.375 Skilled labor not above listed 8.00 1.00 Legal holidays, including Sundays and Saturdays where crafts work a five day week and other overtime when permitted by law, to be paid for at the rate of time and one half. The foregoing schedule of prevailing rates of per diem wages and rates for overtime and legal holidays, is based, unless otherwise specified, upon a working day of eight hours. In the event that laborers, workmen and mechanics are employed less than eight hours per day or other basis specified, the per diem wages shall be deemed to be that fraction of the foregoing rates that the number of hours of employment bears to eight hours, or other basis specified. Passed and adopted by the said Council of the said City of San Diego, California. this 2nd day of August, 1938, by the following vote, to-wit: TEAS-Councilmen: Crandall, Wansley, Housh, Fish, Stannard, Siebert and Mayor Benbough NAYS-Councilmen: None ABSENT-Councilmen: None ABSENT-Councilmen: None (SEAL) City Clerk of the City of San Diego, California by A.M.WADSTROM I HEREBY CERTIFY that the above and foregoing resolution was passed by the Coun- cil of the said City of San Diego, california J.M.ASHLEY (SEAL) City Clerk of the City of San Diego, California By A.M.WADSTROM Leputy. I HEREBY CERTIFY that the above and foregoing resolution was passed by the Coun- cil of the said City of San Diego, at the time and by the vote, above stated. J.M.ASHLEY (SEAL) City Clerk of the City of San Diego, California |
| Truck driver, 15,500 lbs and under 5.44 0.68 Truck driver, over 15,500 lbs 6.00 0.75 Watchman 5.00 0.625 Welder 11.00 1.375 Skilled labor not above listed 11.00 1.375 Skilled labor not above listed 11.00 1.00 Legel holidays, including Sundays and Saturdays where crafts work a five day week and other overtime when permitted by law, to be paid for at the rate of time and one half. The foregoing schedule of prevailing rates of per diem wages and rates for overtime and legal holidays, is based, unless otherwise specified, upon a working day of eight hours. In the event that laborers, workmen and mechanics are employed less than eight hours per day, or other basis specified, the per diem wages shall be deemed to be that fraction of the foregoing rates that the number of hours of employment bears to eight hours, or other basis specified. Passed and adopted by the said Council of the said City of San Diego, California, this 2nd day of August, 1938, by the following vote, to-wit: YEAS-Councilmen: Crandall, Wansley, Housh, Fish, Stannard, Siebert and Mayor Benbough MAYS-Councilmen: None ABSENT-Councilmen: None ABSENT-Councilmen: None (SEAL) City Clerk of the City of San Diego, California. J.M.ASHLEY (SEAL) City Clerk of the City of San Diego, California By A.M.WADSTROM Deputy. I HEREBY CERTIFY that the above and foregoing resolution was passed by the Coun- cil of the said City of San Diego, at the time and by the vote, above stated. J.M.ASHLEY (SEAL) City Clerk of the City of San Diego, California |
| Truck driver, over 15,500 lbs Watchman Watchman Watchman Watchman Watchman Skilled labor not above listed Legal holidays, including Sundays and Saturdays where crafts work a five day week and other overtime when permitted by law, to be paid for at the rate of time and one half. The foregoing schedule of prevailing rates of per diem wages and rates for overtime and legal holidays; is based, unless otherwise specified, upon a working day of eight hours In the event that laborers, workmen and mechanics are employed less than eight hours per day or other basis specified, the per diem wages shall be deemed to be that fraction of the foregoing rates that the number of hours of employment bears to eight hours, or other basis specified. Passed and adopted by the said Council of the said City of San Diego, California, this 2nd day of August, 1938, by the following vote, to-wit: TEAS-Councilmen: Crandall, Wansley, Housh, Fish, Stannard, Siebert and Mayor Benbough MAYS-Councilmen: None ABSENT-Councilmen: None (SEAL) City Clerk of the City of San Diego, California By A.M.WADSTROM Deputy. I HEREBY CERTIFY that the above and foregoing resolution was passed by the Coun- cil of the said City of San Diego, at the time and by the vote, above stated. J.M.ASHLEY (SEAL) City Clerk of the City of San Diego, California |
| Truck driver, over 15,500 lbs Watchman Watchman Watchman Watchman Watchman Skilled labor not above listed Legal holidays, including Sundays and Saturdays where crafts work a five day week and other overtime when permitted by law, to be paid for at the rate of time and one half. The foregoing schedule of prevailing rates of per diem wages and rates for overtime and legal holidays; is based, unless otherwise specified, upon a working day of eight hours In the event that laborers, workmen and mechanics are employed less than eight hours per day or other basis specified, the per diem wages shall be deemed to be that fraction of the foregoing rates that the number of hours of employment bears to eight hours, or other basis specified. Passed and adopted by the said Council of the said City of San Diego, California, this 2nd day of August, 1938, by the following vote, to-wit: TEAS-Councilmen: Crandall, Wansley, Housh, Fish, Stannard, Siebert and Mayor Benbough MAYS-Councilmen: None ABSENT-Councilmen: None (SEAL) City Clerk of the City of San Diego, California By A.M.WADSTROM Deputy. I HEREBY CERTIFY that the above and foregoing resolution was passed by the Coun- cil of the said City of San Diego, at the time and by the vote, above stated. J.M.ASHLEY (SEAL) City Clerk of the City of San Diego, California |
| Welder 11.00 1.375 Skilled labor not above listed 8.00 1.00 Legel holidays, including Sundays and Saturdays where crafts work a five day week and other overtime when permitted by law, to be paid for at the rate of time and one half. The foregoing schedule of prevailing rates of per diem wages and rates for overtime and legal holidays, is based, unless otherwise specified, upon a working day of eight hours or other basis specified, the per diem wages shall be deemed to be that fraction of the foregoing rates that the number of hours of employment bears to eight hours, or other basis specified. Passed and adopted by the said Council of the said City of San Diego, California this 2nd day of August, 1938, by the following vote, to-wit: YEAS-Councilmen: Crandall, Wansley, Housh, Fish, Stannard, Siebert and Mayor Benbough MAYS-Councilmen: None ABSENT-Councilmen: None ABSENT-Councilmen: None ABSENT-Councilmen: None ABSENT-Councilmen: None (SEAL) I HEREBY CERTIFY that the above and foregoing resolution was passed by the Coun- cil of the said City of San Diego, at the time and by the vote, above stated. J.M.ASHLEY (SEAL) City Clerk of the City of San Diego, California By A.M.WADSTROM Deputy. I HEREBY CERTIFY that the above and foregoing resolution was passed by the Coun- cil of the said City of San Diego, at the time and by the vote, above stated. J.M.ASHLEY (SEAL) City Clerk of the City of San Diego, California |
| Skilled labor not above listed B.00 1.00 Legal holidays, including Sundays and Saturdays where crafts work a five day week and other overtime when permitted by law, to be paid for at the rate of time and one half. The foregoing schedule of prevailing rates of per diem wages and rates for overtime and legal holidays, is based, unless otherwise specified, upon a working day of eight hours. In the event that laborers, workmen and mechanics are employed less than eight hours per day, or other basis specified, the per diem wages shall be deemed to be that fraction of the foregoing rates that the number of hours of employment bears to eight hours, or other basis specified. Passed and adopted by the said Council of the said City of San Diego, California, this 2nd day of August, 1938, by the following vote, to-wit: TEAS-Councilmen: Crandall, Wansley, Housh, Fish, Stannard, Siebert and Mayor Benbough NAYS-Councilmen: None ABSENT-Councilmen: None ABSENT-Councilmen: None (SEAL) I HEREEY CERTIFY that the above and foregoing resolution was passed by the Coun- cil of the said City of San Diego, at the time and by the vote, above stated. J.M.ASHLEY (SEAL) City Clerk of the City of San Diego, California By A.M.WADSTROM Leputy. I HEREEY CERTIFY that the above and foregoing resolution was passed by the Coun- cil of the said City of San Diego, at the time and by the vote, above stated. J.M.ASHLEY (SEAL) City Clerk of the City of San Diego, California |
| Legal holidays, including Sundays and Saturdays where crafts work a five day week and other overtime when permitted by law, to be paid for at the rate of time and one half. The foregoing schedule of prevailing rates of per diem wages and rates for overtime and legal holidays, is based, unless otherwise specified, upon a working day of eight hours In the event that laborers, workmen and mechanics are employed less than eight hours per day, or other basis specified, the per diem wages shall be deemed to be that fraction of the foregoing rates that the number of hours of employment bears to eight hours, or other basis specified. Passed and adopted by the said Council of the said City of San Diego, California, this 2nd day of August, 1938, by the following vote, to-wit: TEAS-Councilmen: Crandall, Wansley, Housh, Fish, Stannard, Siebert and Mayor Benbough NAYS-Councilmen: None ABSENT-Councilmen: None ABSENT-Councilmen: None (SEAL) I HEREBY CERTIFY that the above and foregoing resolution was passed by the Coun- cil of the said City of San Diego, at the time and by the vote, above stated. J.M.ASHLEY (SEAL) City Clerk of the City of San Diego, California By A.M.WADSTROM (SEAL) City Clerk of the City of San Diego, California By A.M.SHLEY (SEAL) City Clerk of the City of San Diego, California |
| and other overtime when permitted by law, to be paid for at the rate of time and one half. The foregoing schedule of prevailing rates of per diem wages and rates for overtime and legal holidays; is based, unless otherwise specified, upon a working day of eight hours In the event that laborers, workmen and mechanics are employed less than eight hours per day, or other basis specified, the per diem wages shall be deemed to be that fraction of the foregoing rates that the number of hours of employment bears to eight hours, or other basis specified. Passed and adopted by the said Council of the said City of San Diego, California, this 2nd day of August, 1938, by the following vote, to-wit: YEAS-Councilmen: Crandall, Wansley, Housh, Fish, Stannard, Siebert and Mayor Benbough NAYS-Councilmen: None ABSENT-Councilmen: None ABSENT-Councilmen: None (SEAL) I HEREBY CERTIFY that the above and foregoing resolution was passed by the Coun- cil of the said City of San Diego, california J.M.ASHLEY (SEAL) City Clerk of the City of San Diego, California By A.M.WADSTROM J.M.ASHLEY (SEAL) City Clerk of the City of San Diego, California By A.M.WADSTROM Deputy. I HEREBY CERTIFY that the above and foregoing resolution was passed by the Coun- cil of the said City of San Diego, at the time and by the vote, above stated. J.M.ASHLEY (SEAL) City Clerk of the City of San Diego, California |
| The foregoing schedule of prevailing rates of per diem wages and rates for overtine and legal holidays, is based, unless otherwise specified, upon a working day of eight hours. In the event that laborers, workmen and mechanics are employed less than eight hours per day, or other basis specified, the per diem wages shall be deemed to be that fraction of the foregoing rates that the number of hours of employment bears to eight hours, or other basis specified. Passed and adopted by the said Council of the said City of San Diego, California, this 2nd day of August, 1938, by the following vote, to-wit: YEAS-Councilmen: Crandall, Wansley, Housh, Fish, Stannard, Siebert and Mayor Benbough NAYS-Councilmen: None ABSENT-Councilmen: None ABSENT-Councilmen: None (SEAL) I HEREBY CERTIFY that the above and foregoing resolution was passed by the Coun- cil of the said City of San Diego, at the time and by the vote, above stated. J.M.ASHLEY (SEAL) City Clerk of the City of San Diego, California By A.M.WADSTROM Deputy. I HEREBY CERTIFY that the above and foregoing resolution was passed by the Coun- cil of the said City of San Diego, at the time and by the vote, above stated. J.M.ASHLEY (SEAL) City Clerk of the City of San Diego, California |
| and legal holidays, is based, unless otherwise specified, upon a working day of eight hours. In the event that laborers, workmen and mechanics are employed less than eight hours per day, or other basis specified, the per diem wages shall be deemed to be that fraction of the foregoing rates that the number of hours of employment bears to eight hours, or other basis specified. Passed and adopted by the said Council of the said City of San Diego, California, this 2nd day of August, 1938, by the following vote, to-wit: YEAS-Councilmen: Crandall, Wansley, Housh, Fish, Stannard, Siebert and Mayor Benbough NAYS-Councilmen: None ABSENT-Councilmen: None ABSENT-Councilmen: None (SEAL) I HEREBY CERTIFY that the above and foregoing resolution was passed by the Coun- cil of the said City of San Diego, California J.M.ASHLEY (SEAL) City Clerk of the City of San Diego, California By A.M.ASHLEY (SEAL) City Clerk of the City of San Diego, California |
| In the event that laborers, workmen and mechanics are employed less than eight hours per day, or other basis specified, the per diem wages shall be deemed to be that fraction of the foregoing rates that the number of hours of employment bears to eight hours, or other basis specified. Passed and adopted by the said Council of the said City of San Diego, California, this 2nd day of August, 1938, by the following vote, to-wit: YEAS-Councilmen: Crandall, Wansley, Housh, Fish, Stannard, Siebert and Mayor Benbough NAYS-Councilmen: None ABSENT-Councilmen: None ABSENT-Councilmen: None (SEAL) I HEREBY CERTIFY that the above and foregoing resolution was passed by the Coun- cil of the said City of San Diego, at the time and by the vote, above stated. J.M.ASHLEY (SEAL) City Clerk of the City of San Diego, California By A.M.WADSTROM Deputy. I HEREBY CERTIFY that the above and foregoing resolution was passed by the Coun- cil of the said City of San Diego, at the time and by the vote, above stated. J.M.ASHLEY (SEAL) City Clerk of the City of San Diego, California |
| or other basis specified, the per diem wages shall be deemed to be that fraction of the foregoing rates that the number of hours of employment bears to eight hours, or other basis specified. Passed and adopted by the said Council of the said City of San Diego, California, this 2nd day of August, 1938, by the following vote, to-wit: YEAS-Councilmen: Crandall, Wansley, Housh, Fish, Stannard, Siebert and Mayor Benbough NAYS-Councilmen: None ABSENT-Councilmen: None ABSENT-Councilmen: None (SEAL) I HEREBY CERTIFY that the above and foregoing resolution was passed by the Coun- cil of the said City of San Diego, at the time and by the vote, above stated. J.M.ASHLEY (SEAL) City Clerk of the City of San Diego, California |
| foregoing rates that the number of hours of employment bears to eight hours, or other basis specified. Passed and adopted by the said Council of the said City of San Diego, California, this 2nd day of August, 1938, by the following vote, to-wit: YEAS-Councilmen: Crandall, Wansley, Housh, Fish, Stannard, Siebert and Mayor Benbough NAYS-Councilmen: None ABSENT-Councilmen: None ABSENT-Councilmen: None (SEAL) I HEREBY CERTIFY that the above and foregoing resolution was passed by the Coun- cil of the said City of San Diego, at the time and by the vote, above stated. J.M.ASHLEY (SEAL) City Clerk of the City of San Diego, California By A.M.ASHLEY (SEAL) City Clerk of the City of San Diego, California Summer Stated. J.M.ASHLEY (SEAL) City Clerk of the City of San Diego, California |
| specified. Passed and adopted by the said Council of the said City of San Diego, California, this 2nd day of August, 1938, by the following vote, to-wit: YEAS-Councilmen: Crandall, Wansley, Housh, Fish, Stannard, Siebert and Mayor Benbough NAYS-Councilmen: None ABSENT-Councilmen: None ABSENT-Councilmen: None (SEAL) I HEREBY CERTIFY that the above and foregoing resolution was passed by the Coun- cil of the said City of San Diego, at the time and by the vote, above stated. J.M.ASHLEY (SEAL) City Clerk of the City of San Diego, California BY A.M.WADSTROM Deputy. I HEREBY CERTIFY that the above and foregoing resolution was passed by the Coun- cil of the said City of San Diego, at the time and by the vote, above stated. J.M.ASHLEY (SEAL) City Clerk of the City of San Diego, California |
| Passed and adopted by the said Council of the said City of San Diego, California, this 2nd day of August, 1938, by the following vote, to-wit: YEAS-Councilmen: Crandall, Wansley, Housh, Fish, Stannard, Siebert and Mayor Benbough NAYS-Councilmen: None ABSENT-Councilmen: None (SEAL) I HEREBY CERTIFY that the above and foregoing resolution was passed by the Coun- cil of the said City of San Diego, at the time and by the vote, above stated. J.M.ASHLEY (SEAL) City Clerk of the City of San Diego, California |
| this 2nd day of August, 1938, by the following vote, to-wit: YEAS-Councilmen: Crandall, Wansley, Housh, Fish, Stannard, Siebert and Mayor Benbough NAYS-Councilmen: None ABSENT-Councilmen: None (SEAL) I HEREBY CERTIFY that the above and for egoing resolution was passed by the Coun- cil of the said City of San Diego, at the time and by the vote, above stated. J.M.ASHLEY (SEAL) City Clerk of the City of San Diego, California By A.M.WADSTROM Deputy. I HEREBY CERTIFY that the above and for egoing resolution was passed by the Coun- cil of the said City of San Diego, at the time and by the vote, above stated. J.M.ASHLEY (SEAL) City Clerk of the City of San Diego, California |
| YEAS-Councilmen: Crandall, Wansley, Housh, Fish, Stannard, Siebert and Mayor Benbough NAYS-Councilmen: NoneABSENT-Councilmen: NoneATTEST: P.J.BENBOUGH Mayor of the City of San Diego, California. J.M.ASHLEY(SEAL)City Clerk of the City of San Diego, California By A.M.WADSTROM Deputy.I HEREBY CERTIFY that the above and foregoing resolution was passed by the Coun- cil of the said City of San Diego, at the time and by the vote, above stated. J.M.ASHLEY (SEAL)(SEAL)City Clerk of the City of San Diego, California By A.M.WADSTROM Deputy. |
| NAYS-Councilmen: None ABSENT-Councilmen: None ABSENT-Councilmen: None ATTEST: P.J.BENBOUGH Mayor of the City of San Diego, California. J.M.ASHLEY (SEAL) I HEREBY CERTIFY that the above and foregoing resolution was passed by the Coun- cil of the said City of San Diego, at the time and by the vote, above stated. J.M.ASHLEY (SEAL) City Clerk of the City of San Diego, California |
| ABSENT-Councilmen: None ATTEST: P.J.BENBOUGH Mayor of the City of San Diego, California. J.M.ASHLEY (SEAL) City Clerk of the City of San Diego, California By A.M.WADSTROM Deputy. I HEREBY CERTIFY that the above and foregoing resolution was passed by the Coun- cil of the said City of San Diego, at the time and by the vote, above stated. J.M.ASHLEY (SEAL) City Clerk of the City of San Diego, California |
| ATTEST: P.J.BENBOUGH Mayor of the City of San Diego, California. J.M.ASHLEY (SEAL) City Clerk of the City of San Diego, California By A.M.WADSTROM Deputy. I HEREBY CERTIFY that the above and foregoing resolution was passed by the Coun- cil of the said City of San Diego, at the time and by the vote, above stated. J.M.ASHLEY (SEAL) City Clerk of the City of San Diego, California |
| Mayor of the City of San Diego, California. J.M.ASHLEY (SEAL) City Clerk of the City of San Diego, California By A.M.WADSTROM I HEREBY CERTIFY that the above and for egoing resolution was passed by the Coun- cil of the said City of San Diego, at the time and by the vote, above stated. J.M.ASHLEY (SEAL) City Clerk of the City of San Diego, California |
| (SEAL) (SEAL) I HEREBY CERTIFY that the above and foregoing resolution was passed by the Coun- cil of the said City of San Diego, at the time and by the vote, above stated. J.M.ASHLEY (SEAL) City Clerk of the City of San Diego, California |
| <pre>(SEAL) City Clerk of the City of San Diego, California By A.M.WADSTROM I HEREBY CERTIFY that the above and foregoing resolution was passed by the Coun- cil of the said City of San Diego, at the time and by the vote, above stated. J.M.ASHLEY (SEAL) City Clerk of the City of San Diego, California</pre> |
| By A.M.WADSTROM Deputy. I HEREBY CERTIFY that the above and foregoing resolution was passed by the Coun- cil of the said City of San Diego, at the time and by the vote, above stated. J.M.ASHLEY (SEAL) City Clerk of the City of San Diego, California |
| Deputy. I HEREBY CERTIFY that the above and foregoing resolution was passed by the Coun- cil of the said City of San Diego, at the time and by the vote, above stated. J.M.ASHLEY (SEAL) City Clerk of the City of San Diego, California |
| I HEREBY CERTIFY that the above and for egoing resolution was passed by the Coun- cil of the said City of San Diego, at the time and by the vote, above stated. J.M.ASHLEY (SEAL) City Clerk of the City of San Diego, California |
| cil of the said City of San Diego, at the time and by the vote, above stated. J.M.ASHLEY (SEAL) City Clerk of the City of San Diego, California |
| (SEAL) J.M.ASHLEY (SEAL) City Clerk of the City of San Diego, California |
| (SEAL) City Clerk of the City of San Diego, California |
| |
| Dy A.M. WADSTROM |
| Domitre |
| Deputy. |
| , · · · · |
| RESOLUTION NO. 67983 |
| DIRECTING NOTICE OF FILING OF ASSESSMENT AND OF THE |
| TIME AND PLACE OF HEARING THEREOF. |
| RESOLVED, by the Council of the City of San Diego, California: |
| That the City Clerk of said City be, and he is hereby, authorized and directed |
| to give notice of the filing by the City Engineer of said City of his assessment No. 1666, |
| made to cover the costs and expenses of the work done upon The Alley in Block 166, Univer- |
| sity Heights, in said City, under Resolution of Intention No. 67402, adopted April 5th, 1938. |

to mac sity Heights, in said City, under Resolution of Intention No. 67402, adopted April 5th,1938, by said Council and also of the time and the place, to be therein fixed by said Clerk, when all persons interested in said work or assessment will be heard by said Council, by posting, mailing and publishing such notice in manner and form required by law, requiring all persons interested therein and feeling aggrieved thereby, to file in writing their appeals therefrom, prior to the day fixed for said hearing. Such notice shall be published twice in the San Diego Sun, a newspaper published and circulated daily in said City and hereby designated for that purpose. The first publication of such notice shall be not less than fifteen (15) days before the time fixed for such hearing.

RESOLUTION NO. 67984

BE IT RESOLVED by the Council of the City of San Diego, as follows:

That the bid of Charles Macomber for the construction of a cottage at Lower Otay Reservoir for the City of San Diego, for the sum of \$2774.00 be, and the same is hereby ac-cepted; and the contract for construction of same is hereby awarded to said Charles Macomber.

BE IT FURTHER RESOLVED that the City Manager of the City of San Diego is hereby authorized and instructed to enter into and execute on behalf The City of San Diego, a contract with said Charles Macomber for the construction of said cottage, pursuant to the plans and specifications therefor on file in the office of the City Clerk. Approved as to form: H.B.DANIEL

CERTIFICATE OF CITY AUDITOR AND COMPTROLLER. I HEREBY CERTIFY that the indebtedness and obligation to be incurred by the contract or agreement authorized by the hereto attached resolution, can be incurred without the violation of any of the provisions of the Charter of the City of San Diego; and I do hereby further certify, in conformity with the

requirements of \bar{S}_e ction 80 of the Charter of the City of San Diego, that sufficient moneys to meet the obligations of said contract are actually in the Treasury, or are anticipated to come into the Treasury, to the credit of the appropriation from which the same are to be drawn, and that the said moneys now actually in the Treasury, together with the moneys anticipated to come into the Treasury, to the credit of said appropriation, are otherwise unencumbered.

Dated August 2nd, 1938.

148

G.F.WATERBURY

Auditor and Comptroller of the City of San Diego, California. To be paid out of Series FA-A Water Development, Item 52. Limited to \$2,774.00.

RESOLUTION NO. 67985

BE IT RESOLVED by the Council of the City of San Diego, as follows:

That the City Manager be, and he is hereby authorized and directed to enter into a contract on behalf of the City of San Diego with Walter W. Cooper for the services of the said Cooper for the fiscal year 1938-39, as public utility statistician and utility rate counsel for the City of San Diego, at a total compensation of Five Thousand Dollars (\$5000.0); and that the terms and provisions of said contract shall be substantially the same as those contained in the contract between the City and said Cooper for the fiscal year 1937-38.

RESOLUTION NO. 67986

BE IT RESOLVED by the Council of the City of San Diego, as follows: That the ^City Auditor and C_omptroller be and he hereby is authorized to make the following transfer of funds in the accounts of the Water Development Department: \$300.00 from Maintenance & Support, Account No. 192

\$300.00 to Outlay, Account No. 52 Aug. 2, 1938. Approved as to funds available G.F.WATERBURY, City Auditor and Comptroller. APPROVED-AUG-2-1938-R.W.FLACK, City-Manager.

WHEREAS, the Federal Emergency Administration of Public Works has approved the application of the City of San Diego for a grant in aid of the reconstruction of the Lockwood Mesa-Torrey Pines Pipe Line, the same being Docket Calif. 1526-F, in the amount of forty-five per cent of the estimated cost of said project; and

WHEREAS, said Federal Emergency Administration of Public Works requires a special account to be set up to receive the applicant's contribution and the Government's contribution to said project; NOW, THEREFORE,

BE IT RESOLVED by the Council of the City of San Diego, as follows:

That there be, and there is hereby created and established in the office of the City Treasurer of the City of San Diego a special fund, to be known as the "LOCKWOOD MESA-TORREY PINES PIPELINE CONSTRUCTION FUND."

That the sum of twelve thousand five hundred twelve and 50/100 Dollars (\$12,512.50) be, and the same is hereby transferred from Item 3, Outlay, Series JC, General Appropriations, as provided by Section 34 of Ordinance No. 1415 (New Series) of the ordinances of said City, to said Lockwood Mesa-TorreyPines Pipeline Construction Fund; which said sum is to be used only and exclusively for the payment of the sponsor's contribution to said Project.

BE IT FURTHER RESOLVED, that the City Treasurer of said City be, and he is hereby authorized and directed to open a bank account, to be known as Lockwood Mesa-Torrey Pines Pipeline Construction Fund, PWA Docket Calif. 1526-F, to the credit of which said account shall be deposited all city funds appropriated for said project, together with all funds that may be from time to time received from said Federal Emergency Administration of Public Works on account of the governmental grant for said project; and said moneys shall be expended solely and exclusively in and about the construction of said Lockwood Mesa-Torrey Pines Pipeline Project.

Presented by: R.W.FLACK

Approved as to form by: H.B.DANIEL

Passed and adopted by the said Council of the said City of San Diego, California, this 2nd day of August, 1938, by the following vote, to-wit: YEAS-Councilmen: Crandall, Wansley, Housh, Fish, Stannard, Siebert and Mayor Benbough NAYS-Councilmen: None ABSENT-Councilmen: None

ATTEST: P.J.BENBOUGH Mayor of the City of San Diego, California. J.M.ASHLEY City Clerk of the City of San Diego, California By A.M.WADSTROM

Deputy.

I HEREBY CERTIFY that the above and foregoing resolution was passed by the Council of the said City of San Diego, at the time and by the vote, above stated. J.M.ASHLEY

(SEAL)

(SEAL)

City Clerk of the City of San Diego, California By A.M. WADSTROM

Deputy.

149

RESOLUTION NO. 67988

WHEREAS, the Federal Emergency Administration of Public Works has requested in connection with the construction of Police Headquarters, City Jail and Court Rooms (Docket, Calif. 1596-F), that a revised budget or control estimate be submitted based upon the construction contract awarded by the City to M,HIGolden for said project; NOW, THEREFORE, BE IT RESOLVED by the Council of the City of San Diego, as follows:

That the City Manager be, and he is hereby authorized to file with the Federal Emergency Administration of Public Works a revised budget or control estimate for said project showing the following estimated expenditures to complete said project:

| 1. | Preliminary expense | | None | |
|----|-------------------------------|--------------|--------------|--|
| 2. | Land and right of way | | None | |
| 3. | Construction contract herer | | | |
| | tofore executed | \$385,321.00 | | |
| | Contingencies | 4,679.00 | \$390,000.00 | |
| 4. | Engineering and architectural | expenses | 5,000.00 | |
| 5. | Legal and administrative | _ | None | |
| 6. | Interest | | None | |
| 7. | Miscellaneous | | None | |
| | . По | tal | \$395,000,00 | |

Presented by: R.W.FLACK Approved as to form by: H.B.DANIEL Passed and adopted by the said Council of the said City of San Diego, California, this 2nd day of August, 1938, by the following vote, to-wit: YEAS-Councilmen: Crandall, Wansley, Housh, Fish, Stannard and Siebert NAYS-Mayor Benbough

ABSENT-Councilmen: None

(SEAL)

(SEAL)

ATTEST: P.J.BENBOUGH Mayor of the City of San Diego, California J.M.ASHLEY City Clerk of the City of San Diego, California

By A.M.WADSTROM Deputy.

I HEREBY CERTIFY that the above and foregoing resolution was passed by the Council of the said City of San Diego, at the time and by the vote, above stated.

.

J.M.ASHLEY

City Clerk of the City of San Diego, California

By A.M.WADSTROM

Deputy.

RESOLUTION NO. 67989

WHEREAS, pursuant to an application heretofore made by The City of San Diego for a Federal grant to aid in financing the construction of extensions to the City's sanitary sewer system and sewage treatment plant, including the acquisition of necessary lands and rights of way therefor, the Federal Emergency Administration of Public Works did recently, to-wit, under date of June 24, 1938, offer a grant of forty-five per cent of the estimated cost of said work, to-wit, the sum of nine hundred thousand dollars (\$900,000.00), provided the City could and would provide fifty-five per cent of such cost, to-wit, the sum of one mikkion one hundred thousand dollars (\$1,100,000.00) - (Docket No. Calif. 1291-F); and WHEREAS, in order to provide the City's proportion of the cost of said project it would be necessary to call a special election and secure authorization by a two-thirds vote at such election to issue bonds in said amount of one million one hundred thousand dollars (\$1,100,000.00); and

WHEREAS, although the City. administration is deeply appreciative of the Federal Government's offer to aid it in financing said vitally important and necessary improvement, and is extremely desirous of cooperating with the Federal Government in its program for the improvement and rehabilitation of the economic and financial condition of the country, nevertheless the conditions under which said Federal grant is offered, to-wit, that construction work on said project must be started not later than August 19, 1938, and completed not later than eighteen months after commencement of construction, render it impossible for The City of San Diego to secure required authorization from the electors to incur a bonded indebtedness for said improvement, without which authorization the City cannot finance its share of the cost thereof; NOW, THÉREFORE, BE IT RESOLVED by the Council of the City of San Diego, as follows: That the offer of the Federal Emergency Administration of Public Works, dated June 24, 1938 (Docket No. Calif. 1291-F), to aid The City of San Diego in financing the con-struction of the above described project to the extent of forty-five per cent of the cost thereof, but not to exceed in any event the sum of nine hundred thousand dollars (\$900,000.00), be, and the same is, for the reasons set forth in the preamble to this resolution, rejected . BE IT FURTHER RESOLVED, that the City Manager be, and he is hereby requested forth-with to advise the Regional Director, Region No. 6, of the Federal Emergency Administration of Public Works, of the inability of the City of San Diego to accept said offer of the Federal Emergency Administration of Public Works. Presented by: R.W.FLACK Approved as to form by: H.B.DANIEL Passed and adopted by the said Council of the said City of San Diego, California, this 2nd day of August, 1938, by the following vote, to-wit: YEAS-Councilmen: Crandall, Wansley, Housh, Fish, Stannard, Siebert and Mayor Benbough NAYS-Councilmen: None ABSENT-Councilmen: None ATTEST: P.J.BENBOUCH Mayor of the City of San Diego, California J.M.ASHLEY (SEAL) City Clerk of the City of San Diego, California By A.M.WADSTROM Deputy. I HEREBY CERTIFY that the above and foregoing resolution was passed by the Council of the said City of San Diego, at the time and by the vote, above stated. J.M.ASHLEY (SEAL) City Clerk of the City of San Diego, California By A.M.WADSTROM Deputy. RESOLUTION NO. 67990 BE IT RESOLVED by the Council of the City of San Diego, as follows: That the claim of the Associated Architects, in the amount of \$4,000.00, for final payment of their fee, as per contract for furnishing revised drawings and specifications for the finishing of the City and County Administration Building, Civic Center, San Diego, Cali fornia; also the claim of said Architects, in the amount of \$1,011.59 for extra services rendered in preparing and furnishing said revised drawings and specifications, as per joint City and County resolutions duly passed and adopted, be, and the same are hereby approved. BE IT FURTHER RESOLVED that this resolution shall be null and void and of no force and effect unless and until the Board of Supervisors of the County of San Diego shall have passed and adopted a resolution identical in substance and effect. Presented by: R.W.FLACK Approved as to form by: H.B.DANIEL Passed and adopted by the said Council of the said City of San Diego, California, this 2nd day of August, 1938, by the following vote, to-wit: YEAS-Councilmen: Crandall, Wansley, Housh, Fish, Stannard, Siebert and Mayor Benbough NAYS-Councilmen: None ABSENT-Councilmen: None ATTEST: P.J.BENBOUGH Mayor of the City of San Diego, California J.M.ASHLEY (SEAL) City Clerk of the City of San Diego, California By A.M.WADSTROM Deputy. I HEREBY CERTIFY that the above and foregoing resolution was passed by the Council of the said City of San Diego, at the time and by the vote, above stated. J.M.ASHLEY

(SEAL)

150

City Clerk of the City of San Diego, California By A.M.WADSTROM

Deputy.

RESOLUTION NO. 67991

BE IT RESOLVED by the Council of the City of San Diego, as follows:

That the bid of Ruhle and Artley to furnish the City of San Diego with twenty-five (25) Police motorcycles for the sum of \$6500.00, after deductions have been made on nineteen (19) motorcycles to be exchanged or traded in, be and the same is hereby accepted; and the contract for furnishing same is hereby awarded to said Ruhle and Artley.

BE IT FURTHER RESOLVED that the City Manager of the City of San Diego is hereby authorized and instructed to enter into and execute on behalf of the City of San Diego, a contract with said Ruhle and Artley for furnishing of said motorcycles, pursuant to the plans and specifications therefor on file in the office of the City Clerk. Approved as to form: H.B.DANIEL

CERTIFICATE OF CITY AUDITOR AND COMPTROLLER. I HEREBY CERTIFY that the indebtedness and obligation to be incurred by the contract of agreement authorized by the hereto attached resolution, can be incurred without the violation of any of the provisions of the Charter of the City of San Diego; and I do hereby further certify, in conformity with the requirements of Section 80 of the Charter of the City of San Diego, that sufficient moneys to meet the obligations of said contract are actually in the Treasury, or are anticipated to come into the Treasury, to the credit of the appropriation from which the same are to be drawn, and that the said moneys now actually in the Treasury, together with the moneys anticipated to come into the Treasury, to the credit of said appropriation, are otherwise unencumbered.

Dated August 2, 1938.

G.F.WATERBURY

:

Auditor and Comptroller of the City of San Diego, California. To be paid out of Series E.B.Police Dept. Item 552-1. Limited to \$6,500.00.

BE IT RESOLVED by the Council of the City of San Diego, as follows: Permission be, and it is hereby granted to James A. Robbins to build a garage to within 2 ft 4 inches of the side lot line - 64 ft. back from the front lot line - on north half of Lot 39 and Lot 40 Block 101 University Heights and with a rear yard of 15 feet and a lot coverage of 50 percent.

A variance to the restrictions of Section 8a of Ordinance 8924 as amended, be and it is hereby granted on the property shown above.

RESOLUTION NO. 67993

BE IT RESOLVED by the Council of the City of San Diego, as follows: John H. Griffiths, 734 Isthmus Court, Mission Beach, is hereby granted permission to construct a balcony on the second floor of the building on Lot Q Block 103 Mission Beach, in Zone R-4 with a side yard of one foot, a rear yard of 10 feet and a lot coverage of 60 percent.

Provisions of Section 8a Ordinance 8924 as amended are hereby varied on the property mentioned above.

RESOLUTION NO. 67994

BE IT RESOLVED by the Council of the City of San Diego, as follows: Councilmen John S. Siebert, Bruce R. Stannard and Director of Social Welfare James H. Bell are appointed as a committee to make a survey and recommendation to the Council, at the earliest possible time, on the matter of Homes for the Aged.

RESOLUTION NO. 67995

BE IT RESOLVED by the Council of the City of San Diego, as follows: The claim of Ethel Aynes, 4116 Adams Avenue, in the amount of \$3.00; said amount claimed to be due in the form of a refund on account of payment for food handling permit for a business which is claimed to be outside of the City limits, be and it is hereby denied, as recommended by the City Auditor in Document No. 309208.

RESOLUTION NO. 67996

BE IT RESOLVED by the Council of the City of San Diego, as follows: The claim of Henry Ravera, 1977 Harrison Avenue, for \$8.25, said amount claimed to be due on account of property damage caused by driving his automobile into an excavation in the street at or near the intersection of Forty-third and Gamma Streets, be and it is hereby granted.

The City Auditor is authorized to pay said claim from the Small Claims Payment Fund.

RESOLUTION NO. 67997

BE IT RESOLVED by the Council of the City of San Diego, as follows: In response to request of Major Theodore Wyman, Jr., Corps of Engineers for designation of an engineer to work with that department in the matter of a survey on Tia Juana River and San Diego River, Hydraulic Engineer Fred D. Pyle is hereby appointed for that purpose, as recommended by the City Manager.

RESOLUTION NO. 67998

WHEREAS, pursuant to the due and proper publication of Notice Inviting Bids for the Lockwood Mesa-Torrey Pines Pipeline Reconstruction for the City of San Diego, nine (9) sealed bids were filed in the office of the City Clerk prior to ten o'clock A.M., August 2, 1938, as required by said notice; and

WHEREAS, at the hour of ten o'clock A.M. of said day Council convened in regular meeting and said bids were then and there opened and publicly read, to-wit: The bids of R. E. Hazard & Sons, H.H.Peterson, B.G.Carroll, V.R.Dennis Construction Company, Frank Doran, J.C.Hickey, Fred W. Weber, Harry L. Foster and J.L.Kruly; and thereupon referred to the City Manager and the City Attorney for immediate checking and recommendation; and

WHEREAS, the Federal Emergency Administration of Public Works has heretofore approved the contract documents upon which said notice inviting bids was based; NOW, THERE-FORE,

BE IT RESOLVED by the Council of the City of San Diego, as follows:

That the bid submitted by Fred W. Weber, for and at the unit prices set forth in the bid for the Lockwood Mesa-Torrey Pines Pipeline Reconstruction, filed with the City Clerk and bearing Document No. 309279, be, and the same is hereby declared the lowest bid received, and that the said Fred W. Weber is the lowest responsible and reliable bidder.

BE IT FURTHER RESOLVED, that the Federal Emergency Administration of Public Works

151

be, and it is hereby requested to approve the bid of said Fred W. Weber, and authorize the City of San Diego to award said contract to said Fred W. Weber, the lowest responsible and reliable bidder, as aforesaid. Presented by: R.W.FLACK Approved as to form by: H.B.DANIEL Passed and adopted by the said Council of the said City of San Diego, California. this 2nd day of August, 1938, by the following vote, to-wit: YEAS-Councilmen: Crandall, Wansley, Housh, Stannard, Siebert and Mayor Benbough NAYS-Councilmen: None ABSENT-Councilman: Fish ATTEST: P.J.BENBOUGH Mayor of the City of San Diego, California. J.M.ASHLEY (SEAL) City Clerk of the City of San Diego, California By A.M.WADSTROM Deputy. I HEREBY CERTIFY that the above and foregoing resolution was passed by the Council of the said City of San Diego, at the time and by the vote, above stated. J.M.ASHLEY (SEAL) City Clerk of the City of San Diego, California By A.M.WADSTROM Deputy.

RESOLUTION NO. 67999 WHEREAS, the Federal Emergency Administration of Public Works has requested in connection with the Lockwood Mesa-Torrey Pines Pipeline Reconstruction (Docket, Calif. 1526-F), that a revised budget or control estimate be submitted based upon the construction contract to be awarded by the City to Fred W. Weber for said project, after the approval of said award by the Federal Emergency Administration of Public Works; NOW, THEREFORE, BE IT RESOLVED by the Council of the City of San Diego, as follows: That the City Manager be, and he is hereby authorized to file with the Federal Emergency Administration of Public Works a revised budget or control estimate for said project showing the following estimated expenditures to complete said project: 1. Preliminary expense None 2. Land and right of way None 3. Construction contract to be executed \$20,526.50 Contingencies \$21,650.00. 1,123,50 4. Engineering expenses 900.00 5. Legal and administrative 200.00 6. Interest None 7. Miscellaneous None TOTAL \$22,750.00 Presented by: R.W.FLACK Approved as to form by: H.B.DANIEL Passed and adopted by the said Council of the said City of San Diego, California, this 2nd day of August, 1938, by the following vote, to-wit: YEAS-Councilmen: Crandall, Wansley, Housh, Stannard, Siebert and Mayor Benbough NAYS-Councilmen: None ABSENT-Councilman: Fish ATTEST: P.J.BENBOUGH Mayor of the City of San Diego, California J.M.ASHLEY City Clerk of the City of San Diego, California (SEAL) By A.M.WADSTROM Deputy. I HEREBY CERTIFY that the above and foregoing resolution was passed by the Council of the said City of San Diego, at the time and by the vote, above stated. J.M.ASHLEY City Clerk of the City of San Diego, California (SEAL) By A.M.WADSTROM Deputy. I HEREBY CERTIFY that the above and for egoing is a full, true and correct copy of Resolutions Nos. 67972, 67973, 67974, 67975, 67976, 67977, 67978, 67979, 67980, 67981, 67982, 67983, 67984, 67985, 67986, 67987, **6**7988, 67989, 67990, 67991, 67992, 67993, 67994, 67995, 67996, 67997, 67998, 67999 of the Resolutions of the City of San Diego, California, as passed and adopted by the Council of said City on the 2nd day of August, 1938. J.M.ASHLEY City Clerk of the City of San Diego, California. By Helen M. Willig Deputy. R E S O L U T I O N NO. 68000 BE IT RESOLVED by the Council of the City of San Diego, as follows: That Resolution No. 67732, adopted June 21st, 1938, regarding the proposed rezoning of El Cerrito Heights and Redland Gardens, is hereby repealed. RESOLUTION OF AWARD NO. 68001 ALLEY IN BLOCK 145, UNIVERSITY HEIGHTS. RESOLVED, that the Council of the City of San Diego, California, having in open session on the 2nd day of August, 1938, opened, examined and publicly declared all sealed proposals or bids for the following work to be done and improvement to be made in said City to-wit: All the street work and improvement described in Resolution of Intention No. 67685, adopted by the Council on June 7, 1938, and on file in the office of the City Clerk of said City for the grading, paving and otherwise improving of the ALLEY IN BLOCK 145, UNIVERSITY HEICHTS, in the City of San Diego, California, within the limits and as particularly describ-

152

ed in said Resolution of Intention. For a particular description of the work reference is hereby made to said Resolution of Intention.

The costs and expenses of said work and improvement are to be assessed upon the district which is more particularly described in said Resolution of Intention.

The said Council determined that serial bonds extending over a period ending nine years from the second day of January next succeeding the fifteenth day of the next October following their date, bearing interest at the rate of six per cent. per annum, shall be issued to represent assessments of twenty-five dollars or more for the expenses of said work and improvement, as provided by the Improvement Act of 1911, and amendments thereto. For further particulars, reference is hereby made to said Resolution of Intention. Said Council hereby rejects all of said proposals or bids, except the next herein mentioned, and hereby awards the contract for said work or improvement to the lowest, regular responsible bidder, to-wit, To V.R.DENNIS, an individual doing business as V.R.DENNIS CONSTRUCTION COMPANY, at the prices named in his bid, for said work, on file in the office of the Clerk of said City of San Diego, to-wit:

| • • • • • • • • • • | " |
|---|-------------------------------|
| Excavation, per cubic yard, | \$ 0.20 |
| Embankment, per cubic yard, | \$ 0 . 50 |
| Preparation of subgrade, per square foot, | \$ 0.20 \$ 0.50 \$ 0.01 |
| Pavement, per square foot, | · \$ 0.17 |
| 4" sewer laterals, installed, EACH, | \$20.00 |
| 6" sewer laterals, installed, EACH, | \$20.00 |

The City Clerk of said City is hereby directed to cause a notice of this award to be published twice in the SAN DIEGO SUN, a daily newspaper published and circulated in said City, and hereby designated for that purpose by said Council..

Passed and adopted by the said Council of the said City of San Diego, California, this 9th day of August, 1938, by the following vote, to-wit: YEAS-Councilmen: Crandall, Wansley, Housh, Fish, Stannard, Siebert and Mayor Benbough NAYS-Councilmen: None ABSENT-Councilmen: None

> ATTEST: P.J.BENBOUGH Mayor of the City of San Diego, California.

J.M.ASHLEY · City Clerk of the City of San Diego, California. (SEAL) By CLARK M. FOOTE, JR Deputy. I HEREBY CERTIFY that the above and foregoing resolution was passed by the Council of the said City of San Diego, at the time and by the vote, above stated. J.M.ASHLEY City Clerk of the City of San Diego, California. (SEAL) By CLARK M. FOOTE, JR Deputy. RESOLUTION OF AWARD NO. 68002 NORTH AND SOUTH ALLEY IN BLOCK 109, UNIVERSITY HEIGHTS RESOLVED, that the Council of the City of San Diego, California, having in open session on the 2nd day of August, 1938, opened, examined and publicly declared all sealed proposals or bids for the following work to be done and improvement to be made in said City to-wit: All the street work and improvement described in Resolution of Intention No. 67683, adopted by the Council on June 7, 1938, and on file in the office of the City Clerk of said City for the grading, paving and otherwise improving of the NORTH AND SOUTH ALLEY IN BLOCK 109, UNIVERSITY HEIGHTS, in the City of San Diego, California, within the limits and as par ticularly described in said Resolution of Intention. For a particular description of the work reference is hereby made to said Resolution of Intention. The costs and expenses of said work and improvement are to be assessed upon the district which is more particularly described in said Resolution of Intention. The said Council determined that serial bonds extending over a period ending nine years from the second day of January next succeeding the fifteenth day of the next October following their date, bearing interest at the rate of six per cent. per annum, shall be issued to represent assessments of twenty-five dollars or more for the expenses of said work and improvement, as provided by the Improvement Act of 1911, and amendments thereto. For further particulars, reference is hereby made to said Resolution of Intention Said Council hereby rejects all of said proposals or bids, except the next herein mentioned, and hereby awards the contract for said work or improvement to the lowest, regular responsible bidder, to-wit: To V.R.DENNIS, an individual doing business as V.R.DENNIS CONSTRUCTION COMPANY at the prices named in his bid, for said work, on file in the office of the Clerk of said City of San Diego, to-wit: \$ 0.30 Excavation, per cubic yard, \$ 0.20 \$ 0.01 Embankment, per cubic yard, Preparation of subgrade, per square foot, \$ 0.16 Pavement, per square foot, 6" sewer laterals, installed, EACH, \$25.00 The City Clerk of said City is hereby directed to cause a notice of this award to be published twice in the SAN DIEGO SUN, a daily newspaper published and circulated in said City. and hereby designated for that purpose by said Council. Passed and adopted by the said Council of the said City of San Diego, California, this 9th day of August, 1938, by the following vote, to-wit: YEAS-Councilmen: Crandall, Wansley, Housh, Fish, Stannard, Siebert and Mayor Benbough NAYS-Councilmen: None ABSENT-Councilmen: None ATTEST: P.J.BENBOUGH Mayor of the City of San Diego, California. J.M.ASHLEY (SEAL) City Clerk of the City of San Diego, California By CLARK M. FOOTE, JR Deputy. I HEREBY CERTIFY that the above and foregoing resolution was passed by the Council of the said City of San Diego, at the time and by the vote, above stated. J.M. ASHLEY (SEAL) City Clerk of the City of San Diego, California By CLARK M. FOOTE, JR Deputy. RESOLUTION OF AWARD NO. 68003 LANDIS STREET

153

RESOLVED, that the Council of the City of San Diego, California, having in open session on the 2nd day of August, 1938, opened, examined and publicly declared all sealed proposals or bids for the following work to be done and improvement to be made in said City, to-wit:

All the street work described in Resolution of Intention No. 67681, adopted by the Council on June 7, 1938, and on file in the office of the City Clerk of said City for the grading, and paving of LANDIS STREET, in the City of San Diego, California, within the limits and as particularly described in said Resolution of Intention.

For a particular description of the work reference is hereby made to said Resolution of Intention.

The costs and expenses of said work and improvement are to be assessed upon the district which is more particularly described in said Resolution of Intention.

The said Council determined that serial bonds extending over a period ending nine years from the second day of January next succeeding the fifteenth day of the next October following their date, bearing interest at the rate of six per cent. per annum, shall be issued to represent assessments of twenty=five dollars or more for the expenses of said work and improvement, as provided by the Improvement Act of 1911, and amendments thereto. For further particulars, reference is hereby made to said Resolution of Intention. Said Council hereby rejects all of said proposals or bids, except the next herein mentioned, and hereby awards the contract for said work or improvement to the lowest, regular responsible bidder, to-wit: To V.R.DENNIS, an individual doing business as V.R.DENNIS CONSTRUCTION COMPANY, at the prices named in his bid, for said work, on file in the office of the Clerk of said City of San Diego, to-wit:

Excavation, per cubic yard,

\$ 0.20 \$ 0.01

Preparation of subgrade, per square foot, Pavement, per square foot,

\$ 0.16

The City Clerk of said City is hereby directed to cause a notice of this award to be published twice in the SAN DIEGO SUN, a daily newspaper published and circulated in said City, and hereby designated for that purpose by said Council.

Passed and adopted by the said Council of the said City of San Diego, California, this 9th day of August, 1938, by the following vote, to-wit: YEAS-Councilmen: Crandall, Wansley, Housh, Fish, Stannard, Siebert and Mayor Benbough NAYS-Councilmen: None ABSENT-Councilmen: None ATTEST: P.J.BENBOUGH Mayor of the City of San Diego, California J.M.ASHLEY (SEAL) City Clerk of the City of San Diego, California By CLARK M. FOOTE, JR Deputy. I HEREBY CERTIFY that the above and foregoing resolution was passed by the Council of the said City of San Diego, at the time and by the vote, above stated. J.M.ASHLEY City Clerk of the City of San Diego, California (SEAL) BY CLARK M. FOOTE, JR Deputy. RESOLUTION ORDERING IMPROVEMENT NO. 68004 ADAMS AVENUE LIGHTING DISTRICT NO.1. RESOLVED by the Council of the City of San Diego, California, that the public interest and convenience of said City require that the following improvement be made within said City, and therefore the said Council hereby orders the said following improvement to be made, to-wit: The furnishing of electric current for the lighting of the ornamental street lights located on ADAMS AVENUE, between Boundary Street and 36th Street, in the City of San Diego, California; such furnishing of electric current shall be for a period of one year from and including August 28, 1938, to-wit, to and including August 27, 1939. All of said work shall be done strictly in accordance with the plans and specifications contained in the report of the City Engineer of said City, being document entitled, "Engineer's Report and Assessment for Adams Avenue Lighting District No. 1," filed July 1, 1938, in the office of the City Clerk of said City. AND BE IT FURTHER RESOLVED that said Council declares, and said Council does here by declare, that on the 2nd day of August, 1938, said Council did by Resolution No. 67972 confirm the proposed assessment of the total amount of the costs and expenses of said pro-posed improvement, heretofore made and filed with the Clerk of said Council by the City Engineer of said City, and which said proposed assessment is contained in document entitled, "Engineer's Report and Assessment for Adams Avenue Lighting District No. 1," on file in the office of said City Clerk; and adopted as a whole the report of said City Engineer, as contained in said document. AND BE IT FURTHER RESOLVED that the said assessment is hereby levied upon the respective subdivisions of land in the assessment district, more particularly described in said assessment and report, and the diagram attached thereto, and made a part thereof. That the Clerk of said City of San Diego is hereby directed to transmit to the Treasurer of the said City of San Diego, the diagram and assessment contained in said report of said City Engineer. Passed and adopted by the said Council of the said City of San Diego, California, this 9th day of August, 1938, by the following vote, to-wit: YEAS-Councilmen: Crandall, Wansley, Housh, Fish, Stannard, Siebert and Mayor Benbough NAYS-Councilmen: None ABSENT-Councilmen: None ATTEST: P.J.BENBOUGH Mayor of the City of San Diego, California J.M.ASHLEY City Clerk of the City of San Diego, California (SEAL) By CLARK M. FOOTE, JR Deputy. I HEREBY CERTIFY that the above and foregoing resolution was passed by the Council of the said City of San Diego, at the time and by the vote, above stated. J.M.ASHLEY (SEAL) City Clerk of the City of San Diego, California By CLARK M. FOOTE, JR Deputy. RESOLUTION NO. 68005 DIRECTING NOTICE INVITING SEALED PROPOSALS. MISSION BEACH LIGHTING DISTRICT NO. 2. BE IT RESOLVED by the Council of the City of San Diego, California, as follows:

That the City Clerk of the City of San Diego, California, be, and he hereby is,

directed to publish for two days, in the newspaper hereinafter designated, in the manner and form required by law, notice inviting sealed proposals or bids for doing all of the following work, to-wit:

The furnishing of electric current for the highting of the street lamps on mast arms attached to the poles located in MISSION BOULEVARD, between the southerly extremity of said Mission Boulevard and the southerly line of San Fernando Place, in Mission Beach, in the City of San Diego, California, together with the maintenance of said mast arms, wires and lamps on said Mission Boulevard, between the limits above mentioned. Such furnishing of electric current and such maintenance of appliances shall be for a period of one year from and including August 17, 1938, to-wit, to and including August 16, 1939. All of said work shall be done strictly in accordance with the plans and specifi-

All of said work shall be done strictly in accordance with the plans and specifications contained in the report of the City Engineer of said City, being document entitled, "Engineer's Report and Assessment for Mission Beach Lighting District No. 2," filed June 24, 1938 in the office of the City Clerk of said City.

That The SAN DIEGO SUN, a daily newspaper, published and circulated and of general circulation in said City of San Diego, is hereby designated as the newspaper in which said notice inviting sealed proposals for doing the said work, shall be published, in the manner and form, and by the persons required by law.

Passed and adopted by the said Council of the said City of San Diego, California, this 9th day of August, 1938, by the following vote, to-wit: YEAS-Councilmen: Crandall, Wansley, Housh, Fish, Stannard, Siebert and Mayor Benbough NAYS-Councilmen: None ABSENT-Councilmen: None

> ATTEST: P.J.BENBOUGH Mayor of the City of San Diego, California J.M.ASHLEY City Clerk of the City of San Diego, California By CLARK M. FOOTE, JR Deputy.

(SEAL)

154

I HEREBY CERTIFY that the above and foregoing resolution was passed by the Council of the said City of San Diego, at the time and by the vote, above stated. J.M.ASHLEY

(SEAL)

City Clerk of the City of San Diego, California. By CLARK M. FOOTE, JR

Deputy.

155

R E S O L U T I O N NO. 68006 APPOINTING TIME AND PLACE FOR HEARING PROTESTS, AND DIRECTING CLERK TO GIVE NOTICE OF SAID HEARING. ROSEVILLE LICHTING DISTRICT NO. 1.

WHEREAS, the City Engineer of the City of San Diego, California, having made and filed on the 1st day of August, 1938; with the Clerk of the Council of said City of San Diego, a report, in writing, as required by Resolution of Intention No. 67925, adopted by said Council on the 26th day of July, 1938, and on file in the office of the City Clerk of said City, and said Clerk having presented the said report to said Council for consideration, and said report appearing in all particulars to be in the form and substance required by law, NOW, THEREFORE,

BE IT RESOLVED by the Council of the City of San Diego, as follows:

That Tuesday, the 6th day of September, 1938, at 10:00 o'clock in the fore noon of said day, and the Council Chamber on the second floor of the City Hall, situate on the southwest corner of Fifth Avenue and G Street, in said City of San Diego, be, and the same hereby are, appointed as the time and place for hearing protests in relation to the following proposed improvement, to-wit:

The furnishing of electric current for the lighting of the ornamental street lights located on the following streets in the City of San Diego, California, to-wit:

VOLTAIRE STREET, between Clove Street and Plum Street;

WHITTIER STREET, between Clove Street and Locust Street;

XENOPHON STREET, between Clove Street and Willow Street;

YONGE STREET, between Clove Street and Willow Street;

Edith Lane, for its entire length;

PLUM STREET, between Udal Street and Yonge Street;

WILLOW STREET, between Voltaire Street and Whittier Street;

Such furnishing of electric energy shall be for a period of one year from and including October 15, 1938, to-wit, to and including October 14, 1939.

And said Clerk of said Council is hereby directed to cause to be conspicuously posted along all streets and parts of streets and other public places and rights of way owned or held by said City where any work or improvement described in said Resolution of Intention is to be done or made, notices of the passage of said Resolution of Intention and of the filing of said report, in the manner and in the form required by law, and shall also cause a notice similar in substance to be published by two consecutive insertions in The San Diego Sun, a daily newspaper published and circulated in the City of San Diego, said newspaper being hereby designated by said Council for that purpose.

And said Clerk is hereby further directed to post and publish the said notice, as above provided, at least ten dyas before the date set for the hearing of said protests.

Passed and adopted by the said Council of the said City of San Diego, California, this 9th day of August, 1938, by the following vote, to-wit: YEAS-Councilmen: Crandall, Wansley, Housh, Fish, Stannard, Siebert and Mayor Benbough NAYS-Councilmen: None ABSENT-Councilmen: None

ATTEST: P.J.BENBOUGH Mayor of the City of San Diego, California. J.M.ASHLEY (SEAL) City Clerk of the City of San Diego, California By CLARK M. FOOTE, JR Deputy. I HEREBY CERTIFY that the above and foregoing resolution was passed by the Council of the said City of San Diego, at the time and by the vote, above stated. J.M.ASHLEY

(SEAL)

City Clerk of the City of San Diego, California By CLARK M. FOOTE, JR

Deputy.

RESOLUTION NO. 68007

BE IT RESOLVED by the Council of the City of San Diego, as follows: That the Purchasing Agent of the City of San Diego be, and he is hereby authorized and directed to advertise for sealed proposals or bids for furnishing The City of San Diego with two (2) Motor Patrol Graders and One (1) 2-3-Ton Truck Chassis, in accordance with Notice to Bidders, Specifications, Bidding Instructions and Requirements, on file in the office of the City Clerk bearing Document No. 309367. Approved as to form: H.B.DANIEL.

RESOLUTION NO. 68008

BE IT RESOLVED by the Council of the City of San Diego, as follows:

That the Purchasing Agent of the City of San Diego be, and he is hereby authorized and directed to advertise for sealed proposals or bids for furnishing The City of San Diego with two (2) 45 degree "V" Type 12-cylinder, heavy duty pumping engines, having a capacity of 1250 g.p.m. at 120 pounds net pressure at pump discharge, with a lift not to exceed ten feet, for the San Diego Fire Department, in accordance with Notice to Bidders, Specifications, Bidding Instructions and Requirements on file in the office of the City Clerk bearing Document No. 309387.

Approved as to form: H.B.DANIEL.

RESOLUTION NO. 68009

A RESOLUTION AUTHORIZING THE CITY MANAGER OF THE CITY OF SAN DIEGO, CALIFORNIA, TO FILE AN APPLICATION TO THE CALIFORNIA STATE HIGHWAY COMMISSION FOR A GRANT FROM FEDERAL FUNDS TO BE EXPENDED UNDER THEIR JURISDICTION TO FINANCE THE CONSTRUCTION AND IMPROVEMENT OF A GRADE SEPARATION STRUCTURE ON ASH STREET, BETWEEN INDIA STREET AND HARBOR DRIVE, IN SAID CITY, AND DESIGNATING THE CITY ENGINEER TO FURNISH SUCH INFORMATION AS THE CALIFORNIA HIGHWAY COMMISSION MAY REQUEST.

BE IT RESOLVED by the C ouncil of the City of San Diego, as follows:

Section 1. That the City Manager of the City of San Diego be, and he is hereby authorized to execute and file an application on behalf of the City of San Diego, a municipal corporation in the County of San Diego, State of California, to the California Highway Commission for a grant from Federal Funds to be expended under their jurisdiction to finance the construction of a grade separation structure on Ash Street, in said City, between India Street and Harbor Drive. Section 2. That the City Engineer of the City of San Diego be, and he is hereby authorized and directed to furnish such information as the California State Highway Commission may reasonably request in connection with the application which is herein authorized to be filed. Passed and adopted by the said Council of the said City of San Diego, California, this 9th day of August, 1938, by the following vote, to-wit: YEAS-Councilmen: Crandall, Wansley, Housh, Fish, Stannard, Siebert and Mayor Benbough NAYS-Councilmen: None ABSENT-Councilmen: None ATTEST: P.J.BENBOUGH Mayor of the City of San Diego, California. J.M. ASHLEY City Clerk of the City of San Diego, California (SEAL) By CLARK M. FOOTE, JR Deputy. I HEREBY CERTIFY that the above and foregoing resolution was passed by the Council of the said City of San Diego, at the time and by the vote, above stated. J.M.ASHLEY City Clerk of the City of San Diego, California (SEAL) By CLARK M. FOOTE, JR Deputy. RESOLUTION NO. 68010 BE IT RESOLVED by the Council of the City of San Diego, as follows: That the City Auditor and Comptroller be and he hereby is authorized to make the following transfer of funds in the Water Department, Division of Distribution: \$2,500.00 from Maintenance & Support, Account FA-B-223, Electricity & Power \$2,500.00 to Outlay, Account FA-B-541-3 For purchase of new pump, starter and motor and necessary control at tank, to be installed at City Pumping Station at 1069 Catalina Boulevard. August 8, 1938 Approved as to funds available. G.F.WATERBURY, City Auditor and Comptroller. APPROVED AUG 6 1938 R.W.FLACK, City Manager.

RESOLUTION NO. 68011

BE IT RESOLVED by the Council of the City of San Diego, as follows: That any liability under the bond of Belle Morgan executed by the said Belle Mor-gan and the National Surety Corporation to the City of San Diego, dated July 10, 1937, for any acts of said Belle Morgan in the performance of her duty as Collector, Water Department, Encanto, on and after July 15, 1938 be considered as not covered by the terms of said bond; and that from and after said date of July 15, 1938, said National Surety Corporation as surety, be released from future liability for any act committed by the said Belle Morgan subsequent to said date. Approved as to form by: J.H.MCKINNEY.

R.E.S O L U T I O N NO. 68012

BE IT RESOLVED by the Council of the City of San Diego, as follows: That any liability under the bond of Thomas Steigerwald executed by the said Thomas Steigerwalkd and the National Surety Corporation to The City of San Diego, dated March 10, 1938, for any acts of said Thomas Steigerwald in the performance of his duty as Emergency Assistant Cashier, on and after July 15, 1938, be considered as not covered by the terms of said bond; and that from and after said date of July 15, 1938, said National Surety Corporation as surety, be released from future liability for any act committed by the said Thomas Steigerwald subsequent to said date. Approved as to form by: J.H.McKINNEY.

RESOLUTION NO. 68013

BE IT RESOLVED by the Council of the City of San Diego, as follows: That any liability under the bond of Mary A. Weaver executed by the said Mary A. Weaver and the National Surety Corporation to the City of San Diego, dated September 7,1937 for any acts of said Mary A. Weaver in the performance of her duty as Senior Clerk, Water Department, on and after July 15, 1938, be considered as not covered by the terms of said bond; and that from and after said date of July 15, 1938, said National Surety Corporation as surety, be released from future liability for any act committed by the said Mary A. Weaver subsequent to said date. Approved as to form by: J.H.MCKINNEY.

156

RESOLUTION NO. 68014

BE IT RESOLVED by the Council of the City of San Diego, as follows: That any liability under the bond of Leslie H. Fishell executed by the said Leslie H. Fishell and the National Surety Corporation to the City of San Diego, dated March 2, 1938, for any acts of said Leslie H. Fishell in the performance of his duty as Shut-off and Turn-on Man, Water Department, on and after July 15, 1938, be considered as not covered by the terms of said bond; and that from and after said date of July 15, 1938, said National Surety Corporation as surety, be released from future liability for any act committed by the said Leslie H. Fishell subsequent to said date. Approved as to form by: J.H.MCKINNEY.

R E S O L U T I O N NO. 68015

BE IT RESOLVED by the Council of the City of San Diego, as follows:

That any liability under the bond of Orin Dwight Johnson executed by the said Orin Dwight Johnson and the National Surety Corporation to the City of San Diego, dated March 2, 1938, for any acts of said Orin Dwight Johnson in the performance of his duty as Shut-off and Turn-on Man, on and after July 15, 1938, be considered as not covered by the terms of said bond; and that from and after said date of July 15, 1938 said National Surety Corporation as surety, be released from future liability for any act committed by the said Orin Dwight Johnson subsequent to said date. Approved as to form by: J.H.MCKINNEY.

R E S O L U T I O N NO. 68016 WHEREAS, this Council did on the 2nd day of August, 1938, duly adopt a resolution finding and declaring Fred W. Weber to be the lowest responsible and reliable bidder for the construction of Lockwood Mesa-Torrey Pines Pipeline; said proposed work being otherwise designated as Federal Works Project Docket No. Calif. 1526-F; and

WHEREAS, this Council did in said resolution request the Federal Emergency Administration of Public Works to approve the bid of said Fred W. Weber, and to authorize the City to award the contract for the doing of the work required under said bid to the said Fred W. Weber; and

WHEREAS, said Federal Emergency Administration of Public Works has duly approved and authorized the award of said contract to said Fred W. Weber; NOW, THEREFORE,

BE IT RESOLVED by the Council of the City of San Diego, as follows: That this Council hereby rejects all bids received for doing said work except that next herein mentioned, and hereby awards the contract for the performance of the said work to the lowest responsible and reliable bidder, to-wit: Fred W. Weber, at the prices named in his bid for doing said work, which bid is on file in the office of the City Clerk of The City of San Diego, and bearing Document No. 309279. Approved as to form by: H.B.DANIEL

CERTIFICATE OF AUDITOR AND COMPTROLLER. I HEREBY CERTIFY that the indebtedness and obligation to be incurred by the contract for the Lockwood Mesa-Torrey Pines Pipeline Reconstruction, authorized to be awarded by Resolution No. 68016, passed by the Council of The City of San Diego August 9th, 1938, can be incurred without the violation of any of the provisions of the Charter of The City of San Diego; and I do hereby certify in conformity with the requirements of Section 80 of the Charter of the City of San Diego that sufficient moneys to meet the obligations of said contract are actually in the treasury, or are antici pated to come into the treasury from grant by the Federal Government, to the credit of the appropriation from which the same are to be drawn, and that the said moneys now actually in the treasury, together with the moneys anticipated to come into the treasury, to the credit of said appropriation, are otherwise unencumbered. Dated this 9th day of August, 1938.

G.F.WATERBURY Auditor and Comptroller of the City of San Diego, California. Passed and adopted by the said Council of the said City of San Diego, California this 9th day of August, 1938, by the following vote, to-wit: YEAS-Councilmen: Crandall, Wansley, Housh, Fish, Stannard, Siebert and Mayor Benbough NAYS-Councilmen: None ABSENT-Councilmen: None

> ATTEST: P.J.BENBOUGH Mayor of the City of San Diego, California. J.M.ASHLEY City Clerk of the City of San Diego, California By CLARK M. FOOTE, JR

> City Clerk of the City of San Diego, California

By CLARK M. FOOTE, JR

(SEAL)

Deputy.

Deputy.

157

I HEREBY CERTIFY that the above and foregoing resolution was passed by the Council of the said City of San Diego, at the time and by the vote, above stated. J.M.ASHLEY

(SEAL)

RESOLUTION NO. 68017

BE IT RESOLVED by the Council of the City of San Diego, as follows: That the City Manager be, and he is hereby authorized to enter into a contract with a competent person or persons to act for the City in inspecting, overseeing and checking the construction work to be performed under the contract recently entered into between the City and M.H.Golden for the construction of Police Headquarters, Jail and Court Rooms, and facilities necessary in connection therewith. The compensation to be paid for such services shall be limited to the sum of sums of money appropriated by the Council therefor.

RESOLUTION NO. 68018

BE IT RESOLVED by the Council of the City of San Diego, as follows:

That permission be, and it is hereby granted to Bryan Benson, by Gordon F. Samuel, 4444 Altadena Avenue, to erect a private garage not closer to the property line on Redlands Drive than ten (10) feet on Lot 4, Block E, Redland Gardens.

That the provisions of Setback Ordinance No. 12321, of the Ordinances of the City of San Diego, California, be and they are hereby suspended in so far as they relate to the property mentioned above.

RESOLUTION NO. 68019

BE IT RESOLVED by the Council of the City of San Diego, as follows: That an extension of time, for a period of four months from August 17th, is here-by granted to Mercy Hospital of San Diego, by Nicholas J. Martin, Attorney, to erect and operate a Rest Home for aged and Sanitarium in Zone R-1, on Pueblo Lot 267 and unnumbered Pueblo Lot of approximately ten acres adjoining said Pueblo Lot 267 on the west, in Tecolote Valley.

The original permit for this construction was contained in Resolution No. 67598.

RESOLUTION NO. 68020

BE IT RESOLVED by the Council of the City of San Diego, as follows:

That a Floor Show license, under the provisions of existing ordinances, is hereby granted to Miss Jeanne Standen, 3577 Strandway, to operate at 942 Columbia Street, under the management of I.F.Brown.

RESOLUTION NO. 68021

BE IT RESOLVED by the Council of the City of San Diego, as follows: That the matter of the possible opening and oiling of Lisbon Street, between Imperial Avenue and Jamacha Road, is hereby referred to the City Manager for recommendation.

RESOLUTION NO. 68022

BE IT RESOLVED by the Council of the City of San Diego, as follows: That a majority of the members of the Council are hereby authorized to execute a contract with Fred W. Weber for the construction of the Lockwood Mesa-Torrey Pines Pipeline; said proposed work being otherwise designated as Federal Works Project Docket No. Calif. 1526-F.

BE IT RESOLVED by the Council of the City of San Diego. as follows:

That the request of the United States Navy for a right-of-way and permit for the installation of a 16-inch fresh water main tying in with the City's municipally-owned system at "F" Street and Kettner Boulevard, and following the route indicated in P.W.Drawing No. NAll/N26-6 (13), is hereby granted.

RESOLUTION NO. 68024

BE IT RESOLVED by the Council of the City of San Diego, as follows: That the City Manager is authorized to expend from the Promotional Advertising Fund sufficient money to cover expenses in connection with the visit of General Federico Montes, Chief of Police of Mexico City and his official party, in attendance from August 5th to August 9th at the International Southwest Bistol and Revolver Matches.

RESOLUTION NO. 68025

BE IT RESOLVED by the Council of the City of San Diego, as follows: That the Chief Inspector of the joint City-County Administration Building on the Civic Center Site be, and he is hereby authorized and directed to expend from the Civic Center Completion Construction Fund an amount not to exceed five thousand dollars (\$5,000.00), one-half of which said amount shall be paid by the City of San Diego, and one-half by the County of San Diego, for the purpose only and exclusively of providing an additional Sponsors' Contribution for the WPA Landscaping Project, No. 1238-308, now in progress on the Civic Center Site.

BE IT FURTHER RESOLVED that this resolution shall be null and void and of no force and effect unless and until the Board of Supervisors of the County of San Diego shall have passed and adopted a resolution identical in substance and effect. Presented by: JOHN S. SIEBERT

Approved as to form by: H.B.DANIEL.

Passed and adopted by the said Council of the said City of San Diego, California, this 9th day of August, 1938, by the following vote, to-wit: YEAS-Councilmen: Crandall, Wansley, Housh, Fish, Stannard, Siebert and Mayor Benbough NAYS-Councilmen: None ABSENT-Councilmen: None

ATTEST: P.J.BENBOUGH Mayor of the City of San Diego, California. J.M.ASHLEY (SEAL) City Clerk of the City of San Diego, California By CLARK M. FOOTE, JR Deputy. I HEREBY CERTIFY that the above and foregoing resolution was passed by the Council of the said City of San Diego, at the time and by the vote, above stated. J.M.ASHLEY (SEAL) City Clerk of the City of San Diego, California By CLARK M. FOOTE, JR Deputy. R E S O L UT I O N NO. 68026 PE JE DESOLVED by the Council of the City of San Diego, as follows:

BE IT RESOLVED by the Council of the City of San Diego, as follows: That the Chief Inspector of the joint City-County Administration Building on the Civic Center Site be, and he is hereby authorized and directed to continue to employ, from and after August 15, 1938, a consulting landscape architect to act jointly for the City and the County of San Diego, and assist said Chief Inspector in supervising the Civic Center Landscaping Project now in progress at the Civic Center Site, at a total compensation of not to exceed \$800:00, which compensation shall be paid from the San Diego Civic Center Completion Construction Fund, and one-half of which said compensation shall be paid by the City of San Diego and one-half by the County of San Diego.

BE IT FURTHER RESOLVED that this resolution shall be null and void and of no force and effect unless and until the Board of Supervisors of the County of San Diego shall have passed and adopted a resolution identical in substance and effect. Presented by: JOHN S. SIEBERT

Approved as to form by: H.B.DANIEL

Passed and adopted by the said Council of the said City of San Diego, California, this 9th day of August, 1938, by the following vote, to-wit: YEAS-Councilmen: Crandall, Wansley, Housh, Fish, Stannard, Siebert and Mayor Benbough NAYS-Councilmen: None ABSENT-Councilmen: None

> ATTEST: P.J.BENBOUGH Mayor of the City of San Diego, California

158

J.M.ASHLEY (SEAL) City Clerk of the City of San Diego, California By CLARK M. FOOTE, JR Deputy. I HEREBY CERTIFY that the above and foregoing resolution was passed by the Council of the said City of San Diego, at the time and by the vote, above stated. J.M.ASHLEY (SEAL) City Clerk of the City of San Diego, California By CLARK M. FOOTE, JR Deputy. I HEREBY CERTIFY that the above and foregoing is a full, true and correct copy of Resolutions Nos. 68000, 68001, 68002, 68003, 68004, 68005, 68006, 68007, 68008, 68009, 68010, 68011, 68012, 68013, 68014, 68015, 68016, 68017, 68018, 68019, 68020, 68021, 68022, 68023, 68024, 68025 and 68026 of the Resolutions of the City of San Diego, California, as passed and adopted by the Council of said City on the 9th day of August, 1938. J.M.ASHLEY City Clerk of the City of San Diego, California Helen m. Willig Deputy. By

С

BE IT RESOLVED by the Council of the City of San Diego, as follows: That the protests against the paving of the Alley in Block "A" Sterlingworth, under Resolution of Intention No. 67894, filed under Document Nos. 309447, 309448 and 309466, representing 12.35% of the total frontage on the alley, be and said protests are hereby denied.

> R E S O L U T I O N NO. 68028 SUNSET CLIFFS LIGHTING DISTRICT NO. 1.

BE IT RESOLVED by the Council of the City of San Diego, as follows: That the proposed assessment of the total amount of the costs and expenses of the work or improvement of furnishing electric current for the lighting of POINT LOMA AVENUE, ADAIR STREET, TIVOLI STREET, GRANGER STREET, OSPREY STREET, ALHAMBRA STREET, TERRACE STREET, VALENCIA DRIVE, LA PALOMA STREET, VARONA STREET, SANTA BARBARA STREET, NOVARA STREET, EBERS STREET, FROUDE STREET, GUIZOT STREET, CORNISH DRIVE, TRIESTE DRIVE, ALEXANDRIA DRIVE, MOANA DRIVE, TARENTO DRIVE, SAVOY STREET, CATALINA BOULEVARD, SORRENTO DRIVE, BARCELONA DRIVE, CALAVERAS DRIVE, PIEDMONT DRIVE, HILL STREET, MARSEILLES STREET, MONACO STREET, BRINDISI STREET, ALGECIRAS STREET, CARMELO STREET, CASITA STREET, LADERA STREET, SUNSET CLIFFS BOULE-VARD, CORDOVA STREET and DEVONSHIRE DRIVE, within the limits and as particularly described in Resolution of Intention No. 67809, adopted by said Council July 5, 1938, made and filed with the Clerk of said Council by the City Engineer of said City of San Diego, and which said proposed assessment is contained in the document entitled, "Engineer's Report and Assessment for Sunset Cliffs Eighting District No. 1," filed in the office of said City Clerk July 12, 1938, be, and the same is hereby confirmed.

BE IT FURTHER RESOLVED that the report of said City Engineer, heretofore made and filed with the Clerk of said Council, being contained in said document hereinabove referred to, be, and the same is hereby adopted as a whole.

RESOLUTION NO. 68029

BE IT RESOLVED by the Council of the City of San Diego, as follows: That the City Attorney is hereby directed to appear before the State Railway Commission in opposition to any curtailment of service by the San Diego Electric Railway Company, and to assemble and present to said Commission such facts bearing on this matter as may be made available to him.

RESOLUTION NO. 68030

WHEREAS, pursuant to the due and proper publication of notice inviting bids for furnishing and installing complete the vault doors in the San Diego City and County Administration Building, Civic Center, San Diego, California, two (2) sealed bids were filed in the office of the City Clerk prior to ten o'clock A.M., August 9, 1938, as required by said notice; and

WHEREAS, at the hour of ten o'clock A.M. on said day the City Council covened in regular meeting, and said bids were opened and publicly read, to-wit: The bids of The Mosler Safe Company and Herring-Hall-Marvin Safe Co., and were thereupon referred to the Building Committee of the City and County, the Architects in charge of the project, and to the City Attorney and District Attorney for checking and recommendation; and

WHEREAS, at the hour of eleven o'clock A.M. of said day the Board of Supervisors convened in adjourned regular meeting, and the action of said City Council of opening, read ing and referring said bids was duly concurred in, ratified and approved; NOW, THEREFORE, BE IT RESOLVED by the Council of the City of San Diego, as follows:

That the bid submitted by Herring-Hall-Marvin Safe Co., for furnishing and installing complete the vault doors in the San Diego City and County Administration Building, Civic Center, San Diego, California, filed with the City Clerk, and bearing Document No. 309402, be, and the same is hereby declared the lowest bid received, and that the said Herring-Hall-Marvin Safe Co. is the lowest, responsible and reliable bidder.

BE IT FURTHER RESOLVED that this Council hereby rejects all bids received for doing said work, except that next herein mentioned, and hereby awards the contract for the performance of the said work to the lowest, responsible and reliable bidder, to-wit: Herring-Hall-Marvin Safe Co., at the price named in his bid for doing said work, which bid is on file in the office of the City Clerk of the City of San Diego, and bears Document No. 309402, and which price is as follows: Seven thousand eight hundred twenty-five dollars (\$7,825.00).

BE IT FURTHER RESOLVED, that a majority of the members of this Council be, and they are hereby authorized to execute for and on behalf of the City of San Diego the contract with the said Herring-Hall-Marvin Safe Co. for the doing of said work, upon the execution by the said Herring-Hall-Marvin Safe Co. of said contract, and upon the execution, delivery, filing and approval of the bonds required thereunder, duplicate originals of which said contract are on file in the office of the City Clerk of the City of San Diego and in the office of the Board of Supervisors of the County of San Diego. BE IT FURTHER RESOLVED, that this resolution shall be null and void, and of no force and effect, unless and until the Board of Supervisors of the County of San Diego shall have passed and adopted a resolution identical in substance and effect. Approved as to form by: H.B.DANIEL CERTIFICATE OF AUDITOR AND COMPTROLLER. I HEREBY CERTIFY that the money required for the appropriation made and/or indebtedness and/or obligation incurred by reason of the provisions of the foregoing Resolution is in the Treasury, and that it is otherwise unencum bered. DatedAugust 16, 1938. G.F.WATERBURY Auditor and Comptroller of the City of San Diego, California. Passed and adopted by the said Council of the said City of San Diego, California, this 16th day of August, 1938, by the following vote, to-wit: YEAS-Councilmen: Crandall, Wansley, Housh, Fish, Stannard, Siebert and Mayor Benbough NAYS-Councilmen: None ABSENT-Councilmen: None ATTEST: P.J.BENBOUGH Mayor of the City of San Diego, California. J.M.ASHLEY (SEAL) City Clerk of the City of San Diego, California By CLARK M. FOOTE JR. Deputy. I HEREBY CERTIFY that the above and foregoing resolution was passed by the Council of the said City of San Diego, at the time and by the vote, above stated. J.M.ASHLEY City Clerk of the City of San Diego, California (SEAL) By CLARK M. FOOTE, JR Deputy.

159

WHEREAS, pursuant to the due and proper publication of notice inviting bids for furnishing and installing complete the electrical fixtures in the San Diego City and County Administration Building, Civic Center, San Diego, California, four (4) sealed bids were filed in the office of the City Clerk prior to ten o'clock A.M., August 9, 1938, as required by said notice; and

WHEREAS, at the hour of ten o'clock A.M. on said day the City Council, convened in regular meeting, and said bids were opened and publicly read, to-wit: The bids of Beranek & Erwin, The Capitol Electric Company, San Diego Electric Shop and M.J.Fielding, doing business as Fielding Electric; and were thereupon referred to the Building Committee of the City and County, the Architects in charge of the project, and to the City Attorney and District Attorney for checking and recommendation; and

WHEREAS, at the hour of eleven o'clock A.M. on said day the Board of Supervisors convened in adjourned regular meeting, and the action of said City Council of opening, read ing and referring said bids was duly concurred in, ratified and approved; NOW, THEREFORE, BE IT RESOLVED by the Council of the City of San Diego, as follows:

That the bid submitted by M.J.Fielding, doing business as Fielding Electric, for furnishing and installing complete the electrical fixtures in the San Diego City and County Administration Building, Civic Center, San Diego, California, filed with the City Clerk, and bearing Document No. 309401, be, and the same is hereby declared the lowest bid received, and that the said M.J.Fielding is the lowest, responsible and reliable bidder.

BE IT FURTHER RESOLVED, that this Council hereby rejects all bids received for doing said work, except that next herein mentioned, and hereby awards the contract for the performance of the said work to the lowest, responsible and reliable bidder, to-wit: M.J. Fielding, doing business as Fielding Electric, at the price named in his bid for doing said work, which bid is on file in the office of the City Clerk of the City of San Diego, and bears Document No. 309401, and which price is as follows: Fourteen thousand six hundred ninety-seven dollars (\$14,697.00).

BE IT FURTHER RESOLVED that a majority of the members of this Council be, and they are hereby authorized to execute for and on behalf of the City of San Diego the contract with the said M.J.Fielding for the doing of said work, upon the execution by the said M.J. Fielding of said contract, and upon the execution, delivery, filing and approval of the bonds required thereunder, duplicate originals of which said contract are on file in the office of the City Clerk of the City of San Diego, and in the office of the Board of Supervisors of the County of San Diego.

BE IT FURTHER RESOLVED that this resolution shall be null and void, and of no force and effect, unless and until the Board of Supervisors of the County of San Diego shall have passed and adopted a resolution identical in substance and effect. Approved as to form by: H.B.DANIEL.

CERTIFICATE OF AUDITOR AND COMPTROLLER. I HEREBY CERTIFY that the money required for the appropriation made and/or indebtedness and/or obligation incurred by reason of the provisions of the foregoing Resolution is in the Treasury, and that it is otherwise unencumbered. Dated August 16, 1938.

G.F.WATERBURY

Auditor and Comptroller of the City of San Diego, California. Passed and adopted by the said Council of the said City of San Diego, California, this 16th day of August, 1938, by the following vote, to-wit: YEAS-Councilmen: Crandall, Wansley, Housh, Fish, Stannard, Siebert and Mayor Benbough NAYS-Councilmen: None ABSENT-Councilmen: None

ATTEST: P.J.BENBOUGH

Mayor of the City of San Diego; California

J.M.ASHLEY City Clerk of the City of San Diego, California

By CLARK M. FOOTE, JR

(SEAL)

Deputy. I HEREBY CERTIFY that the above and foregoing resolution was passed by the Council of the said City of San Diego, at the time and by the vote, above stated.

(SEAL)

J.M.ASHLEY City Clerk of the City of San Diego, California

By CLARK M. FOOTE, JR

Deputy.

RESOLUTION NO. 68032

WHEREAS, pursuant to the due and proper publication of notice inviting bids for furnishing and installing complete the burglar alarm systems in the San Diego City and County Administration Building, Civic Center, San Diego, California, one (1) sealed bid was filed in the office of the City Clerk prior to ten o'clock A.M., August 9, 1938, as required by said notice; and

WHEREAS, at the hour of ten o'clock A.M. on said day the City Council convened in regular meeting, and said bid was opened and publicly read, to-wit: The bid of U.B.McClintock Company; and was thereupon referred to the Building Committee of the City and County, the Architects in charge of the project, and to the City Attorney and District Attorney for checking and recommendation; and WHEREAS, at the hour of eleven o'clock A.M. on said day the Board of Supervisors convened in adjourned regular meeting, and the action of said City Council of opening, read # ing and referring said bid was duly concurred in, ratified and approved; NOW, THEREFORE,

BE IT RESOLVED by the Council of the City of San Diego, as follows:

That the bid submitted by O.B. McClintock Company for furnishing and installing complete the burglar alarm systems in the San Diego City and County Administration Building, Civic Center, San Diego, California, filed with the City Clerk and bearing Document No. 309404, be, and the same is hereby declared the lowest bid received, and that the said 0.B.

McClintock Company is the lowest, responsible and reliable bidder. BE IT FURTHER RESOLVED, that this Council hereby awards the contract for the per-formance of the said work to the lowest, responsible and reliable bidder, to-wit: O.B.Mc-Clintock Company, at the price named in his bid for doing said work, which bid is on file in the office of the City Clerk of the City of San Diego, and bears Document No. 309404, and which price is as follows: Three Thousand and Seventy Dollars (\$3,070.00).

BE IT FURTHER RESOLVED, that a majority of the members of this Council be, and they are hereby authorized to execute for and on behalf of the City of San Diego the contract with the said O.B.McClintock Company for the doing of said work, upon the execution by the said O.B.McClintock Company of said contract, and upon the execution; delivery; filing and approval of the bonds required thereunder, duplicate originals of which said contract are on file in the office of the City Clerk of the City of San Diego and in the office of the Board of Supervisors of the County of San Diego.

BE IT FURTHER RESOLVED, that this resolution shall be null and void, and of no force and effect, unless and until the Board of Supervisors of the County of San Diego shall have passed and adopted a resolution identical in substance and effect. Approved as to form by: H.B.DANIEL

CERTIFICATE OF AUDITOR AND COMPTROLLER. I HEREBY CERTIFY that the money required for the appropriation made and/or indebtedness and/or obligation incurred by reason of the provisions of the foregoing resolution is in the Treasury, and that it is otherwise unencum bered. Dated August 16, 1938. G.F.WATERBURY Auditor and Comptroller of the City of San Diego, California. Passed and adopted by the said Council of the said City of San Diego, California, this 16th day of August, 1938, by the followinb vote, to-wit: YEAS-Councilmen: Crandall, Wansley, Housh, Fish, Stannard, Siebert and Mayor Benbough NAYS-Councilmen: None ABSENT-Councilmen: None ATTEST: P.J.BENBOUGH Mayor of the City of San Diego, California J.M.ASHLEY (SEAL) City Clerk of the City of San Diego, California By CLARK M. FOOTE, JR Deputy. I HEREBY CERTIFY that the above and foregoing resolution was passed by the Council of the said City of San Diego, at the time and by the vote, above stated. J.M.ASHLEY (SEAL) City Clerk of the City of San Diego, California. By CLARK M. FOOTE, JR Deputy. RESOLUTION NO. 68033 APPOINTING TIME AND PLACE FOR HEARING PROTESTS, AND DIRECTING CLERK TO GIVE NOTICE OF SAID HEARING. PACIFIC HIGHWAY LIGHTING DISTRICT NO. 1. WHEREAS, the City Engineer of the City of San Diego, California, having made and filed on the 12th day of August, 1938, with the Clerk of the Council of said City of San Diego, a report, in writing, as required by Resolution of Intention No. 67980, adopted by said Council on the 2nd day of August, 1938, and on file in the office of the City Clerk of said City, and said Clerk having presented the said report to said Council for consideration, and said report appearing in all particulars to be in the form and substance required by law, NOW, THEREFORE, BE IT RESOLVED by the Council of the City of San Diego, as follows: That Tuesday, the 13th day of September, 1938, at 10:00 o'clock in the fore noon of said day, and the Council Chamber on the second floor of the City Hall, situate on the southwest corner of Fifth Avenue and G Street, in said City of San Diego, be, and the same hereby are, appointed as the time and place for hearing protests in relation to the following proposed improvement, to-wit: The furnishing of electric current for the lighting of the ornamental street lights located on the following streets, in the City of San Diego, California, to-wit: PACIFIC HIGHWAY, between the northerly line of Broadway and a line parallel to and distant 25.00 feet northwesterly from the northeasterly prolongation of the northwesterly line of Barnett Avenue; SUBWAY STREET, between the northeasterly line of Pacific Highway and a line parallel to and distant 50.00 feet northeasterly from the northeasterly line of Pacific Highway Such furnishing of electric energy shall be for a period of one year from and including November 5, 1938, to-wit, to and including November 4, 1939. And said Clerk of said Council is hereby directed to cause to be conspicuously posted along all streets and parts of streets and other public places and rights of way owned or held by said City where any work or improvement described in said Resolution of Intention is to be done or made, notices of the passage of said Resolution of Intention and of the filing of said report, in the manner and in the form required by law, and shall also cause a notice similar in substance to be published by two consecutive insertions in The San Diego Sun, a daily newspaper published and circulated in the City of San Diego, said newspaper being hereby designated by said Council for that purpose. And said Clerk is hereby further directed to post and publish the said notice, as above provided, at least ten days before the date set for the hearing of said protests. Passed and adopted by the said Council of the said City of San Diego, California, this 16th day of August, 1938, by the following vote, to-wit: YEAS-Councilmen: Crandall, Wansley, Housh, Fish, Stannard, Siebert and Mayor Benbough NAYS-Councilmen: None ABSENT-Councilmen: None ATTEST: P.J.BENBOUGH Mayor of the City of San Diego, California. J.M.ASHLEY (SEAL) City Clerk of the City of San Diego, California By CLARK M. FOOTE, JR

161

Deputy. I HEREBY CERTIFY that the above and foregoing resolution was passed by the Council of the said City of San Diego, at the time and by the vote, above stated. J.M.ASHLEY City Clerk of the City of San Diego, California (SEAL) By CLARK M. FOOTE, JR Deputy.

RESOLUTION ORDERING WORK NO. 68034

ALLEY IN BLOCK 8, CITY HEIGHTS ANNEX NO. 2.

RESOLVED, by the Council of the City of San Diego, California, that the public interest and convenience require the work hereinafter described to be done, and therefore the said Council hereby orders the following work to be done and improvement to be made in said City, to-wit:

All the street work and improvement described in Resolution of Intention No. 67855, adopted by the Council on July 12, 1938, and on file in the office of the City Clerk of said City for the grading, paving and otherwise improving of the ALLEY IN BLOCK 8, CITY HEIGHTS ANNEX NO. 2, in the City of San Diego, California, within the limits and as particularly described in said Resolution of Intention.

For a particular description of the work reference is hereby made to said Resolution of Intention.

The costs and expenses of said work and improvement are to be assessed upon the district which is more particularly described in said Resolution of Intention.

The said Council determined that serial bonds extending over a period ending nine years from the second day of January next succeeding the fifteenth day of the next October following their date, bearing interest at the rate of six per cent per annum, shall be issued to represent assessments of twenty-five dollars or more for the expenses of said work and improvement, as provided by the Improvement Act of 1911, and amendments thereto.

For further particulars, reference is hereby made to said Resolution of Intention, The City Clerk of said City is hereby directed to post conspicuously for five (5) days, on or near the Council chamber door of the said Council, in the manner and form required by law, a notice, with specifications, together with a copy of the prevailing wage adopted by Resolution No. 67686, adopted on the 7th day of June, 1938, all of which is more particularly set forth in the Resolution of Intention, inviting sealed proposals or bids for doing the work ordered; and said Clerk is hereby directed to publish twice in the San Diego Sun a daily newspaper published and circulated in said City, and hereby designated for that purpose by said Council a notice inviting such proposals for doing the said work, and referring to the specifications and prevailing wage schedule posted or on file. Passed and adopted by the said Council of the said City of San Diego, California, this 16th day of August, 1938, by the following vote, to-wit; YEAS-Councilmen: Crandall, Wansley, Housh, Fish, Stannard, Siebert and Mayor Benbough NAYS-Councilmen: None ABSENT-Councilmen: None ATTEST: P.J.BENBOUGH Mayor of the City of San Diego, California. J.M.ASHLEY City Clerk of the City of San Diego, California (SEAL) By CLARK M. FOOTET, JR Deputy. I HEREBY CERTIFY that the above and foregoing resolution was passed by the Council of the said City of San Diego, at the time and by the vote, above stated. J.M.ASHLEY City Clerk of the City of San Diego, California (SEAL) By CLARK M. FOOTE, JR Deputy. RESOLUTION NO. 68035 RESOLUTION DIRECTING THE ASSESSMENT TO BE MADE AND SIGNED BY THE CITY ENGINEER - ALLEY IN BLOCK 8, CITY HEIGHTS ANNEX NO. 2. WHEREAS, the Council of the City of San Diego, did on the 12th day of July, 1938, pass Resolution of Intention No. 67855, ordering certain work and improvements to be made in pursuance of proceedings taken under the "Improvement Act of 1911" and which are described in said Resolution of Intention, reference to said Resolution being hereby expressly made for further particulars; and WHEREAS, said Council desires that the assessment hereafter to be made in the proceeding shall be made and signed by the City Engineer; NOW, THEREFORE, BE IT RESOLVED by the Council of the City of San Diego, as follows: That the assessment hereafter to be made, covering cost and expenses of the work to be done and improvement to be made, as described in said Resolution of Intention No. 67855, shall be made and signed by the City Engineer instead of by the Superintendent of Streets of said City. Passed and adopted by the said Council of the said City of San Diego, California, this 16th day of August, 1938, by the following vote, to-wit: YEAS-Councilmen: Crandall, Wansley, Housh, Fish, Stannard, Siebert and Mayor Benbough NAYS-Councilmen: None ABSENT-Councilmen: None ATTEST: P.J.BENBOUGH Mayor of the City of San Diego, California J.M.ASHLEY (SEAL) City Clerk of the City of San Diego, California By CLARK M. FOOTE, JR Deputy. I HEREBY CERTIFY that the above and for egoing resolution was passed by the Council of the said City of San Diego, at the time and by the vote, above stated. J.M.ASHLEY City Clerk of the City of San Diego, California (SEAL) By CLARK M. FOOTE, JR Deputy. RESOLUTION NO. 68036 RESOLUTION DIRECTING THE WORK TO BE DONE UNDER THE DIRECTION OF THE CITY ENGINEER - ALLEY IN BLOCK 8, CITY HEIGHTS ANNEX NO. 2. WHEREAS, the Council of the City of San Diego did, on the 12th day of July, 1938, pass its Resolution of Intention No. 67855 to order certain work to be done and improvement to be made in the ALLEY IN BLOCK 8, CITY HEIGHTS ANNEX NO. 2, which Resolution of Intention is hereby expressly referred to for further particulars, and said Council did thereafter on the 16th day of August, 1938, duly pass its Resolution Ordering Work No. 68034, ordering said work to be done and said improvement to be made in said Alley in Block 8, City Heights Annex No. 2, which said Resolution Ordering Work is also hereby referred to for further particulars; and WHEREAS, said Council desires that said work be done under the direction of the City Engineer of said City; NOW, THEREFORE, BE IT RESOLVED, By the Council of the City of San Diego, as follows: That said Council does hereby direct that the aforesaid work shall be done under the direction of the City Engineer of said City, and the materials used shall comply with said specifications and be to the satisfaction of said City Engineer, instead of the Superintendent of Streets of said City. Passed and adopted by the said Council of the said City of San Diego, California, this 16th day of August, 1938, by the following vote, to-wit: YEAS-Councilmen: Crandall, Wansley, Housh, Fish, Stannard, Siebert and Mayor Benbough NAYS-Councilmen: None ABSENT-Councilmen: None ATTEST: P.J.BENBOUGH Mayor of the City of San Diego; California J.M.ASHLEY (SEAL) City Clerk of the City of San Diego, California By CLARK M. FOOTE, JR Deputy. I HEREBY CERTIFY that the above and foregoing resolution was passed by the Council of the said City of San Diego, at the time and by the vote, above stated. J.M.ASHLEY City Clerk of the City of San Diego, California. (SEAL) By CLARK M. FOOTE, JR Deputy.

162

RESOLUTION OF WWARD NO. 68037

UNIVERSITY AVENUE LIGHTING DISTRICT NO.3.

RESOLVED, that the Council of the City of San Diego, California, having in open session on the 9th day of August, 1938, opened, examined and publicly declared all sealed proposals or bids offered for doing the following work, to-wit:

The furnishing of electric current for the lighting of the ornamental street lights located on the following streets, in the City of San Diego, California, to-wit: UNIVERSITY AVENUE, between Boundary Street and Euclid Avenue;

34TH STREET, between the westerly prolongation of the north line of University Avenue and the westerly prolongation of the south line of Lot 4, Block 192, Amended Map of City Heights; and

43RD STREET, between the south line of University Avenue and a line parallel to and distant 150 feet south of the south line of University Avenue.

Such furnishing of electric current shall be for a period of one year from and including August 7, 1938, to-wit, to and including August 6, 1939.

All of said work shall be done strictly in accordance with the plans and specifications contained in the report of the City Engineer of said City, being document entitled, "Engineer's Report and Assessment for University Avenue Lighting District No.3," filed May 27. 1938 in the office of the City Clerk of said City.

Said Council hereby rejects all of said proposals or bids, except the next herein mentioned, and hereby awards the contract for said work to the lowest responsible bidder, to-wit: To: SAN DIEGO CONSOLIDATED GAS & ELECTRIC COMPANY, at the prices specified in its bid for said work, on file in the office of the Clerk of said City of San Diego, to-wit: TWO THOUSAND THREE HUNDRED EIGHTY AND 80/100 DOLLARS (\$2,380.80).

And said Council does hereby require and fix the sum of FIVE HUNDRED NINETY-SIX DOLLARS (\$596.00) as the penal sum of the undertaking to be given for the faithful performance of the contract for the doing of said work.

The Clerk of said City of San Diego is hereby directed to serve written notice upon the said SAN DIEGO CONSOLIDATED GAS & ELECTRIC COMPANY, the bidder depositing the said lowest responsible bid, that the contract has been awarded to said bidder, for the doing of said work.

AND BE IT FURTHER RESOLVED, that a majority of the members of the Council of said City of San Diego be, and they are, authorized and directed to enter into said contract with said SAN DIEGO CONSOLIDATED GAS & ELECTRIC COMPANY on behalf of said City of San Diego

Passed and adopted by the said Council of the said City of San Diego, California. this 16th day of August, 1938, by the following vote, to-wit: YEAS-Councilmen: Crandall, Wansley, Housh, Fish, Stannard, Siebert and Mayor Benbough NAYS-Councilmen: None ABSENT-Councilmen: None

ATTEST: P.J.BENBOUGH

Mayor of the City of San Diego, California. J.M.ASHLEY

(SEAL)

City Clerk of the City of San Diego, California By CLARK M. FOOTE, JR

Deputy.

I HEREBY CERTIFY that the above and foregoing resolution was passed by the Council of the said City of San Djego, at the time and by the vote, above stated. J.M.ASHLEY

(SEAL)

City Clerk of the City of San Diego, California By CLARK M. FOOTE, JR

Deputy.

RESOLUTION OF INTENTION NO. 68038

LOGAN AVENUE LIGHTING DISTRICT NUMBER ONE. RESOLVED, that it is the intention of the Council of the City of San Diego, Cali-fornia, pursuant to the provisions of the "Lighting District Ordinance of 1938", to order the following work to be done and improvements to be made in said City, to-wit: The furnishing of electric current for the lighting of the ornamental street lights located on the following streets in the City of San Diego, California, to-wit: LOGAN AVENUE between the northwesterly line of Evans Street and the easterly line of 26th Street: 26TH STREET between the westerly prolongation of the southerly line of Marcy Avenue and the northerly line of National Avenue. Such furnishing of electric current shall be for a period of one year from and in cluding November 16, 1938, to-wit, to and including November 15, 1939. Said work of improvement shall be done in all respects according to, at the places shown by, and of the materials provided for, in the plans and specifications therefor to be hereafter prepared by the City Engineer of said City, and furnished to this Council, as hereinafter set forth. That the exterior boundaries of the district in said City of San Diego to be benefited by said improvement, and to be assessed to pay the costs and expenses thereof, and to be known as the assessment district, are hereby specified as follows, to-wit: Beginning at a point on the northwesterly line of Evans Street distant 140 feet southwesterly from the southwesterly line of Logan Avenue; thence southeasterly along a line parallel to and distant 140 feet southwesterly from the southwesterly line of Logan Avenue to the westerly line of 26th Street; thence southerly in a direct line to the most northerly corner of Lot 24, Block 144, San Diego Land and Town Company's Addition; thence southwesterly along the northwesterly line of said Lot 24, to the most westerly corner thereof; thence southeasterly and easterly along the northeasterly and northerly lines of National Avenue to a point distant 25 feet easterly from the easterly line of 26th Street; thence northerly along a line parallel to and distant 25 feet easterly from the easterly line of 26th Street to the southerly line of Marcy Avenue; thence northeasterly in a direct line to the most easterly corner of Lot 13, Block 174, San Diego Land and Town Company's Addition; thence northwesterly along a line parallel to and distant 140 feet northeasterly from the northeasterly line of Logan Avenue to the northwesterly line of Evans Street; thence southwesterly along the northwesterly line of Evans Street to the point or place of beginning; excepting therefrom all public streets, avenues, roads, alleys and highways. Said Council does hereby order that the entire amount of the costs and expenses of said improvement shall be assessed upon the district above described. That the proposed improvement is hereby referred to the City Engineer of said City, and said City Engineer is hereby directed to make and file, with the Clerk of said Council, a report, in writing, presenting the following: 1. Plans and specifications for the work required in order to make said improve-

ments;

2. An estimate of the cost of said improvement and of the incidental expenses in connection therewith;

3. A diagram showing the district referred to, and also the boundaries and dimensions of the respective subdivisions of the land within said district, each of which subdivisions shall be given a separate number in red ink upon said diagram.

4. A proposed assessment of the total amount of the costs and expenses of the proposed improvement upon the several subdivisions of land in said district in proportion to the estimated benefits to be received by such subdivisions, respectively, from said improvement. Said assessment shall refer to such subdivisions upon said diagram by the respective red ink numbers thereof, and shall show the names of the owners, if known, otherwise designating them as unknown. No mistake in the name of the owner of any parcel of land shall affect the validity of the assessment thereon.

5. BE IT FURTHER RESOLVED, that this Council by virtue of authority vested in it by provisions of "Lighting District Ordinance of 1938" does hereby determine to exercise the right, to the exclusion of all other bidders, to acquire in the name of the City of San Diego, California, at the sale for any delinquency arising from the non-payment of any assessment which shall be made and levied in these proceedings, any lien which shall accrue, or any property which is required to be sold, under the provisions of said ordinance appertaining to said proceedings, for the non-payment of any such assessment or any delinquency incurred by the non-payment thereof.

6. That the Auditor and Comptroller of the City of San Diego, California, be, and he is hereby designated for the purpose and is hereby directed to attend at any sale of property to be made for any deqlinquency of any assessment to be made and levied in this proceeding and at such sale he is hereby empowered to bid in and acquire, in the name of the City of San Diego, California, to the exclusion of other bidders, all liens and delinquent property at such delinquent sales.

This proceeding shall be designated as Logan Avenue Lighting District Number One. Passed and adopted by the said Council of the said City of San Diego, California, this 16th day of August, 1938, by the following vote, to-wit:

YEAS-Councilmen: Crandall, Wansley, Housh, Fish, Stannard, Siebert and Mayor Benbough NAYS-Councilmen: None

ABSENT-Councilmen: None

ATTEST: P.J.BENBOUGH

Mayor of the City of San Diego, California. J.M.ASHLEY

(SEAL)

City Clerk of the City of San Diego, ^California By CLARK M. FOOTE, JR

Deputy.

I HEREBY CERTIFY that the above and foregoing resolution was passed by the Council of the said City of San Diego, at the time and by the vote, above stated. J.M.ASHLEY

(SEAL)

City Clerk of the City of San Diego, California By CLARK M. FOOTE, JR

Deputy.

RESOLUTION OF INTENTION NO. 68039 ALBERT STREET

BE IT RESOLVED by the Council of the City of San Diego, that the public interest and convenience of said City require the closing up of a portion of the street hereinafter mentioned; and

BE IT FURTHER RESOLVED, that it is the intention of said Council to order the closing of ALBERT STREET, for its full width, between the north line of Myrtle Avenue and the easterly prolongation of the south line of the Alley in Block 232, University Heights, in the City of San Diego, California.

That it is not deemed necessary that any land be taken therefor.

That the exterior boundaries of the district of lands in said City to be affected by said work and improvement, and to be assessed to pay the damages, costs and expenses thereof, are described as follows:

Beginning at a point on the north line of Myrtle Avenue, distant 50 feet west from the west line of Albert Street; thence northerly, parallel to the west line of Albert Street to the south line of the Alley in Block 232, University Heights; thence easterly along the south line of said alley and along the easterly prolongation of said line to a point distant 50 feet east from the east line of Albert Street; thence southerly, parallel to the east line of Albert Street to the north line of Myrtle Avenue; thence westerly along the north line of Myrtle Avenue to the point of beginning; excepting therefrom all public streets, roads, alleys, avenues and highways.

streets, roads, alleys, avenues and highways. That THE SAN DIEGO SUN, a daily newspaper published and circulated, and of general circulation in the said City of San Diego, be, and it is hereby designated as the newspaper in which the Director of Public Works of said City shall cause to be published, in the manner and form required by law, notice of the passage of this Resolution of Intention, and the said Director of Public Works is herebydirected to cause notices of the passage of this resolution to be posted in the manner and form required by law, and to cause a notice similar in substance to be published in said newspaper for a period of ten days in the manner required by law. Passed and adopted by the said Council of the said City of San Diego, California, this 16th day of August, 1938, by the following vote, to-wit: YEAS-Councilmen: Crandall, Wansley, Housh, Fish, Stannard, Siebert and Mayor Benbough NAYS-Councilmen: None ABSENT-Councilmen: None ATTEST: P.J.BENBOUGH Mayor of the City of San Diego, California. J.M.ASHLEY City Clerk of the City of San Diego, California (SEAL) By CLARK M. FOOTE, JR Deputy. I HEREBY CERTIFY that the above and foregoing resolution was passed by the Council of the said City of San Diego, at the time and by the vote, above stated. J.M.ASHLEY City Clerk of the City of San Diego, California (SEAL) By CLARK M. FOOTE, JR Deputy. RESOLUTION NO. 68040 DIRECTING NOTICE INVITING SEALED PROPOSALS. ADAMS AVENUE LIGHTING DISTRICT NO. 1. BE IT RESOLVED by the Council of the City of San Diego, California, as follows: That the City Clerk of the City of San Diego, California, be, and he hereby is, directed to publish for two days, in the newspaper hereinafter designated, in the manner and form required by law, notice inviting sealed proposals or bids for doing all of the following work, to wit:

164

The furnishing of electric current for the lighting of the ornamental street lights located on ADAMS AVENUE, between Boundary Street and 36th Street, in the City of San Diego, California; such furnishing of electric current shall be for a period of one year from and including August 28, 1938, to-wit, to and including August 27, 1939. All of said work shall be done strictly in accordance with the plans and specifications contained in the report of the City Engineer of said City, being document entitled, "Engineer's Report and Assessment for Adams Avenue Lighting District No. 1," filed July 1, 1938 in the office of the City Clerk of said City. That The San Diego Sun, a daily newspaper, published and circulated and of general circulation in said City of San Diego, is hereby designated as the newspaper in which said notice inviting sealed proposals for doing the said work, shall be published, in the manner and form, and by the persons required by law. Passed and adopted by the said Council of the said City of San Diego, California. this 16th day of August, 1938, by the following vote, to-wit: YEAS-Councilmen: Crandall, Wansley, Housh, Fish, Stannard, Siebert and Mayor Benbough NAYS-Councilmen: None ABSENT-Councilmen: None ATTEST: P.J.BENBOUGH Mayor of the City of San Diego, California J.M.ASHLEY (SEAL) City Clerk of the City of San Diego, California By CLARK M. FOOTE, JR Deputy. I HEREBY CERTIFY that the above and foregoing resolution was passed by the Council of the said City of San Diego, at the time and by the vote above stated.

J.M.ASHLEY

City Clerk of the City of San Diego, California

By CLARK M. BOOTE, JR

Deputy.

165

(SEAL)

RESOLUTION NO. 68041

BE IT RESOLVED by the Council of the City of San Diego, as follows: That the plans, drawings, typical cross-sections, profiles and specifications for the grading, paving and otherwise improving of DWIGHT STREET, in said City, between the southerly prolongation of the east line of the Alley in Block 85, Amended Map of City Heights and the west line of Cherokee Avenue, as prepared by the City Engineer of the City of San Diego and filed in the office of the City Clerk of said City on July 25, 1938, under Document No. 309140, be, and the same are hereby approved and adopted as the official plans, drawings, typical cross-sections, profiles and specifications for said work and improvement.

BE IT FURTHER RESOLVED, that that certain Plat No. 1716, showing the exterior boundaries of the district to be included in the assessment for the work and improvement upon the said street hereinabove mentioned, be, and the same is hereby approved; and the City Clerk of said City is hereby directed to file said plat in the office of the City Engineer of said City.

RESOLUTION OF INTENTION NO. 68042 DWIGHT STREET

RESOLVED that it is the intention of the Council of the City of San Diego, California, to order the following work to be done and improvement to be made in said City, to-wit:

That portions of DWIGHT STREET, in said City, between the southerly prolongation of the east line of the Alley in Block 85, Amended Map of City Heights and the west line of Cherokee Avenue, be graded, and the subgrade prepared and paved with a two inch asphalt wearing surface laid upon a four inch asphaltic base; and that cement concrete curb be constructed therein.

All of the said work hereinbefore generally described shall be constructed in the manner, at the locations, within the limits, of the materials, and of the dimensions as shown upon and in accordance with the plans, profiles, drawings, typical cross-sections and specifications therefor contained in Document No. 309140, on file in the office of the City Clerk of said City, and copies of which are on file in the office of the City Engineer of said City, and by this reference thereto all said plans, profiles, drawings, typical crosssections and specifications are made a part hereof.

The said Council hereby determines and declares that serial bonds shall be issued to represent each assessment of twenty-five dollars or more remaining unpaid after the full expiration of thirty days from the date of the warrant, to represent the expenses of said work and improvement. Said serial bonds shall extend over a period ending nine years from the second day of January next succeeding the fifteenth day of the next October following their date, and an even annual proportion of the principal sum thereof shall be payable by coupon on the second day of January every year after the fifteenth day of the next October following their date until the whole is paid. Said bonds shall bear interest at the rate of six per cent per annum, interest payable semi-annually by coupon, on all sums unpaid until the whole of said principal and interest are paid. Said bonds shall be issued and the principal and interest thereof shall be paid under and in pursuance of the Improvement Act of 1911, and amendments thereto. That the contemplated work and improvement hereinbefore mentioned is in the opinion of said Council of more than local and ordinary public benefit, and the expenses of such work and improvement are made schargeable upon the district hereinafter described, and said Council does hereby declare said district to be the district benefited by said work and improvement, and to be assessed to pay the costs and expenses thereof. Said district is described as follows, to-wit: All that real property in the said City of San Diego included within the exterior boundary lines of said district, as shown upon that certain plat No. 1716, indicating the exterior boundary lines of such district, which plat, approved by the Council, is on file in the office of the City Engineer of said City; excepting therefrom all public streets, roads, alleys, avenues and highways. Reference is hereby made to said plat for a particular description of such district.

The Council in accordance with the provisions of Art. XII of the Charter of said City, have ascertained and declared by the adoption of Resolution No. 67981, adopted on the 2nd day of August, 1938, that the prevailing rate of per diem wages paid by private employers in the said City of San Diego, for the same quality of service for a day of eight (8) hours for each craft, labor, type of workman or mechanic needed to execute said work, is as follows:

| | Per 8 hour day | Per hour | |
|---------------------------|----------------|----------|--|
| Asphalt raker | \$ 5.00 | \$ 0.625 | |
| Asphalt spreader | 5.00 | 0.625 | |
| Auto mechanic | 6.00 | 0.75 | |
| Backfill machine operator | 6.00 | 0.75 | |
| Blacksmith | 6.00 | 0.75 | |
| Blademan | 6.00 | 0.75 | |
| Bricklayer | 12.00 | 1.50 | |
| | | | |

| Bricklayer tender | 7.00 | 0.875 |
|---------------------------------------|-----------------|------------------|
| Bulldozer operator | 6.00 | 0.75 |
| Bulldozer operator over 50 HP | 10.00 | 1.25 |
| Carpenter | 8.00 | 1.00 |
| Caulker | 6.00 | 0.75 |
| Cement finisher | 10.00 | 1.25 |
| Clerk | 6.00 | 0.75 |
| Compressor operator | 10.00 | 1.25 |
| Concrete mixêrman | 10.00 | 1.25 |
| Concrete spreader | 5 00 | 0.625 |
| | 5.00 | |
| Concrete tamper | | 0.625 |
| Crane operator | 9.00 | 1.125 |
| Driller | 7.00 | 0.875 |
| Drill sharpener | 6.00 | 0.75 |
| Electrician | 10.00 | 1.25 |
| Engineer, hoisting | 10.00 | 1.25 |
| Engineer, asphalt plant | 10.00 | 1.25 |
| Finish machine operator | 6.00 | 0.75 |
| Form setter | 6.00 | 0.75 |
| Jackhammer man | 7.00 | 0.875 |
| Kettleman, asphalt or lead | 6.00 | 0.75 |
| Laborer, common | 5.00 | 0.625 |
| Materialman | 6.00 | 0.75 |
| Pipelayer | 6.00 | 0.75 |
| Plumber | 10.00 | 1 .25 |
| Powderman | 6.00 | 0.75 |
| Pumpman | 6.00 | 0.75 |
| Reinforcing steel worker | 9.00 | 1.125 |
| Road grader operator | 6.00 | 0.75 |
| Roller operator | 10.00 | 1.25 |
| Shovel operator, 1 yard and over | 10.00 | 1.25 |
| Shovel operator, less than 1 yard | 8.00 | 1.00 |
| Shovel fireman and watchman | 7.00 | 0.875 |
| Shovel oiler | 6.00 | 0.75 |
| Teamster | 5.00 | 0.625 |
| Tractor operator, over 50 HP | 10.00 | 1.25 |
| Tractor operator, 50 HP and under | 6.00 | 0.75 |
| Timekeeper | 6.00 | 0.75 |
| Trenching machine operator | 10.00 | 1.25 |
| Truck driver, 15,500 lbs and under | 5.44 | 0.68 |
| Truck driver, over 15,500 lbs | 6.00 | 0.75 |
| Watchman | 5.00 | 0.625 |
| Welder | 11.00 | 1.375 |
| Skilled labor not above listed | 8.00 | 1.00 |
| Legal holidays, including Sundays and | | |
| DEFAT HOTINGAS THOTOMING DUHNAYS AND | Dabaraays where | orarus work a II |

Legal holidays, including Sundays and Saturdays where crafts work a five day week, and other overtime when permitted by law, to be paid for at the rate of time and one half.

NOTICE IS HEREBY GIVEN, that on Tuesday, the 13th day of September, 1938, at 10:00 o'clock A.M., in the Council Chamber of the City Hall of said The City of San Diego, any and all persons having any objections to the proposed work or improvement, to the grade at which said work is to be done, or to the extent of the district to be assessed to pay the costs and expenses of said proposed work or improvement, may appear before said Council and show cause why said proposed improvement should not be carried out in accordance with this Resolution.

That the Clerk of said City be, and he is hereby directed to cause this Resolution of Intention to be published twice in the San Diego Sun, a daily newspaper published and circulated in said City, and hereby designated for that purpose by the Council.

That the City Engineer of said City shall, after the adoption of this Resolution of Intention, cause to be conspicuously posted along the line of said contemplated work or improvement, at not more than three hundred feet in distance apart, but not less than three in all, notices of the passage of this Resolution of Intention, and when the work to be done is only upon an entire crossing or intersection, or any part thereof, he shall cause such notices to be conspicuously posted in front of each quarter block or irregular block liable to be assessed, and when the work is chargeable upon a district, he shall cause such notices to be conspicuously posted upon all open streets within such district at not more than three hundred feet in distance apart on each street so posted; all in the time, form and manner required by law; and thereupon said City Engineer shall cause to be filed in the office of the City Clerk of said City, and affidavit showing the posting of said noticed of improvement.

The Council does not deem it advisable that the Clerk mail copies of the notice of improvement to owners or reputed owners, and he is not required to mail the same.

All of the herein proposed work shall be done in pursuance of an Act of the Legislature of the State of California, designated as the "Improvement Act of 1911", approved April 7, 1911, and amendments thereto. Passed and adopted by the said Council of the said City of San Diego, California, this 16th day of August, 1938, by the following vote, to-wit: YEAS-Councilmen: Crandall, Wansley, Housh, Fish, Stannard, Siebert and Mayor Benbough NAYS-Councilmen: None ABSENT-Councilmen: None ATTEST: P.J.BENBOUGH Mayor of the City of San Diego, California. J.M.ASHLEY (SEAL) City Clerk of the City of San Diego, California By CLARK M. FOOTE, JR Deputy. I HEREBY CERTIFY that the above and foregoing resolution was passed by the Council of the said City of San Diego, at the time and by the vote, above stated. J.MASHLEY City Clerk of the City of San Diego, California (SEAL) By CLARK M. FOOTE, JR Deputy.

BE IT RESOLVED by the Council of the City of San Diego, as follows:

That the plans, drawings, typical cross-sections, profiles and specifications for the grading, paving and otherwise improving of the ALLEY IN BLOCK 4, WILSHIRE PLACE, in said City, between the north line of El Cajon Boulevard and the south line of Meade Avenue, as prepared by the City Engineer of the City of San Diego and filed in the office of the City Clerk of said City on July 25, 1938, under Document No. 309139, be, and the same are hereby approved and adopted as the official plans, drawings, typical cross-sections, profiles and specifications for said work and improvement.

BE IT FURTHER RESOLVED that that certain Plat No. 1730, showing the exterior boundaries of the district to be included in the assessment for the work and improvement upon the said alley hereinabove mentioned, be, and the same is hereby approved; and the City Clerk of said City is hereby directed to file said plat in the office of the City Engineer of said City.

RESOLUTION NO. 68044

ALLEY IN BLOCK 4, WILSHIRE PLACE

RESOLVED, that it is the intention of the Council of the City of San Diego, California, to order the following work to be done and improvement to be made in said City, towit:

That the ALLEY IN BLOCK 4, WILSHIRE PLACE, in said City, between the north line of El Cajon Boulevard and the south line of Meade Avenue, be graded, and the subgrade prepared and paved with a Portland cement concrete pavement; and that a cast iron water main, connections, fittings and appurtenances; copper water service connections and appurtenances, and cement concrete sewer laterals and appurtenances be constructed therein.

All of the said work hereinbefore generally described shall be constructed in the manner, at the locations, within the limits, of the materials, and of the dimensions as shown upon and in accordance with the plans, profiles, drawings, typical cross-sections and specifications therefor contained in Document No. 309139, on file in the office of the City Clerk of said City, and copies of which are on file in the office of the City Engineer of said City, and by this reference thereto all said plans, profiles, drawings, typical cross-sections and specifications are made a part hereof.

The said Council hereby determines and declares that serial bonds shall be issued to represent each assessment of twenty-five dollars or more remaining unpaid after the full expiration of thirty days from the date of the warrant, to represent the expenses of said work and improvement. Said serial bonds shall extend over a period ending nine years from the second day of January next succeeding the fifteenth day of the next October following their date, and an even annual proportion of the principal sum thereof shall be payable by coupon on the second day of January every year after the fifteenth day of the next October following their date until the whole is paid. Said bonds shall bear interest at the rate of six per cent per annum, interest payable semi-annually by coupon, on all sums unpaid until the whole of said principal and interest are paid. Said bonds shall be issued and the principal and interest thereof shall be paid under and in pursuance of the Improvement Act of 1911, and amendments thereto.

That the contemplated work and improvement hereinbefore mentioned is in the opinion of said Council of more than local and ordinary public benefit, and the expenses of such work and improvement are made chargeable upon the district hereinafter described, and said Council does hereby declare said district to be the district benefited by said work and improvement, and to be assessed to pay the costs and expenses thereof. Said district is described as follows, to-wit: All that real property in the said City of San Djego included within the exterior boundary lines of said district, as shown upon that certain plat No. 1730, indicating the exterior boundary lines of such district, which plat, approved by the Council, is on file in the office of the City Engineer of said City; excepting therefrom all public streets, roads, alleys, avenue and highways. Reference is hereby made to said plat for a particular description of such district.

The Council in accordance with the provisions of Art. XII of the Charter of said City, have ascertained and declared by the adoption of Resolution No. 67982, adopted on the 2nd day of August, 1938, that the prevailing rate of per diem wages paid by private employers in the said City of San Diego, for the same quality of service for a day of eight (8) hours for each craft, labor; type; of workman or mechanic needed to execute said work, is as follows:

| - | Per 8 hour day | Per hour |
|-------------------------------|----------------|----------|
| Asphalt raker | \$ 5.00 | \$ 0.625 |
| Asphalt spreader | 5.00 | 0.625 |
| Auto mechanic | 6.00 | 0.75 |
| Backfill machine operator | 6.00 | 0.75 |
| Blacksmith | 6.00 | 0:75 |
| Blademan | 6.00 | 0.75 |
| Bricklayer | 12.00 | |
| Bricklayer tender | 7.00 | 0.875 |
| Bulldozer operator | 6.00 | 0.75 |
| Bulldozer operator over 50 HP | 10.00 | 1.25 |
| Carpenter | 8.00 | 1.00 |
| Caulker | 6.00 | 0.75 |
| Cement finisher | 10.00 | 1.25 |
| Clerk | 6.00 | 0.75 |
| Compressor operator | 10.00 | 1.25 |
| Concrete mixerman | 10.00 | 1.25 |
| Concrete spreader | 5.00 | 0.625 |
| Concrete tamper | 5.00 | 0.625 |
| Crane operator | 9.00 | 1.125 |
| Driller | 7.00 | 0.875 |
| Drill sharpener | 6.00 | 0.75 |
| Electrician | 10.00 | 1.25 |
| Engineer, hoisting | 10.00 | 1.25 |
| Engineer, asphalt plant | 10.00 | 1.25 |
| Finish machine operator | 6.00 | 0.75 |
| Form setter | 6.00 | 0.75 |
| Jackhammer man | 7.00 | 0.875 |
| Kettleman, asphalt or lead | 6.00 | 0.75 |
| Laborer, common | 5.00 | 0.625 |
| Materiàlman | 6.00 | 0.75 |
| Pipelayer | 6.00 | 0.75 |
| Plumber | 10.00 | 1.25 |
| Powderman | 6.00 | 0.75 |
| Pumpman | 6.00 | 0.75 |
| Reinforcing steel worker | 9.00 | 1.125 |
| Road grader operator | 6.00 | 0.75 |
| Roller operator | 10.00 | 1.25 |
| | | |

167

| Shovel operator, 1 yard and over | 10.00 | 1.25 |
|------------------------------------|--------|-------|
| Shovel operator, less than 1 yard | 8.00 | 1.00 |
| Shovel fireman and watchman | . 7.00 | 0.875 |
| Shovel oiler | 6.00 | 0.75 |
| Teamster | 5.00 | 0.625 |
| Tractor operator, over 50 HP | 10.00 | 1.25 |
| Tractor operator, 50 HP and under | . 6.00 | 0.75 |
| Timekeeper | 6.00 | 0.75 |
| Trenching machine operator | 10.00 | 1.25 |
| Truck driver, 15,500 lbs and under | 5.44 | 0.68 |
| Truck driver, over 15,500 lbs | 6.00 | 0.75 |
| Watchman | 5.00 | 0.625 |
| Welder | 11.00 | 1.375 |
| Skilled labor not above listed | 8.00 | 1.00 |

Legal holidays, including Sundays and Saturdays where crafts work a five day week, and other overtime when permitted by law, to be paid for at the rate of time and one half.

NOTICE IS HEREBY GIVEN, that on Tuesday, the 13th day of September, 1938, at 10:00 o'clock A.M., in the Council Chamber of the City Hall of said The City of San Diego, any and all persons having any objections to the proposed work or improvement, to the grade at which said work is to be done, or to the extent of the district to be assessed to pay the costs and expenses of said proposed work or improvement, may appear before said Council and show cause why said proposed improvement should not be carried out in accordance with this Resolution.

That the Clerk of said City be, and he is hereby directed to cause this Resolution of Intention to be published twice in the San Diego Sun, a daily newspaper published and circulated in said City, and hereby designated for that purpose by the Council.

culated in said City, and hereby designated for that purpose by the Council. That the City Engineer of said City shall, after the adoption of this Resolution of Intention, cause to be conspicuously posted along the line of said contemplated work or improvement, at not more than three hundred feet in distance apart, but not less than three in all, notices of the passage of this Resolution of Intention, and when the work to be done is only upon an entire crossing or intersection, or any part thereof, he shall cause such notices to be conspicuously posted in front of each quarter block or irregular block liable to be assessed; and when the work is chargeable upon a district, he shall cause such notices to be conspicuously posted upon all open streets within such district at not more than three hundred feet in distance apart on each street so posted; all in the time, form and manner required by law; and thereupon said City Engineer shall cuese to be filed in the office of the City Clerk of said City, an affidavit showing the posting of said notices of improvement.

The Council does not deem it advisable that the Clerk mail copies of the notice of improvement to owners or reputed owners, and he is not required to mail the same.

All of the herein proposed work shall be done in pursuance of an Act of the Legislature of the State of California, designated as the "Improvement Act of 1911," approved April 7, 1911, and amendments thereto.

Passed and adopted by the said Council of the said City of San Diego, California, this 16th day of August, 1938, by the following vote, to-wit: YEAS-Councilmen: Crandall, Wansley, Housh, Fish, Stannard, Siebert and Mayor Benbough NAYS-Councilmen: None ABSENT-Councilmen: None

ATTEST: P.J.BENBOUGH Mayor of the City of San Diego, California J.M.ASHLEY (SEAL) City Clerk of the City of San Diego, California By CLARK M. FOOTE, JR Deputy. I HEREBY CERTIFY that the above and foregoing resolution was passed by the Council of the said City of San Diego, at the time and by the vote, above stated. J.M.ASHLEY (SEAL) City Clerk of the City of San Diego, California By CLARK M. FOOTE, JR Deputy.

RESOLUTION NO. 68045

BE IT RESOLVED by the Council of the City of San Diego, as follows: That the deed of George H. Stone and Gladys B. Stone, executed in favor of the City of San Diego, bearing date June 28, 1938, conveying to said City an easement and right of way for sewer purposes through, along and across a portion of the southwesterly quarter of Pueblo Lot 175 of the Pueblo Lands of San Diego, according to Map thereof made by James Pascoe in the year 1870, filed as Miscellaneous Map No. 36 in the office of the County Recorder of San Diego County, California, be, and the same is hereby accepted on the conditions therein expressed;

And the City Clerk of said City is hereby authorized and directed to file the said deed of record in the office of the County Recorder of San Diego County, California, together with a certified copy of this resolution.

RESOLUTION NO. 68046

BE IT RESOLVED by the Council of the City of San Diego, as follows:

That the Subordination Agreement signed by San Diego Trust & Savings Bank, bearing date August 6, 1938, wherein said San Diego Trust & Savings Bank subordinates all its right, title and interest under a certain deed of trust executed by George H. Stone and Gladys B. Stone, dated April 16, 1938, recorded in Book 767 of Official Records, at page 213, records of County Recorder of San Diego County, to the right of way and easement heretofore conveyed by said George H. Stone and Gladys B. Stone for sewer purposes through, along and across a portion of Pueblo Lot 175 of the Pueblo Lands of San Diego, according to Map thereof made by James Pascoe in the year 1870, filed as Miscellaneous Map No. 36 in the office of the County Recorder of San Diego County, California, be, and the said Subordination Agreement is hereby accepted on the conditions therein expressed;

And the City Clerk of said City is hereby authorized and directed to file the said Subordination Agreement of record in the office of the County Recorder of San Diego County, California, together with a certified copy of this Resolution.

BE IT RESOLVED by the Council of the City of San Diego, as follows:

169

That the deed of George H. Stone and Gladys B. Stone, executed in favor of the City of San Diego, bearing date May 4, 1938, conveying to said City an easement and right of way for street purposes through, along and across a portion of that certain tract or parcel of land in the southwesterly quarter of Pueblo Lot 175 of the Pueblo Lands of San Diego, according to the map thereof made by James Pascoe in 1870, a copy of which map is filed as Miscellaneous Map No. 36 in the office of the County Recorder of San Diego County, as described in deed from G.A. Davidson and Rosetta H. Davidson, to George H. Stone and Gladys B. Stone, dated January 20, 1937, recorded in Book 734 of Official Records, at page 432, records of said County Recorder, be, and the same is hereby accepted on the conditions therein expressed; and the lands therein conveyed are hereby set aside and dedicated to the public use as and for a public street, and the same is hereby named ROSECRANS STREET; and the City Clerk of said City is hereby authorized and directed to file the said deed of record in the office of the County Recorder of San Diego County, California, together with a certified copy of this resolution.

RESOLUTION NO. 68048

BE IT RESOLVED by the Council of the City of San Diego, as follows: That the Subordination Agreement signed by the San Diego Trust & Savings Bank, bearing date August 6, 1938, wherein said San Diego Trust & Savings Bank subordinates all its right, title and interest under a certain deed of trust executed by George H. Stone and Gladys B. Stone under date of April 16, 1938, recorded in Book 767 of Official Records at page 213, to the easement for street purposes heretofore conveyed by said George H. Stone and Gladys B. Stone to the City of San Diego for street purposes through, along and across a portion of the southwesterly quarter of Pueblo Lot 175 of the Pueblo Lands of San Diego, according to Map thereof made by James Pascoe in the year 1870, filed as Miscellaneous Map No. 36, in the office of the County Recorder of San Diego County, as described in deed from G.A. Davidson and Rosetta H. Davidson to George H. Stone and Gladys B. Stone, recorded in Book 734 of Official Records, at page 432, in the office of said County Recorder, be, and the same is hereby accepted on the conditions therein expressed; and the City Clerk of said City is hereby authorized and directed to file said Subordination Agreement of record in the office of the County Recorder of San Diego County, California, together with a certi fied copy of this resolution.

RESOLUTION NO. 68049

BE IT RESOLVED by the Council of the City of San Diego, as follows: That the deed of J.W.Rice and Evelyn E. Rice, executed in favor of the City of San Diego, bearing date November 29, 1937, conveying to said City an easement and right of way for street purposes through, along and across portions of Pueblo Lot 1787, of the Pueblo Lands of the City of San Diego, according to Map thereof made by James Pascoe, C.E., in the year 1870, filed as Miscellaneous Map No. 36, in the office of the County Recorder of said San Diego County, as conveyed to J.W.Rice by deed dated February 25, 1920, and recorded in Deed Book 1638, page 133; and also that portion of Pueblo Lot 1267, according to said Map, as conveyed to J.W.Rice by deed dated March 29, 1929, and recorded in Deed Book No. 1601, page 379, Records of San Diego County, California, be, and the same is hereby accepted on the conditions therein expressed; and the lands therein conveyed are hereby set aside and dedicated to the public use as and for a public street, and the same is hereby named PACIFIC HIGHWAY;

And the City Clerk of said City is hereby authorized and directed to file the said deed of record in the office of the County Recorder of San Diego County, California, together with a certified copy of this resolution.

RESOLUTION NO. 68050

BE IT RESOLVED by the Council of the City of San Diego, as follows:

That the deed of Harry F. Gross and Henry J. Gross, executed in favor of the City of San Diego, bearing date November 17, 1937, conveying to said City an easement and right of way for street purposes through, along and across that parcel of land in Pueblo Lot 1788 of the Pueblo Lands of the City of San Diego, according to Map thereof made by James Pascoe, C.E., in the year 1870, filed as Miscellaneous Map No. 36, in the office of the County Reorder of San Diego County, as conveyed to Harry F. Gross and Henry J. Gross by deed dated February 5, 1934, and recorded in Book of Official Records No. 281, page 35, Records of San Diego County, California, be, and the same is hereby accepted on the conditions therein expressed; and the lands therein conveyed are hereby set aside and dedicated to the public use as and for a public street and the same is hereby named PACIFIC HIGHWAY;

And the City Clerk of said City is hereby authorized and directed to file the said deed of record in the office of the County Recorder of San Diego County, California, together with a certified copy of this resolution.

RESOLUTION NO. 68051

BE IT RESOLVED by the Council of the City of San Diego, as follows:

Ĺ

That the deed of Raymond Donnersberger and Dorothy Donnersberger, executed in favor of the City of San Diego, bearing date April 1, 1938, conveying to said City an easement and right of way for street purposes through, along and across Pueblo Lots 1252 and 1777 of the Pueblo Lands of the City of San Diego, according to Map thereof made by James Pascoe, C.E., in the year 1870, filed as Miscellaneous Map No. 36, in the office of the County Recorder of San Diego County, as conveyed to Raymond Donnersberger by deed dated September 28, 1935, and recorded in Book of Official Records No. 436, page 242, Records of San Diego County, California, be, and the same is hereby accepted on the conditions therein expressed; and the lands therein conveyed are hereby set aside and dedicated to the public use as and for a public street, and the same is hereby named PACIFIC HIGHWAY;

And the City Clerk of said City is hereby authorized and directed to file the said deed of record in the office of the County Recorder of San Diego County, California, together with a certified copy of this Resolution.

RESOLUTION NO. 68052

BE IT RESOLVED by the Council of the City of San Diego, as follows:

That the deed of Southern Title and Trust Company, executed in favor of the City of San Diego, bearing date March 21, 1938, conveying to said City an easement and right of way for street purposes through, along and across portions of Pueblo Lots 1291, 1296 and 1299 of the Pueblo Lands of the City of San Diego, according to map thereof made by James Pascoe, C.E., in the year 1870, filed as Miscellaneous Map No. 36 in the office of the County Recorder of San Diego County, as conveyed to the Southern Title and Trust Company, a corporation, by deed dated June 22, 1928 and recorded in Book of Deeds No. 1504, page 19, Records of said San Diego County, be, and the same is hereby accepted on the conditions therein expressed; and the lands therein conveyed are hereby set aside and dedicated to the public use as and for a public street, and the same is hereby named PACIFIC HIGHWAY;

And the City Clerk of said City is hereby authorized and directed to file the said deed of record in the office of the County Recorder of San Diego County, California, together with a certified copy of this resolution.

RESOLUTION NO. 68053

BE IT RESOLVED by the Council of the City of San Diego, as follows:

That the deed of Ray C. Cavell and Myrtle M. Cavell, executed in favor of the City of San Diego, bearing date January 14, 1938, conveyed to said City an easement and right of way for street purposes through, along and across all of Pueblo Lot 1787, of the Pueblo Lands of the City of San Diego, according to Map thereof made by James Pascoe, C.E., in the year 1870, filed as Miscellaneous Map No. 36, in the office of the County Recorder of San Diego County; excepting therefrom the North 860 feet of said Pueblo Lot, the right of way of the Atchison, Topeka and Santa Fe Railroad and the City roadway known as Rose Canyoh Road, be, and the same is hereby accepted on the conditions therein expressed; and the lands therein conveyed are hereby set aside and dedicated to the public use as and for a public street, and the same is hereby named PACIFIC HIGHWAY;

And the City Clerk of said City is hereby authorized and directed to file the said deed of record in the office of the County Recorder of San Diego County, California, together with a certified copy of this resolution.

RESOLUTION NO. 68054

BE IT RESOLVED by the Council of the City of San Diego, as follows: That the deed of Rose Canon Brick Company, executed in favor of the City of San Diego, bearing date November 24, 1937, conveying to said City an easement and right of way for street purposes through, along and across Pueblo Lot 1778 of the Pueblo Lands of the City of San Diego, according to Map thereof made by James Pascoe, C.E., in the year 1870, filed as Miscellaneous Map No. 36, in the office of the County Recorder of San Diego County, as conveyed to the Rose Canon Brick Company, a corporation, by deed dated August 22, 1891, and recorded in Deed Book No. 188, page 381, Records of San Diego County, California, be, and the same is hereby accepted on the conditions therein expressed; and the lands therein conveyed are hereby set aside and dedicated to the public use as and for a public street, and the same is hereby named PACIFIC HIGHWAY;

And the City Clerk of said City is hereby authorized and directed to file the said deed of record in the office of the County Recorder of San Diego County, California, together with a certified copy of this Resolution.

RESOLUTION NO. 68055

BE IT RESOLVED by the Council of the City of San Diego, as follows:

That the deed of John F. Ricketts and Adeline Ricketts, executed in favor of the City of San Diego, bearing date November 26, 1937, conveying to said City an easement and right of way for street purposes through, along and across a portion of Pueblo Lot 1788, of the Pueblo Lands of the City of San Diego, according to Map thereof made by James Pascoe, C. E., in the year 1870, filed as Miscellaneous Map No. 36, in the office of the County Recorder of San Diego County, California, be, and the same is hereby accepted on the conditions therein expressed; and the lands therein conveyed are hereby set aside and dedicated to the public use as and for a public street, and the same is hereby hamed PACIFIC HIGHWAY;

And the City Clerk of said City is hereby authorized and directed to file the said deed of record in the office of the County Recorder of San Diego County, California, togeth er with a certified copy of this resolution.

RESOLUTION NO. 68056

BE IT RESOLVED by the Council of the City of San Diego, as follows:

That the deed of W.E.Jewell and M.E.Jewell, executed in favor of the City of San Diego, bearing date February 17, 1938, conveying to said City an easement and right of way for street purposes through, along and across that parcel of land in Pueblo Lot 1788 of the Pueblo Lands of the City of San Diego, according to Map thereof made by James Pascoe, C.E. in the year 1870, filed as Miscellaneous Map No. 36, in the office of the County Recorder of San Diego County, as conveyed to W.E. and M.E. Jewell under Parcel No. 1 of deed dated September 30, 1932, and recorded in Book of Official Records No. 172, page 209, Records of San Diego County, be, and the same is hereby accepted on the conditions therein expressed; and the lands therein conveyed are hereby set aside and dedicated to the public use as and for a public street, and the same is hereby named PACIFIC HIGHWAY;

And the City Clerk of said City is hereby authorized and directed to file the said deed of record in the office of the County Recorder of San Diego County, California, together with a certified copy of this Resolution.

RESOLUTION NO. 68057.

BE IT RESOLVED by the Council of the City of San Diego, as follows:

That the deed of Charles P. Brenner and Marie E. Brenner, executed in favor of the City of San Diego, bearing date July 5, 1938, conveying to said City an easement and right of way for drain pipe purposes through, along and across portions of those certain strips of land described as easements and rights of way for the purpose of ingress and egress over a portion of the northeasterly quarter of Pueblo Lot 175, of the Pueblo Lands of San Diego, according to the map thereof made by James Pascoe in the year 1870, filed as Miscellaneous Map No. 36, in the office of the County Recorder of San Diego County in deed from Marie E. Brenner, a married woman, to the Union Trust Company of San Diego, a corporation, dated April 7, 1938, recorded in Book 752 of Official Records, at page 499, in the office of said County Recorder, and, the southerly 20 feet of the northerly 92.02 feet of the northwesterly quarter of Pueblo Lot 176 of said Pueblo Lands, be, and the same is hereby accepted on the conditions therein expressed;

Υ.

And the City Clerk of said City is hereby authorized and directed to file the said deed of record in the office of the County Recorder of San Diego County, California, together with a certified copy of this resolution.

RESOLUTION NO. 68058

BE IT RESOLVED by the Council of the City of San Diego, as follows:

That the deed of Union Trust Company of San Diego, executed in favor of the City of San Diego, bearing date August 12, 1938, conveying to said City an easement and right of way for drain pipe purposes through, along and across portions of the northeasterly quarter of Pueblo Lot 175 of the Pueblo Lands of San Diego, according to Map thereof made by James Pascoe in the year 1870, filed as Miscellaneous Map No. 36 in the office of the County Recorder of San Diego County, be, and the same is hereby accepted on the conditions therein expressed;

And the City Clerk of said City is hereby authorized and directed to file the said deed of record in the office of the County Recorder of San Diego County, California, together with a certified copy of this Resolution.

RESOLUTION NO. 68059

BE IT RESOLVED by the Council of the City of San Diego, as follows:

That the deed of Earl Peck Finney and Georgiana M. Finney, executed in favor of The City of San Diego, bearing date July 5,1938, conveying to said City an easement and right of way for drain pipe purposes, through, along and across a portion of the northerly 50.00 feet of Pueblo Lot 174 of the Pueblo Lands of San Diego, according to the Map thereof made by James Pascoe in the year 1870, filed as Miscellaneous Map No. 36 in the office of the County Recorder of San Diego County, California, be, and the same is hereby accepted on the conditions therein expressed;

And the City Clerk of said City is hereby authorized and directed to file the said deed of record in the office of the County Recorder of San Diego County, California, together with a certified copy of this resolution.

RESOLUTION NO. 68060

BE IT RESOLVED by the Council of the City of San Diego, as follows:

That the deed of M.G.White and Marion J. White, executed in favor of the City of San Diego, bearing date July 30, 1938, conveying to said City an easement and right of way for drain pipe purposes through, along and across a portion of Pueblo Lot 178 of the Pueblo Lands of San Diego, according to the map thereof made by James Pascoe in the year 1870, filed as Miscellaneous Map No. 36 in the office of the County Recorder of San Diego County, California, lying between the easterly line of Cuesta Loma, according to map thereof No. 1910, filed in the office of said County Recorder, and the westerly line of Rosecrans Street, as it now exists, be, and the same is hereby accepted on the conditions therein expressed; And the City Clerk of said City is hereby authorized and directed to file the

said deed of record in the office of the County Recorder of San Diego County, California, together with a certified copy of this resolution.

RESOLUTION NO. 68061

BE IT RESOLVED by the Council of the City of San Diego, as follows: That the deed of Arthur L. Mundo and Clara E. Mundo, executed in favor of the City of San Diego, bearing date July 23, 1938, conveying to said City an easement and right of way for drain pipe purposes through, along and across a portion of Lot 5, Cuesta Loma, according to map thereof No. 1910 filed in the office of the County Recorder of San Diego County, California, be, and the same is hereby accepted on the conditions therein expressed; And the City Clerk of said City is hereby authorized and directed to file the

said deed of record in the office of the County Recorder of San Diego County, California, together with a certified copy of this Resolution.

R E S O L U T I O N NO. 68062

WHEREAS, the Pan-American League of San Diego has petitioned the Council of The City of San Diego that the area immediately north of the Ford Building in Balboa Park be named "Pan-American Plaza"; and

WHEREAS, the Park Commission and the City Manager of the City of San Diego are in favor of this area being so named and so recommend to the Council of said City; NOW, THERE-FORE.

BE IT RESOLVED by the Council of the City of San Diego, as follows:

That the plaza immediately north of the Ford Building in Balboa Park be, and the same is hereby officially named "Pan-American Plaza."

Approved as to form by: HARRY S. CLARK Passed and adopted by the said Council of the said City of San Diego, California, this 16th day of August, 1938, by the following vote, to-wit: YEAS-Councilmen: Crandall, Wansley, Housh, Fish, Stannard, Siebert and Mayor Benbough NAYS-Councilmen: None ABSENT-Councilmen: None

ATTEST: P.J.BENBOUGH

Mayor of the City of San Diego, California

(SEAL)

J.M.ASHLEY City Clerk of the City of San Diego, California By CLARK M. FOOTE, JR

Deputy.

171

I HEREBY CERTIFY that the above and foregoing resolution was passed by the Council of the said City of San Diego, at the time and by the vote, above stated.

J.M.ASHLEY City Clerk of the City of San Diego, California By CLARK M. FOOTE, JR Deputy.

RESOLUTION NO. 68063

BE IT RESOLVED by the Council of the City of San Diego, as follows: That the Purchasing Agent of the City of San Diego be, and he is hereby authorized and directed to advertise for sealed proposals or bids for the purchase of one pump direct connected to motor, for the Point Loma Pumping Station, in accordance with Notice to Bidders, Specifications, Bidding Instructions and Requirements, on file in the office of the City Clerk bearing Document No. 309497. Approved as to form: H.B.DANIEL.

RESOLUTION NO. 68064

BE IT RESOLVED by the Council of the City of San Diego, as follows:

That permission be, and it is hereby granted to Division of Highways, District XI, by District Engineer E.E.Wallace, to maintain driveways on the northerly side of Taylor Street, westerly from Juan Street with driveways at the curb line of 60 feet and 85 feet respectively. These are flaring driveways, with widths at the property line of 24 feet and 45 feet respectively.

That the provisions of Ordinance No. 837, New Series, of the ordinances of the City of San Diego, California, be and they are hereby suspended, in so far as they relate to the driveways mentiomed above.

BE IT RESOLVED by the Council of the City of San Diego, as follows:

That, providing their east driveway is closed and the curbing replaced, a loading and unloading zone of twenty-seven feet is hereby established in front of the Ace Van & Storage Company building, 1705 C Street, extending easterly from their west driveway.

RESOLUTION NO. 68066

BE IT RESOLVED by the Council of the City of San Diego, as follows:

That the City Manager of said City be, and he is hereby authorized and directed to enter into a lease with M. Trepte, for the leasing to the City of San Diego for a term of one (1) year from and after the 1st day of September, 1938, of that certain building occupying Lot J and the South half of Lot K, Block 91, Horton's Addition to the City of San Diego, to be used by said City as a Police Garage, at the following rental, to-wit: Thirteen Hundred Twenty Dollars (\$1320.00) for the full term, payable in advance on the first day of each and every month during said term, in sums or payments of One Hundred Ten Dollars (\$110.00) per month.

APPROVED AUG 15 1938 R.W.FLACK, City Manager.

RESOLUTION NO. 68067

BE IT RESOLVED by the Council of the City of San Diego, as follows: That the petition of Peter S. Sojda, 2813 Elm Street, contained in Document No. 309443, for permission to stencil house numbers on curbs, is hereby denied.

RESOLUTION NO. 68068

BE IT RESOLVED by the Council of the City of San Diego, as follows: That, conditional upon the provisions set forth in Resolution No. 67660 being carried out by applicant, permission is hereby granted to the Southeastern California Conference of Seventh-day Adventists to pitch a large tent on the southeast corner of Meade Avenue and Texas Street, to be used for Bible Lectures and gospel meetings. Permission to use this tent shall expire on December 19th, 1938. Permission for use of a tent by this organization at Lincoln Avenue and Ohio Street is hereby revoked.

RESOLUTION NO. 68069

BE IT RESOLVED by the Council of the City of San Diego, as follows: Pursuant to Ordinance No. 1016 (New Series) of the ordinances of the City of San Diego, adopted November 10, 1936, as amended, W.E.ROBERTS, be, and he is hereby appointed Assistant Structural and Mechanical Work Inspector on the San Diego City and County Administration Building Project, Civic Center, to act jointly for the City and the County of San Diego, at a salary of two hundred seventy-five and no/100 dollars (\$275.00) per month, one-half of which amount shall be paid by the City and one-half by the County, which appointment shall be effective September 10, 1938,

BE IT FURTHER RESOLVED that this resolution shall be null and void and of not force and effect unless and until the Board of Supervisors of the County of San Diego shall have passed and adopted a resolution identical in substance and effect. Approved as to form by: H.B.DANIEL.

Passed and adopted by the said Council of the said City of San Diego, California, this 16th day of August, 1938, by the following vote, to-wit: YEAS-Councilmen: Crandall, Wansley, Housh, Fish, Stannard, Siebert and Mayor Benbough NAYS-Councilmen: None ABSENT-Councilmen: None

ATTEST: P.J.BENBOUGH Mayor of the City of San Diego, California J.M.ASHLEY

By CLARK M. FOOTE, JR.

City Clerk of the City of San Diego, California

(SEAL)

Deputy. I HEREBY CERTIFY that the above and foregoing resolution was passed by the Council of the said City of San Diego, at the time and by the vote, above stated. J.M.ASHLEY (SEAL) City Clerk of the City of San Diego, California

City Clerk of the City of San Diego, California By CLARK M. FOOTE, JR

Deputy.

RESQLUTION NO. 68070

BE IT RESOLVED by the Council of the City of San Diego, as follows: That the request of the San Diego Sun, contained in Document No. 309438, for

172

City advertising in the edition of August 28th, consisting of one full page at a total cost of \$180.00, is hereby referred to the City Manager with power to act.

RESOLUTION NO. 68071

A RESOLUTION AUTHORIZING THE REFUND OF THE SUM OF \$15.00 TO MRS. B.M.HOWARD, FOR OVERCHARGE ON WATER SERVICE INSTALLATION.

WHEREAS, Mrs. B.M.Howard, Box 464, Pacific Beach, in The City of San Diego, heretofore paid to the Water Department of the City of San Diego the sum of \$40.00 for installation of water service in paved street at Garnet and Pendleton Streets, in said City; and WHEREAS, upon investigation it was found that said installation could be made on an unpaved portion of the street at Olney and Garnet Streets, at a cost of \$25.00; and WHEREAS, it appears to this Council that Mrs. B.M.Howard is entitled to the refund of the sum of \$15.00; NOW, THEREFORE,

BE IT RESOLVED by the Council of the City of San Diego, as follows:

That the City Auditor and Comptroller of the City of San Diego be, and he is hereby authorized and directed to refund to Mrs. B.M.Howard, Box 464, Pacific Beach, California, the sum of fifteen dollars (\$15.00), being overcharge on water service installation; said sum to be appropriated from the Water Department Fund of the City of San Diego (Series FA-B-561), as provided by Section 24 of Ordinance No. 1415 (New Series) of the ordinances of said City.

Approved as to form by: J.H.MCKINNEY.

CERTIFICATE OF AUDITOR AND COMPTROLLER. I HEREBY CERTIFY that the money required for the appropriation made and/or indebtedness and/or obligation incurred by reason of the provisions of the foregoing resolution is in the Treasury, and that it is otherwise unencum bered. Dated August 16, 1938. G.F. WATERBURY Auditor and Comptroller of the City of San Diego, California. Passed and adopted by the said Council of the said City of San Diego, California, this 16th day of August, 1938, by the following vote, to-wit: YEAS-Councilmen: Crandall, Wansley, Housh, Fish, Stannard, Siebert and Mayor Benbough NAYS-Councilmen: None ABSENT-Councilmen: None ATTEST: P.J.BENBOUGH Mayor of the City of San Diego, California J.M.ASHLEY City Clerk of the City of San Diego, California. (SEAL) By CLARK M. FOOTE, JR Deputy. I HEREBY CERTIFY that the above and foregoing resolution was passed by the Council of the said City of San Diego, at the time and by the vote, above stated. J.M.ASHLEY City Clerk of the City of San Diego, California (SEAL) By CLARK M. FOOTE, JR Deputy. RESOLUTION NO. 68072 BE IT RESOLVED by the Council of the City of San Diego, as follows: That the grading, paving and otherwise improving of E STREET, between the easterly line of the Atchison, Topeka and Santa Fe Railway Company's right of way and the easterly line of Pacific Highway, recently completed by private contract under authorization contained in Resolution No. 65523, be and said work is hereby accepted. I HEREBY CERTIFY that the above and foregoing is a full, true and correct copy of Resolutions Nos. 68027, 68028, 68029, 68030, 68031, 68032, 68033, 68034, 68035, 68036, 68037, 68038, 68039, 68040, 68041, 68042, 68043, 68044, 68045, 68046, 68047, 68048, 68049, 68050, 68051, 68052, 68053, 68054, 68055, 68056, 68057, 68058, 68059, 68060, 68061, 68062, 68063, 68064, 68065, 68066, 68067, 68068, 68069, 68070, 68071 and 68072 of the Resolutions of the City of San Diego, California, as passed and adopted by the Council of said City on the 16th day of August, 1938. J.M.ASHLEY City Clerk of the City of San Diego, California By Helen m. Willig Deputy. RESOLUTION NO. 68073 CONFIRMING THE CITY ENGINEER'S ASSESSMENT NO. 1666 FOR WORK UPON THE ALLEY IN BLOCK 166, UNIVERSITY HEIGHTS,

173

IN THE CITY OF SAN DIEGO, CALIFORNIA, UNDER RESOLUTION

OF INTENTION NO. 67402

Notice of the time and place fixed for the hearing of appeals in the matter of Assessment No. 1666, made by the City Engineer of said City to cover the cost and expenses of the work done upon The Alley in Block 166, University Heights, in said City, under Resolution of Intention No. 67402, adopted by the Council on the 5th day of April, 1938, having been duly given and made in the manner required by law, and the legal time for filing such appeals and the time fixed for hearing thereon having passed and elapsed, and no appeals in the matter of said assessment having been filed, and the Council being satisfied with the correctness of said assessment; NOW THEREFORE,

BE IT RESOLVED by the Council of The City of San Diego, that the said Assessment No. 1666 of the said City Engineer made to cover the cost and expenses of the work done upon The Alley in Block 166, University Heights, within the limits as described in said Resolution of Intention No. 67402, be, and the same is hereby approved and confirmed, and the City Engineer is hereby authorized to attach his warrant thereto and record the same in the manner and form required by law. Said warrant shall bear date of this order.

RESOLUTION NO. 68074

BE IT RESOLVED by the Council of the City of San Diego, as follows: That Document No. 309647, a communication from Senator Ed Fletcher relative to locating the Motor Vehicle Department Building on tidelands, is hereby referred to the City Attorney to prepare proper papers to place a proposition on the November ballot, if it can be done without cost to the City.

RESOLUTION ORDERING IMPROVEMENT NO. 68075 SUNSET CLIFFS LIGHTING DISTRICT

NO. l

RESOLVED by the Council of the City of San Diego, California, that the public interest and convenience of said city require that the following improvement be made within said City, and therefore the said Council hereby orders the said following improvement to be made, to-wit:

The furnishing of electric current for the lighting of the ornamental street lights located on the following streets, in the City of San Diego, California:

The southwesterly side of POINT LOMA AVENUE, between Sunset Cliffs Boulevard and Catalina Boulevard;

ADAIR STREET, between Sunset Cliffs Boulevard and Santa Barbara Street; TIVOLI STREET, between Devonshire Drive and Santa Barbara Street; GRANGER STREET, between Devonshire Drive and Novara Street; OSPREY STREET, between Sunset Cliffs Boulevard and Cornish Drive; ALHAMBRA STREET, between Devonshire Drive and Novara Street; TERRACE STREET, between Devonshire Drive and Novara Street; VALENCIA DRIVE, between Trieste Drive and Moana Drive; LA PALOMA STREET, between Moana Drive and Catalina Boulevard; VARONA STREET, between Moana Drive and Catalina Boulevard; SANTA BARBARA STREET, between Point Loma Avenue and its termination in Hill Street and Catalina Boulevard; 174

NOVARA STREET, between Hill Street and Santa Barbara Street: EBERS STREET, between Adair Street and Point Loma Avenue; FROUDE STREET, between Sunset Cliffs Boulevard and Point Loma Avenue; GUIZOT STREET, between Sunset Cliffs Boulevard and Point Loma Avenue; CORNISH DRIVE, for its entire length; TRIESTE DRIVE, between Santa Barbara Street and Point Loma Avenue; ALEXANDRIA DRIVE, between Hill Street and Point Loma Avenue; MOANA DRIVE, between Hill Street and Point Loma Avenue; TARENTO DRIVE, between Hill Street and Savoy Street; SAVOY STREET, between Catalina Boulevard and Varona Street, and between La Paloma Street and Point Loma Avenue; The westerly side of CATALINA BOULEVARD, between Hill Street and Varona Street, and between La Paloma Street and Point Loma Avenue; SORRENTO DRIVE, for its entire length; BARCELONA DRIVE, between Osprey Street and Alexandria Drive; CALVERAS DRIVE, between Osprey Street and Barcelona Drive; PIEDMOND DRIVE, between Novara Street and Alexandria Drive; HILL STREET, between Sunset Cliffs Boulevard and Catalina Boulevard, except the southerly side of said Hill Street between Cornish Drive and Catalina Boulevard; MARSEILLES STREET, between Cordova Street and Cornish Drive; MONACO STREET between Sunset Cliffs Boulevard and Cornish Drive; BRINDISI STREET, between Cordova Street and Cornish Drive; ALGECIRAS STREET, between Cordova Street and Cornish Drive; CARMELO STREET, between Sunset Cliffs Boulevard and Cornish Drive; CASITA STREET, between Cordova Street and Cornish Drive; The northerly side of LADERA STREET, between Sunset Cliffs Boulevard and Cornish Drive: The easterly side of SUNSET CLIFFS BOULEVARD, between Ladera Street and Point Loma Avenue; CORDOVA STREET, between Ladera Street and Sunset Cliffs Boulevard; and DEVONSHIRE DRIVE, between Hill Street and Adair Street. Such furnishing of electric current shall be for the period of one year from and including October 1, 1938, to-wit, to and including September 30, 1939. All of said work shall be done strictly in accordance with the plans and specifications contained in the report of the City Engineer of said City, being document entitled, "Engineer's Report and Assessment for Adams Avenue Lighting District No. 1," filed July 12, 1938, in the office of the City Clerk of said City. AND BE IT FURTHER RESOLVED that said Council declares, and said Council does hereby declare, that on the 16th day of August, 1938, said Council did by Resolution No. 68028 con-firm the proposed assessment of the total amount of the costs and expenses of said proposed improvement, heretofore made and filed with the Clerk of said Council by the City Engineer of said City, and which said proposed assessment is contained in document entitled, "Engineer's Report and Assessment for Sunset Cliffs lighting District No. 1," on file in the office of said City Clerk; and adopted as a whole the report of said City Engineer, as contained in said document. AND BE IT FURTHER RESOLVED that the said assessment is hereby levied upon the respective subdivisions of land in the assessment district, more particularly described in said assessment and report, and the diagram attached thereto, and made a part thereof. That the Clerk of said City of San Diego is hereby directed to transmit to the Treasurer of the said City of San Diego, the diagram and assessment contained in said report of said City Engineer. Passed and adopted by the said Council of the said City of San Diego, California, this 23rd day of August, 1938, by the following vote, to-wit: YEAS-Councilmen: Crandall, Wansley, Housh, Fish, Stannard, Siebert and Mayor Benbough NAYS-Councilmen: None ABSENT-Councilmen: None ATTEST: P.J.BENBOUGH Mayor of the City of San Diego, California. J.M.ASHLEY City Clerk of the City of San Diego, California (SEAL) By CLARK M. FOOTE, JR Deputy. I HEREBY CERTIFY that the above and foregoing resolution was passed by the Council of the said City of San Diego, at the time and by the vote above stated. J.M.ASHLEY (SEAL) City Clerk of the City of San Diego, California By CLARK M. FOOTE, JR Deputy.

R = S O L U T I O N NO. 68076

RESOLUTION DETERMINING THAT THE PROPOSED ASSESSMENT FOR THE IMPROVEMENT OF A PORTION OF GUY STREET, IN THE CITY OF SAN DIEGO, WILL NOT EXCEED THE LIMITATIONS OF THE SPECIAL ASSESSMENT INVESTIGATION, LIMITATION AND MAJORITY PROTEST ACT OF 1931 AND AMENDMENTS THERETO.

PROTEST ACT OF 1931 AND AMENDMENTS THERETO. WHEREAS, The City Engineer of the City of San Diego, California, did on the 8th day of July, 1938, file with the Clerk of the Council of said City a written report on the proposed improvement of GUY STREET, within the limits and as particularly described in Resolution No. 67569, adopted by the Council of said City May 17, 1938, in conformity with the provisions of the Special Assessment Investigation, Limitation and Majority Protest Act of 1931 and amendments thereto; and

WHEREAS, all investigations and reports provided for by said Act in connection with the said proposed improvement have been completed; NOW, THEREFORE,

BE IT RESOLVED by the Council of the City of San Diego, as follows:

That the proposed assessment for the improvement of GUY STREET, within the limits and as particularly described in said Resolution No. 67569, will not exceed the limitations of the Special Assessment Investigation, Limitation and Majority Protest Act of 1931 and amendments thereto.

Passed and adopted by the said Council of the said City of San Diego, California, this 23rd day of August, 1938, by the following vote, to-wit: YEAS-Councilmen: Crandall, Wansley, Housh, Fish, Stannard, Siebert and Mayor Benbough NAYS-Councilmen: None ABSENT-Councilmen: None

> ATTEST: P.J.BENBOUGH Mayor of the City of San Diego, California.

J.M.ASHLEY (SEAL) City Clerk of the City of San Diego, California. By CLARK M. FOOTE, JR Deputy. I HEREBY CERTIFY that the above and foregoing resolution was passed by the Council of the said City of San Diego, at the time and by the vote, above stated. J.M.ASHLEY (SEAL) City Clerk of the City of San Diego, California By CLARK M. FOOTE, JR Deputy. RESOLUTION ORDERING WORK NO. 68077 ALLEY IN BLOCK "A" STERLINGWORTH. RESOLVED, by the Council of the City of San Diego, California, that the public interest and convenience require the work hereinafter described to be done, and therefore the said Council hereby orders the following work to be done and improvement to be made in said City, to-wit: All the street work described in Resolution of Intention No. 67894, adopted by the Council on July 19, 1938, and on file in the office of the City Clerk of said City for the grading and paving of the ALLEY IN BLOCK "A" STERLINGWORTH, in the City of San Diego, California, within the limits and as particularly described in said Resolution of Intention For a particular description of the work reference is hereby made to said Resolution of Intention. The costs and expenses of said work and improvement are to be assessed upon the district which is more particularly described in said Resolution of Intention. The said Council determined that serial bonds extending over a period ending nine years from the second day of January next succeeding the fifteenth day of the next October following their date, bearing interest at the rate of six per cent per annum, shall be issued to represent assessments of twenty-five dollars or more for the expenses of said work and improvement, as provided by the Improvement Act of 1911, and amendments thereto. For further particulars, reference is hereby made to said Resolution of Intention The City Clerk of said City is hereby directed to post conspicuously for five (5) days, on or near the Council chamber door of the said Council, in the manner and form re-quired by law, a notice, with specifications, together with a copy of the prevailing wage adopted by Resolution No. 67858, adopted on the 12th day of July, 1938, all of which is more particularly set forth in the Resolution of Intention, inviting sealed proposals or bids for doing the work ordered; and said Clerk is hereby directed to publish twice in the San Diego Sun a daily newspaper published and circulated in said City, and hereby designated for that purpose by said Council a notice inviting such proposals for doing the said work, and referring to the specifications and prevailing wage schedule posted or on file. Passed and adopted by the said Council of the said City of San Diego, California, this 23rd day of August, 1938, by the following vote, to-wit: YEAS-Councilmen: Crandall, Wansley, Housh, Fish, Stannard, Siebert and Mayor Benbough NAYS-Councilmen: None ABSENT-Councilmen: None ATTEST: P.J.BENBOUGH Mayor of the City of San Diego, California J.M. ASHLEY (SEAL) City Clerk of the City of San Diego, California By CLARK M. FOOTE, JR Deputy. I HEREBY CERTIFY that the above and foregoing resolution was passed by the Council of the said City of San Diego, at the time and by the vote, above stated. J.M. ASHLEY (SEAL) City Clerk of the City of San Diego, California By CLARK M. FOOTE, JR Deputy. RESOLUTION NO. 68078 RESOLUTION DIRECTING THE ASSESSMENT TO BE MADE AND SIGNED BY THE CITY ENGINEER - ALLEY IN BLOCK "A" STERLINGWORTH. WHEREAS, The Council of the City of San Diego, did on the 19th day of July, 1938, passal Resolution of Intention No. 67894, ordering certain work and improvements to be made in pursuance of proceedings taken under the "Improvement Act of 1911" and which are describ

75

for further particulars; and WHEREAS, said Council desires that the assessment hereafter to be made in the proceeding shall be made and signed by the City Engineer; NOW, THEREFORE,

ed in said Resolution of Intention, reference to said Resolution being hereby expressly made

BE IT RESOLVED by the Council of the City of San Diego, as follows: That the assessment hereafter to be made, covering cost and expenses of the work to be done and improvement to be made, as described in said Resolution of Intention No. 67894, shall be made and signed by the City Engineer instead of by the Superintendent of Streets of said City. Passed and adopted by the said Council of the said City of San Diego, California, this 23rd day of August, 1938, by the following vote, to-wit: YEAS-Councilmen: Crandall, Wansley, Housh, Fish, Stannard, Siebert and Mayor Benbough NAYS-Councilmen: None ABSENT-Councilmen > None ATTEST: P.J.BENBOUGH Mayor of the City of San Diego, California : J.M.ASHLEY City Clerk of the City of San Diego, California (SEAL) By CLARK M. FOOTE, JR Deputy. I HEREBY CERTIFY that the above and foregoing resolution was passed by the Council of the said City of San Diego, at the time and by the vote, above stated. J.M.ASHLEY City Clerk of the City of San Diego, California (SEAL) By CLARK M. FOOTE, JR Deputy.

RESOLUTION DIRECTING THE WORK TO BE DONE UNDER THE DIR-ECTION OF THE CITY ENGINEER - ALLEY IN BLOCK "A" STER-LINGWORTH.

WHEREAS, The Council of the City of San Diego did, on the 19th day of July, 1938, pass its Resolution of Intention No. 67894 to order certain work to be done and improvement to be made in the ALLEY IN BLOCK "A", STERLINGWORTH, which Resolution of Intention is hereby expressly referred to for further particulars, and said Council did thereafter on the 23rd day of August, 1938, duly pass its Resolution Ordering Work No. 68077, ordering said work to be done and said improvement to be made in said Alley in Block "A", Sterlingworth, which said Resolution Ordering Work is also hereby referred to for further particulars; and

WHEREAS, said Council desires that said work be done under the direction of the City Engineer of said City; NOW, THEREFORE,

BE IT RESOLVED by the Council of the City of San Diego, as follows:

That said Council does hereby direct that the aforesaid work shall be done under the direction of the City Engineer of said City, and the materials used shall comply with the said specifications and be to the satisfaction of said City Engineer, instead of the Superintendent of Streets of said City.

Passed and adopted by the said Council of the said City of San Diego, California, this 23rd day of August, 1938, by the following vote, to-wit: YEAS-Councilmen: Crandall, Wansley, Housh, Fish, Stannard, Siebert and Mayor Benbough NAYS-Councilmen: None ABSENT-Councilmen: None

ATTEST: P.J.BENBOUGH

Mayor of the City of San Diego, California J.M.ASHLEY

(SEAL)

• رئيو -

City Clerk of the City of San Diego, California By CLARK M. FOOTE, JR

Deputy.

I HEREBY CERTIFY that the above and foregoing resolution was passed by the Council of the said City of San Diego, at the time and by the vote, above stated. J.M.ASHLEY

(SEAL)

City Clerk of the City of San Diego, California

By CLARK M. FOOTE, JR Deputy.

RESOLUTION ORDERING WORK NO. 68080 SORIA DRIVE

RESOLVED by the Council of the City of San Diego, California, that the public interest and convenience require the work hereinafter described to be done, and therefore the said Council hereby orders the following work to be done and improvement to be made in said City, to-wit:

All the street work and improvement described in Resolution of Intention No. 67896, adopted by the Council on July 19, 1938, and on file in the office of the City Clerk of said City for the grading, paving and otherwise improving of SORIA DRIVE, in the City of San Diego, California, within the limits and as particularly described in said Resolution of Intention.

For a particular description of the work reference is hereby made to said Resolution of Intention.

The costs and expenses of said work and improvement are to be assessed upon the district which is more particularly described in said Resolution of Intention.

The said Council determined that serial bonds extending over a period ending nine years from the second day of January next succeeding the fifteenth day of the next October following their date, bearing interest at the rate of six per cent per annum, shall be issued to represent assessments of twenty-five dollars or more for the expenses of said work and improvement, as provided by the Improvement Act of 1911, and amendments thereto.

For further particulars, reference is hereby made to said Resolution of Intention.

The City Clerk of said City is hereby directed to post conspicuously for five (5) days, on or near the Council chamber door of the said Council, in the manner and form required by law, a notice, with specifications, together with a copy of the prevailing wage adopted by Resolution No. 67857, adopted on the 12th day of July, 1938, all of which is more particularly set forth in the Resolution of Intention, inviting sealed proposals or bids for doing the work ordered; and said Clerk is hereby directed to publish twice in the San Diego Sun, a daily newspaper published and circulated in said City, and hereby designated for that purpose by said Council a notice inviting such proposals for doing the said work, and referring to the specifications and prevailing wage schedule posted or on file.

Passed and adopted by the said Council of the said City of San Diego, California, this 23rd day of August, 1938, by the following vote, to-wit: YEAS-Councilmen: Crandall, Wansley, Housh, Fish, Stannard, Siebert and Mayor Benbough NAYS-Councilmen: None

176

ABSENT-Councilmen: None ATTEST: P.J.BENBOUGH Mayor of the City of San Diego, California J.M.ASHLEY City Clerk of the City of San Diego, California (SEAL) By CLARK M. FOOTE, JR Deputy. I HEREBY CERTIFY that the above and foregoing resolution was passed by the Council of the said City of San Diego, at the time and by the vote, above stated. J.M.ASHLEY City Clerk of the City of San Diego, California (SEAL) By CLARK M. FOOTE, JR Deputy. RESOLUTION NO. 68081 RESOLUTION DIRECTING THE ASSESSMENT TO BE MADE AND SIGNED BY THE CITY ENGINEER - SORIA DRIVE WHEREAS, the Council of the City of San Diego, did on the 19th day of July, 1938, pass Resolution of Intention No. 67896, ordering certain work and improvements to be made in pursuance of proceedings taken under the "Improvement Act of 1911" and which are described in said Resolution of Intention, reference to said Resolution being hereby expressly made for further particulars; and WHEREAS, said Council desires that the assessment hereafter to be made in the proceeding shall be made and signed by the City Engineer; NOW, THEREFORE, BE IT RESOLVED by the Council of the City of San Diego, as follows:

That the assessment hereafter to be made, covering cost and expenses of the work to be done and improvement to be made, as described in said Resolution of Intention No. 67896, shall be made and signed by the City Engineer instead of by the Superintendent of Streets of said City. Passed and adopted by the said Council of the said City of San Diego, California this 23rd day of August, 1938, by the following vote, to-wit: YEAS-Councilmen: Crandall, Wansley, Housh, Fish, Stannard, Siebert and Mayor Benbough NAYS-Councilmen: None ABSENT-Councilmen: None ATTEST: P.J.BENBOUGH Mayor of the City of San Diego, California J.M.ASHLEY City Clerk of the City of San Diego, California (SEAL) By CLARK M. FOOTE, JR Deputy. I HEREBY CERTIFY that the above and foregoing resolution was passed by the Council of the said City of San Diego, at the time and by the vote, above stated. J.M.ASHLEY City Clerk of the City of San Diego, California (SEAL) By CLARK M. FOOTE, JR. Deputy. RESOLUTION NO. 68082 RESOLUTION DIRECTING THE WORK TO BE DONE UNDER THE DIRECTION OF THE CITY ENGINEER - SORIA DRIVE. WHEREAS, the Council of the City of San Diego did, on the 19th day of July,1938, pass its Resolution of Intention No. 67896 to order certain work to be done and improvement to be made in SORIA DRIVE, between the westerly line of College Avenue and the southerly line_of Arosa Street, which Resolution of Intention is hereby expressly referred to for further particulars, and said Council did thereafter on the 23rd day of August, 1938, duly pass its Resolution Ordering Work No. 68080, ordering said work to be done and said improvement to be made in said Soria Drive, which said Resolution Ordering Work is also hereby referred to for further particulars; and WHEREAS, said Council desires that said work be done under the direction of the City Engineer of said City; NOW, THEREFORE, BE IT RESOLVED by the Council of the City of San Diego, as follows: That said Council does hereby direct that the aforesaid work shall be done under the direction of the City Engineer of said City, and the materials used shall comply with said specifications and be to the satisfaction of said City Engineer, instead of the Superintendent of Streets of said City. Passed and adopted by the said Council of the said City of San Diego, California, this 23rd day of August, 1938, by the following vote, to-wit: YEAS-Councilmen: Crandall, Wansley, Housh, Fish, Stannard, Siebert and Mayor Benbough NAYS-Councilmen: None ABSENT-Councilmen: None ATTEST: P.J.BENBOUGH Mayor of the City of San Diego, California J.M.ASHLEY (SEAL) City Clerk of the City of San Diego, California By CLARK M. FOOTE, JR Deputy. I HEREBY CERTIFY that the above and foregoing resolution was passed by the Council of the said City of San Diego, at the time and by the vote, above stated. J.M.ASHLEY (SEAL) City Clerk of the City of San Diego, California By CLARK M. FOOTE, JR Deputy. RESOLUTION OF INTENTION NO. 68083 LA PLAYA LIGHTING DISTRICT NUMBER ONE. RESOLVED that it is the intention of the Council of the City of San Diego, California, pursuant to the provisions of the "Lighting District Ordinance of 1938" to order the following work to be done and improvement to be made, in said City, to-wit: The furnishing of electric current for the lighting of the ornamental street lights located on the following streets, in the City of San Diego, California, to-wit: The westerly side of SAN GORGONIO STREET between the westerly prolongation of the southerly line of Block 127, La Playa and the westerly prolongation of the northerly line

of Block 150, La Playa; LA CRESENTIA DRIVE for its entire length;

TIMO WAT for its outing longth.

TTUG

177

SAN REMO WAY for its entire length;

Such furnishing of electric current shall be for a period of one year from and including November 25, 1938, to-wit, to and including November 24, 1939.

Said work of improvement shall be done in all respects according to, at the places shown by and of the materials provided for, in the plans and specifications therefor to be hereafter prepared by the City Engineer of said City, and furnished to this Council, as hereinafter set forth.

That the exterior boundaries of the district in said City of San Diego to be benefited by said improvement, and to be assessed to pay the costs and expenses thereof, and to be known as the assessment district, are hereby specified as follows, to-wit:

Beginning at the southwesterly corner of Lot 21, La Playa Highlands; thence northerly along the westerly line of La Playa Highlands to an intersection with the northwesterly prolongation of the northeasterly line of Lot 18, La Playa Highlands; thence southeasterly in a direct line to the most westerly corner of Lot 17, La Playa Highlands; thence northeasterly along the northwesterly lines of Lots 17, 16, and 3, La Playa Highlands, to the northwesterly corner of said Lot 3; thence northerly along the westerly lines of Lots 2 and 1, La Playa Highlands, to the northwesterly corner of said Lot 1; thence easterly along the northerly line of said Lot 1 and its easterly prolongation, to the easterly line of San Gorgonio Street; thence southerly along the easterly line of San Gorgonio Street to an intersection with the easterly production of the southerly line of Lot 23, La Playa Highlands; thence westerly in a direct line to the point or place of beginning; excepting therefrom all public streets, roads, alleys, avenues and highways.

Said Council does hereby order that the entire amount of the costs and expenses of said improvement shall be assessed upon the district above described.

That the proposed improvement is hereby referred to the City Engineer of said City, and said City Engineer is hereby directed to make and file, with the Clerk of said Council, a report, in writing, presenting the following:

1. Plans and specifications for the work required in order to make said improvements;

2. An estimate of the cost of said improvements and of the incidental expenses in connection therewith;

3. A diagram showing the district referred to, and also the boundaries and dimentions of the respective subdivisions of the land within said district, each of which subdivisions shall be given a separate number in red ink upon said diagram.

4. A proposed assessment of the total amount of the costs and expenses of the proposed improvement upon the several subdivisions of landsin said district in proportion to the estimated benefits to be received by such subdivisions, respectively, from said improvement. Said assessment shall refer to such subdivisions upon said diagram by the respective red ink numbers thereof, and shall show the names of the owners, if known, other-wise designating them as unknown. No mistake in the name of the owner of any parcel of land shall affect the validity of the assessment thereon.

5. BE IT FURTHER RESOLVED, that this Council by virtue of authority vested in it by provisions of "Lighting District Ordinance of 1938" does hereby determine to exercise the right, to the exclusion of all other bidders, to acquire in the name of the City of San Diego, California, at the sale for any delinquency arising from the non-payment of any ass-essment which shall be made and levied in these proceedings, any lien which shall accrue, or any property which is required to be sold, under the provisions of said ordinance appertaining to said proceedings, for the non-payment of any such assessment or any delinquency incurred by the non-payment thereof.

That the Auditor and Comptroller of the City of San Diego, California, be, and 6. he is hereby designated for the purpose and is hereby directed to attend at any sale of property to be made for any delinquency of any assessment to be made and levied in this proceeding and at such sale he is hereby empowered to bid in and acquire, in the name of the City of San Diego, California, to the exclusion of other bidders, all liens and delinquent property at such delinquent sales.

This proceeding shall be designated as La Playa Lighting District Number One.

Passed and adopted by the said Council of the said City of San Diego, California, this 23rd day of August, 1938, by the following vote, to-wit:

YEAS---Councilmen Crandall, Wansley, Housh, Fish, Stannard, Siebert and Mayor Benbough NAYS---Councilmen None ABSENT-Councilmen None

> ATTEST: P. J. BENBOUGH Mayor of the City of San Diego, California J. M. ASHLEY

City Clerk of the City of San Diego, California By CLARK M. FOOTE, JR., Deputy.

I HEREBY CERTIFY that the above and foregoing resolution was passed by the Council of the said City of San Diego, at the time and by the vote, above stated. J. M. ASHLEY

City Clerk of the City of San Diego, California. By CLARK M. FOOTE, JR., Deputy.

RESOLUTION NO. 68084 DIRECTING NOTICE OF FILING OF ASSESSMENT AND OF THE

TIME AND PLACE OF HEARING THEREOF

RESOLVED, By the Council of The City of San Diego, California: That the City Clerk of said City be, and he is hereby, authorized and directed to give notice of the filing by the City Engineer of said City of his assessment No. 1667, made to cover the costs and expenses of the work done upon Plum Street, between Dumas Street and Browning Street, in said City, under Resolution of Intention No. 67451, adopted April 19th, 1938, by said Council and also of the time and the place, to be therein fixed by said Clerk, when all persons interested in said work or assessment will be heard by said Council, by posting, mailing and publishing such notice in manner and form required by law, requiring all persons interested therein and feeling aggrieved thereby, to file in writing their appeals therefrom, prior to the day fixed for said hearing. Such notice shall be published twice in the SAN DIEGO SUN a newspaper published and circulated daily in said City and hereby designated for that purpose. The first publication of such notice shall be not less than fifteen (15) days before the time fixed for such hearing.

RESOLUTION. NO. 68085

BE IT RESOLVED by the Council of the City of San Diego, as follows: That the deed of Union Trust Company of San Diego, executed in favor of The City of San Diego, bearing date August 12, 1938, conveying to said City an easement and right of way for sewer purposes through, along and across portions of the northeasterly quarter of Pueblo Lot 175 of the Pueblo Lands of San Diego, according to map thereof made by James Pascoe in the year 1870, filed as Miscellaneous Map No. 36 in the office of the County Recorder of San Diego County, California, be, and the same is hereby accepted on the conditions

178

(SEAL)

(SEAL)

therein expressed;

And the City Clerk of said City is hereby authorized and directed to file the said deed of record in the office of the County Recorder of San Diego County, California, together with a certified copy of this resolution.

RESOLUTION NO. 68086

BE IT RESOLVED by the Council of the City of San Diego, as follows:

That the deed of Ozel F. Herreman and Myrtle Herreman, executed in favor of The City of San Diego, bearing date August 12, 1938, conveying to said City an easement and right of way for sewer purposes through, along and across Lots 23 and 24, Block 24, Ocean Beach Addition, according to map thereof No. 279 filed in the office of the County Recorder of San Diego County, California, May 28, 1887, be, and the same is hereby accepted on the conditions therein expressed;

And the City Clerk of said City is hereby authorized and directed to file the said deed of record in the office of the County Recorder of San Diego County, California, together with a certified copy of this resolution.

RESOLUTION NO. 68087

BE IT RESOLVED by the Council of the City of San Diego, as follows: That the deed of John M. Perry and Fay V. Perry, executed in favor of The City of San Diego, bearing date July 14, 1938, conveying to said City an easement and right of way for sewer purposes through, along and across portions of Pueblo Lot 174 of the Pueblo Lands of San Diego, according to map thereof made by James Pascoe in the year 1870, filed as Miscellaneous Map No. 36 in the office of the County Recorder of San Diego County, California, be, and the same is hereby accepted on the conditions therein expressed;

And the City Clerk of said City is hereby authorized and directed to file the said deed of record in the office of the County Recorder of San Diego County, California, together with a certified copy of this resolution.

BE IT RESOLVED by the Council of the City of San Diego, as follows:

That the subordination agreement signed by the Security Trust & Savings Bank of San Diego, dated July 20, 1938, wherein said Security Trust & Savings Bank of San Diego subordinates all its right, title and interest under that certain deed of trust executed by John M. Perry and Fay V. Perry, dated May 6, 1935, recorded May 15, 1935 in Book 399 of Official Records, at page 264, in the office of the County Recorder of San Diego County, to the right of way and easement for sewer purposes heretofore conveyed by said John M. Perry and Fay V. Perry through, along and across portions of Pueblo Lot 174 of the Pueblo Lands of San Diego, according to map thereof made by James Pascoe in the year 1870, filed as Miscellaneous Map No. 36 in the office of said County Recorder, be, and the same is hereby accepted on the conditions therein expressed;

And the City Clerk of said City is hereby authorized and directed to file the said subordination agreement of record in the office of the County Recorder of San Diego County, California, together with a certified copy of this resolution.

RESOLUTION NO. 68089

BE IT RESOLVED by the Council of the City of San Diego, as follows:

That the deed of Chapman Grant and Mabel Grant, executed in favor of The City of San Diego, bearing date July 29, 1938, conveying to said City an easement and right of way for sewer purposes through, along and across a portion of the northeasterly quarter of Pueblo Lot 175 of the Pueblo Lands of San Diego, according to map thereof made by James Pascoe in the year 1870, filed as Miscellaneous Map No. 36 in the office of the County Recorder of said County of San Diego, California, be, and the same is hereby accepted on the conditions therein expressed;

And the City Clerk of said City is hereby authorized and directed to file the said deed of record in the office of the County Recorder of San Diego County, California, together with a certified copy of this resolution.

RESOLUTION NO. 68090

WHEREAS, Chapman Grant and Mabel Grant, husband and wife, did, on the 17th day of January, 1938, grant to The City of San Diego, a municipal corporation, an easement for a right of way through, over and across a portion of Pueblo Lot 176 of the Pueblo Lands of The City of San Diego, for the construction, operation and maintenance of a storm drain, which deed was recorded by The City of San Diego on the 26th day of January, 1938, in Book 740 at page 240 of official records of the County Recorder of San Diego County, and filed in the office of the City Clerk of said City as Document No. 306349, reference to which is hereby made for further particulars; and

WHEREAS, upon the recommendation of the City Engineer of said City of San Diego, the alignment for the construction of said storm drain was changed as shown on Drawing No. 5605-L, filed in the office of the City Engineer, reference to which is hereby made for further particulars; and

WHEREAS, in accordance with said change and recommendation, as aforesaid, the said Chapman Grant and Mabel Grant, husband and wife, granted another easement to The City of San Diego under date of July 29, 1938, for a right of way through, over and across said portion of Pueblo Lot 176 to conform to the changed alignment, as aforesaid, on the express consideration that The City of San Diego would reconvey to said Chapman Grant and Mabel Grant, husband and wife, by quitclaim deed or other proper instrument, the right of way previously granted by them to said City, as aforesaid; NOW, THEREFORE,

BE IT RESOLVED By the Council of The City of San Diego, as follows:

That the exchange of said easements be granted and that the Mayor of The City of San Diego and the City Clerk of said City be, and they are hereby authorized and directed to execute and acknowledge for and on behalf of, and as the act and deed of. The City of San Diego, a municipal corporation, in the County of San Diego, State of California, a quitclaim deed granting and conveying to said Chapman Grant and Mabel Grant all its right, title and interest in and to that certain easement for a right of way for a storm drain through, over and across all that real property situate in the City of San Diego, County of San Diego, State of California, bounded and described as follows, to-wit:

A portion of the northwesterly quarter of Pueblo Lot 176 of the Pueblo Lands of The City of San Diego according to map thereof made by James Pascoe in 1870, a certified copy of which map is filed as Miscellaneous Map No. 36 in the office of the County Recorder of said San Diego County, said easement hereby conveyed being six feet in width, three feet on each side of the following described center line:

Beginning on the easterly line of Rosecrans Street as it now exists and is established on the ground at a point which bears South 18 degrees 29 minutes West a distance of 60.67 feet from the northerly line of Pueblo Lot 175; thence South 77 degrees 13 minutes East a distance of 164 feet, more or less, to an intersection with the easterly line of Pueblo Lot 175, the same being also the Westerly line of said Pueblo Lot 176, the true point of beginning; thence South 77 degrees 13 minutes east a distance of 25 feet, more or less, to an intersection with the mean high tide line of the Bay of San Diego. Passed and adopted by the said Council of the said City of San Diego, California, this 23rd day of August, 1938, by the following vote, to-wit: YEAS---Councilmen Crandall, Wansley, Housh, Fish, Stannard, Siebert and Mayor Benbough NAYS---Councilmen None ABSENT-Councilmen None ATTEST: P. J. BENBOUGH Mayor of The City of San Diego, California. J. M. ASHLEY (SEAL) City Clerk of the City of San Diego, California. By CLARK M. FOOTE, JR., Deputy. I HEREBY CERTIFY that the above and foregoing resolution was passed by the Council of the said City of San Diego, at the time and by the vote, above stated. J. M. ASHLEY City Clerk of the City of San Diego, California. (SEAL) By CLARK M. FOOTE, JR., Deputy.

179

180

RESOLUTION NO. 68091

BE IT RESOLVED by the Council of the City of San Diego, as follows:

That the deed of Chapman Grant and Mabel Grant, executed in favor of The City of San Diego, bearing date July 29, 1938, conveying to said City an easement and right of way for drainage purposes through, along and across a portion of the northeasterly quarter of Pueblo Lot 175 of the Pueblo Lands of San Diego, according to the Map thereof made by James Pascoe in the year 1870, filed as Miscellaneous Map No. 36, in the office of the County Recorder of San Diego County, and a portion of Pueblo Lot 176 of the Pueblo Lands of San Diego, according to said map made by James Pascoe, be, and the same is hereby accepted on the conditions therein expressed;

And the City Clerk of said City is hereby authorized and directed to file the said deed of record in the office of the County Recorder of San Diego County, California, together with a certified copy of this resolution.

RESOLUTION NO. 68092

BE IT RESOLVED by the Council of the City of San Diego, as follows: That the City Engineer is hereby directed to furnish this Council with a description of the district or lands in said City to be affected and benefited by and to be assessed to pay the costs, damages and expenses of the grading, sidewalking and curbing of the easterly side of PACIFIC HIGHWAY, between A Street and Harasthy Street, in the City of San Diego.

RESOLUTION NO. 68093

BE IT RESOLVED by the Council of the City of San Diego, as follows:

That Resolution No. 68063 authorizing the Purchasing Agent of the City of San Diego to advertise for sealed proposals or bids for the purchase of one pump direct connected to motor, for the Point Loma Pumping Station, in accordance with Notice to Bidders, Specifications, Bidding Instructions and Requirements on file in the office of the City Clerk bearing Document No. 309497 be, and is hereby repealed.

BE IT FURTHER RESOLVED that the Purchasing Agent of The City of San Diego be and he is hereby authorized and directed to advertise for sealed proposals or bids for the purchase of one pump directed connected to motor, for the Point Loma Pumping Station, in accordance with Notice to Bidders, Specifications, Bidding Instructions and Requirements on file in the office of the City Clerk bearing Document No. 309650.

RESOLUTION NO. 68094

BE IT RESOLVED by the Council of the City of San Diego, as follows:

That the application for license to conduct Public Dance on premises where intoxicating liquor is sold at 339 West Broadway, filed by Donald Fagett for the Hotel San Diego, under the provisions of Ordinance No. 898, New Series, is hereby granted.

RESOLUTION NO. 68095

BE IT RESOLVED by the Council of the City of San Diego, as follows:

That permission be, and it is hereby granted to Anne L. Caenen, 1970 Wilbur Street, Pacific Beach, to erect a private garage with no side yard in Zone R-1, on Lots 19 to 22 inclusive, Block 10, Monte Villa Tract.

That a variance to the restrictions of Section 8a of Ordinance No. 8924, as amended, of the Ordinances of the City of San Diego, California, be and it is hereby granted, inso far as said restrictions relate to the property mentioned above.

RESOLUTION NO. 68096

BE IT RESOLVED by the Council of the City of San Diego, as follows: That permission is hereby granted to Mrs. Esther Miller, 4115 - 41st Street, to erect and operate a second single family dwelling in Zone R-1 on the N. 189 feet of the S. 310 feet of the W. 226 feet of Lot J, La Mesa Colony.

That a variance to the restrictions of Ordinance No. 13558, of the ordinances of the City of San Diego, California, be and it is hereby granted, insofar as said restrictions relate to the property mentioned above.

RESOLUTION NO. 68097

BE IT RESOLVED by the Council of the City of San Diego, as follows: That the petition of Lottie J. Works, 2840 Adams Avenue, for permission to erect and operate a two-story garage and recreation room in Zone R-4, on Lots 30 and 31, Block G, University Heights, with no side yard, is hereby denied.

RESOLUTION NO. 68098

BE IT RESOLVED by the Council of the City of San Diego, as follows:

That permission be, and it is hereby granted to J. C. White, 2926 L Street, to erect and operate a store building in Zone R-4, on Lots 43 and 44, Block 79, Powers Sub. of NE_4^{-1} of SW_2^{-1} of Fueblo Lot 1153.

That a variance to the restrictions of Ordinance No. 13216, of the ordinances of the City of San Diego, California, be and it is hereby granted to J. C. White, in so far as said restrictions relate to the property mentioned above.

RESOLUTION NO. 68099

BE IT RESOLVED by the Council of the City of San Diego, as follows:

That permission be, and it is hereby granted to Bertha L. Curry, for a period of three years from the date of this resolution, to operate a convalescent home in Zone R-2, on Lots 1 and 2, Block 12, Cleveland Heights, providing that no mental cases are admitted.

That a variance to the restrictions of Ordinance No. 12988, of the ordinances of the City of San Diego, California, be and it is hereby granted, for a period of three years from the date of this resolution, in so far as said restrictions relate to the property mentioned above.

Permission is also granted to erect a sign on the property, providing said sign is acceptable to the Planning Commission.

 18°

BE IT RESOLVED by the Council of the City of San Diego, as follows:

That the petition contained in Document No. 309123, for changing the name of Pepita Street to Pepita Way, is hereby granted.

The City Attorney is hereby authorized to draft an ordinance to make this change of name effective.

RESOLUTION NO. 68101

BE IT RESOLVED by the Council of the City of San Diego, as follows:

That the petition, contained in Document No. 309441, for paving the southerly five hundred and fifty feet of the Alley in Block 148, University Heights, by public proceedings, is hereby granted.

The City Engineer is hereby authorized and directed to furnish a description of the district of lands to be assessed for this proposed improvement.

RESOLUTION NO. 68102

BE IT RESOLVED by the Council of the City of San Diego, as follows: That, subject to the approval of the City Electrical Inspector, permission is hereby granted to San Diego Post #6, American Legion, by John H. Briel, to use and install open type temporary electric wiring and lighting equipment in connection with Golden State Shows, at the foot of Market Street, from September 1st to 11th, 1938, inclusive. Free electrical permit and free inspection is also granted in connection with these shows.

RESOLUTION NO. 68103

BE IT RESOLVED by the Council of the City of San Diego, as follows: That the petition for temporary closing of University Avenue, between First Avenue and Albatross Street, and Front Street, between Robinson Avenue and University Avenue, on September 3rd, 1938, from noon to midnight, to celebrate the opening of University Avenue, and completion of that project, is hereby granted; as petitioned for by the Hillcrest Business Association.

RESOLUTION NO. 68104

BE IT RESOLVED by the Council of the City of San Diego, as follows:

That the offer of Frank Faust to purchase Bonds 17 and 18, Series 610, on Lots 1 and 2, Block 52, Sherman's Addition, for 50% of principal--\$71.61, is hereby accepted, as recommended by the City Funds Commission. Other recommendations of this Commission regarding offers to purchase City-owned bonds, under date of August 19th, 1938, are referred back to the City Treasurer.

RESOLUTION NO. 68105

BE IT RESOLVED by the Council of the City of San Diego, as follows: That the City Engineer of said City be, and he is hereby authorized and directed to take the necessary steps for the establishment of the official grade of Armada Place, in The City of San Diego, California, between Rosecrans Street and Armada Terrace, in accordance with the recommendation of the Director of Public Works, as contained in Document No. 309607, on file in the office of the City Clerk of said City.

- RESOLUTION NO. 68106

BE IT RESOLVED by the Council of the City of San Diego, as follows: (NVESTIGATION That the City Engineer is hereby requested to make a preliminary debt limitation (regarding the proposed improvement of Euclid Avenue, full width, between El Cajon Boulevard and Monroe Avenue.

RESOLUTION NO. 68107

BE IT RESOLVED by the Council of the City of San Diego, as follows: That an appropriation of \$300.00 is hereby authorized from the Promotional Advertising Fund to help send to the Cleveland National Air Races September 3rd to 5th a miniature plane designed locally; as requested by the San Diego Junior Chamber of Commerce under Document No. 309642.

RESOLUTION NO. 68108

BE IT RESOLVED by the Council of the City of San Diego, as follows: That the matter of an appropriation from the Promotional Advertising Fund for entertainment of participants in the Star Boat Races is hereby referred to the City Manager with power to act.

RESOLUTION NO. 68109

BE IT RESOLVED by the Council of the City of San Diego, as follows: That the matter of installing a microphone at the Clerk's desk in the Civic Center council chamber is hereby referred to Councilman John S. Siebert.

RESOLUTION NO. 68110

BE IT RESOLVED by the Council of the City of San Diego, as follows:

That an appropriation of \$300.00 is hereby authorized from the Promotional Advertising Fund toward permissable expenses for the American Legion Post #6 baseball team.

ARESOLUTION NO. 68111

BE IT RESOLVED by the Council of the City of San Diego, as follows: That the City Manager is hereby authorized to notify the Chairman of the Board of Supervisors that the County's share of expenses in connection with the President's visit is \$671.48.

RESOLUTION NO. 68112

BE IT RESOLVED by the Council of the City of San Diego, as follows: That Councilman Bruce R. Stannard is hereby authorized to attend the League of California Municipalities' convention in Santa Barbara, and to incur the necessary expense in connection with the trip.

I HEREBY CERTIFY that the above and foregoing is a full, true and correct copy of Resolutions Nos. 68073 to 68112, inclusive of the Resolutions of the City of San Diego, California, as passed and adopted by the Council of said City on the 23rd day of August, 1938.

> J. M. ASHLEY City Clerk of The City of San Diego, California.

Kelen m. Willig Deputy

BE IT RESOLVED by the Council of the City of San Diego, as follows:

That bills submitted by the San Diego Convention & Tourist Bureau, aggregating \$1,793.60, are hereby approved for payment, as recommended by the City Manager under Document No. 309798. The payment of this amount from the Promotional Advertising Fund is hereby authorized.

> RESOLUTION NO. 68114 APPOINTING TIME AND PLACE FOR HEARING PROTESTS, AND DIRECTING CLERK TO GIVE NOTICE OF SAID HEARING. LA PLAYA LIGHTING DISTRICT NO. 1.

WHEREAS, the City Engineer of the City of San Diego, California, having made and filed on the 26th day of August, 1938, with the Clerk of the Council of said City of San Diego, a report, in writing, as required by Resolution of Intention No. 68083, adopted by said Council on the 23rd day of August, 1938, and on file in the office of the City Clerk of said City, and said Clerk having presented the said report to said Council for consideration, and said report appearing in all particulars to be in the form and substance required by law, NOW, THEREFORE, BE IT RESOLVED by the Council of the City of San Diego, as follows:

That Tuesday, the 27th day of September, 1938, at 10:00 o'clock in the fore noon of said day and the Council Chamber on the second floor of the City Hall, situate on the southwest corner of Fifth Avenue and G Street, in said City of San Diego, be, and the same hereby are, appointed as the time and place for hearing protests in relation to the following proposed improvement, to-wit:

The furnishing of electric current for the lighting of the ornamental street lights located on the following streets, in the City of San Diego, California, to-wit:

The westerly side of SAN GORGONIO STREET, between the westerly prolongation of the southerly line of Block 127, La Playa and the westerly prolongation of the northerly line of Block 150, La Playa;

LA CRESENTIA DRIVE, for its entire length; and

SAN REMO WAY, for its entire length;

Such furnishing of electric current shall be for a period of one year from and including November 25, 1938, to-wit, to and including November 24, 1939.

And said Clerk of said Council is hereby directed to cause to be conspicuously posted along all streets and parts of streets and other public places and rights of way owned or held by said City where any work or improvement described in said Resolution of Intention is to be done or made, notices of the passage of said Resolution of Intention and of the filing of said report, in the manner and in the form required by law, and shall also cause a notice similar in substance to be published by two consecutive insertions in the San Diego Sun, a daily newspaper published and circulated in the City of San Diego, said newspaper being hereby designated by said Council for that purpose.

And said Clerk is hereby further directed to post and publish the said notice, as above provided, at least ten days before the date set for the hearing of said protests. Passed and adopted by the said Council of the said City of San Diego, California,

this 31st day of August, 1938, by the following vote, to-wit: YEAS-Councilmen: Crandall, Wansley, Housh, Fish, Stannard, Siebert and Mayor Benbough NAYS-Councilmen: None ABSENT-Councilmen: None

ATTEST: P.J.BENBOUGH

Mayor of the City of San Diego, California J.M.ASHLEY

City Clerk of the City of San Diego, California By CLARK M. FOOTE, JR

(SEAL)

Deputy.

I HEREBY CERTIFY that the above and foregoing resolution was passed by the Council of the said City of San Diego, at the time and by the vote, above stated. J.M.ASHLEY City Clerk of the City of San Diego, California (SEAL)

By CLARK M. FOOTE, JR

Deputy.

RESOLUTION NO. 68115 APPOINTING TIME AND PLACE FOR HEARING PROTESTS, AND DIRECTING CLERK TO GIVE NOTICE OF SAID HEARING. LOGAN AVENUE LIGHTING DISTRICT NO. 1.

WHEREAS, the City Engineer of the City of San Diego, California, having made and filed on the 22nd day of August, 1938, with the Clerk of the Council of said City of San Diego, a report, in writing, as required by Resolution of Intention No. 68038, adopted by said Council on the 16th day of August, 1938, and on file in the office of the City Clerk of said City, and said Clerk having presented the said report to said Council for considera tion, and said report appearing in all particulars to be in the form and substance required by law, NOW, THEREFORE,

BE IT RESOLVED by the Council of the City of San Diego, as follows:

That Tuesday, the 27th day of September, 1938, at 10:00 o'clock in the fore noon of said day, and the Council Chamber on the second floor of the City Hall, situate on the southwest corner of Fifth Avenue and G Street, in said City of San Diego, be, and the same hereby are, appointed as the time and place for hearing protests in relation to the following proposed improvement, to-wit:

The furnishing of electric current for the lighting of the ornamental street lights located on the following streets in the City of San Diego, California, to-wit:

LOGAN AVENUE, between the northwesterly line of Evans Street and the easterly line of 26th Street; and

26TH STREET, between the westerly prolongation of the southerly line of Marcy Avenue and the northerly line of National Avenue.

Such furnishing of electric current shall be for a period of one year from and including November 16, 1938, to-wit, to and including November 15, 1939.

And said Clerk of said Council is hereby directed to cause to be conspicuously posted along all streets and parts of streets and other public places and rights of way owned or held by said City where any work or improvement described in said Resolution of Intention is to be done or made, notices of the passage of said Resolution of Intention and of the filing of said report, in the manner and in the form required by law, and shall also cause a notice similar in substance to be published by two consecutive insertions in the San Diego Sun, a daily newspaper published and circulated in the City of San Diego, said newspaper being hereby designated by said Council for that purpose.

And said Clerk is hereby further directed to post and publish the said notice, as above provided, at least ten days before the date set for the hearing of said protests.

Passed and adopted by the said Council of the said City of San Diego, California, this 31st day of August, 1938, by the following vote, to-wit: YEAS-Councilmen: Crandall, Wansley, Housh, Fish, Stannard, Siebert and Mayor Benbough NAYS-Councilmen: None ABSENT-Councilmen: None ATTEST: P.J.BENBOUGH Mayor of the City of San Diego, California J.M.ASHLEY (SEAL) City Clerk of the City of San Diego; California By CLARK M. FOOTE, JR Deputy. I HEREBY CERTIFY that the above and foregoing resolution was passed by the Council of the said City of San Diego, at the time and by the vote, above stated. J.M.ASHLEY City Clerk of the City of San Diego, California (SEAL) By CLARK M. FOOTE, JR Deputy. RESOLUTION OF AWARD NO. 68116 OCEAN BEACH LIGHTING DISTRICT NO. 1. RESOLVED that the Council of the City of San Diego, California, having in open session on the 23rd day of August, 1938, opened, examined and publicly declared all sealed proposals or bids offered for doing the following work, to-wit: The furnishing of electric current for the lighting of the ornamental street lights located on the following streets, in the City of San Diego, California, to-wit: ABBOTT STREET, between Newport Avenue and West Point Loma Boulevard; NEWPORT AVENUE, between Abbott Street and Sunset Cliffs Boulevard; SANTA MONICA AVENUE, between Abbott Street and Bacon Street; BACON STREET, between Newport Avenue and Santa Monica Avenue; and VOLTAIRE STREET, between Abbott Street and Froude Street. Such furnishing of electric current shall be for the period of one year, from and including August 14, 1938, to-wit, to and including August 13, 1939. All of said work shall be done strictly in accordance with the plans and specifications contained in the report of the City Engineer of said City, being document entitled, "Engineer's Report and Assessment for Ocean Beach Lighting District No. 1," filed June 17, 1938 in the office of the City Clerk of said City. Said Council hereby rejects all of said proposals or bids, except the next herein mentioned, and hereby awards the contract for said work to the lowest responsible bidder, to-wit: To SAN DIEGO CONSOLIDATED GAS & ELECTRIC COMPANY, at the prices specified in its bid for said work, on file in the office of the Clerk of said City of San Diego, to-wit: ONE THOUSAND ONE HUNDRED TWENTY-FOUR AND 40/100 DOLLARS (\$1,124.40). And said Council does hereby require and fix the sum of TWO HUNDRED EIGHTY-TWO DOLLARS (\$282.00) as the penal sum of the undertaking to be given for the faithful performance of the contract for the doing of said work. The Clerk of said City of San Diego is hereby directed to serve written notice upon the said SAN DIEGO CONSOLIDATED GAS & ELECTRIC COMPANY, the bidder depositing the said lowest responsible bid, that the contract has been awarded to said bidder, for the doing of said work. AND BE IT FURTHER RESOLVED, that a majority of the members of the Council of said City of San Diego be, and they are, authorized and directed to enter into said contract with said SAN DIEGO CONSOLIDATED GAS & ELECTRIC COMPANY on behalf of said City of San Diego. Passed and adopted by the said Council of the said City of San Diego, California, this 31st day of August, 1938, by the following vote, to-wit: YEAS-Councilmen: Crandall, Wansley, Housh, Fish, Stannard, Siebert and Mayor Benbough NAYS-Councilmen: None ABSENT-Councilmen: None ATTEST: P.J. BENBOUGH Mayor of the City of San Diego, California. J.M.ASHLEY (SEAL) City Clerk of the City of San Diego, California By CLARK M. FOOTE, JR Deputy. I HEREBY CERTIFY that the above and foregoing resolution was passed by the Council of the said City of San Diego, at the time and by the vote, above stated. J.M.ASHLEY City Clerk of the City of San Diego, California (SEAL) By CLARK M. FOOTE, JR Deputy.

183

RESOLUTION ORDERING WORK NO. 68117

ROBINSON AVENUE

RESOLVED by the Council of the City of San Diego, California, that the public interest and convenience of said City require the work hereinafter described to be done, and the time prescribed during which objections to said work and improvement might be made having expired, and no objection thereto having been made, and said Council hereby finding that no assessment is necessary therefor:

NOW, THEREFORE, the said Council hereby orders the following work to be done in said City, to-wit:

Ĩ

The closing of that portion of ROBINSON AVENUE bounded and described as follows: Beginning at the intersection of the northerly line of said Robinson Avenue with the west line of Tenth Avenue; thence north along the west line of said Tenth Avenue a distance of 0.30 feet to a point on a curve concaved northerly having a radius of 470.00 feet, the radial line of which makes an angle of 1° 15' 53" to the right from said west line of Tenth Avenue from said point of curve; thence westerly along the arc of said curve through a central angle of 5° 01' 51" a distance of 41.27 feet to an intersection with the northeasterly line of said Robinson Avenue, said point being the true point of beginning; thence continuing westerly along the arc of said curve through a central angle of 7° 16' 37" a distance of 59.69 feet to a point on the southerly prolongation of the east line of Oneida Place distant thereon 9.05 feet southerly from the northerly line of said Robinson Avenue; thence north along the southerly prolongation of the east line of oneida Place distant thereon 9.05 feet southerly from the northerly line of said Robinson Avenue; thence north along the southerly prolongation of the east line of said Robinson Avenue; thence north along the southerly prolongation of the east line of said northerly line of said Robinson Avenue; thence easterly and southeasterly along the northerly and northeasterly line of said Robinson Avenue to the true point of beginning. And the said portion of said street is hereby closed.

Passed and adopted by the said Council of the said City of San Diego, California, this 31st day of August, 1938, by the following vote, to-wit: YEAS-Councilmen: Crandall, Wansley, Housh, Fish, Stannard, Siebert and Mayor Benbough NAYS-Councilmen: None ABSENT-Councilmen: None ATTEST: P.J.BENBOUGH Mayor of the City of San Diego, California J.M.ASHLEY City Clerk of the City of San Diego, California (SEAL) By CLARK M. FOOTE, JR Deputy. I HEREBY CERTIFY that the above and foregoing resolution was passed by the Council of the said City of San Diego, at the time and by the vote, above stated. J.M.ASHLEY City Clerk of the City of San Diego, California (SEAL) By CLARK M. FOOTE, JR Deputy. RESOLUTION NO. 68118 SPECIAL ASSESSMENT PROCEEDINGS FOR THE IMPROVEMENT OF NORTH AND SOUTH ALLEY IN BLOCK 38, NORMAL HEIGHTS. WHEREAS, this Council did by its Resolution No. 67860, do and determine all the things required by Sections 2 and 13 of the "Special Assessment Investigation, Limitation and Majority Protest Act of 1931"; and WHEREAS, the owners of more than fifteen per cent of the area of the proposed assessment district, as described in said Resolution No. 67860, did by their return post cards demand the investigation provided for by said Act, NOW, THEREFORE, BE IT RESOLVED by this Council that it be, and it is hereby determined that the owners of more than fifteen per cent of the area of said assessment district by their return post cards did demand the making of the investigation as provided by said Act. BE IT FURTHER RESOLVED that the City Engineer of said City be, and he is hereby authorized and directed to prepare a written report upon the proposed improvement of the NORTH AND SOUTH ALLEY IN BLOCK 38, NORMAL HEIGHTS, between the north line of Madison Avenue and the south line of the east and west alley in said Block 38, in the City of San Diego, California, which report shall contain, in addition to the matters mentioned in Section 2 of said Act, the following information, to-wit: A. Map, plat or diagram showing: 1. The nature, location and extent of the improvement. 2. Each separate lot or parcel of land to be assessed. B. The total estimated improvement cost: 1. Incidental expenses to be separately shown. 2. Cost of each class of construction must be separately shown. C. Assessed value as per latest equalized County Assessment Roll. 1. Of each parcel to be assessed. 2. The total assessed value of all lands to be assessed. D. The total assessed value of improvements within the district. E. Total true value of all lands to be assessed, determined as per Section 2 of said Act. F. The true value of each parcel of the lands to be assessed. G. The per parcel, and the total outstanding special assessments (exclusive of interest and penalties); showing: 1. Direct special assessments (as under 1911 Street Act). 2. Unpaid, levied advalorem special assessments. H. Unlevied advalorem special assessments which will be levied upon each parcel of land to be assessed to pay principal of bonds theretofore issued. 1. Estimated on each parcel of land to be assessed. 2. Total estimated amount of such special assessments upon all the lands to be assessed. Said estimates to be proportioned according to the assessed value on said last equalized assessment roll; and also proportioned according to zones (if any), and the percentages of such zones. I. Estimated direct and advalorem special assessments in all proceedings in which a resolution ordering work has been adopted, but assessment unlevied, showing: 1. Such estimates against each parcel of land to be assessed. 2. Total upon all the parcels of land to be assessed. The advalorem assessments to be computed in the manner provided in paragraph (i) of Section 3 of said Limitation Act. J. Estimated assessments to be levied in this proceeding as follows: 1. Estimated assessments upon each parcel of land to be assessed.

2. Total assessment to be levied upon all the lands to be assessed.

K. Serial bonds to be issued to represent assessments of \$25.00 or over.

184

1. Number of years to run. 2. Actual rate of interest. The full report to be made in conformity with the provisions of the "Special Assessment Investigation, Limitation and Majority Protest Act of 1931," and particularly with Section 3 thereof, and delivered to the Council. Passed and adopted by the said Council of the said City of San Diego, California, this 31st day of August, 1938, by the following vote, to-wit: YEAS-Councilmen: Crandall, Wansley, Housh, Fish, Stannard, Siebert and Mayor Benbough NAYS-Councilmen: None ABSENT-Councilmen: None ATTEST: P.J.BENBOUGH Mayor of the City of San Diego, California J.M.ASHLEY City Clerk of the City of San Diego, California (SEAL) By CLARK M. FOOTE, JR Deputy. I HEREBY CERTIFY that the above and foregoing Resolution was passed by the Council of the said City of San Diego, at the time and by the vote, above stated. J.M.ASHLEY City Clerk of the City of San Diego, California (SEAL) By CLARK M. FOOTE, JR Deputy. RESOLUTION OF INTENTION NO. 68119 EL CAJON BOULEVARD LIGHTING DISTRICT NUMBER ONE RESOLVED, that it is the intention of the Council of the City of San Diego, California, pursuant to the provisions of the "Lighting District Ordinance of 1938", to order the following work to be done and improvement to be made in said City, to-wit:

The furnishing of electric current for the lighting of the ornamental street lights located on EL CAJON BOULEVARD between the west line of Texas Street and the west line of Fairmount Avenue.

Such furnishing of electric current shall be for the period of one year from and including December 1, 1938, to-wit, to and including November 30, 1939.

185

Said work of improvement shall be done in all respects according to, at the places shown by, and of the materials provided for, in the plans and specifications therefor to be hereafter prepared by the City E_{n} gineer of said City, and furnished to this Council, as hereinafter set forth.

That the exterior boundaries of the district in said City of San Diego to be benefited by said improvement, and to be assessed to pay the costs and expenses thereof, and to be known as the assessment district, are hereby specified as follows, to-wit: Beginning at a point on the west line of Texas Street distant 25 feet north of

Beginning at a point on the west line of Texas Street distant 25 feet north of the north line of El Cajon Boulevard; thence east along a line parallel to and distant 25 feet north of the north line of El Cajon Boulevard to the westerly line of Boundary Street; thence southeasterly in a direct line to a point on the easterly line of Boundary Street distant 26.09 feet northerly from the north line of El Cajon Boulevard; thence east along a line parallel to and distant 25 feet north of the north line of El Cajon Boulevard to the west line of Fairmount Avenue; thence south along the west line of Fairmount Avenue to a point distant 25 feet south of the south line of El Cajon Boulevard; thence west along a line parallel to and distant 25 feet south of the south line of El Cajon Boulevard to the west line of Texas Street; thence north along the west line of Texas Street to the point or place of beginning; excepting therefrom all public streets, poads, alleys, avenues and high ways.

Said Council does hereby order that the entire amount of the costs and expenses of said improvement shall be assessed upon the district above described.

That the proposed improvement is hereby referred to the City Engineer of said City, and said City Engineer is hereby directed to make and file, with the Clerk of said Council, a report, in writing, presenting the following:

1. Plans and specifications for the work required in order to make said improvements;

2. An estimate of the cost of said improvement and of the incidental expenses in connection therewith;

3. A diagram showing the district referred to, and also the boundaries and dimensions of the respective subdivisions of the land within said district, each of which subdivisions shall be given a separate number in red ink upon said diagram.

4. A proposed assessment of the total amount of the costs and expenses of the proposed improvement upon the several subdivisions of land in said district in proportion to the estimated benefits to be received by such subdivisions, respectively, from said improve ment. Said assessment shall refer to such subdivisions upon said diagram by the respective red ink numbers thereof, and shall show the names of the owners, if known, otherwise designating them as unknown. No mistake in the name of the owner of any parcel of land shall affect the validity of the assessment thereon.

5. BE IT FURTHER RESOLVED, that this Council by virtue of authority vested in it by provisions of "Lighting District Ordinance of 1938" does hereby determine to exercise the right, to the exclusion of all other bidders, to acquire in the name of the City of San Diego, California, at the sale for any delinquency arising from the non-payment of any assessment which shall be made and levied in these proceedings, any lien which shall accrue, or any property which is required to be sold, under the provisions of said ordinance appertaining to said proceedings, for the non-payment of any such assessment or any delinquency incurred by the non-payment thereof.

6. That the Auditor and Comptroller of the City of San Diego, California, be, and he is hereby designated for the purpose and is hereby directed to attend at any sale of property to be made for any delinquency of any assessment to be made and levied in this proceeding and at such sale he is hereby empowered to bid in andacquire, in the name of the City of San Diego, California, to the exclusion of other bidders, all liens and delinquent property at such delinquent sales.

This proceeding shall be designated as El Cajon Boulevard Lighting District Number One.

Passed and adopted by the said Council of the said City of San Diego, California, this 31st day of August, 1938, by the following vote, to-wit: YEAS-Councilmen: Crandall, Wansley, Housh, Fish, Stannard, Siebert and Mayor Benbough NAYS-Councilmen: None ABSENT-Councilmen: None

ATTEST: P.J.BENBOUGH

Mayor of the City of San Diego, California J.M.ASHLEY

City Clerk of the City of San Diego, California By CLARK M. FOOTE, JR

Deputy.

(SEAL)

cil of the said City of San Diego, at the time and by the vote, above stated. J.M.ASHLEY (SEAL) City Clerk of the City of San Diego, California By CLARK M. FOOTE, JR Deputy.

RESOLUTION NO. 68120

BE IT RESOLVED by the Council of the City of San Diego, as follows: That the loading and unloading zone at 730 F Street be, and it is hereby abolished. This zone was originally eighteen feet in length.

I HEREBY CERTIFY that the above and foregoing resolution was passed by the Coun-

RESOLUTION NO. 68121

BE IT RESOLVED by the Council of the City of San Diego, as follows:

That the deed of Fred R. Blecksmith and Margaret S. Blecksmith, executed in favor of the City of San Diego, bearing date August 24, 1938, conveying to said City an easement and right of way for sewer purposes through, along and across the northwesterly half of Lot 2, in Block 22 of Roseville, according to Map thereof No. 165, filed in the office of the County Recorder of San Diego County, California, be, and the same is hereby accepted on the conditions therein expressed;

And the City Clerk of said City is hereby authorized and directed to file the said deed of record in the office of the County Recorder of San Diego County, California, together with a certified copy of this resolution.

BE IT RESOLVED by the Council of the City of San Diego, as follows:

That the deed of W.F.Koehler and Nettie M. Koehler, executed in favor of the City of San Diego, bearing date August 23, 1938, conveying to said City an easement and right of way for sewer purposes through, along and across Lot 18, Block 38, Normal Heights, according to Map thereof No. 985 filed in the office of the County Recorder of San Diego County, California, May 9, 1906, be, and the same is hereby accepted on the conditions therein expressed;

And the City Clerk of said City is hereby authorized and directed to file the said deed of record in the office of the County Recorder of San Diego County, California, together with a certified copy of this resolution.

RESOLUTION NO. 68123

BE IT RESOLVED by the Council of the City of San Diego, as follows:

That the deed of Earl Peck Finney and Georgiana M. Finney, executed in favor of The City of San Diego, bearing date July 5, 1938, conveying to said City an easement and right of way for sewer purposes through, along and across a portion of the northerly 50.00 feet of Pueblo Lot 174 of the Pueblo Lands of San Diego, according to map thereof made by James Pascoe in the year 1870, filed as Miscellaneous Map No. 36 in the office of the County Recorder of San Diego County, California, be, and the same is hereby accepted on the conditions therein expressed;

And the City Clerk of said City is hereby authorized and directed to file the said deed of record in the office of the County Recorder of San Diego County, California, together with a certified copy of this resolution.

RESOLUTION NO. 68124

BE IT RESOLVED by the Council of the City of San Diego, as follows:

That the deed of Fidelia Conard Hanna, executed in favor of The City of San Diego, bearing date July 19, 1938, conveying to said City an easement and right of way for sewer purposes through, along and across a portion of the northerly 100 feet of the southerly 300 feet of Pueblo Lot 177 of the Pueblo Lands of San Diego, according to Map thereof made by James Pascoe in the year 1870, filed as Miscellaneous Map No. 36 in the office of the County Recorder of San Diego County, California, be, and the same is hereby accepted on the conditions therein expressed;

And the City Clerk of said City is hereby authorized and directed to file the said deed of record in the office of the County Recorder of San Diego County, California, together with a certified copy of this resolution.

RESOLUTION NO. 68125

BE IT RESOLVED by the Council of the City of San Diego, as follows:

That the deed of Mildred Conard, executed in favor of the City of San Diego, bearing date August 19, 1938, conveying to said City an easement and right of way for sewer purposes through, along and across a portion of the southerly 100.00 feet of Pueblo Lot 177 of the Pueblo Lands of San Diego, according to the Map thereof made by James Pascoe in the year 1870, filed as Miscellaneous Map No. 36 in the office of the County Recorder of San Diego County, California, be, and the same is hereby accepted on the conditions therein expressed;

And the City Clerk of said City is hereby authorized and directed to file the said deed of record in the office of the County Recorder of San Diego County, California, together with a certified copy of this resolution.

RESOLUTION NO. 68126

BE IT RESOLVED by the Council of the City of San Diego, as follows: That the deed of Harold S. Conard and Ruth I. Conard, executed in favor of the City of San Diego, bearing date August 19, 1938, conveying to said City an easement and right of way for sewer purposes through, along and across a portion of the northerly 100.00 feet of the southerly 200.00 feet of Pueblo Lot 177 of the Pueblo Eands of San Diego, according to the Map thereof made by James Pascoe in the year 1870, filed as Miscellaneous Map No. 36 in the office of the County Recorder of San Diego County, California, be, and the same is hereby accepted on the conditions therein expressed;

And the City Clerk of said City is hereby authorized and directed to file the said deed of record in the office of the County Recorder of San Diego County, California, together with a certified copy of this resolution.

RESOLUTION NO. 68127

BE IT RESOLVED by the Council of the City of San Diego, as follows:

That the deed of Dewey J. Morrow, Alice Lane Morrow and Veterans' Welfare Board of the State of California, executed in favor of the City of San Diego, bearing date August 15, 1938, conveying to said City an easement and right of way for sewer purposes through, along and across a portion of the southerly 50.00 feet of the northerly 150.00 feet of Bueblo Lot 174 of the Pueblo Lands of San Diego, according to the Map thereof made by James Pascoe in the year 1870, filed as Miscellaneous Map No. 36 in the office of the County Recorder of San Diego County, California, be, and the same is hereby accepted on the conditions therein expressed;

And the City Clerk of said City is hereby authorized and directed to file the said deed of record in the office of the County Recorder of San Diego County, California, together with a certified copy of this resolution.

RESOLUTION NO. 68128

BE IT RESOLVED by the Council of the City of San Diego, as follows:

That the deed of Germaine Challet, executed in favor of the City of San Diego, bearing date August 23, 1938, conveying to said City an easement and right of way for sewer purposes through, along and across the easterly 4 feet of Lot 48, in Block 174 of the San Diego Land and Town Addition, according to Map thereof No. 379 filed in the office of the County Recorder of San Diego County, California, October 30, 1886, be, and the same is hereby accepted on the conditions therein expressed;

And the City Clerk of said City is hereby authorized and directed to file the said deed of record in the office of the County Recorder of San Diego County, California, together with a certified copy of this resolution.

RESOLUTION NO. 68129

BE IT RESOLVED by the Council of the City of San Diego, as follows: That the subordination agreement signed by The First National Trust and Savings

Bank of San Diego, bearing date May 12, 1938, wherein said bank subordinates all its right, title and interest under a certain trust deed executed by Cornelia D. Gentry and Robert E. Gentry, dated October 16, 1935 and recorded October 26, 1935 in Book 449, page 54 of Official Records in the Office of the County Recorder of San Diego County, California, to the right of way and easement for street purposes heretofore conveyed to said City through, along and across a portion of Lot 81 of La Jolla Vista, according to Map thereof No. 1762, filed in the office of said County Recorder August 1, 1923, and a portion of Lot 1285 of the Pueblo Lands of San Diego, according to map thereof made by James Pascoe in 1870, a copy of which said map was filed in the office of the Recorder of said San Diego County November 14 and is known as Miscellaneous Map No. 36, be, and the same is hereby accepted on the conditions therein expressed;

187

And the City Clerk of said City is hereby authorized and directed to file the said subordination agreement of record in the office of the County Recorder of San Diego County, California, together with a certified copy of this resolution.

RESOLUTION NO. 68130

BE IT RESOLVED by the Council of the City of San Diego, as follows: That the subordination agreement signed by Corporation of America, dated May 16, 1938, wherein said Corporation of America subordinates all its right, title and interest un der a certain trust deed executed by Ethel McBee Collins and Karrick P. Collins, dated February 17, 1936 and recorded February 20, 1936 in Book 467, page 409 of Official Records in the Office of the County Recorder of San Diego County, California, to the right of way and easement for street purposes heretofore conveyed to the City of San Diego through, along and across a portion of Lot 81 of La Jolla Vista, according to map thereof No. 1762 filed in the office of said County Recorder August 1, 1923, and a portion of Lot 1285 of the Pueblo Lands of San Diego, according to map thereof made by James Pascoe in 1870, a copy of which said map was filed in the office of said County Recorder November 14, 1921, and is known as Miscellaneous Map No. 36, be, and the same is hereby accepted on the conditions therein expressed; and the City Clerk of said City is hereby authorized and directed to file the said subordination agreement of record in the office of the County Recorder of San Diego County, California, together with a certified copy of this resolution.

RESOLUTION NO. 68131

BE IT RESOLVED by the Council of the City of San Diego, as follows: That the Subordination Agreement signed by the Bank of America National Trust & Savings Association, dated May 21, 1938, wherein said Association subordinates all its right, title and interest under a certain trust deed executed by Jennie McP. Talcott on October 1, 1936 and recorded October 10, 1936 in Book 567, page 402 of Official Records in the office of the County Recorder of San Diego County, California, to the right of way and easement heretofore conveyed to the City of San Diego for street purposes through, along and across a portion of Lot 81 of La Jolla Vista, according to Map thereof No. 1762, filed in the office of said County Recorder August 1, 1923, and a portion of Lot 1285 of the Pueblo Lands of San Diego, according to Map thereof made by James Pascoe in 1870, a copy of which said map was filed in the office of said County Recorder November 14, 1921, and is known as Miscellaneous Map No. 36, be, and the same is hereby accepted on the conditions therein expressed; and the City Clerk of said City is hereby authorized and directed to file the said subordination agreement of record in the office of the County Recorder of San Diego County, California, together with a certified copy of this resolution.

RESOLUTION NO. 68132

BE IT RESOLVED by the Council of the City of San Diego, as follows:

That the deed of Blanche E. Rose, Jennie McP. Talcott, Marguerite B. Rose, Cornelia D. Gentry, Ruth White Lowry, Arabell Hemingway Shepard, Franklin White Hemingway, Margaret B. Richert, Lyda Pearce Rasmussen, Sallye P. Parker and Ethel McBee Collins, bearing dates of attestation May 5, 1938, February 25, 1938 and March 1, 1938, conveying to said City of San Diego an easement and right of way for street purposes through, along and across a por-tion of Lot 81 of La Jolla Vista, according to Map thereof No. 1762, filed in the office of the County Recorder of San Diego County, California, August 1, 1923, and a portion of Lot 1285 of the Pueblo Lands of San Diego, according to Map thereof made by James Pascoe in 1870. a copy of which said Map was filed in the office of county Recorder Nervice 14 1870, a copy of which said Map was filed in theoffice of said County Recorder November 14. 1921 and is known as Miscellaneous Map No. 36, be, and the same is hereby accepted on the conditions therein expressed; and the lands therein conveyed are hereby set aside and dedicated to the public use as and for a public street and the same are hereby named HYPATIA DRIVE; And the City Clerk of said City is hereby authorized and directed to file the said deed of record in the office of the County Recorder of San Diego County, California, togeth er with a certified copy of this resolution.

BE IT RESOLVED by the Council of the City of San Diego, as follows: That the deed of Blanche E. Rose, Jane Rose Threlkeld, Marguerite B. Rose, Esther B. Watts, Alice Day Boyesen, Eddy J. Littlefield and Jessie C. Littlefield, executed in favor of the City of San Diego, bearing dates of attestation April 22, 1938, May 6, 1938 and April 14, 1938, conveying to the City of San Diego an easement and right of way for street purposes through, along and across portions of Lots 1285 and 1286 of the Pueblo Lands of San Diego, according to Map thereof made by James Pascoe in 1870, a copy of which said Map was filed in the office of the County Recorder of San Diego County November 14, 1921, and is known as Miscellaneous Map No. 36, be, and the same is hereby accepted on the conditions therein expressed; and the lands therein conveyed are hereby set aside and dedicated to the public use as and for a public street, and the same are hereby named LITTLE STREET:

And the City Clerk of said City is hereby authorized and directed to file the said deed of record in the office of the County Recorder of San Diego County, California, togeth er with a certified copy of this resolution.

$R \equiv S O L U T I O N NO. 68134$

BE IT RESOLVED by the Council of the City of San Diego, as follows: That the deed of Blanche E. Rose, Marguerite B. Rose and George Clarke Rose, executed in favor of the City of San Diego, bearing date May 12, 1938, conveying to said City of San Diego an easement and right of way for street purposes through, along and across por tions of Lots 1281, 1285 and 1286 of the Pueblo Lands of San Diego, according to Map thereof made by James Pascoe in 1870, a copy of which Map was filed in the office of the County Recorder of San Diego County, California, November 14, 1921, and is known as Miscellaneous Map No. 36, be, and the same is hereby accepted on the conditions therein expressed; and the lands therein conveyed are hereby set aside and dedicated to the public use as and for a public street, and the same are hereby named AVENIDA ALAMAR;

And the City Clerk of said City is hereby authorized and directed to file the said deed of record in the office of the County Recorder of San Diego County, California, together with a certified copy of this resolution.

RESOLUTION NO. 68135 BE IT RESOLVED by the Council of the City of San Diego, as follows:

That the deed of Ruth White Lowry, Esther B. Watts, Blanche E. Rose, Jane Rose Threlkeld, Marguerite B. Rose and Margaret B. Richert, executed in favor of the City of San Diego, bearing date February 23, 1938, conveying to said City an easement and right of way for street purposes through, along and across portions of Lots 1285 and 1286 of the Pueblo Lands of San Diego, according to Map thereof made by James Pascoe in 1870, a copy of which said Map was filed in the office of the County Recorder of San Diego County, California, November 14, 1921, and is known as Miscellaneous Map No. 36, be, and the same is hereby accepted on the conditions therein expressed; and the lands therein conveyed are hereby set aside and dedicated to the public use as and for a public street, and the same is hereby named ROSELAND DRIVE;

And the City Clerk of said City is hereby authorized and directed to file the said deed of record in the office of the County Recorder of San Diego County, California, together with a certified copy of this resolution.

RESOLUTION NO. 68136

BE IT RESOLVED by the Council of the City of San Diego, as follows:

That the deed of Josephine H. Green, executed in favor of the City of San Diego, bearing date June 27, 1938, conveying to said City an easement and right of way for street purposes through, along and across a portion of Lot 1285 of the Pueblo Lands of San Diego, according to the map thereof made by James Pascoe in 1870, a copy of which said map was filed in the office of the Recorder of San Diego County, November 14, 1921, and is known as Miscellaneous Map No. 36, be, and the same is hereby accepted on the conditions therein expressed; and the lands therein conveyed are hereby set aside and dedicated to the public use as and for a public street, and the same is hereby named HYPATIA DRIVE;

And the City Clerk of said City is hereby authorized and directed to file the said deed of record in the office of the County Recorder of San Diego County, California, together with a certified copy of this resolution.

RESOLUTION NO. 68137 WHEREAS, the Harbor Commission of the City of San Diego, pursuant to the powers vested in said Commission by Section 54 of the Charter of said City, has entered into a lease of certain portions of the tidelands with RYAN AERONAUTICAL COMPANY, a corporation, for a period of thirty-five (35) years, beginning on the 1st day of September, 1938, and ending on the 31st day of August, 1973, upon the terms and conditions contained in the form of lease, copy of which is hereto attached and made a part of this resolution. NOW. THERE-FORE,

BE IT RESOLVED by the Council of the City of San Diego, as follows:

That said lease, copy of which is hereto attached, between the Harbor Commission of the City of San Diego and Ryan Aeronautical Company, a corporation, be, and the same is hereby in all respects ratified, confirmed and approved. BE IT FURTHER RESOLVED that the City Clerk be, and he is hereby directed to cause

certified copies of this resolution to be attached to the original and duplicate original of said lease.

Approved as to form by: H.B.DANIEL

LEASE

THIS INDENTURE OF LEASE, made and entered into this 18th day of August, 1938, by and between THE CITY OF SAN DIEGO, a municipal corporation in the County of San Diego, State of California, acting by and through the Harbor Commission of said City, as Lessor, herein-

after called the City, and RYAN AERONAUTICAL COMPANY, a corporation, as Lessee, WITNESSETH: That the City, lessor as aforesaid, does by these presents demise and let unto the lessee, upon the terms and conditions and for the uses and purposes hereinafter recited, and the lessee hereby hires and accepts from the City, upon the terms and conditions and for the uses and purposes hereinafter recited, all those lands bordering and extending into the Bay of San Diego, and being a portion of those lands conveyed to The City of San Diego by the State of California under the provisions of that certain Act of the Legislature, entitled, "An Act conveying certain tidelands and lands lying under inland navigable waters situate in the Bay of San Diego to the City of San Diego in furtherance of navigation and commerce and the fisheries, and providing for the government, management and control thereof," approved on the first day of May, 1911, and as subsequently amended, particularly described as follows, to-wit:

Beginning at the intersection of the southeasterly line of Quince Street with the southwesterly line of California Street; thence southwesterly along the southeasterly line of Quince Street and the southwesterly prolongation thereof a distance of 348 feet to a point thence southeasterly on a line parallel to and distant 348 feet southwesterly from the southwesterly line of California Street a distance of 27 feet to a point, said point being the true point or place of beginning; thence continuing southeasterly on a line parallel to and distant 348 feet southwesterly from the southwesterly line of California Street a distance of 34 feet to a point; thence southwesterly on a line parallel to and distant 61 feet south easterly from the southwesterly prolongation of the southeasterly line of Quince Street a distance of 25 feet to a point; thence southeasterly on a line parallel to and distant 373 feet southwesterly from the southwesterly line of California Street a distance of 70 feet to a point; thence northeasterly on a line parallel to and distant 131 feet southeasterly from the southwesterly prolongation of the southeasterly line of Quince Street a distance of 25 feet to a point; thence southeasterly on a line parallel to and distant 348 feet southwesterly from the southwesterly line of California Street a distance of 34 feet to a point; thence southwesterly on a line parallel to and distant 165 feet southeasterly from the south westerly prolongation of the southeasterly line of Quince Street a distance of 80 feet to a point; thence northwesterly on a line parallel to and distant 428 feet southwesterly from the southwesterly line of California Street a distance of 44 feet to a point; thence southwesterly on a line parallel to and distant 121 feet southeasterly from the southwesterly pro-longation of the southeasterly line of Quince Street a distance of 22 feet to a point; thence northwesterly on a line parallel to and distant 450 feet southwesterly from the southwesterly line of California Street a distance of 50 feet to a point; thence northeasterly on a line parallel to and distant 71 feet southeasterly from the southwesterly prolongation of the southeasterly line of Quince Street a distance of 22 feet to a point; thence northwesterly on a line parallel to and distant 428 feet southwesterly from the southwesterly line of California Street a distance of 44 feet to a point; thence northeasterly on a line parallel to and distant 27 feet southeasterly from the southwesterly prolongation of the southeasterly line of Quince Street a distance of 80 feet to the true point or place of beginning, contain-ing an area of 10390 square feet.

The said lands hereinabove described being shown on the map or plat attached here

to, marked"Exhibit A," and made a part hereof.

TO HAVE AND TO HOLD the said premises unto the said lessee for the term of thirtyfive (35) years, beginning on the 1st day of September, 1938, and ending on the 31st day of August, 1973, unless sooner terminated as herein provided, at the following rentals:

For the first five-year portion of said term, the sum of fifty and 00/100 dollars (\$50.00) per month;

The right of the Council of the City of San Diego and the Harbor Commission of said City to adjust the rental above provided at the end of said first five-year portion of said term and/or at the end of each five-year portion of said term thereafter during the remainder of said term, is hereby expressly reserved to the City of San Diego; provided, however, that:

For the next five-year portion of said term, the rental shall not exceed the sum of seventy-five dollars (\$75.00) per month; and

For the next five-year portion of said term, the rental shall not exceed the sum of one hundred dollars (\$100.00) per month;

For the next five-year portion of said term, the rental shall not exceed the sum of one hundred twenty-five dollars (\$125.00) per month; and

For the next five-year portion of said term, the rental shall not exceed the sum of one hundred fifty dollars (\$150.00) per month; and

For the next five-year portion of said term, the rental shall not exceed the sum of one hundred seventy-five dollars (\$175.00) per month; and

For the remaining and final five-year portion of said term, the rental shall not exceed the sum of two hundred dollars (\$200.00) per month.

All rentals hereunder shall be due and payable monthly in advance upon the first day of each and every month during the term of this lease.

This lease shall be assignable only by the consent of the Harbor Commission of said City, evidenced by resolution duly passed. The lessee shall have the right to sublet portions of the buildings erected or to be erected upon the leased premises, as hereinafter provided.

The Council of said City, and the Harbor Commission of said City, and the people of said City, hereby reserve the right and privilege to annul, change or modify this lease in such manner as may seem proper, upon the payment to said lessee of reasonable compensation for damages occasioned by said annulment, change or modification. The reasonable compensation herein provided to be paid to the lessee shall be based upon and limited to compensation for the actual value of such buildings, structures and physical improvements placed upon the demised premises by the lessee as are required, authorized or permitted under the terms of this lease, and shall not be held to include compensation to said lessee for any damage to, interference with, or loss of business or franchise occasioned by any such annulment, change or modification.

In addition to the foregoing provisions, it is hereby agreed by the parties to this lease that the same is granted and accepted upon the further terms and conditions hereinafter provided, to wit:

(1) The lessee agrees to enlarge that certain building now upon the leased premises, and to use and operate the same as an air terminal building, with proper facilities, including waiting room, ticket office, rest rooms, office and business space for use of the lessee and for sublease or rental by the lessee to The City of San Diego and other individuals, firms and corporations, and to complete said enlargement of said building not later than the 1st day of February, 1939, in accordance with plans and specifications which shall be approved by the Harbor Commission and the Planning Commission of said City.

Said air terminal building shall be the only general air terminal building for Lindbergh Field; provided, however, that there is hereby expressly reserved by, and given to the City the right at any time to take over from the lessee the ownership and operation of said terminal building, upon the payment to the lessee of the actual value of said build ing at the time the same shall be so taken over, and thereupon this lease and all rights of the lessee hereunder shall immediately terminate.

In the event the parties cannot agree as to the actual value of said building the question shall be submitted to a board of three arbitrators, one of whom shall be selected by the City, one by the lessee, and the two so selected shall appoint a third. The finding of said board upon the question of value shall be binding and conclusive upon all parties.

(2) That all plans for the enlargement or improvement of the building erected upon said leased premises shall comply with all the ordinances of the City of San Diego, and shall be subject to the approval of said Harbor Commission and the Planning Commission of said City.

(3) The lessee hereby agrees to indemnify and hold harmless said lessor and the leased property from any fine, lien, penalty or forfeiture which shall or may accrue from or by reason of the construction, enlargement, improvement or repair of any building or structure on said premises, or by reason of any use of said premises by the lessee; and it further agrees to indemnify and hold harmless the said lessor from any liability or claim of liability, and to pay any judgment rendered against said lessor, and to reimburse the lessor for any expense incurred by it, by reason of any action or suit at law or in equity brought against it, in which it is made a party, by reason of the erection, improvement, en largement or repair of any such building or structure, or by reason of the occupancy or use by the lessee of the premises herein granted, or in any way relating to or connected with the use of the premises. For the purpose of this paragraph the term "expense" shall be construed to include all costs incurred by the lessor in the defense or settlement of said action or suit, including attorney's fees, filing fees, salaries and expenses of any officials or employees of said lessor while engaged in the defense or settlement of said action or suit.

(4) That the said lessee shall at all times carry fire equipment and apparatus satisfactory to the Harbor Commission.

(5) That the restaurant to be conducted in said air terminal building, so long as said building shall be operated by the lessee, shall be the only restaurant permitted by the City to be operated on the tidelands between Juniper Street and Vine Street.

(6) That all wires and wiring serving said leased premises shall be placed underground.

(7) That there shall be allotted and leased to The City of San Diego in said air terminal building, for a term of not less than five (5) years from the date hereof, certain space on the first, second and third floors thereof, as indicated and shown on the architect's plans for said building and the enlargement thereof, and accepted by the lessee; the total of said space being approximately twenty-four hundred (2400) square feet; and that the Ryan Aeronautical Company shall furnish at its own cost electric light, water, gas, heat and janitor service therefor, and that the rental payable by said City for said space and service shall be at the rate of ten cents (10ϕ) per square foot per month, payable monthly in advance on the first day of each and every calendar month of the term. Provided, that should the City elect to take over the ownership and operation of said air terminal building, then and in that event its lease of said space herein contemplated and its obligations to pay rent for all or any of said space shall thereupon terminate and cease.

(8) Reference is hereby made to all laws as now existing and as hereafter amended or enacted, applicable to the leasing of tidelands by The City of San Diego, and by such reference all restrictions or conditions imposed, or reservations made, are made a part of

this lease with like effect as though the same were expressly set forth herein. IN WITNESS WHEREOF, a majority of the members of the Harbor Commission of the City of San Diego have hereunto subscribed their names as and for the act of said City. and the said lessee has caused this instrument to be executed, and its corporate name and seal to be hereunto affixed, by its proper officers, thereunto duly authorized, the day and year first hereinabove written. THE CITY OF SAN DIEGO, Lessor By Members of the Harbor Commission of the City of San Diego. RYAN AERONAUTICAL COMPANY. Lessee By day of , 1938 I hereby approve the form of the foregoing Lease, this D.L.AULT, City Attorney Assistant City Attorney. $\mathbf{B}\mathbf{y}$ Passed and adopted by the said Council of the said Catycof SantDiego; California, this 31st day of August, 1938, by the following vote, to-wit: YEAS-Councilmen: Crandall, Wansley, Housh, Fish, Stannard, Siebert and Mayor Benbough NAYS-Councilmen: None ABSENT-Councilmen: None ATTEST: P.J.BENBOUGH Mayor of the City of San Diego, California. J.M.ASHLEY (SEAL) City Clerk of the City of San Diego, California By CLARK M. FOOTE, JR Deputy. I HEREBY CERTIFY that the above and foregoing resolution was passed by the Council of the said City of San Diego, at the time and by the vote, above stated. J.M.ASHLEY City Clerk of the City of San Diego, California (SEAL) By CLARK M. FOOTE, JR Deputy. RESOLUTION NO. 68138 WHEREAS, the Harbor Commission of the City of San Diego, pursuant to the powers vested in said Commission by Section 54 of the Charter of said City, has entered into a lease of certain portions of the tidelands with Ryan Aeronautical Company, a corporation, for a period of years beginning on the 1st day of September, 1938, and ending on the 30th day of June, 1957, upon the terms and conditions contained in the form of lease, copy of which is hereto attached and made a part of this resolution; NOW, THEREFORE, BE IT RESOLVED by the Council of the City of San Diego, as follows: That said lease, copy of which is hereto attached, between the Harbor Commission of the City of San Diego and Kyan Aeronautical Company, a corporation, be, and the same is hereby in all respects ratified, confirmed and approved. BE IT FURTHER RESOLVED, that the City Clerk be, and he is hereby directed to cause certified copies of this resolution to be attached to the original and duplicate original of said lease. Approved as to form by: H.B.DANIEL. LEASE THIS INDENTURE OF LEASE, made and entered into this 18th day of August, 1938, by and between THE CITY OF SAN DIEGO, a municipal corporation in the County of San Diego, State of California, acting by and through the Harbor Commission of said City, as Lessor, hereinafter called the City, and RYAN AERONAUTICAL COMPANY, a corporation, as Lessee, WITNESSETH: That the City, lessor as aforesaid, does by these presents demise and let unto the lessee, upon the terms and conditions and for the purposes and uses hereinafter recited, and the lessee hires and accepts from the City, upon the terms and conditions and for the uses and purposes hereinafter recited, all those lands bordering and extending into the Bay of San Diego, and being a portion of those lands conveyed to The City of San Diego by the State of California under the provisions of that certain Act of the Legislature, entitled, "An Act conveying certain tidelands and lands lying under inland navigable waters situated in the Bayof San Diego to the City of San Diego in furtherance of navigation and commerce and the fisheries, and providing for the government, management and control thereof, " ap-

Beginning at the intersection of the northwesterly line of Quince Street with the

proved on the first day of May, 1911, and as subsequently amended, particularly described

as follows, to-wit:

190

southwesterly line of California Street; thence southwesterly along the northwesterly line of Quince Street and the southwesterly prolongation thereof a distance of 308 feet to a point; thence northwesterly parallel to and distant 308 feet from the southwesterly line of Califor nia Street a distance of 100 feet to a point, the last described point being the true point of beginning; thence continuing northwesterly parallel to and distant 308 feet from the southwesterly line of California Street a distance of 120 feet to a point; thence southwesterly at right angles to the last described course a distance of 170 feet to a point; thence southeasterly parallel to and distant 478 feet from the southwesterly line of California Street, a distance of 120 feet to a point; thence northeasterly at right angles to the last described course a distance of 170 feet to the last of 20,400 square feet, more or less.

The said lands hereinabove described being shown on the map or plat attached hereto, marked "Exhibit A," and made a part hereof.

TO HAVE AND TO HOLD the said premises unto the said lessee for a term beginning on the 1st day of September, 1938, and ending on the 30th day of June, 1957, unless sooner terminated as herein provided, at the following rentals:

For the first four-year portion of said term, the sum of One Hundred Dollars (\$100.00) per month, payable in advance upon the first day of each and every month;

The right of the Council of the City of San Diego and the Harbor Commission of said City to adjust the rental above provided at the end of said first four-year portion of said term, and/or at the end of each five-year portion of said term thereafter during the remainder of said term, is hereby expressly reserved to said City of San Diego; provided, however, that

For the next five-year portion of said term, the rental shall not exceed the sum of One Hundred Twenty-five dollars (\$125.00) per month; and

For the next five-year portion of said term, the rental shall not exceed the sum of One Hundred Fifty dollars (\$150.00) per month; and

For the remaining and final five-year portion of said term, the rental shall not exceed the sum of One hundred Seventy-five dollars (\$175.00) per month;

All rentals hereunder shall be due and payable monthly in advance upon the first day of each and every month during the term of this lease.

191

This lease shall be assignable only by the consent of the Harbor Commission of said City, evidenced by resolution duly passed. The lessee shall have the right to sublet portions of the buildings erected or to be erected upon the leased premises, as hereinafter provided.

The Council of said City, and the Harbor Commission of said City, and the people of said City, hereby reserve the right and privilege to annul, change or modify this lease in such manner as may seem proper, upon the payment to said lessee of reasonable compensation for damages occasioned by said annulment, change or modification. The reasonable compensation herein provided to be paid to the lessee shall be based upon and limited to compensation for the actual value of such buildings, structures and physical improvements placed upon the demised premises by the lessee as are required, authorized or permitted under the terms of this lease, and shall not be held to include compensation to said lessee for any damage to, interference with, or loss of business or franchise occasioned by any such annulment, change or modification.

In addition to the foregoing provisions, it is hereby agreed by the parties to this lease that the same is granted and accepted upon the further terms and conditions here inafter provided, to-wit:

(1) The business of said lessee to be conducted upon said premises shall include the repairing, maintaining, storing, operating and selling of aircraft; the sale of airplane and automobile gasoline, lubricants and related products, together with the sale of such articles of merchandise as are usually sold by establishments dealing in the hereinabove mentioned business; the operation of a school of aviation and the conducting of all forms of instruction; the operation of local and intercity passenger flying service; and the manufacturing of airplanes, parts, accessories and equipment of all kinds relating to airplanes.

(2) That all plans for buildings, structures and improvements to be erected or placed upon said leased premises shall comply with all the ordinances of the City of San Diego, and shall be subject to the approval of the said Harbor Commission.

(3) That said lessee shall also have the right to use Lindbergh Field for such flying as may be necessary in connection with the operation of the above activities; provided, however, that in the use of said Lindbergh Field said lessee shall be subject to all conditions, rules and regulations which are now or may hereafter be adopted by the Harbor Commission pursuant to the provisions of Ordinance No. 11829 of the ordinances of said City, and ordinances amendatory thereof and supplemental thereto, and likewise to all laws of the United States, State of California, and ordinances of the City of San Diego applicable to the operation of airports and/or aircraft and/or to the leasing of tidelands by said City.

(4) The lessee hereby agrees to indemnify and hold harmless said lessor and the leased property from any fine, lien, penalty or forfeiture which shall or may accrue from or by reason of the erection of any building or structure on said premises, or by reason of any use of said premises or said airport by the lessee; and it further agrees to indemnify and hold harmless the said lessor from all liability or claim of liability, and to pay any judgment rendered against said lessor, and to reimburse the lessor for any expense incurred by it, by reason of any action or suit at law or in equity brought against it, in which it is made a party, by reason of the erection of any such building or structure, or by reason of the occupancy or use by the lessee of the premises herein granted, or in any way relating to or connected with the use of the premises of the lessor. For the purpose of this paragraph the term "expense" shall be construed to include all costs incurred by the lessor in the defense or settlement of said action or suit, including attorney's fees, filing fees, salaries and expenses of any officials or employees of said lessor while engaged in the defense or settlement of said action or suit.

(5) That the said lessee shall at all times carry fire equipment and apparatus satisfactory to the Harbor Commission.

(6) That upon the expiration of the term of this lease, said lessee shall promptly remove any and all structures erected on said premises, at its own cost and expense.

(7) That said City reserves the right to lay water or sewer pipes across said lands, provided that said lessee shall not be disturbed in the possession and use of said premises to any greater degree than may be necessary for such purposes.

(8) In the event that the lessee shall fail to establish and maintain the activities above described upon the said demised land, or shall fail to fulfill in any manner the uses and purposes for which the said premises are leased, as above stated, or shall fail or refuse to perform the obligations by it under this lease undertaken, that then and in that event this lease shall terminate, and said lessee shall have no further rights thereunder, and the said lessee shall remove from said demised premises and shall have no further right or claim thereto, and the said City shall immediately thereupon, without recourse to the courts, have the right to take possession of said premises, and said lessee shall forfeit all rights and claims thereto and thereunder; and said lessee, in accepting this lease, hereby acknowledges the right of said City to take possession of said premises immediately upon the neglect or refusal of said lessee to comply with the terms and conditions hereinbefore mentioned.

(9) That all wires and wiring serving said leased premises shall be placed under-

ground.

(10) Reference is hereby made to all laws as now existing and as hereafter amended or enacted, applicable to the leasing of tidelands by The City of San Diego, and by such reference all restrictions or conditions imposed, or reservations made, are made a part of this lease with like effect as though the same were expressly set forth herein.

(11) It is hereby expressly understood and agreed by and between the parties hereto that upon the execution and going into effect of this lease, and the execution and going into effect of another lease, hereinafter mentioned, that that certain lease heretofore executed between The City of San Diego and Ryan School of Aeronautics, Ltd., predecessor in interest of Ryan Aeronautical Company, dated March 17, 1932, which said lease is on file in the office of the City Clerk bearing Document No. 275107, and recorded in Book 7, page 270, Records of said City Clerk, shall immediately terminate, and that all rights and obligations thereunder, both of the lessor and of the lessee, shall cease and determine. Provided, however, that it is further understood and agreed that simultaneously with the execution of this lease the parties hereto will enter into a lease upon terms and conditions heretofore agreed upon, covering an area of said tidelands containing approximately 10390 square feet, being the site upon which the Lindbergh Field Administration Building now stands.

IN WITNESS WHEREOF, a majority of the members of the Harbor Commission of the City of San Diego have hereunto subscribed their names as and for the act of said City, and the said lessee has caused this instrument to be executed, and its corporate name and seal to be hereunto affixed, by its proper officers, thereunto duly authorized, the day and year first hereinabove written.

. 1

THE CITY OF SAN DIEGO, Lessor. By _____

Members of the Harbor Commission of the City of San Diego.

RYAN AERONAUTICAL COMPANY, Lessee By

I hereby approve the form of the foregoing Lease, this. ,1938. day of D.L.AULT, City Attorney Assistant City Attorney. By Passed and adopted by the said Council of the said City of San Diego, California, this 31st day of August, 1938, by the following vote, to-wit: YEAS-Councilmen: Crandall, Wansley, Housh, Fish, Stannard, Siebert and Mayor Benbough NAYS-Councilmen: None ABSENT-Councilmen: None ATTEST: P.J.BENBOUGH

Mayor of the City of San Diego, California J.M.ASHLEY City Clerk of the City of San Djego, California

By CLARK M. FOOTE, JR

By CLARK M. FOOTE, JR

Deputy.

(SEAL)

Deputy. I HEREBY CERTIFY that the above and foregoing resolution was passed by the Council of the said City of San Diego, at the time and by the vote, above stated. J.M.ASHLEY City Clerk of the City of San Diego, California

(SEAL)

RESOLUTION NO. 68139

WHEREAS, the Harbor Commission of the City of San Diego, pursuant to the powers vested in said Commission by Section 54 of the Charter of said City, has entered into a lease of certain portions of and space in that certain building as now constructed and as about to be enlarged by the Ryan Aeronautical Company on a portion of Lindbergh Field, which said building is constructed and operated as an administration and air terminal building, with the RYAN AERONAUTICAL COMPANY, a corporation, for a period of five (5) years from the effective date of said lease, upon the terms and conditions contained in the form of lease, copy of which is hereto attached and made a part of this resolution; NOW, THEREFORE,

BE IT RESOLVED by the Council of the City of San Diego, as follows:

That said lease, copy of which is hereto attached, between the Ryan Aeronautical Company, a corporation, and the Harbor Commission of the City of San Diego, be, and the same is hereby in all respects ratified, confirmed and approved.

BE IT FURTHER RESOLVED that the City Clerk be, and he is hereby directed to cause certified copies of this resolution to be attached to the original and duplicate original of said lease.

LEASE

THIS INDENTURE OF LEASE, made and entered into this 18th day of August, 1938, by and between the RYAN AERONAUTICAL COMPANY, a corporation, as Lessor, hereinafter sometimes referred to as the "Ryan Company," and THE CITY OF SAN DIEGO, a municipal corporation in the County of San Diego, State of California, acting by and through the Harbor Commission of The City of San Diego, as Lessee, WITNESSETH:

That the Ryan Company does by these presents demise and let unto the said City cer tain portions of and space in that certain building as now constructed and as about to be en larged by said Ryan Company, on a portion of Lindbergh Field, which said building is constructed and operated as an administration and air terminal building, pursuant to the provisions of a certain lease bearing date the 1st day of September, 1938, by and between the said City as Lessor, and the said Ryan Company as Lessee. The portions of the said building and the space therein herebylet are more particularly shown and described upon the plats marked, respectively, "Exhibit A," and "Exhibit B", hereto attached and made a part of this lease, as follows:

The space indicated by the letter "A" on said Exhibit A, being Port of Entry Office, consisting of 150 square feet.

The space indicated by the letter "B" on said Exhibit A, being Port of Entry Officials Room, consisting of 90 square feet.

The space indicated by the letters "C" and "C-l" on said Exhibit A, being a portion of the Public Waiting Room and Loggia, consisting of 453 square feet.

The space indicated by the letter "D" on said Exhibit A, being a portion of the Public Rest Rooms, consisting of 77 square feet.

The space indicated by the letters "E" and "E-1" on said Exhibit B, being a portion of the "Department of Commerce Teletype Office," consisting of 617 square feet.

The space indicated by the letters "F" and "J" on the third floor level of said building, shown on Exhibit B, consisting of 330 square feet.

The space indicated by the letter "G" on said Exhibit B, being a portion of the U.S.Weather Bureau Office, consisting of 355 square feet.

The space indicated by the letter "H" on said Exhibit B, being a portion of the

Instrument Deck, consisting of 328 square feet.

The space hereinabove listed comprising a total of 2400 square feet.

TO HAVE AND TO HOLD said portions of said premises for a term of five (5) years from the effective date of this lease, at and for the monthly rental during said term of two hundred forty dollars (\$240.00), payable monthly in advance on the first day of each and every calendar month of said term; provided, however, that as to any of the space leased to the City hereunder which is not ready for occupancy by reason of the reconstruction and enlargement of said building by the lessor, the City shall not be required to pay rental there for until the same is ready for occupancy, and that pending such time the monthly rental pay able by the City as herein provided for shall be reduced at the rate of ten cents (10ϕ) per square foot for any such unavailable space.

The Ryan Company shall supply and furnish at its own cost all necessary electric light, water, gas, heat and janitor service required in the occupancy and maintenance of said premises.

Said City shall have the right to use and occupy the premises hereby leased. or to sublet all or any portion thereof for governmental or administrative purposes, municipal. county, state or Federal.

The City shall have the right to a renewal of this lease upon the same terms and conditions, if it shall so elect, for an additional period of five (5) years.

In the event the City shall elect to take over the ownership and operation of said building, as provided in that certain lease between said City as Lessor and said Ryan Company as Lessee, hereinabove mentioned, at any time during the original five (5) year term of this lease, or any continuation or renewal thereof, then this lease shall thereupon terminate, and the obligation of the City to pay rent for the space hereby leased shall immediately cease. Reference is hereby made to paragraph or subdivision (3) in that certain lease, dated the _____ day of _____, 1938, by and between said City as Lessor and said Ryan Com-pany as Lessee, which said paragraph reads as follows:

"(3) The lessee hereby agrees to indemnify and hold harmless said lessor and the leased property from any fine, lien, penalty or forfeiture which shall or may accrue from or by reason of the construction, enlargement, improvement or repair of any building or structure on said premises, or by reason of any use of said premises by the lessee; and it further agrees to indemnify and hold harmless the said lessor from any liability or claim of liability, and to pay any judgment rendered against said lessor, and to reimburse the lessor for any expense incurred by it, by reason of any action or suit at law or in equity brought against it, in which it is made a party, by reason of the erection, improvement, en largement or repair of any such building or structure, or by reason of the occupancy or use by the lessee of the premises herein granted, or in any way relating to or connected with the use of the premises. For the purpose of this paragraph the term 'expense' shall be don struce to include all costs incurred by the lessor in the defense or settlement of said action or suit, including attorney's fees, filing fees, salaries and expenses of any officials or employees of said lessor while engaged in the defense or settlement of said action or suit."

It is expressly understood and agreed by and between the parties hereto that neither this lease nor the use and/or occupancy of the portion of said building by said City or its sublessees hereunder shall, to any degree or extent whatsoever, affect, abrogate or lessen the obligation of the said Ryan Company set forth in said foregoing paragraph.

It is further expressly understood and agreed by and between the parties hereto that upon the execution and going into effect of this lease, that that certain lease heretofore entered into between the Ryan School of Aeronautics, Ltd., a corporation, as Lessor, being the predecessor in interest of the Ryan Aeronautical Company, a corporation, Lessor herein, and The City of San Diego, dated March 18, 1932, which said lease is on file in the office of the City Clerk of the City of San Diegon bearing Document No. 275108, recorded in Book 7, page 272, Records of said City Clerk, as said lease was amended by agreement between the parties thereto dated April 8, 1937, which said agreement is on file in the office of the City Clerk of said City, bearing Document No. 302268, and recorded in Book 9, page 341, Records of said City Clerk, shall forthwith terminate, and that all of the rights and obligations of the respective parties thereunder shall thereupon cease and determine; it being the intent and purpose that the lease hereby entered into shall in all respects supercede and extinguish said amended lease.

IN WITNESS WHEREOF, said Lessor has caused this instrument to be executed, and its corporate name and seal to be hereunto affixed, by its proper officers thereunto duly authorized, and a majority of the members of the Harbor Commission of the City of San Diego have hereunto subscribed their names as and for the act of said City, Lessee herein, the day and year first hereinabove written.

RYAN AERONAUTICAL COMPANY, Lessor By T. CLAUDE RYAN, President

THE CITY OF SAN DIEGO, Lessee By

Members of the Harbor Commission

City Attorney

Assistant City Attorney

, 1938.

of the City of San Diego. ___ I hereby approve the form of the foregoing Lease, this ____ day of

(SEAL)

Passed and adopted by the said Council of the said City of San Diego, California, this 31st day of August, 1938, by the following wote;,to-wit: YEAS-Councilmen: Crandall, Wansley, Housh, Fish, Stannard, Siebert and Mayor Benbough NAYS-Councilmen: None ABSENT-Councilmen: None

By

ATTEST: P.J.BENBOUGH Mayor of the City of San Diego, California J.M.ASHLEY (SEAL) City Clerk of the City of San Diego, California By CLARK M. FOOTE, JR Deputy. I HEREBY CERTIFY that the above and foregoing resolution was passed by the Council of the said City of San Diego, at the time and by the vote, above stated. J.M.ASHLEY (SEAL) City Clerk of the City of San Diego, California By CLARK M. FOOTE, JR Deputy. Deputy.

RESOLUTION NO. 68140

BE IT RESOLVED by the Council of the City of San Diego, as follows:

That free permits and inspections are hereby granted to The Hillcrest Business Association, by LeRoy Bonham, 308 West Washington Street, for a street Carnival to be held on Saturday, September 3rd, 1938, near the intersection of University Avenue and Front Street; as petitioned for under Document No. 309779.

R E S O L U T I O N NO. 68141

BE IT RESOLVED by the Council of the Gity of San Diego, as follows: That Councilmen Bruce R. Stannard and Herbert E. Fish are hereby authorized to cooperate with the City Attorney in the matter of preparing an ordinance regarding the consideration of various matters affecting veterans and veterans' organizations.

RESOLUTION NO. 68142

BE IT RESOLVED by the Council of the City of San Diego, as follows:

That in conformity with and pursuant to the provisions of that certain act of the Legislature of the State of California, approved April 28, 1933 (Stats. 1933, page 642), and amendments thereto, entitled, "An Act to authorize and control the deposit in banks of money belonging to or in the custody of any county, city and county, city, town, municipality or other public or municipal corporation within the State," the Treasurer of the City of San Diego is hereby authorized and empowered to place on inactive deposit City funds in a total maximum amount of One Million, Two Hundred Fifty Thousand Dollars (\$1,250,000.00), for such term or terms, not exceeding one (1) year, as in the judgment of the City Treasurer may be to the best interests of the City, and to enter into agreements with the bank or banks in which said inactive deposits are made for the payment to the City of interest thereon at the rate of one per cent (1%) per annum, and to accept separate certificates of deposit for said funds so deposited. Approved as to form by: D.L.AULT

this 31st day of August, 1938, by the following vote, to-wit: YEAS-Councilmen: Crandall, Wansley, Housh, Fish, Stannard, Siebert and Mayor Benbough NAYS-Councilmen: None ABSENT-Councilmen: None ATTEST: P.J.BENBOUGH Mayor of the City of San Diego, California. J.M.ASHLEY (SEAL) City Clerk of the City of San Diego, California By CLARK M. FOOTE, JR Deputy. I HEREBY CERTIFY that the above and foregoing resolution was passed by the Council of the said City of San Diego, at the time and by the vote, above stated. J.M.ASHLEY City Clerk of the City of San Diego, California (SEAL) By CLARK M. FOOTE, JR Deputy. RESOLUTION NO. 68143 THAT WHEREAS, Ernest Pickering, concession operator of Mission Beach amusement center, died August 1st, 1928; and WHEREAS, the office of the Attorney-General of the State of California has render ed an opinion to the effect that the relation established between Mr. Pickering and the State Park Commission of California by that certain concession agreement, dated June 1st. 1935, was one of employment and not Lessor and Lessee; and WHEREAS, The City of San Diego has by agreement dated August 7, 1937, succeeded to all the rights of the said State Park Commission in and to all the terms and conditions of said concession agreement and control of the property therein described; and WHEREAS, E. Leslie Pickering, widow of said Ernest Pickering did on or about the 5th day of August, 1938, on petition to the Superior Court of San Diego County cause to be issued to her special Letters of Administration of the estate of Ernest Pickering, deceased, authorizing her to continue to operate said amusement center under and by virtue of the terms and conditions of said concession agreement; and WHEREAS, The City Manager of the City of San Diego did on the 26th day of August. 1938, upon advice from the City Attorney of the City of San Diego, serve upon E. Leslie Pickering in her individual capacity and as administratrix of said estate of Ernest Pickering, deceased, notice of the termination of the contractual relation between Mr. Pickering and The City of San Diego as of August 1, 1938, the date of his death, and demanded of the said E. Leslie Pickering that she vacate the said premises and remove all property therefrom, as provided in said concession agreement; NOW, THEREFORE, BE IT RESOLVED by the Council of the City of San Diego; as follows: That the acts done and performed by the City Manager of the City of San Diego, as in this resolution above set forth and referred to, be, and the same are hereby ratified and approved. BE IT FURTHER RESOLVED, that the City Manager be, and he is hereby authorized and instructed to do all things necessary and legal to secure jurisdiction and control of said Mission Beach amusement center for the City of San Diego, in accordance with the terms and conditions of the above described written agreements, and with the opinion of the Attorney-General of the State of California. Approved as to form by: D.L.AULT Passed and adopted by the said Council of the said City of San Diego, California, this 31st day of August, 1938, by the following vote, to-wit: YEAS-Councilmen: Crandall, Wansley, Housh, Fish, Stannard, Siebert and Mayor Benbough NAYS-Councilmen: None ABSENT-Councilmen: None ATTEST: P.J.BENBOUGH Mayor of the City of San Diego, California J.M.ASHLEY (SEAL) City Clerk of the City of San Diego, California By CLARK M. FOOTE, JR Deputy. I HEREBY CERTIFY that the above and foregoing resolution was passed by the Council of the said City of San Diego, at the time and by the vote, above stated. J.M.ASHLEY (SEAL) City Clerk of the City of San Diego, California By CLARK M. FOOTE, JR Deputy. RESOLUTION NO. 68144 BE IT RESOLVED by the Council of the City of San Diego, as follows: That the City Manager is hereby authorized to expend not to exceed \$150.00 from the promotional advertising fund in connection with the entertainment of participants in the Star Boat Races.

Passed and adopted by the said Council of the said City of San Diego, California,

194

RESOLUTION NO. 68145

BE IT RESOLVED by the Council of the City of San Diego, as follows: That this Council does consider it desirable and expedient to convey, grant and transfer to the United States of America for the use of the Navy Department thereof, all of that real property situated in the City of San Diego, County of San Diego, State of California, more particularly set forth and described in that certain Resolution heretofore passed and approved by this Council on July 19, 1938, and further identified and numbered as Resolution No. 67901, in exchange for the reconveyance to the City of San Diego by the United States of America of a portion of the former military reservation heretofore known as the San Diego Barracks, situated in The City of San Diego, State of California, comprising Block 31 of New San Diego, according to the map of New San Diego made by A.B. Gray and J.D.Johns, and on file in the office of the County Recorder of San Diego County, said lot being also shown on P.W.Drawing numbered NT4-4N/N1-13 (2), bearing the legend "Naval Operating Base, San Diego, California, Supply Depot. Block 31 - New San Diego. Transferred from War Department to Navy Department by Executive Order 7451 dated September 17, 1936."

BE IT FURTHER RESOLVED that the execution of that certain indenture and deed of exchange made the 13th day of July, 1938, between The City of San Diego, State of California, and the United States of America, which said execution in behalf of The City of San Diego was made and signed by P.J.Benbough, as Mayor and as ex officio Chairman of this City Council, and attested by J.M.Ashley, as City Clerk, be and the same is hereby expressly ratified and confirmed as the lawfully authorized act and deed of the City of San Diego. Approved as to form by: D.L.AULT

Passed and adopted by the said Council of the said City of San Diego, California, this 31st day of August, 1938, by the following vote, to-wit: YEAS-Councilmen: Crandall, Wansley, Housh, Fish, Stannard, Siebert and Mayor Benbough NAYS-Councilmen: None ABSENT-Councilmen: None ATTEST: P.J.BENBOUGH Mayor of the City of San Diego, California J.M.ASHLEY City Clerk of the City of San Diego, California (SEAL) By CLARK M. FOOTE, JR Deputy. I HEREBY CERTIFY that the above and foregoing resolution was passed by the Council of the said City of San Diego, at the time and by the vote, above stated. J.M.ASHEEY City Clerk of the City of San Diego, California (SEAL) By CLARK M. FOOTE, JR Deputy. RESOLUTION NO. 68146 BE IT RESOLVED by the Council of the City of San Diego, as follows: That the petition for paving the Alley in Block 143, University Heights, is hereby granted. The City Engineer is hereby authorized and directed to furnish a description of the district of lands to be assessed for this proposed improvement. RESOLUTION NO. 68147 BE IT RESOLVED by the Council of the City of San Diego, as follows: That the petition for paving the Alley in Block 1, North Highland Park, from Boundary Street to the east line of Lot 20 in said block, is hereby granted. The City Engineer is hereby authorized and directed to furnish a description of the district of lands to be assessed for this proposed improvement. RESOLUTION NO. 68148 BE IT RESOLVED by the Council of the City of San Diego, as follows: That a free permit to hold a Bazar on October 29th and 30th, 1938, is hereby granted to the Condordia Turnverein; to be held in the club rooms at Germania Hall, Ninth Avenue and G Street; under the provisions of Ordinance 111, New Series. RESOLUTION NO. 68149 BE IT RESOLVED by the Council of the City of San Diego, as follows: That permission be, and it is hereby granted to Jack Berman, 3629 - 28th Street, to erect a private garage which is part of a new house not closer to the property line on Pine Street than 17.5 feet on a portion of Lot 8, Mission Hills No. 2. That the provisions of Setback Ordinance No. 12321, of the ordinances of the City of San Diego, California, be and they are hereby suspended, in so far as they relate to the property mentioned above. RESOLUTION NO. 68150 BE IT RESOLVED by the Council of the City of San Diego, as follows: That, providing standard safe equipment, approved and checked when installed, is used, permission is hereby granted to Hagenbeck-Wallace Circus, 1131 W. 37th Place, Los Angeles, to utilize their own electrical equipment in connection with these shows, at the foot of Market Street, on Saturday and Sunday, September 24th and 25th, 1938. RESOLUTION NO. 68151 BE IT RESOLVED by the Council of the City of San Diego, as follows:

195

That the City Clerk be, and he is hereby authorized and directed to draw a requisition on the Promotional Advertising Fund in the sum of \$120.00 for one Full Page of advertising space in the History program (inside back cover) of CHONITA, which play is being presented in the Ford Bowl, Balboa Park, August 24th to September 3rd, 1938.

RESOLUTION NO. 68152

BE IT RESOLVED by the Council of the City of San Diego, as follows: That Resolution No. 68092, adopted August 23rd, 1938, is hereby repealed. The City Engineer is hereby directed to furnish this Council with a description of the district of lands in said City to be affected and benefited by and to be assessed to pay the costs, damages and expenses of the grading, sidewalking and curbing of PACIFIC HIGHWAY, between A Street and Harasthy Street, in the City of San Diego.

RESOLUTION NO. 68153

BE IT RESOLVED by the Council of the City of San Diego, as follows: That the bid of Smith Booth Usher Company to furnish the City of San Diego with two (2) motor patrol graders, for the sum of \$6412.78 be, and the same is hereby accepted; and the contract for furnishing same is hereby awarded to said Smith Booth Usher Company.

BE IT FURTHER RESOLVED that the City Manager of the City of San Diego is hereby authorized and instructed to enter into and execute on behalf of The City of San Diego, a contract with said Smith Booth Usher Company, for furnishing of said motor patrol graders, pursuant to the plans and specifications therefor on file in the office of the City Clerk. Approved as to form: HARRY S. CLARK

CERTIFICATE OF CITY AUDITOR AND COMPTROLLER. I HEREBY CERTIFY that the indebtedness and obligation to be incurred by the contract or agreement authorized by the hereto a attached resolution, can be incurred without the violation of any of the provisions of the Charter of the City of San Diego; and I do hereby further certify, in conformity with the requirements of Section 80 of the Charter of the City of San Diego, that sufficient moneys to meet the obligations of said contract are actually in the Treasury, or are anticipated to come into the Treasury, to the credit of the appropriation from which the same are to be drawn, and that the said moneys now actually in the Treasury, together with the moneys anticipated to come into the Treasury, to the credit of said appropriation, are otherwise unencumbered.

Dated August 31, 1938.

G.F.WATERBURY

Auditor and Comptroller of the City of San Diego, California. To be paid out of Series GE-Public Works-Shops a/c 551 - Limited to \$6,412.78.

BE IT RESOLVED by the Council of the City of San Diego, as follows:

That the bid of J.R.Townsend Company to furnish the City of San Diego with a 2-3-ton truck chassis for the sum of \$1433.17 be, and the same is hereby accepted; and the contract for furnishing same is hereby awarded to said J.R.Townsend Company.

BE IT FURTHER RESOLVED that the City Manager of the City of San Diego is hereby authorized and instructed to enter into and execute on behalf of the City of San Diego a contract with said J.R.Townsend Company, for furnishing of said truck chassis, pursuant to the plans and specifications therefor on file in the office of the City Clerk. Approved as to form: HARRY S. CLARK

CERTIFICATE OF CITY AUDITOR AND COMPTROLLER. I HEREBY CERTIFY that the indebtedness and obligation to be incurred by the contract or agreement authorized by the hereto attached resolution, can be incurred without the violation of any of the provisions of the Charter of the City of San Diego; and I do hereby further certify, in conformity with the requirements of Section 80 of the Charter of the City of San Diego, that sufficient moneys to meet the obligations of said contract are actually in the Treasury, or are anticipated to come into the Treasury, to the credit of the appropriation from which the same are to be drawn, and that the said moneys now actually in the Treasury, together with the moneys anticipated to come into the Treasury, to the credit of said appropriation, are otherwise unencumbered.

Dated August 31, 1938.

G.F.WATERBURY

Auditor and Comptroller of the City of San Diego, California. To be paid out of Series GE-Public Works-Shops a/c 551. Limited to \$1,433.17

RESOLUTION NO. 68155

BE IT RESOLVED by the Council of the City of San Diego, as follows: That permission is hereby granted to City Planning Engineer Glenn A. Rick to attend the League of California Municipalities meeting at Santa Barbara; Mr. Rick to go at his own expense.

RESOLUTION NO. 68156

BE IT RESOLVED by the Council of the City of San Diego, as follows: That the City Attorney is requested to present to the Council an Ordinance defining under what circumstances a city employee may be sent on a trip, traveling expenses paid; and requiring that all requests shall be made in writing to the Council, stating the portion of the ordinance under which the application qualifies; having the approval of the City Manager. The ^City Manager is requested to make a recommendation for an annual appropriation from which such expenses should be defrayed.

RESOLUTION NO. 68157

BE IT RESOLVED by the Council of the City of San Diego, as follows: That Lisbon Street be substituted for the Jamacha Road, in the grading and oiling job ordered by the Council in Resolution No. 67233, as recommended by the Director of Public Works and City Manager, under Document No. 309754 on file in the office of the City Clerk.

RESOLUTION NO. 68158

BE IT RESOLVED by the Council of the City of San Diego, as follows: That the request of the Fraternal Order of Eagles, 733 Eighth Avenue, for permission to maintain ticket booths on the street from September 12th to 17th, inclusive, for the sale of tickets for a Carnival and Barn Dance, is hereby referred to the City Manager with power to act.

RESOLUTION NO. 68159

BE IT RESOLVED by the Council of the City of San Diego, as follows: Tt is the sense of the Council that no more booths shall be permitted on the streets for the sale of tickets; effective as of October 1st, 1938.

RESOLUTION NO. 68160

BE IT RESOLVED by the Council of the City of San Diego, as follows: That the appointment, by Mayor P:P.Benbough, of Mr. Benjamin J. Greenlund, to serve as a member of the Civil Service Commission for the unexpired term of Mr. Edward Hall, resigned, is hereby confirmed.

RESOLUTION NO. 68161

BE IT RESOLVED by the Council of the City of San Diego, as follows:

That the appointment, by Mayor P.J.Benbough, of Mr. Louis J. Rice Jr., to serve as a member of the City Funds Commission, for the unexpired term of Mr. Louis Perna, resigned, is hereby confirmed.

RESOLUTION NO. 68162

BE IT RESOLVED by the Council of the City of San Diego, as follows:

That the City Attorney is hereby requested to prepare a letter to be signed by the Mayor, asking the County Supervisors for a report on the cost of presenting a City proposition on a ballot to be consolidated with the County in November.

RESOLUTION NO. 68163

BE IT RESOLVED by the Council of the City of San Diego, as follows:

That an expenditure of \$500.00 is hereby authorized to come from the Civic Center Construction Fund for materials to be used in the painting of murals in the Council Chamber, Civic Center Administration Building.

I HEREBY CERTIFY that the above and foregoing is a full, true and correct copy of Resolutions Nos. 68113 to 68163 inclusive of the Resolutions of the City of San Diego, California, as passed and adopted by the Council of said City of the 31st day of August,1938. J.M.ASHIEY

City Clerk of the City of San Diego, California

By <u>Helen In Willing</u> Deputy.

ROSEVILLE LIGHTING DISTRICT NO. 1.

BE IT RESOLVED by the Council of the City of San Diego, as follows: That the proposed assessment of the total amount of the costs and expenses of the work or improvement of furnishing electric current for the lighting of VOLTAIRE STREET, between Clove Street and Plum Street; WHITTIER STREET, between Clove Street and Locust Street; XENOPHON STREET, between Clove Street and Willow Street; YONGE STREET, between Clove Street and Willow Street; EDITH LANE, for its entire length; PLUM STREET, between Udal Street and Yonge Street; andWILLOW STREET, between Voltaire Street and Whittier Street, in the City of San Diego, California, made and filed with the Clerk of said Council by the City Engineer of said City of San Diego, and which said proposed assessment is contained in the document entitled, "Engineer's Report and Assessment for Roseville Lighting District No. 1," filed in the office of said City Clerk August 1, 1938, be, and the same is hereby confirmed.

BE IT FURTHER RESOLVED that the report of said City Engineer, heretofore made and filed with the Clerk of said Council, being contained in said document hereinabove referred to, be, and the same is hereby adopted as a whole.

> R E S O L U T I O N NO. 68165 DIRECTING NOTICE INVITING SEALED PROPOSALS. SUNSET

CLIFFS LIGHTING DISTRICT NO. 1.

BE IT RESOLVED by the Council of the City of San Diego, California, as follows: That the City Clerk of the City of San Diego, California, be, and he hereby is, directed to publish for two days, in the newspaper hereinafter designated, in the manner and form required by law, notice inviting sealed proposals or bids for doing all of the following work, to-wit:

The furnishing of electric current for the lighting of the ornamental street lights located on the following streets, in the City of San Diego, California:

The southwesterly side of POINT LOMA AVENUE, between Sunset Cliffs Boulevard and Catalina Boulevard;

ADAIR STREET, between Sunset Cliffs Boulevard and Santa Barbara Street; TIVOLI STREET, between Devonshire Drive and Santa Barbara Street; GRANGER STREET, between Devonshire Drive and Novara Street; OSPREY STREET, between Sunset Cliffs Boulevard and Cornish Drive; ALHAMBRA STREET, between Devonshire Drive and Novara Street; TERRACE STREET, between Devonshire Drive and Novara Street; VALENCIA DRIVE, between Trieste Drive and Moana Drive; LA PALOMA STREET, between Moana Drive and Catalina Boulevard; VARONA STREET, between Moana Drive and Catalina Boulevard;

SANTA BARBARA STREET, between Point Loma Avenue and its termination in Hill Street and Catalina Boulevard;

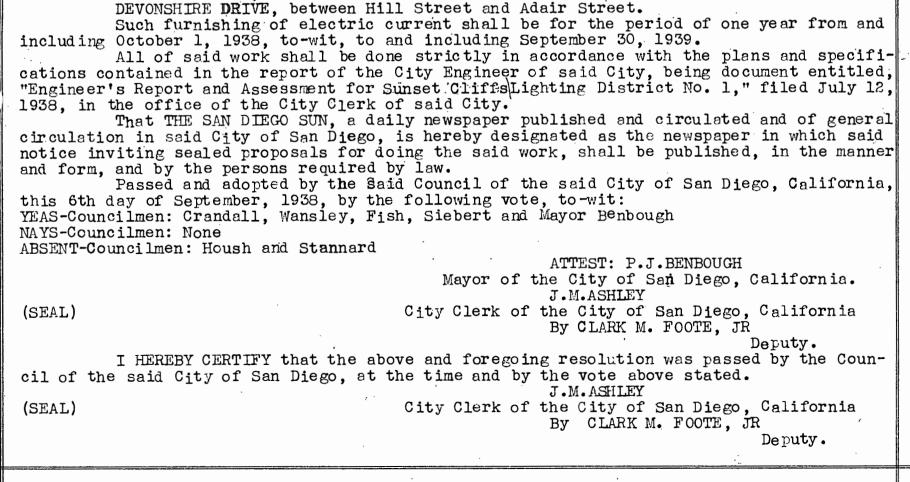
NOVARA STREET, between Hill Street and Santa Barbara Street; EBERS STREET, between Adair Street and Point Loma Avenue; FROUDE STREET, between Sunset Cliffs Boulevard and Point Loma Avenue; GUIZOT STREET, between Sunset Cliffs Boulevard and Point Loma Avenue; CORNISH DRIVE, for its entire length; TRIESTE DRIVE, between Santa Barbara Street and Point Loma Avenue; ALEXANDRIA DRIVE, between Hill Street and Point Loma Avenue; MOANA DRIVE, between Hill Street and Point Loma Avenue; TARENTO DRIVE, between Hill Street and Savoy Street; SAVOY STREET, between Catalina Boulevard and Varona Street, and between La Paloma

SAVOY STREET, between Catalina Boulevard and varona Street, and between La Paloma Street and Point Loma Avenue; The westerly side of CATALINA BOULEVARD, between Hill Street and Varona Street,

and between La Paloma Street and Point Loma Avenue; SORRENTO DRIVE, for its entire length; BARCELONA DRIVE, between Osprey Street and Alexandria Drive; CALAVERAS DRIVE, between Osprey Street and Barcelona Drive; PIEDMONT DRIVE, between Novara Street and Alexandria Drive; HILL STREET, between Sunset Cliffs Boulevard and Catalina Boulevard, except the southerly side of said Hill Street between Cornish Drive and Catalina Boulevard; MARSEILLES STREET, between Cordova Street and Cornish Drive; BRINDISI STREET, between Cordova Street and Cornish Drive; ALGECIRAS STREET, between Cordova Street and Cornish Drive; CARMELO STREET, between Sunset Cliffs Boulevard and Cornish Drive; CARMELO STREET, between Cordova Street and Cornish Drive; CASITA STREET, between Sunset Cliffs Boulevard and Cornish Drive; The northerly side of LADERA STREET, between Sunset Cliffs Boulevard and Cornish Drive; The northerly side of LADERA STREET, between Sunset Cliffs Boulevard and Cornish Drive;

The easterly side of SUNSET CLIFFS BOULEVARD, between Ladera Street and Point Loma Avenue;

CORDOVA STREET, between Ladera Street and Sunset Cliffs Boulevard; and



RESOLUTION NO. 68166 BE IT RESOLVED by the Council of the City of San Diego, as follows:

That the bid of the Seagrave Corporation to furnish the City of San Diego with two (2) 45 degree "V" type 12-cylinder fire engines, for the sum of \$27,887.25 be, and the same is hereby accepted; and the contract for furnishing same is hereby awarded to said Sea grave Corporation.

BE IT FURTHER RESOLVED that the City Manager of the City of San Diego is hereby authorized and instructed to enter into and execute on behalf of The City of San Diego, a contract with said Seagrave Corporation for furnishing of said fire engines, pursuant to the plans and specifications therefor on file in the office of the City Clerk. Approved as to form: J.H.McKINNEY

CERTIFICATE OF CITY AUDITOR AND COMPTROLLER. I HEREBY CERTIFY that the indebtedness and obligation to be incurred by the contract or agreement authorized by the hereto attached resolution, can be incurred without the violation of any of the provisions of the Charter of the City of San Diego; and I do hereby further certify, in conformity with the requirements of Section 80 of the Charter of the City of San Diego, that sufficient moneys to meet the obligations of said contract are actually in the Treasury, or are anticipated to come into the Treasury, to the credit of the appropriation from which the same are to be drawn, and that the said moneys now actually in the Treasury, together with the moneys anticipated to come into the Treasury, to the credit of said appropriation, are otherwise unencumbered.

Dated September 6, 1938.

G.F.WATERBURY

Auditor and Comptroller of the City of San Diego, California. To be paid out of Series EA-Fire Dept. Item 558. Limited to \$27,887.25.

RESOLUTION NO. 68167

BE IT RESOLVED by the Council of the City of San Diego, as follows:

That the deed of Clara Zuanich, executed in favor of the City of San Diego, bear-ing date July 25, 1938, conveying to said City an easement and right of way for sewer pur-poses through, along and across the west 50 feet of Lot 2, Block 53, Middletown Addition, according to Partition Map thereof made by John E. Jackson, filed in the office of the Coun ty Clerk of San Diego County, California, excepting therefrom any portion lying in the right of way of the Atchison, Topeka and Santa Fe Railway Company, be, and the same is hereby accepted on the conditions therein expressed;

And the City Clerk of said City is hereby authorized and directed to file the said deed of record in the office of the County Recorder of San Diego County, California, together with a certified copy of this resolution.

RESOLUTION NO. 68168

BE IT RESOLVED by the Council of the City of San Diego, as follows:

That the deed of Isabella C. Fritz, executed in favor of The City of San Diego, bearing date June 9, 1938, conveying to said City an easementand right of way for street purposes through, along and across a portion of Lot 3, Block 4, La Canyada Villa Tract, according to Map thereof No. 1005, on file in the office of the County Recorder of San Diego County, California, be, and the same is hereby accepted on the conditions therein expressed and the land therein conveyed is hereby set aside and dedicated to the public use as and for a public street, and the same is hereby named ROBINSON AVENUE;

And the City Clerk of said City is hereby authorized and directed to file the said deed of record in the office of the County Recorder of San Diego County, California, together with a certified copy of this resolution.

R E S O L U T I O N NO. 68169 BE IT RESOLVED by the Council of the City of San Diego, as follows: That the subordination agreement executed by The First National Trust and Savings Bank of San Diego, bearing date June 17, 1938, wherein said Bank subordinates all its right title and interest under a certain deed of trust executed by Isabella C. Fritz, dated May 26, 1938, recorded June 4, 1938, in Book 787 of Official Records, at page 107, to the right of way and easement heretofore conveyed to the City of San Diego for street purposes through, along and across a portion of Lot 3, Block 4, La Canyada Villa Tract, according to Map there-of No. 1005 on file in the office of the County Recorder of San Diego County, California, be, and the same is hereby accepted on the conditions therein expressed;

And the City Clerk of said City is hereby authorized and directed to file the said subordination agreement of record in the office of the County Recorder of San Diego County, California, together with a certified copy of this resolution.

RESOLUTION NO. 68170

BE IT RESOLVED by the Council of the City of San Diego, as follows: That the deed of W. Franklyn Shields and Sara B. Shields, executed in favor of the City of San Diego, bearing date December 8, 1932, conveying to said City an easement and right of way for street purposes through, along and across a portion of Lots 25, 26 and 27, in Block 19, of Swan's Addition, according to Map thereof No. 947, filed in the office of the County Recorder of San Diego County, California, be, and the same is hereby accepted on the conditions therein expressed; and the lands therein conveyed are hereby set aside and dedicated to the public use as and for a public street, and the same are hereby named HOME AVENUE;

And the City Clerk of said City is hereby authorized and directed to file the said deed of record in the office of the County Recorder of San Diego County, California, together with a certified copy of this resolution.

RESOLUTION NO. 68171

BE IT RESOLVED by the Council of the City of San Diego, as follows:

That the deed of George E. Bird and S. Margaret Bird, executed in favor of The City of San Diego, bearing date March 24, 1933, conveying to said City an easement and right of way for street purposes through, along and across a portion of Block 42, Marilou Park, according to Map thereof No. 517, filed in the office of the County Recorder of San Diego County, California, be, and the same is hereby accepted on the conditions therein ex-pressed; and the land therein conveyed is hereby set aside and dedicated to the public use

as and for a public street, and the same is hereby named HOME AVENUE: And the City Clerk of said City is hereby authorized and directed to file the said deed of record in the office of the County Recorder of San Diego County, California, together with a certified copy of this resolution.

BE IT RESOLVED by the Council of the City of San Diego, as follows:

199

That the deed of G.E.Westberg and Anna T. Westberg, executed in favor of the City of San Diego, bearing date September 26, 1932, conveying to said City an easement and right of way for street purposes through, along and across a portion of Lots 13, 14 and 16, in Block 18, of Swan's Addition, according to Map thereof No. 947, filed in the office of the County Recorder of San Diego County, California, be, and the same is hereby accepted on the conditions therein expressed; and the lands therein conveyed are hereby set aside and dedicated to the public use as and for a public street, and the same are hereby named HOME AVE-NUE;

And the City Clerk of said City is hereby authorized and directed to file the said deed of record in the office of the County Recorder of San Diego County, California, together with a certified copy of this resolution.

RESOLUTION NO. 68173

BE IT RESOLVED by the Council of the City of San Diego, as follows: That the deed of Herman Vollmer and Florence Maud Vollmer, executed in favor of The City of San Diego, bearing date July 5, 1938, conveying to said City an easement and right of way for sewer purposes through, along and across a portion of the northeasterly quarter of Pueblo Lot 175 of the Pueblo Lands of San Diego, according to Map thereof made by James Pascoe in the year 1870, filed as Miscellaneous Map No. 36 in the office of the County Recorder of San Diego County, California, be, and the same is hereby accepted on the conditions therein expressed;

And the City Clerk of said City is hereby authorized and directed to file the said deed of record in the office of the County Recorder of San Diego County, California, together with a certified copy of this resolution.

RESOLUTION NO. 68174

BE IT RESOLVED by the Council of the City of San Diego, as follows:

That the subordination agreement executed by the San Diego Trust & Savings Bank, bearing date September 1, 1938, wherein said Bank subordinates all its right, title and interest under a certain deed of trust executed by Herman Vollmer and Florence Maud Vollmer on March 1, 1938, recorded March 5, 1938, in Book 763 of Official Records, at page 13, to the right of way and easement for sewer purposes through, along and across a portion of the northeasterly quarter of Pueblo Lot 175 of the Pueblo Lands of San Diego, according to Map thereof made by James Pascoe in the year 1870, filed as Miscellaneous Map No. 36 in the office of the County Recorder of San Diego County, California, be, and the same is hereby accepted on the conditions therein expressed;

And the City Clerk of said City is hereby authorized and directed to file the said subordination agreement of record in the office of the County Recorder of San Diego County, California, together with a certified copy of this resolution.

RESOLUTION NO. 68175

BE IT RESOLVED by the Council of the City of San Diego, as follows:

That any liability under the bond of George M. Sears executed by the said George M. Sears and the National Surety Corporation to the City of San Diego, dated August 7, 1937, for any acts of said George M. Sears in the performance of his duty as Chief of Police, on and after September 6, 1938, be considered as not covered by the terms of said bond; and that from and after said date of September 6, 1938, said National Surety Corporation as surety, be released from future liability for any act committed by the said George M. Sears subsequent to said date.

Approved as to form by: J.H.MCKINNEY.

RESOLUTION NO. 68176

BE IT RESOLVED by the Council of the City of San Diego, as follows: That any liability under the bond of Lloyd W. Ham executed by the said Lloyd W. Ham and the National Surety Corporation to the City of San Diego, dated August 9, 1937, for any acts of said Lloyd W. Ham in the performance of his duty as Permit Clerk, on and after September 1, 1938, be considered as not covered by the terms of said bond; and that from and after said date of September 1, 1938, said National Surety Corporation as surety, be released from future liability for any act committed by the said Lloyd W. Ham subsequent to said date.

Approved as to form by J.H.McKINNEY.

RESOLUTION NO. 68177

BE IT RESOLVED by the Council of the City of San Diego, as follows:

That any liability under the bond of E.H.Brooks executed by the said E.H.Brooks and the Nathonal Surety Corporation to the City of San Diego, dated August 9, 1937, for any acts of said E.H.Brooks in the performance of his duty as Right-of-Way Agent, on and after September 7, 1938, be considered as not covered by the terms of said bond; and that from and after said date of September 7, 1938, said National Surety Corporation as surety, be released from future liability for any act committed by the said E.H.Brooks subsequent to said date.

Approved as to form by: J.H.MCKINNEY.

RESOLUTION NO. 68178

BE IT RESOLVED by the Council of the City of San Diego, as follows: That the City Attorney is hereby authorized and directed to draft an ordinance to change the name of Pickford Place to SILVERADO STREET, as recommended by the City Planning Commission under date of September 3rd, 1938.

RESOLUTION NO. 68179

BE IT RESOLVED by the Council of the City of San Diego, as follows: That, providing no mental cases are admitted, no alcoholic patients are treated, and no signs are displayed, permission is hereby granted to Mrs. Catherine B. Richard, 4875 Felton Street, to operate for a period of three years from the date of this resolution a sanitarium and rest home in Zone R-2, on Lot 3, Block 16, Normal Heights, street address 4875 Felton Street.

That a variance to the restrictions of Ordinance No. 12989, of the ordinances of the City of San Diego, California, be and it is hereby granted, in so far as said restrictions relate to the property mentioned above, for a period of three years from the date of this resolution.

BE IT RESOLVED by the Council of the City of San Diego, as follows:

That permission be, and it is hereby granted to J.R.Delatour, 426 B Street, to erect and operate four houses on one lot in Zone R-1, on Villa Lot 105, Normal Heights, at Mountain View Drive and 35th Street.

That a variance to the restrictions of Ordinance No. 12594, of the ordinances of the City of San Diego, California, be and it is hereby granted in so far as said restrictions relate to the property mentioned above.

RESOLUTION NO. 68181

BE IT RESOLVED by the Council of the City of San Diego, as follows:

That the petition of H.S.Searle, 6019 Avenida Cresta, for permission to construct an addition to an existing dwelling at the address mentioned not closer to the property line on Avenida Cresta than seven (7) feet, on Lots 1 and 2, Block 8, La Jolla Hermosa, is hereby granted.

That the provisions of Setback Ordinance No. 12321, of the ordinances of the City of San Diego, California, be and they are hereby suspended, in so far as they relate to the property mentioned above.

RESOLUTION NO. 68182

BE IT RESOLVED by the Council of the City of San Diego, as follows: That the petition of Grant Purdy and William T.C. Morgan for permission to erect and operate a single-family dwelling and garage with six-inch front yard in Zone R-1, with a side yard of 0 feet, with a rear yard of 4 feet and with a lot coverage of 51 per cent, on Lot 2, Block J, Bird Rock City by the Sea is hereby granted.

That a variance to the restrictions of Section 8a of Ordinance No. 8924, of the Ordinances of the City of San Diego, California, be and it is hereby granted, in so far as said restrictions relate to the property mentioned above.

RESOLUTION NO. 68183

BE IT RESOLVED by the Council of the City of San Diego, as follows: That the petition of J.C.Anders, contained in Document No. 309337, for a variance to the building restrictions for constructing a Garage on Lot 1, Block A, Resubdivision of Inspiration Heights, with a side yard of three feet, is hereby denied.

RESOLUTION NO. 68184

BE IT RESOLVED by the Council of the City of San Diego, as follows:

That, subject to subsequent checking and approval, and providing the closing hours shall be 11:00 P.M., wind instruments will not be used, and no solicitation of public funds in the neighborhood, or City, for support of the meeting is made, permission is hereby grant ed to L.W.Pollard, Överseer, The Church of God, to erect and operate a tent for religious services at 38th and Thorn Streets, from September 15th to November 1st, 1938.

RESOLUTION NO. 68185

BE IT RESOLVED by the Council of the City of San Diego, as follows: That permission is hereby granted to Cora L. Griffig and H. Griffig to connect laundry trays in the basement of a house at 2080 First Avenue with a sewer line serving 125 Hawthorn Street; as petitioned for under Document No. 309842.

R E S O L U T I O N NO. 68186

BE IT RESOLVED by the Council of the City of San Diego, as follows: That the request of J.L.Perkins, Major, U.S.Marine Corps, for permission to conduct field training and service practice from October 15th to December 15th, 1938, on Pueblo Lots 1324 and 1325, in Torrey Pines Park, be and said request is hereby denied.

RESOLUTION NO. 68187

BE IT RESOLVED by the Council of the City of San Diego, as follows:

That the petition of the Board of Education of the San Diego Unified School District for closing portions of Alleys in Block 41, City Heights, is hereby granted; subject to written recommendations by the City Engineer and by the City Planning Commission, attached to Document No. 309134. The City Engineer is hereby authorized and directed to submit a description of the lands to be closed, and a description of the district of lands to be assessed for this pro-

RESOLUTION NO. 68188

BE IT RESOLVED by the Council of the City of San Diego, as follows:

That the petition of the Investment Securities Corporation, by Herbert C. Kelly, for closing that portion of Riley Street, lying northerly of a line drawn parallel to and distant 40 feet northerly from the center line of Ingraham Street, in Pueblo Lot 239, is hereby granted.

The City Engineer is hereby authorized and directed to furnish a description of the lands to be closed, and a description of the district of lands to be assessed for the proposed closing.

RESOLUTION NO. 68189

BE IT RESOLVED by the Council of the City of San Diego, as follows: That the claim of Kathryn Howard, 3891 Beta Street, filed on August 25, 1938, against the City of San Diego, in the amount of \$25.00, demanding a refund on account of payment under protest for the installation of a water meter; claimant stating that there was already one meter on the premises; be and said claim is hereby granted.

RESOLUTION NO. 68190

A RESOLUTION AUTHORIZING THE REFUND OF \$25.00 TO KATHRYN

HOWARD, ON ACCOUNT OF CANCELLATION OF ORDER FOR INSTALLA-

TION OF WATER METER.

posed closing.

WHEREAS, Kathryn Howard, 3891 Beta Street, San Diego, California, heretofore paid to the Water Department of The City of San Diego the sum of \$25.00 for installation of water meter; and

WHEREAS, upon investigation it was found that one meter had already been installed on said premises; and

WHEREAS, it appears to this Council that Kathryn Howard is entitled to the refund of the sum of \$25.00; NOW, THEREFORE,

BE IT RESOLVED by the Council of the City of San Diego, as follows: That the City Auditor and Comptroller of the City of San Diego be, and he isnhere by authorized and directed to refund to Kathryn Howard, 3891 Beta Street, San Diego, California, the sum of twenty-five dollars (\$25.00), on account of cancallation of order for installation of water meter; said sum to be refunded from the Water Department Fund of the City of San Diego (Series FA-B-561), as provided by Section 24 of Ordinance No. 1415 (New Series) of the ordinances of said City. Approved as to form by: J.H.McKINNEY. Passed and adopted by the said Council of the said City of San Diego, California, this 6th day of September, 1938, by the following vote, to-wit: YEAS-Councilmen: Crandall, Wansley, Fish, Siebert and Mayor Benbough NAYS-Councilmen: None ABSENT-Councilmen: Housh and Stannard ATTEST: P.J.BENBOUGH Mayor of the City of San Diego, California J.M.ASHLEY City Clerk of the City of San Diego, California (SEAL) By CLARK M. FOOTE, JR Deputy. I HEREBY CERTIFY that the above and foregoing resolution was passed by the Council of the said City of San Diego, at the time and by the vote, above stated. J.M.ASHLEY City Clerk of the City of San Diego, California (SEAL) By CLARK M. FOOTE, JR Deputy. RESOLUTION NO. 68191 BE IT RESOLVED by the Council of the City of San Diego, as follows: That the claim of Stanley J. Nash Company, 3290 El Cajon Avenue, filed on August 23, 1938, in the amount of \$25.00, on account of having cancelled an order for the installa tion of a water meter, after having paid the fee in advance, is hereby granted. RESOLUTION NO. 68192 A RESOLUTION AUTHORIZING THE REFUND OF \$25.00 TO STANLEY J. NASH COMPANY, ON ACCOUNT OF CANCELLATION OF ORDER FOR INSTALLATION OF WATER METER. WHEREAS, Stanley J. Nash Company, 3290 El Cajon Avenue, San Diego, California, heretofore paid to the Water Department of the City of San Diego the sum of \$25.00 for installation of water meter; and WHEREAS, prior to the installation of said meter, the order for such installation was cancelled; and WHEREAS, it appears to this Council that Stanley J. Nash Company is entitled to the refund of the sum of \$25.00; NOW, THEREFORE, BE IT RESOLVED by the Council of the City of San Diego, as follows: That the City Auditor and Comptroller of the City of San Diego be, and he is hereby authorized and directed to refund to Stanley J. Nash Company, 3290 El Cajon Avenue, San Diego, California, the sum of twenty-five dollars (\$25.00), on account of cancellation of order for installation of water meter; said sum to be refunded from the Water Department Fund of the City of San Diego (Series FA-B-561), as provided by Section 24 of Ordinance No. 1415 (New Series) of the ordinances of said City. Approved as to form by: J.H.McKINNEY. Passed and adopted by the said Council of the said City of San Diego, California, this 6th day of September, 1938, by the following vote, to-wit: YEAS-Councilmen: Crandall, Wansley, Fish, Siebert and Mayor Benbough NAYS-Councilmen: None ABSENT-Councilmen: Housh and Stannard ATTEST: P.J.BENBOUGH Mayor of the City of San Diego, California J.M.ASHLEY City Clerk of the City of San Diego, California (SEAL) By CLARK M. FOOTE, JR Deputy. I HEREBY CERTIFY that the above and foregoing resolution was passed by the Council of the said City of San Diego, at the time and by the vote, above stated. J.M.ASHLEY (SEAL) City Clerk of the City of San Diego, California. By CLARK M. FOOTE, JR Deputy.

201

RESOLUTION NO. 68193

BE IT RESOLVED by the Council of the City of San Diego, as follows: That the City Engineer and the City Attorney are hereby authorized and directed to proceed, by condemnation proceedings or otherwise, with the proposed improvement on EUCLID AVENUE, between El Cajon Boulevard and the south line of Talmadge Park Estates, as said proposed improvements affect property on the west side of Euclid Avenue.

I HEREBY CERTIFY that the above and for egoing is a full, true and correct copy of Resolutions Nos. 68164 to 68193 inclusive of the Resolutions of the City of San Diego, California as passed and adopted by the Council of said City on the 6th day of September, 1938.

J.M.ASHLEY City Clerk of the City of San Diego, California

By_____ Afelen M. Willig____ Deputy.

RESOLUTION NO. 68194

BE IT RESOLVED by the Council of the City of San Diego, as follows: That Document No. 309961, a Communication from S.D.Voiture #732, 40 and 8, American Legion requesting an appropriation of \$300.00 is hereby referred to the Anti-Racketeer ing Committee for a report at the next meeting of the Council.

BE IT RESOLVED by the Council of the City of San Diego, as follows: That Document No. 309961, a Communication from S.D.Voiture #732, 40 and 8, American Legion requesting an appropriation of \$300.00 is hereby referred to the City Manager with power to act; subject to recommendation to be made by the Anti-Racketeering Committee.

RESOLUTION NO. 68196 PACIFIC HIGHWAY LIGHTING DISTRICT NO. 1.

BE IT RESOLVED by the Council of the City of San Diego, as follows:

That the proposed assessment of the total amount of the costs and expenses of the work or improvement of furnishing electric current for the lighting of PACIFIC HIGHWAY, between the northerly line of Broadway and a line parallel to and distant 25.00 feet north-westerly from the northeasterly prolongation of the northwesterly line of Barnett Avenue; and SUBWAY STREET, between the northeasterly line of Pacific Highway and a line parallel to and distant 50.00 feet northeasterly from the northeasterly line of Pacific Highway, in the City of San Diego, California, made and filed with the Clerk of said Council by the City En gineer of said City of San Diego; and which said proposed assessment is contained in the document entitled, "Engineer's Report and Assessment for Pacific Highway Lighting District No. 1," filed in the office of said City Clerk August 12, 1938, be, and the same is hereby confirmed.

BE IT FURTHER RESOLVED, that the report of said City Engineer, heretofore made and filed with the Clerk of said Council, being contained in said document hereinabove referred to, be, and the same is hereby adopted as a whole.

RESOLUTION NO. 68197

CONFIRMING THE CITY ENGINEER'S ASSESSMENT NO. 1667 FOR WORK UPON PLUM STREET, BETWEEN DUMAS STREET AND BROWN-ING STREET, IN THE CITY OF SAN DIEGO, CALIFORNIA, UNDER RESOLUTION OF INTENTION NO. 67451.

Notice of the time and place fixed for the hearing of appeals in the matter of Assessment No. 1667, made by the City Engineer of said City to cover the cost and expenses of the work done upon Plum Street between Dumas Street and Browning Street, in said City, under Resolution of Intention No. 67451, adopted by the Council on the 19th day of April, 1938, having been duly given and made in the manner required by law, and the legal time for filing such appeals and the time fixed for hearing thereon having passed and elapsed, and no appeals in the matter of said assessment having been filed, and the Council being satis-fied with the correctness of said assessment; NOW, THEREFORE,

BE IT RESOLVED by the Council of the City of San Diego, that the said Assessment No. 1667 of the said City Engineer made to cover the cost and expenses of the work done upon Plum Street between Dumas Street and Browning Street, within the limits as described in said Resolution of Intention No. 67451, be, and the same is hereby approved and confirmed, and the City Engineer is hereby authorized to attach his warrant thereto and record the same in the manner and form required by law. Said warrant shall bear date of this order.

RESOLUTION OF AWARD NO. 68198

ALLEY IN BLOCK 8, CITY HEIGHTS ANNEX NO. 2

RESOLVED, that the Council of the City of San Diego, California, having in open session on the 6th day of September, 1938, opened, examined and publicly declared all sealed proposals or bids for the following work to be done and improvement to be made in said City, to-wit:

All the street work and improvement described in Resolution of Intention No.67855 adopted by the Council on July 12, 1938, and on file in the office of the City Clerk of said City for the grading, paving and otherwise improving of the ALLEY IN BLOCK 8, CITY HEIGHTS ANNEX NO. 2, in the City of San Diego, California, within the limits and as particularly described in said Resolution of Intention.

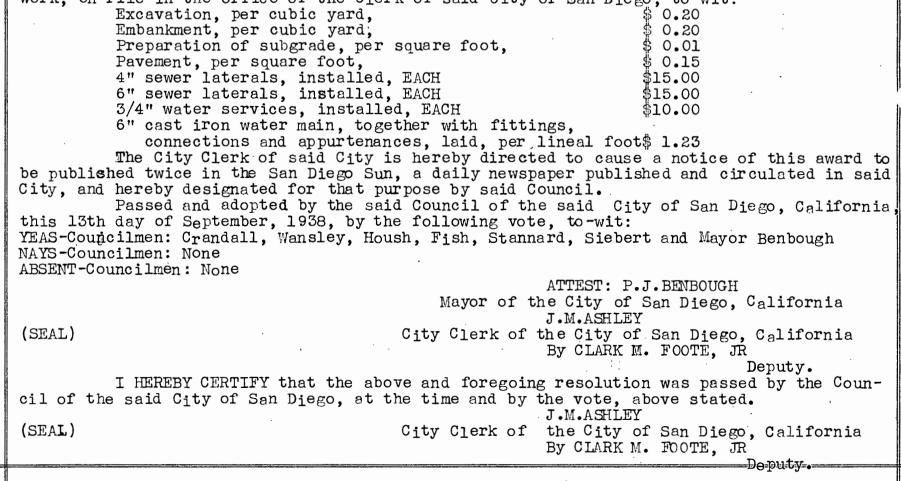
For a particular description of the work reference is hereby made to said Resolution of Intention.

The costs and expenses of said work and improvement are to be assessed upon the district which is more particularly described in said Resolution of Intention.

The said Council determined that serial bonds extending over a period ending nine years from the second day of January next succeeding the fifteenth day of the next October following their date, bearing interest at the rate of six per cent. per annum, shall be issued to represent assessments of twenty-five dollars or more for the expenses of said work and improvement, as provided by the Improvement Act of 1911, and amendments thereto.

For further particulars, reference is hereby made to said Resolution of Intention. Said Council hereby rejects all of said proposals or bids, except the next herein mentioned, and hereby awards the contract for said work or improvement to the lowest, regular responsible bidder, to-wit: To GRIFFITH COMPANY at the prices named in its bid, for said work, on file in the office of the Clerk of said City of San Diego, to-wit:

202



RESOLUTION OF AWARD NO. 68199

MISSION BEACH LIGHTING DISTRICT NO. 2.

RESOLVED, that the Council of the City of San Diego, California, having in open session on the 31st day of August, 1938, opened, examined and publicly declared all sealed proposals or bids offered for doing the following work, to-wit:

The furnishing of electric current for the lighting of the street lamps on mast arms attached to the poles located in MISSION BOULEVARD, between the southerly extremity of said Mission Boulevard and the southerly line of San Fernando Place, in Mission Beach, in the City of San Diego, California, together with the maintenance of said mast arms, wires and lamps on said Mission Boulevard, between the limits above mentioned. Such furnishing of electric current and such maintenance of appliances shall be for a period of one year from and including August 17, 1938, to-wit, to and including August 16, 1939.

All of said work shall be done strictly in accordance with the plans and specifications contained in the report of the City Engineer of said City, being document entitled, "Engineer's Report and Assessment for Mission Beach Lighting District No. 2," filed June 24 1938 in the office of the City Clerk of said City.

Said Council hereby rejects all of said proposals or bids, except the next herein mentioned, and hereby awards the contract for said work to the lowest responsible bidder, to-wit: To SAN DIEGO CONSOLIDATED GAS & ELECTRIC COMPANY, at the prices specified in its bid for said work, on file in the office of the Clerk of said City of San Diego, to-wit: ONE THOUSAND THREE HUNDRED THIRTY-TWO DOLLARS (\$1,332.00).

And said Council does hereby require and fix the sum of THREE HUNDRED THIRTY-THREE DOLLARS (\$333.00) as the penal sum of the undertaking to be given for the faithful perform-ance of the contract for the doing of said work.

The Clerk of said City of San Diego is hereby directed to serve written notice upon the said SAN DIEGO CONSOLIDATED GAS & ELECTRIC COMPANY, the bidder depositing the said lowest responsible bid, that the contract has been awarded to said bidder, for the doing of said work.

AND BE IT FURTHER RESOLVED, that a majority of the members of the Council of said City of San Diego be, and they are, authorized and directed to enter into said contract with said SAN DIEGO CONSOLIDATED GAS & ELECTRIC COMPANY on behalf of said City of San Diego.

Passed and adopted by the said Council of the said City of San Diego, California, this 13th day of September, 1938, by the following vote, to-wit: YEAS-Councilmen: Crandall, Wansley, Housh, Fish, Stannard, Siebert and Mayor Benbough NAYS-Councilmen: None ABSENT-Councilmen: None

ATTEST: P.J.BENBOUGH

Mayor of the City of San Diego, California J.M.ASHLEY

(SEAL)

City Clerk of the City of San Diego, California By CLARK M. FOOTE, JR

Deputy.

I HEREBY CERTIFY that the above and foregoing resolution was passed by the Council of the said City of San Diego, at the time and by the vote, above stated. J.M.ASHLEY

(SEAL)

City Clerk of the City of San Diego, California

By CLARK M. FOOTE, JR

Deputy

RESOLUTION OF AWARD NO. 68200

ADAMS AVENUE LIGHTING DISTRICT NO. 1,

RESOLVED, that the Council of the City of San Diego, California, having in open session on the 6th day of September, 1938, opened, examined and publicly declared all seal-ed proposals or bids offered for doing the following work, to-wit:

The furnishing of electric current for the lighting of the ornamental street lights located on ADAMS AVENUE, between Boundary Street and 36th Street, in the City of San Diego, California; such furnishing of electric current shall be for a period of one year from and including August 28, 1938, to-wit; to and including August 27, 1939. All of said work shall be done strictly in accordance with the plans and specifi-

cations contained in the report of the City Engineer of said City, being document entitled, "Engineer's Report and Assessment for Adams Avenue Lighting District No. 1," filed July 1, 1938, in the office of the City Clerk of said City.

Said Council hereby rejects all of said proposals or bids, except the next herein mentioned, and hereby awards the contract for said work to the lowest responsible bidder, to-wit: To SAN DIEGO CONSOLIDATED GAS & ELECTRIC COMPANY, at the prices specified in its bid for said work, on file in the office of the Clerk of said City of San Diego, to-wit: NINE HUNDRED DOLLARS (\$900.00).

And said Council does hereby require and fix the sum of TWO HUNDRED TWENTY-FIVE DOLLARS (\$225.00) as the penal sum of the undertaking to be given for the faithful performance of the contract for the doing of said work. The Clerk of said City of San Diego is hereby directed to serve written notice upon the said SAN DIEGO CONSOLIDATED GAS & ELECTRIC COMPANY, the bidder depositing the said lowest responsible bid, that the contract has been awarded to said bidder, for the doing of said work. AND BE IT FURTHER RESOLVED, that a majority of the members of the Council of said City of San Diego be, and they are, authorized and directed to enter into said contract with said SAN DIEGO CONSOLIDATED GAS & ELECTRIC COMPANY on behalf of said City of San Diego. Passed and adopted by the said Council of the said City of San Diego, California, this 13th day of September, 1938, by the following vote, to-wit: YEAS-Councilmen: Crandall, Wansley, Housh, Fish, Stannard, Siebert and Mayor Benbough NAYS-Councilmen: None ABSENT-Councilmen: None ATTEST: P.J.BENBOUCH Mayor of the City of San Diego, California J.M.ASHLEY (SEAL) City Clerk of the City of San Diego, California By CLARK M. FOOTE, JR Deputy. I HEREBY CERTIFY that the above and foregoing resolution was passed by the Council of the said City of San Diego, at the time and by the vote, above stated. J.M.ASHLEY City Clerk of the City of San Diego, California (SEAL)

203

By CLARK M. FOOTE, JR

Deputy.

RESOLUTION ORDERING IMPROVEMENT NO. 68201

ROSEVILLE LIGHTING DISTRICT NO. 1.

RESOLVED by the Council of the City of San Diego, California, that the public interest and convenience of said City require that the following improvement be made within said City, and therefore the said Council hereby orders the said following improvement to be made, to-wit:

The furnishing of electric current for the lighting of the ornamental street lights located on the following streets in the City of San Diego, California, to-wit:

VOLTAIRE STREET, between Clove Street and Plum Street;

WHITTIER STREET, between Clove Street and Locust Street;

XENOPHON STREET, between Clove Street and Willow Street;

YONGE STREET, between Clove Street and Willow Street;

EDITH LANE, for its entire length;

PLUM STREET, between Udal Street and Yonge Street;

WILLOW STREET, between Voltaire Street and Whittier Street;

Such furnishing of electric energy shall be for a period of one year from and including October 15, 1938, to-wit, to and including October 14, 1939.

All of said work shall be done strictly in accordance with the plans and specifications contained in the report of the City Engineer of said City, being document entitled, "Engineer's Report and Assessment for Roseville Lighting District No. 1", filed August 1, 1938 in the office of the City Clerk of said City.

AND BE IT FURTHER RESOLVED that said Council declares, and said Council does hereby declare, that on the 6th day of September, 1938, said Council did by Resolution No. 68164 confirm the proposed assessment of the total amount of the costs and expenses of said proposed improvement, heretofore made and filed with the Clerk of said Council by the City Engineer of said City, and which said proposed assessment is contained in document entitled, "Engineer's Report and Assessment for Roseville Lighting District No. 1", on file in the office of said City Clerk; and adopted as a whole the report of said City Engineer, as contained in said document.

AND HE IT FURTHER RESOLVED that the said assessment is hereby levied upon the respective subdivisions of land in the assessment district, more particularly described in said assessment and report, and the diagram attached thereto, and made a part thereof.

That the Clerk of said City of San Diego is hereby directed to transmit to the Treasurer of the said City of San Diego, the diagram and assessment contained in said report of said City Engineer.

Passed and adopted by the said Council of the said City of San Diego, California, this 13th day of September, 1938, by the following vote, to-wit: YEAS-Councilmen: Crandall, Wansley, Housh, Fish, Stannard, Siebert and Mayor Benbough NAYS-Councilmen: None ABSENT-Councilmen: None

ATTEST: P.J.BENBOUGH

Mayor of the City of San Diego, California. J.M.ASHLEY

(SEAL)

City Clerk of the City of San Diego, California By CLARK M. FOOTE, JR

Deputy. I HEREBY CERTIFY that the above and foregoing resolution was passed by the Council of the said City of San Diego, at the time and by the vote above stated.

J.M.ASHLEY

(SEAL)

City Clerk of the City of San Diego, California By CLARK M. FOOTE, JR

Deputy.

RESOLUTION NO. 68202

RELATING TO PROPOSED ASSESSMENT FOR IMPROVEMENTS IN

PORTION OF THE ALLEY IN BLOCK 148, UNIVERSITY HEIGHTS. BE IT RESOLVED by the Council of the City of San Diego, California, that it contemplates the passage of a resolution of intention to make certain improvements for which an assessment will be levied, and that it is hereby determined as follows:

1. That the proposed improvement consists of the grading, paving and otherwise improving of the south 550 feet of the ALLEY IN BLOCK 148, UNIVERSITY HEIGHTS, in the City

of San Diego, California. 2. That the boundary of the proposed district of lands to be assessed to pay the costs and expenses of said contemplated improvement is shown upon that certain plat on file in the office of the City Clerk of said City under Document No. 309852. Reference is hereby made to said plat for a particular description of such district.

3. That said proposed improvement and said proposed assessment is to be done and made under the provisions of that certain act of the legislature of California commonly known and designated as the "Improvement Act of 1911" (Statutes of 1911, p. 730), and amend ments thereto.

204

4. That, after considering the preliminary report of the City Engineer thereon and having determined the above matters, the initial view of this Council is that the said contemplated improvement is one in which the probable assessments will not exceed the limitations set up by the "Special Assessment, Investigation, Limitation and Majority Protest Act of 1931."

BE IT FURTHER RESOLVED, that the City Clerk of said City of San Diego be, and he is hereby authorized and directed to mail, prepaid, post cards, each with an addressed reply post card attached thereto, with the return postage thereon guaranteed, giving notice of said contemplated action, by addressing and mailing said cards to each person to whom land in the proposed assessment district is assessed on the last equalized County Assessment Roll, at his address as shown upon such roll, and to any person, whether owner in fee or having a lien upon, or legal or equitable interest in any land within said proposed district, who has filed his name and address and the designation of the land in which he is interested with the said City Clerk. Said return post card as sent out shall be addressed to the City Clerk of San Diego; said Clerk shall file his affidavit of mailing such notices and must include therein a list of the names and addresses to whom such notices were sent, all in manner and form as provided by law.

Passed and adopted by the said Council of the said City of San Diego, California, this 13th day of September, 1938, by the following vote, to-wit: YEAS-Councilmen: Crandall, Wansley, Housh, Fish, Stannard, Siebert and Mayor Benbough NAYS-Councilmen: None ABSENT-Councilmen: None

> ATTEST: P.J.BENBOUGH Mayor of the City of San Diego, California J.M.ASHLEY City Clerk of the City of San Diego, California By CLARK M. FOOTE, JR Deputy.

(SEAL)

I HEREBY CERTIFY that the above and foregoing resolution was passed by the Council of the said City of San Diego, at the time and by the vote, above stated.

(SEAL)

J.M.ASHLEY City Clerk of the City of San Diego, California By CLARK M. FOOTE, JR.

Deputy.

RESOLUTION NO. 68203

WHEREAS, the Harbor Commission of the City of San Diego, pursuant to the powers vested in said Commission by Section 54 of the Charter of said City, has entered into a lease of certain portions of the tidelands with Shell Oil Company, a corporation, for a period of years ending on the 30th day of September, 1948, upon the terms and conditions contained in the form of lease, copy of which is hereto attached and made a part of this resolution; NOW, THEREFORE,

BE IT RESOLVED by the Council of the City of San Diego, as follows:

That said lease, copy of which is hereto attached, between the Harbor Commission of the City of San Diego and Shell Oil Company, a California corporation, be, and the same is hereby in all respects ratified, confirmed and approved.

BE IT FURTHER RESOLVED, that the City Clerk be, and he is hereby directed to cause certified copies of this resolution to be attached to the original and duplicate original of said lease.

Approved as to form by: H.B.DANIEL.

LEASE

THIS INDENTURE OF LEASE, made and entered into this 8th day of September, 1938, by and between THE CITY OF SAN DIEGO, a municipal corporation in the County of San Diego, State of California, acting by and through the Harbor Commission of said City, as Lessor, hereinafter sometimes called the City, and SHELL OIL COMPANY, a California corporation, hereinafter designated as the Lessee, WITNESSETH:

That the City, Lessor as aforesaid, does by these presents demise and let unto the Lessee, upon the terms and conditions, and for the purposes and uses hereinafter recited, and the Lessee hereby hires and accepts from the City, upon the terms and conditions and for the uses and purposes hereinafter recited, all those lands bordering and extending into the Bay of San Diego, and being a portion of those lands conveyed to the City of San Diego by the State of California under the provisions of that certain Act of the Legislature, entitled, "An Act conveying certain tidelands and lands lying under inland navigable waters situated in the Bay of San Diego to the City of San Diego, in furtherance of navigation and commerce and the fisheries, and providing for the government, management and control thereof," approved on the first day of May, 1911, and as subsequently amended, more particularly described as follows, to-wit:

Beginning at a point on the mean high tide line where said mean high tide line would be intersected by the southwesterly prolongation of the northwesterly line of Crosby Street; thence southwesterly along the southwesterly prolongation of the northwesterly line of Crosby Street to an intersection with the U.S.Pierhead line as established in 1912; thence north 50° 50' west along said U.S.Pierhead line to a point where said Pierhead line would be intersected by a line drawn parallel to and distant 100 feet northwesterly from the southwesterly prolongation of the northwesterly line of Crosby Street; thence northeasterly along a line drawn parallel to and distant 100 feet northwesterly from the southwesterly prolongation of the northwesterly line of Crosby Street; then southwesterly prolonga tion of the northwesterly line of Crosby Street to an intersection with the mean high tide line; thence southeasterly along said mean high tide line to the point of beginning.

The lands hereinabove described being shown on the map or plat attached hereto, marked 'Exhibit "A", and made a part of this lease.

TO HAVE AND TO HOLD the said premises and each and every parcel thereof unto the said Lessee, for the period of ten (10) years, beginning on the 1st day of October, 1938, and ending on the 30th day of September, 1948, unless sooner terminated as herein provided, at the following rentals:

For the first two-year portion of said term, Seventy-five dollars (\$75.00) per month;

For the last eight-year portion of said term, One hundred dollars (\$100.00) per month;

All rentals hereunder shall be due and payable monthly in advance upon the first day of each and every month during the term of this lease.

In addition to the rentals hereinabove provided to be paid, the Harbor Commission of said City may assess a tax of one-half cent (1/2a) per barrel of forty-two (42) gallons for all oil passing over the dock to be constructed on said leased premises.

Neither the whole, nor any part of this lease shall be assignable or transferable, nor shall the Lessee have the right to sublet the leased premises, or any part thereof, without the consent of the Harbor Commission, evidenced by resolution duly adopted.

The Council of said City, and the Harbor Commission of said City, and the people of said City, hereby reserve the right and privilege to annul, change or modify this lease in such manner as may seem proper, upon the payment to said Lessee of reasonable compensation for damages occasioned by said annulment, change or modification. The reasonable compensation herein provided to be paid to the Lessee shall be based upon and limited to compensation for the actual value of such buildings, structures and physical improvements placed upon the demised premises by the Lessee, as are required, authorized or permitted under the terms of this lease, and shall not be held to include compensation to said Lessee for any damage to, interference with, or loss of business or franchise occasioned by any such amendment, change or modification. In addition to the foregoing provisions, it is hereby agreed by the parties to this lease that the same is granted and accepted upon the further terms and conditions here inafter provided, to-wit: (1) That the demised premises shall be used only and exclusively for the purpose of maintaining and operating thereon wharves and trestles, or both. That said Lessee shall have the right to construct, maintain and operate upon such wharves or trestles, and remove therefrom, pipe lines for the transportation of oil, water and gas, and other substances, and lines for telephone, telegraph, light and /or power purposes, and also such building, structures, appliances and appurtenances as may be necessary or convenient for the proper use and enjoyment of said wharves and trestles and for the loading and discharging of cargo upon or from vessels thereat. That said Lessee shall also have the right to dock or cause to be docked vessels at such wharves or trestles for the purpose of loading or discharging cargo, subject to such regulations as are now in force or may be hereafter prescribed by the proper authority of the City of San Diego, covering the dockage of vessels at wharves in the Bay of San Diego. (2) That all plans for buildings, structures, wharves and improvements to be erected or placed upon said leased premises shall comply with all the ordinances and regulations of The City of San Diego, and shall be subject to the approval of the Harbor Commission and the Planning Commission of said City. (3) That upon the expiration of the term of this lease, or upon the sooner termination thereof, as herein provided, said Lessee shall promptly remove from said premises such wharves, trestles, pipe lines, lines for telephone, telegraph, light and/or power purposes.

and such buildings, structures, appliances and appurtenances as may have been constructed by said Lessee on said premises.

(4) At no time during the life of this lease shall The City of San Diego be required to make any improvement on or for the benefit of the said leased lands hereinabove described; and it is expressly understood that The City of San Diego shall not bear any of the costs of any dredging whatever from the said leased premises to deep water channel, which will be necessitated by reason of filling done by said The City of San Diego.

(5) It is further stipulated and agreed that this lease is made upon the express condition that the said Lessee will make such provisions for the disposal of surface storm waters emptying into the Bay of San Diego, at any point where said described tidelands would be reclaimed by the said Lessee of said tidelands, as may be required of it by the Harbor Commission of the City of San Diego. It is further understood and agreed that the cost of making such provisions for the disposal of such storm waters shall be borne wholly by the said Lessee.

(6) In the event that the U.S.Bulkhead Line shall at any time be re-established and moved channelward, then and in that event said Lessee shall have all the additional ground between the 1912 Bulkhead Line and any new bulkhead line, and shall pay rental there for at such rate as may be determined upon by the Harbor Commission of the City of San Diego.

(7) In the event that the Lessee shall fail to fulfill in any manner the uses and purposes for which the said premises are leased, as above stated, or shall fail or refuse to perform the obligations by it under this lease undertaken, then and in that event this lease shall terminate, and said Lessee shall have no further rights thereunder, and the said Lessee shall remove from said demised premises and shall have no further right or claim thereto, and the said City shall immediately thereupon, without recourse to the Courts, have the right to take possession of said property, and said Lessee shall forfeit all rights and claims thereto and thereunder; and said Lessee, in accepting this lease, hereby acknowledges the right of said City to take possession of said premises immediately upon the neglect or refusal of said Lessee to comply with the terms and conditions hereinbefore mentioned.

(8) Reference is hereby made to all laws as now existing, and as hereafter amended or enacted applicable to the leasing of tidelands by the City of San Diego, and by such reference all restrictions or conditions imposed or reservations made thereby are made a part

of this lease, with like effect as though the same were expressly set forth herein. (9) It is hereby expressly understood and agreed by and between the parties hereto that upon the execution and going into effect of this lease, that that certain lease hereto-fore executed between The City of San Diego and Shell Oil Company, a California corporation, which said lease is dated February 1, 1935, and is on file in the office of the City Clerk of said City, bearing Document No. 292242, and recorded in Book 8, page 274, Records of said City Clerk, shall immediately terminate, and that all rights and obligations thereunder, both of the Lessor and of the Lessee, shall cease and determine.

IN WITNESS WHEREOF, a majority of the members of the Harbor Commission of the City of San Diego have hereunto subscribed their names, as and for the act of said City, and the said Lessee has caused this instrument to be executed, and its corporate name and seal to be hereunto affixed, by its proper officers thereunto duly authorized, the day and year first hereinabove written.

THE CITY OF SAN DIEGO. Lessor.

Members of the Harbor Commission of the City of San Diego.

SHELL OIL COMPANY, Lessee Ву _

I hereby approve the form of the foregoing Lease, this 24th day of July, 1938. D.L.AULT, City Attorney

By

By H.B.DANIEL, Assistant City Attorney Passed and adopted by the said Council of the said City of San Diego, California, this 13th day of September, 1938, by the following vote, to-wit: YEAS-Councilmen: Crandall, Wansley, Housh, Fish, Stannard, Siebert and Mayor Benbough NAYS-Councilmen: None ABSENT-Councilmen: None

ATTEST: P.J.BENBOUGH

Mayor of the City of San Diego, California J.M.ASHLEY

City Clerk of the City of San Diego, California By CLARK M. FOOTE, JR

Deputy.

I HEREBY CERTIFY that the above and foregoing resolution was passed by the Council of the said City of San Diego, at the time and by the vote, above stated. J.M.ASHLEY

(SEAL)

206

City Clerk of the City of San Diego, California By CLARK M. FOOTE, JR

Deputy.

R E S O L U T I O N NO. 68204 BE IT RESOLVED by the Council of the City of San Diego, as follows:

That the deed of Bank of America National Trust and Savings Association, executed in favor of the City of San Diego, bearing date June 27, 1938, conveying to said City an easement and right of way for alley purposes through, along and across all of the vacated alley in Block 141 of Mannasse and Schiller's Subdivision of Pueblo Lot 1157, according to map thereof No. 209, filed in the office of the County Recorder of San Diego County, Cali-fornia, July 11, 1870, vacated and closed to public use April 1, 1914, by Resolution No. 16879 of the Common Council of the City of San Diego, be, and the same is hereby accepted on the conditions therein expressed; and the land therein conveyed is hereby set aside and dedicated to the public use as and for a public street or alley;

And the City Clerk of said City is hereby authorized and directed to file the said deed of record in the office of the County Recorder of San Diego County, California, together with a certified copy of this resolution.

RESOLUTION NO. 68205

BE IT RESOLVED by the Council of the City of San Diego, as follows:

That the quitclaim deed of San Diego Consolidated Gas & Electric Company, bearing date August 26, 1938, remising and quitclaiming unto The City of San Diego the southwesterly half of the alley in Block 141, Mannassee & Schiller's Subdivision of Pueblo Lot 1157, ac-cording to the Map thereof No. 209, filed in the office of the County Recorder of San Diego County, California, July 11, 1870, vacated and closed to public use April 2, 1914, by Resolu tion No. 16879 of the Common Council of the City of San Diego, lying contiguous to and ad-

(

(SEAL)

joining Lots 1 to 11, inclusive, and Lots 13 to 24, inclusive, in said ^Block 141, be, and the same is hereby accepted on the conditions therein expressed;

And the City Clerk of said City is hereby authorized and directed to file the said quitclaim deed of record in the office of the County Recorder of San Diego County, California, together with a certified copy of this resolution.

RESOLUTION NO. 68206

A RESOLUTION DETERMINING AND DECLARING THAT THE PUBLIC INTEREST, CONVENIENCE AND NECESSITY OF THE CITY OF SAN DIEGO, CALIFORNIA, AND THE INHABITANTS THEREOF, REQUIRE THE WIDENING OF THAT CERTAIN PUBLIC ROAD KNOWN AS CAMINO DEL RIO, SITUATED WITHIN THE CITY OF SAN DIEGO. BETWEEN THE SOUTHEASTERLY LINE OF TAYLOR STREET AND A NORTHEAST-ERLY LINE OF LOT 7 IN PUEBLO LOT 1113, AS SHOWN ON PLAT OF LOT 32, EX-MISSION RANCHO AND PART OF PUEBLO LOT 1113, BEING MAP NO. 875, ON FILE IN THE OFFICE OF THE COUNTY RECORDER OF SAN DIEGO COUNTY, CALIFORNIA; AND THAT THE PUBLIC INTEREST, CONVENIENCE AND NECESSITY DEMAND THE AC-QUISITION OF THE LAND TO BE USED BY SAID CITY FOR THE WIDENING OF SAID ROAD KNOWN AS CAMINO DEL RIO, WITHIN THE AREA AFORESAID; AND DECLARING THE INTENTION OF THE CITY OF SAN DIEGO TO ACQUIRE SAID LANDS AND RIGHTS UN-DER EMINENT DOMAIN PROCEEDINGS; AND DIRECTING THE CITY ATTORNEY OF THE CITY OF SAN DIEGO TO COMMENCE AN ACTION IN THE SUPERIOR COURT OF THE COUNTY OF SAN DIEGO, STATE OF CALIFORNIA, FOR THE PURPOSE OF CONDEMNING AND ACQUIR-ING SAID LAND.

BE IT RESOLVED by the Council of the City of San Diego, as follows:

Section 1. That the public interest, convenience and necessity of the City of San Diego, State of California, and the inhabitants thereof, require the widening of that certain road known as Camino del Rio, within The City of San Diego, between the southeasterly line of Taylor Street and a northeasterly line of Lot 7 in Pueblo Lot 1113, as shown on Plat of Lot 32, Ex-Mission Rancho and Part of Pueblo Lot 1113, being Map No. 875, on file in the office of the County Clerk of said San Diego County, California.

Section 2. That the public interest, convenience and necessity of said City of San Diego, and of the inhabitants thereof, demand the acquisition and taking of said lands for the widening of that certain road known as Camino del Rio, situated within The City of San Diego, between the limits thereof as hereinbefore described.

Section 3. That the property to be taken by said City hereinabove referred to is described as follows, to-wit:

PARCEL 1. All that portion of Lot 1, Block 415, Old San Diego, in the City of San Diego, County of San Diego, State of California, according to Map thereof made by James Pascoe, a certified copy of which map is filed as Miscellaneous Map No. 40, in the Office of the County Recorder of said County of San Diego, together with all that portion of the northeasterly half of Fort Stockton Drive, shown as Walnut Street on said Miscellaneous Map No. 40, closed to public use May 11, 1925 by Resolution No. 34024 of the Common Council of said City of San Diego, lying contiguous to and adjoining said Lot 1 on the southwest, particularly described as follows:

Beginning at a point on the southeasterly line of said Lot 1 which bears north 36° 09' 45" east 82.87 feet from the most southerly corner of said Lot 1; thence north 83° 12' 15" west a distance of 172.12 feet to a point on the southwesterly prolongation of the northwesterly line of said Block 415 which bears south 36° 09' 45" west 0.25 of a foot from the most westerly corner of said Block 415; thence south 36° 09' 45" west along the southwester 1y prolongation of the northwesterly line of said Block 415, a distance of 24.75 feet to the center line of original Walnut Street as shown on said Miscellaneous Map No. 40; thence south 53° 50' 15" East along the center line of said original Walnut Street, a distance of 150.00 feet to an intersection with the southwesterly prolongation of the southeasterly line of said Lot 1 as shown on said Miscellaneous Map No. 40; thence north 36° 09' 45" east along the southwesterly line of said Lot 1 and along the south-easterly line of said Lot 1, a distance of 107.87 feet to the point or place of beginning; Containing 9947 square feet.

PARCEL 2. All that portion of Lot 3, Block 415, Old San Diego, in the City of San Diego, County of San Diego, State of California, according to Map thereof made by James Pas coe, arcertified copy of which map is filed as Miscellaneous Map No. 40, in the Office of the County Recorder of said County of San Diego, particularly described as follows:

Beginning at the most southerly corner of said Lot 3; thence north 36° 09' 45" east along the southeasterly line of said Lot 3, a distance of 18.57 feet to a point; thence north 83° 12' 15" west a distance of 37.87 feet to a point on the southwesterly line of said Lot 3 which bears north 53° 50' 15" west 33.00 feet from the most southerly corner of said Lot 3: thence south 53° 50' 15" east along the southwesterly line of said Lot 3, a distance 33.00 feet to the point or place of beginning; Containing 306 square feet. PARCEL 3. All that portion of Lot 4, Block 415, Old San Diego, in the City of San Diego, County of San Diego, State of California, according to Map thereof made by James Pas coe, a certified copy of which map is filed as Miscellaneous Map No. 40, in the Office of the County Recorder of said County of San Diego, together with all that portion of the northeasterly half of Fort Stockton Drive, shown as Walnut Street on said Miscellaneous Map No. 40, closed to public use May 11, 1925, by Resolution No. 34024 of the Common Council of said City of San Diego, lying contiguous to and adjoining said Lot 4 on the southwest, particularly described as follows: Beginning at the most easterly corner of said Lot 4; thence north 53° 50' 15" west along the northeasterly line of said Lot 4, a distance of 33.00 feet to a point; thence north 83° 12' 15" west a distance of 134.25 feet to a point on the northwesterly line of said Lot 4 which bears north 36° 09' 45" east 82.87 feet from the most westerly corner of said Lot 4 as shown on said Miscellaneous Map No. 40; thence South 36° 09' 45" west along the northwesterly line of said Lot 4 and along the southwesterly prolongation thereof, a distance of 107.87 feet to an intersection with the center line of said original Walnut Street as shown on said Miscellaneous Map No. 40; thence south 53° 50' 15" east along the center line of said original Walnut Street, a distance of 111.88 feet to a point; thence south 83° 12' 15" east a distance of 43.75 feet to a point on the southwesterly prolongation of the southeasterly line of said Block 415 which bears south 36° 09' 45" west 153.54 feet from the most easterly corner of said Lot 4; thence north 36° 09' 45" east along the southwesterly prolongation of the southeasterly line of said Block 415 and along the southeasterly line of said Block 415, a distance of 153.54 feet to the point or place of beginning; Containing 21,904 square feet. PARCEL 4. All that portion of Lot 2, Block 470, Old San Diego, in the City of San Diego, County of San Diego, State of California, according to Map thereof made by James Pas coe, a certified copy of which map is filed as Miscellaneous Map No. 40, in the Office of the County Recorder of said County of San Diego, particularly described as follows:

208

Beginning at a point on the northwesterly line of said Lot 2 which bears south 36° 07' 15" west 31.90 feet from the most northerly corner of said Lot 2; thence south 84° 31' 48" east a distance of 62.57 feet to a point on the northeasterly line of said Lot 2 which bears south 53° 52' 45" east 53.83 feet from the most northerly corner of said Lot 2; thence north 53° 52' 45" west along the northeasterly line of said Lot 2, a distance of 5.89 feet to a point on the southerly line of Camino del Rio as the same now exists; thence north 85° 18' 15" west along said southerly line of Camino del Rio, a distance of 56.18 feet to a point on the northwesterly line of said Lot 2 which bears north 36° 07' 15" east 2.61 feet from the point of beginning; thence south 36° 07' 15" west along the northwesterly line of said Lot 2, a distance of 2.61 feet from the point or place of beginning; Containing 158 square feet.

PARCEL 5. All that portion of Lot 4, Block 471, Old San Diego, in the City of San Diego, County of San Diego, State of California, according to Map thereof made by James Pascoe, a certified copy of which map is filed as Miscellaneous Map No. 40 in the Office of the County Recorder of said County of San Diego, particularly described as follows:

Beginning at a point on the southeasterly line of said Lot 4 which bears north 36 07' 15" east 95.78 feet from the most southerly corner of said Lot 4; thence north 84° 31' 48" west a distance of 187.89 feet to a point on the northwesterly line of said Lot 4 which bears north 36° 07' 15" east 2.02 feet from the most westerly corner of said Lot 4; thence North 36° 07' 15" east along the northwesterly line of said Lot 4, a distance of 5.33 feet to the southerly line of Camino del Rio as the same now exists; thence South 85° 18' 15" east along the said southerly line of Camino del Rio, a distance of 21.62 feet to a point on the southwesterly line of Five Acre Lot 12, Joseph Reiner's Subdivision of Pueblo Lot 1103, according to Map thereof filed in Book 1, Page 183, of Deeds, records of said County Recorder, which bears north 15° 12' 45" west 1.38 feet from the most southerly corner of said Five Acre Lot 12; thence South 15° 12' 45" east along the southwesterly line of said Five Acre Lot 12, a distance of 1.38 feet to the most southerly corner thereof; thence north 74° 47' 15" east along the southeasterly line of said Five Acre Lot 12, a distance of 7.45 feet to a point on said southerly line of Camino del Rio; thence South 85° 18' 15" East along the said southerly line of Camino del Rio, a distance of 154.16 feet to a point on the southeasterly line of said Lot 4 which bears north 36° 07' 15" east 104.00 feet from the most southerly corner of said Lot 4; thence south 36° 07' 15" west a distance of 8.22

feet to the point or place of beginning; Containing 880 square feet. PARCEL 6. All that portion of Five Acre Lot 12, Joseph Reiner's Subdivision of Pueblo Lot 1103, in the City of San Diego, County of San Diego, State of California, according to Map thereof in Book 1, at page 183, of Deeds, records of the County Recorder of said County of San Diego, particularly described as follows:

Beginning at the most southerly corner of said Five Acre Lot 12; thence north 74° 47' 15" east along the southeasterly line of said Five Acre Lot 12, a distance of 7.45 feet to a point on the southerly line of Camino del Rio as the same now exists; thence north 85° 18' 15" west along the westerly prolongation of said southerly line of Camino del Rio, a distance of 7.58 feet to a point on the southwesterly line of said Five Acre Lot 12 which bears north 15° 12' 45" west 1.38 feet from the most southerly corner of said Five Acre Lot 12; thence south 15° 12' 45" east along the southwesterly line of said Five Acre Lot 12, a distance of 1.38 feet to the point or place of beginning; Containing 5 square feet.

PARCEL 7. All that portion of Five Acre Lot 12, Joseph Reiner's Subdivision of Pueblo Lot 1103, in the City of San Diego, County of San Diego, State of California, according to Map thereof in Book 1, at page 183, of Deeds, records of the County Recorder of said County of San Diego, particularly described as follows:

Beginning at the most southerly corner of said Five Acre Lot 12; thence north 74° 47' 15" east along the southeasterly line of said Five Acre Lot 12, a distance of 7.45 feet to the TRUE POINT OF BEGINNING; thence continuing north 74° 47' 15" east along the southeasterly line of said Five Acre Lot 12, a distance of 263.19 feet to a point; thence north 84° 31' 48" west a distance of 289.06 feet to a point on the southwesterly line of said Five Acre Lot 12 which bears north 15° 12' 45" west 101.54 feet from the point of beginning; thence south 15° 12' 45" east along the southwesterly line of said Five Acre Lot 12, a distance of 100.16 feet to a point; thence south 85° 18' 15" east a distance of 7.58 feet to the true point of beginning; Containing 13,735 square feet, or 0.315 of an acre.

PARCEL 8. All that portion of Lot I, Block 472, Old San Diego, in the City of San Diego, County of San Diego, State of California, according to Map thereof made by James Pascoe in 1870, a certified copy of which map is filed as Miscellaneous Map No. 40, in the Office of the County Recorder of said County of San Diego, particularly described as follows:

Beginning at the most northerly corner of said Lot 1; thence south 53° 52' 45" east along the northeasterly line of said Lot 1, a distance of 41.50 feet to a point; thence north 84° 31' 48" west a distance of 48.23 feet to a point on the northwesterly line of said Lot 1 which bears south 36° 07' 15" west 24.59 feet from the most northerly corner of said Lot 1; thence north 36° 07' 15" east along the northwesterly line of said Lot 1, a distance of 24.59 feet to the point or place of beginning; Containing 510 square feet.

PARCEL 9. All that portion of Lot 2, Block 472, Old San Diego, in the City of San Diego, County of San Diego, State of California, according to Map thereof made by James Pascoe in 1870, a certified copy of which map is filed as Miscellaneous Map No. 40, in the Office of the County Recorder of said County of San Diego, particularly described as follow#: Beginning at the most westerly corner of said Lot 2; thence north 36° 07' 15" east along the northwesterly line of said Lot 2, a distance of 91.65 feet to a point; thence south 84° 31' 48" east a distance of 114.46 feet to a point on the northeasterly line of said Lot 2 which bears north 53° 52' 45" west 51.54 feet from the most easterly corner of said Lot 2: thence south 53° 52' 45" east along the northeasterly line of said Lot 2, a dis# tance of 51.54 feet to the most easterly corner of said Lot 2; thence south 36° 07' 15" west along the southeasterly line of said Lot 2, a distance of 85.70 feet to a point; thence north 84° 31' 48" west a distance of 126.12 feet to a point on the southwesterly line of said Lot 2 which bears south 53° 52' 45" east 41.50 feet from the most westerly corner of said Lot 2; thence north 53° 52' 45" west along the southwesterly line of said Lot 2, a distance of 41.50 feet to the point or place of beginning; Containing 15,462 square feet. PARCEL 10. All that portion of Lot 3, Block 472, Old San Diego, in the City of San Diego, County of San Diego, State of California, according to Map thereof made by James Pascoe in 1870, a certified copy of which map is filed as Miscellaneous Map No. 40, in the Office of the County Recorder of said County of San Diego, particularly described as follows: Beginning at the most northerly corner of said Lot 3; thence south 53° 52' 45" east along the northeasterly line of said Lot 3, a distance of 144.61 feet to a point which bears north 53° 52' 45" west 5.59 feet from the most easterly corner of said Lot 3; thence north 84° 31' 48" west a distance of 168.11 feet to a point on the northwesterly line of said Lot 3 which bears south 36° 07' 15" west 85.70 feet from the most northerly corner of said Lot 3; thence north 36° 07' 15" east along the northwesterly line of said Lot 3, a dis tance of 85.70 feet to the point or place of beginning; Containing 6197 square feet. PARCEL 11. All that portion of Pueblo Lot 1120, of the Pueblo Lands of San Diego, in the City of San Diego, County of San Diego, State of California, according to Map thereof made by James Pascoe in 1870, a certified copy of which map is filed as Miscellaneous Map No. 36, in the Office of the County Recorder of said County of San Diego, particularly described as follows:

Beginning at a point on the northeasterly line of Block 472, Old San Diego, according to Map thereof made by James Pascoe in 1870, a certified copy of which map is filed as Miscellaneous Map No. 40, in the Office of said County Recorder, which bears north 53° 52' 45" west 5.59 feet from the most easterly corner of said Block 472; thence south 84° 31 48" east a distance of 482.33 feet to a point on the southeasterly line of that certain tract of land described in deed from Jelle Van Arum and Nella Mae Van Arum, husband and wife, to Byrdina R. Clay and Marcia E. Clay, mother and daughter, dated December 15, 1936, recorded in Book 591 of Official Records, at page 462, records of said County Recorder; thence north 70° 45' east along a southeasterly line of said tract of land described in said deed to Byrdina R. Clay and Marcia E. Clay, a distance of 58.09 feet to an angle point in the exterior boundary line of said tract of land described in said deed; thence north 48 25' east along a southeasterly line of said tract of land described in said deed to Byrdina R. Clay and Marcia E. Clay, a distance of 103.37 feet to a point; thence north 84° 31' 48" west a distance of 774.27 feet to a point on the northeasterly line of said Block 472 which bears north 53° 52' 45" west 196.15 feet from the point of beginning of this description; thence south 53° 52' 45" east along the northeasterly line of said Block 472, a distance of 196.15 feet to the point or place of beginning; Containing 30,448 square feet, or 0.699 of an acrē.

PARCEL 12. All that portion of Pueblo Lot 1120, of the Pueblo Lands of San Diego, in the City of San Diego, County of San Diego, State of California, according to Map thereof made by James Pascoe in 1870, a certified copy of which map is filed as Miscellaneous Map No. 36, in the Office of the County Recorder of said County of San Diego, particularly described as follows:

Beginning at a point on the northeasterly line of Block 472, Old San Diego, according to Map thereof made by James Pascoe in 1870, a certified copy of which map is filed as Miscellaneous Map No. 40, in the Office of said County Recorder, which bears north 53° 52' 45" west 5.59 feet from the most easterly corner of said Block 472; thence south 84° 31 48" east a distance of 482.33 feet to a point on a northwesterly line of that certain tract of land described in deed from Clara Sturges Johnson to Hiram D. Newton and Lucile Newton, husband and wife, dated February 18, 1936, recorded in Book 482 of Official Records, at page 431, records of said County Recorder, said last described point also being a point on a southeasterly line of that certain tract of land described in deed from Jelle VanArum and Nella Mae Van Arum, husband and wife, to Byrdina R. Clay and Marcia E. Clay, mother and daughter, dated December 15, 1936, recorded in Book 591 of Official Records, at page 462, records of said County Recorder, the TRUE POINT OF BEGINNING; thence continuing South 84° 31' 48" east a distance of 464.61 feet to a point on the east line of said tract of land described in said deed to Hiram D. Newton and Lucile Newton as said east line was establish ed and defined by that certain R. of S. Map No. 577, made by Norman C. Glover, Licensed Surveyor No. 1880, filed in the Office of the County Recorder of said County of San Diego; thence north along said east line as establish and defined by said R. of S. Map, a distance of 8.97 feet to a point on the southerly line of Camino del Rio as the same now exists; thence north 85° 04' 41" West along said southerly line of Camino del Rio, a distance of 453.75 feet to a point on a northwesterly line of said tract of land described in said deed to Hiram D. Newton and Lucile Newton which bears north 70° 45' east 11.05 feet from the true point of beginning of this description; thence south 70° 45' west along said northwesterly line, a distance of 11.05 feet to the true point of beginning; Containing 3096 square feet, or 0.071 of an acre.

PARCEL 13. All that portion of Pueblo Lot 1120, of the Pueblo Lands of San Djego, in the City of San Djego, County of San Djego, State of California, according to Map thereof made by James Pascoe in 1870, a certified copy of which map is filed as Miscellaneous Map No. 36, in the Office of the County Recorder of said County of San Djego, particularly described as follows:

Beginning at a point on the northeasterly line of Block 472, Old San Diego, accord-acc ing to Map thereof made by James Pascoe in 1870, a certified copy of which map is filed as Miscellaneous Map No. 40, in the Office of said County Recorder, which bears north 53° 52' 45" west 5.59 feet from the most easterly corner of said Block 472; thence south 84° 31' 48" east a distance of 482.33 feet to a point on a northwesterly line of that certain tract of land described in deed from Clara Sturges Johnson to Hiram D. Newton and Lucile Newton, husband and wife, dated February 18, 1936, recorded in Book 482 of Official Records, at page 431, records of said County Recorder, said last described point also being a point on a southeasterly line of that certain tract of land described in deed from Jelle Van Arum and Nella Mae Van Arum, husband and wife, to Byrdina R. Clay and Marcia E. Clay, mother and daughter, dated December 15, 1936, recorded in Book 591 of Official Records, at page 462, records of said County Recorder; thence north 70° 45' east along said northwesterly line of said tract of land described in said deed to Hiram D. Newton and Lucile Newton, husband and wife, being also along said southeasterly line of said tract of land described in said deed to Byrdina R. Clay and Marcia E. Clay, a distance of 11.05 feet to the southwesterly corner of that certain parcel of highway right of way described in deed from Hiram D. Newton and Lucile Newton, husband and wife, to The City of San Diego, dated October 8, 1936, recorded in Book 613 of Official Records, at page 242, records of said County Recorder, the TRUE POINT OF BEGINNING; thence south 85° 04' 41" east along the southerly line of said parcel of high way right of way described in said deed to The City of San Diego, a distance of 453;75 feet to a point on the east line of said tract of land described in said deed to Hiram D. Newton and Lucile Newton, husband and wife, as said east line was established band defined by that certain R. of S. Map #577, made by Norman C. Glover, Licensed Surveyor #1880, filed in the Office of said County Recorder; thence North along said east line a distance of 64.70 feet to a point on a southwesterly line of that certain tract or parcel of land described in deed from S.D.Allen and Phernie A. Allen, husband and wife, to Ernest EBenard, dated March 25, 1898, recorded in Book 270 of Deeds, at page 6, records of said County Recorder, as said southwesterly line was established and defined by said R. of S. Map No. 577; thence North 71° 55' West along said southwesterly line, a distance of 122.12 feet to a point on the northerly line of said parcel of highway right of way described in said deed to The City of San Diego; thence north 84° 31' 48" west along the northerly line of said parcel of highway right of way described in said deed to the City of San Diego, a distance of 215.22 feet to a point on a northwesterly line of said tract of land described in said deed to Hiram D. Newton and Lucile Newton, husband and wife, being also a point on a southeasterly line of said tract of land described in said deed to Byrdina R. Clay and Marcia E. Clay, mother and daughter; thence south 48° 25' west along said northwesterly line of said tract of land described in said deed to Hiram D. Newton and Lucile Newton, husband and wife, being also along a southeasterly line of said tract of land described in said deed to Byrdina R. Clay and Marcia E. Clay, mother and daughter, a distance of 103.37 feet to an angle point; thence south 70° 45° west along a northwesterly line of said tract of land described in said deed to Hiram D. Newton and Lucile Newton, husband and wife, being also along a southeasterly line of said tract of land described in said deed to Byrdina R. Clay and Marcia E. Clay, mother and daughter, a distance of 47.04 feet to the True Point of Beginning; Containing 34.126 square feet, or 0.783 of an acre. PARCEL 14. All that portion of Pueblo Lot 1120 of the Pueblo Lands of San Diego, in the City of San Diego, County of San Diego, State of California, according to Map there-of made by James Pascoe in 1870, a certified copy of which map is filed as Miscellaneous Map No. 36, in the Office of the County Recorder of said County of San Diego, particularly described as follows:

Beginning at a point on the northeasterly line of Block 472, Old San Diego, according to Map thereof made by James Pascoe in 1870, a certified copy of which map is filed as Miscellaneous Map No. 40, in the Office of said County Recorder, which bears north 53° 52' 45" west 5.59 feet from the most easterly corner of said Block 472; thence south 84° 31 48" east a distance of 946.94 feet to a point on the west line of that certain tract of land described in deed from S.D.Allen and Phernie A. Allen, husband and wife, to Ernest Benard, dated March 25, 1898, recorded in Book 270 of Deeds, at page 6, records of said County Recorder, as said west line was established and defined by that certain R. of S. Map No. 577. made by Norman C. Glover, Licensed Surveyor No. 1880, filed in the Office of said County Ré-corder, the TRUE POINT OF BEGINNING; thence continuing south 84° 31' 48" east a distance of 35.58 feet to the point of a tangent curve concaved northerly having a radius of 2050 feet; thence easterly along the arc of said curve a distance of 136.08 feet to a point of tangency; thence south 88° 20' east, tangent to said curve, a distance of 254.94 feet to a point on the easterly line of said tract of land described in said deed to Ernest Benard; thence north 15° 47' 30" east along said easterly line a distance of 77.28 feet to the northwesterly corner of that certain strip or parcel of land conveyed to The City of San Diego by deed from S.D.Allen and HD.Allen, dated March 9th, 1915, recorded in Book 680 of Deeds, at page 286, records of said County Recorder; said last described point also being a point on a curve concaved northerly having a radius which bears north 1° 14' east 975 feet therefrom; thence easterly along the arc of said last described curve being also along the northerly line of said strip or parcel of land so conveyed to the City of San Diego, a distance of 15.33 feet to a point of tangency; thence south 88° 20' east, tangent to said last described curve, and along the northerly line of said strip or parcel of land so conveyed to the City of San Diego, a distance of 59.67 feet to the southeasterly corner of that certain tract or parcel of land described in deed from Harvey D. Allen and Stella D. Allen, husband and wife, to Ernest Benard, dated September 2, 1915, recorded in Book 688 of Deeds, at page 256, records of said County Recorder; thence north 9° 19' 16" east along the easterly line of said tract or parcel of land described in said deed from Harvey D. Allen and Stella H. Allen, husband and wife, to Ernest Benard, a distance of 24.54 feet to the northwesterly corner of that most northerly strip or parcel of highway right of way conveyed to the City of San Diego by deed from Harvey D. Allen and Stella H. Allen, husband and wife, dated September 5, 1929, recorded in Book 1690 of Deeds, at page 347, records of said County Recorder; thence north 88° 204 west a distance of 352.42 feet to the point of a tangent curve concaved northerly having a radius of 1950.00 feet; thence westerly along the arc of said last described curve a distance of 129.44 feet to a point of tangency; thence north 84° 31' 48" west a distance of 161.78 feet to an intersection with a southwesterly line of said tract of land described in said deed to Ernest Benard from S.D. Allen and Phernie A. Allen, husband and wife, as said southwesterly line is located and defined by said R. of S. Map No. 577; thence south 71° 55' east along said last described southwesterly line a distance of 122.12 feet to an angle point in the exterior boundary line of said tract of land described in said deed to Ernest Benard from S.D. Allen and Phernie A. Allen, husband and wife, as said angle point is shown on said R.of S. Map No. 577; thence south along the west line of said tract of land last above described, a distance of 73.67 feet to the True Point of Beginning; Containing 44,310 square feet, or 1.017 acres.

PARCEL 15. All that portion of Pueblo Lot 1120, of the Pueblo Lands of San Diego, in the City of San Diego, County of San Diego, State of California, according to Map thereof made by James Pascoe in 1870, a certified copy of which map is filed as Miscellaneous Map No. 36, in the Office of the County Recorder of said County of San Diego, particularly described as follows:

Beginning at a point on the northeasterly line of Block 472, Old San Diego, according to Map thereof made by James Pascoe in 1870, a certified copy of which map is filed as Miscellaneous Map No. 40, in the Office of said County Recorder, which bears north 53° 52 45" west 5.59 feet from the most easterly corner of said Block 472; thence South 84° 31' 48" east a distance of 982.52 feet to the point of a tangent curve concaved northerly having a radius of 2050.00 feet; thence easterly along the arc of said curve, a distance of 136.08 feet to a point of tangency; thence south 88° 20' east tangent to said curve a distance of 254.94 feet to a point on the westerly line of that certain tract of land described in deed from Sereno D. Allen and Phernie A. Allen, husband and wife, to Harvey D. Allen, dated October 17, 1899, recorded in Book 281 of Deeds, at page 497, records of said County Recorder, the TRUE POINT OF BEGINNING; thence north 15° 47' 30" east along the westerly line of said tract of land described in said deed to Harvey D. Allen, a distance of 9.54 feet to the south westerly corner of the most southerly strip or parcel of highway right of way conveyed to The City of San Diego by deed from Harvey D. Allen and Stella H. Allen, husband and wife, dated September 5, 1929, recorded in Book 1690 of Deeds, at page 347, records of said County Recorder; thence south 85° 18' 15" east along the southerly line of said strip or parcel of right of way, a distance of 120.96 feet to the point of a tangent curve concaved northerly having a radius of 2050.00 feet; thence easterly along the arc of said last described curve, being also along the southerly line of said strip or parcel of right of way, a distance of 108.38 feet to a point which bears north 88° 20' east 231.45 feet from the true point of beginning of this description; thence south 88° 20' west 231.45 feet to the True Point of Beginning; Containing 1710 square feet, or 0.039 of an acre.

210

PARCEL 16. All that portion of Pueblo Lot 1119 of the Pueblo Lands of San Diego, in the City of San Diego, County of San Diego, State of California, according to Map thereof made by James Pascoe in 1870, a certified copy of which map is filed as Miscellaneous Map No. 36, in the Office of the County Recorder of said County of San Diego, particularly described as follows:

Beginning at a point on the westerly line of Pueblo Lot 1105, according to Partition Map of Pueblo Lots 1104 and 1105 on file in the Office of the County Clerk of said County in Civil Action #1029 in the Superior Court of said County of San Diego which bears north 15° 33' west 52.00 feet from the southwesterly corner of said Pueblo Lot 1105; thence continuing north 15° 33' west along the westerly line of said Pueblo Lot 1105, a distance of 25.55 feet to a point; thence south 75° 08' west a distance of 759.95 feet to an intersection with the west line of that certain tract of land described in deed from Robert M. Baldick and Ellen Jane Baldick, to Waldo Tarbox, dated June 6, 1905, recorded June 6, 1905, in Book 366 of Deeds, at page 234, records of said County Recorder; thence south along said west line, a distance of 30.37 feet to the northwesterly corner of that certain strip or parcel of land conveyed to the City of San Diego by deed from J.G.Merrill dated March 11, 1915, recorded May 21, 1915, in Book 680 of Deeds, at page 285, records of said County Recorder; thence north 74° 51' east along the northerly line of said strip or parcel of land so conveyed to the City of San Diego by said deed from J.G.Merrill, a distance of 768.06 feet to the point or place of beginning; Containing 20,968 square feet, or 0.481 of an acre.

PARCEL 17, All that portion of Pueblo Lot 1119 of the Pueblo Lands of San Diego, in the City of San Diego, County of San Diego, State of California, according to Map thereof made by James Pascoe in 1870, a certified copy of which map is filed as Miscellaneous Map No. 36, in the office of the County Recorder of said County of San Diego, particularly described as follows:

Beginning at the southwesterly corner of Pueblo Lot 1105, according to Partition Map of Pueblo Lots 1104 and 1105 on file in the Office of the County Clerk of said County of San Diego in Civil Action #1029 in the Superior Court of said County; thence north 15° 33' west along the westerly line of said Pueblo Lot 1105, a distance of 2.00 feet to the southeasterly corner of that certain strip or parcel of land conveyed to the City of San Diego by deed from J.G.Merrill dated March 11, 1915, recorded May 21, 1915, in Book 680 of Deeds, at page 285, records of said County Recorder; thence south 74° 54' west along the southerly line of said strip or parcel of land so conveyed to the City of San Diego by said deed from J.G.Merrill, a distance of 18.76 feet to an intersection with the northerly line of that certain tract of land described in deed from Robert M. Baldick and Ellen J. Baldick, husband and wife, to H.A.Clark and Eliza Clark, husband and wife, dated August 29, 1906, recorded in Book 395 of Deeds, at page 278, records of said County Recorder; thence north 80° 33' 30" east (Record: North 74-1/2° East) along the northerly line of said tract of land described in said deed to H.A.Clark and Eliza Clark, husband and wife, a distance of 18.88 feet to the point or place of beginning; Containing 19.00 square feet, or 0.0004 of an acre. PARCEL 18. All that portion of Pueblo Lot 1119 of the Pueblo Lands of San Diego,

PARCEL 18. All that portion of Pueblo Lot 1119 of the Pueblo Lands of San Diego, in the City of San Diego, County of San Diego, State of California, according to Map thereof made by James Pascoe in 1870, a certified copy of which map is filed as Miscellaneous Map No. 36, in the Office of the County Recorder of said County of San Diego, particularly described as follows:

Beginning at the southwesterly corner of Pueblo Lot 1105, according to Partition Map of Pueblo Lots 1104 and 1105, filed in the Office of the County Clerk of said County of San Diego in Civil Action No. 1029 of the Superior Court of the State of California, in and for said County of San Diego; thence South 77° 08' 01" west (Record: South 74-1/2° West) along the southerly line of that certain tract of land described in deed from Robert M. Bal dick and Ellen Jane Baldick, husband and wife, to Waldo Tarbox, dated June 6, 1905, recorded in Bock 366 of Deeds, at page 234, records of said County Recorder, a distance of 347.96 feet to an intersection with the west line of that certain tract of land described in deed from Robert M. Baldick and Ellen J. Baldick, husband and wife, to H.A.Clark and Eliza Clark, husband and wife, dated August 29, 1906, recorded in Bock 395 of Deeds, at page 278, records of said County Recorder; thence north along the west line of said tract of land described in said deed to H.A.Clark and Eliza Clark, a distance of 21.07 feet to the northwesterly corner thereof; thence north 80° 33' 30" east along the northerly line of said tract of land described in said deed to H.A.Clark and Eliza Clark a distance of 343.87 feet to the point or place of beginning; Containing 3573 square feet, or 0.082 of an acre. PARCEL 19. All that portion of Pueblo Lot 1119 of the Pueblo Lands of San Diego,

PARCEL 19. All that portion of Pueblo Lot 1119 of the Pueblo Lands of San Diego, in the City of San Diego, County of San Diego, State of California, according to Map thereof made by James Pascoe in 1870, a certified copy of which map is filed as Miscellaneous Map No. 36, in the Office of the County Recorder of said County of San Diego, particularly described as follows:

Beginning at the southwesterly corner of Pueblo Lot 1105, according to Partition Map of Pueblo Lots 1104 and 1105, filed in the Office of the County Clerk of said County of San Diego in Civil Action #1029 of the Superior Court of the State of California, in and for the County of San Diego; thence south 77° 08' Ol" west (Record: South 74-1/2° West) along the southerly line of that certain tract of land described in deed from Robert M. Baldick and Ellen Jane Baldick, husband and wife, to Waldo Tarbox, dated June 6, 1905, recorded in Book 366 of Deeds, at page 234, records of said County Recorder, a distance of 547.96 feet to an intersection with the east line of that certain tract of land described in deed from Robert M.Baldick and Ellen Jane Baldick, husband and wife, to Henry Grey, dated June 6, 1905, recorded in Book of Deeds 366, at page 379, records of said County Recorder, the TRUE POINT OF BEGINNING; thence north along the east line of said tract of land described in said deed to Henry Grey, a distance of 21.07 feet to the northeasterly corner thereof; thence south 7 74° 26' 16" west (Record: South 74-1/2° West) along the northerly line of said tract of land described in said deed to Henry Grey, a distance of 436.77 feet to the northwest corner of said tract of land described in said deed to Henry Grey; thence north 77° 08' 01" east along the southerly line of said tract of land described in said deed to Waldo Tarbox, a distance of 431.60 feet to the True Point of Beginning; Containing 4443 square feet, or 0.102 of an acre.

PARCEL 20. All that portion of Pueblo Lot 1119 of the Pueblo Lands of San Diego, in the City of San Diego, County of San Diego, State of California, according to Map thereof made by James Pascoe in 1870, a certified copy of which map is filed as Miscellaneous Map No. 36, in the Office of the County Recorder of said County of San Diego, particularly described as follows:

Beginning at the southwesterly corner of Pueblo Lot 1105, according to Partition Map of Pueblo Lots 1104 and 1105, filed in the Office of the County Clerk of said County of San Diego in Civil Action #1029 of the Superior Court of the State of California, in and for the County of San Diego; thence south 77° 08' 01" west (Record: South 74-1/2° West) along the southerly line of that certain tract of land described in deed from Robert M. Baldick and Ellen Jane Baldick, husband and wife, to Waldo Tarbox, dated June 6, 1905, recorded in Book 366 of Deeds, at page 234, records of said County Recorder, a distance of 347.96 feet to an intersection with the east line of that certain tract of land described in deed from Robert M. Baldick and Ellen Jane Baldick, husband and wife, to Henry Grey, dated June 6, 1905, recorded in Book 366 of Deeds, at page 379, records of said County Recorder, the TRUE POINT OF BEGINNING; thence south along the east line of said tract of land described in said deed to Henry Grey, a distance of 13.84 feet to the northeasterly corner of that certain strip or parcel of highway right of way conveyed to The City of San Diego by deed from Henry Grey dated August 1, 1929, recorded in Book 1704 of Deeds, at page 107, records of said County Recorder; thence south 74° 46' 45" west (Record: South 74° 51' West) along the northerly line of said strip or parcel of highway right of way so conveyed to the City of San Diego by Henry Grey, a distance of 436.06 feet to the northwesterly corner thereof, said last described point being also a point on the west line of said tract of land described in said deed to Henry Grey; thence north along said west line a distance of 32.21 feet to the northwesterly corner of said tract of land described in said deed to Henry Grey; thence north 77° 08' 01" east (Record: North 74-1/2° East) along the southerly line of said tract of land described in said deed to Waldo Tarbox, a distance of 431.60 feet to the True Point of Beginning; Containing 9695 square feet, or 0.223 of an acre.

PARCEL 21. All that portion of Pueblo Lot 1119 of the Pueblo Lands of San Diego, in the City of San Diego, County of San Diego, State of California, according to Map thereof made by James Pascoe in 1870, a certified copy of which map is filed as Miscellaneous Map No. 36, in the Office of the County Recorder of said County of San Diego, particularly described as follows:

Beginning at the southwesterly corner of Pueblo Lot 1105, according to Partition Map of Pueblo Lots 1104 and 1105, filed in the Office of the County Clerk of said County of San Diego in Civil Action No. 1029 of the Superior Court of the State of California, in and for said County of San Diego; thence south 77° 08' 01" west (Record: South 74-1/2° West) along the southerly line of that certain tract of land described in deed from Robert M. Baldick and Ellen Jane Baldick, husband and wife, to Waldo Tarbox, dated June 6, 1905, recorded in Book 366 of Deeds, at page 234, records of said County Recorder, a distance of 347.96 feet to an intersection with the west line of that certain tract of land described in deed from Robert M. Baldick and Ellen J. Baldick, husband and wife, to H.A.Clark and Eliza Clark, husband and wife, dated August 29, 1906, recorded in Book 395 of Deeds, at page 278, records of said County Recorder; thence south along the west line of said tract of land so conveyed to H.A.Clark and Eliza Clark, husband and wife, a distance of 13.84 feet to the northwesterly corner of that certain parcel of street or highway right of way described in deed of easement from Harland A. Clark, a widower, to The City of San Diego, dated September 23, 1936, recorded in Book 607 of Official Records, at page 385, records of said County Recorder; thence north 74° 51' east along the northerly line of said parcel of right of way described in said deed from Harland A. Clark, a distance of 63.86 feet to an angle point; thence north 74° 54' east along the northerly line of said parcel of right of way described in said deed from Harland A. Clark, a distance of 286.48 feet to the point or place of beginning; Containing 2331 square feet, or 0.054 of an acre.

ginning; Containing 2331 square feet, or 0.054 of an acre. PARCEL 22. All that portion of Pueblo Lot 1119 of the Pueblo Lands of San Diego, in the City of San Diego, County of San Diego, State of California, according to Map thereof made by James Pascoe in 1870, a certified copy of which map is filed as Miscellaneous Map No. 36, in the Office of the County Recorder of said County of San Diego, particularly described as follows:

Beginning at the southwesterly corner of Pueblo Lot 1105, according to Partition Map of Pueblo Lots 1104 and 1105, filed in the Office of the County Clerk of said County of San Diego in Civil Action No. 1029 of the Superior Court of the State of California, inland for the County of San Diego; thence south 74° 54' west along the northerly line of that cer tain parcel of street or highway right of way described in deed of easement from Harland A. Clark to The City of San Diego, dated September 23, 1936, recorded in Book 607 of Official Records, at page 385, records of said County Recorder, a distance of 286.48 feet to an angle point; thence south 74° 51' west along the northerly line of said parcel of right of way a distance of 63.86 feet to the northwesterly corner thereof, said last described point being also a point on the west line of that certain tract of land described in deed from Robert M Baldick and Ellen J. Baldick, husband and wife, to H.A.Clark and Eliza Clark, husband and wife, dated August 29, 1906, recorded in Book of Deeds 395, at page 278, records of said County Recorder; thence south along said west line a distance of 23.50 feet to the southeasterly corner of that certain strip or parcel of highway right of way described in deed of easement from Henry Grey to The City of San Diego, dated August 1, 1929; recorded in Book of Deeds 1704, at page 107, records of said County Recorder; thence north 75° 08' east a dis tance of 1254.49 feet to a point on the easterly line of said tract of land described in said deed from Robert M. Baldick and Ellen J. Baldick, husband and wife, to H.A.Clark and Eliza Clark, husband and wife; thence north 4° 30' west along said easterly line a distance of 18.51 feet to a point on a northerly line of said Pueblo Lot 1119, said last described point being also a point on the southerly line of said Pueblo Lot 1105; thence south 75° 21 west along said northerly line of said Pueblo Lot 1119 being also along the southerly line of said Pueblo Lot 1105, a distance of 901.47 feet to the point or place of beginning; Containing 25,390 square feet, or 0.583 of an acre.

PARCEL 23. All that portion of Lot 3, in Pueblo Lot 1105, in the City of San Diego, County of San Diego, State of California, according to Partition Map of Pueblo Lots 1104 and 1105, filed in the Office of the County Clerk of said County of San Diego, in Civil Action No. 1029 of the Superior Court of the State of California, in and for the County of San Diego, particularly described as follows:

Beginning at the southwesterly corner of said Pueblo Lot 1105; thence north 75° 21' east along the southerly line of said Pueblo Lot 1105, a distance of 901.47 feet to a point on the easterly line of that certain tract or parcel of land described in that certain deed from Robert M. Baldick and Ellen J. Baldick, husband and wife, to H.A.Clark and Eliza Clerk, husband and wife, dated August 29, 1906, recorded in Book 395 of Deeds, at page 278, in the Office of the County Recorder of said County of San Diego; thence north 4° 30' west along the easterly line of said tract or parcel of land described in said deed to said H.A. Clark and Eliza Clark, a distance of 10.16 feet to the southeasterly corner of that certain strip or parcel of land described in that certain deed from H.A.Clark and Eliza Clark, husband and wife, to The City of San Diego, dated March 16, 1915, recorded in Book 680 of Deeds, at page 289, in the Office of said County Recorder; thence south 74° 51' west along the southerly line of said strip or parcel of land described in said deed to The City of San Diego, a distance of 903.32 feet to a point on the westerly line of said Pueblo Lot 1105 which bears north 15° 33' west 2.00 feet from the point of beginning; thence south 15° 33' east along the westerly line of said Pueblo Lot 1105, a distance of 2.00 feet to the point or place of beginning; Containing 5414 square feet, or 0.124 of an acre.

PARCEL 24. All that portion of Pueblo Lot 1119 of the Pueblo Lands of San Diego, in the City of San Diego, County of San Diego, State of California, according to map thereof made by James Pascoe in 1870, a certified copy of which map is filed as Miscellaneous Map No. 36, in the Office of the County Recorder of said County of San Diego, particularly described as follows:

Beginning at the most easterly, northeasterly corner of said Pueblo Lot 1119, said point of beginning also being the most westerly, northwesterly corner of Pueblo Lot 1118, according to said Pascoe Map; thence south 75° 21' west along a northerly line of said Pueblo Lot 1119, a distance of 238.14 feet to an intersection with the easterly line of that certain tract of land described in deed from Robert M. Baldick and Ellen J. Baldick, husband and wife, to H.A.Clark and Eliza Clark, husband and wife, dated August 29, 1906, recorded in Book 395 of Deeds, at page 278, in the Office of said County Recorder; thence south 4° 30' east along said easterly line, a distance of 18.51 feet to a point; thence north 75° 08' east, a distance of 236.80 feet to a point on the east line of said Pueblo Lot 1119 which bears south 17.62 feet from the point of beginning; thence north along said east line, a distance of 17.62 feet to the point or place of beginning; containing 4184 square feet, or 0.096 of an acre. PARCEL 25. All that portion of Pueblo Lot 1118 of the Pueblo Lands of San Diego, in the City of San Diego, County of San Diego, State of California, according to Map there of made by James Pascoe in 1870, a certified copy of which map is filed as Miscellaneous Map No 36, in the Office of the County Recorder of said County of San Diego, particularly described as follows: Beginning at a point on a northerly line of said Pueblo Lot 1118 which bears north 75° 21' east 144.82 feet from the most westerly, northwesterly corner of said Pueblo Lot 1118; thence continuing north 75° 21' east along said northerly line of said Pueblo Lot 1118, a distance of 390.69 feet to the northwesterly corner of that certain strip or parcel of highway right of way described in deed from the County of San Diego to The City of San Diego, a municipal corporation, dated April 14, 1930, recorded in Book 1765 of Deeds, at page 365, in the Office of said County Recorder; thence south 14° 39' east (Record: south 15° 19' east) along the westerly line of said strip or parcel of highway right of way described in said deed to The City of San Diego, a distance of 14.87 feet to a point, said last described point being also a point on a curve concaved northerly whose center bears north 17° 37' 10" west 1050 feet from said last described point; thence westerly along the arc of said curve a distance of 50.45 feet to a point of tangency; thence south 75° 08' west a distance of 343.76 feet to a point which bears south 4° 30' east 17.10 feet from the point of beginning of this description; thence north 4° 30' west a distance of 17.10 feet to the point or place of beginning; containing 6,442 square feet, or 0.148 of an acre. EARCEL 26. All that portion of Pueblo Lot 1118 of the Pueblo Lands of San Diego, in the City of San Diego, County of San Diego, State of California, according to Map thereof made by James Pascoe in 1870, a certified copy of which map is filed as Miscellaneous Map No. 36. in the Office of the County Recorder of said County of San Diego, particularly described as follows:

Beginning at the most easterly, northeasterly corner of Pueblo Lot 1119, according to said Pascoe Map, said Point of beginning also being the most westerly, northwesterly corner of said Pueblo Lot 1118; thence north 75° 21' east along a northerly line of said Pueblo Lot 1118, a distance of 135.66 feet to a point; thence south 4° 30' east a distance of 17.13 feet to a point; thence south 75° 08' west a distance of 137.00 feet to a point on the west line of said Pueblo Lot 1118 which bears south 17.62 feet from the point of beginn ing of this description; thence north along said west line a distance of 17.62 feet to the point or place of beginning; containing 2307 square feet, or 0.053 of an acre.

PARCEL 27. All that portion of Pueblo Lot 1118 of the Pueblo Lands of San Diego, in the City of San Diego, County of San Diego, State of California, according to Map thereof made by James Pascoe in 1870, a certified copy of which map is filed as Miscellaneous Map No. 36, in the Office of the County Recorder of said County of San Diego, particularly described as follows:

Beginning at a point on a northerly line of said Pueblo Lot 1118 which bears north 75° 21' east 135.66 feet from the most westerly, northwesterly corner of said Pueblo Lot 1118; thence continuing north 75° 21' east along said northerly line of said Pueblo Lot 1118, a distance of 9.16 feet to a point; thence south 4° 30' east, a distance of 17.10 feet; thence south 75° 08' west a distance of 9.16 feet to a point; thence north 4° 30' west a distance of 17.13 feet to the point or place of beginning; containing 154 square feet, or 0.004 of an acre.

PARCEL 28. All that portion of Lot 4, in Pueblo Lot 1105, in the City of San Diego, County of San Diego, State of California, according to Partition Map of Pueblo Lots 1104 and 1105, filed in the Office of the County Clerk of said County of San Diego, in Civil Action No. 1029 of the Superior Court of the State of California, in and for the County of San Diego, particularly described as follows:

Beginning at the most westerly, southwesterly corner of said Lot 4; thence north 75° 21' east (Record: north 74° 30' east) along the northerly line of Lot 3, said Pueblo Lot 1105, being also along a southerly line of said Lot 4, a distance of 400.69 feet to the northeasterly corner of said Lot 3; thence south 4° 30' east along the easterly line of said Lot 3, a distance of 16.41 feet to the TRUE POINT OF BEGINNING; thence continuing south 4° 30' east along the easterly line of said Lot 3, a distance of 13.35 feet to the southeaster 1y corner of said Lot 3; thence north 75° 21' east along the southerly line of said Pueblo Lot 1105, a distance of 419.85 feet to the northeasterly corner of that certain strip or parcel of highway right of way described in deed of easement from the County of San Diego to The City of San Diego, a municipal corporation, dated April 14, 1930, recorded in Book 1765 of Deeds, at page 365, in the Office of the County Recorder of said County of San Diego; thence north 14° 39' west (Record: north 15° 19' west) along the northerly prolongation of the easterly line of said strip or parcel of highway right of way described in deed to The City of San Diego, a distance of 13.16 feet to a point; thence south 75° 21' west, a distance of 417.50 feet to the True Point of Beginning; containing 5502 square feet, or 0.126 of an acre.

PARCEL 29. All that portion of Lot 3, in Pueblo Lot 1105, in the City of San Diego, County of San Diego, State of California, according to Partition Map of Pueblo Lots 1104 and 1105, filed in the Office of the County Clerk of said County of San Diego, in Civil Action No. 1029 of the Superior Court of the State of California, in and for the County of San Diego, particularly described as follows:

Beginning at the most westerly, southwesterly corner of Lot 4, said Pueblo Lot 1105; thence north 75° 21' east (Record: north 74° 30' east) along the northerly line of said Lot 3, a distance of 26.89 feet to the northeasterly corner of that certain tract of land described in deed from Robert M. Baldick and Ellen J. Baldick, husband and wife, to H.A.Clark and Eliza Clark, husband and wife, dated August 29, 1906, recorded in Book 395 of Deeds, at page 278, in the Office of the County Recorder of said County of San Diego, the TRUE POINT OF BEGINNING; thence continuing north 75° 21' east along the northerly line of said Lot 3, a distance of 373.80 feet to the northeasterly corner of said Lot 3; thence south 4° 30' east along the easterly line of said Lot 3, a distance of 29.76 feet to a point on the southerly line of said Pueblo Lot 1105; thence south 75° 21' west along the southerly line of said Pueblo Lot 1105, being also along the southerly line of said Lot 3, a distance of 373.80 feet to a point on the easterly line of said tract of land so conveyed to H.A.Clark and Eliza Clark, husband and wife, by said deed from Robert M. Baldick and Ellen J. Baldick, husband and wife, which bears south 4° 30' east 29.76 feet from the true point of beginning; thence north 4° 30' west along the easterly line of said Clark tract a distance of 29.76 feet to the True Point of Beginning; containing 10,950 square feet, or 0.251 of an acre.

PARCEL 30. All that portion of Lot 4, in Pueblo Lot 1105, in the City of San Diego, County of San Diego, State of California, according to Partition Map of Pueblo Lots 1104 and 1105, filed in the Office of the County Clerk of said County of San Diego, in Civil Action No. 1029 of the Superior Court of the State of California, in and for the County of San Diego, particularly described as follows:

Beginning at the most westerly, southwesterly corner of said Lot 4; thence north 75° 21' east along a southerly line of said Lot 4, being also along the northerly line of Lot 3, said Pueblo Lot 1105, a distance of 400.69 feet to the northeasterly corner of said Lot 3; thence south 4° 30' east along the easterly line of said Lot 3, a distance of 16.41 feet to a point; thence north 75° 21' east a distance of 703.60 feet to an intersection with the easterly line of said Lot 4; thence north 14° 36' west along the easterly line of said Lot 4, a distance of 142.87 feet to the northwesterly corner of that certain parcel of high way right of way conveyed to The City of San Diego, a municipal corporation, by deed of easement from Lida Scripps, dated November 16, 1936, recorded in Book 609 of Official Records, at page 282, in the Office of the County Recorder of said County of San Diego, said last described point being also a point on a curve concave to the northwest whose center bears north 36° 57' 36" west 950.00 feet from said last described point; thence southwesterly along the arc of said curve, a distance of 366.32 feet to a point of tangency; thence south 75°08' west tangent to said curve, a distance of 745.49 feet to an intersection with a westerly line of said Lot 4; thence south 15° 33' east along said westerly line of said Lot 4, a distance of 52.50 feet to the point or place of beginning; containing 71,016 square feet, or 1.630 acres.

PARCEL 31. All that portion of Pueblo Lot 1118 of the Pueblo Lands of San Diego, in the City of San Diego, County of San Diego, State of California, according to Map thereof made by James Pascoe in 1870, a certified copy of which map is filed as Miscellaneous Map No. 36, in the Office of the County Recorder of said County of San Diego, particularly described as follows:

Beginning at a point on a northerly line of said Pueblo Lot 1118 which bears north 75° 21' east 556.85 feet from the most westerly northwesterly corner of said Pueblo Lot 1118, said point of beginning being the northeasterly corner of that certain strip or parcel of highway right of way described in deed of easement from the County of San Diego to the City of San Diego, a municipal corporation, dated April 14, 1930, recorded in Book 1765 of Deeds, at page 365, in the Office of said County Recorder; thence continuing north 75° 21' east a distance of 112.22 feet to a point, said last described point being also a point on a curve concaved northwesterly whose center bears north 24° 53' 05" west 1050 feet from said last described point; thence southwesterly and westerly along the arc of said curve a distance of 113.10 feet to an intersection with the easterly line of said strip or parcel of highway right of way described in said deed to The City of San Diego at a point which bears south 14° 39' east (Record: south 15° 19' east) 13.66 feet from the point of beginning of this description; thence north 14° 39' west along said easterly line a distance of 13.66 feet to the point or place of beginning; containing 685 square feet, or 0.016 of an acre.

PARCEL 32. All that portion of Lot 4 in Pueblo Lot 1105, in the City of San Diego, County of San Diego, State of California, according to Partition Map of Pueblo Lots 1104 and 1105, filed in the Office of the County Clerk of said County of San Diego in Civil Action No. 1029 of the Superior Court of the State of California, in and for the County of San Diego, particularly described as follows:

Beginning at a point on a southerly line of said. Lot 4, said point of beginning also being a point on a northerly line of Pueblo Lot 1118, according to Map of the Pueblo Lands of San Diego made by James Pascoe in 1870, a certified copy of which map is filed as Miscellaneous Map No. 36, in the Office of the County Recorder of said County of San Diego, which bears north 75° 21' east 556.85 feet from the most westerly, northwesterly corner of said Pueblo Lot 1118, said point of beginning being also the northeasterly corner of that certain strip or parcel of highway right of way described in deed of easement from the Coun ty of San Diego to the City of San Diego, a municipal corporation, dated April 14, 1930, recorded in Book 1765 of Deeds, at page 365, in the Office of said County Recorder; thence continuing north 75° 21' east along said southerly line of said Lot 4, being also along said northerly line of said Pueblo Lot 1118, a distance of 112,22 feet to a point, said last described point being also a point on a curve concaved northwesterly whose center bears north 24° 53' 05" west 1050 feet therefrom; thence northeasterly along the arc of said curve, a distance of 56.80 feet to a point; thence south 75° 21' west a distance of 167.74 feet to an intersection with the northerly prolongation of the easterly line of said strip or parcel of highway right of way described in said deed from the County of San Diego to The City of San Diego at a point which bears north 14° 39' west (Record: north 15° 19' west) 13.16 feet from the point of beginning of this description; thence south 14° 39' east along the northerly prolongation of the easterly line of said strip or parcel of highway right of way a distance of 13.16 feet to the point or place of beginning; containing 1022 square feet, or 0.024 of an acre.

PARCEL 33. All that portion of Lot 5 in Pueblo Lot 1105, in the City of San Diego County of San Diego, State of California, according to Partition Map of Fueblo Lots 1104 and 1105, filed in the Office of the County Clerk of said County of San Diego in Civil Action No. 1029 of the Superior Court of the State of California, in and for the County of San Diego, particularly described as follows:

Beginning at a point on the easterly line of said Lot 5 which bears north 15° 20' west 10.00 feet from the southwesterly corner of Pueblo Lot 1106, according to Map thereof made by James Pascoe in 1870, a certified copy of which map is filed as Miscellaneous Map No. 36, in the Office of the County Recorder of said County of San Diego; thence continuing north 15° 20' west along said easterly line a distance of 28.26 feet to a point on a curve concaved southeasterly whose center bears south 23° 50' 01" east 1050.00 feet from said last described point; thence southwesterly along the arc of said curve a distance of 20.26 feet to a point; thence south 15° 20' east a distance of 25.04 feet to a point; thence north 74° 44' 10" east a distance of 20.00 feet to the point or place of beginning; containing 533 square feet, or 0.012 of an acre.

PARCEL 34. All that portion of Lot 13, E.W.Morse's Subdivision of the West Half of Pueblo Lot 1106, in the City of San Diego, County of San Diego, State of California, according to Map thereof No. 103, filed in the office of the County Recorder of said County of San Diego, particularly described as follows:

Beginning at the southeasterly corner of said Lot 13; thence north 15° 20' west along the easterly line of said Lot 13, a distance of 25.00 feet to a point; thence south 74° 44' 10" west a distance of 173.38 feet to the point of a tangent curve concaved southerly having a radius of 1050.00 feet; thence westerly along the arc of said curve a distance of 157.20 feet to a point on the westerly line of said Lot 13 which bears north 15° 20' west 13.26 feet from the southwesterly corner of said Lot 13; thence south 15° 20' east along the westerly line of said Lot 13, a distance of 13.26 feet to the southwesterly corner thereof; thence north 74° 44' 10" east a distance of 330.00 feet to the point or place of beginning; containing 7332 square feet, or 0.168 of an acre.

PARCEL 35. All that portion of Lot 14, E.W.Morse's Subdivision of the West Half of Pueblo Lot 1106, in the City of San Diego, County of San Diego, State of California, according to Map thereof No. 103, filed in the Office of the County Recorder of said County of San Diego, particularly described as follows:

Beginning at the southwesterly corner of said Lot 14; thence north 74° 44' 10" east along the southerly line of said Lot 14, a distance of 208.42 fleet to the point of a tangent curve concaved northwesterly having a radius of 96.56 feet; thence northeasterly and northerly along the arc of said curve a distance of 151.67 feet to a point on the easterly line of said Lot 14, said last described point being also a point on a curve concaved northwesterly whose center bears south 74° 45' 40" west 71.55 feet from said last described point; thence southerly and southwesterly along the arc of said last described curve, a dis tance of 112.39 feet to a point of tangency; thence south 74° 44' 10" west tangent to said last described curve a distance of 233.45 feet to a point on the westerly line of said Lot 14 which bears north 15° 20' west 25.00 feet from the point of beginning; thence south 15° 20' east along the westerly line of said Lot 14, a distance of 25.00 feet to the point or place of beginning; containing 6333 square feet, or 0.153 of an acre. PARCEL 36. All that portion of Pueblo Lot 1118 of the Pueblo Lands of San Diego, in the City of San Diego, County of San Diego, State of California, according to Map thereof made by James Pascoe in 1870, a certified copy of which map is filed as Miscellaneous Map No. 36, in the Office of the County Recorder of County of San Diego, particularly described as follows: Beginning at the northeasterly corner of said Pueblo Lot 1118, said point of beginning being also the most westerly, northwesterly corner of Pueblo Lot 1112 of the Pueblo Lands of San Diego, according to said Pascoe Map; thence south 74° 44' 10" west along the northerly line of said Pueblo Lot 1118, being also along the southerly line of Pueblo Lot 1106 of the Pueblo Lands of San Diego, according to said Pascoe Map, a distance of 1318.07 feet to the southwesterly corner of said Pueblo Lot 1106; thence south 15° 20' east along a westerly line of said Pueblo Lot 1118, a distance of 25.00 feet to a point; thence north 74° 44' 10" east a distance of 1311.26 feet to a point on the easterly line of said Pueblo Lot 1118 which bears south 0° 28' 50" east 25.86 feet from the point of beginning; thence north 0° 28' 50" west along the easterly line of said Pueblo Lot 1118, a distance of 25.86 feet to the point or place of beginning; containing 32,870 square feet, or 0.755 of an acre. PARCEL 37. All that portion of Pueblo Lot 1118 of the Pueblo Lands of San Diego, in the City of San Diego, County of San Diego, State of California, according to Map there-of made by James Pascoe in 1870, a certified copy of which map is filed as Miscellaneous Map No. 36, in the Office of the County Recorder of said County of San Diego, particularly described as follows: Beginning at a point on the easterly line of said Pueblo Lot 1118 which bears south 0° 28' 50" east 51.72 feet from the northeasterly corner of said Pueblo Lot 1118; thence south 74° 44' 10" west a distance of 1147.42 feet to the point of a tangent curve concaved southerly having a radius of 950.00 feet; thence westerly along the arc of said

curve, a distance of 46.99 feet to the point of a compound curve having a radius of 73.88 feet; thence westerly, southwesterly and southerly along the arc of said compound curve a distance of 112.31 feet to a point on the easterly line of Sixth Street extension as now located and established, said last described point being also a point on a curve whose center bears north 74° 40' east 100 feet therefrom; thence northerly, northeasterly and east-erly along the arc of said last described curve, a distance of 156.96 feet to a point of tangency; thence north 74° 44' 10" east tangent to said last described curve, a distance of 158.96 feet to a point of 28' 50" east 25.86 feet from the northeasterly corner of said Pueblo Lot 1118; thence south 0° 28' 50" east along the easterly line of said Pueblo Lot 1118, a distance of 25.86 feet to the point or place of beginning; containing 30,050 square feet, or 0.690 of an acre.

215

PARCEL 38. All that portion of Lot 15, E.W.Morse's Subdivision of the West Half of Pueblo Lot 1106, in the City of San Diego, County of San Diego, State of California, according to the Map thereof No. 103, filed in the Office of the County Recorder of said County of San Diego, particularly described as follows:

Beginning at the southwesterly corner of said Lot 15; thence north 15° 15' 50" west along the westerly line of said Lot 15, a distance of 28.56 feet to a point on a curve concaved westerly whose center bears north 80° 21' 05" west 161.56 feet from said last described point; thence northerly along the arc of said curve a distance of 70.18 feet to a point on the easterly line of Sixth Street Extension as now located and established, said last described point being also a point on a curve concaved northeasterly whose center bears north 74° 45' 40" east 71.55 feet from said last described point; thence southeasterly and easterly along the arc of said last described curve a distance of 112.42 feet to a point of tangency; thence north 74° 44' 10" east tangent to said last described curve, a distance of 218.45 feet to a point on the easterly line of said Lot 15 which bears north 15° 15' 50" west 25.00 feet from the southeasterly corner of said Lot 15; thence south 15° 15' 50" east along the easterly line of said Lot 15, a distance of 25.00 feet to the southeasterly corner thereof; thence south 74° 44' 10" west along the southerly line of said Lot 15, a distance of 305.00 feet to the point or place of beginning; containing 9087 square feet, or 0.209 of an acre.

PARCEL 39. All that portion of Lot 16, E.W.Morse's Subdivision of the West Half of Pueblo Lot 1106, in the City of San Diego, County of San Diego, State of California, according to the Map thereof No. 103, filed in the Office of the County Recorder of said County of San Diego, particularly described as follows:

Beginning at the southwesterly corner of said Lot 16; thence north 15° 15' 50" west along the westerly line of said Lot 16, a distance of 25.00 feet to a point; thence north 74° 44' 10" east a distance of 330.00 feet to a point on the easterly line of said Lot 16 which bears north 15° 15' 50" west 25.00 feet from the southeasterly corner of said Lot 16; thence south 15° 15' 50" east along the easterly line of said Lot 16, a distance of 25.00 feet to the southeasterly corner of said Lot 16; thence south 74° 44' 10" west along the southerly line of said Lot 16, a distance of 330.00 feet to the point or place of beginning; containing 8250 square feet, or 0.189 of an acre.

PARCEL 40. All that portion of the East Half of Pueblo Lot 1106 of the Pueblo Lands of San Diego, in the City of San Diego, County of San Diego, State of California, according to Map thereof made by James Pascoe in the year 1870, a certified copy of which map is filed as Miscellaneous Map No. 36, in the Office of the County Recorder of said County of San Diego, particularly described as follows:

Beginning at the southeasterly corner of said Pueblo Lot 1106; thence south 74° 44' 10" west along the southerly line of said Pueblo Lot 1106 a distance of 1323.93 feet to an intersection with the southerly prolongation of the easterly line of Lot 16, E.W.Morse's Subdivision of the West Half of Pueblo Lot 1106, according to Map thereof No. 103, filed in the Office of said County Recorder; thence north 15° 15' 50" west along the southerly prolongation of the easterly line of said Lot 16 and the easterly line of said Lot 16, a distance of 50.00 feet to a point; thence north 74° 44' 10" east a distance of 1200.34 feet to the point of a tangent curve concaved northwesterly having a radius of 950.00 feet; thence northeasterly along the arc of said curve a distance of 123.94 feet to a point on the easterly line of said Pueblo Lot 1106 which bears north 14° 22' 30" west 58.07 feet from the southeasterly corner thereof; thence south 14° 22' 30" east along the easterly line of said Pueblo Lot 1106 a distance of 58.07 feet to the point or place of beginning; containing 66,557 square feet, or 1.528 acres.

PARCEL 41. All that portion of Pueblo Lot 1112 of the Pueblo Lands of San Diego, in the City of San Diego, County of San Diego, State of California, according to Map thereof made by James Pascoe in the year 1870, a certified copy of which map is filed as Miscellaneous Map No. 36, in the Office of the County Recorder of said County of San Diego, particularly described as follows:

Beginning at a point on the most westerly line of said Pueblo Lot 1112 which bears south 0° 28' 50" east 51.70 feet from the most westerly, northwesterly corner of said Pueblo Lot 1112; thence north 74° 44' 10" east a distance of 13.66 feet to the TRUE POINT OF BEGINNING; thence north 73° 40' 10" east a distance of 827.61 feet to an intersection with the easterly line of that certain tract of land described in deed from Walter J.Walsh and Catherine A. Walsh, his wife, dated August 30, 1880, to Victor Stewart, recorded in Book 35 of Deeds, at page 301, in the Office of said County Recorder; thence south 0° 14' 10" west along the easterly line of said tract of land described in said deed, a distance of 16.08 feet to a point; thence south 74° 44' 10" west a distance of 822.89 feet to the True Point of Beginning; Containing 6340 square feet, or 0.146 of an acre. PARCEL 42. All that portion of Pueblo Lot 1112 of the Pueblo Lands of San Diego, in the City of San Diego, County of San Diego, State of California, according to Map thereof made by James Pascoe in the year 1870, a certified copy of which map is filed as Miscellaneous Map No. 36, in the Office of the County Recorder of said County of San Diego, particularly described as follows: Beginning at a point on the most westerly line of said Pueblo Lot 1112 which bears south 0° 28' 50" east 51.70 feet from the most westerly, northwesterly corner of said Pueblo Lot 1112: thence north 74° 44' 10" east a distance of 13.66 feet to a point; thence north 73° 40' 10" east a distance of 827.61 feet to an intersection with the easterly line of that certain tract of land described in deed from Walter J. Walsh and Catherine A. Walsh, his wife, to Victor Stewart, dated August 30, 1880, recorded in Book 35 of Deeds, at page 301, in the Office of said County Recorder, the TRUE POINT OF BEGINNING; thence continuing north 73° 40' 10" east a distance of 476.86 feet to the point of a tangent curve concaved northwesterly having a radius of 1050.00 feet; thence northeasterly along the arc of said curve a distance of 267.40 feet to a point; thence south 59° 04' 40" west a distance of 89.04 feet to the point of a tangent curve concaved northwesterly having a radius of 1050.00 feet: thence southwesterly along the arc of said last described curve, a distance of 287.11 feet to a point of tangency, thence south 74° 44' 10" west tangent to said last described curve a distance of 375.80 feet to a point on the easterly line of said tract of land described in said deed from Walter J. Walsh and Catherine A. Walsh, his wife, to Victor Stewart, which bears south 0° 14' 10" west 16.08 feet from the True Point of Beginning; thence north 0° 14' 10" east along the said easterly line of said tract of land, a distance of 16.08 feet to the True Point of Beginning; Containing 11,664 square feet, or 0.268 of an acre.

PARCEL 43. All that portion of the Southwest Quarter of Pueblo Lot 1107 of the Pueblo Lands of San Diego, in the City of San Diego, County of San Diego, State of California, according to Map thereof made by James Pascoe in 1870, a certified copy of which map is filed as Miscellaneous Map No. 36, in the Office of the County Recorder of said County of San Diego, particularly described as follows:

Beginning at a point on the southerly line of said Pueblo Lot 1107 which bears north 74° 44' 40" east 261.04 feet from the southwesterly corner of said Pueblo Lot 1107; thence north 59° 04' 40" east a distance of 40.70 feet to the point of a tangent curve concave to the southeast having a radius of 1050.00 feet; thence northeasterly along the arc of said curve a distance of 287.10 feet to a point of tangency; thence north 74° 44' 40" east tangent to said curve a distance of 317.55 feet to a point of intersection with the easterly line of that certain tract of land described in deed from The Federal Land Bank of Berkeley to W.B.Miller, dated November 14, 1934, recorded in Book 343 of Official Records, at page 468, in the Office of said County Recorder; thence south 15° 13' east along the easterly line of said tract of land described in said deed to W.B.Miller, a distance of 50.00 feet to the southeasterly corner of said tract of land described in said deed to W.B. Miller; thence south 74° 44' 40" west along the southerly line of said Pueblo Lot 1107, a distance of 640.64 feet to the point or place of beginning; containing 26,427 square feet, or 0.607 of an acre.

PARCEL 44. All that portion of the Southwest Quarter of Pueblo Lot 1107 of the Pueblo Lands of San Diego, in the City of San Diego, County of San Diego, State of California, according to Map thereof made by James Pascoe in 1870, a certified copy of which map is filed as Miscellaneous Map No. 36, in the Office of the County Recorder of said County of San Diego, particularly described as follows:

Beginning at the southeast corner of the southwest quarter of said Pueblo Lot 1107; thence north 15° 13' west along the easterly line of the southwest quarter of said Pueblo Lot 1107, a distance of 50.00 feet to a point; thence south 74° 44' 40" west a distance of 420.00 feet to a point of intersection with the easterly line of that certain tract of land described in deed from The Federal Land Bank of Berkeley to W.B.Miller, dated November 14, 1934, recorded in Book 343 of Official Records, at page 468, in the Office of said County Recorder; thence south 15° 13' east along the easterly line of said tract of land described in said deed to W.B.Miller, a distance of 50.00 feet to a point on the southerly line of said Pueblo Lot 1107; thence north 74° 44' 40" east along the southerly line of said Pueblo Lot 1107, a distance of 420.00 feet to the point or place of beginning; containing 21,000 square feet, or 0.482 of an acre.

PARCEL 45. That portion of the Southeast Quarter of Pueblo Lot 1107, of the Pueblo Lands of San Diego, in the City of San Diego, County of San Diego, State of California, according to Map thereof made by James Pascoe in 1870, a certified copy of which map is filed as Miscellaneous Map No. 36, in the Office of the County Recorder of said County of San Diego, particularly described as follows:

Beginning at the southeasterly corner of said Pueblo Lot 1107; thence north 15° 13' west along the easterly line of said Pueblo Lot 1107, a distance of 50.00 feet to a point; thence south 74° 44' 40" west on a line parallel with the southerly line of said Pueblo Lot 1107, a distance of 1321.68 feet to a point on the westerly line of the Southeast Quarter of said Pueblo Lot 1107 which bears north 15° 13' west 50.00 feet from the southwesterly corner of said Southeast Quarter; thence south 15° 13' east along said westerly line, a distance of 50.00 feet to said southwesterly corner; thence north 74° 44' 40" east along the southerly line of said Pueblo Lot 1107, a distance of 1321.68 feet to the point or place of beginning; containing 66,084 square feet, or 1.517 acres.

PARCEL 46. That portion of Lot B in Pueblo Lot 1111, as shown on Referees' Map of Partition of Lot 3 of Pueblo Lot 1111, in the City of San Diego, County of San Diego, State of California, said Map being filed in the Office of the County Clerk of said County of San Diego in Civil Case No. 13838 of the Superior Court of the State of California, in and for the County of San Diego, particularly described as follows:

Beginning at the southeasterly corner of Pueblo Lot 1107 of the Pueblo Lands of San Diego, according to Map thereof made by James Pascoe in 1870, a certified copy of which map is filed as Miscellaneous Map No. 36, in the Office of the County Recorder of said Coun-ty of San Diego; thence north 74° 44% 40" east along the southerly line of that certain parcel of highway right of way described in deed from the San Diego Unified School District of San Diego County, California, to the City of San Diego, dated February 28, 1938, recorded in Book 748, of Official Records, at page 427, in the Office of said County Recorder, a distance of 75.00 feet to the southeasterly corner of said parcel of right of way; thence north 15° 13' west along the easterly line of said parcel of right of way, a distance of 50.00 feet to the northeasterly corner thereof; thence north 74° 44' 40" east a distance of 57.93 feet to the point of a tangent curve concaved northwesterly having a radius of 950.00 feet; thence easterly along the arc of said curve, a distance of 79.93 feet to a point of intersection with the easterly line of said Lot B; thence south 0° 07' 40" east (Record: South) along the easterly line of said Lot B, a distance of 103.65 feet, said last described point being a point on a curve concaved northwesterly whose center bears north 18° 08' 11" west 1050.00 feet therefrom; thence westerly along the arc of said last described curve, a distance of 52.79 feet to a point of tangency; thence south 74° 44' 40" west tangent to said last described curve, a distance of 896.69 feet to a point on a west line of said Lot B, said west line being also the east line of Lot 2 in Pueblo Lot 1111 as described in the Decree and as shown on Referees! Map of Partition of Lot 3 of Pueblo Lot 1111 designated as "Exhibit A," filed in the Office of said County Clerk in Superior Court Case No. 8716, which bears south 51.88 feet therealong from the southerly line of said Pueblo Lot 1107; thence north along said west line of said Lot B, a distance of 51.88 feet to a point on the southerly line of said Pueblo Lot 1107, said last described point being also a northwesterly corner of said Lot B; thence north 74° 44' 40" east along the southerly line of said Pueblo Lot 1107, being also along a northerly line of said Lot B, a distance of 738.40 feet to the point or place of beginning; containing 53,733 square feet, or 1.234 acres. PARCEL 47. That portion of Lot 2, in Pueblo Lot 1111, as said Lot 2 is described in the Decree and is shown on Referees' Map of Partition of Lot 3 of Pueblo Lot 1111, in the City of San Diego, County of San Diego, State of California, said Map designated as "Exhibit A" and said Decree being filed in the Office of the County Clerk of said County of San Diego in Civil Case No. 8716 of the Superior Court of the State of California, in and for the County of San Diego, particularly described as follows: Beginning at a point on the southerly line of Pueblo Lot 1107 of the Pueblo Lands of San Diego, according to Map thereof made by James Pascoe in 1870, a certified copy of which map is filed as Miscellaneous Map No. 36, in the Office of the County Recorder of said County of San Diego, being also a point on a northerly line of Pueblo Lot 1111, according to said Pascoe Map, which bears south 74° 44' 40" west 738.40 feet from the southeasterly corner of said Pueblo Lot 1107, said point of beginning being also the northeasterly corner of said Lot 2; thence south along the east line of said Lot 2, a distance of 51.88 feet to a point; thence south 74° 44' 40" west on a line parallel with the southerly line of said Pueblo Lot 1107, a distance of 441.11 feet to a point on the westerly line of said Lot 2 which bears south 0° 14' 10" west (Record: south 0° 47' east) 51.88 feet therealong from the southerly line of said Fueblo Lot 1107; thence north 0° 14' 10" east along said westerly line a distance of 51.88 feet to a point on the southerly line of said Pueblo Lot 1107, said last described point being also the northwesterly corner of said Lot 2; thence north 74° 44' 40"

east along the southerly line of said Pueblo Lot 1107, being also along the northerly line of said Lot 2, a distance of 440.90 feet to the point or place of beginning, containing 22,060 square feet, or 0.506 of an acre.

PARCEL 48. That portion of the Southwest Quarter of Pueblo Lot 1108 of the Pueblo Lands of San Diego, in the City of San Diego, County of San Diego, State of California, according to Map thereof made by James Pascoe in 1870, a certified copy of which map is filed as Miscellaneous Map No. 36, in the Office of the County Recorder of said County of San Diego, particularly described as follows:

Beginning at the southeasterly corner of the Southwest Quarter of said Pueblo Lot 1108; thence north 15° 13' west along the easterly line of the Southwest Quarter of said Pueblo Lot 1108, a distance of 50.00 feet to a point; thence south 74° 43' 10" west on a line parallel with the southerly line of said Pueblo Lot 1108, a distance of 148.73 feet to the point of a tangent curve concaved southeasterly having a radius of 1050.00 feet; thence southwesterly along the arc of said curve, a distance of 325.34 feet to a point on the southerly line of said Pueblo Lot 1108 which bears south 74° 43' 10" west 468.85 feet from the point of beginning; thence north 74° 43' 10" east along the southerly line of said Pueblo Lot 1108, a distance of 468.85 feet to the point or place of beginning; containing 18,180 square feet, or 0.417 of an acre.

PARCEL 49. That portion of Lot A in Pueblo Lot 1111, as shown on Referees' Map of Partition of Lot 3 of Pueblo Lot 1111, in the City of San Diego, County of San Diego, State of California, said Map being filed in the Office of the County Clerk of said County of San Diego, in Civil Case No. 13838 of the Superior Court of the State of California, in the County of San Diego, particularly described as follows:

Beginning at the northeasterly corner of said Lot A; thence south along the easterly line of said Lot A, a distance of 51.83 feet to a point; thence south 74° 43' 10" west a distance of 18.55 feet to the point of a tangent curve concaved southeasterly having a radius of 950.00 feet; thence southwesterly along the arc of said curve, a distance of 417.74 feet to a point of tangency; thence south 49° 31' 30" west tangent to said curve a distance of 210.46 feet to the point of a tangent curve concaved northwesterly having a radius of 1050.00 feet; thence southwesterly along the arc of said last described curve a distance of 409.38 feet to a point on the westerly line of said Lot A; thence north 0° 07' 40" west (Record: north) along the westerly line of said Lot A, a distance of 103.65 feet to a point, said last described point being a point on a curve concaved northwesterly whose center bears north 20° 04' 34" west 950.00 feet therefrom; thence northeasterly along the arc of said last described curve a distance of 338.22 feet to a point of tangency; thence north 49° 31' 30" east tangent to said last described curve a distance of 210.46 feet to the point of a tangent curve concaved southeasterly having a radius of 1050.00 feet; thence northeasterly along the arc of said last described curve a distance of 136.38 feet to a point on the northerly line of said Lot A which bears north 74° 43' 10" east 578.55 feet from the northwesterly corner of said Lot A; thence north 74° 43' 10" east along the northerly line of said Lot A a distance of 365.67 feet to the point or place of beginning; containing 97,512 square feet, or 2.239 acres.

PARCEL 50. That portion of Lot 4 in Pueblo Lot 1111 as said Lot 4 is described in the Decree and is shown on Referees' Map of Partition of Lot 3 of Pueblo Lot 1111, in the City of San Diego, County of San Diego, State of California, said Map designated as "Exhibit A" and said Decree being filed in the Office of the County Clerk of said County of San Diego in Civil Case No. 8716 of the Superior Court of the State of California, in and for the County of San Diego, particularly described as follows:

Beginning at the northeast corner of Lot A as shown on Referees' Map of Partition of Lot 3 of Pueblo Lot 1111, filed in the Office of the County Clerk of said County of San Diego in Superior Court Case No. 13838, said point of beginning being also the northwest corner of said Lot 4 and being also a point on the southerly line of Pueblo Lot 1108 of the Pueblo Lands of San Diego, according to Map thereof made by James Pascoe in 1870, a certified copy of which map is filed as Miscellaneous Map No. 36, in the Office of the County Recorder of said County of San Diego; thence north 74° 43' 10" east along the southerly line of 232.32 feet to the northeasterly corner of said Lot 4, said last described point being also the most northerly, northeasterly corner of Pueblo Lot 1111, according to said Pascoe Map; thence south 0° 52' east along the easterly line of said Lot 4, being also along the easterly line of said Pueblo Lot 1111, a distance of 51.63 feet to a point; thence south 74° 43' 10" west on a line parallel with a northerly line of said Pueblo Lot 1111, a distance of 233.13 feet to a point on the west line of said Lot 4, being also a point on the east line of said Lot A, which bears south 51.83 feet from the point of beginning; thence north along said last described line, a distance of 51.83 feet to the point or place of beginning; containing 11,636 square feet, or 0.277 of an acre.

PARCEL 51. All that portion of the Southeast Quarter of Pueblo Lot 1108 of the Pueblo Lands of San Diego, in the City of San Diego, County of San Diego, State of California, according to Map thereof made by James Pascoe in 1870, a certified copy of which map is filed as Miscellaneous Map No. 36, in the Office of the County Recorder of said County of San Diego, particularly described as follows:

Beginning at the southwesterly corner of the Southeast Quarter of said Pueblo Lot

1108; thence north 15° 13' west along the westerly line of the Southeast Quarter of said Pueblo Lot 1108, a distance of 50.00 feet to a point; thence north 74° 43' 10" east a distance of 1128.05 feet to the point of a tangent curve concaved southerly having a radius of 1050.00 feet; thence easterly along the arc of said curve, a distance of 196.30 feet to a point on the easterly line of said Pueblo Lot 1108 distant therealong 31.76 feet north 15° 52' 25" west from the southeasterly corner of said Pueblo Lot 1108; thence south 15° 52' 25" east along the easterly line of said Pueblo Lot 1108, a distance of 31.76 feet to the south easterly corner of said Pueblo Lot 1108; thence south 74° 43' 10" west along the southerly line of said Pueblo Lot 1108, a distance of 1323.60 feet to the point or place of beginning Containing 61,880 square feet, or 1.421 acres.

PARCEL 52. All that portion of Pueblo Lot 1110 of the Pueblo Lands of San Diego, in the City of San Diego, County of San Diego, State of California, according to Map thereof made by James Pascoe in 1870, a certified copy of which map is filed as Miscellaneous Map No. 36, in the Office of the County Recorder of said County of San Diego, particularly described as follows:

Beginning at the southeasterly corner of Pueblo Lot 1108 of the Pueblo Lands of San Diego, according to said Pascoe Map; thence north $15^{\circ} 52' 25"$ west along the easterly line of said Pueblo Lot 1108, a distance of 31.76 feet to a point on a curve concaved south erly having a radius of 1050.00 feet and whose center bears south 4° 34' 08" east from said last described point; thence easterly along the arc of said curve, a distance of 20.74 feet to an intersection with the easterly line of that certain strip or parcel of land conveyed to Tom Ming Ock by deed from Hom Bong, dated May 22, 1926, recorded in Book 1221, at page 103, of Deeds, Records of said County Recorder; thence south 15° 52' 25" east along the easterly line of said strip or parcel of land so conveyed to Tom Ming Ock, a distance of 27.56 feet to the southeasterly corner thereof; thence south 74° 43' 10" west along the southerly line of said strip or parcel of land so conveyed to Tom Ming Ock, a distance of 20.00 feet to the point or place of beginning; containing 593 square feet, or 0.014 of an acre. PARCEL 53. All that portion of Pueblo Lot 1110 of the Pueblo Lands of San Diego, in the City of San Diego, County of San Diego, State of California, according to Map thereof made by James Pascoe in 1870, a certified copy of which map is filed as Miscellaneous Map No. 36, in the Office of the County Recorder of said County of San Diego, particularly described as follows:

Beginning at a point on the southerly line of Pueblo Lot 1108 of the Pueblo Lands of San Diego, according to said Pascoe Map, said point also being on a northerly line of said Pueblo Lot 1110, distant therealong 429.00 feet south 74° 43' 10" west from the southeasterly corner of said Pueblo Lot 1108, said point of beginning being also the northeaster ly corner of that certain tract of land conveyed to A.J.Lindsay and Frances T. Lindsay, hus band and wife, by deed from C.S.Bond and Lillian R. Bond, husband and wife, dated January 10, 1930, recorded in Book 1720, at page 453, of Deeds, Records of said County Recorder; thence south 74° 43' 10" west along the southerly line of said Pueblo Lot 1108 and being also along a northerly line of said Pueblo Lot 1110, a distance of 429.00 feet to the north westerly corner of said tract of land so conveyed to A.J.Lindsay and Frances T. Lindsay, husband and wife, said last described point being also the northeasterly corner of that cer tain strip or parcel of highway right of way conveyed to The City of San Diego by deed from L.E.Landes and Bessie E. Landes, husband and wife, dated September 28, 1929, recorded in Book 1688, at page 373, of Deeds Records of said County Recorder; thence south 0° 50' east along the westerly line of said tract of land so conveyed to A.J.Lindsay and Frances T. Lindsay, husband and wife, being also along the easterly line of said strip or parcel of highway right of way so conveyed to The City of San Diego by deed from L.E.Landes and Bessie E. Landes, husband and wife, a distance of 51.63 feet to the southeasterly corner of said strip or parcel of highway right of way so conveyed to the City of San Diego by deed from L.E.Landes and Bessie E. Landes, husband and wife; thence north 74° 43' 10" east parallel with the southerly line of said Pueblo Lot 1108, a distance of 429.00 feet to an intersection with the easterly line of said tract of land so conveyed to A.J.Lindsay and Frances T. Lind say, husband and wife; thence north 0° 50' west along the easterly line of said tract of land so conveyed to A.J.Lindsay and Frances T. Lindsay, husband and wife, a distance of 51.63 feet to the point or place of beginning; containing 21450 square feet, or 0.492 of an acre.

PARCEL 54. All that portion of Pueblo Lot 1110 of the Pueblo Lands of San Diego, in the City of San Diego, County of San Diego, State of California, according to Map thereof made by James Pascoe in 1870, a certified copy of which map is filed as Miscellaneous Map No. 36, in the office of the County Recorder of said County of San Diego, particularly described as follows:

Beginning at the southeasterly corner of Pueblo Lot 1108, according to said Pasco Map: thence south 0° 50' east a distance of 131.52 feet to a point; thence south 89° 10' west a distance of 50.00 feet to the point of a curve whose center bears south 89° 10' west 50.00 feet from said last described point; thence northerly, northwesterly and westerly along the arc of said curve, a distance of 87.49 feet to the point of a compound curve having a radius which bears south 11° 05' 21" east 950.00 feet from said last described point; thence westerly along the arc of said compound curve a distance of 69.50 feet to a point of tangency; thence south 74° 43' 10" west a distance of 246.44 feet to a point on the easterly line of that certain tract of land described in deed from C.S.Bond and Lillian R. Bond, husband and wife, to A.J.Lindsay and Frances T. Lindsay, husband and wife, dated January 10 1930, recorded in Book 1720 of Deeds, at page 453, in the Office of said County Recorder; thence north 0° 50' west along said easterly line a distance of 51.63 feet to a point on the southerly line of said Pueblo Lot 1108 being also a point on a northerly line of said Pueblo Lot 1110 which bears south 74° 43' 10" west 429.00 feet from the point of beginning; thence north 74° 43' 10" east along the southerly line of said Pueblo Lot 1108, being also along a northerly line of said Pueblo Lot 1110, a distance of 429.00 feet to the point or place of beginning; containing 27,365 square feet, or 0.628 of an acre.

PARCEL 55. All that portion of Pueblo Lot 1110 of the Pueblo Lands of San Diego, in the City of San Diego, County of San Diego, State of California, according to Map thereof made by James Pascoe in 1870, a certified copy of which map is filed as Miscellaneous Map No. 36, in the Office of the County Recorder of said County of San Diego, particularly described as follows:

Beginning at the southeasterly corner of Pueblo Lot 1108, according to said Pasco Map; thence south 0° 50' east along a westerly line of that certain tract of land described in deed from W.S.Mitchell and Nellie Mitchell, husband and wife, to Rudy Flaugh, dated November 12, 1925, recorded in Book 1125 of Deeds, at page 249, Records of said County Recorder, a distance of 47.00 feet to a southwesterly corner of said tract of land described in said deed from W.S.Mitchell and Nellie Mitchell, husband and wife, to Rudy Flaugh; thence south 82° 26' 37" east along the southerly line of said tract of land described in said deed to Rudy Flaugh, a distance of 272.70 feet to the southeasterly corner thereof, said last described point being also the southwesterly corner of that certain parcel of highway right of way described in deed from Hurschel C. Tanner and Leola G. Tanner, husband and wife, to The City of San Diego, dated October 14, 1936, recorded in Book 607, of Official Records, at page 384, in the Office of said County Recorder; thence north 0° 50' west along the easterly line of said tract of land described in said deed to Rudy Flaugh, being also along the westerly line of said Parcel of right of way described in said deed to The City of San Diego, a distance of 100.90 feet to the northwesterly corner of said parcel of right of way described in said deed to The City of San Diego; thence north 83° 09' 50" west a distance of 70.05 feet to the point of a tangent curve concaved southerly having a radius of 1050.00 feet; thence westerly along the arc of said curve, a distance of 188.26 feet to a point on the easterly line of that certain strip or parcel of land in said Pueblo Lot 1110 described in deed from Hom Bong to Tom Ming Ock, dated May 22, 1926, recorded in Book 1221 of Deeds, at page 103, in the Office of said County Recorder, distant therealong 27.56 feet north 15° 52' 25" west from the southeasterly corner of said strip or parcel of land described in said deed to Tom Ming Ock; thence south 15° 52' 25" east along the easterly line of said strip or parcel of land described in said deed to Tom Ming Ock, a distance of 27.56 feet to the southeasterly corner thereof; thence south 74° 43' 10" west along the southerly line of said strip or parcel of land described in said deed to Tom Ming Ock, a distance of 20.00 feet to the point or place of beginning; containing 27,920 square feet, or 0.641 of an acre PARCEL 56. All that portion of Pueblo Lot 1110, of the Pueblo Lands of San Diego, in the City of San Diego, County of San Diego, State of California, according to Map thereof made by James Pascoe in 1870, a certified copy of which map is filed as Miscellaneous Map No. 36, in the Office of the County Recorder of said County of San Diego, particularly described as follows: Beginning at a point on the westerly line of Lot 8, Subdivision of Lot 32, Ex-Mission Rancho and part of Pueblo Lot 1113, according to Map thereof No. 875, filed in the Office of said County Recorder, which bears south 1° 52' west 414.85 feet from the northwesterly corner of said Lot 8, said point of beginning being also the northwesterly corner of that certain strip or parcel of highway right of way conveyed to The City of San Diego by deed from H.A. Jepsen and Augusta Jepsen, husband and wife, dated October 4, 1929, recorded in Book 1700 of Deeds, at page 377, Records of said County Recorder; thence south 73° 39' 30" west a distance of 993.63 feet to the point of a tangent curve concaved northerly having a radius of 950.00 feet; thence westerly along the arc of said curve a distance of 384.30 feet to a point of tangency; thence north 83° 09' 50" west tangent to said curve.

218

a distance of 13.46 feet to the northeasterly corner of that certain strip or parcel of highway right of way conveyed to The City of San Diego by deed from Hurschel C. Tanner and Leola G. Tanner, husband and wife, dated October 14, 1936, recorded in Book 607 of Official Records, at page 384, Records of said County Recorder; thence south 0° 50' east along the easterly line of said strip or parcel of highway right of way so conveyed to The City of San Diego by said deed from Hurschel C. Tanner and Leola G. Tanner, husband and wife, a distance of 100.90 feet to the southeasterly corner thereof, said last described point being also a point on a curve concaved northerly whose center bears north 6° 50' 10" east 1050.00 feet therefrom; thence easterly along the arc of said last described curve a distance of 424.75 feet to a point of tangency; thence north 73° 39' 30" east tangent to said curve a distance of 960.74 feet to the southwesterly corner of said stip or parcel of highway right of way so conveyed to The City of San Diego by said deed from H.A.Jepsen and Augusta Jepsen, husband and wife; thence north 1° 52' east along the westerly line of said Lot 8 a distance of 105.27 feet to the point or place of beginning; containing 138,844 square feet, or 3.187

219

PARCEL 57. That portion of Lot 7 in Pueblo Lot 1113, in the City of San Diego, County of San Diego, State of California, according to Map thereof No. 875 entitled "Plat of Lot 32 Ex Mission Rancho and part of Pueblo Lot 1113 in San Diego County, California," made in October, 1899, by G.A. d'Hemecourt and filed in the office of the County Recorder of said County of San Diego, described in deed from Charles J. Smith and Grace C. Smith, husband and wife, to John Huckfeldt, dated June 29, 1926, recorded in Book 1248 of Deeds, at page 79, in the Office of said County Recorder, lying southerly and southeasterly from the following described line:

Beginning at Corner No. 11 on the southwesterly line of Lot 32, Partition of Rancho Mission of San Diego, according to Partition Map thereof made in Civil Case No. 348 of the Superior Court of the State of California, in and for the County of San Diego, entitled, Juan M. Luco, et al. v. Commercial Bank of San Diego, et al., on file in the Office of the County Clerk of said County of San Diego, said point of beginning being also a point on the northeasterly line of said Lot 7; thence north 27° 15' 30" west along the southwesterly line of said Lot 32, being also along the northeasterly line of said Lot 7, a distance of 65.50 feet to a point on a curve concaved northerly whose center bears north 14° 13' 49" west 1914.96 feet therefrom; thence westerly along the arc of said curve a distance of 139.99 feet to a point of tangency; thence south 79° 57' 30" west tangent to said curve a distance of 295.79 feet to the southeasterly corner of that certain strip or parcel of high way right of way granted to The City of San Diego by H.A.Jepsen and Augusta Jepsen, husband and wife, by deed dated October 4, 1929, recorded in Book 1700 of Deeds, at page 377. said last described point being also on the westerly line of said Lot 7; thence north 1° 55' east along the westerly line of said Lot 7, a distance of 102.22 feet to the TRUE POINT OF BEGIN NING; thence north 79° 57' 30" east, a distance of 274.61 feet to an intersection with the northeasterly line of said tract of land described in said deed to John Huckfeldt; containing 8235 square feet, or 0.189 of an acre.

PARCEL 58. That portion of Lot 7 in Pueblo Lot 1113, in The City of San Diego, County of San Diego, State of California, according to Map thereof No. 875, entitled, "Plat of Lot 32 Ex Mission Rancho and part of Pueblo Lot 1113 in San Diego County, California," made in October, 1899, by G.A. d'Hemecourt, and filed in the Office of the County Recorder of said County of San Diego, described in deed from Marion Claflin Reton to John Reiland and Mina M. Reiland, husband and wife, dated August 10, 1925, recorded in Book 1091 of Deeds at page 361, in the Office of said County Recorder, lying northerly from the following described line:

Beginning at Corner No. 11 on the southwesterly line of Lot 32, Partition of Rancho Mission of San Diego, according to Partition Map thereof made in Civil Case No. 348 of the Superior Court of the State of California, in and for the County of San Diego, entitled, Juan M. Luco, et al. v. Commercial Bank of San Diego, et al., on file in the Office of the County Clerk of said County of San Diego, said point of beginning being also a point on the northeasterly line of said Lot 7; thence north 27° 15' 30" west along the southwesterly line of said Lot 32, being also along the northeasterly line of said Lot 7, a distance of 65.50 feet to a point on a curve concaved northerly whose center bears north 14° 13' 49" west 1914.96 feet therefrom; thence westerly along the arc of said curve a distance of 139.99 feet to a point of tangency; thence south 79° 57' 30" west on a line tangent to said curve, a distance of 47.29 feet to an intersection_with the easterly line of said tract of land described in said deed to John Reiland and Mina M. Reiland, husband and wife, the TRUE POINT OF BEGINNING; thence continuing south 79° 57' 30" west a distance of 248.50 feet to an intersection with the westerly line of said Lot 7, being also a point on the westerly line of said tract of land described in said deed to John Reiland and Mina M. Reiland, husband and wife, said last described point being also the southeasterly corner of that cer tain strip or parcel of highway right of way granted to The City of San Diego by deed from H.A.Jepsen and Augusta Jepsen, husband and wife, dated October 4, 1929, recorded in Book of Deeds 1700, at page 377; containing 17,044 square feet, or 0.391 of an acre.

PARCEL 59. That portion of Lot 7 in Pueblo Lot 1113, in the City of San Diego. County of San Diego, State of California, according to Map thereof No. 875, entitled, "Plat of Lot 32 Ex Mission Rancho and part of Pueblo Lot 1113 in San Diego County, California," made in October, 1899, by G.A. d'Hemecourt and filed in the Office of the County Recorder of said County of San Diego, described in deed from Albert M. Lane and Queene L. Lane. husband and wife, to Harriet M. Pruit, a single woman, dated November 4, 1927, recorded in Book 1388 of Deeds, at page 311, Records of said County Recorder, lying northerly from the following described line: Beginning at Corner No. 11 on the southwesterly line of Lot 32, Partition of Rancho Mission of San Diego, according to Partition Map thereof made in Civil Case No. 348, of the Superior Court of the State of California, in and for the County of San Diego, entitled, Juan M. Luco, et al. v. Commercial Bank of San Diego, et al., on file in the Office of the County Clerk of said County of San Diego, said point of beginning being also a point on the northeasterly line of said Lot 7; thence north 27° 15' 30" west along the southwesterly line of said Lot 32, being also along the northeasterly line of said Lot 7, a distance of 65.50 feet to a point on a curve concaved northerly whose center bears north 14° 13' 49" west 1914.96 feet therefrom, the TRUE POINT OF BEGINNING; thence westerly along the arc of said curve a distance of 139.99 feet to a point of tangency; thence south 79° 57' 30" west tangent to said curve, a distance of 47.29 feet to an intersection with the westerly line of said tract of land described in said deed to Harriet M. Pruit; containing 12,287 square feet, or 0.282 of an acre. PARCEL 60. That portion of Lot 7 in Pueblo Lot 1113, in the City of San Diego, County of San Diego, State of California, according to Map thereof No. 875, entitled, "Plat of Lot 32 Ex Mission Rancho and part of Pueblo Lot 1113 in San Diego County, California," made in October, 1899, by G.A. d'Hemecourt, filed in the Office of the County Recorder of said County of San Diego, described in deed from Albert M. Lane and Queene L. Lane, husband and wife, to Harriet M. Pruit, a single woman, dated November 4, 1927, recorded in Book of Deeds 1388, at page 311, in the Office of said County Recorder, described as a strip of land 12.00 feet in width, 6.00 feet on each side of the following described center line: Beginning at Corner No. 11 on the southwesterly line of Lot 32, Partition of Rancho Mission of San Diego, according to Partition Map thereof made in Civil Case No. 348 of the Superior Court of the State of California, in and for the County of San Diego, en-

titled Juan M. Luco et al. v. Commercial Bank of San Diego, et al., on file in the Office of the County Clerk of said County of San Diego, said point of beginning being also a point on the northeasterly line of said Lot 7; thence north 27° 15' 30" west along the southwesterly line of said Lot 32, being also along the northeasterly line of said Lot 7, a distance of 112.64 feet to a point; thence south 79° 57' 30" west a distance of 27.13 feet to a point; thence south 8°.42' 30" east a distance of 47.49 feet to a point on a curve concaved northerly whose center bears north 7° 11' 55" west 1914.96 feet therefrom, the TRUE POINT OF BE-GINNING; thence continuing south 8° 42' 30" east a distance of 271.50 feet to a point; containing 3258 square feet, or 0.074 of an acre.

The side lines of said above described strip of land shall be prolonged or shortened so as to terminate in the arc of said above described curve.

PARCEL 61. That portion of Lot 7 in Pueblo Lot 1113, in the City of San Diego. County of San Diego, State of California, according to Map thereof No. 875, entitled, "Plat of Lot 32 Ex Mission Rancho and part of Pueblo Lot 1113 in San Diego County, California," made in October, 1899, by G.A.d'Hemecourt, filed in the Office of the County Recorder of said County of San Diego, described in deed from Albert M. Lane and Queene L. Lane, husband and wife, to Harriet M. Pruit, a single woman, dated November 4, 1927, recorded in Book of Deeds 1388, at page 311, in the Office of said County Recorder, particularly described as follows:

Beginning at Corner No. 11 on the southwesterly line of Lot 32, Partition of Rancho Mission of San Diego, according to Partition Map thereof made in Civil Case No. 348 of the Superior Court of the State of California, in and for the County of San Diego, entitled, Juan M. Luco, et al. v. Commerical Bank of San Diego, et al., on file in the Office of the County Clerk of said County of San Diego, said point of beginning being also a point on the northeasterly line of said Lot 7; thence north 27° 15' 30" west along the southwesterly line of said Lot 32, being also along the northeasterly line of said Lot 7, a distance of 112.64 feet to a point; thence south 79° 57' 30" west a distance of 27.13 feet to a point; thence south 8° 42' 30" east a distance of 318.99 feet to the TRUE POINT OF BEGINNING; thence west erly at right angles to said last described line, a distance of 15.00 feet to a point; thende southerly at right angles to said last described line, a distance of 12.00 feet to a point; thence easterly at right angles to said last described line, a distance of 30.00 feet to a point; thence northerly at right angles to said last described line, a distance of 12000 feet to a point; thence westerly at right angles to said last described line, a distance of 15.00 feet to the True Point of Beginning; containing 360 square feet, or 0.008 of an acre.

Section 4. That the taking and acquiring by said City of San Diego of the lands and property hereinbefore described is deemed necessary for the construction of said road by The City of San Diego and the inhabitants thereof for municipal purposes; that such use is a public use, and that for such public use it is necessary that said The City of San Diego condemn and acquire the said lands and properties hereinbefore described.

Section 5. That the City Attorney of said The City of San Diego be, and he is hereby authorized and directed to commence an action in the Superior Court of the County of San Diego, State of California, in the name and on behalf of said The City of San Diego against all owners and claimants of the above described lands, for the purpose of condemning and acquiring said lands and properties, for the use of said City, as aforesaid.

Section 6. That the public necessity and convenience require, and it is hereby ordered that the plaintiff in said condemnation action, to-wit, The City of San Diego, take immediate possession and use of all, or any portion, of the property sought to be condemned therein, upon complying with the requirements of the law applicable thereto.

Passed and adopted by the said Council of the said City of San Diego, California, this 13th day of September, 1938, by the following vote, to-wit: YEAS-Councilmen: Crandall, Wansley, Housh, Fish, Stannard, Siebert and Mayor Benbough NAYS-Councilmen: None ABSENT-Councilmen: None

ATTEST: P.J.BENBOUGH

Mayor of the City of San Diego, California

City Clerk of the City of San Diego, California By CLARK M. FOOTE, JR

J.M.ASHLEY

(SEAL)

Deputy. I HEREBY CERTIFY that the above and foregoing resolution was passed by the Council of the said City of San Diego, at the time and by the vote, above stated. J.M.ASHLEY (SEAL)

City Clerk of the City of San Diego, California. By CLARK M. FOOTE, JR

Deputy.

RESOLUTION NO. 68207

BE IT RESOLVED by the Council of the City of San Diego, as follows: That the map showing the additional rights of way required for the enlarged reseryoir at San Vicente, together with field notes, filed in the office of the City Clerk bearing Document No. 309979, be, and the same are hereby accepted and approved.

220

BE IT FURTHER RESOLVED, that the City Manager be, and he is hereby authorized and directed to file an application with the Interior Department of the United States for a grant of rights of way as shown upon said map, in accordance with the recommendation of the Hydraulic Engineer in that connection.

Presented by: R.W.FLACK

Approved as to form by: H.B.DANIEL.

RESOLUTION NO. 68208

WHEREAS, there is now pending in the District Court of Appeal of the State of California, Fourth Appellate District, a petition for a writ of mandate against The City of San Diego and members of the City Council, to force the submission at a referendum election of Resolution No. 67868, directing the advertising for bids for the construction of Police Headquarters, Jail, etc., and a hearing thereon is set for the 20th day of September, 1938, before said Court sitting in the City of San Bernardino; NOW, THEREFORE,

BE IT RESOLVED by the Council of the City of San Diego, as follows:

That the City Attorney be, and he is hereby authorized, if in his judgment and discretion it would further the interests of the City in said litigation, to arrange with such attorney or attorneys as he may select to attend said hearing and participate therein as friends of the court on behalf of The City of San Diego, and to incur the necessary expenses incident thereto.

Presented by: R.W.FLACK Approved as to form by: H.B.DANIEL.

Passed and adopted by the said Council of the said City of San Diego, California, this 13th day of September, 1938, by the following vote, to-wit: YEAS-Councilmen: Crandall, Wansley, Housh, Fish, Stannard, Siebert and Mayor Benbough NAYS-Councilmen: None ABSENT-Councilmen: None ATTEST: P.J.BENBOUGH Mayor of the City of San Diego, California J.M.ASHLEY City Clerk of the City of San Diego, California (SEAL) By CLARK M. FOOTE, JR Deputy. I HEREBY CERTIFY that the above and foregoing resolution was passed by the Council of the said City of San Diego, at the time and by the vote, above stated. J.M.ASHLEY City Clerk of the City of San Diego, California (SEAL) By CLARK M. FOOTE, JR Deputy. RESOLUTION NO. 68209 BE IT RESOLVED by the Council of the City of San Diego, as follows: . That the petition of San Diego Lodge 168, B.P.O.Elks, contained in Document No. 309931, for permission to maintain ticket booths on the street from November 15th to December 1st, 1938, inclusive, is hereby denied. RESOLUTION NO. 68210 BE IT RESOLVED by the Council of the City of San Diego, as follows: That the petition contained in Document No. 309796, for grading, paving, sidewalk ing and curbing the east one-half of Columbia Street, between Walnut Avenue and Chalmers Street, is hereby denied. RESOLUTION NO. 68211 BE IT RESOLVED by the Council of the City of San Diego, as follows: That the petition contained in Document No. 309892, for paving BEARDSLEY STREET, between Kearney Avenue and Logan Avenue, is hereby granted. The City Engineer is hereby authorized and directed to furnish a description of the district of lands to be assessed for this proposed improvement. RESOLUTION NO. 68212 BE IT RESOLVED by the Council of the City of San Diego, as follows: That permission be, and it is hereby granted to T.Maude Ramer, 3115 - 4th Avenue to construct an addition to an existing residence at the address mentioned, on Lot E, Block 357, Horton's Addition, not closer to the property line on Fourth Avenue than four (4) feet That the provisions of Setback Ordinance No. 12321, of the Ordinances of the City of San Diego, California, be and they are hereby suspended, in so far as they relate to the property mentioned above. RESOLUTION NO. 68213 BE IT RESOLVED by the Council of the City of San Diego, as follows: That permission be, and it is hereby granted to Lorimer J. Foley, c/o H.C.Brown, 3773 Park Boulevard, to construct a residence on the south fifty feet of Lots 18 and 19, Block 214, University Heights, not closer to the property line on Robinson Avenue than 8.7 feet. That the provisions of Setback Ordinance No. 12321, of the Ordinances of the City of San Diego, California, be and they are hereby suspended, in so far as they relate to the property mentioned above. RESOLUTION NO. 68214 BE IT RESOLVED by the Council of the City of San Diego, as follows: That permission be, and it is hereby granted to Rose B.Kaplan, 3794 Florida Street, to erect and operate three residential units in Zone R-2, on Lots 23 and 24, Block 188, City Heights, at the corner of Landis and Nile Streets.

221

That a variance to the restrictions of Ordinance No. 12820, of the Ordinances of the City of San Diego, California, be and it is hereby granted, in so far as said restrictions relate to the property mentioned above.

RESOLUTION NO. 68215

BE IT RESOLVED by the Council of the City of San Diego, as follows:

That permission be, and it is hereby granted to Hurlburt, Frank & Slaughter, Inc. 923 Seventh Avenue, to erect and operate three dwellings on two lots in Zone R-1, on Lots 1 and 2, Block 2, Warner Villa Tract.

That a variance to the restrictions of Ordinance No. 32, New Series, of the Ordinances of the City of San Diego, California, be, and it is hereby granted, in so far as said restrictions relate to the property mentioned above.

RESOLUTION NO. 68216

BE IT RESOLVED by the Council of the City of San Diego, as follows:

That the claim of Anna Carlson, 4165 Bancroft Street, filed on August 31, 1938, against the City of San Diego, in the amount of \$1850.00; alleged to be due on account of personal injuries and expenses for hospitalization, et cetera, caused by tripping and falling on the sidewalk in front of the Chamber of Commerce Building on Broadway; be and said Claim is hereby denied.

RESOLUTION NO. 68217

BE IT RESOLVED by the Council of the City of San Diego, as follows:

That the claim of John Schreiber, 3927 First Avenue, filed on September 1, 1938, against The City of San Diego, in the amount of \$14.75, alleged to be due on account of property damage caused when claimant's automobile was struck by a city-owned truck, be, and the said claim is hereby granted.

The City Auditor and Comptroller is hereby authorized and directed to pay the said John Schreiber the sum of \$14.75 from the Small Claims Payment Fund, in full settlement of said claim.

BE IT RESOLVED by the Council of the City of San Diego, as follows:

That the offer of the Civic Center Art Committee, by Julius Wangenheim, Chairman, tendering its services passing on any artistic merit involved in the selection of murals for the Civic Center walls, is hereby accepted with thanks. Councilman John S. Siebert is hereby authorized to consult with anyone else thought advisable.

RESOLUTION NO. 68219

BE IT RESOLVED by the Council of the City of San Diego, as follows:

That Mayor P.J.Benbough, Councilman Bruce R. Stannard, Councilman Herbert E. Fish and City Attorney Dayton L. Ault are hereby appointed as a committee to make a study and recommendation as to a suitable disposition of the present City Hall property.

Document Nol 309947, a Communication from Leighton McMurtrie relative to sale of the property, is hereby referred to this committee.

RESOLUTION NO. 68220

BE IT RESOLVED by the Council of the City of San Diego, as follows: That the bills submitted by the San Diego Convention and Tourist Bureau, in the sum of \$865.92 and being for the month of August, 1938, be, and they are hereby approved for payment, as recommended by the City Manager under Document No. 309959; and BE IT FURTHER RESOLVED, that a requisition be and it is hereby authorized to be drawn on the Promotional Advertising Fund for said amount.

RESOLUTION NO. 68221

BE IT RESOLVED by the Council of the City of San Diego, as follows: That the appointment, by Mayor P.J.Benbough, of Miss Marie L. Herney to serve as a member of the Civil Service Commission, to fill the vacancy created by the resignation of Mrs. Madeline McClellan, is hereby confirmed.

RESOLUTION NO. 68222

BE IT RESOLVED by the Council of the City of San Diego, as follows: That the appointment, by Mayor P.J.Benbough, of James A. Robbins to serve as a member of the Civil Service Commission, to fill the vacancy created by the resignation of John L. Bacon, is hereby confirmed.

RESOLUTION NO. 68223

BE IT RESOLVED by the Council of the City of San Diego, as follows: That the following appointemtns by the City Manager of members of the Board of Examiners and Appeals, in accordance with Ordinance No. 1426, New Series, are hereby confirmed:

Licensed Architect, John S. Siebert, Term, 4 years. Licensed Structural Engineer, Stanley Burne, Term, 4 years Licensed Civil Engineer, F. F. Evenson, Term, 3 years. Licensed Building Contractor, Walter Trepte, Term, 3 years.

RESOLUTION NO. 68224

BE IT RESOLVED by the Council of the City of San Diego, as follows: That the Communication from the Hydraulic Engineer contained in Document No. 309975, recommending cancellation of lease with Howard E. Betts on land in San Vicente Reservoir basin, is hereby referred to the City Attorney for preparation of a resolution authorizing and directing the City Manager to serve motice of termination on Mr. Betts as provided for in the lease.

RESOLUTION NO. 68225

BE IT RESOLVED by the Council of the City of San Diego, as follows: That Councilman Bruce R. Stannard is hereby requested to make a written report on the recent League of California Municipalities Convention; the council members to be furnished copies thereof.

I HEREBY CERTIFY that the above and foregoing is a full, true and correct copy of Resolutions Nos. 68194 to 68225 inclusive of the Resolutions of the City of San Diego, California, as passed and adopted by the Council of said City on the 13th day of September, 1938.

> J.M.ASHLEY ^City Clerk of the City of San Diego, ^California

Kelen m. Willig Deputy.

RESOLUTION NO. 68226

BE IT RESOLVED By the Council of the City of San Diego, as follows:

That the Mayor, and two Councilmen to be selected by him, are hereby authorized to act as a committee to consider the diverting of funds now allocated for work in the Civic Center basement to the construction of a service building north of the Administration Building.

RESOLUTION NO. 68227

BE IT RESOLVED by the Council of the City of San Diego, as follows: That the City Attorney is hereby authorized and directed to prepare the necessary papers for the submission of a proposition to transfer tidelands to the State for a Motor Vehicle Building.

RESOLUTION NO. 68228

BE IT RESOLVED by the Council of the City of San Diego, as follows:

That the City Attorney is hereby authorized and directed to prepare the necessary papers for the submission of a proposition to transfer the Armory Building site to the State for the use of a State Office Building.

BE IT RESOLVED by the Council of the City of San Diego, as follows: That the City Attorney is hereby authorized and directed to prepare the necessary

papers for the submission of a proposition to transfer certain land near the Chollas Creek to the United States Government.

RESOLUTION NO. 68230

BE IT RESOLVED by the Council of the City of San Diego, as follows: That the City Attorney is hereby authorized and directed to prepare the necessary papers for the submission of a proposition to transfer certain lands in Balboa Park to the United States Government, for use in connection with the present Naval Hospital.

RESOLUTION NO. 68231

WHEREAS, Section 26, pages 31, 32 and 33 of the "Contract Documents with Specifications for Police Headquarters, City Jail and Court Rooms," entitled "Wage Rates," filed August 1, 1938 in the office of the City Clerk of the City of San Diego under Document No. 309258 is uncertain and ambiguous as to certain classifications contained therein, to-wit: engineers, lathers apprentices, plumbers apprentices, sheet metal workers apprentices, electricians apprentices, plasters apprentices, painters and glaziers apprentices and carpenters apprentices, together with the rate of pay to be received by each; and

WHEREAS, at a joint conference of representatives of the San Diego County Building and Construction Trades Council and the San Diego Chapter, Associated General Contractors, held on or about September 16, 1938, rules and regulations were adopted further classifying "engineers" and "Apprentices" and providing for the rate of pay to which each is entitled, as will more particularly hereinafter appear; NOW, THEREFORE,

BE IT RESOLVED by the Council of the City of San Diego, as follows:

That with the consent of the contractor, and subject to the approval of the P.W.A. Regional Director, Section 26 of the "Contract Documents with Specifications for Police Head quarters, City Jail and Court Rooms," contained in Document No. 309258, filed in the office of the City Clerk of the City of San Diego on August 1, 1938, may be amended by adding there to and inserting therein the following classifications and wage rates: Engineers: bridge and structural, pile drivers, shovels, 3/4 yd and

over, \$1.37-1/2 per hr. Draglines, 3/4 yd and over, \$1.37-1/2 Derricks, barges and cableways, \$1.37-1/2. Compressors, 50 ft apm, or over, hoists, portable, tractors over 50 hp, rollers, asphalt plants, \$1.25 per hr. Concrete mixers, 2 bags or under, compressors under 50 ft apm, hoists gypsy head operated, \$0.87-1/2 per hr. Shovels, under 3/4 yd., \$1.25 per hr. Draglines, under 3/4 yd., \$1.25 per hr.

Lathers apprentices: Wages: 75¢ per hour for the first eight months \$1.00 per hour for the second eight months

> \$1.25 per hour for the third eight months Ratio: One apprentice to each five journeymen

Term of apprenticeship, two years

Six hour day, thirty hour week. Plumbers apprentices: Wages: First year, \$3,00 per day

Second year, \$4.00 per day

Third year, \$5.00 per day

Fourth year, \$6.00 per day Fifth year, \$10.00 per day

Ratio: One apprentice to five journeymen

Age : Between 17 and 21 years when starting.

| Age : Between 17 and 21 years when starting. | | | | a la companya da companya d | | | | | | | |
|--|-----------|---------------|---------------------------------|---|---|--|--|--|---|--|--|
| Sheetmetal | workers | apprentices: | Wages: | First ; | year, | | | 30%, | second | half | 35% |
| | | | · · . | Second | year, | 11 . | W | 40%, | ** | ** | 45% |
| | | | | Third | year, | 11 | 11 | 50%, | ** | ** | 6.0% |
| | | | | Fourth | year, | 11 | 11 | 70%, | ** | ** | 80% |
| | | | | | of j | ourne | ymen ' | s wage | €. | | |
| | | | Ratio: | One ap | prenti | .ce to | each | four | journey | ymen | |
| | | | Age: | Betwee | n 16 a | nd 21 | years | s at t | time of | start | ting |
| | | | | | | | | tra | ade. | | |
| Electriciar | is apprei | ntices: Wages | : Second | d year, | \$0.70 |) per 1 | nour | | | | |
| | | | Third | year, | \$0.75 | 5 11 | tt - | | | | |
| | | | Fourt | h year, | \$0.87 | 1/2 1/2 | ber ho | our | | | |
| | | | First | year a | pprent | ices | work (| only i | in the s | shop, | |
| | | | Sheetmetal workers apprentices: | Sheetmetal workers apprentices: Wages: Ratio: Age: Electricians apprentices: Wages: Second Third Fourt | Sheetmetal workers apprentices: Wages: First Second Third Fourth Ratio: One ap Age: Betwee Electricians apprentices: Wages: Second year, Third year, Fourth year, | Sheetmetal workers apprentices: Wages: First year, Second year, Third year, Fourth year, of f Ratio: One apprenti Age: Between 16 a Electricians apprentices: Wages: Second year, \$0.70 Third year, \$0.75 Fourth year, \$0.87 | Sheetmetal workers apprentices: Wages: First year, First Second year, " Third year, " Fourth year, " of journey Ratio: One apprentice to Age: Between 16 and 21 Electricians apprentices: Wages: Second year, \$0.70 per 1 Third year, \$0.75 " Fourth year, \$0.87-1/2 p | Sheetmetal workers apprentices: Wages: First year, First half Second year, """ Third year, """ Fourth year, """ of journeymen's Ratio: One apprentice to each Age: Between 16 and 21 years Electricians apprentices: Wages: Second year, \$0.70 per hour Third year, \$0.75 "" Fourth year, \$0.87-1/2 per hour | Sheetmetal workers apprentices: Wages: First year, First half 30%, Second year, " " 40%, Third year, " " 50%, Fourth year, " " 70%, of journeymen's wage Ratio: One apprentice to each four Age: Between 16 and 21 years at t tra Electricians apprentices: Wages: Second year, \$0.70 per hour Third year, \$0.75 " " Fourth year, \$0.87-1/2 per hour | Sheetmetal workers apprentices: Wages: First year, First half 30%, second Second year, ""40%, " Third year, ""50%, " Fourth year, ""70%, " of journeymen's wage. Ratio: One apprentice to each four journe Age: Between 16 and 21 years at time of trade. Electricians apprentices: Wages: Second year, \$0.70 per hour Third year, \$0.75 "" Fourth year, \$0.87-1/2 per hour | Sheetmetal workers apprentices: Wages: First year, First half 30%, second half Second year, """40%, """ Third year, ""50%, """ Fourth year, ""70%, """ of journeymen's wage. Ratio: One apprentice to each four journeymen Age: Between 16 and 21 years at time of start trade. Electricians apprentices: Wages: Second year, \$0.70 per hour Third year, \$0.75 "" |

not on the jobs. Ratio: One apprentice to three journeymen or major fraction thereof.

Age: Starting age not over twenty-one (21) years.

223

Plasters apprentices: Wages: First year, 25% of journeymen's wage 11 Second year, 35% " ** Third year, 60% " Fourth year,75% " ** ** ** 11 Ratio: One apprentice to each shop. Age: Starting age not over twenty (20) years. Painters and glaziers apprentices: Wages: First year, \$0.55 per hour Second year, \$0.70 per hour Third year, \$0.85 per hour . Ratio: One apprentice to five journeymen. Term of apprenticeship, three years. Age: Starting age between sixteen (16) and twenty-one (21) years. Carpenters apprentices: Wages: First six months \$0.50 per hour, or \$4.00 per eight hour day, to be increased at the end of . each six month period during the term of apprenticeship, by \$0.50 per day. Ratio: Apprentices may be employed in the ratio of one to each ship and one to each four journeymen thereafter. Age: Age when starting apprenticeship, over 17 years but not over 22 years. The term of apprenticeship shall not exceed four years. And as amended shall determine the general prevailing rate of per diem wages for work to be performed on said police headquarters, City jail and court rooms; and BE IT FURTHER RESOLVED, that the City Manager be, and he is hereby instructed to secure forthwith from the General Contractor for said work to-wit: M.H.Golden, his consent to said amendment and obtain the approval thereof from said P.W.A. Regional Director.

Presented by: R.W.FLACK by J.E.Colquhoun Approved as to form by: JAMES J. BRECKENRIDGE Passed and adopted by the said Council of the said City of San Diego, California, this 20th day of September, 1938, by the following vote, to-wit: YEAS-Councilmen: Wansley, Housh, Fish, Stannard, Siebert and Mayor Benbough NAYS-Councilmen: None ABSENT-Councilman: Crandall ATTEST: P.J.BENBOUGH Mayor of the City of San Diego, California J.M.ASHLEY (SEAL) City Clerk of the City of San Diego, California By CLARK M. FOOTE, JR Deputy. I HEREBY CERTIFY that the above and foregoing resolution was passed by the Council of the said City of San Diego, at the time and by the vote, above stated. J.M.ASHLEY City Clerk of the City of San Diego, California (SEAL) By CLARK M. FOOTE, JR Deputy. RESOLUTION NO. 68232 RELATING TO PROPOSED ASSESSMENT FOR IMPROVEMENTS IN ALLEY IN BLOCK 146, UNIVERSITY HEIGHTS. BE IT RESOLVED by the Council of the City of San Diego, California, that it contemplates the passage of a resolution of intention to make certain improvements for which an assessment will be levied, and that it is hereby determined as follows: 1. That the proposed improvement consists of the grading and paving of the ALLEY IN BLOCK 146, UNIVERSITY HEIGHTS, between the north line of Polk Avenue and the south line of Howard Avenue. 2. That the boundary of the proposed district of lands to be assessed to pay the costs and expenses of said contemplated improvement is shown upon that certain plat on file in the office of the City Clerk of said City under Document No. 309967. Reference is hereby made to said plat for a particular description of such district. 3. That said proposed improvement and said proposed assessment is to be done and made under the provisions of that certain act of the legislature of California commonly known and designated as the "Improvement Act of 1911" (Statutes of 1911, p. 730), and amendments thereto. 4. That, after considering the preliminary report of the City Engineer thereon and having determined the above matters, the initial view of this Council is that the said contemplated improvement is one in which the probable assessments will not exceed the limitations set up by the "Special Assessment, Investigation, Limitation and Majority Protest Act of 193 ." BE IT FURTHER RESOLVED, that the City Clerk of said City of San Diego be, and he is hereby authorized and directed to mail, prepaid, post cards, each with an addressed reply post card attached thereto, with the return postage thereon guaranteed, giving notice of said contemplated action, by addressing and mailing said cards to each person to whom land in the proposed assessment district is assessed on the last equalized County Assessment Roll, at his address as shown upon such roll, and to any person, whether owner in fee or having a lien upon, or legal or equitable interest in any land within said proposed district, who has filed his name and address and the designation of the land in which he is interested with the said City Clerk. Said return post card as sent out shall be addressed to the City Clerk of San Diego; said Clerk shall file his affidavit of mailing such notices and must include therein a list of the names and addresses to whom such notices were sent, all in manner and form as provided by law. Passed and adopted by the said Council of the said City of San Diego, California, this 20th day of September, 1938, by the following vote, to-wit: YEAS-Councilmen: Wansley, Housh, Fish, Stannard, Siebert and Mayor Benbough NAYS-Councilmen: None ABSENT-Councilman: Crandall ATTEST: P.J.BENBOUGH Mayor of the City of San Diego, California J.M.ASHLEY (SEAL) City Clerk of the City of San Diego, California By CLARK M. FOOTE, JR Deputy. I HEREBY CERTIFY that the above and foregoing resolution was passed by the Council of the said City of San Diego, at the time and by the vote, above stated. J.M.ASHLEY City Clerk of the City of San Diego, California (SEAL) By CLARK M. FOOTE, JR

224

RESOLUTION NO. 68233

Deputy.

APPOINTING TIME AND PLACE FOR HEARING PROTESTS, AND DIRECTING CLERK TO GIVE NOTICE OF SAID HEARING. EL CAJON BOULEVARD LIGHTING DISTRICT NO. 1.

WHEREAS, the City Engineer of the City of San Diego, California, having made and filed on the 12th day of September, 1938, with the Clerk of the Council of said City of San Diego, a report, in writing, as required by Resolution of Intention No. 68119, adopted by said Council on the 31st day of August, 1938, and on file in the office of the City Clerk of said City, and said Clerk having presented the said report to said Council for consideration, and said report appearing in all particulars to be in the form and substance required by law, NOW THEREFORE,

BE IT RESOLVED, by the Council of the City of San Diego as follows:

That Tuesday, the 18th day of October, 1938, at 10:00 o'clock in the fore noon of said day, and the Council Chamber on the second floor of the City Hall, situate on the south west corner of Fifth Avenue and G Street, in said City of San Diego, be, and the same hereby are, appointed as the time and place for hearing protests in relation to the following proposed improvement, to-wit:

The furnishing of electric current for the lighting of the ornamental street lights located on EL CAJON BOULEVARD, between the west line of Texas Street and the west line of Texas Street and the west-line of Fairmount Avenue.

فنيسه د د

Such furnishing of electric current shall b e for the period of one year from and including December 1, 1938, to-wit, to and including November 30, 1939.

And said Clerk of said Council is hereby directed to cause to be conspicuously posted along all streets and parts of streets and other public places and rights of way owned or held by said City where any work or improvement described in said Resolution of Intention is to be done or made, notices of the passage of said Resolution of Intention and of the filing of said report, in the manner and in the form required by law, and shall also cause a

notice similar in substance to be published by two consecutive insertions in The San Diego Sun, a daily newspaper published and circulated in the City of San Diego, said newspaper being hereby designated by said Council for that purpose. And said Clerk is hereby further directed to post and publish the said notice, as above provided, at least ten days before the date set for the hearing of said protests. Passed and adopted by the said Council of the said City of San Diego, California, this 20th day of September, 1938, by the following vote, to-wit: YEAS-Councilmen: Wansley, Housh, Fish, Stannard, Siebert and Mayor Benbough NAYS-Councilmen: None ABSENT-Councilman: Crandall ATTEST: P.J.BENBOUGH Mayor of the City of San Diego, California J.M.ASHLEY (SEAL) City Clerk of the City of San Diego, California By CLARK M. FOOTE, JR Deputy. I HEREBY CERTIFY that the above and foregoing resolution was passed by the Council of the said City of San Diego, at the time and by the vote, above stated. J.M.ASHLEY (SEAL) City Clerk of the City of San Diego, California By CLARK M. FOOTE, JR Deputy. RESOLUTION NO. 68234 APPROVING ENTINEER'S REPORT AND FIXING TIME AND PLACE FOR HEARING THEREON. NORTH AND SOUTH ALLEY IN BLOCK 38, NORMAL HEIGHTS. WHEREAS, the City Engineer of the City of San Diego, California, having made and filed on the 12th day of September, 1938, with the Clerk of the Council of said City of San Diego, a report in writing, on the proposed improvement of the NORTH AND SOUTH ALLEY IN BLOCK 38, NORMAL HEIGHTS, between the north line of Madison Avenue and the south line of the east and west alley in said Block 38, in said City, in conformity with the provisions of the Special Assessment, Investigation, Limitation and Majority Protest Act of 1931; and WHEREAS, this Council has duly considered said report; NOW, THEREFORE, BE IT RESOLVED by the Council of the City of San Diego, as follows: That said report of the City Engineer be, and the same is hereby approved by this Council. BE IT FURTHER RESOLVED, that Tuesday, the 25th day of October, 1938, at 10:00 o'clock in the fore noon of said day and the Council Chamber on the second floor of the City Hall, in said City of San Diego, be, and the same hereby are appointed as the time and place for hearing on said report; that it be, and it is hereby ordered that such hearing shall be held before the Council of said City; and that the City Clerk of said City be, and he is hereby authorized and directed to mail notice, with postage thereon prepaid, to each person to whom land in the proposed assessment district is assessed on the last equalized assessment County assessment roll, at his address as shown on said roll, and to any person, whether owner in fee or having a lien upon or legal or equitable interest in any land within the proposed district, who has filed his name and address and a designation of the lands in which he is interested with said Clerk; said notice to be mailed at least thirty (30) days prior to the date of said hearing. Passed and adopted by the said Council of the said City of San Diego, California, this 20th day of September, 1938, by the following vote, to-wit: YEAS-Councilmen: Wansley, Housh, Fish, Stannard, Siebert and Mayor Benbough NAYS-Councilmen: None ABSENT-Councilman: Crandall ATTEST: P.J.BENBOUGH Mayor of the City of San Diego, California J.M.ASHLEY (SEAL) City Clerk of the City of San Diego, California By CLARK M. FOOTE, JR Deputy. I HEREBY CERTIFY that the above and foregoing resolution was passed by the Council of the said City of San Diego, at the time and by the vote, above stated. J.M.ASHLEY (SEAL) City Clerk of the City of San Diego, California By CLARK M. FOOTE, JR Deputy. RESOLUTION ORDERING WORK NO. 68235 LARK STREET RESOLVED, by the Council of the City of San Diego, California, that the public interest and convenience of said City require the work hereinafter described to be done, and the time prescribed during which objections to said work and improvement might be made having expired, and no objection thereto having been made, and said Council hereby finding that no assessment is necessary therefor: NOW, THEREFORE, the said Council hereby orders the following work to be done in said City, to-wit: The closing of LARK STREET, between a line parallel to and distant 125.00 feet north of the north line of Montecito Way and the original center line of Hunter Street, now closed to public use, including the intersection of Arbor Drive, (formerly known as Stockton Street) with said Lark Street, and a portion of the intersection of said Hunter Street with said Lark Street lying within the above described limits; And the said portions of said streets are hereby closed. Passed and adopted by the said Council of the said City of San Diego, California, this 20th day of September, 1938, by the following vote, to-wit: YEAS-Councilmen: Wansley, Housh, Fish, Stannard, Siebert and Mayor Benbough NAYS-Councilmen: None ABSENT-Councilman: Crandall ATTEST: P.J.BENBOUGH Mayor of the City of San Diego, California J.M.ASHLEY (SEAL) City Clerk of the City of San Diego, California By CLARK M. FOOTE, JR Deputy. I HEREBY CERTIFY that the above and foregoing resolution was passed by the Council of the said City of San Diego, at the time and by the vote, above stated. J.M.ASHLEY (SEAL) City Clerk of the City of San Diego, California By CLARK M. FOOTE, JR Deputy.

RESOLUTION ORDERING WORK NO. 68236 ALLEY IN BLOCK 4, WILSHIRE PLACE

RESOLVED, By the Council of the City of San Diego, California, that the public interest and convenience require the work hereinafter described to be done, and therefore the said Council hereby orders the following work to be done and improvement to be made in said City, to-wit:

All the street work and improvement described in Resolution of Intention No. 68044, adopted by the Council on August 16, 1938, and on file in the office of the City Clerk of said City for the gradging, paving and otherwise improving of the ALLEY IN BLOCK 4, WILSHIRE PLACE, in the City of San Diego, California, within the limits and as particularly described in said Resolution of Intention.

For a particular description of the work reference is hereby made to said Resolution of Intention.

The costs and expenses of said work and improvement are to be assessed upon the district which is more particularly described in said Resolution of Intention.

The said Council determined that serial bonds extending over a period ending nine years from the second day of January next succeeding the fifteenth day of the next October following their date, bearing interest at the rate of six per cent per annum, shall be issued to represent assessment of twenty-five dollars or more for the expenses of said work and improvement, as provided by the Improvement Act of 1911, and amendments thereto.

For further particulars, reference is hereby made to said Resolution of Intention.

The City Clerk of said City is hereby directed to post conspicuously for five (5) days, on or near the Council chamber door of the said Council, in the manner and form required by law, a notice, with specifications, together with a copy of the prevailing wage adopted by Resolution No. 67982, adopted on the 2nd day of August, 1938, all of which is more particularly set forth in the Resolution of Intention, inviting sealed proposals or bids for doing the work ordered; and said Clerk is hereby directed to publish twice in the San Diego Sun a daily newspaper published and dirculated in said City, and hereby designated for that purpose by said Council a notice inviting such proposals for doing the said work, and referring to the specifications and prevailing wage schedule posted or on file.

Passed and adopted by the said Council of the said City of San Diego, California, this 20th day of September, 1938, by the following vote, to-wit: YEAS-Councilmen: Wansley, Housh, Fish, Stannard, Siebert and Mayor Benbough NAYS-Councilmen: None ABSENT-Councilman: Crandall

ATTEST: P.J.BENBOUGH Mayor of the City of San Diego, California J.M.ASHLEY (SEAL) City Clerk of the City of San Diego, California By CLARK M. FOOTE, JR Deputy. I HEREBY CERTIFY that the above and foregoing resolution was passed by the Council of the said City of San Diego, at the time and by the vote, above stated. J.M.ASHLEY (SEAL) City Clerk of the City of San Diego, California

By CLARK M. FOOTE, JR Deputy.

R E S O L U T I O N NO. 68237 RESOLUTION DIRECTING THE WORK TO BE DONE UNDER THE DIR-ECTION OF THE CITY ENGINEER - ALLEY IN BLOCK 4, WILSHIRE

PLACE.

226

WHEREAS, the Council of the City of San Diego did, on the 16th day of August, 1938, pass its Resolution of Intention No. 68044 to order certain work to be done and improvement to be made in the ALLEY IN BLOCK 4, WILSHIRE PLACE, which Resolution of Intention is hereby expressly referred to for further particulars, and said Council did thereafter on the 20th day of September, 1938, duly pass its Resolution Ordering Work No. 68236, ordering said work to be done and said improvement to be made in said Alley in Block 4, Wilshire Place, which said Resolution Ordering Work is also hereby referred to for further particulars; and

WHEREAS, said Council desires that said work be done under the direction of the City Engineer of said City; NOW, THEREFORE,

BE IT RESOLVED by the Council of the City of San Diego, as follows:

That said Council does hereby direct that the aforesaid work shall be done under the direction of the City Engineer of said City, and the materials used shall comply with said specifications and be to the satisfaction of said City Engineer, instead of the Superintendent of Streets of said City.

Passed and adopted by the said Council of the said City of San Diego, California, this 20th day of September, 1938, by the following vote, to-wit: YEAS-Councilmen: Wansley, Housh, Fish, Stannard, Siebert and Mayor Benbough

| | ATTEST: P.J.BENBOUGH Mayor of the City of San Diego, California |
|----------------|--|
| | J.M.ASHLEY |
| (SEAL) | City Clerk of the City of San Diego, California By CLARK M. FOOTE, JR |
| | Deputy. |
| | HEREBY CERTIFY that the above and foregoing resolution was passed by the Coun- id City of San Diego, at the time and by the vote, above stated. J.M.ASHLEY |
| (SEAL) | City Clerk of the City of San Diego, California By CLARK M. FOOTE, JR |
| , | Deputy. |
| | |
| • | RESOLUTION NO. 68238 |
| | RESOLUTION DIRECTING THE ASSESSMENT TO BE MADE AND |
| | SIGNED BY THE CITY ENGINEER - ALLEY IN BLOCK 4, WIL- SHIRE PLACE. |
| 1938, pass Res | EREAS, the Council of the City of San Diego, did on the 16th day of August, solution of Intention No. 68044, ordering certain work and improvements to be |
| described in s | ance of proceedings taken under the "Improvement Act of 1911" and which are said Resolution of Intention, reference to said Resolution being hereby express |
| WHI | urther particulars; and EREAS, said Council desires that the assessment hereafter to be made in the pro |
| | l be made and signed by the City Engineer; NOW, THEREFORE, IT RESOLVED by the Council of the City of San Diego, as follows: |

That the assessment hereafter to be made, covering cost and expenses of the work to be done and improvement to be made, as described in said Resolution of Intention No. 68044, shall be made and signed by the City Engineer instead of by the Superintendent of Streets of said City. Passed and adopted by the said Council of the said City of San Diego, California, this 20th day of September, 1938, by the following vote, to-wit: YEAS-Councilmen: Wansley, Housh, Fish, Stannard, Siebert and Mayor Benbough NAYS-Councilmen: None ABSENT-Councilman: Crandall ATTEST: P.J.BENBOUGH Mayor of the City of San Diego, California J.M.ASHLEY City Clerk of the City of San Diego, California (SEAL) By CLARK M. FOOTE, JR Deputy. I HEREBY CERTIFY that the above and foregoing resolution was passed by the Council of the said City of San Diego, at the time and by the vote, above stated. J.M.ASHLEY City Clerk of the City of San Diego, California (SEAL) By CLARK M. FOOTE, JR Deputy. RESOLUTION ORDERING WORK NO. 68239 DWIGHT STREET RESOLVED by the Council of the City of San Diego, California, that the public interest and convenience require the work hereinafter described to be done, and therefore the said Council hereby orders the following work to be done and improvement to be made in said City, to-wit: All the street work and improvement described in Resolution of Intention No. 68042, adopted by the Council on August 16, 1938, and on file in the office of the City Clerk of said City for the grading, paving and otherwise improving of DWIGHT STREET, in the City of San Diego, California, within the limits and as particularly described in said Resolution of Intention. For a particular description of the work reference is hereby made to said Resolution of Intention. The costs and expenses of said work and improvement are to be assessed upon the district which is more particularly described in said Resolution of Intention. The said Council determined that serial bonds extending over a period ending nine years from the second day of January next succeeding the fifteenth day of the next October following their date, bearing interest at the rate of six per cent per annum, shall be issued to represent assessments of twenty-five dollars or more for the expenses of said work and improvement, as provided by the Improvement Act of 1911, and amendments thereto. For further particulars, reference is hereby made to said Resolution of Intention The City Clerk of said City is hereby directed to post conspicuously for five (5) days, on or near the Council chamber door of the said Council, in the manner and form required by law, a notice, with specifications, together with a copy of the prevailing wage adopted by Resolution No. 67981, adopted on the 2nd day of August, 1938, all of which is more particularly set forth in the Resolution of Intention, inviting sealed proposals or bids for doing the work ordered; and said Clerk is hereby directed to publish twice in the San Diego Sun, a daily newspaper published and circulated in said City, and hereby designated for that purpose by said Council a notice inviting such proposals for doing the said work, and referring to the specifications and prevailing wage schedule posted or on file. Passed and adopted by the said Council of the said City of San Diego, California, this 20th day of September, 1938, by the following votet, to-wit: YEAS-Councilmen: Wansley, Housh, Fish, Stannard, Siebert and Mayor Benbough NAYS-Councilmen: None ABSENT-Councilman: Crandall ATTEST: P.J.BENBOUGH Mayor of the City of San Diego, California J.M.ASHLEY City Clerk of the City of San Diego, California (SEAL) By CLARK M. FOOTE, JR Deputy. I HEREBY CERTIFY that the above and foregoing resolution was passed by the Council of the said City of San Diego, at the time and by the vote, above stated. J.M.ASHLEY City Clerk of the City of San Diego, California. (SEAL) By CLARK M. FOOTE, JR Deputy.

RESOLUTION NO. 68240

RESOLUTION DIRECTING THE WORK TO BE DONE UNDER THE

DIRECTION OF THE CITY ENGINEER - DWIGHT STREET.

WHEREAS, the Council of the City of San Diego did, on the 16th day of August,1938, pass its Resolution of Intention No. 68042, to order certain work to be done and improvement to be made in DWICHT STREET, in said City, between the southerly prolongation of the east line of the Alley in Block 85, Amended Map of City Heights, and the west line of Cherokee Avenue, which Resolution of Intention is hereby expressly referred to for further particulars, and said Council did thereafter on the 20th day of September, 1938, duly pass its Resolution Ordering Work No. 68239, ordering said work to be done and said improvement to be made in said Dwight Street, which said Resolution Ordering Work is also hereby referred to for further particulars; and

WHEREAS, said Council desires that said work be done under the direction of the City Engineer of said City; NOW, THEREFORE,

BE IT RESOLVED by the Council of the City of San Diego, as follows:

That said Council does hereby direct that the aforesaid work shall be done under the direction of the City Engineer of said City, and the materials used shall comply with said specifications and be to the satisfaction of said City Engineer, instead of the Superintendent of Streets of said City.

Passed and adopted by the said Council of the said City of San Diego, California, this 20th day of September, 1938, by the following vote, to-wit: YEAS-Councilmen: Wansley, Housh, Fish, Stannard, Siebert and Mayor Benbough

NAYS-Councilmen: None

Ý

(SEAL)

ABSENT-Councilman: Crandall

ATTEST: P.J.BENBOUGH

Mayor of the City of San Diego, California

Deputy.

RESOLUTION DIRECTING THE ASSESSMENT TO BE MADE AND

SIGNED BY THE CITY ENGINEER - DWIGHT STREET. WHEREAS, the Council of the City of San Diego, did on the 16th day of August, 1938 pass Resolution of Intention No. 68042, ordering certain work and improvements to be made in pursuance of proceedings taken under the "Improvement Act of 1911" and which are described in said Resolution of Intention, reference to said Resolution being hereby expressly made for further particulars; and WHEREAS, said Council desires that the assessment hereafter to be made in the pro ceeding shall be made and signed by the City Engineer; NOW, THEREFORE BE IT RESOLVED by the Council of the City of San Diego, as follows: That the assessment hereafter to be made, covering cost and expenses of the work to be done and improvement to be made, as desscribed in said Resolution of Intention No. 68042, shall be made and signed by the City Engineer instead of by the Superintendent of Streets of said City. Passed and adopted by the said Council of the said City of San Diego, California, this 20th day of September, 1938, by the following vote, to-wit: YEAS-Councilmen: Wansley, Housh, Fish, Stannard, Siebert and Mayor Benbough NAYS-Councilmen: None ABSENT-Councilman: Crandall ATTEST: P.J.BENBOUGH Mayor of the City of San Diego, California J.M.ASHLEY (SEAL) City Clerk of the City of San Diego, California By CLARK M. FOOTE, JR Deputy. I HEREBY CERTIFY that the above and foregoing resolution was passed by the Council of the said City of San Diego, at the time and by the vote, above stated. J.M.ASHLEY City Clerk of the City of San Diego, California (SEAL) By CLARK M. FOOTE, JR Deputy. RESOLUTION ORDERING IMPROVEMENT NO. 68242 PACIFIC HIGHWAY LIGHTING DISTRICT NO. 1. RESOLVED by the Council of the City of San Diego, California, that the public interest and convenience of said City require that the following improvement be made within said City, and therefore the said Council hereby orders the said following improvement to be made, to-wit: The furnishing of electric current for the lighting of the ornamental street lights located on the following streets, in the City of San Diego, California, to-wit: PACIFIC HIGHWAY, between the northerly line of Broadway and a line parallel to and distant 25.00 feet northwesterly from the northeasterly prolongation of the northwesterly line of Barnett Avenue; SUBWAY STREET, between the northeasterly line of Pacific Highway and a line parallel to and distant 50.00 feet northeasterly from the northeasterly line of Pacific Highway. Such furnishing of electric energy shall be for a period of one year from and including November 5, 1938, to-wit, to and including November 4, 1939. All of said work shall be done strictly in accordance with the plans and specifications contained in the report of the City Engineer of said City, being document entitled, "Engineer's Report and Assessment for Pacific Highway Lighting District No. 1," filed August 12, 1938 in the office of the City Clerk of said City. AND BE IT FURTHER RESOLVED that said Council declares, and said Council does hereby declare, that on the 13th day of September, 1938, said Council did by Resolution No. 68196 confirm the proposed assessment of the total amount of the costs and expenses of said proposed improvement, heretofore made and filed with the Clerk of said Council by the City Engineer of said City, and which said proposed assessment is contained in document entitled, "Engineer's Report and Assessment for Pacific Highway Lighting District No. 1," on file in the office of said City Clerk; and adopted as a whole the report of said City Engineer, as contained in said document. AND BE IT FURTHER RESOLVED that the said assessment is hereby levied upon the respective subdivisions of land in the assessment district, more particularly described in said assessment and report, and the diagram attached thereto, and made a part thereof. That the Clerk of said City of San Diego is hereby directed to transmit to the Treasurer of the said City of San Diego, the diagram and assessment contained in said report of said City Engineer. Passed and adopted by the said Council of the said City of San Diego, California, this 20th day of September, 1938, by the following vote, to-wit: YEAS-Councilmen: Wansley, Housh, Fish, Stannard, Siebert and Mayor Benbough NAYS-Councilmen: None ABSENT-Councilman: Crandall ATTEST: P.J.BENBOUGH Mayor of the City of San Diego, California JYM.ASHLEY (SEAL) City Clerk of the City of San Diego, California By CLARK M. FOOTE, JR Deputy. I HEREBY CERTIFY that the above and foregoing resolution was passed by the Council of the said City of San Diego, at the time and by the vote above stated. J.M.ASHLEY City Clerk of the City of San Diego, California (SEAL) By CLARK M. FOOTE, JR Deputy. RESOLUTION NO. 68243 DIRECTING NOTICE INVITING SEALED EROPOSALS. ROSEVILLE LIGHTING DISTRICT NO. 1. BE IT RESOLVED by the Council of the City of San Diego, California, as follows: That the City Clerk of the City of San Diego, California, be, and he hereby is, directed to publish for two days, in the newspaper hereinafter designated, in the manner and form required by law, notice inviting sealed proposals or bids for doing all of the following work, to-wit: The furnishing of electric current for the lighting of the ornamental street lights located on the following streets in the City of San Diego, California, to-wit: VOLTAIRE STREET, between Clove Street and Plum Street; WHITTIER STREET, between Clove Street and Locust Street; XENOPHON STREET, between Clove Street and Willow Street; MONGE STREET, between Clove Street and Willow Street;

4

228

EDITH LANE, for its entire length;

PLUM STREET, between Udal Street and Yonge Street;

WILLOW STREET, between Voltaire Street and Whittier Street;

Such furnishing of electric energy shall be for a period of one year from and including October 15, 1938, to-wit, to and including October 14, 1939.

All of said work shall be done strictly in accordance with the plans and specifications contained in the report of the City Engineer of said City, being document entitled, "Engineer's Report and Assessment for Roseville Lighting District No. 1", filed August 1, 1938 in the office of the City Clerk of said City.

That the SAN DIEGO SUN, a daily newspaper, published and circulated and of general circulation in said City of San Diego, is hereby designated as the newspaper in which said notice inviting sealed proposals for doing the said work, shall be published, in the manner and form, and by the persons required by law.

Passed and adopted by the said Council of the said City of San Diego, California, this 20th day of September, 1938, by the following vote, to-wit: YEAS-Councilmen: Wansley, Housh, Fish, Stannard, Siebert and Mayor Benbough

NAYS-Councilmen: None ABSENT-Councilman: Crandall

ATTEST: P.J.BENBOUGH

Mayor of the City of San Diego, California J.M.ASHLEY

(SEAL)

City Clerk of the City of San Diego, California By CLARK M. FOOTE, JR

By CLARK M. FOOTE, JR

Deputy.

Deputy.

I HEREBY CERTIFY that the above and foregoing resolution was passed by the Council of the said City of San Diego, at the time and by the vote above stated.

J.M.ASHLEY City Clerk of the City of San Diego, California

(SEAL)

RESOLUTION OF AWARD NO. 68244 SORIA DRIVE

RESOLVED that the Council of the City of San Diego, California, having in open session on the 13th day of September, 1938, opened, examined and publicly declared all seal ed proposals or bids for the following work to be done and improvement to be made in said City, to-wit:

All the street work and improvement described in Resolution of Intention No.67896, adopted by the Council on July 19, 1938, and on file in the office of the City Clerk of said City for the grading, paving and otherwise improving of SORIA DRIVE, in the City of San Diego, California, within the limits and as particularly described in said Resolution of Intention.

For a particular description of the work reference is hereby made to said Resolution of Intention.

The costs and expenses of said work and improvement are to be assessed upon the district which is more particularly described in said Resolution of Intention.

The said Council determined that serial bonds extending over a period ending nine years from the second day of January next succeeding the fifteenth day of the next October following their date, bearing interest at the rate of six per cent. per annum, shall be issued to represent assessments of twenty-five dollars or more for the expenses of said work and improvement, as provided by the Improvement Act of 1911, and amendments thereto.

For further particulars, reference is hereby made to said Resolution of Intention. Said Council hereby rejects all of said proposals or bids, except the next herein mentioned, and hereby awards the contract for said work or improvement to the lowest, regular responsible bidder, to-wit: To DALEY CORPORATION at the prices named in its bid, for said work, on file in the office of the Clerk of said City of San Diego, to-wit:

| Excavation, per cubic yard, | \$ 0.40 |
|---|----------|
| Preparation of subgrade, per square foot, | \$ 0.015 |
| Pavement; per square foot; | \$ 0.ll |
| Sidewalk, per square foot, | \$ 0.20 |
| Curb, per lineal foot, | \$ 0.45 |
| 4" sewer laterals, installed, EACH, | \$30.00 |
| 3/4" water services, installed, EACH, | \$17.00 |

The City Clerk of said City is hereby directed to cause a notice of this award to be published twice in the San Diego Sun, a daily newspaper published and circulated in said City, and hereby designated for that purpose by said Council.

Passed and adopted by the said Council of the said City of San Diego, California, this 20th day of September, 1938, by the following vote, to-wit: YEAS-Councilmen: Wansley, Housh, Fish, Stannard, Siebert and Mayor Benbough NAYS-Councilmen: None

229

ABSENT-Councilman: Crandall ATTEST: P.J.BENBOUGH Mayor of the City of San Diego, California J.M.ASHLEY City Clerk of the City of San Diego, California (SEAL) By CLARK M. FOOTE, JR Deputy. I HEREBY CERTIFY that the above and foregoing resolution was passed by the Council of the said City of San Diego, at the time and by the vote, above stated. J.M.ASHLEY City Clerk of the City of San Diego, California (SEAL) ÷. By CLARK M. FOOTE, JR Deputy. RESOLUTION NO. 68245 DIRECTING NOTICE OF FILING OF ASSESSMENT AND OF THE TIME AND PLACE OF HEARING THEREOF. RESOLVED by the Council of the City of San Diego, California: That the City Clerk of said City be, and he is hereby, authorized and directed to give notice of the filing by the City Engineer of said City of his assessment No. 1668, made to cover the costs and expenses of the work done upon 17th Street and A Street, in said City, under Resolution of Intention No. 67449, adopted April 19th, 1938, by said Council and also of the time and the place, to be therein fixed by said Clerk, when all persons interested in said work or assessment will be heard by said Council, by posting, mailing and publishing such notice in manner and form required by law, requiring all persons interested therein and feeling aggrieved thereby, to file in writing their appeals therefrom, prior to the day fixed for said hearing. Such notice shall be published twice in the San Diego Sun, a newspaper published and circulated daily in said City and hereby designated for that purpose.

first publication of such notice shall be not less than fifteen (15) days before the time fixed for such hearing.

RESOLUTION NO. 68246

BE IT RESOLVED by the Council of the City of San Diego, as follows:

That any liability under the bond of Hans W. Jorgensen executed by the said Hans W. Jorgensen and the Metropolitan Casualty Insurance Company to The City of San Diego, dated September 6, 1937, for any acts of said Hans W. Jorgensen, in the performance of his duty as City Engineer, on and after September 6, 1938, be considered as not covered by the terms of said bond; and that from and after said date of September 6, 1938, said Metropolitan Casualty Insurance Company as surety, be released from future liability for any act committed by the said Hans W. Jorgensen subsequent to said date. Approved as to form by: J.H.MCKINNEY.

RESOLUTION NO. 68247

BE IT RESOLVED by the Council of the City of San Diego, as follows: That the City Manager of said City be, and he is hereby authorized and directed to serve upon Howard E. Betts a Notice of Cancellation and Termination of Lease between The

City of San Diego, as Lessor, and Howard E. Betts, as Lessee, which said lease was made and entered into on the 18th day of December, 1935, and is contained in Document No. 295717, on file in the office of the City Clerk of said City.

RESOLUTION NO. 68248

BE IT RESOLVED by the Council of the City of San Diego, as follows:

That the City Manager of said City be, and he is hereby authorized and directed to enter into a lease with George W. Marston, for the leasing to the City of San Diego for a term of one (1) year of Lots G, H and I, and portion of Lot J, according to Amended Map of Hinton Subdivision No. 1507, on file in the office of the County Recorder of San Diego County; and portions of Lots 3 and 4, Block 423, Old San Diego, according to Map thereof made by James Pascoe in the year 1870, filed as Miscellaneous Map No. 40 in the Office of said County Recorder, to be used by said City as a community playground and recreation center, at the following rental, to-wit: \$25.00 payable in advance on the lst day of each and every month during said term. Approved as to form by: J.H.MCKINNEY.

RESOLUTION NO. 68249

BE IT RESOLVED by the Council of the City of San Diego, as follows:

That permission be, and it is hereby granted to Foster and Kleiser Company, to erect an illuminated poster panal to the property line on University Avenue, on Lot 4, Block D, Estudillo and Capron's Addition; subject to a signed agreement to remove the sign at no expense to the City when the street is widened.

That the provisions of Setback Ordinance No. 1212, New Series, of the ordinances of the City of San Diego, California, be and they are hereby suspended, in so far as they relate to the property mentioned above.

RESOLUTION NO. 68250

BE IT RESOLVED by the Council of the City of San Diego, as follows:

That permission be, and it is hereby granted to DeWitt N. Williams, Bonita, California, to operate a boarding school for not to exceed six children, ages 2 to 7, in Zone R-2, on Lots 5 to 8, Block 5, Cleveland Heights, street address 3743 Front Street.

That a variance to the restrictions of Ordinance No. 12988, of the Ordinances of the City of San Diego, California, be and it is hereby granted, in so far as said restrictions relate to the property mentioned above.

RESOLUTION NO. 68251

BE IT RESOLVED by the Council of the City of San Diego, as follows: That the petition of John C. Ek, 4242 Cherokee Avenue, for permission to erect and operate a single family dwelling on Lot 19, Block 25, Valencia Park Unit #3, with a garage having a side yard of three feet, be and it is hereby denied.

RESOLUTION NO. 68252

BE IT RESOLVED by the Council of the City of San Diego, as follows: That permission be, and it is hereby granted to John R. Englehart, and Reba Englehart, to erect a residence and garage not closer to the property line on West Califor-

230

nia Street than one foot, on Lot 8, Block 217, Middletown.

The provisions of Setback Ordinance No. 12321, of the Ordinances of the City of San Diego, California, be and they are hereby suspended, in so far as they relate to the property mentioned above.

RESOLUTION NO. 68253

BE IT RESOLVED by the Council of the City of San Diego, as follows:

That the Council gives tentative approval for the transfer of tidelands acreage to the United States Navy in the 28th Street area, for submission on the November 8th ballot; when and if an official application is filed showing the lands to be the same as those described verbally by the Commander of the Destroyer Base.

RESOLUTION NO. 68254

BE IT RESOLVED by the Council of the City of San Diego, as follows: That the City Attorney is hereby authorized and directed to prepare the necessary papers to place the matter of Park property transfer to the United States for an addition to the Naval Hospital site, on the November 8th ballot.

RESOLUTION NO. 68255

EE IT RESOLVED by the Council of the City of San Diego, as follows: That the City Attorney is hereby authorized and directed to prepare a resolution declaring the necessity for a bond issue of \$2,000,000.00 to construct a reservoir at the San Vicente site.

BE IT RESOLVED by the Council of the City of San Diego, as follows: That the City Attorney is hereby authorized and directed to prepare the necessary papers to place the matter of a \$2,000,000.00 bond issue on the November 8th ballot; the proceeds to be used for the construction of a reservoir at the San Vicente Site.

RESOLUTION NO. 68257

BE IT RESOLVED by the Council of the City of San Diego, as follows: That the City Attorney is hereby authorized and directed to prepare a resolution declaring the necessity for a bond issue of \$250,000.00 for additions and improvements to the Water Distribution System.

RESOLUTION NO. 68258

BE IT RESOLVED by the Council of the City of San Diego, as follows: That the City Attorney is hereby authorized and directed to prepare the necessary papers to place the matter of a \$250,000.00 bond issue on the November 8th, ballot; the proceeds to be used for constructing additions and improvements to the Water Distribution System.

RESOLUTION NO. 68259

BE IT RESOLVED by the Council of the City of San Diego, as follows: That the City Attorney is hereby authorized and directed to prepare a resolution declaring the necessity for the ratification of the All American Canal contract.

RESOLUTION NO. 68260

BE IT RESOLVED by the Council of the City of San Diego, as follows: That the City Attorney is hereby authorized and directed to prepare the necessary papers to place on the November 8th ballot the matter of ratification of the All American Canal contract.

RESOLUTION NO. 68261

BE IT RESOLVED by the Council of the City of San Diego, as follows: That permission be, and it is hereby granted to L.M.Brewer, 524 Kalmia Street, to construct an addition to an apartment building in Zone C; on Lot F, Block 282, Horton's Addition, with no side yard and with no rear yard, and with a lot coverage of 57 per cent; subject to approval by the Building Inspector as to local and State requirements.

That a variance to the restrictions of Section 8a of Ordinance No. 8924, as amend ed, of the Ordinances of the City of San Diego, California, be, and it is hereby granted, in so far as said restrictions relate to the property mentioned above.

RESOLUTION NO. 68262

BE IT RESOLVED by the Council of the City of San Diego, as follows: That permission be, and it is hereby granted to B.M.Torgerson, 2145 La Jolla Avenue, to erect a 20-unit Bungalow Court not closer to the property line on Laurel Street than fifteen (15) feet on Lots 1 to 8, Block 5, Park Addition.

That the provisions of Setback Ordinance No. 12321 of the Ordinances of the City of San Diego, California, be and they are hereby suspended, in so far as they relate to the property mentioned above.

RESOLUTION NO. 68263

BE IT RESOLVED by the Council of the City of San Diego, as follows: That the Park Director is hereby authorized to execute a preferential, non-exclusive use and occupancy permit to the Veterans of Foreign Wars for the central portion and west wing of the Medical Science building, as a War Memorial and assembly hall for their organization.

This permit is authorized with the understanding that the cost of maintenance, operation and insurance shall be borne entirely by the Veterans of Foreign Wars.

I HEREBY CERTIFY that the above and foregoing is a full, true and correct copy of Resolutions Nos. 68226 to 68263 inclusive of the Resolutions of the City of San Diego, California, as passed and adopted by the Council of said City on the 20th day of September, 1938.

J.M.ASHLEY

City Clerk of the City of San Diego, California

Helen M. Willia By Deputy.

RESOLUTION NO. 68264

BE IT RESOLVED by the Council of the City of San Diego, as follows: That the City Attorney is hereby instructed to proceed to prepare the seven propositions referred to him on September 20th, 1938, for an election to be held on Tuesday January 31st, 1939.

I HEREBY CERTIFY that the above and foregoing is a full, true and correct copy of Resolution No. 68264 of the Resolutions of the City of San Diego, California, as passed and adopted by the Council of said City on the 21st day of September, 1938. J.M.ASHLEY

City Clerk of the City of San Diego, California.

Nelen M. Willia Deputy.

LA PLAYA LIGHTING DISTRICT NO. 1. BE IT RESOLVED by the Council of the ^City of San Diego, as follows:

That the proposed assessment of the total amount of the costs and expenses of the work or improvement of furnishing electric current for the lighting of the westerly side of SAN GORGONIO STREET, between the westerly prolongation of the southerly line of Block 127, La Playa and the westerly prolongation of the northerly line of Block 150, La Playa; LA CRESENTIA DRIVE, for its entire length; and SAN REMO WAY, for its entire length, in the City of San Diego, ^California, made and filed with the Clerk of said Council by the City Engineer of said City of San Diego, and which said proposed assessment is contained in the document entitled, "Engineer's Report and Assessment for La Playa Lighting District No. 1," filed in the office of said City Clerk August 26, 1938, be, and the same is hereby confirmed.

BE IT FURTHER RESOLVED, that the report of said City Engineer, heretofore made and filed with the Clerk of said Council, being contained in said document hereinabove referred to, be, and the same is hereby adopted as a whole.

R E S O L U T I O N NO. 68266 LOGAN AVENUE LIGHTING DISTRICT NO. 1.

BE IT RESOLVED by the Council of the City of San Diego, as follows:

That the proposed assessment of the total amount of the costs and expenses of the work or improvement of furnishing electric current for the lighting of LOGAN AVENUE, between the northwesterly line of Evans Street and the easterly line of 26th Street; and 26TH STREET, between the westerly prolongation of the southerly line of Marcy Avenue and the northerly line of National Avenue, in the City of San Diego, California, made and filed with the Clerk of said Council by the City Engineer of said City of San Diego, and which said proposed ass essment is contained in the document entitled, "Engineer's Report and Assessment for Logan Avenue Lighting District No. 1," filed in the office of said City Clerk August 22, 1938, be, and the same is hereby confirmed.

BE IT FURTHER RESOLVED, that the report of said City Engineer, heretofore made and filed with the Clerk of said Council, being contained in said document hereinabove referred to, be, and the same is hereby adopted as a whole.

RESOLUTION NO. 68267

RELATING TO PROPOSED ASSESSMENT FOR IMPROVEMENTS IN PORTION OF PACIFIC HIGHWAY.

BE IT RESOLVED by the Council of the City of San Diego, California, that it contemplates the passage of a resolution of intention to make certain improvements for which an assessment will be levied, and that it is **hereby** determined as follows:

1. That the proposed improvement consists of constructing sidewalks and curbs, and grading for such construction, on PACIFIC HIGHWAY, between the southeasterly line of Harasthy Street and the westerly prolongation of the center line of B Street, now closed, in the City of San Diego, California.

2. That the lands fronting on the proposed improvement to be assessed to pay the costs and expenses of said contemplated improvement are shown upon that certain plat on file in the office of the City Clerk of said City under Document No. 309851. Reference is hereby made to said plat for a particular description of the lands fronting on the proposed improvement.

3. That said proposed improvement and said proposed assessment is to be done and made under the provisions of that certain act of the legislature of California commonly known and designated as the "Improvement Act of 1911" (Statutes of 1911, p. 730), and amendments thereto.

4. That, after considering the preliminary report of the City Engineer thereon and having determined thetabove matters, the initial **view** of this Council is that the said contemplated improvement is one in which the probable assessments will not exceed the limitations set up by the "Special Assessment, Investigation, Limitation and Majority Protest Act of 1931."

BE IT FURTHER RESOLVED that the City Clerk of said City of San Diego be, and he is hereby authorized and directed to mail, prepaid, post cards, each with an addressed reply post card attached thereto, with the return postage thereon guaranteed, giving notice of said contemplated action, by addressing and mailing said cards to each person to whom land in the proposed assessment district is assessed on the last equalized County Assessment Roll, at his address as shown upon such roll, and to any person, whether owner in fee or having a lien upon, or legal or equitable interest in any land within said proposed district, who has filed his name and address and the designation of the land in which he is interested with the said City Clerk. Said return post card as sent out shall be addressed to the City Clerk of San Diego; said Clerk shall file his affidavit of mailing such notices and must in clude therein a list of the names and addresses to whom such notices were sent, all in manner and form as provided by law.

Passed and adopted by the said Council of the said City of San Diego, California,

this 27th day of September, 1938, by the following vote, to-wit: YEAS-Councilmen: Housh, Fish, Siebert and Mayor Benbough NAYS-Councilmen: None ABSENT-Councilmen: Crandall, Wansley and Stannard ATTEST: P.J.BENBOUGH Mayor of the City of San Diego, California J.M.ASHLEY (SEAL) City Clerk of the City of San Diego, California By CLARK M. FOOTE, JR Deputy. I HEREBY CERTIFY that the above and foregoing resolution was passed by the Council of the said City of San Diego, at the time and by the vote, above stated. J.M.ASHLEY City Clerk of the City of San Diego, California (SEAL) By CLARK M. FOOTE, JR Deputy.

RESOLUTION NO. 68268

DIRECTING NOTICE INVITING SEALED PROPOSALS. PACIFIC HIGHWAY LIGHTING DISTRICT NO. 1.

BE IT RESOLVED by the Council of the City of San Diego, California, as follows: That the City Clerk of the City of San Diego, California, be, and he hereby is, directed to publish for two days, in the newspaper hereinafter designated, in the manner and form required by law, notice inviting sealed proposals or bids for doing all of the following work, to-wit:

The furnishing of electric current for the lighting of the ornamental street lights located on the following streets, in the City of San Diego, California, to-wit:

PACIFIC HIGHWAY, between the northerly line of Broadway and a line parallel to and distant 25.00 feet northwesterly from the northeasterly prolongation of the northwester ly line of Barnett Avenue: SUBWAY STREET, between the northeasterly line of Pacific Highway and a line parallel to and distant 50.00 feet northeasterly from the northeasterly line of Pacific Highway. Such furnishing of electric energy shall be for a period of one year from and including November 5, 1938, to-wit, to and including November 4, 1939, All of said work shall be done strictly in accordance with the plans and specifications contained in the report of the City Engineer of said City, being document entitled, "Engineer's Report and Assessment for Pacific Highway Lighting District No. 1," filed August 12, 1938, in the office of the City Clerk of said City. That The SAN DIEGO SUN, a daily newspaper, published and circulated and of general circulation in said City of San Diego, is hereby designated as the newspaper in which said notice inviting sealed proposals for doing the said work, shall be published, in the manner and form, and by the persons required by law. Passed and adopted by the said Council of the said City of San Diego, California, this 27th day of September, 1938, by the following vote, to-wit: YEAS-Councilmen: Wansley, Housh, Fish, Siebert and Mayor Benbough NAYS-Councilmen: None ABSENT-Councilmen: Crandall and Stannard ATTEST: P.J.BENBOUGH Mayor of the City of San Diego, California J.M.ASHLEY (SEAL) City Clerk of the City of San Diego, California By CLARK M. FOOTE, JR Deputy. I HEREBY CERTIFY that the above and foregoing resolution was passed by the Council of the said City of San Diego, at the time and by the vote above stated. J.M.ASHLEY (SEAL) City Clerk of the City of San Diego, California By CLARK M. FOOTE, JR Deputy. RESOLUTION OF INTENTION NO. 68269 LA JOLLA LIGHTING DISTRICT NUMBER ONE. RESOLVED, that it is the intention of the Council of the City of San Diego, California, pursuant to the provisions of the "Lighting District Ordinance of 1938", to order the following work to be done and improvement to be made, in said City, to-wit: The furnishing of electric current for the lighting of the ornamental street lights located on the following streets, in the City of San Diego, California, to-wit: LA JOLLA BOULEVARD between the westerly production of the southerly line of Genter Street and the southeasterly line of Prospect Street; PROSPECT STREET between La Jolla Boulevard and Cave Street; PROSPECT PLACE between Cave Street and Blue Bird Lane; GIRARD AVENUE between Silverado Street and Prospect Street; HERSCHEL AVENUE between Silverado Street and Prospect Street; and WALL STREET between Girard Avenue and Ivanhoe Avenue. Such furnishing of electric current shall be for the period of one year from and including January 1, 1939, to-wit, to and including December 31, 1939. Said work of improvement shall be done in all respects according to at the places shown by, and of the materials provided for, in the plans and specifications therefor to be hereafter prepared by the City Engineer of said City, and furnished to this Council, as hereinafter set forth. That the exterior boundaries of the district in said City of San Diego to be bene fited by said improvement, and to be assessed to pay the costs and expenses thereof, and to be known as the assessment district, are hereby specified as follows, to-wit: Beginning at the southeasterly corner of Lot 20, Block 10, First Addition to South La Jolla; thence westerly along the southerly line of said Lot 20 to the southwesterly corner thereof; thence northerly along the westerly lines of Lots 20 and 24, Block 10, First 2000 Addition to South La Jolla to the northwesterly corner of said Lot 24; thence northerly in a direct line to the southwesterly corner of Lot 17, Block 8, La Jolla Beach; thence northerly along a line parallel to and distant 100 feet westerly from the westerly line of La Jolla Boulevard to the northwesterly corner of Lot 24, Block 8, La Jolla Beach; thence easterly along the northerly line of said Lot 24, to the southwesterly corner of Lot 1, Block 8, La Jolla Beach; thence northerly along the westerly line of said Lot 1 to the northwesterly corner thereof; thence northeasterly in a direct line to the southwesterly corner of Block A, F.T.Scripps Addition; thence northerly along the westerly line of said

233

La Jolla Park to a point distant 140 feet westerly from the westerly line of La Jolla Boule vard; thence northerly along a line parallel to and distant 140 feet westerly from the west erly line of La Jolla Boulevard to the southerly line of Pearl Street; thence northwesterly in a direct line to the southwesterly corner of Lot 8, Block 14, La Jolla Park; thence nort#erly along the westerly line of said Lot 8 to the northwesterly corner thereof; thence east erly along the northerly line of said Lot 8 to the southwesterly corner of Lot 7, Block 14, La Jolla Park; thence northerly along the westerly line of said Lot 7 and its northerly prolongation to the southeasterly line of Ravina Street; thence northerly in a direct line to the intersection of the northwesterly line of La Jolla Boulevard with the southeasterly prolongation of the southwesterly line of Lot 17, Block 15, La Jolla Park; thence northwesterly in a direct line to the most westerly corner of said Lot 17; thence northeasterly along the northwesterly lines of Lots 17, 18, 19 and 20, Block 15, La Jolla Park to the most northerly corner of said Lot 20; thence northwesterly along the southwesterly line of Lot 1, Block 15, La Jolla Park; to the most westerly corner thereof; thence northeasterly along the northwest erly line of said Lot 1 to the most northerly corner thereof; thence northwesterly in a dir ect line to the most westerly corner of Lot 27, Block 17, La Jolla Park; thence northeasterly along the northwesterly lines of Lots 27 to 49, inclusive, Block 17, La Jolla Park to the most northerly corner of said Lot 49; thence southeasterly along the northeasterly line of said Lot 49 to the southwesterly line of $C_{\rm u}v$ ier Street; thence northeasterly in a direct line to the most southerly corner of Lot 12, Block 35, La Jolla Park; thence northwesterly along the northeasterly line of Cuvier Street to the southeasterly line of Coast Boulevard; thence northeasterly along the southeasterly line of Coast Boulevard to an intersection with the northwesterly prolongation of the northeasterly line of Lot 4, Block 35; La Jolla Park; thence southeasterly in a direct line to the most westerly corner of Lot 13, Block 35, La Jolla Park; thence northeasterly along the northwesterly lines of Lots 13, 14 and 15, Block 35, La Jolla Park, to the most northerly corner of said Lot 15; thence easterly in a direct line to the most westerly corner of Lot 16, Block 55, La Jolla Park; thence northeasterly in a direct line to the most northerly corner of Lot 25, Block 55, La Jolla Park; thence north westerly along the southwesterly line of Lot 26, Block 55, La Jolla Park to the most wester ly corner thereof; thence northeasterly along the northwesterly lines of Lots 26 to 31, in-

Block A, to the northwesterly corner thereof; thence westerly along the southerly line of

clusive, Block 55, La Jolla Park to the most northerly corner of said Lot 31; thence northeasterly in a direct line to the southwesterly corner of Lot 5, The Terrace Subdivision; thence northwesterly along the southwesterly line of said Lot 5, to the most westerly corner thereof; thence northeasterly along the southeasterly line of the alley in the Terrace Subdivision and its northeasterly prolongation, to the southwesterly line of Ocean Street; thence northeasterly in a direct line to a point on the northeasterly line of Ocean Street distant 100 feet southeasterly from the southeasterly line of Coast Boulevard South; thence northeasterly in a direct line to the most northerly corner of Lot 31. The Park Subdivision thence easterly in a direct line to the point of intersection of the easterly line of Girar Avenue with a line parallel to and distant 50 feet northerly from the northerly line of Prospect Street; thence easterly along said parallel line to the northwesterly line of Cave Street; thence southeasterly in a direct line to the most northerly corner of Lot 1, Block 48, La Jolla Park; thence southeasterly along the northeasterly lines of Lots 1 to 14, inclusive, Block 48, La Jolla Park to the most easterly corner of said Lot 14; thence southeasterly in a direct line to the most northerly corner of Lot 9, Block 46, La Jolla Park; thence southeasterly along the northeasterly lines of Lots 9 and 10, Block 46, La Jolla Park to the most easterly corner of said Lot 10; thence southeasterly in a direct line to the most northerly corner of Lot 14, Block 45, La Jolla Park; thence southeasterly along the northeasterly line of said Lot 14 to the most easterly corner thereof; thence southwesterly along the northwesterly line of Blue Bird Lane to the most southerly corner of Lot 1, Block 44, La Jolla Park; thence northwesterly along the southwesterly line of said Lot 1 to the most westerly corner thereof; thence northwesterly in a direct line to the most southerly corner of Lot 17, Block 47, La Jolla Park; thence northwesterly along the southwesterly lines of Lots 17 and 1, Block 47, La Jolla Park to the most westerly corner of said Lot 1; thence southwesterly in a direct line to the most southerly corner of Lot 9, Block 49, La Jolla Park; thence northwesterly along the southwesterly lines of Lots 9 to 16, inclusive, Block 49, La Jolla Park to the most westerly corner of said Lot 16; thence southwesterly along the southeasterly line of Lot 1, Block 49, La Jolla Park to the most southerly corner of said Lot 1; thence westerly in a direct line to the southeasterly corner of Lot 25, Block 51, La Jolla Park; thence southwesterly along the southeasterly line of said Lot 25, to the most southerly corner thereof; thence northwesterly along the southwesterly line of said Lot 25, to the most westerly corner thereof; thence northwesterly in a direct line to the most southerly corner of Lot 19, Block 52, La Jolla Park; thence northerly along the westerly line of said Lot 19, and its northerly prolongation to the northerly line of the alley in said Block 52; thence westerly along the northerly line of said alley to the easterly line of Ivanhoe Avenue; thence northwesterly in a direct line to the southeasterly corner of Lot 36, Block 53, La Jolla Park; thence westerly along the southerly line of said Lot 36 to the southwesterly corner thereof; thence southerly along the easterly line of the alley in said Block 53 to a point distant 25 feet northerly from the northerly line of Wall Street; thence easterly along a line parallel to and distant 25 feet northerly from the northerly line of Wall Street to the westerly line of Ivanhoe Avenue; thence southerly flong the westerly line of Ivanhoe Avenue to a point distant 25 feet southerly from the southerly line of Wall Street; thence westerly along a line parallel to and distant 25 feet southerly from the southerly line of Wall Street to a point distant 140 feet easterly from the easterly line of Herschel Avenue; thence southerly along a line parallel to and distant 140 feet easterly from the easterly line of Herschel Avenue to the northerly line of Silverado Street; thence westerly along the northerly line of Silverado Street to a point distant 140 feet westerly from the westerly line of Girard Avenue; thence northerly along a linee parallel to and distant 140 feet westerly from the westerly line of Girard Avenue to a point distant 75 feet southerly from the southeasterly line of Prospect Street; thence westerly in a direct line to the southwesterly corner of Lot 1, Block 38, La Jolla Park; thence southwesterly in a direct line to the southeasterly corner of Lot 28, Block 37, La Jolla Park; thence westerly along the southerly line of said Lot 28, to the southwesterly corner thereof; thence southerly in a direct line to the southeasterly corner of Lot 3, Block 37, La Jolla Park; thence westerly along the southerly line of said Lot 3, to the southwesterly corner thereof; thence souther ly in a direct line to the point of intersection of the westerly line of Eads Avenue with the northerly line of Silverado Street; thence westerly along the northerly line of Silverado Street to the easterly line of Draper Avenue; thence southerly in a direct line to the south easterly corner of Lot 19, Block 33, La Jolla Park; thence westerly along the southerly line of said Lot 19, and its westerly prolongation to the center line of the closed alley in said Block 33; thence southerly along said center line to an intersection with the easterly prolongation of the southerly line of Lot 2, Block 33, La Jolla Park; thence westerly in a direct line to the southwesterly corner of said Lot 2; thence southerly in a direct line to the southeasterly corner of Lot 23, Block 18, La Jolla Park; thence westerly along the southerly line of said Lot 23 to the southwesterly corner thereof; thence southerly along the easterly lines of Lots 1 to 7, inclusive, Block 18, La Jolla Park and along the southerly prolongation of the easterly line of said Lot 7 to the original center line of Ravina Street; thence southwesterly along the original center line of Ravina Street to an intersection with the northerly prolongation of the easterly line of Lot 1, Block 13, La Jolla Park; thence southerly along the northerly prolongation of the easterly line of Lot 1, and along the easterly lines of Lots 1, 2 and 3, Block 13, La Jolla Park, and along a line parallel to and distant 140 feet easterly from the easterly line of La Jolla Boulevard to the southerly line of La Jolla

234

Park; thence westerly along the southerly line of La Jolla Park to the northeasterly corner of Lot 1, Block 1, F.T.Scripps Addition; thence southerly along the easterly line of said Lot 1, to the southeasterly corner thereof; thence southerly along the easterly line of said northeasterly corner of Lot 1, Block 2, F.T.Scripps Addition; thence southerly along the easterly line of said Lot 1 and its southerly prolongation to the northerly line of Genter Street; thence westerly along the northerly line of Genter Street and its westerly prolonga tion to the point or place of beginning; excepting therefrom all public streets, roads, alleys, avenues and highways.

Said Council does hereby order that the entire amount of the costs and expenses of said improvement shall be assessed upon the district above described.

That the proposed improvement is hereby referred to the City Engineer of said City, and said City Engineer is hereby directed to make and file, with the Clerk of said Council, a report, in writing, presenting the following: 1. Plans and specifications for the work required in order to make said improvements;

2. An estimate of the cost of said improvement and of the incidental expenses in connection therewith;

3. A diagram showing the district referred to, and also the boundaries and dimensions of the respective subdivisions of the land within said district, each of which subdivisions shall be given a separate number in red ink upon said diagram.

4. A proposed assessment of the total amount of the costs and expenses of the proposed improvement upon the several subdivisions of land in said district in proportion to the estimated benefits to be received by such subdivisions, respectively, from said improve ment. Said assessment shall refer to such subdivisions upon said diagram by the respective red ink numbers thereof, and shall show the names of the owners, if known, otherwise desig-nating them as unknown. No mistake in the name of the owner of any parcel of land shall af fect the walidity of the assessment thereon.

2355. BE IT FURTHER RESOLVED, that this Council by virtue of authority vested in it by provisions of "Lighting District Ordinance of 1938" does hereby determine to exercise the right, to the exclusion of all other bidders, to acquire in the name of the City of San Diego, California, at the sale for any delinquency arising from the non-payment of any assessment which shall be made and levied in these proceedings, any lien which shall accrue or any property which is required to be sold, under the provisions of said ordinance appertaining to said proceedings, for the non-payment of any such assessment or any delinquency incurred by the non-payment thereof. 6. That the Auditor and Comptroller of the City of San Diego, California, be, and he is hereby designated for the purpose and is hereby directed to attend at any sale of pro perty to be made for any delinquency of any assessment to be made and levied in this proceeding and at such sale he is hereby empowered to bid in and acquire, in the name of the City of San Diego, California, to the exclusion of other bidders, all liens and delinquent property at such delinquent sales. This proceeding shall be designated as La Jolla Lighting District Number One. Passed and adopted by the said Council of the said City of San Diego, California, this 27th day of September, 1938, by the following vote, to-wit: YEAS-Councilmen: Wansley, Housh, Fish, Siebert and Mayor Benbough NAYS-Councilmen: None ABSENT-Councilmen: Crandall and Stannard ATTEST: P.J.BENBOUGH Mayor of the City of San Diego, California J.M.ASHLEY City Clerk of the City of San Diego, California (SEAL) . By CLARK M. FOOTE, JR Deputy. I HEREBY CERTIFY that the above and foregoing resolution was passed by the Council of the said City of San Diego, at the time and by the vote, above stated. J.M.ASHLEY City Clerk of the City of San Diego, California (SEAL) By CLARK M. FOOTE, JR Deputy. RESILUTION NO. 68270 WHEREAS, the City of San Diego has requested the United States of America to transfer to said City the title to a strip of land fronting on Rosecrans Street, along the entire length of the United States Naval Training Station; and WHEREAS, portions of the above mentioned strip of land have been improved by the construction of cement concrete curbs, sidewalks and gutters; and WHEREAS, the Navy Department has concurred in the recommendation of the Commandant of the Eleventh Naval District that such transfer be made to The City of San Diego, provided The City of San Diego will agree to keep said curbs, sidewalks and gutters in good condition and repair at all times; NOW, THEREFORE, BE IT RESOLVED by the Council of the City of San Diego, as follows: That the City of San Diego hereby agrees, if the title to the above mentioned strip of land fronting on Rosecrans Street, along the entire length of the United States Naval Training Station, is vested in said City for street purposes, that The City of San Diego will keep the existing curbs, sidewalks and gutters in good condition and repair at all times. BE IT FURTHER RESOLVED that the City Clerk of said City be, and he is hereby authorized and directed to forward a certified copy of this resolution to the Commandant of the Eleventh Naval District, San Diego, California. Presented by: R.W.FLACK Approved as to form by: H.B.DANIEL Passed and adopted by the said Council of the said City of San Diego, California, this 27th day of September, 1938, by the following vote, to-wit: YEAS-Councilmen: Wansley, Housh, Fish, Stannard, Siebert and Mayor Benbough NAYS-Councilmen: None ABSENT-Councilman: Crandall ATTEST: P.J.BENBOUGH Mayor of the City of San Diego, California. J.M.ASHLEY City Clerk of the City of San Diego, California (SEAL) By CLARK M. FOOTE, JR . . Deputy. I HEREBY CERTIFY that the above and foregoing resolution was passed by the Council of the said City of San Diego, at the time and by the vote, above stated. J.M.ASHLEY (SEAL) City Clerk of the City of San Diego, California By CLARK M. FOOTE, JR

Deputy.

RESOLUTION NO. 68271

BE IT RESOLVED by the Council of the City of San Diego, as follows: That the quitclaim deed of W.H.Nichols and Geneva M. Nichols, executed in favor of the City of San Diego, bearing date September 15, 1932, quitclaiming unto said City an easement and right of way for street purposes through, along and across a portion of the south 25 acres of the southwest quarter of the northeast quarter of Section 33, Twp. 16, South, Range 2 West, S.B.B.M., he, and the same is hereby accepted on the conditions therein expressed; and the lands therein quitclaimed are hereby set aside and dedicated to the public use as and for a public street and the same are hereby named HOME AVENUE; And the 'ity Clerk of said City is hereby authorized and directed to file the said deed of record in the office of the County Recorder of San Diego County, California,

together with a certified copy of this resolution.

RESOLUTION NO. 68272

BE IT RESOLVED by the Council of the City of San Diego, as follows:

That the deed of W.H.Nichols and Geneva M. Nichols, executed in favor of the City of San Diego, bearing date September 1, 1932, conveying to said City an easement and right of way for street purposes through, along and across a portion of Lots 23 and 24, 29, 30, 31, 32, 33, 34, 35, 36, 37, 38 and 39, in Block 7, and a portion of Lots 2, 3, 4, 5, 6, 7, 8, 9 and 10, in Block 8, all in Swan's Addition, according to Map thereof No. 947, filed in the office of the County Recorder of San Diego County, California, be, and the same is hereby accepted on the conditions therein expressed; and the lands therein conveyed are hereby set aside and dedicated to the public use as and for a public street and the same are hereby named HOME AVENUE;

And the City Clerk of said City is hereby authorized and directed to file the said deed of record in the office of the County Recorder of San Diego County, California, together with a certified copy of this resolution.

RESOLUTION NO. 68273

BE IT RESOLVED by the Council of the City of San Diego, as follows:

That the quitclaim deed of the Union Trust Company of San Diego, executed in favor of the City of San Diego, bearing date September 17, 1932, quitclaiming unto said City an easement and right of way for street purposes through, along and across a portion of Acreage Lots 25, 24, 29 and 30, Wadsworth's Olive Grove, according to Map thereof No. 482, filed in the office of the County Recorder of San Diego County, California, be, and the same is hereby accepted on the conditions therein expressed; and the lands therein quitclaimed are hereby set aside and dedicated to the public use as and for a public street and the same are hereby named HOME AVENUE;

And the City Clerk of said City is hereby authorized and directed to file the said deed of record in the office of the County Recorder of San Diego County, California, togeth er with a certified copy of this resolution.

RESOLUTION NO. 68274

BE IT RESOLVED by the Council of the City of San Diego, as follows:

That the deed of Clara Sturges Johnson, executed in favor of the City of San Diego, bearing date August 24, 1938, conveying to said City an easement and right of way for sewer purposes through, along and across a portion of the east one-half of Lark Street, between the westerly prolongation of the original center line of Stockton Street, closed to public use by Resolution No. 17813 of the Common Council of said City, and the westerly prolonga-tion of the north line of Lot 10, Block 19, Arnold and Choate's Pueblo Lot "B" Addition, according to the Map thereof No. 334 on file in the office of the County Recorder of said San Diego County, lying contiguous to Lots 10, 11 and 12, Block 19 of said Arnold and Choate's Pueblo Lot "B" Addition and the north one-half of said Stockton Street, now closed to public use; a portion of the west one-half of said Lark Street lying contiguous to Lots 15 and 16, Block 20 of said Arnold and Choate's Pueblo Lot "B" Addition; and a portion of the west one half of said Lark Street lying contiguous to Lot 24, Block 21 of said Arnold and Choate's Pueblo Lot "B" Addition and the south one-half of Arbor Drive (formerly known as Stockton Street) closed to public use by Resolution No. 27347 of the Common Council of said City, be, and the same is hereby accepted on the conditions therein expressed;

And the City Clerk of said City is hereby authorized and directed to file the said deed of record in the office of the County Recorder of San Diego County, California, together with a certified copy of this resolution.

RESOLUTION NO. 68275

BE IT RESOLVED by the Council of the City of San Diego, as follows:

That the deed of Virginia M. Manley, executed in favor of the City of San Diego, bearing date August 4, 1938, conveying to said City an easement and right of way for sewer purposes through, along and across a portion of the east one-half of Lark Street, between the westerly prolongation of the original center line of Stockton Street closed to public use by Resolution No. 17813 of the Common Council of said City, which lies northerly of and contiguous to Lot 1, Block 22, Arnold and Choate's Pueblo Lot "B" Addition according to the map thereof No. 334 on file in the office of the County Recorder of San Diego County; and the westerly prolongation of the south line of said Stockton Street, now closed to public use, be, and the same is hereby accepted on the conditions therein expressed;

And the City Clerk of said City is hereby authorized and directed to file the said deed of record in the office of the County Recorder of San Diego County, California, together with a certified copy of this resolution.

RESOLUTION NO. 68276 BE IT RESOLVED by the Council of the City of San Diego, as follows:

That the subordination agreement between American Investors Inc., Ltd. and The City of San Diego, bearing date March 8, 1937, wherein said American Investors Inc., Ltd., subordinates all its right, title, interest and lien under that certain deed of trust dated January 23, 1935, made by Marshall F. Cobleigh and Elizabeth Cobleigh in favor of the Fredericka Home for the Aged, recorded February 27, 1935, in Book 388, page 48, et seq., official records of the County Recorder of San Diego County, California, to the right of way and easement heretofore granted for sewer purposes by said Marshall F. Cobleigh and Elizabeth Cobleigh, through, along and across -

A portion of Lot 9, Block 232, University Heights, according to Amended Map thereof made by G.A.d'Hemecourt, filed in Lis Pendens Book 8, at page 36 et seq., in the office of said County Recorder; also, a portion of the west 10 feet of Albert Street as shown on Map No. 526 filed in the office of said County Recorder, closed to public use by Resolution No. 33812 of the Common Council of said City lying contiguous to and adjoining said Lot 9, and a portion of the west half of Albert Street as now located and established, between the north line of Myrtle Avenue as now located and established and the easterly prolongation of the south line of the Alley in said Block 232, be, and the same is hereby accepted on the conditions therein expressed;

And the City Clerk of said City is hereby authorized and directed to file the said subordination agreement of record in the office of the County Recorder of San Diego County, California, together with a certified copy of this resolution.

RESOLUTION NO. 68277

BE IT RESOLVED by the Council of the City of San Diego, as follows:

That the deed of M.F.Cobleigh and Elizabeth Cobleigh, executed in favor of the City of San Diego, bearing date March 6, 1937, conveying to said City an easement and right of way for sewer purposes through, along and across a portion of Lot 9, Block 232, Univer-sity Heights, according to Amended Map of University Heights made by G.A. d'Hemecourt; also a portion of the west 10 feet of Albert Street, as shown on Map No. 526, of University Heights, filed in the office of the County Recorder of San Diego County, closed to public use by Resolution No. 33812 of the Common Council of said City Lying contiguous to and adjoining said Lot 9 and a portion of the west half of Albert Street as now located and established, between the north line of Myrtle Avenue as now located and established and the easterly prolongation of the south line of the alley in said Block 232, be, and the said deed is hereby accepted on the conditions therein expressed;

And the City Clerk of said City is hereby authorized and directed to file the said deed of record in the office of the County Recorder of San Diego County, California, together with a certified copy of this resolution.

BE IT RESOLVED by the Council of the City of San Diego, as follows: That the deed of Alfred B. Thorsen and Elizabeth E. Thorsen, executed in favor of The City of San Diego, bearing date March 6, 1937, conveying to said City an easement and right of way for sewer purposes through, along and across a portion of the east half of Albert Street as now located and established, between the north line of Myrtle Avenue and the easterly prolongation of the south line of the alley in Block 232, University Heights, according to Amended Map of University Heights made by G.A. d'Hemecourt, filed in the office of the County Recorder in Lis Pendens Book 8, at page 36, et seq.; also, a portion of the east 10.00 feet of Albert Street as shown on map of T.J.Higgins' Addition, No. 242, filed in the office of said County Recorder, closed to public use by Resolution No. 33812 of the Common Council of said City, lying contiguous to and adjoining Lot 1, Block 9, said T.J.Higgins' Addition, and a portion of Lot 4, Block 9, said T.J.Higgins' Addition, together with a portion of the north 10 feet of Myrtle Avenue closed to public use by Resolution No. 22979 of the Common Council, adjoining and contiguous to said Lot 4 and Lot 3, said Block 9, be, and the same is hereby accepted on the conditions therein expressed; and the City Clerk of said City is hereby authorized and directed to file the said deed of record in the office of the County Recorder of San Diego County, California, together with a certi fied copy of this resolution.

RESCLUTION NO. 68279

BE IT RESOLVED by the Council of the City of San Diego, as follows: That the City Attorney is hereby authorized and directed to draft an ordinance establishing a fifteen-minute parking zone on the west side of Front Street, between Broadway and the alley south of the County Jail.

RESOLUTION NO. 68280

BE IT RESOLVED by the Council of the City of San Diego, as follows: That any liability under the bond of Mark M. Saunders executed by the said Mark

M. Saunders and the Glens Falls Indemnity Company to the City of San Diego, dated August 25, 1937, for any acts of said Mark M. Saunders in the performance of his duty as Assistant Cashier, Treasurer's Department, on and after September 29, 1938, be considered as not covered by the terms of said bond; and that from and after said date of September 29, 1938, said Glens Falls Indemnity Company as surety, be released from future liability for any act committed by the said Mark M. Saunders subsequent to said date. Approved as to form by: J.H.MCKINNEY

RESOLUTION NO. 68281

BE IT RESOLVED by the Council of the City of San Diego, as follows: That the City Manager be, and he is hereby authorized and empowered to enter into an agreement with the firm of Quinton, Code & Hill - Leeda and Barnard, providing for their services as Consulting Engineers for a review and report on designs and specifications for San Vicente Dam, as furnished by the Hydraulic Engineer of the City, in accordance with the terms and conditions of the form of contract hereto attached. Approved as to form by: D.L.AULT

CONTRACT

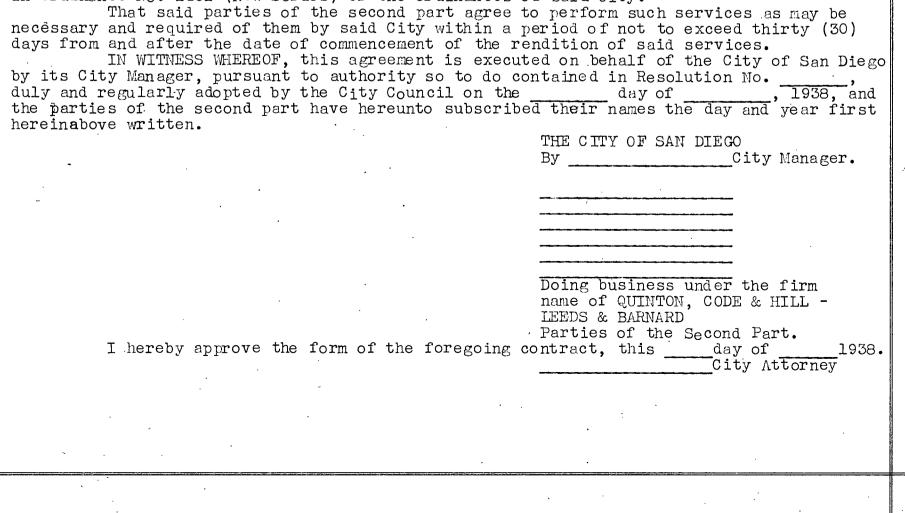
THIS AGREEMENT, made and entered into this <u>day of</u>, 1938, by and between THE CITY OF SAN DIEGO, acting by and through its City Manager, pursuant to Resolution No. _____, adopted by the Council of the City of San Diego on the <u>day of</u> 1938, party of the first part, hereinafter designated as the City, and JOHN HENRY QUINTON, WILLIAM HENRY CODE, LOUIS C. HILL, RAYMOND A. HILL, CHARLES T. LEEDS and ARCHER F. BARNARD, doing business under the firm name of QUINTON, CODE & HILL - LEEDS & BARNARD, parties of the second part, WITNESSETH:

THAT WHEREAS, the said City is desirous of securing the services of the parties of the second part as Consulting Engineers to review and report on the designs and specifications for the San Vicente Dam on the San Diego River; and

WHEREAS, the said parties of the second part are ready and willing to render such services as required of them for and in consideration of the compensation hereinafter provided for;

NOW, THEREFORE, in consideration of the premises and of the matters and things hereinafter recited, The City of San Diego does hereby employ the said parties of the second part as Consulting Engineers to review and report on the designs and specifications for the San Vicente Dam on the San Diego River furnished to them by the Hydraulic Engineer of said City, for and in consideration of the sum of one hundred dollars (\$100.00) per day and expenses; the total of said daily pay and expenses not to exceed the sum of one thousand dollars (\$1000.00); said sums and expenses to be paid out and from those certain moneys appropriated out of the Acquisition and Investigation Water Bond Fund of said City, as provided in Ordinance No. 1451 (New Series) of the ordinances of said City.

237



BE IT RESOLVED by the Council of the City of San Diego, as follows:

That the City Manager be, and he is hereby authorized and empowered to enter into an agreement with Dr. J.P.Buwalda providing for his services as a Consulting Geologist to examine and report on the foundation of the proposed San Vicente Dam on the San Diego River, in accordance with the terms and conditions of the form of contract hereto attached. Approved as to form by: D.L.AULT

CONTRACT

THIS AGREEMENT, made and entered into this ______ day of &_____, 1938, by and between THE CITY OF SAN DIEGO, acting by and through its City Manager, pursuant to Resolution No.______, adopted by the Council of the City of San Diego on the ______ day of ______,1938, party of the first part, hereinafter designated as the City, and DR. J.P.BUWALDA, party of the second part, WITNESSETH:

THAT WHEREAS, the said City is desirous of securing the services of Dr. Buwalda as a Consulting Geologist to examine and report on the foundation of the proposed San Vicente Dam on the San Diego River, in accordance with the designs and specifications furnished him by the Hydraulic Engineer of the City of San Diego; and

WHEREAS, the said Dr. Buwalda is ready and willing to render such services as required of him for and in consideration of the compensation hereinafter provided for;

NOW, THEREFOR, in consideration of the premises and of the matters and things hereinafter recited, The City of San Diego does hereby employ the said Dr. J.P.Buwalda as Consulting Geologist, to examine and report on the foundation of the proposed San Vicente Dam, in accordance with the designs and specifications furnished him from time to time by the Hydraulic Engineer of said City, for and in consideration of the sum of fifty dollars (\$50.00) per day and expenses; the total of said daily pay and expenses not to exceed the sum of five hundred dollars (\$500.00); said sums and expenses to be paid out and from those certainmoneys appropriated out of the Acquisition and Investigation Water Bond Fund of said City, as provided in Ordinance No. 1451 (New Series) of the ordinances of said City.

That said party of the second part agrees to perform such services as may be necessary and required of him by said City within a period of not to exceed thirty (30) days from and after the date of commencement of the rendition of said services.

IN WITNESS WHEREOF, this agreement is executed on behalf of the City of San Diego by its City Manager, pursuant to authority so to do contained in Resolution No. duly and regularly adopted by the City Council on the ______ day of _____, 1938, and the party of the second part has hterunto subscribed his name the day and year first hereinabove written.

THE CITY OF SAN DIEGO

By _____City Manager.

__Party of Second Part.

I hereby approve the form of the foregoing Contract, this _____ day of ____, 1938.

RESOLUTION NO. 68283

BE IT RESOLVED by the Council of the City of San Diego, as follows:

That temporary permission, for a period of thirty days from the date of this resolution, is hereby granted to The San Diego Clock Company, 3019 El Cajon Boulevard, to operate a Neon illuninated clock at the address mentioned, sounding chimes every fifteen minutes with a volume radius of between 150 and 200 feet.

RESOLUTION NO. 68284

BE IT RESOLVED by the Council of the City of San Diego, as follows: That the petition, contained in Document No. 310141, for establishing a fifteen-

minute parking zone on the south side of E Street, between 9th and 10th Avenues, is hereby denied.

RESOLUTION NO. 68285

BE IT RESOLVED by the Council of the City of San Diego, as follows: That, on condition provision is made for a 50-foot roadway for the extension of 68th Street, permission is hereby granted to Margaret A. Curley, 6802 Saranac Avenue, to erect and operate four single family residences in Zone R-1, on the west half of Lot 36, La Mesa Colony. Construction is to be as shown on "Revised Plan 6/27/38".

That a variance to the restrictions of Ordinance No. 13558, of the Ordinances of the City of San Diego, California, be and it is hereby granted, in so far as said restrictions relate to the property mentioned above.

RESOLUTION NO. 68286

BE IT RESOLVED by the Council of the City of San Diego, as follows:

That, providing the storage of equipment and material is confined within the building, permission is hereby granted to E.F.Leon, 4412 Landis Street, to construct a building for contractors storage in Zone C, on the west half of Lots 25 and 26, Block 23, Fairmount Addition.

That a variance to the restrictions of Ordinance No. 184, New Series, of the Ordinances of the City of San Diego, California, be and it is hereby granted, in so far as said restrictions relate to the property mentioned above.

RESOLUTION NO. 68287

BE IT RESOLVED by the Council of the City of San Diego, as follows: That the claim of the Dennstedt Company, 3761 Fifth Avenue, filed on September 10th, 1938, against the City of San Diego in the amount of \$25.00 alleged to be due as a

refund for overpayment on a sewer connection fee, is hereby granted.

RESOLUTION NO. 68288

A RESOLUTION AUTHORIZING THE REFUND OF \$25.00 TO THE DENNSTEDT CO. ON ACCOUNT OF OVERPAYMENT OF FEE FOR SEWER CONNECTION.

WHEREAS, The Dennstedt Co., 3761 Fifth Avenue, San Diego, California, heretofore paid to the Department of Public Works of the City of San Diego the sum of \$30.00 for installation of sewer connection at 935 West Ivy Street in said City; and

WHEREAS, upon investigation it was found that a portion of said sewer connection had already been installed on said premises, and that, therefore, the fee for such sewer connection should have been \$5.00; and

WHEREAS, it appears to this Council that The Dennstedt Co. is entitled to the refund of the sum of \$25.00; NOW, THEREFORE,

BE IT RESOLVED by the Council of the City of San Diego, as follows: That the City Auditor and Comptroller of the City of San Diego be, and he is hereby authorized and directed to refund to The Dennstedt Co., 3761 Fifth Avenue, San Diego, California, the sum of twenty-five dollars (\$25.00), being overcharge on installation of sewer connection; said sum to be fefunded from the Department of Public Works Fund-Division of Sewers (Series GB-562), as provided by Section 31 of Ordinance No. 1415 (New Series) of the ordinances of said City. Approved as to form by: J.H.MC KINNEY Passed and adopted by the said Council of the said City of San Diego, California, this 27th day of September, 1938, by the following vote, to-wit: YEAS-Councilmen: Wansley, Housh, Fish, Stannard, Siebert and Mayor Benbough NAYS-Councilmen: None ABSENT-Councilman: Crandall ATTEST: P.J.BENBOUGH Mayor of the City of San Diego, California J.M.ASHLEY (SEAL) City Clerk of the City of San Diego, California By CLARK M. FOOTE, JR Deputy. I HEREBY CERTIFY that the above and foregoing resolution was passed by the Council of the said City of San Diego, at the time and by the vote, above stated. J.M.ASHLEY (SEAL) City Clerk of the City of San Diego, California By CLARK M. FOOTE, JR Deputy. RESOLUTION NO. 68289 BE IT RESOLVED by the Council of the City of San Diego, as follows: That the offer of Frank F. Faust to pay par net (\$15.00) for Bond #751, Series 506, against Lot F, Block 200, Mission Beach, is hereby accepted. RESOLUTION NO. 68290 BE IT RESOLVED by the Council of the City of San Diego, as follows: That the offer of Samuel Bernstein to pay 75% of the principal (\$48.71) for Bond 67, Series 814, against Lot 19, Block 225, Pacific Beach, is hereby accepted. RESOLUTION NO. 68291 BE IT RESOLVED by the Council of the City of San Diego, as follows: That the offer of K.L.Mark to pay 75% of the principal (\$153.10) for Bond 178, Series 1278, against Lot 22, Block E. Los Lomas, is hereby rejected. RESOLUTION NO. 68292 BE IT RESOLVED by the Council of the City of San Diego, as follows: That the offer of Miss Gertrude Cornell to pay 75% of principal plus interest and penalty (\$235.42) for Bonds 37 and 38, Series 1224, against lots 20 and 21, Ludington Heights, is hereby accepted. RESOLUTION NO. 68293 BE IT RESOLVED by the Council of the City of San Diego, as follows: That the San Diego Consolidated Gas and Electric Company is hereby authorized and directed to install a 1000 c.p. sodium vapor lamp on Ingraham Street at Rosecrans Street. The Company is also authorized to discontinue the existing 400 c.p. lamp in a standard at this location. RESOLUTION NO. 68294 BE IT RESOLVED by the Council of the City of San Diego, as follows: That the City Attorney is hereby requested to redraft Subsection (b), Section 2, Ordinance No. 13322, regarding the granting of taxicab drivers' licenses following convictions of the applicants. Reference is hereby made to a letter from the Municipal Traffic Commission dated September 23rd, 1938, outlining the changes desired.

RESOLUTION NO. 68295

BE IT RESOLVED by the Council of the City of San Diego, as follows: That the petition of the V.R.Dennis Construction Company, by V.R.Dennis, for per-

mission to withdraw the bid contained in Document No. 309981, for paving the Alley in Block A. Sterlingworth, is hereby granted.

RESOLUTION OF AWARD NO. 68296 ALLEY IN BLOCK "A", STERLINGWORTH

RESOLVED that the Council of the City of San Diego, California, having in open session on the 13th day of September, 1938, opened, examined and publicly declared all sealed proposals or bids for the following work to be done and improvement to be made in said City, to-wit:

All the street work described in Resolution of Intention No. 67894, adopted by the Council on July 19, 1938, and on file in the office of the City Clerk of said City for the grading and paving of the ALLEY IN BLOCK "A", STERLINGWORTH, in the City of San Diego, California, within the limits and as particularly described in said Resolution of Intention.

For a particular description of the work reference is hereby made to said Resolution of Intention.

The costs and expenses of said work and improvement are to be assessed upon the district which is more particularly described in said Resolution of Intention.

The said Council determined that serial bonds extending over a period ending nine years from the second day of January next succeeding the fifteenth day of the next October following their date, bearing interest at the rate of six per cent. per annum, shall be issued to represent assessments of twenty-five dollars or more for the expenses of said work and improvement, as provided by the Improvement Act of 1911, and amendments thereto. For further particulars, reference is hereby made to said Resolution of Intention. Said Council hereby rejects all of said proposals or bids, except the next herein mentioned, and hereby awards the contract for said work or improvement to the lowest, regular responsible bidder, to-wit, To GRIFFITH COMPANY at the prices named in its bid, for said work, on file in the office of the Clerk of said City of San Diego, to-wit:

\$0.20 Excavation, per cubic yard, Preparation of subgrade, per square foot. \$0.01 \$0.15 Pavement, per square foot, The City Clerk of said City is hereby directed to cause a notice of this award to be published twice in the San Diego Sun, a daily newspaper published and circulated in said City, and hereby designated for that purpose by said Council. Passed and adopted by the said Council of the said City of San Diego, California, this 27th day of September, 1938, by the following vote, to-wit: YEAS-Councilmen: Wansley, Housh, Fish, Stannard, Siebert and Mayor Benbough NAYS-Councilmen: None ABSENT-Councilman: Crandall ATTEST: P.J.BENBOUGH Mayor of the City of San Diego, California. J.M.ASHLEY City Clerk of the City of San Diego, California. (SEAL) By CLARK M. FOOTE, JR Deputy. I HEREBY CERTIFY that the above and foregoing resolution was passed by the Council of the said City of San Diego, at the time and by the vote, above stated. J.M.ASHLEY City Clerk of the City of San Diego, California (SEAL) By CLARK M. FOOTE, JR Deputy. RESOLUTION NO. 68297 BE IT RESOLVED by the Council of the City of San Diego, as follows: That the interested City Departments are hereby authorized to proceed with the acquisition and paving of Euclid Avenue, in front of the Smith property, north of El Cajon Boulevard; and to condemn the other property needed to open El Cajon Boulevard full width, at a total cost of not to exceed \$7200.00. RESOLUTIONNO. 68298 BE IT RESOLVED by the Council of the City of San Diego, as follows: That the bids received on September 7, 1938 for pump and motor for Point Loma Pumping Station be rejected, and all bid checks returned to bidders, in conformance with recommendations of the Hydraulic Engineer of the City, and approved by the City Manager. APPROVED AS TO FORM: H.B.DANIEL RESOLUTION NO. 68299 · BE IT RESOLVED by the Council of the City of San Diego, as follows: That Change Order No. 2 in connection with the contract for constructing Police Headquarters, City Jail and Court Rooms on the Market Street site (Federal Works Project No. 1596-F), as recommended by the Supervising Architect and the City Manager, be, and the same is hereby approved; said change order being as follows: Deductions 1 - OMIT SIX BASINS and SIX TOILETS in the \$ 264.00 East Section of Jail Block No. 1, 2 - OMIT FIVE TOILETS, 2THREE BASINS AND ONE URINAL on the Mezzanine and second floor, 305.99 3 - OMIT RADIATORS ondthe SECOND FLOOR of the Court Room Block, 153.09 950.00 4 - OMIT 100 STEEL COTS - not the hangers, 5 - OMIT ALL WOOD FIXTURES, PLATFORMS, STEPS & RAILINGS in the 2nd STORY COURT ROOM; & 1st STORY COURT ROOMS Nos. 2 & 3 of the Court 1015.00 Room Block, 6 - OMIT THE WOODEN CEILING BEAMS ONLY on the ceilings of COURT ROOMS Nos. 2 & 3, 1572.00 OMIT THE ACCOUSTIC PLASTER (only) in Court 395.00 Rooms Nos. 2 & 3, 694.00 8 - OMIT 694 KEYS, \$5349.08 BE IT FURTHER RESOLVED, that Change Order No. 3 in connection with the contract for constructing Police Headquarters, City Jail and Court Rooms on the Market Street site (Federal Works Project No. 1596-F), as recommended by the Supervising Architect and the City Mahager, be, and the same is hereby approved; said change order being as follows: Additions NOUND OF DITING

240

| Deputy. | |
|---|---|
| By CLARK M. FOOTE, JR | |
| (SEAL) City Clerk of the City of San Diego, California | L |
| J.M.ASHIEY | |
| Mayor of the City of San Diego, California | |
| ABSENT-Councilman: Crandall P.J.BENBOUGH | |
| NAYS-Mayor Benbough | |
| YEAS-Councilmen: Wansley, Housh, Fish, Stannard and Siebert | |
| this 27th day of September, 1938, by the following vote, to-wit: | |
| Passed and adopted by the said Council of the said City of San Diego, California, | |
| Approved as to form by H.B.DANIEL | |
| Extension of time required by this order, for completion of Contract, 30 days. | |
| FLOOR LEVEL CONSTRUCTING CONNECTING WALLS, 362.74 3313.99 | |
| 9 - EXTENDING TOWER FOOTINGS BELOW TUNNEL FLOOR LEVEL CONSTRUCTING CONNECTING WALLS. 362.74 | |
| UNDER YARD WALL, 408.00 | |
| 8 - ADDITIONAL 17 PILES - 20 ft. long, | |
| 7 - CHANGE TO BONDERIZING ALL STEEL SASH, 516.09 | |
| Inner Entrance Doors, 250.96 | |
| ADD DOOR CHECKS, PULLS & PUSH PLATES | |
| PUSH BARS Court Lobby Entrance Doors | |
| 6 - CHANGE TO RIXON DOUBLE ACTING HINGES & | |
| 5 - CHANGE 10 KITCHEN BLOCK WINDOWS TO SECURITY GUARD TYPE, 85.80 | 1 |
| FLOORS OF PIPE TUNNELS, 709.20 | |
| STEEL, intermediate grade in WALLS & | |
| 4 - FURNISHING & INSTALLING 3/8" REINFORCING | |
| depth extension legs, to piles, 148.00 | |
| 3 - EXCAVATING, FORMING AND FOURING Concrete | |
| 1 - ADDITIONAL LENGTH OF PILING - 611 lin.ft., \$733.20 2 - REDRIVING 17 PILES WITH FOLLOWER, 100.00 | |
| 1 - ADDITIONAL LENGTH OF PILING - 611 lin.ft., \$ 733.20 | 4 |

I HEREBY CERTIFY that the above and foregoing resolution was passed by the Council of the Said City of San Diego, at the time and by the vote, above stated. J.M.ASHLEY (SEAL)

City Clerk of the City of San Diego, California. By CLARK M. FOOTE, JR

Deputy.

241

I HEREBY CERTIFY that the above and foregoing is a full, true and correct copy of Resolutions Nos. 68265 to 68299 inclusive of the Resolutions of the City of San Diego, California, as passed and adopted by the Council of said City on the 27th day of September, 1938.

J.M.ASHLEY City Clerk of the City of San Diego, California.

By_____ Helen h. Willig_____ Deputy.

RESOLUTION NO. 68300

BE IT RESOLVED by the Council of the City of San Diego, as follows: That the San Diego Division of the League of California Municipalities be, and it is hereby invited to hold its meeting for the month of November, 1938 in the City of San Diego, California. Presented by: BRUCE R. STANNARD.

RESOLUTION NO. 68301

BE IT RESOLVED by the Council of the City of San Diego, as follows: That the City Clerk is hereby authorized to deliver five copies of the Codified Ordinance Book to the District Attorney, without charge.

RESOLUTION OF AWARD NO. 68302

SUNSET CLIFFS LIGHTING DISTRICT NO.1. RESOLVED, that the Council of the City of San Diego, California, having in open session on the 27th day of September, 1938, opened, examined and publicly declared all seal ed proposals or bids offered for doing the following work, to-wit: The furnishing of electric current for the lighting of the ornamental street lights located on the following streets, in the City of San Diego, California: The southwesterly side of POINT LOMA AVENUE, between Sunset Cliffs Boulevard and Catalina Boulevard; ADAIR STREET, between Sunset Cliffs Bouleward and Santa Barbara Street; TIVOLI STREET, between Devonshire Drive and Santa Barbara Street; GRANGER STREET, between_Devonshire Drive and Novara Street; OSPREY STREET, between Sunset Cliffs Boulevard and Cornish Drive; ALHAMBRA STREET, between Devonshire Drive and Novara Street; TERRACE STREET, between Devonshire Drive and Novara Street; VALENCIA DRIVE, between Trieste Drive and Moana Drive; LA PALOMA STREET, between Moana Drive and Cataline Boulevard; VARONA STREET, between Moana Drive and Catalina Boulevard; SANTA BARBARA STREET, between Point Loma Avenue and its termination in Hill Street and Catalina Boulevard; NOVARA STREET, between Hill Street and Santa Barbara Street; EBERS STREET, between Adair Street and Point Loma Avenue; FROUDE STREET, between Sunset Cliffs Boulevard and Point Loma Avenue; GUIZOT STREET, between Sunset Cliffs Boulevard and Point Loma Avenue; CORNISH DRIVE, for its entire length; TRIESTE DRIVE, betweeh Santa Barbara Street and Point Loma Avenue; ALEXANDRIA DRIVE, hetween Hill Street and Point Loma Avenue; MOANA DRIVE, between Hill Street and Point Loma Avenue; TARENTO DRIVE, between Hill Street and Savoy Street; SAVOY STREET, between Catalina Boulevard and Varona Street, and between La Paloma Street and Point Loma Avenue; The westerly side of CATALINA BOULEVARD, between Hill Street and Varona Street, and between La Paloma Street and Point Loma Avenue; SORRENTO DRIVE, for its entire length; BARCELONA DRIVE, between Osprey Street and Alexandria Drive; CALAVARAS DRIVE, between Osprey Street and Barcelona Drive; PIEDMONT DRIVE, between Novara Street and Alexandria Drive; HILL STREET, between Sunset Cliffs Boulevard and Catalina Boulevard, except the southerly side of said Hill Street between Cornish Drive and Catalina Boulevard; MARSEILLES STREET, between Cordova Street and Cornish Drive; MONACO STREET, between Sunset Cliffs Boulevard and Cornish Drive; BRINDISI STREET, between Cordova Street and Cornish Drive; ALGECIRAS STREET, between Cordova Street and Cornish Drive; CARMELO STREET, between Sunset Cliffs Boulevard and Cornish Drive; CASITAS STREET, between Cordova Street and Cornish Drive; The northerly side of LADERA STREET, between Sunset Cliffs Boulevard and Cornish Drive; The easterly side of SUNSET CLIFFS BOULEVARD, between Ladera Street and Point Loma Avenue; CORDOVA STREET. between Ladera Street and Sunset Cliffs Boulevard; and DEVONSHIRE DRIVE, between Hill Street and Adair Street. Such furnishing of electric current shall be for the period of one year from and including October 1, 1938, to-wit, to and including September 30, 1939. All of said work shall be done strictly in accordance with the plans and specifications contained in the report of the City Engineer of said City, being document entitled, "Engineer's Report and Assessment for Sunset Cliffs Lighting District No. 1," filed July 12, 1938 in the office of the City Clerk of said City. Said Council hereby rejects all of said proposals or bids, except the next herein mentioned, and hereby awards the contract for said work to the lowest responsible bidder, to-wit: To SAN DIEGO CONSOLIDATED GAS & ELECTRIC COMPANY, at the prices specified in its bid for said work, on file in the office of the Clerk of said City of San Diego, to-wit: ONE THOUSAND SIX HUNDRED EIGHTY DOLLARS (\$1,680.00). And said Council does hereby require and fix the sum of FOUR HUNDRED TWENTY DOLLARS (\$420.00) as the penal sum of the undertaking to be given for the faithful performance of the contract for the doing of said work. The Clerk of said City of San Diego is hereby directed to serve written notice upon the said SAN DIEGO CONSOLIDATED GAS & ELECTRIC COMPANY, the bidder depositing the said

242lowest responsible bid, that the contract has been awarded to said bidder, for the doing of said work. AND BE IT FURTHER RESOLVED, that a majority of the members of the Council of said City of San Diego be, and they are, authorized and directed to enter into said contract with said SAN DIEGO CONSOLIDATED GAS & ELECTRIC COMPANY on behalf of said City of San Diego. Passed and adopted by the said Council of the said City of San Diego, California, this 4th day of October, 1938, by the following vote, to-wit: MEAS-Councilmen: Wansley, Housh, Fish, Stannard and Siebert NAYS-Councilmen: None ABSENT-Councilman: Crandall and Mayor Benbough ATTEST: JOHN S. SIEBERT Vice Mayor of the City of San Diego, California. J.M.ASHLEY (SEAL) City Clerk of the City of San Diego, California By FRED W. SICK Deputy. I HEREBY CERTIFY that the above and foregoing resolution was passed by the Council of the said City of San Diego, at the time and by the vote, above stated. J.M.ASHLEY (SEAL) City Clerk of the City of San Diego, California By FRED W. SICK Deputy. RESOLUTION ORDERING IMPROVEMENT NO. 68303 LOGAN AVENUE LIGHTING DISTRICT NO. 1. RESOLVED, by the Council of the City of San Diego, California, that the public interest and convenience of said City require that the following improvement be made within said City, and therefore the said Council hereby orders the said following improvement to be made, to-wit: The furnishing of electric current for the lighting of the ornamental street lights located on the following streets in the City of San Diego, California, to-wit: LOGAN AVENUE, between the northwesterly line of Evans Street and the easterly line of 26th Street; and 26TH STREET, between the westerly prolongation of the southerly line of Marcy Avenue and the northerly line of National Avenue. Such furnishing of electric current shall be for a period of one year from and including November 16, 1938, to-wit, to and including November 15, 1939. All of said work shall be done strictly in accordance with the plans and specifications contained in the report of the City Engineer of said City, being document entitled, "Engineer's Report and Assessment for Logan Avenue Lighting District No. 1," filed August 22, 1938 in the office of the City Clerk of said City. AND BE IT FURTHER RESOLVED that said Council declares, and said Council does hereby declare, that on the 27th day of September, 1938, said Council did by Resolution No. 68266 confirm the proposed assessment of the total amount of the costs and expenses of said proposed improvement, heretofore made and filed with the Clerk of said Council by the City Engineer of said City, and which said proposed assessment is contained in document entitled, "Engineer's Report and Assessment for Logan Avenue Lighting District No. 1," on file in the office of said City Clerk; and adopted as a whole the report of said City Engineer, as contained in said document. AND BE IT FURTHER RESOLVED, that the said assessment is hereby levied upon the respective subdivisions of land in the assessment district, more particularly described in said assessment and report, and the diagram attached thereto, and made a part thereof. That the Clerk of said City of San Diego is hereby directed to transmit to the Treasurer of the said City of San Diego, the diagram and assessment contained in said report of said City Engineer. Passed and adopted by the said Council of the said City of San Diego, California, this 4th day of October, 1938, by the following vote, to-wit: YEAS- Councilmen: WANSLEY, HOUSH, FISH, STANNARD and SIEBERT NAYS-Councilmen: None ABSENT-Councilman: Crandall and Mayor Benbough ATTEST: JOHN S. SIEBERT Vice Mayor of the City of San Diego, California. J.M.ASHLEY (SEAL) City Clerk of the City of San Diego, California By FRED W. SICK Deputy. I HEREBY CERTIFY that the above and foregoing resolution was passed by the Council of the said City of San Diego, at the time and by the vote above stated. J.M.ASHLEY

> City Clerk of the City of San Diego, California By FRED W. SICK

> > Deputy.

RESOLUTION ORDERING IMPROVEMENT NO. 68304 LA PLAYA LIGHTING DISTRICT NO. 1.

RESOLVED, by the Council of the City of San Diego, California, that the public interest and convenience of said City require that the following improvement be made within said City, and therefore the said Council hereby orders the said following improvement to be made, to-wit:

The furnishing of electric current for the lighting of the ornamental street lights located on the following streets, in the City of San Diego, California, to-wit:

The westerly side of SAN GORGONIO STREET, between the westerly prolongation of the southerly line of Block 127, La Playa and the westerly prolongation of the northerly line of Block 150, La Playa;

LA CRESENTIA DRIVE, for its entire length; and

SAN REMO WAY, for its entire length;

(SEAL)

Such furnishing of electric current shall be for a period of one year from and including November 25, 1938, to-wit, to and including November 24, 1939.

All of said work shall be done strictly in accordance with the plans and specifications contained in the report of the City Engineer of said City, being document entitled, "Engineer's Report and Assessment for La Playa Lighting District No. 1," filed August 26,1938 in the office of the City Clerk of said City.

AND BE IT FURTHER RESOLVED that said Council declares, and said Council does here by declare, that on the 27th day of September, 1938, said Council did by Resolution No. 68265 confirm the proposed assessment of the total amount of the costs and expenses of said proposed improvement, heretofore made and filed with the Clerk of said Council by the City Engineer of said City, and which said proposed assessment is contained in document entitled,

AND BE IT FURTHER RESOLVED that the said assessment is hereby levied upon the respective subdivisions of land in the assessment district, more particularly described in said assessment and report, and the diagram attached thereto, and made a part thereof. That the Clerk of said City of San Diego is hereby directed to transmit to the Treasurer of the said City of San Diego, the diagram and assessment contained in said report of said City Engineer. Passed and adopted by the said Council of the said City of San Diego, California, this 4th day of October, 1938, by the following vote, to-wit: YEAS-Councilmen: Wansley, Housh, Fish, Stannard and Siebert NAYS-Councilmen: None ABSENT-Councilman: Crandall and Mayor Benbough ATTEST: JOHN S. SIEBERT Vice Mayor of the City of San Diego, California. J.M.ASHLEY (SEAL) City Clerk of the City of San Diego, California By FRED W. SICK Deputy. I HEREBY CERTIFY that the above and foregoing resolution was passed by the Council of the said City of San Diego, at the time and by the vote above stated. J.M.ASHLEY (SEAL) City Clerk of the City of San Diego, California. By FRED W. SICK Deputy. RESOLUTION OF INTENTION NO. 68305 COAST BOULEVARD SOUTH, COAST BOULEVARD AND CUVIER STREET. BE IT RESOLVED by the Council of the City of San Diego, that the public interest and convenience of said City require the closing up of a portion of the street hereinafter mentioned; and BE IT FURTHER RESOLVED, that it is the intention of said Council to order the closing of those portions of COAST BOULEVARD SOUTH, COAST BOULEVARD and CUVIER STREET lying within the following described boundary lines: Beginning at the intersection of the southeasterly line of Coast Boulevard South with the southwesterly line of Eads Avenue; thence southwesterly in a direct line making an angle of 90° 46' to the right from the southwesterly line of said Eads Avenue a distance of 109.55 feet to the point of a tangent curve concaved northwesterly having a radius of 760.00 feet; thence southwesterly along the arc of said curve a distance of 93.29 feet to a point of tangency; thence southwesterly a-long a line tangent to said curve a distance of 100.41 feet to the point of a tangent curve concaved southeasterly having a radius of 235.00 feet; thence southwesterly along the arc of the last described curve a distance of 106.64 feet to the point of a reverse curve concaved northwesterly having a radius of 972.86 feet; thence southwesterly along the arc of said reverse curve a distance of 70.75 feet to the point of a compound curve concaved north-westerly having a radius of 523.70 feet; thence southwesterly along the arc of said compound curve a distance of 67.33 feet to a point of tangency; thence southwesterly along a line tangent to said compound curve a distance of 15.78 feet to the point of a tangent curve concaved northwesterly having a radius of 702.84 feet; thence southwesterly along the arc of the last described curve a distance of 61.33 feet to the point of a compound curve concaved northwesterly having a radius of 65.91 feet; thence southwesterly along the arc of the last described compound curve a distance of 19.61 feet to the point of intersection with a curve concaved southwesterly having a radius of 259.86 feet, the radial line of the last described curve bears southwesterly from said point of intersection and makes an angle of 90° 56' 00" from the radial line of the last described compound curve, which said radial line of the last described compound curve bears northwesterly from said point of intersection; thence southeasterly along the arc of said curve having a radius of 259.86 feet a distance of 41.58 feet to the point of a compound curve concaved southwesterly having a radius of 208.60 feet; thence southeasterly and southerly along the arc of the last described compound curve a distance of 72.33 feet to the point of a compound curve concaved westerly having a radius of 175.43 feet; thence southerly along the arc of the last described com-pound curve a distance of 72.06 feet to the point of a reverse curve concaved easterly having a radius of 217.32 feet; thence southerly along the arc of the last described reverse curve a distance of 50.57 feet to the point of a compound curve concaved easterly having a radius of 331.60 feet; thence southerly along the arc of the last described compound curve a distance of 51.70 feet to a point; thence easterly along the radial line from the last described point a distance of 8.04 feet to the most southerly corner of Block 35 of La Jolla Park, according to the map thereof No. 352, filed in the office of the County Recorder of San Diego County, California, said corner being also the point of intersection of the easterly line of Cuvier Street with the northwesterly line of Prospect Street; thence northerly and northeasterly along the westerly and northwesterly lines of said Block 35 to the most northerly corner of said Block 35; thence northeasterly in a direct line to the point or place of beginning.

"Engineer's Report and Assessment for La Playa Lighting District No. 1," on file in the office of said City Clerk; and adopted as a whole the report of said City Engineer, as con-

tained in said document.

243

That it is not deemed necessary that any land be taken therefor.

That the exterior boundaries of the district of lands in said City to be affected by said work and improvement, and to be assessed to pay the damages, costs and expenses thereof, are described as follows:

Beginning at a point on the northeasterly line of Lot 14, Block 55, La Jolla Park, according to the Map thereof No. 352, filed in the office of the County Recorder of San Diego County, California, distant 50.00 feet southeasterly from the intersection of the southeasterly line of Coast Boulevard South with the southwesterly line of Eads Avenue; thence southwesterly in a direct line to the most easterly corner of Lot 12, Block 35, said La Jolla Park, said corner being on the northwesterly line of Prospect Street; thence south westerly along the northwesterly line of said Prospect Street to an intersection with the center line of Cuvier Street; thence northerly along the center line of said Cuvier Street to an intersection with the center line of Coast Boulevard; thence northeasterly along the center line of said Coast Boulevard to an intersection with the center line of Coast Boulevard South; thence northeasterly along the center line of said Coast Boulevard South to an intersection with the northwesterly prolongation of the southwesterly line of said Eads Avenue; thence southeasterly along the northwesterly prolongation of the southwesterly line of said Eads Avenue and the southwesterly line of said Eads Avenue to the point or place of beginning; excepting therefrom all public streets, roads, alleys, avenues and highways.

That THE SAN DIEGO SUN, a daily newspaper published and circulated, and of general circulation, in the said City of San Diego, be, and it is hereby designated as the newspaper in which the Director of Public Works, of said City shall cause to be published, in the manner and form required by law, notice of the passage of this Resolution of Intention, and the said Director of Public Works is hereby directed to cause notices of the passage of this resolution to be posted in the manner and form required by law, and to cause a notice similar in substance to be published in said newspaper for a period of ten days in the manner required by law. Passed and adopted by the said Council of the said City of San Diego, California, this 4th day of October, 1938, by the following vote, to-wit: YEAS-Councilmen: Wansley, Housh, Fish, Stannard and Siebert NAYS-Councilmen: None ABSENT-Councilman: Crandall and Mayor Benbough ATTEST: JOHN S. SIEBERT Vice Mayor of the City of San Diego, California. J.M.ASHLEY (SEAL) City Clerk of the City of San Diego, California By FRED W. SICK Deputy. I HEREBY CERTIFY that the above and foregoing resolution was passed by the Council of the said City of San Diego, at the time and by the vote, above stated. J.M.ASHLEY (SEAL) City Clerk of the City of San Diego, California By FRED W. SICK Deputy. RESOLUTION OF INTENTION NO. 68306 SEVENTH AVENUE LIGHTING DISTRICT NUMBER ONE.

RESOLVED, that it is the intention of the Council of the City of San Diego, California, pursuant to the provisions of the "Lighting District Ordinance of 1938" to order the following work to be done and improvement to be made in said City, to-wit:

The furnishing of electric current for the lighting of the ornamental street lights located on SEVENTH AVENUE between the north line of Upas Street and a line parallel to and distant 680 feet north of the north line of Upas Street, in the City of San Diego, California.

Such furnishing of electric current shall be for a period of one year from and including January 1, 1939, to-wit, to and including December 31, 1939.

Said work of improvement shall be done in all respects according to, at the places shown by, and of the materials provided for in the plans and specifications therefor to be hereafter prepared by the City Engineer of said City, and furnished to this Council, as hereinafter set forth.

That the exterior boundaries of the district in said City of San Diego to be benefited by said improvement, and to be assessed to pay the costs and expenses thereof, and to be known as the assessment district, are hereby specified as follows, to-wit:

Beginning at a point on the north line of Upas Street distant 25 feet west of the west line of Seventh Avenue; thence north along a line parallel to and distant 25 feet west of the west line of Seventh Avenue to a point distant 155 feet north of the north line of Upas Street; thence west along a line parallel to and distant 155 feet north of the north line of Upas Street to a point distant 140 feet west of the west line of Seventh Avenue; thence north along a line parallel to and distant 140 feet west of the west line of Seventh Avenue to a point distant 680.00 feet north of the north line of Upas Street; thence east along a line parallel to and distant 680 feet north of the north line of Upas Street to a point distant 150 feet east of the east line of Seventh Avenue; thence south along a line parallel to and distant 150 feet east of the east line of Seventh Avenue to a point distant 147.50 feet north of the north line of Upas Street; thence west along a line parallel to and distant 147.50 feet north of the north line of Upas Street to a point distant 25.00 feet east of the east line of Seventh Avenue; thence south along a line parallel to and distant 25.00 feet east of the east line of Seventh Avenue to the north line of Upas Street; thence west along the north line of Upas Street to the point or place of beginning; excepting therefrom all public streets, roads, alleys, avenues and highways.

Said Council does hereby order that the entite amount of the costs and expenses of said improvement shall be assessed upon the district above described.

That the proposed improvement is hereby referred to the City Engineer of said City, and said City Engineer is hereby directed to make and file, with the Clerk of said Council, a report, in writing, presenting the following:

1. Plans and specifications for the work required in order to make said improvements.

2. An estimate of the cost of said improvement and of the incidental expenses in connection therewith;

3. A diagram showing the district referred to, and also the boundaries and dimensions of the respective subdivisions of the land within said district, each of which subdivisions shall be given a separate number in red ink upon said diagram.

4. A proposed assessment of the total amount of the costs and expenses of the proposed improvement upon the several subdivisions of land in said district in proportion to the estimated benefits to be received by such subdivisions, respectively, from said improvement. Said assessment shall refer to such subdivisions upon said diagram by the respective red ink numbers thereof, and shall show the names of the owners, if known, otherwise desig-nating them as unknown. No mistake in the name of the owner of any parcel of land shall affect the validity of the assessment thereon. 5. BE IT FURTHER RESOLVED, that this Council by virtue of authority vested in it by provisions of "Lighting District Ordinance of 1938" does hereby determine to exercise the right, to the exclusion of all other bidders, to acquire in the name of the City of San Die(California, at the sale for any delinquency arising from the non-payment of any assessment which shall be made and levied in these proceedings, any lien which shall accrue, or any property which is required to be sold, under the provisions of said ordinance appertaining to said proceedings, for the non-payment of any such assessment or any delinquency incurred by the non-payment thereof. 6. That the Auditor and Comptroller of the City of San Diego, California, be, and he is hereby designated for the purpose and is hereby directed to attend at any sale of property to be made for any delinquency of any assessment to be made and levied in this proceeding and at such sale he is hereby empowered to bid in and acquire, in the name of the City of San Diego, California, to the exclusion of other bidders, all liens and delinquent property at such delinquent sales. This proceeding shall be designated as Seventh Avenue Lighting District Number One. Passed and adopted by the said Council of the said City of San Diego, California, this 4th day of October, 1938, by the following vote, to-wit:

YEAS-Councilmen: Wansley, Housh, Fish, Stannard and Siebert

NAYS-Councilmen: None

ABSENT-Councilman: Crandall and Mayor Benbough

ATTEST: JOHN S. SIEBERT

Vice Mayor of the City of San Diego, California.

J.M.ASHLEY

City Clerk of the City of San Diego, California By FRED W. SICK

Deputy.

(SEAL)

244

I HEREBY CERTIFY that the above and foregoing resolution was passed by the Council of the said City of San Diego, at the time and by the vote, above stated. J.M.ASHLEY

(SEAL)

City Clerk of the City of San Diego, California By FRED W.SICK

Deputy.

RESOLUTION OF INTENTION NO. 68307 EIGHTH AVENUE LIGHTING DISTRICT NO. 1.

RESOLVED, that it is the intention of the Council of the City of San Diego, California, pursuant to the provisions of the "Lighting District Ordinance of 1938", to order the following work to be done and improvement to be made in said City, to-wit:

The furnishing of electric current for the lighting of the ornamental street lights located on EIGHTH AVENUE between the northerly line of Pennsylvania Avenue produced easterly and a line parallel to and distant 125 feet north of the north line of Brookes Ave nue; and on PENNSYLVANIA AVENUE between the west line of Eighth Avenue and the east line of the alley in Block 7, Crittenden's Addition, produced south, in the City of San Diego, Cali fornia.

Such furnishing of electric current shall be for the period of one year, from and including January 1, 1939, to-wit, to and including December 31, 1939.

Said work of improvement shall be done in all respects according to, at the places shown by, and of the materials provided for, in the plans and specifications therefor to be prepared by the City Engineer of said City and furnished to this Council, as hereinafter set forth.

That the exterior boundaries of the district in said City of San Diego to be benefited by said improvement, and to be assessed to pay the costs and expenses of said improvement, and to be known as the assessment district, are hereby specified as follows, towit:

Beginning at the point of intersection of the north line of Pennsylvania Avenue as it formerly existed, with the east line of the alley in Block 7, Crittenden's Addition; thence east along the original north line of Pennsylvania Avenue to an intersection with the west line of Eighth Avenue; thence southeasterly in a direct line to the point of intersection of the original center line of Pennsylvania Avenue with the east line of Eighth Avenue; thence east along the original center line of Pennsylvania Avenue a distance of 90.00 feet to a point; thence south along a line parallel to and distant 90.00 feet east of the east line of Eighth Avenue and its southerly prolongation, to an intersection with a line parallel to and distant 125 feet north of the north line of Brookes Avenue; thence west along a line parallel to and distant 125 feet north of the north line of Brookes Avenue to an intersection with the east line of the alley in Block 8, Crittenden's Addition; thence north along the east line of said alley and its northerly prolongation to the point or place of beginning; excepting therefrom all public streets, roads, alleys, avenues and highways.

Said Council does hereby order that the entire amount of the costs and expenses of said improvement shall be assessed upon the district above described.

That the proposed improvement is hereby referred to the City Engineer of said City, and said City Engineer is hereby directed to make and file, with the Clerk of said Council, a report, in writing, presenting the following:

1. Plans and specifications for the work required in order to make said improvements;

2. An estimate of the cost of said improvement and of the incidental expenses in connection therewith;

3. A diagram showing the district referred to, and also the boundaries and dimensions of the respective subdivisions of the land within said district, each of which subdivisions shall be given a separate number in red ink upon said diagram.

4. A proposed assessment of the total amount of the costs and expenses of the proposed improvement upon the several subdivisons of land in said district in proportion to the estimated benefits to be received by such subdivisions, respectively, from said improvement. Said assessment shall refer to such subdivisions upon said diagram by the respective red ink numbers thereof, and shall show the names of the owners, if known, otherwise designating them as unknown. No mistake in the name of the owner of any parcel of land shall affect the validity of the assessment thereon.

5. BE IT FURTHER RESOLVED, that this Council by virtue of authority vested in it by provisions of "Lighting District Ordinance of 1938" does hereby determine to exercise the right, to the exclusion of all other bidders, to acquire in the name of the City of San Diego, California, at the sale for any delinquency arising from the non-payment of any assessment which shall be made and levied in these proceedings, any lien which shall accrue or any property which is required to be sold, under the provisions of said ordinance appertaining to said proceedings, for the non-payment of any such assessment or any delinquency incurred by the non-payment thereof.

6. That the Auditor and Comptroller of the City of San Diego, California, be, and he is hereby designated for the purpose and is hereby directed to attend at any sale of property to be made for any delinquency of any assessment to be made and levied in this proceeding and at such sale he is hereby empowered to bid in and acquire, in the name of the City of San Diego, California, to the exclusionnof other bidders, all liens and delinquent property at such delinquent sales. This proceeding shall be designated as Eighth Avenue Lighting District Number One. Passed and adopted by the said Council of the said City of San Diego, California, this 4th day of October, 1938, by the following vote, to-wit: YEAS-Councilmen: Wansley, Housh, Fish, Stannard and Siebert NAYS-Councilmen: None ABSENT-Councilman: Crandall and Mayor Benbough ATTEST: JOHN S. SIEBERT Vice Mayor of the City of San Diego, California J.M.ASHLEY (SEAL) City Clerk of the City of San Diego, California By FRED W. SICK Deputy. I HEREBY CERTIFY that the above and foregoing resolution was passed by the Council of the said City of San Diego, at the time and by the vote, above stated. J.M.ASHLEY . • (SEAL) City Clerk of the City of San Diego, California By FRED W. SICK

Deputy.

APPOINTING TIME AND PLACE FOR HEARING PROTESTS, AND

DIRECTING CLERK TO GIVE NOTICE OF SAID HEARING. LA

JOLLA LIGHTING DISTRICT NO. 1.

WHEREAS, the City Engineer of the City of San Diego, California, having made and filed on the 3rd day of October, 1938, with the Clerk of the Council of said City of San Diego, a report, in writing, as required by Resolution of Intention No. 68269, adopted by said Council on the 27th day of September, 1938, and on file in the office of the City Clerk of said City, and said Clerk having presented the said report to said Council for considera tion, and said report appearing in all particulars to be in the form and substance required by law, NOW, THEREFORE, BE IT RESOLVED by the Council of the City of San Diego, as follows:

That Tuesday, the 1st day of November, 1938, at 10:00 o'clock in the fore noon of said day, and the Council Chamber on the second floor of the City Hall, situate on the southwest corner of Fifth Avenue and G Street, in said City of San Diego, be, and the same hereby are, appointed as the time and place for hearing protests in relation to the following proposed improvement, to-wit:

The furnishing of electric current for the lighting of the ornamental street lights located on the following streets, in the City of San Diego, California, to-wit:

LA JOLLA BOULEVARD, between the westerly production of the southerly line of Genter Street and the southeasterly line of Prospect Street;

PROSPECT STREET, between La Jolla Boulevard and Cave Street; PROSPECT PLACE, between Cave Street and Blue Bird Lane;

GIRARD AVENUE, between Silverado Street and Prospect Street;

HERSCHEL AVENUE, between Silverado Street and Prospect Street; and

WALL STREET, between Girard Avenue and Ivanhoe Avenue.

Such furnishing of electric current shall be for the period of one year from and including January 1, 1939, to-wit, to and including December 31, 1939.

And said Clerk of said Council is hereby directed to cause to be conspicuously posted along all streets and parts of streets and other public places and rights of way owned or held by said City where any work or improvement described in said Resolution of Intention is to be done or made, notices of the passage of said Resolution of Intention and of the filing of said report, in the manner and in the form required by law, and shall also cause a notice similar in substance to be published by two consecutive insertions in The San Diego Sun, a daily newspaper published and circulated in the City of San Diego, said newspaper being hereby designated by said Council for that purpose.

And said Clerk is hereby further directed to post and publish the said notice, as above provided, at least ten days before the date set for the hearing of said protests.

Passed and adopted by the said Council of the said City of San Diego, California, this 4th day of October, 1938, by the following vote, to-wit: YEAS-Councilmen: Wansley, Housh, Fish, Stannard and Siebert

NAYS-Councilmen: None ABSENT-Councilman: Crandall and Mayor Benbough

ATTEST: JOHN S. SIEBERT

Vice Mayor of the City of San Diego, California

(SEAL)

246

J.M.ASHLEY City Clerk of the City of San Diego, California

By FRED W. SICK

Deputy.

I HEREBY CERTIFY that the above and foregoing resolution was passed by the Council of the said City of San Diego, at the time and by the vote, above stated.

J.M.ASHLEY

(SEAL)

City Clerk of the City of San Diego, California

By FRED W. SICK Deputy.

RESOLUTION NO. 68309 GUY STREET

WHEREAS, the Council of the City of San Diego proposes to adopt a resolution of intention under the Improvement Act of 1911, Stat. 1911, p. 730, and amendments thereto, for the grading, surfacing and otherwise improving of GUY STREET, between the northwesterly line of Pringle Street and the northwesterly line of Mission Hills Boulevard, in the City of San Diego, California; and

WHEREAS, the Council of the City of San Diego, pursuant to the authority vested in them by the provisions of the Improvement Act of 1911, and amendments thereto, will invite sealed proposals or bids for doing all of the work hereinbefore described, within said above described limits; NOW, THEREFORE,

BE IT RESOLVED, by the Council of the City of San Diego, as follows: That in connection with said work and in accordance with the provisions of Art.

| XII of the Charter of the City of San Diego, this C | Souncil does hereby a | |
|---|-----------------------|----------------------|
| that the prevailing rate of per diem wages paid by | | |
| Diego for the same quality of service for a day of | eight (8) hours for | each craft. laborer. |
| type of workman or mechanic needed to execute said | | , , , |
| | Per 8 hour day | Per hour |
| Asphalt raker | \$ 5.00 | \$ 0.625 |
| Asphalt spreader | 5.00 | 0.625 |
| Auto mechanic | 6.00 | 0.75 |
| Backfill machine operator | . 6.00 . | 0.75 |
| Blacksmith | 6.00 | 0.75 |
| Blademan | 6.00 | 0.75 |
| Bricklayer | 12.00 | 1.50 |
| Bricklayer tender | 7.00 | 0.875 |
| Bulldozer operator | 6.00 | 0.75 |
| Bulldozer operator over 50 HP | 10.00 | 1.25 |
| Carpenter | 8.00 | 1.00 |
| Caulker | 6.00 | 0.75 |
| Cement finisher | 10.00 | 1.25 |
| Clerk | 6.00 | 0.75 |
| Compressor operator | 10.00 | 1.25 |
| Concrete mixerman | 10.00 | 1.25 |
| Concrete spreader | 5.00 | 0.625 |
| Concrete tamper | . 5.00 | 0.625 |
| Crane operator | ·9 . 00 | 1,125 |
| Driller | 7.00 | 0.875 |
| Drill sharpener | 6.00 | 0.75 |
| Electrician | 10.00 | 1.25 |
| Engineer, hoisting | 10.00 | 1.25 |
| Engineer, asphalt plant | 10.00 | 1.25 |
| • | | |

0.75 Finish machine operator 6.00 0.75 6.00 Form setter 0.875 7.00 Jackhammer man Kettleman, asphalt or lead 0.75 5.00 0.625 Laborer, common 0.75 0.75 1.25 0.75 0.75 Materialman 6.00 Pipelayer Plumber 10.00 Powderman . 6.00 Pumpman 6.00 Reinforcing steel worker 9.00 1.125 6.00 Road grader operator 0.75 Roller operator 10.00 1.25 Shovel operator, 1 yard and over Shovel operator, less than 1 yard 10.00 1.25 8.00 1.00 7.00 Shovel fireman and watchman 0.875 6.00 Shovel oiler 0.75 Teamster 5.00 0.625 1.25 10.00 Tractor operator, over 50 HP Tractor operator, 50 HP and under 6.00 0.75 6.0.0 0.75 Timekeeper 10.00 1.25 Trenching machine operator 5.44 0.68 Truck driver, 15,500 lbs and under 6.00 Truck driver, over 15,500 lbs 0.75 Watchman 5.00 0.625 11.00 Welder 1.375 Skilled labor not above listed 8.00 1.00 Legal holidays, including Sundays and Saturdays where crafts work a five day week, and other overtime when permitted by law, to be paid for at the rate of time and one half. The foregoing schedule of prevailing rates of per diem wages and rates for overtime and legal holidays, is based, unless otherwise specified, upon a working day of eight hours. In the event that laborers, workmen and mechanics are employed less than eight hours per day, or other basis specified, the per diem wages shall be deemed to be that fraction of the foregoing rates that the number of hours of employment bears to eight hours, or other basis specified. Passed and adopted by the said Council of the said City of San Diego, California, this 4th day of October, 1938, by the following vote, to-wit: YEAS-Councilmen: Wansley, Housh, Fish, Stannard, Siebert and Mayor Benbough NAYS-Councilmen: None ABSENT-Councilman: Crandall ATTEST: P.J.BENBOUGH Mayor of the City of San Diego, California J.M.ASHLEY (SEAL) City Clerk of the City of San Diego, California By FRED W. SICK Deputy. I HEREBY CERTIFY that the above and foregoing resolution was passed by the Council of the said City of San Diego, at the time and by the vote, above stated. J.M.ASHLEY (SEAL) City Clerk of the City of San Diego, California By FRED W. SICK Deputy1 RESOLUTION NO. 68310 RESOLUTION ACCEPTING THE WORK PERFORMED UNDER CONTRACT FOR CONSTRUCTION OF COTTAGE AT LOWER OTAY RESERVOIR. WHEREAS, it appears by communication from the Hydraulic Engineer, dated October 3rd, 1938, on file with the City Clerk as Document No. 310297, that the work to be performed by Charles Macomber under the contract for the construction of a cottage at the Lower Otay Reservoir, which said contract is dated August 8, 1938, and is on file in the office of the City Clerk as Document No. 309407, has been performed and completed in accordance with the plans, drawings and specifications therefor to the satisfaction of the City's Hydraulic Engineer, who, together with the City Manager, recommends the acceptance thereof by the City, NOW. THEREFORE. BE IT RESOLVED by the Council of the City of San Diego, as follows:

- That the materials furnished and the work performed in the construction of a cottage at the Lower Otay Reservoir by Charles Macomber, the contractor under said contract be, and the same are accepted by the City of San Diego; and that any and all moneys withheld from said contractor under the provisions of said contract shall be payable at the time, in the manner, upon the conditions, and subject to the provisions, all as set forth in para-graph 35 of the contract-specifications. BE IT FURTHER RESOLVED, that the City Clerk be, and he is hereby instructed forth with to file for record, or cause to be filed for record on behalf of the City of San Diego with the County Recorder of the County of San Diego a notice of completion and acceptance of said contract work. Presented by: R.W.FLACK Approved as to form by: H.B.DANIEL Passed and adopted by the said Council of the said City of San Diego, California, this 4th day of October, 1938, by the following vote, to-wit: YEAS-Councilmen: Wansley, Housh, Fish, Stannard, Siebert and Mayor Benbough NAYS-Councilmen: None ABSENT-Councilman: Crandall ATTEST: P.J.BENBOUGH Mayor of the City of San Diego, California J.M.ASHLEY (SEAL) City Clerk of the City of San Diego, California By FRED W. SICK Deputy. I HEREBY CERTIFY that the above and foregoing resolution was passed by the Council of the said City of San Diego, at the time and by the vote, above stated. J.M.ASHLEY (SEAL) City Clerk of the City of San Diego, California By FRED W. SICK Deputy.

247

RESOLUTION NO. 68311 WHEREAS, the County of San Diego is desirous of having mural panels upon the walls of the Board room in the Joint Administration Building at the Civic Center Site; and WHEREAS, the City Council of the City of San Diego is likewise desirous of having mural panels upon the walls of the Council Chamber in said building; NOW, THEREFORE, BE IT RESOLVED by the Council of the City of San Diego, as follows: That the City of San Diego join with the County of San Diego in sponsoring a WPA Federal Art Project for the execution by artists Arthur Ames and Jean Goodwin, of Southern California, of three mural panels in fresco, to be located in the Board of Supervisors Chamber, and three mural panels in fresco, to be located in the City Council Chamber, in the joint Administration Building at the Civic Center site; the total sponsors' contribution for which said project shall not exceed the sum of one thousand dollars (\$1000.00); one-half of which amount shall be paid by the County of San Diego and one-half by The City of San Diego, from the San Diego Civic Center Completion Construction Fund. BE IT FURTHER RESOLVED, that this resolution shall be null and void and of no force and effect unless and until the Board of Supervisors of the County of San Diego shall have passed and adopted a resolution identical in substance and effect. Approved as to form by: H.B.DANIEL Passed and adopted by the said Council of the said City of San Diego, California, this 4th day of October, 1938, by the following vote, to-wit: YEAS-Councilmen: Wansley, Housh, Fish, Stannard and Siebert NAYS-MayoriBenbough ABSENT-Councilman: Crandall ATTEST: P.J.BENBOUGH Mayor of the City of San Diego, California J.M.ASHLEY (SEAL) City Clerk of the City of San Diego, California By FRED W. SICK Deputy. I HEREBY CERTIFY that the above and foregoing resolution was passed by the Council of the said City of San Diego, at the time and by the vote, above stated. J.M.ASHLEY (SEAL) City Clerk of the City of San Diego, California By FRED W. SICK Deputy. RESOLUTION NO. 68312 BE IT RESOLVED by the Council of the City of San Diego, as follows: That the deed of S. S. Donohoe and Linnie L. Thing, executed in favor of the City of San Diego, bearing date September 29, 1938, conveying to said City the east half of the southeast quarter of the southeast quarter of Section 27, and the east half of Fraction al Lot 4 in Section 34, all being in Township 18 South, Range 2 East, S.B.M. be, and the same is hereby accepted on the conditions therein expressed; And the City Clerk of said City is hereby authorized and directed to file the said deed of record in the office of the County Recorder of San Diego County, California, together with a certified copy of this resolution.

RESOLUTION NO. 68313

BE IT RESOLVED by the Council of the City of San Diego, as follows: That the deed of Daniel H. Cerveny and Virginia Cerveny, executed in favor of The City of San Diego, bearing date September 26, 1938, conveying to said City an easement and right of way for sewer purposes through, along and across the west 5 feet of the east 37 feet of Lots 25 and 26, and the south 5 feet of Lot 27, all in Block 145, University Heights, according to Amended Map thereof made by G.A.d'Hemecourt in book 8, page 35 et seq. of Lis Pendens, in the office of the County Recorder of San Diego County, California, be, and the same is hereby accepted on the conditions therein expressed;

And the City Clerk of said City is hereby authorized and directed to file the said deed of record in the office of the County Recorder of San Diego County, California, together with a certified copy of this resolution.

RESOLUTION NO. 68314

BE IT RESOLVED by the Council of the City of San Diego, as follows: That permission be, and it is hereby granted to Harry S. Nelson Chapter No. 2, Disabled American Veterans, and allied organizations, to hold a forget-me-not sale on November 7th, 8th, 9th and 10th, 1938; for the purpose of raising funds to be used in carrying on the work of rehabilitation among Disabled Veterans, their wives and other dependents.

248

RESOLUTION NO. 68315

BE IT RESOLVED by the Council of the City of San Diego, as follows:

That, subject to an agreement to move the light standard when requested, without expense to the City, permission is hereby granted to the Heller Investment Company to erect a light standard not closer to the property line on Lytton Street than two (2) feet, on Lot 4, Block 20, Montemar Ridge #1.

That the provisions of Setback Ordinance No. 355, N.S. of the Ordinances of the City of San Diego, California, be and they are hereby suspended, in so far as they relate to the property mentioned above.

RESOLUTION NO. 68316

BE IT RESOLVED by the Council of the City of San Diego, as follows:

That permission be, and it is hereby granted to Ida J. Matthews, 3521 Louisiana Street, to erect and operate a duplex in addition to the existing one-family residence in Zone R-2, on Lots 29 and 30, Block 15, Pauley's Addition.

That a variance to the restrictions of Ordinance No. 12889, of the Ordinances of the City of San Diego, Californie, be and it is hereby granted, in so far as said restrictions relate to the property mentioned above.

RESOLUTION NO. 68317

BE IT RESOLVED by the Council of the City of San Diego, as follows:

That a temporary permit, for a period of two years from the date of this resolution, is hereby granted to Mrs. Bertha M. Clark, 3846 - 6th Avenue, to operate a Rug and Up holstery Cleaning Plant in Zone "C", on Lots 13 and 14, Block 5, Crittenden's Addition.

That a variance to the restrictions of Ordinance No. 12987, of the ordinances of the City of San Diego, California, be and it is hereby granted for a period of two years from the date of this resolution, in so far as said restrictions relate to the property men tioned above.

249

RESOLUTION NO. 68318

BE IT RESOLVED by the Council of the City of San Diego, as follows: That permission is hereby granted the Retail Division of the Merchants Central Credit Association to install brackets on light standards on Broadway from Third to Seventh Avenue, and on Fifth Avenue, from "B" Street to "E" Street; for the purpose of attaching lighted Christmas Trees.

RESOLUTION NO. 68319

BE IT RESOLVED by the Council of the City of San Diego, as follows: That a license is hereby granted to Roy Clifford Messer, 1925 Bacon Street, to operate a floor show at his place of business known as "The Dog House", located on the ground floor at the address mentioned, in accordance with the provisions of Ordinance No. 507 New Series.

RESOLUTION NO. 68320

BE IT RESOLVED by the Council of the City of San Diego, as follows:

That the expenditure of \$150.00 is hereby authorized from the Promotional Advertising Fund, for a one page advertisement in the "Better Homes" issue of the Southern California Pictorial Life, H.H.Fawcett, editor.

The City Manager is hereby requested to furnish proper advertising copy for this publication.

RESOLUTION NO. 68321

BE IT RESOLVED by the Council of the City of San Diego, as follows:

That the City Attorney is hereby authorized and directed to prepare a form of ordinance to regulate the sale and transportation of rock, gravel and sand within the limits of the City of San Diego. This ordinance shall provide for a certificate of weight to accompany each load; except where persons sell such materials from a bank or other place in its natural state.

A public hearing date shall be set to consider the terms and provisions of this Ordinance, after its has been drafted.

RESOLUTION NO. 68322

BE IT RESOLVED by the Council of the City of San Diego, as follows: That permission is hereby granted the Gilmore Oil Company, in connection with its property at the northeast corner of Pearl Street and La Jolla Boulevard, to reduce the existing 45-foot driveway on the east side of La Jolla Boulevard to 35 feet--10 feet to be taken off the north end of the driveway. Permission is also granted to construct an additional driveway 30 feet in length at least 18 feet north of the driveway first mentioned. Permission is also granted to retain existing driveway on Pearl Street as it has existed in the past.

RESOLUTION NO. 68323

BE IT RESOLVED by the Council of the City of San Diego, as follows: That the communication from Phil D. Swing, contained in Document No. 310264, re-garding proper representation of City officials at ceremonies in Imperial Valley on October 17th and 18th, 1938, in connection with the delivery of the first public power from the Boulder Canyon Dam and running the first water into the All-American Canal, is hereby referred to the Mayor with power to act.

RESOLUTION NO. 68324

BE IT RESOLVED by the Council of the City of San Diego, as follows: That the City Clerk is hereby authorized and directed to draw a requisition for \$800.00 from the Promotional Advertising Fund, in favor of the American Legion Post 6, by Walter E. Bystrom, treasurer, to reimburse monies advanced in sending 34 members and manager of Drum and Bugle Corps, et al., to the American Legion National Convention at Los Angeles, September 18th to 22nd, 1938, for the purpose of advertising the City of San Diego.

RESOLULTION NO. 68325

BE IT RESOLVED by the Council of the City of San Diego, as follows:

That the Purchasing Agent of the City of San Diego be and he is hereby authorized and directed to advertise for sealed proposals or bids for furnishing The City of San Diego with 1000 feet of Underwriters labeled double cotton jacketed rubber lined 3" fire hose, in accordance with Notice to Bidders, Specifications, Bidding Instructions and Requirements on file in the office of the City Clerk bearing Document No. 310274. Approved as to form: J.H.McKINNEY.

RESOLUTION NO. 68326

BE IT RESOLVED by the Council of the City of San Diego, as follows:

That the petiton filed by Benjamin Harrison Tyler and others for the revocation of Resolution No. 62127 is hereby denied, as recommended by the City Attorney under Document No. 310282.

This matter concerns the operation of the "Hillcrest Home" at 4004 Vermont Street, conducted as a sanitorium for convalescent and aged persons.

RESOLUTION NO. 68327

BE IT RESOLVED by the Council of the City of San Diego, as follows:

That the City Manager is hereby authorized to employ the services of Mr. Richard Pomeroy, Box 353, Harbor City, California, at a rate of \$20.00 per day plus transportation at 5 cents per mile; total estimated cost \$100.00; to use ferric chloride in the Mission Beach Sewage disposal plant.

250

BE IT RESOLVED by the Council of the City of San Diego, as follows: That the installation by the City Manager of traffic signals at the intersection of First Avenue and University Avenue, as requested by the Municipal Traffic Commission, the Superintendent of Schools, principals and interested parent-teachers associations, is hereby authorized and approved.

RESOLUTION NO. 68329

BE IT RESOLVED by the Council of the City of San Diego, as follows: That the petition of Ethel Burke, 1010 - 29th Street, for permission to connect another house to a 4" line now serving a two story house and a single family dwelling, con-tained in Document No. 309828, is hereby denied.

RESOLUTION NO. 68330BE IT RESOLVED by the Council of the City of San Diego, as follows: In response to inquiry from Chief of Police Geo. M. Sears, contained in Document No. 310294, it is the sentiment of the Council that they will favorably consider a reasonable request for funds to assist the Chief of Police, in connection with the 18th Annual Convention of the Peace Officers' Association of the State of California, to be held in San Diego on October 6th, 7th and 8th, 1938.

RESOLUTION NO. 68331

BE IT RESOLVED by the Council of the City of San Diego, as follows: That the matter of funds to be used for moving offices to the Civic Center is hereby referred to the City Attorney; with the suggestion that money might be released from the Civic Center Construction Fund balance of approximately \$70,000.00 for use in purchasing equipment and furniture.

RESOLUTION NO. 68332

BE IT RESOLVED by the Council of the City of San Diego, as follows: That authorization is hereby granted the City Manager to have a boat owned by John Colquhoun transported to Otay Reservoir, or other city-owned reservoirs, using City equipment. The boat is to be used in bluestoning experiments.

RESOLUTION NO. 68333

BE IT RESOLVED by the Council of the City of San Diego, as follows: That Councilman Bruce R. Stannard is hereby authorized to attend a committee meeting of the League of California Municipalities in Los Angeles, on Thursday, October 6th, 1938, at the City's expense.

I HEREBY CERTIFY that the above and foregoing is a full, true and correct copy of Resolutions Nos. 68300 to 68333 inclusive of the Resolutions of the City of San Diego, California, as passed and adopted by the Council of said City on the 4th day of October, .1938.

> J.M.ASHLEY City Clerk of the City of San Diego, California

By_____ Helen In Willing Deputy.

RESOLUTION NO. 68334

BE IT RESOLVED by the Council of the City of San Diego, as follows: That the appeal of Mary Melekov, filed in the office of the City Clerk, September 26th, 1938, under Document No. 310176, from the City Engineer's Assessment No. 1668, made to cover the costs and expenses of the work done upon 17th Street and A Street, in said City, under Resolution of Intention No. 67449, adopted by the Council April 19th, 1938, be, and the said appeal and all other appeals are hereby overruled and denied.

And the City Engineer's said Assessment No. 1668 is hereby confirmed and approved and the City Engineer of said City is hereby authorized and directed to attach his warrant thereto and record and issue the same in the manner and form provided by law. Said warrant shall bear date of this order.

> RESOLUTION NO. 68335 APPOINTING TIME AND PLACE FOR HEARING PROTESTS DIRECTING CLERK TO GIVE NOTICE OF SAID HEARING. EIGHTH AVENUE LIGHTING DISTRICT NO. 1.

WHEREAS, the City Engineer of the City of San Diego, California, having made and filed on the 10th day of October, 1938, with the Clerk of the Council of said City of San Diego, a report, in writing, as required by Resolution of Intention No. 68307, adopted by said Council on the 4th day of October, 1938, and on file in the office of the City Clerk of said City, and said Clerk having presented the said report to said Council for consideration, and said report appearing in all particulars to be in the form and substance required by law, NOW, THEREFORE,

BE IT RESOLVED by the Council of the City of San Diego, as follows:

That Wednesday, the 9th day of November, 1938, at 10:00 o'clock in the fore noon of said day, and the Council Chamber on the second floor of the City Hall, situate on the southwest corner of Fiftn Avenue and G Street, in said City of San Diego, be, and the same hereby are, appointed as the time and place for hearing protests in relation to the following proposed improvement, to-wit:

The furnishing of electric current for the lighting of the ornamental street lights located on EIGHTH AVENUE, between the northerly line of Pennsylvania Avenue produced easterly and a line parallel to and distant 125 feet north of the north line of Brookes Avenue; and on PENNSYLVANIA AVENUE, between the west line of Eighth Avenue and the east line of the Alley in Block 7, Crittenden's Addition, produced south, in the City of San Diego, California. Such furnishing of electric current shall be for the period of one year, from and including January 1, 1939, to-wit, to and including December 31, 1939.

And said Clerk of said Council is hereby directed to cause to be conspicuously posted along all streets and parts of streets and other public places and rights of way owned or held by said City where any work or improvement described in said Resolution of Intention is to be done or made, notices of the passage of said Resolution of Intention and of the filing of said report, in the manner and in the form required by law, and shall also cause a notice similar in substance to be published by two consecutive insertions in The San Diego Sun, a daily newspaper published and circulated in the City of San Diego, said newspaper being hereby designated by said Council for that purpose. And said Clerk is hereby further directed to post and publish the said notice, as above provided, at least ten days before the date set for the hearing of said protests. Passed and adopted by the said Council of the said City of San Diego, California, this 11th day of October, 1938, by the following vote, to-wit: YEAS-Councilmen: Housh, Fish, Stannard, and Mayor Benbough NAYS-Councilmen: None ABSENT-Councilmen: Crandall, Wansley and Siebert ATTEST: P.J.BENBOUGH Mayor of the City of San Diego, California J.M.ASHLEY City Clerk of the City of San Diego, California (SEAL) By FRED W. SICK Deputy. I HEREBY CERTIFY that the above and foregoing resolution was passed by the Council of the said City of San Diego, at the time and by the vote, above stated. J.M.ASHLEY City Clerk of the City of San Diego, California (SEAL) By FRED W. SICK Deputy. RESOLUTION NO. 68336 APPOINTING TIME AND PLACE FOR HEARING PROTESTS, AND DIRECTING CLERK TO GIVE NOTICE OF SAID HEARING. SEVENTH AVENUE LIGHTING DISTRICT NO. 1. WHEREAS, the City Engineer of the City of San Diego, California, having made and filed on the 10th day of October, 1938, with the Clerk of the Council of said City of San

filed on the 10th day of October, 1938, with the Clerk of the Council of said City of San Diego, a report, in writing, as required by Resolution of Intention No. 68306, adopted by said Council on the 4th day of October, 1938, and on file in the office of the City Clerk of said City, and said Clerk having presented the said report to said Council for consideration, and said report appearing in all particulars, to be in the form and substance required by law, NOW, THEREFORE,

BE IT RESOLVED by the Council of the City of San Diego, as follows:

That Wednesday, the 9th day of November, 1938, at 10:00 o'clock in the fore noon of said day, and the Council Chamber on the second floor of the City Hall, situate on the southwest corner of Fifth Avenue and G Street, in said City of San Diego, be, and the same hereby are, appointed as the time and place for hearing protests in relation to the following proposed improvement, to-wit:

The furnishing of electric current for the lighting of the ornamental street lights located on SEVENTH AVENUE, between the north line of Upas Street and a line parallel to and distant 680 feet north of the north line of Upas Street, in the City of San Diego, California.

Such furnishing of electric current shall be for a period of one year from and including January 1, 1939, to-wit, to and including December 31, 1939.

And said Clerk of said Council is hereby directed to cause to be conspicuously posted along all streets and parts of streets and other public places and rights of way owned or held by said City where any work or improvement described in said Resolution of Intention is to be done or made, notices of the passage of said Resolution of Intention and of the filing of said report, in the manner and in the form required by law, and shall also cause a notice similar in substance to be published by two consecutive insertions in The San Diego Sun, a daily newspaper published and circulated in the City of San Diego, said newspaper being hereby designated by said Council for that purpose.

And said Clerk is hereby further directed to post and publish the said notice, as above provided, at least ten days before the date set for the hearing of said protests. Passed and adopted by the said Council of the said City of San Diego, California,

this llth day of October, 1938, by the following vote, to-wit: YEAS-Councilmen: Housh, Fish, Stannard and Mayor Benbough NAYS-Councilmen: None

ABSENT-Councilmen: Crandall, Wansley and Siebert

ATTEST: P.J.BENBOUGH

Mayor of the City of San Diego, California J.M.ASHLEY

(SEAL)

City Clerk of the City of San Diego, California By FRED W. SICK

Deputy.

251

I HEREBY CERTIFY that the above and foregoing resolution was passed by the Council of the said City of San Diego, at the time and by the vote, above stated. J.M.ASHLEY

(SEAL)

City Clerk of the City of San Diego, California

By FRED W. SICK

Deputy!

RESOLUTION NO. 68337

BE IT RESOLVED by the Council of the City of San Diego, as follows: That the City Engineer is hereby directed to furnish the Council with a diagram of the property affected and benefited by the work and improvement on The Alley in Block 109, University Heights, as particularly described in Resolution of Intention No. 67683 and to be assessed to pay the expenses thereof.

RESOLUTION NO. 68338

BE IT RESOLVED by the Council of the City of San Diego, as follows: That the City Engineer is hereby directed to furnish the Council with a diagram of the property affected and benefited by the work and improvement on Landis Street between Villa Terrace and Pershing Avenue as particularly described in Resolution of Intetnion No. 67681 and to be assessed to pay the expenses thereof.

RESOLUTION NO. 68339

BE IT RESOLVED by the Council of the City of San Diego, as follows: That the City Engineer is hereby directed to furnish the Council with a diagram of the property affected and benefited by the work and improvement on Alley in Block 145, University Heights, as particularly described in Resolution of Intention No. 67685 and to be assessed to pay the expenses thereof.

BE IT RESOLVED by the Council of the City of San Diego, as follows:

That the City Engineer is hereby directed to furnish the Council with a diagram of the property affected and benefited by the work and improvement on SORIA DRIVE, as particularly described in Resolution of Intention No. 67896 and to be assessed to pay the expenses thereof.

RESOLUTION NO. 68341

BE IT RESOLVED by the Council of the City of San Diego, as follows: That the City Engineer is hereby directed to furnish the Council with a diagram of the property affected and benefited by the work and improvement on Alley in Block 8, City Heights Annex No. 2 as particularly described in Resolution of Intention No. 67855 and to be assessed to pay the expenses thereof.

RESOLUTION NO. 68342

BE IT RESOLVED by the Council of the City of San Diego, as follows:

That the subordination agreement executed by the Union Trust Company of San Diego, bearing date October 3, 1938, wherein said Union Trust Company of San Diego subordinates all its right, title and interest under a certain deed of trust executed by Earl Peck Finney and Georgiana M. Finney, dated July 27, 1936, recorded August 1, 1936 in Book 533 of Official Records, at page 467, in the office of the County Recorder of San Diego County, California, to the right of way and easement for drainage purposes heretofore conveyed to the City of San Diego through, along and across portions of Pueblo Lot 174 of the Pueblo Lands of San Diego, in the City of San Diego, County of San Diego, State of California, according to map thereof made by James Pascoe in the year 1870, filed as Miscellaneous Map 36 in the office of said County Recorder, be, and the said subordination agreement is hereby accepted on the conditions therein expressed;

And the City Clerk of said City is hereby authorized and directed to file the said subordination agreement of record in the office of the County Recorder of San Diego County, California, together with a certified copy of this resolution.

RESOLUTION NO. 68343

BE IT RESOLVED by the Council of the City of San Diego, as follows:

That the subordination agreement executed by the Union Trust Company of San Diego, bearing date October 3, 1938, wherein said Union Trust Company of San Diego subordinates all its right, title and interest under a certain deed of trust executed by Earl Peck Finney and Georgiana M. Finney, dated July 27, 1936, recorded August 1, 1936, in Book 533 of Official Records, at page 467, in the office of the County Recorder of San Diego County, California, to the right of way and easement heretofore conveyed to The City of San Diego for sewer purposes through, along and across portions of Pueblo Lot 174 of the Pueblo Lands of San Diego, in the City of San Diego, County of San Diego, State of California, according to Map thereof made by James Pascoe in the year 1870, filed as Miscellaneous Map No. 36 in the office of said County Recorder, be, and the said subordination agreement is hereby accepted on the conditions therein expressed;

And the City Clerk of said City is hereby authorized and directed to file the said subordination agreement of record in the office of the County Recoreer of San Diego County, California, together with a certified copy of this resolution.

RESOLUTION NO. 68344

BE IT RESOLVED by the Council of the City of San Diego, as follows:

That the deed of George F. McDermott and Virginia M. McDermott, executed in favor of the City of San Diego, bearing date October 3, 1938, conveying to said City an easement and right of way for sewer purposes through, along and across the north 4 feet of the west 50 feet of Lots 13 and 14, in Block "H" of Teralta Heights, Subdivision No. 2, according to Map thereof No. 1017, filed in the office of the County Recorder of San Diego, County, California, November 8, 1906, be, and the same is hereby accepted on the conditions therein expressed;

And the City Clerk of said City is hereby authorized and directed to file the said deed of record in the office of the County Recorder of San Diego County, California, together with a certified copy of this resolution.

RESOLUTION NO. 68345

BE IT RESOLVED by the Council of the City of San Diego, as follows: That the deed of Weston M. Hicks and LMinnie H. Hicks, executed in favor of The City of San Diego, bearing date September 30, 1938, conveying to said City an easement and right of way for sewer purposes through, along and across the southerly 4 feet of Lot No. 47 of Block 28, of Re-subdivision of Blocks K and L of Teralta, according to Map No. 1037 filed in the office of the County Recorder of San Diego County, California, March 8, 1907, be, and the same is hereby accepted on the conditions therein expressed; And the City Clerk of said City is hereby authorized and directed to file the said deed of record in the office of the County Recorder of San Diego County, California, together with a certified copy of this resolution.

RESOLUTION NO. 68346

BE IT RESOLVED by the Council of the City of San Diego, as follows:

That water fowl shooting be permitted on all the City reservoirs, where recreation al facilities are located, every day during the hunting season, from October 15 to November 28, 1938; provided, however, that no hunter shall use any type of out-board motor while shooting on said City reservoirs.

That during said hunting season, October 15 to November 28, 1938, no fishermen will be allowed to leave the wharf before 12:00 o'clock noon in order to fish upon said City reservoirs.

That all existing and effective City rules, regulations and ordinances governing the use of City reservoirs by the public for hunting, fishing and boating will remain effect ive and be enforced.

RESOLUTION NO. 68347

BE IT RESOLVED by the Council of the City of San Diego, as follows:

That the bills submitted by the San Diego Convention and Tourist Bureau, in the sum of \$1593.67 and being for the period from September 1st to October 7th, 1938, be, and they are hereby approved for payment, as recommended by the City Manager under Document No. 310400; and

BE IT FURTHER RESOLVED, that a requisition be and it is hereby authorized to be drawn on the Promotional Advertising Fund for said amount.

RESOLUTION NO. 68348

BE IT RESOLVED by the Council of the City of San Diego, as follows:

That permission be, and it is hereby granted to L.R.Baker, 3443 Main Street, to erect and operate a Dwelling in connection with a manufacturing building, in Zone M-1, with a side yard of 13 feet, with a rear yard of 20 feet, and with a lot coverage of 72 per cent, on Lots 37 and 38, Block 213, West Arlington Addition,

That a variance to the restrictions of Section 8a of Ordinance No. 8924, as amend ed, of the Ordinances of the City of San Diego, California, be and it is hereby granted, in so far as said restrictions relate to the property mentioned above.

RESOLUTION NO. 68349

BE IT RESOLVED by the Council of the City of San Diego, as follows:

That the City Manager is requested to inform the Chief of Police that the clause, "return of cards will be expected", in his letter accompanying pledge cards for the Community Chest campaign shall be in no wise mandatory.

RESOLUTION NO. 68350

BE IT RESOLVED by the Council of the City of San Diego, as follows: That the claim of the Southen California Telephone Company, 740 South Olive Street, Los Angeles, against the City of San Diego in the amount of \$19.40; alleged to be due on account of property damage caused when a City owned truck struck and damaged an automobile owned by the claimant; is hereby granted.

The City Auditor is hereby authorized and directed to pay \$19.40 to the Southern California Telephone Company from the Small Claims Payment Fund, in full settlement of this claim.

RESOLUTION NO. 68351

BE IT RESOLVED by the Council of the City of San Diego, as follows: That the United States Army Engineers are hereby requested to provide, in the proposed dredging program for San Diego Bay, for the proper filling for adequate bridge approaches for Harbor Drive on each side of the channel leading to the U.S.Naval Training Station:

RESOLUTION NO. 68352

BE IT RESOLVED by the Council of the City of San Diego, as follows: That Document No. 310386, a Communication from the Commandant of the 11th Naval District relative to the construction of Harbor Drive, is hereby referred to the Planning Commission and the Harbor Commission, to proceed with the submission of necessary drawings to locate Harbor Drive.

R E S O L U T I O N NO. 68353 BE IT RESOLVED by the Council of the City of San Diego, as follows: That the Purchasing Agent of the City of San Diego be, and he is hereby authorized and directed to advertise for sealed proposals or bids for furnishing The City of San Diego with 20,000 feet of 3/4" copper pipe or tubing, and 2000 feet of 1" copper pipe or tubing, in accordance with Notice to Bidders, Specifications, Bidding Instructions and Requirements, on file in the office of the City Clerk bearing Document No. 310424. Approved as to form: H.B.DANIEL.

RESOLUTION NO. 68354

BE IT RESOLVED by the Council of the City of San Diego, as follows: That the Legal Department is hereby instructed to draft a resolution authorizing the City Manager and the Chairman of the Board of Supervisors to enter into a contract with the San Diego Consolidated Gas and Electric Company for supplying electric current at the Civic Center Building.

RESOLUTION NO. 68355

BE IT RESOLVED by the Council of the City of San Diego, as follows: That the necessary expenditure of City Funds in connection with dedication exercises for the All-American Canal project in Imperial Valley on October 17th and 18th is her by authorized. This authorization is to include expenses of City Officials in connection with the trip. Use of Promotional Advertising Funds is hereby approved.

253

I HEREBY CERTIFY that the above and foregoing is a full, true and correct copy of Resolutions Nos. 68334 to 68355 inclusive of the Resolutions of the City of San Diego, California, as passed and adopted by the Council of said City on the 11th day of October, 1938.

> J.M.ASHLEY City Clerk of the City of San Diego, California

By_____ Kelen h. Willing___ Deputy.

RESOLUTION NO. 68356

BE IT RESOLVED by the Council of the City of San Diego, as follows: That the protest of Emma L. Hille, filed in the office of the City Clerk, October 18th, 1938, under Document No. 310504, against the district for furnishing electric current for EL CAJON BOULEVARD LIGHTING DISTRICT NO. 1, be and the said protest is hereby overruled and denied.

RESOLUTION NO. 58357

EL CAJON BOULEVARD LIGHTING DISTRICT NO. 1.

BE IT RESOLVED by the Council of the City of San Diego, as follows:

That the proposed assessment of the total amount of the costs and expenses of the work or improvement of furnishing electric current for the lighting of EL CAJON BOULE-VARD, between the west line of Texas Street and the west line of Fairmount Avenue, in the

254

City of San Diego, California, made and filed with the Clerk of said Council by the City Engineer of said City of San Diego, and which said proposed assessment is contained in the document entitled, "Engineer's Report and Assessment for El Cajon Boulevard Lighting District No. 1," filed in the office of said City Clerk September 12, 1938, be, and the same is hereby confirmed.

BE IT FURTHER RESOLVED, that the report of said City Engineer, heretofore made and filed with the Clerk of said Council, being contained in said document hereinabove referred to, be, and the same is hereby adopted as a whole.

RESOLUTION OF AWARD NO. 68358 DWIGHT STREET

RESOLVED, that the Council of the City of San Diego, California, having in open session on the 11th day of October, 1938, opened, examined and publicly declared all sealed proposals or bids for the following work to be done and improvement to be made in said City, to-wit:

All the street work and improvement described in Resolution of Intention No. 68042, adopted by the Council on August 16, 1938, and on file in the office of the City Clerk of said City for the grading, paving and otherwise improving of DWIGHT STREET, in the City of San Diego, California, within the limits and as particularly described in said Resolution of Intention.

For a particular description of the work reference is hereby made to said Resolution of Intention.

The costs and expenses of said work and improvement are to be assessed upon the district which is more particularly described in said Resolution of Intention.

The said Council determined that serial bonds extending over a period ending nine years from the second day of January next succeeding the fifteenth day of the next October following their date, bearing interest at the rate of six per cent. per annum, shall be issued to represent assessment of twenty-five dollars or more for the expenses of said work and improvement, as provided by the Improvement Act of 1911, and amendments thereto.

For further particulars, reference is hereby made to said Resolution of Intention

Said Council hereby rejects all of said proposals or bids, except the next herein mentioned, and hereby awards the contract for said work or improvement to the lowest, regular responsible bidder, to-wit: To R.E. Hazard & Sons at the prices named in its bid, for said work, on file in the office of the Clerk of said City of San Diego, to-wit:

The City Clerk of said City is hereby directed to cause a notice of this award to be published twice in the San Diego Sun, a daily newspaper published and circulated in said City, and hereby designated for that purpose by said Council.

Passed and adopted by the said Council of the said City of San Diego, California, this 19th day of October, 1938, by the following vote, to-wit: YEAS-Councilmen: Crandall, Wansley, Housh, Fish, Stannard and Mayor Benbough

NAYS-Councilmen: None ABSENT-Councilman: Siebert

ATTEST: P.J. BENBOUGH

Mayor of the City of San Diego, California. J.M.ASHLEY

City Clerk of the City of San Diego, California By CLARK M. FOOTE, JR

(SEAL)

Deputy;

I HEREBY CERTIFY that the above and foregoing resolution was passed by the Council of the said City of San Diego, at the time and by the vote, above stated.

(SEAL)

223

J.M.ASHLEY City Clerk of the City of San Diego, California By CLARK M. FOOTE, JR

Deputy.

RESOLUTION OF AWARD NO. 68359 ALLEY IN BLOCK 4, WILSHIRE PLACE.

RESOLVED, that the Council of the City of San Diego, California, having in open session on the 11th day of October, 1938, opened, examined and publicly declared all sealed proposals or bids for the following work to be done and improvement to be made in said City, to-wit:

All the street work and improvement described in Resolution of Intention No. 68044, adopted by the Council on August 16, 1938, and on file in the office of the City Clerk of said City for the grading, paving and otherwise improving of the ALLEY IN BLOCK 4, WILSHIRE PLACE, in the City of San Diego, California, within the limits and as particularly described in said Resolution of Intention.

For a particular description of the work reference is hereby made to said Resolution of Intention.

The costs and expenses of said work and improvement are to be assessed upon the district which is more particularly described in said Resolution of Intention.

The said Council determined that serial bonds extending over a period ending nine years from the second day of January next succeeding the fifteenth day of the next October following their date, bearing interest at the rate of six per cent. per annum, shall be issued to represent assessments of twenty-five dollars or more for the expenses of said work and improvement, as provided by the Improvement Act of 1911, and amendments thereto. For further particulars, reference is hereby made to said Resolution of Intention Said Council hereby rejects all of said proposals or bids, except the next herein mentioned, and hereby awards the contract for said work or improvement to the lowest, regular responsible bidder, to-wit: To V.R.DENNIS, an individual doing business as V.R.DENNIS CONSTRUCTION COMPANY, at the prices named in his bid, for said work, on file in the office of the Clerk of said City of San Diego, to-wit:

Excavation, per cubic yard, \$ 0.30 Preparation of subgrade, per square foot, \$ 0.01 Pavement, per square foot, \$ 0.16 6" cast iron water main, together with

fittings, connections and appurtenances,

The City Clerk of said City is hereby directed to cause a notice of this award to be published twice in the San Diego Bun, a daily newspaper published and circulated in said City, and hereby designated for that purpose by said Council.

Passed and adopted by the said Council of the said City of San Diego, California, this 19th day of October, 1938, by the following vote, to-wit: YEAS-Councilmen: Crandall, Wansley, Housh, Fish, Stannard, Siebert and Mayor Benbough NAYS-Councilmen: None ABSENT-Councilmen: None ATTEST: P.J.BENBOUGH Mayor of the City of San Diego, California. J.M.ASHLEY (SEAL) City Clerk of the City of San Diego, California By CLARK M. FOOTE, JR Deputy. I HEREBY CERTIFY that the above and foregoing resolution was passed by the Council of the said City of San Diego, at the time and by the vote, above stated. J.M.ASHLEY (SEAL) City Clerk of the City of San Diego, California By CLARK M. FOOTE, JR Deputy. RESOLUTION ORDERING WORK NO. 68360 ALBERT STREET RESOLVED, by the Council of the City of San Diego, California, that the public interest and convenience of said City require the work hereinafter described to be done, and the time prescribed during which objections to said work and improvement might be made having expired, and no objection thereto having been made, and said Council hereby finding that no assessment is necessary therefor: NOW, THEREFORE, the said Council hereby orders the following work to be done in said City, to-wit: The closing of ALBERT STREET, for its full width, between the north line of Myrtle Avenue and the easterly prolongation of the south line of the Alley in Block 232, University Heights, in the City of San Diego, California; And the said portion of said street is hereby closed. Passed and adopted by the said Council of the said City of San Diego, California, this 19th day of October, 1938, by the following vote, to-wit: YEAS-Councilmen: Crandall, Wansley, Housh, Fish, Stannard, Siebert and Mayor Benbough NAYS-Councilmen: None ABSENT-Councilmen: None ATTEST: P.J.BENBOUGH Mayor of the City of San Diego, California J.M.ASHLEY City Clerk of the City of San Diego, California (SEAL) By CLARK M. FOOTE, JR Deputy. I HEREBY CERTIFY that the above and foregoing resolution was passed by the Council of the said City of San Diego, at the time and by the vote, above stated. J.M.ASHLEY City Clerk of the City of San Diegol; California (SEAL) By CLARK M. FOOTE, JR Deputy. RESOLUTION NO. 68361 DIRECTING NOTICE INVITING SEALED PROPÓSALS. LA PLAYA LIGHTING DISTRICT NO. 1. BE IT RESOLVED by the Council of the City of San Diego, California, as follows: That the City Clerk of the City of San Diego, California, be, and he hereby is, directed to publish for two days, in the newspaper hereinafter designated, in the manner and form required by law, notice inviting sealed proposals or bids for doing all of the following work, to-wit: The furnishing of electric current for the lighting of the ornamental street lights located on the following streets, in the City of San Diego, California, to-wit: The westerly side of SAN GORGÓNIO STREET, between the westerly prolongation of the southerly line of Block 127, La Playa and the westerly prolongation of the northerly line of Block 150, La Playa; LA CRESENTIA DRIVE, for its entire length; and SAN REMO WAY, for its entire length; Such furnishing of electric current shall be for a period of one year from and including November 25, 1938, to-wit, to and including November 24, 1939. All of said work shall be done strictly in accordance with the plans and specifications contained in the report of the City Engineer of said City, being document entitled, "Engineer's Report and Assessment for La Playa Eighting District No. 1," filed August 26, 1938 in the office of the City Clerk of said City. That THE SAN DIEGO SUN, a daily newspaper, published and circulated and of general circulation in said City of San Diego, is hereby designated as the newspaper in which said notice inviting sealed proposals for doing the said work, shall be published, in the manner and form, and by the persons required by law. Passed and adopted by the said Council of the said City of San Diego, California, this 19th day of October, 1938, by the following vote, to-wit: YEAS-Councilmen: Crandall, Wansley, Housh, Fish, Stannard, Siebert and Mayor Benbough NAYS-Councilmen: None ABSENT-Councilmen: None 2 ATTEST: P.J.BENBOUGH • • • Mayor of the City of San Diego, California J.M.ASHLEY (SEAL) City Clerk of the City of San Diego, California By CLARK M. FOOTE, JR Deputy. I HEREBY CERTIFY that the above and foregoing resolution was passed by the Council of the said City of San Diego, at the time and by the vote above stated. J.M.ASHLEY (SEAL) City Clerk of the City of San Diego, California By CLARK M. FOOTE, JR Deputy.

25<u>5</u>

RESOLUTION NO. 68362

DIRECTING NOTICE INVITING SEALED PROPOSALS. LOGAN

AVENUE LIGHTING DISTRICT NO. 1.

BE IT RESOLVED by the Council of the City of San Diego, California, as follows: That the City Clerk of the City of San Diego, California, be, and he hereby is, directed to publish for two days, in the newspaper hereinafter designated, in the manner and form required by law, notice inviting sealed proposals or bids for doing all of the following work, to-wit:

The furnishing of electric current for the lighting of the ornamental street lights located on the following streets in the City of San Diego, California, to-wit:

LOGAN AVENUE, between the northwesterly line of Evans Street and the easterly line of 26th Street; and

26TH STREET, between the westerly prolongation of the southerly line of Marcy Avenue and the northerly line of National Avenue.

Such furnishing of electric current shall be for a period of one year from and including November 16, 1938, to-wit, to and including November 15, 1939. All of said work shall be done strictly in accordance with the plans and speci-

fications contained in the report of the City Engineer of said City, being document entitled, "Engineer's Report and Assessment for Logan Avenue Lighting District No. 1," filed August 22, 1938 in the office of the City Clerk of said City.

That THE SAN DIEGO SUN, a daily newspaper, published and circulated and of general circulation in said City of San Diego, is hereby designated as the newspaper in which said notice inviting sealed proposals for doing the said work, shall be published, in the manner and form, and by the persons required by law.

Passed and adopted by the said Council of the said City of San Diego, California, this 19th day of October, 1938, by the following vote, to-wit:

YEAS-Councilmen: Crandall, Wansley, Housh, Fish, Stannard, Siebert and Mayor Benbough NAYS-Councilmen: None

ABSENT-Councilmen: None

ATTEST: P.J.BENBOUGH

Mayor of the City of San Diego, California. J.M.ASHLEY

(SEAL)

City Clerk of the City of San Diego, California By CLARK M. FOOTE, JR

City Clerk of the City of San Diego, California By CLARK M. FOOTE, JR

Deputy.

Deputy. I HEREBY CERTIFY that the above and foregoing resolution was passed by the Council of the said City of San Diego, at the time and by the vote above stated. J.M.ASHLEY

(SEAL)

RESOLUTION NO. 68363

ALLEY IN BLOCK 1, NORTH HIGHLAND PARK. BE IT RESOLVED by the Council of the City of San Diego, California, that it con-templates the passage of a resolution of intention to make certain improvements for which an assessment will be levied, and that it is hereby determined as follows:

1. That the proposed improvement consists of the grading, paving and otherwise improving of the ALLEY IN BLOCK 1, NORTH HIGHLAND PARK, between the northeasterly line of Boundary Street and the southerly prolongation of the east line of Lot 20, said Block 1. 2. That the boundary of the proposed district of lands to be assessed to pay the

costs and expenses of said contemplated improvement is shown upon that certain plat on file in the office of the City Clerk of said City under Document No. 310392. Reference is hereby made to said plat for a particular description of such district.

3. That said proposed improvement and said proposed assessment is to be done and made under the provisions of that certain act of the legislature of California commonly known and designated as the "Improvement Act of 1911" (Statutes of 1911, p. 730), and amendments thereto.

4. That, after considering the preliminary report of the City Engineer thereon and having determined the above matters, the initial view of this Council is that the said contemplated improvement is one in which the probable assessments will not exceed the limitations set up by the "Special Assessment, Investigation, Limitation and Majority Protest Act of 1931."

BE IT FURTHER RESOLVED, that the City Clerk of said City of San Diego be, and he is hereby authorized and directed to mail, prepaid, post cards, each with an addressed reply post card attached thereto, with the return postage thereon guaranteed, giving notice of said contemplated action, by addressing and mailing said cards to each person to whom land in the proposed assessment district is assessed on the last equalized County Assessment Roll, at his address as shown upon such roll, and to any person, whether owner in fee or having a lien upon, or legal or equitable interest in any land within said proposed district who has filed his name and address and the designation of the land in which he is interested with the said City Clerk. Said return post card as sent out shall be addressed to the City Clerk of San Diego; said Clerk shall file his affidavit of mailing such notices and must include therein a list of the names and addresses to whom such notices were sent, all in manner and form as provided by law.

256

Passed and adopted by the said Council of the said City of San Diego, California, this 19th day of October, 1938, by the following vote, to-wit: YEAS-Councilmen: Crandall, Wansley, Housh, Fish, Stannard, Siebert and Mayor Benbough NAYS-Councilmen: None ABSENT-Councilmen: None

ATTEST: P.J.BENBOUGH Mayor of the City of San Diego, California J.M.ASHLEY (SEAL) City Clerk of the City of San Diego, California By CLARK M. FOOTE, JR Deputy. I HEREBY CERTIFY that the above and foregoing resolution was passed by the Council of the said City of San Diego, at the time and by the vote, above stated. J.M.ASHLEY City Clerk of the City of San Diego, California (SEAL) By CLARK M. FOOTE, JR Deputy.

RESOLUTION OF INTENTION NO. 68364

RESOLUTION OF INTENTION TO DISCONTINUE THE USE OF LAND

FOR PARK PURPOSES, AND TO CALL A SPECIAL ELECTION TO SUBMIT TO THE QUALIFIED ELECTORS THE QUESTION OF THE

DISCONTINUANCE OF THE USE OF SUCH LAND AS A PUBLIC PARK.

WHEREAS, The City of San Diego is the owner in fee of Pueblo Lots 1136 and 1143 of the Pueblo Lands of the City of San Diego, which property has heretofore been set aside and placed in use by The City of San Diego as a public park; and

WHEREAS, the public interest and convenience now require the discontinuance of the use of a portion of said land as a public park; and

WHEREAS, in the furtherance of the public interest and convenience, it is desired to abandon a portion of said property as a public park and to devote the said portion to another needed public use; and

WHEREAS, the discontinuance and abandonment of the use of such portion of said park lands as a park will not cause the reversion of any such lands to any private ownership and will not cause the forfeiture of the ownership thereof in fee by The City of San Diego; and

WHEREAS, such portion of the park lands to be abandoned as a park was not acquired in any proceeding wherein a local assessment based on benefits was levied to provide funds for the acquisition thereof, nor was the same acquired for park purposes by the expenditure of any moneys derived from the sale of bonds authorized for park purposes; NOW, THEREFORE,

BE IT RESOLVED by the Council of the City of San Diego, as follows:

That the public interest and convenience of said City require the discontinuance of the use as a public park of that portion of the lands owned by said City, known as "Balboa Park," more particularly described as follows:

All that portion of Balboa Park, in the City of San Diego, County of San Diego, State of California, located in Pueblo Lots 1136 and 1143 of the Pueblo Lands of The City of San Diego, particularly bounded and described as follows:

Commencing at the corner common to Pueblo Lots 1143, 1144, 1147 and 1148 of the Pueblo Lands of San Diego, according to the map thereof made by James Pascoe in 1870, a cer-tified copy of which is on file as Miscellaneous Map No. 36, in the office of the County Recorder of San Diego County, California; thence north 0° 01' 40" east along the west line of Pueblo Lot 1143 a distance of 1500.00 feet to a point; thence south 89° 58' 20" east, a distance of 1377.50 feet to the southeast corner of that certain tract of land conveyed to the United States of America by The City of San Diego by deed dated September 3rd, 1919, and recorded in Book 867 of Deeds, at page 302, Records of said County Recorder, the TRUE POINT OF COMMENCEMENT, said point being also the northeast corner of that certain tract of land conveyed to the United States of America by The City of San Diego by deed dated February 27th, 1926, and recorded in Book 1332 of Deeds, at page 323, et seq., Records of said County Recorder; thence north 0° 01' 40" east along the east line of said tract of land conveyed to the United States of America by deed dated September 3rd, 1919, a distance of 478.23 feet to a point thereon distant 911.96 feet south 0° 01' 40" west from the northeasterly corner of said tract of land conveyed to the United States of America by deed dated September 3rd,1919; thence south 63° 41' 33" east a distance of 897.87 feet to the point of a tangent curve con caved southwesterly having a radius of 244.72 feet; thence southeasterly along the arc of said curve a distance of 259.84 feet to the point of a compound curve having a radius of 180.00 feet; thence southerly along the arc of said compound curve a distance of 101.00 feet to a point; thence south 29° 17' 40" west, tangent to said compound curve a distance of 156.77 feet to the point of a tangent curve concaved northwesterly having a radius of 500.00 feet; thence southwesterly along the arc of the last described curve a distance of 96.43 feet to a point; thence south 40° 20' 40" west, tangent to the last described curve, a dis-tance of 986.94 feet to the point of a tangent curve concaved northerly having a radius of 200.00 feet; thence westerly along the arc of the last described curve a distance of 257.51 feet to a point; thence north 65° 53' 02" west, tangent to the last described curve, a distance of 229.38 feet to the point of a tangent curve concaved northeasterly having a radius of 200.00 feet; thence northwesterly along the arc of the last described curve a distance of 111.63 feet to a point; thence north 33° 54' 19" west, tangent to the last described curve a distance of 708.53 feet to the point of a tangent curve concaved northeasterly having a radius of 500.00 féet; thence northwesterly along the arc of the last described curve a distance of 87.34 feet to a point; thence north 23° 53' 50" west tangent to the last described curve a distance of 211.99 feet to the southwesterly corner of that certain tract of land leased to the United States of America by The City of San Diego by lease dated August 24th, 1937, and recorded in Book_10 of Leases, at page 38, Records of the City Clerk of The City of San Diego; thence south 62° 58' 10" east along the southwesterly line of said tract of land leased to the United States of America a distance of 391.00 feet to the south easterly corner thereof; said corner being also the southwesterly corner of that certain tract of land heretofore mentioned and conveyed to the United States of America by said deed dated February 27th, 1926; thence southeasterly, easterly, northeasterly, and northerly along the boundary line of the last mentioned tract of land deeded to the United States of America to the northeast corner thereof by the following described courses and distances; south 50° 51' 12" east, a distance of 284.80 feet to the point of a tangent curve, convaved northwest erly having a radius of 90.00 feet; thence southeasterly, easterly and northeasterly along the arc of the last described curve a distance of 191.27 feet to a point; thence north 7° 22' 46" east, tangent to the last described curve a distance of 122.56 feet to a point; thence north 19° 57' 27" east a distance of 190.44 feet to a point; thence north 39° 25' 13" east a distance of 169.23 feet to a point; thence north 0° 01' 40" east a distance of 90.00 feet to the true point of commencement, containing 32.93 acres, more or less. That the public interest and convenience of said City require that the portion of Balboa Park above described be used for another public purpose, to-wit: Use by the United States Government in connection with and as a part of the Naval Hospital now being operated and maintained by said United States Government; and that it is proposed by the Council of The City of San Diego, upon the discontinuance of the use of said real property as a public park, to convey the same to the United States Government for use in connection with the present existing Naval Hospital.

257

That the Council of the City of San Diego intends to call a special election to submit to the qualified electors of The City of San Diego the question of the discontinuance of the use of said Balboa Park hereinabove described as a public park.

BE IT FURTHER RESOLVED that the Council of the City of San Diego does hereby fix a time and place for hearing, considering and deciding upon anywritten protests that may be filed by persons particularly interested in the proposed discontinuance of the use of said lands for park purposes; andit is therefore hereby resolved that said public hearing shall take place in the Council Chamber in the City Hall of the City of San Diego on the 22nd day of November, 1938, at 10:00 o'clock A.M.

BE IT FURTHER RESOLVED, that the Clerk of the City of San Diego shall cause this resolution to be published twice in The San Diego Sun, the City official newspaper, said publication to be made and completed on or before the 1st day of November, 1938.

BE IT FURTHER RESOLVED, that the Director of Public Works of the City of San Diego be, and he is hereby authorized and directed to cause notices of the adoption of this resolution to be prepared and conspicuously posted along the exterior boundaries of the area

herein described proposed to be discontinued and abandoned as a public park. Said notices so posted shall be headed "Notice of Proposed Discontinuance of Public Park Lands," in letters not less than one inch in height, and shall in legible characters state the fact and date of the adoption of this resolution, and shall contain a description of the land proposed to be discontinued and abandoned as a public park and the name by which such public park is commonly known, and the disposition which it is proposed to make of such park lands. Such notice shall also contain a statement of the date, hour and place when and where any and all persons having any objection to the proposed abandonment and discontinuance may appear before the Council and show cause why the use of the land therein described for park purposes should not be discontinued, in accordance with this resolution. Such notices shall be posted along the exterior boundaries of the land herein and hereby proposed to be discontinued as a public park at not more than three hundred (300) feet in distance apart, and there shall be not less than three (3) such notices in all. Such posting shall be completed on or before the 1st day of November, 1938. Approved as to form by: H.B.DANIEL Passed and adopted by the said Council of the said City of San Diego, California, this 19th day of October, 1938, by the following vote, to-wit: YEAS-Councilmen: Crandall, Wansley, Housh, Fish, Stannard, Siebert and Mayor Benbough NAYS-Councilmen: None ABSENT-Councilmen: None ATTEST: P.J.BENBOUGH Mayor of the City of San Diego, California J.M.ASHIEY City Clerk of the City of San Diego, California (SEAL) By CLARK M. FOOTE, JR Deputy. I HEREBY CERTIFY that the above and foregoing resolution was passed by the Council of the said City of San Diego, at the time and by the vote, above stated. J.M.ASHLEY (SEAL) City Clerk of the City of San Diego, California By CLARK M. FOOTE, JR Deputy. RESOLUTION NO. 68365 BE IT RESOLVED by the Council of the City of San Diego, as follows: That the City Clerk is hereby authorized to deliver, without charge, one copy of the Book of Codified ordinances to the State Board of Equalization, c/o Louis C. Maire. RESOLUTION NO. 68366 BE IT RESOLVED by the Council of the City of San Diego, as follows: That the Diagram of the property affected or benefited by the work of improvement to be done on The Alley in Block 109, University Heights, in said City of San Diego, as described in Resolution of Intention No. 67683, and to be assessed to pay the expenses there-of, which said diagram has been made by the City Engineer of the City of San Diego, California, pursuant to directions from this Council, and which said diagram is dated October 11th 1938, be, and the same is hereby approved. And the Clerk of said City is directed at the same time of this approval, to certify the fact and date thereof, and to immediately deliver said diagram so certified to the · · · · · · · City Engineer of said City. RESOLUTION NO. 68367 BE IT RESOLVED by the Council of the City of San Diego, as follows: That the Diagram of the property affected of benefited by the work of improvement to be done on The Alley in Block 145, University Heights, in said City of San Diego, as de-scribed in Resolution of Intention No. 67685, and to be assessed to pay the expenses there-of, which said diagram has been made by the City Engineer of the City of San Diego, Califor nia, pursuant to directions from this Council, and which said diagram is dated October 11th 1938, be, and the same is hereby approved. And the Clerk of said City is directed at the same time of this approval, to certify the fact and date thereof, and to immediately deliver said diagram so certified to the City Engineer of said City. RESOLUTION NO. 68368 BE IT RESOLVED by the Council of the City of San Diego, as follows:

That the Diagram of the property affected of benefited by the work of improvement to be done on Landis Street in said City of San Diego, as described in Resolution of Intention No. 67681, and to be assessed to pay the expenses thereof, which said diagram has been made by the City Engineer of the City of San Diego, California, pursuant to directions from this Council, and which said diagram is dated October 11th, 1938, be, and the same is hereby approved.

And the Clerk of said City is directed at the same time of this approval, to certify the fact and date thereof, and to immediately deliver said diagram so certified to the City Engineer of said City.

RESOLUTION NO. 68369

BE IT RESOLVED by the Council of the City of San Diego, as follows:

That the City Engineer is hereby directed to furnish the Council with a diagram of the property affected and benefited by the work and improvement on Alley in Block "A" Sterlingworth, as particularly described in Resolution of Intention No. 67894 and to be assessed to pay the expenses thereof.

RESOLUTION NO. 68370

BE IT RESOLVED by the Council of the City of San Diego, as follows:

That the deed of H.G.Fenton Material Company, bearing date October 6, 1938, conveying to said City an easement and right of way for street purposes through, along and across portions of Lots 1 to 16, both inclusive, and Lots 39 to 44, both inclusive, Block 32, Marilou Park, according to the Map thereof No. 517, filed in the office of the County Recorder of San Diego County, California; and a portion of Block 39, Marilou Park, according to said Map thereof No. 517, be, and the same is hereby accepted on the conditions therein expressed; and the lands therein conveyed are hereby set aside and dedicated to the public use as and for a public street, and the same is hereby named HOME AVENUE; And the City Clerk of said City is hereby authorized and directed to file the said deed of record in the office of the County Recorder of San Diego County, California, together with a certified copy of this resolution. 259

RESOLUTION NO. 68371

BE IT RESOLVED by the Council of the City of San Diego, as follows: That the deed of Investment Securities Corporation, bearing date September 27, 1938, conveying to said City an easement and right of way for street purposes through, along and across portions of Lots 12 to 21, both inclusive, Block 26, Marilou Park, according to the Map thereof No. 517, filed in the office of the County Recorder of San Diego County, California; and portions of Lots 1 to 6, both inclusive, Block 25, said Marilou Park; and portions of Lots 1 to 8, both inclusive, Block 22, said Marilou Park; and portions of the southeast quarter of Lot 5 and Lot 4, Ex Mission Lands of San Diego, also known as Horton's Purchase, according to the Map thereof No. 283 filed in the office of said County Recorder, be, and the same is hereby accepted on the conditions therein expressed; and the lands therein conveyed are hereby set aside and dedicated to the public use as and for a public street, and the same are hereby named HOME AVENUE;

And the City Clerk of said City is hereby authorized and directed to file the said deed of record in the office of the County Recorder of San Diego County, California, togeth er with a certified copy of this resolution.

RESOLUTION NO. 68372

BE IT RESOLVED by the Council of the City of San Diego, as follows: That the deed of O.D.Arnold and Ethel Arnold, executed in favor of the City of San Diego, bearing date October 13, 1938, conveying to said City an easement and right of way for sewer purposes through, along and across the southeasterly 2 feet of Lot 12, in Block 69, also the southeasterly 2 feet of the northeasterly 7 feet of Torrence Street ad-

joining said Lot 12 on the southwest, as closed by Resolution No. 17693 of the Common Council of the City of San Diego; also, the northwesterly 2 feet of that portion of Fremont Street adjoining said Lot 12 on the southeast, as closed by Resolution No. 25280 and No. 26137 of the Common Council of the City of San Diego, all being in Middletown Addition, according to Map thereof on file in the office of the County Clerk of said San Diego County, in an action entitled "Wm. Roard et al vs. Jno. F. Forward et al," be, and the same is hereby accepted on the condition therein expressed;

And the City Clerk of said City is hereby authorized and directed to file the said deed of record in the office of the County Recorder of San Diego County, California, together with a certified copy of this resolution.

RESOLUTION NO. 68373

BE IT RESOLVED by the Council of the City of San Diego, as follows: That the Park Director is hereby authorized to issue an occupancy permit to Mr. N.E.Salisbury for use of the north wing of the Food and Beverage Building as a work room in which to construct exhibits for the San Francisco World's Fair. It is understood the exhibits to be constructed will include diaramas, relief maps and pictorial exhibits of San Diego County's resources and recreational facilities.

RESOLUTION NO. 68374

BE IT RESOLVED by the Council of the City of San Diego, as follows: That the City Attorney is hereby requested to prepare an Ordinance requiring the approval of the Planning Commission upon the exterior design of all new buildings to be located in portions of Ocean Beach, as petitioned for in Document No. 310079.

RESOLUTION NO. 68375

BE IT RESOLVED by the Council of the City of San Diego, as follows: That the petitions contained in Document Nos. 310407 and 310408, for paving Alleys in Block 111, University Heights, are hereby granted.

The City Engineer is hereby authorized and directed to furnish a description of the district of lands to be assessed; the improvement of both alleys to be awarded under one contract.

RESOLUTION NO. 68376

BE IT RESOLVED by the Council of the City of San Diego, as follows: That permission is hereby granted to San Diego Post #6, American Legion, by John H. Briel, to use and install open type temporary electric wiring and lighting equipment in connection with Crafts 20 Big Shows, in the 1900 Block on National Avenue, from October 18th to 23rd, inclusive; illumination electrical permit free; inspection free; subject to the following:

Thatall electrical equipment and electrical wiring is installed in a safe and substantial manner.

That all equipment and electrical wiring be subject to inspection and approval by the City Inspection Department.

That all equipment and electrical wiring be approved and designed for the purpose used.

RESOLUTION NO. 68377

BE IT RESOLVED by the Council of the City of San Diego, as follows:

That permission be, and it is hereby granted to Lee G. Couts, c/o Starling Watson, 632 Commonwealth Building, to erect a residence and garage not less than five feet from the property line on Ibis Street, provided a setback of fifteen feet is maintained along Walnut Avenue, on the westerly fifty feet of Lots 1 to 3, Block 406, Resubdivision of Pueblo Lot 1122.

That the provisions of Setback Ordinance No. 12321 of the Ordinances of the City of San Diego, California, be and they are hereby suspended in so far as they relate to the property mentioned above.

RESÓLUTION NO. 68378

. . . .

BE IT RESOLVED by the Council of the City of San Diego, as follows: That, providing the building is kept fifteen feet from the property line on Kingsley Street, permission is hereby granted to Harry R. Faulkner, 4916 Uvada Place, to erect a single family residence not closer to the property line on Rosecrans Street than fifteen feet, on Lot 8 and a portion of Lot 7, Block 303, Mannasse and Schiller Addition.

That the provisions of Setback Ordinance No. 12321, of the ordinances of the City of San Diego, California, be and they are hereby suspended, in so far as they relate to the property mentioned above.

RESOLUTION NO. 68379

BE IT RESOLVED by the Council of the City of San Diego, as follows: That the City Attorney is hereby requested to prepare an Ordinance requiring the approval of the Planning Commission upon the exterior design of all new buildings to be located in portions of Old San Diego, as petitioned for under Document No. 310494.

RESOLUTION NO. 68380

BE IT RESOLVED by the Council of the City of San Diego, as follows:

That a revocable permit, subject to an agreement by the owner to remove the structure when requested to do so by the Council, is hereby granted to Foster and Kleiser Company to erect a Poster Panel not closer to the property line on University Avenue than 13 feet, on Lot 5, Block "C", Estudillo & Capron's Subdivision.

That the provisions of Setback Ordinance No. 1212, New Series, of the Ordinances of the City of San Diego, California, be and they are hereby suspended, in so far as they relate to the property mentioned above and subject to the revocable permit agreement.

RESOLUTION NO. 68381

BE IT RESOLVED by the Council of the City of San Diego, as follows:

That, subject to the Planning Commission passing upon the exterior design of the structure, permission is hereby granted to Amy Difley, 3118 Dale Street, to erect an apart-ment over a garage in Zone R-1, on the north 40 feet of Lots 21 to 24, Block A, Wallace Heights.

That a variance to the restrictions of Ordinance No. 13175, of the Ordinances of the City of San Diego, California, be and it is hereby granted, in so far as said restrictions relate to the property mentioned above.

RESOLUTION NO. 68382

BE IT RESOLVED by the Council of the City of San Diego, as follows: That permission is hereby granted to the Ocean Beach. Co-ordinating Council, by Bonnie Craft, 1852 Cable Street, to temporarily close Santa Monica Avenue, between Abbott and Bacon Streets, on the evening of October 31st, 1938, for the purpose of holding a dance. A free license is also granted this organization for holding said dance.

RESOLUTION NO. 68383

BE IT RESOLVED by the Council of the City of San Diego, as follows: The situation that exists regarding Washington Street and Rosecrans Street contracts is hereby referred to the City Manager and the interested City departments for check ing.

RESOLUTION NO. 68384

BE IT RESOLVED by the Council of the City of San Diego, as follows: That John S. Siebert is hereby appointed by the Council as City member of a committee on Civic Center Buildings and Grounds.

RESOLUTION NO. 68385

BE IT RESOLVED by the Council of the City of San Diego, as follows: That the claim of Jack Trousdale, Sr., filed on September 15th, 1938, against the City of San Diego in the amount of \$1153.50; for and on behalf of himself, also for and on behalf of his son, Jack Trousdale, Jr.; said amount alleged to be due him on account of his automobile skidding and over-turning on Eleventh Avenue in Balboa Park, said accident causing both property damage and personal injuries to Jack Trousdale, Jr.; be and said claim is hereby denied.

RESOLUTION NO. 68386

BE IT RESOLVED by the Council of the City of San Diego, as follows: "That fifteen days' leave of absence, starting October 18th, 1938, is hereby granted City Manager R.W.Flack, with permission to leave the State.

RESOLUTION NO. 68387

BE IT RESOLVED by the Council of the City of San Diego, as follows: That the City Manager be, and he is hereby authorized and directed to join with the Chairman of the Board of Supervisors of the County of San Diego, in entering into a contract with the San Diego Consolidated Gas & Electric Company for supplying electric current at the Civic Center Building.

I HEREBY CERTIFY that the above and foregoing is a full, true and correct copy of Resolutions Nos. 68356 to 68387 inclusive of the Resolutions of the City of San Diego, California, as passed and adopted by the Council of said City on the 19th day of October, 1938. J.M.ASHLEY

City Clerk of the City of San Diego, California

By_____ Helen In. Willig____ Deputy.

RESOLUTION OF AWARD NO. 68388 ROSEVILLE LIGHTING DISTRICT NO. 1.

RESOLVED that the Council of the City of San Diego, California, having in open session on the 11th day of October, 1938, opened, examined and publicly declared all sealed proposals or bids offered for doing the following work, to-wit:

The furnishing of electric current for the lighting of the ornamental street lights located on the following streets in the City of San Diego, California, to-wit:

WOLTAIRE STREET, between Clove Street and Plum Street; WHITTIER STREET, between Clove Street and Locust Street;

XENOPHON STREET, between Clove Street and Willow Street;

YONGE STREET, between Clove Street and Willow Street;

EDITH LANE, for its entire length;

PLUM STREET, between Udal Street and Yonge Street;

WILLOW STREET, between Voltaire Street and Whittier Street;

Such furnishing of electric energy shall be for a period of one year from and including October 15, 1938, to-wit, to and including October 14, 1939.

All of said work shall be done strictly in accordance with the plans and specifications contained in the report of the City Engineer of said City, being document entitled, "Engineer's Report and Assessment for Roseville Lighting District No. 1", filed August 1, 1938 in the office of the City Clerk of said City.

Said Council hereby rejects all of said proposals or bids, except the next herein mentioned, and hereby awards the contract for said work to the lowest responsible bidder, to-wit: To: SAN DIEGO CONSOLIDATED GAS & ELECTRIC COMPANY, at the prices specified in its bid for said work, on file in the office of the Clerk of said City of San Diego, to-wit: TWO HUNDRED THIRTY-ONE DOLLARS (\$231.00).

And said Council does hereby require and fix the sum of FIFTY-EIGHT DOLLARS (\$58.00) as the penal sum of the undertaking to be given for the faithful performance of the contract for the doing of said work.

The Clerk of said City of San Diego is hereby directed to serve written notice upon the said SAN DIEGO CONSOLIDATED GAS & ELECTRIC COMPANY, the bidder depositing the said lowest responsible bid, that the contract has been awarded to said bidder, for the doing of said work.

AND BE IT FURTHER RESOLVED that a majority of the members of the Council of said City of San Diego be, and they are, authorized and directed to enter into said contract with said SAN DIEGO CONSOLIDATED GAS & ELECTRIC COMPANY on behalf of said City of San Diego.

Passed and adopted by the said Council of the said City of San Diego, California, this 25th day of October, 1938, by the following vote, to-wit: YEAS-Councilmen: Crandall, Wansley, Housh, Fish, Stannard, Siebert and Mayor Benbough NAYS-Councilmen: None ABSENT-Councilmen: None

ATTEST: P.J.BENBOUGH

Mayor of the City of San Diego, California J.M.ASHLEY

(SEAL)

City Clerk of the City of San Diego, California By CLARK M. FOOTE, JR

Deputy.

261

I HEREBY CERTIFY that the above and foregoing resolution was passed by the Council of the said City of San Diego, at the time and by the vote, above stated.

J.M.ASHLEY

(SEAL)

City Clerk of the City of San Diego, California By CLARK M. FOOTE, JR

Deputy.

RESOLUTION OF AWARD NO. 68389

PACIFIC HIGHWAY LIGHTING DISTRICT NO.1

RESOLVED, that the Council of the City of San Diego, California, having in open session on the 18th day of October, 1938, opened, examined and publicly declared all sealed proposals or bids offered for doing the following work, to-wit:

The furnishing of electric current for the lighting of the ornamental street lights located on the following streets, in the City of San Diego, California, to-wit:

PACIFIC HIGHWAY, between the northerly line of Broadway and a line parallel to and distant 25.00 feet northwesterly from the northeasterly prolongation of the northwesterly line of Barnett Avenue;

SUBWAY STREET, between the northeasterly line of Pacific Highway and a line parallel to and distant 50.00 feet northeasterly from the northeasterly line of Pacific Highway.

Such furnishing of electric energy shall be for a period of one year from and including November 5, 1938, to-wit, to and including November 4, 1939. All of said work shall be done strictly in accordance with the plans and specifi-

All of said work shall be done strictly in accordance with the plans and specifications contained in the report of the City Engineer of said City, being document entitled, "Engineer's Report and Assessment for Pacific Highway Lighting District No. 1," filed August 12, 1938 in the office of the City Clerk of said City.

Said Council hereby rejects all of said proposals or bids, except the next herein mentioned, and hereby awards the contract for said work to the lowest responsible bidder, to-wit: To SAN DIEGO CONSOLIDATED GAS & ELECTRIC COMPANY, at the prices specified in its bid for said work, on file in the office of the Clerk of said City of San Diego, to-wit: THREE THOUSAND SIX HUNDRED TWENTY-TWO AND 56/100 DOLLARS (\$3,622.56).

And said Council does hereby require and fix the sum of NINE HUNDRED SIX DOLLARS (\$906.00) as the penal sum of the undertaking to be given for the faithful performance of the contract for the doing of said work. The Clerk of said City of San Diego is hereby directed to serve written notice upon the said SAN DIEGO CONSOLIDATED GAS & ELECTRIC COMPANY, the bidder depositing the said lowest responsible bid, that the contract has been awarded to said bidder, for the doing of said work. AND BE IT FURTHER RESOLVED, that a majority of the members of the Council of said City of San Diego be, and they are, authorized and directed to enter into said contract with said SAN DIEGO CONSOLIDATED GAS & ELECTRIC COMPANY on behalf of said City of San Diego. Passed and adopted by the said Council of the said City of San Diego, California, this 25th day of October, 1938, by the following vote, to-wit: YEAS-Councilmen: Crandall, Wansley, Housh, Fish, Stannard, Siebert and Mayor Benbough NAYS-Councilmen: None ABSENT-Councilmen: None ATTEST: P.J.BENBOUGH Mayor of the City of San Diego, California J.M.ASHLEY City Clerk of the City of San Diego, California (SEAL) By CLARK M. FOOTE, JR Deputy. I HEREBY CERTIFY that the above and foregoing resolution was passed by the Council of the said City of San Diego, at the time and by the vote, above stated. J.M.ASHLEY City Clerk of the City of San Diego, California (SEAL) By CLARKIM. FOOTE, JR Deputy.

RESOLUTION ORDERING IMPROVEMENT NO. 68390

EL CAJON BOULEVARD LIGHTING DISTRICT NO.1

RESOLVED, by the Council of the City of San Diego, Californial that the public interest and convenience of said City require that the following improvement be made within said City, and therefore the said Council hereby orders the said following improvement to be made, to-wit:

The furnishing of electric current for the lighting of the ornamental street lights located on EL CAJON BOULEVARD, between the west line of Texas Street and the west line of Fairmount Avenue.

Such furnishing of electric current shall be for the period of one year from and including December 1, 1938, to-wit, to and including November 30, 1939. All of said work shall be done strictly in accordance with the plans and specifi-

All of said work shall be done strictly in accordance with the plans and specifications contained in the report of the City Engineer of said City, being document entitled, "Engineer's Report and Assessment for El Cajon Boulevard Lighting District No. 1", filed September 12, 1938 in the office of the City Clerk of said City.

AND BE IT FURTHER RESOLVED that said Council declares, and said Council does hereby declare, that on the 19th day of October, 1938, said Council did by Resolution No. 68357 confirm the proposed assessment of the total amount of the costs and expenses of said proposed improvement, heretoforemade and filed with the Clerk of said Council by the City Engineer of said City, and which said proposed assessment is contained in document entitled, "Engineer's Report and Assessment for El Cajon Boulevard Lighting District No. 1," on file in the office of said City Clerk; and adopted as a whole the report of said City Engineer, as contained in said document.

AND BE IT FURTHER RESOLVED that the said assessment is hereby levied upon the respective subdivisions of land in the assessment district, more particularly described in said assessment and report, and the diagram attached thereto, and made a part thereof.

That the Clerk of said City of San Diego is hereby directed to transmit to the Treasurer of the said City of San Diego, the diagram and assessment contained in said report of said City Engineer.

Passed and adopted by the said Council of the said City of San Diego, California this 25th day of October, 1938, by the following vote, to-wit: YEAS-Councilmen: Crandall, Wansley, Housh, Fish, Stannard, Siebert and Mayor Benbough NAYS-Councilmen: None ABSENT-Councilmen: None

> ATTEST: P.J.BENBOUGH Mayor of the City of San Diego, California J.M.ASHLEY City Clerk of the City of San Diego, California

(SEAL)

Deputy

I HEREBY CERTIFY that the above and foregoing resolution was passed by the Council of the said City of San Diego, at the time and by the vote above stated.

(SEAL)

J.M.ASHLEY City Clerk of the City of San Diego, California.

By CLARK M. FOOTE, JR

By CLARK M. FOOTE, JR

Deputy.

RESOLUTION NO. 68391 GUY STREET

BE IT RESOLVED by the Council of the City of San Diego, as follows:

That the plans, drawings, typical cross-sections, profiles and specifications for the grading, surfacing, and otherwise improving of GUY STREET, in said City, between the northwesterly line of Pringle Street and the northwesterly line of Mission Hills Boulevard, as prepared by the City Engineer of the City of San Diego and filed in the office of the City Clerk of said City on October 17, 1938, under Document No. 310501, be, and the same are hereby approved and adopted as the official plans, drawings, typical cross-sections, profiles and specifications for said work and improvement.

BE IT FURTHER RESOLVED that that certain Plat No. 173⁴, showing the exterior boundaries of the district to be included in the assessment for the work and improvement upon the said street hereinabove mentioned, be, and the same is hereby approved; and the City Clerk of said City is hereby directed to file said plat in the office of the City Engineer of said City.

RESOLUTION OF INTENTION NO. 68392 GUY STREET

RESOLVED that it is the intention of the Council of the City of San Diego, California, to order the following work to be done and improvement to be made in said City, towit:

That portions of GUY STREET, in said City; between the northwesterly line of Pringle

262

Street and the northwesterly line of Mission Hills Boulevard, be graded, and the subgrade prepared and surfaced with a two inch rock and oil surfacing; and that Portland cement concrete curb; Portland cement concrete special curb; Portland cement concrete sidewalk; galvanized corrugated iron pipe curvert, connections, fittings and appurtenances; cement concrete curb inlet, connections and appurtenances; cement concrete culvert outlet, connections and appurtenances; and a wire link guard fence be constructed therein.

All of the said work hereinbefore generally described shall be constructed in the manner, at the locations, within the limits, of the materials, and of the dimensions as shown upon and in accordance with the plans, profiles, drawings, typical cross-sections and specifications therefor contained in Document No. 310501; on file in the office of the City Clerk of said City, and copies of which are on file in the office of the City Engineer of said City, and by this reference thereto all said plans, profiles, drawings, typical cross-sections and specifications are made a part hereof.

The said Council hereby determines and declares that serial bonds shall be issued to represent each assessment of twenty-five dollars or more remaining unpaid after the full expiration of thirty days from the date of the warrant, to represent the expenses of said work and improvement, Said serial bonds shall extend over a period ending nine years from the seond day of January next succeeding the fifteenth day of the next October following their date, and an even annual proportion of the principal sum thereof shall be payable by coupon on the second day of January every year after the fifteenth day of the next October following their date until the whole is paid. Said bonds shall bear interest at the rate of six per cent per annum, interest payable semi-annually by coupon, on all sums unpaid until the whole of said principal and interest are paid. Said bonds shall be issued and the principal and interest thereof shall be paid under and in pursuance of the Improvement Act of 1911, and amendments thereto.

That the contemplated work and improvement hereinbefore mentioned is in the opinion of said Council of more than local and ordinary public benefit, and the expenses of such work and improvement are made chargeable upon the district hereinafter described, and said Council does hereby declare said district to be the district benefited by said work and improvement, and to be assessed to pay the costs and expenses thereof. Said district is described as follows, to-wit: All that real property in the said City of San Diego included within the exterior boundary lines of said district, as shown upon that certain plat No. 1734, indicating the exterior boundary lines of such district, which plat, approved by the Council, is on file in the office of the City Engineer of said City; excepting therefrom all public streets, roads, alleys, avenue and highways. Reference is hereby made to said plat for a particular description of such district.

The Council in accordance with the provisions of Art. XII of the Charter of said City, have ascertained and declared by the adoption of Resolution No. 68309, adopted on the 4th day of October, 1938, that the prevailing rate of per diem wages paid by private employers in the said City of San Diego, for the same quality of service for a day of eight (8) hours for each craft, labor, type of workman or mechanic needed to execute said work, is as follows:

| 01 | | Per 8 hour day | Per hour |
|--------------|--|-----------------------|---|
| | Asphalt raker . | | \$ 0.625 |
| | Asphalt spreader | \$ 5.00 5.00 | 0.625 |
| | Auto mechanic | 6.00 | 0.75 |
| | Backfill machine operator | 6.00 | 0.75 |
| | Blacksmith | 6.00 | 0.75 |
| | Blademan | | 0.75 |
| | Bricklayer | 6.00 | 9. 75 |
| | | 12.00 | 1.50 |
| | Bricklayer tender: | 7.00 | 0.875 |
| | Bulldozer operator, | 6.00 | 0.75 |
| | Bulldozer operator over 50 HP | 10.00 | 1.25 |
| | Carpenter | 8.00 | 1.00 |
| | Caulker | 6.00 | °•75 |
| | Cement finisher | 10.00 | 1.25 |
| : | Clerk | 6.00 | 0.75 |
| | Compressor operator | 10.00 | 1.25 |
| | Concrete mixerman | 10.00 | 1.25 |
| | Concrete spreader | 5.00 | 0.625 |
| | Concrete tamper | 5.00 | 0.625 |
| | Crane operator | 9.00 | 1.125 |
| | Driller | 7.00 | 0.875 |
| | Drill sharpener | 6.00 | 0.75 |
| | Electrician | 10.00 | 1,25 |
| | Engineer, hoisting | 10;00 | 1.25 |
| | Engineêr, asphalt plant | 10.00 | 1.25 |
| | Finish machine operator | . 6.00 | 0.75 |
| | Form setter | 6.00 | 0.75 |
| | Jackhammer man | 7.00 | 0.875 |
| | Kettleman, a sphalt or lead | 6.00 | 0.75 |
| | Laborer, common | 5.00 | 0.625 |
| | Materialman | 6.00 | 0.75 |
| | Pipelayer | 6.00 | 0.75 |
| | Plumber | 10.00 | 0.75 1.25 |
| | Powderman | 6.00 | 0.75 |
| | Pumpman | 6.00 | 0.75 |
| | Reinforcing steel worker | 9.00 | 1.125 |
| • | Road grader operator | 6.00 | 0.75 |
| | Roller operator | 10.00 | 1.25 |
| | Shovel operator, 1 yard and over | 10.00 | 1.25 |
| | Shovel operator, less than 1 yard | . 8.00 | 1.00 |
| | Shovel fireman and watchman | 7.00 | 0.875 |
| | Shovel oiler | 6.00 | 0.75 |
| | Teamster | 5.00 | 0.625 |
| | Tractor operator, over 50 HP | 10.00 | 1.25 |
| | Tractor operator, 50 HP and under | 6.00 | 0.75 |
| | Timekeeper | 6.00 | 0.75 |
| | | 10.00 | 1.25 |
| | Truck driver, 15,500 lbs and under | 5.44 | 0.68 |
| | Truck driver, over 15,500 lbs | 6.00 | 0.75 |
| | Watchman | 5.00 | 0.625 |
| | Welder | 11.00 | 1.375 |
| | Skilled labor not above listed | 8.00 | 1.00 |
| | Legal holidays, including Sundays and Saturd | | |
| \mathbf{r} | overtime when permitted by law, to be paid f | or at the rate of the | ime and one half |
| - | NOTICE IS HEREBY GIVEN, that on Tuesday, the | 22"day of November | 1938 at 10.00 |
| Α. | M., in the Council Chamber of the City Hall | of said The City of | San Diego any an |
| | s having any objections to the proposed work | | the set of |

o'clock A ny and all persons having any objections to the proposed work the gr whic

week.

said work is to be done, or to the extent of the district to be assessed to pay the costs and expenses of said proposed work or improvement, may appear before said Council and show cause why said proposed improvement should not be carried out in accordance with this Resolution.

That the Clerk of said City be, and he is hereby directed to causenthis Resolution of Intention to be published twice in the San Diego Sun, a daily newspaper published and circulated in said City, and hereby designated for that purpose by the Council.

That the City Engineer of said City shall, after the adoption of this Resolution of Intention, cause to be conspicuously posted along the line of said contemplated work or improvement, at not more than three hundred feet in distance apart, but not less than three in all, notices of the passage of this Resolution of Intention, and when the work to be done is only upon an entire crossing or intersection, or any part thereof, he shall cause such notices to be conspicuously posted in front of each quarter block or irregular block liable to be assessed, and when the work is chargeable upon a district, he shall cause such notices to be conspicuously posted upon all open streets within such district at not more than three hundred feet in distance apart on each street so posted; all in the time, form and manner required by law; and thereupon said City Engineer shall cause to be filed in the office of the City Clerk of said City, an affidavit showing the posting of said notices of improvement. The Council does not deem it advisable that the Clerk mail copies of the notice of improvement to owners or reputed owners, and he is not required to mail the same. All of the herein proposed work shall be done in pursuance of an Act of the Legislature of the State of California, designated as the "Improvement Act of 1911,"

approved April 7, 1911, and amendments thereto.

and othe

Passed and adopted by the said Council of the said City of San Diego, California, this 25th day of October, 1938, by the following vote, to-wit: YEAS-Councilmen: Crandall, Wansley, Housh, Fish, Stannard, Siebert and Mayor Benbough NAYS-Councilmen: None ABSENT-Councilmen: None ATTEST: P.J.BENBOUGH Mayor of the City of San Diego, California J.M.ASHLEY (SEAL) City Clerk of the City of San Diego, California By CLARK M. FOOTE, JR Deputy. I HEREBY CERTIFY that the above and foregoing resolution was passed by the Council of the said City of San Diego, at the time and by the vote, above stated. J.M.ASHLEY (SEAL) City Clerk of the City of San Diego, California By CLARK M. FOOTE, JR Deputy. RESOLUTION NO. 68393 WHEREAS, Miss Ellen Browning Scripps, by her last will and testament and codicils thereto, bequeathed to The City of San Diego, Pueblo Lots 1338 and 1339 known as "Torrey Pines Park", as a public park, with certain conditions attached thereto; and WHEREAS, The City of San Diego adopted Ordinance No. 1060 (New Series), by which it accepted said bequest, which ordinance is entitled as follows: "An ordinance accepting

the bequest of Miss Ellen Browning Scripps of Pueblo Lots 1338 and 1339 of the Pueblo Lands of the City of San Diego, and dedicating the same as a public park, and naming the said park 'Torrey Pines Park,'" reference to which is hereby made for further particulars; and WHEREAS, said lands have been dedicated by The City of San Diego for the use and

purpose of a free public park and for no other use or different purpose whatever; and

WHEREAS, the said lands, prior to said dedication as a free public park, were encumbered with unpaid tax liens for the years 1932-33, 1933-34, 1934-35, 1935-36 and 1936-37; NOW, THEREFORE,

BE IT RESOLVED by the Council of the City of San Diego, as follows:

That the City Attorney be, and he is hereby directed to file a petition with the Board of Supervisors of the County of San Diego, State of California, requesting that the said taxes against said premises be cancelled, and/or to take whatever other steps he may deem necessary to secure the cancellation of said taxes.

Said property is described as follows:

(1) All of Puelbo Lot 1338, containing 90 acres of land, of the Pueblo Lands of the City of San Diego, in the said City of San Diego, County of San Diego, State of California, according to the Map thereof made by James Pascoe, May, 1870.

(2) That portion of Pueblo Lot 1339 of the Pueblo Lands of San Diego, in the County of San Diego, according to the Map thereof made by James Pascoe, in 1870, described as follows:

Commencing at a point on the west boundary line of Pueblo Lot 1339, 975.6 feet north of the southwest corner of said Pueblo Lot 1339, running thence east on a line parallel with and 975.6 feet north of the south boundary line of said Pueblo Lot 1339 a distance of 1266.8 feet to the westerly line of the 150 foot right of way, as granted to the Atchison, Topeka and Santa Fe Railway Company, a Kansas corporation, by H.W.Keller and William G. Kerckhoff, by deed recorded in book 462, page 492 of Deeds; thence northwesterly along the westerly line of said right of way to its intersection with the west boundary line of said Pueblo Lot 1339; thence south along the west line of said Pueblo Lot 1339 a distance of 1475.3 feet to ' point of beginning.

Commencing at the southwest corner of Pueblo Lot 1339, thence running north on the west line of said Pueblo Lot 975.6 feet; thence South 89° 58' East, 1266.8 feet to the westerly line of the 150 foot right of way as granted to the Atchison, Topeka and Santa Fe Railway Company, a Kansas corporation, by H.W.Keller and William G. Kerckhoff, by deed recorded in book 462, page 492 of Deeds; thence southerly along the westerly line of said right of way to the southerly line of said Pueblo Lot 1339; thence westerly on said southerly line to point of commencement.

Passed and adopted by the said Council of the said City of San Diego, California, this 25th day of October, 1938, by the following vote, to-wit: YEAS-Councilmen: Crandall, Wansley, Housh, Fish, Stannard, Siebert and Mayor Benbough NAYS-Councilmen: None ABSENT-Councilmen: None

> ATTEST: P.J.BENBOUGH Mayor of the City of San Diego, California J.M.ASHLEY City Clerk of the City of San Diego, California By CLARK M. FOOTE, JR

(SEAL)

(SEAL)

264

Deputy. I HEREBY CERTIFY that the above and foregoing resolution was passed by the Council of the said City of San Diego, at the time and by the vote, above stated.

J.M.ASHLEY

City Clerk of the City of San Diego, California

By CLARK M. FOOTE, JR

Deputy.

RESOLUTION NO. 68394

RELATING TO DEMAND OF PROPERTY OWNERS FOR REPORT UNDER THE SPECIAL ASSESSMENT INVESTIGATION, LIMITATION AND MAJORITY PROTEST ACT OF 1931 - PORTION ALLEY IN BLOCK

148, UNIVERSITY HEIGHTS.

It appearing to the Council that more than thirty (30) days have elapsed since the postcard notices have been served on the property owners in the proposed district to be assessed to pay the costs and expenses of grading, paving and otherwise improving the south 550 feet of the ALLEY IN BLOCK 148, UNIVERSITY HEIGHTS, in the City of San Diego, California; and that the return postcards of such property owners demanding an investigation and report under said Act have been by this Council fully considered and computed; NOW, THEREFORE, BE IT RESOLVED, and it is hereby ordered and determined that the owners of 15% of the area of the proposed district have not demanded such investigation and report.

BE IT FURTHER RESOLVED, that the City Engineer is hereby authorized and directed to prepare the necessary plans and specifications for the grading, paving and otherwise improving of the south 550 feet of the ALLEY IN BLOCK 148, UNIVERSITY HEIGHTS, in said City.

Passed and adopted by the said Council of the said City of San Diego, California, this 25th day of October, 1938, by the following vote, to-wit: YEAS-Councilmen: Crandall, Wansley, Housh, Fish, Stannard, Siebert and Mayor Benbough NAYS-Councilmen: None ABSENT-Councilmen: None

ATTEST: P.J.BENBOUGH Mayor of the City of San Diego, California J.M.ASHLEY (SEAL) City Clerk of the City of San Diego, California By CLARK M. FOOTE, JR Deputy. I HEREBY CERTIFY that the above and foregoing resolution was passed by the Council of the said City of San Diego, at the time and by the vote, above stated. J.M.ASHLEY (SEAL) City Clerk of the City of San Diego, California By CLARK M. FOOTE, JR Deputy. RESOLUTION NO. 68395

APPROVING ENGINEER'S REPORT AND FIXING TIME AND PLACE FOR HEARING THEREON. ALLEY IN BLOCK "B". STERLINGWORTH.

WHEREAS, the City Engineer of the City of San Diego, California, having made and filed on the 17th day of October, 1938, with the Clerk of the Council of said City of San Diego, a report in writing, on the proposed improvement of the ALLEY IN BLOCK "B", STERLING-WORTH, between the north line of El Cajon Boulevard and the south line of Meade Avenue, in the City of San Diego, California, in conformity with the provisions of the Special Assessment, Investigation, Limitation and Majority Protest Act of 1931; and

WHEREAS, this Council has duly considered said report; NOW, THEREFORE,

BE IT RESOLVED, by the Council of the City of San Diego, as follows:

That said report of the City Engineer be, and the same is hereby approved by this Council.

BE IT FURTHER RESOLVED, that Tuesday, the 29th day of November, 1938, at 10:00 o'clock in the fore noon of said day and the Council Chamber on the second floor of the City Hall, in said City of San Diego, be, and the same hereby are appointed as the time and place for hearing on said report; that it be, and it is hereby ordered that such hear-ing shall be held before the Council of said City; and that the City Clerk of said City be, and he is hereby authorized and directed to mail notice, with postage thereon prepaid, to each person to whom land in the proposed assessment district is assessed on the last equalized assessment County assessment roll, at his address as shown on said roll, and to any person, whether owner in fee or having a lien upon or legal or equitable interest in any land within the proposed district, who has filed his name and address and a designation of the lands in which he is interested with said Clerk; said notice to be mailed at least thirty (30) days prior to the date of said hearing.

Passed and adopted by the said Council of the said City of San Diego, California, this 25th day of October, 1938, by the following vote, to-wit: YEAS-Councilmen: Crandall, Wansley, Housh, Fish, Stannard, Siebert and Mayor Benbough NAYS-Councilmen: None ABSENT-Councilmen: None

> ATTEST: P.J.BENBOUGH Mayor of the City of San Diego, California J.M.ASHLEY

(SEAL)

City Clerk of the City of San Diego, California By CLARK M. FOOTE, JR

Deputy.

265

I HEREBY CERTIFY that the above and foregoing resolution was passed by the Council of the said City of San Diego, at the time and by the vote, above stated. J.M.ASHLEY

(SEAL)

City Clerk of the City of San Diego, California By CLARK M. FOOTE, JR

Deputy.

RESOLUTION NO. 68396

DIRECTING NOTICE OF FILING OF ASSESSMENT AND OF THE TIME AND PLACE OF HEARING THEREOF.

RESOLVED, by the Council of the City of San Diego, California:

That the City Clerk of said City be, and he is hereby, authorized and directed to give notice of the filing by the City Engineer of said City of his assessment No. 1669, made to cover the costs and expenses of the work done upon The Alley in Block 145, University Heights, in said City; under Resolution of Intention No. 67685, adopted June 7th, 1938, by said Council and also of the time and the place, to be therein fixed by said Clerk, when all persons interested in said work or assessment will be heard by said Council, by posting, mailing and publishing such notice in manner and form required by law, requiring all persons interested therein and feeling aggrieved thereby, to file in writing their appeals therefrom, prior to the day fixed for said hearing. Such notice shall be published twice in the San Diego Sun, a newspaper published and circulated daily in said City and hereby designated for that purpose. The first publication of such notice shall be not less than fifteen (15) days before the time fixed for such hearing.

RESOLUTION NO. 68397

DIRECTING NOTICE OF FILING OF ASSESSMENT AND OF THE TIME AND PLACE OF HEARING THEREOF.

RESOLVED, by the Council of the City of San Diegol; California:

That the City Clerk of said City be, and he is hereby, authorized and directed to give notice of the filing by the City Engineer of said City of his assessment No. 1670, made to cover the costs and expenses of the work done upon Landis Street in said City, under Resolution of Intention No. 67681, adopted June 7th, 1938, by said Council and also of the time and the place, to be therein fixed by said Clerk, when all persons interested in said work or assessment will be heard by said Council, by posting, mailing and publishing such notice in manner and form required by law, requiring all persons interested therein and feeling aggrieved thereby, to file in writing their appeals therefrom, prior to the day fixed for said hearing. Such notice shall be published twice in the San Diego Sun, a newspaper published and circulated daily in said City and hereby designated for that purpose. The first publication of such notice shall be not less than fifteen (15) days before the time fixed for such hearing.

RESOLUTION NO. 68398

BE IT RESOLVED by the Council of the City of San Diego, as follows:

That the City Engineer is hereby directed to furnish the Council with a diagram of the property affected and benefited by the work and improvement on DWIGHT STREET, as particularly described in Resolution of Intention No. 68042 and to be assessed to pay the expenses thereof.

RESOLUTION NO. 68399

BE IT RESOLVED by the Council of the City of San Diego, as follows: That the City Engineer is hereby directed to furnish the Council with a diagram of the property affected and benefited by the work and improvement on Alley in Block 4, Wilshire Place as particularly described in Resolution of Intention No. 68044 and to be assessed to pay the expenses thereof.

RESOLUTION NO. 68400

BE IT RESOLVED by the Council of the City of San Diego, as follows:

That the Diagram of the property affected or benefited by the work of improvement to be done on the Alley in Block 8, City Heights Annex No. 2, in said City of San Diego, as described in Resolution of Intention No. 67855, and to be assessed to pay the expenses thereof, which said diagram has been made by the City Engineer of the City of San Diego, California, pursuant to directions from this Council, and which said diagram is dated October 21st, 1938, be, and the same is hereby approved.

And the Clerk of said City is directed at the same time of this approval, to certify the fact and date thereof, and tooimmediately deliver said diagram so certified to the City Engineer of said City.

RESOLUTION NO. 68401

BE IT RESOLVED by the Council of the City of San Diego, as follows: That the protest of Residents contained in Document No. 310277, against an industrial shop operated by W.B.Melhorn in the vicinity of West Montecito Way and Falcon Street, is hereby denied.

RESOLUTION NO. 68402

BE IT RESOLVED by the Council of the City of San Diego, as follows: That, providing 1% of the gross gate receipts shall be paid to the City for cleaning the Stadium, permission is granted to the Armistice Day Association of the American Legion, by John H. Briel, 2334-30th Street, for free use of the Stadium for a footBall game to be held on Armistice Day, between the San Diego Marines and the State College; the net proceeds of the game to be given to the P.T.A. Milk Fund.

RESOLUTION NO. 68403

BE IT RESOLVED by the Council of the City of San Diego, as follows: That Change Order No. 51 Memo 73, on the Civic Center Administration Building, is hereby authorized and approved.

This change order provided for finishing complete and ready for use wash rooms and locker rooms in the southeast corner of Assessor's Storage Room #006 - all as per drawings, \$3,410.92.

RESOLUTION NO. 68404

BE IT RESOLVED by the Council of the City of San Diego, as follows: That Change Order No. 52 Memo 75, on the Civic Center Administration Building, is hereby authorized and approved.

This Change Order provides for concrete floor fill finished with the asphalt floor tile and cement base complete in Assessor's Storage Room #006 in Ground Floor, \$2,538.11.

RESOLUTION NO. 68405

BE IT RESOLVED by the Council of the City of San Diego, as follows: That Change Order No. 53 Memo 76, on the Civic Center Administration Building, is hereby authorized and approved.

This Change order provides for floor fill, asphalt tile and cement base complete in entire Area "E" of Ground Floor, except where floors have already been finished, in wash rooms, etc. Also provides asphalt tile floor and asphalt base complete in Lobby, Ground Floor, #036, including Switchboard Room, \$4,422.88.

RESOLUTION NO. 68406

BE IT RESOLVED by the Council of the City of San Diego, as follows:

That Mayor P.J.Benbough and Councilman John S. Siebert are hereby authorized to appear before the Supervisors at the next meeting and state that the Council desires to divide the remaining Civic Center Fund, and request the consent of the Board of Supervisors

RESOLUTION NO. 68407

BE IT RESOLVED by the Council of the City of San Diego, as follows:

That the petition contained in Document No. 310283, for changing the name of Commerce Avenue to LINDO PASEO; and the name of Lindo Paseo to CAMPANILE DRIVE, is hereby granted.

The City Attorney is hereby requested to submit an ordinance to effect these changes.

RESOLUTION NO. 68408

BE IT RESOLVED by the Council of the City of San Diego, as follows: That the petition, contained in Document No. 310344, for paying the north half of the Alley in Block 9, Wilshire Place, is hereby granted.

The City Engineer is hereby authorized and directed to furnish a description of the district of lands to be assessed for the proposed improvement.

RESOLUTION NO. 68409

BE IT RESOLVED by the Council of the City of San Diego, as follows:

That the petition, contained in Document No. 310499, for paving the north and south Alley in Block 113, University Heights, is hereby granted.

The City Engineer is hereby authorized and directed to furnish a description of the district of lands to be assessed for the proposed improvement.

RESOLUTION NO. 68410

BE IT RESOLVED by the Council of the City of San Diego, as follows:

That, providing the business is removed from the premises within six months from the date of this resolution, permission is hereby granted to Jacob Snore and Edwin J. Snore, 3737 - 45th Street, to erect and operate a third residence unit in Zone R-2 on Lots 15 and 16, Block $9\frac{1}{2}$, City Heights Annex No. 1.

That a variance to the restrictions of Ordinance No. 13057, of the ordinances of the City of San Diego, California, be and it is hereby granted, in so far as said restrictions relate to the property mentioned above.

RESOLUTION NO. 68411

BE IT RESOLVED by the Council of the City of San Diego, as follows: That the request to name the Alley in Block 164, Pacific Beach, ACADEMY PLACE, be and it is hereby denied, as recommended by the Planning Commission under Document No. 310474.

RESOLUTION NO. 68412

BE IT RESOLVED by the Council of the City of San Diego, as follows: That permission be, and it is hereby granted to Charles Klappert, by Harold Abrams, Architect, to erect a private garage not closer to the property line on Hillside Drive than five (5) feet on arbitrary Parcel #3, Lot "A", La Jolla Hills #2.

That the provisions of Setback Ordinance No. 12321, of the Ordinances of the City of San Diego, California, be and they are hereby suspended, in so far as they relate to the property mentioned above.

RESOLUTION NO. 68413

BE IT RESOLVED by the Council of the City of San Diego, as follows: That the petition of Bernard Lipinsky, Badoi Club, 850-4th Avenue, for permission to place and maintain 12" X 24" posters upon light poles in the down town area, and in outlying sections, advertising a benefit dance to be held on Sunday, Nevember 27th, is hereby denied.

RESOLUTION NO. 68414

BE IT RESOLVED by the Council of the City of San Diego, as follows:

That permission be, and it is hereby granted to H.T.Parkinson, 4714 Pacific Highway, to construct and operate ten units of an automobile court in connection with his auto trailer camp, on Lots 1 to 4, Block 345, Old San Diego.

Resolution No. 67165, adopted February 8th, 1938, is hereby amended to permit this construction.

All buildings are to be subject to architectural control by the Planning Commission.

RESOLUTION NO. 68415

BE IT RESOLVED by the Council of the City of San Diego, as follows: That the request of the San Diego High School Associated Student Body for street decorations in celebration of their Annual Homecoming, Friday and Saturday, November 4th and 5th, 1938, is hereby granted.

Document No. 310581, containing a request for these decorations, is hereby referred to the Street Department for the necessary installation.

RESOLUTION NO. 68416

BE IT RESOLVED by the Council of the City of San Diego, as follows: That the resignation of City Manager R.W.Flack, as contained in Document No. 310576, is hereby accepted; to take effect as of November 30th, 1938.

RESOLUTION NO. 68417

BE IT RESOLVED by the Council of the City of San Diego, as follows:

267

That the City Auditor and the City Treasurer are hereby authorized to accept payment from G.J.Egan, as owner of Lot 7, Block G, Azure Vista, the proper amountsfor the redemption of the following street lighting certificates:

> Sold December 18th, 1930 - Certificate No. 1020, Sold January 7th, 1932 - Certificate No. 1989, Sold November 24th, 1933 - Certificate No. 3856, Sold November 2nd, 1934 - Certificate No. 4526.

RESOLUTION NO. 68418

BE IT RESOLVED by the Council of the City of San Diego, as follows:

That Councilman Raymond M. Wansley and Director of Public Works Fred Rhodes are hereby authorized to go to San Francisco, at the City's expense, to take up the matter of proposed work on Washington Street and Rosecrans with PWA officials.

RESOLUTION NO. 68419

BE IT RESOLVED by the Council of the City of San Diego, as follows: That the Acting City Manager is hereby authorized to make a request to the

Commandant of the 11th Naval District for a revocable permit to do certain street work on and near Rosecrans Street; as recommended by the City Engineer under Document No. 310577.

RES.OLUTION NO. 68420

BE IT RESOLVED by the Council of the City of San Diego, as follows:

That the proposed map of Acre Lot 63, Bacific Beach, as revised, is hereby tentatively approved; subject to installation prior to the acceptance of the final map of a 6" C.I. water main in Oliver Avenue; 6" sewers in dedicated easements to serve Lots 2, 21 and 22; and the grading of Oliver Avenue.

RES.OLUTION NO. 68421

BE IT RESOLVED by the Council of the City of San Diego, as follows:

That Director of Public Works Fred A. Rhodes is hereby authorized to attend the October 26th to 29th session of the American Water Works Association, to be held in Riverside, at the City's expense; subject to a ruling on legality by the City Attorney.

RESOLUTION NO. 68422

BE IT RESOLVED by the Council of the City of San Diego, as follows:

That the bid of the Eureka Fire Hose Division of United States Rubber Products, Inc., to furnish the City of San Diego with 1000 feet of 3" fire hose for the sum of \$716.67 be, and the same is hereby accepted; and the contract for furnishing same is hereby awarded to said Eureka Fire Hose Division of United States Rubber Products, inc.

BE IT FURTHER RESOLVED that the City Manager of the City of San Diego is hereby authorized and instructed to enter into and execute on behalf of the City of San Diego, a contract with said Eureka Fire Hose Division of United States Rubber Products, Inc., for furnishing of said fire hose pursuant to the plans and specifications therefor on file in the office of the City Clerk.

APPROVED AS TO FORM J.H.McKINNEY, APPROVED OCT 24 1938 J.E.COLQUHOUN

CERTIFICATE OF CITY AUDITOR AND COMPTROLLER. I HEREBY CERTIFY that the indebtedness and obligation to be incurred by the contract or agreement authorized by the hereto attached resolution, can be incurred without the violation of any of the provisions of the Charter of the City of San Diego; and I do hereby further certify, in conformity with the requirements of Section 80 of the Charter of the City of San Diego, that sufficient moneys to meet the obligations of said contract are actually in the Treasury, or are anticipated to come into the Treasury, to the credit of the appropriation from which the same are to be drawn, and that the said moneys now actually in the Treasury, together with the moneys anticipated to come into the Treasury, to the credit of said appropriation, are otherwise unencumbered.

Dated Oct. 25, 1938.

G.F.WATERBURY

Auditor and Comptroller of the City of San Diego, California. By J.S.BARBER, Chief Deputy.

To be paid out of General Fund - Fire Dept. (EC 5582).

RESOLUTION NO. 68423

BE IT RESOLVED by the Council of the City of San Diego, as follows:

That participation by the City of San Diego in a special edition of the San Diego Union on December 4th, 1938, by the insertion of a one page advertisement at a cost of \$500.00 is hereby authorized.

Document No. 310602, is referred to the City Manager to enter into a contract for this advertising, and to furnish the copy to be used.

I HEREBY CERTIFY that the above and foregoing is a full, true and correct copy of Resolutions Nos. 68388 to 68423 inclusive of the Resolutions of the City of San Diego, California, as passed and adopted by the Council of said City on the 25th day of October, 1938.

> J.M.ASHLEY City Clerk of the City of San Diego, California.

By_____Helen M. Willig____ Deputy.

RESOLUTION NO. 68424 LA JOLLA LIGHTING DISTRICT NO. 1.

BE IT RESOLVED by the Council of the City of San Diego, as follows:

That the proposed assessment of the total amount of the costs and expenses of the work or improvement of furnishing electric current for the lighting of LA JOLLA BOULEVARD, PROSPECT STREET, PROSPECT PLACE, GIRARD AVENUE, HERSCHEL AVENUE and WALL STREET, within the limits and as particularly described in Resolution of Intention No. 68269, adopted by the Council September 27, 1938, made and filed with the Clerk of said Council by the City Engineer of said City of San Diego, and which said proposed assessment is contained in the document entitled, "Engineer's Report and Assessment for La Jolla Lighting District No. 1", filed in the office of said City Clerk October 3, 1938, be, and the same is hereby confirmed. BE IT FURTHER RESOLVED that the report of said City Engineer, heretofore made and filed with the Clerk of said Council, being contained in said document hereinabove referred to, be, and the same is hereby adopted as a whole.

268

RESOLUTION NO. 68425

DIRECTING NOTICE INVITING SEALED PROPOSALS. EL CAJON BOULEVARD LIGHTING DISTRICT NO. 1.

BE IT RESOLVED by the Council of the City of San Diego, California, as follows: That the City Clerk of the City of San Diego, California, be, and he hereby is, directed to publish for two days, in the newspaper hereinafter designated, in the manner and form required by law, notice inviting sealed proposals or bids for doing all of the following work, to-wit:

The furnishing of electric current for the lighting of the ornamental street lights located on EL CAJON BOULEVARD, between the west line of Texas Street and the west line of Fairmount Avenue.

Such furnishing of electric current shall be for the period of one year from and including December 1, 1938, to-wit, to and including November 30, 1939.

All of said work shall be done strictly in accordance with the plans and specifications contained in the report of the City Engineer of said City, being document entitled, "Engineer's Report and Assessment for El Cajon Boulevard Lighting District No. 1", filed September 12, 1938 in the office of the City Clerk of said City.

That The SAN DIEGO SUN, a daily newspaper, published and circulated and of general circulation in said City of San Diego, is hereby designated as the newspaper in which said notice inviting sealed proposals for doing the said work, shall be published, in the <u>manner and form, and by the persons required by law.</u>

Passed and adopted by the said Council of the said City of San Diego, California, this 1st day of November, 1938, by the following vote, to-wit: YEAS-Councilmen: Crandall, Wansley, Housh, Fish, Stannard, Siebert and Mayor Benbough NAYS-Councilmen: None ABSENT-Councilmen: None ATTEST: P.J.BENBOUGH Mayor of the City of San Diego, California J.M.ASHLEY (SEAL) City Clerk of the City of San Diego, California By CLARK M. FOOTE, JR Deputy. I HEREBY CERTIFY that the above and foregoing resolution was passed by the Council of the said City of San Diego, at the time and by the vote above stated. J.M.ASHLEY City Clerk of the City of San Diego, California (SEAL) By CLARK M. FOOTE, JR Deputy. RESOLUTION NO. 68426 SPECIAL ASSESSMENT PROCEEDINGS FOR THE IMPROVEMENT OF THE ALLEY IN BLOCK 146, UNIVERSITY HEIGHTS. WHEREAS, this Council did by its Resolution No. 68232, do and determine all the things required by Sections 2 and 13 of the "Special Assessment Investigation, Limitation and Majority Protest Act of 1931"; and WHEREAS, the owners of more than fifteen per cent of the area of the proposed assessment district, as described in said Resolution No. 68232, did by their return post cards demand the investigation provided for by said Act, NOW, THEREFORE, BE IT RESOLVED by this Council that it be, and it is hereby determined that the owners of more than fifteen per cent of the area of said assessment district by their return post cards did demand the making of the investigation as provided by said Act. BE IT FURTHER RESOLVED, that the City Engineer of said City be, and he is hereby authorized and directed to prepare a written report upon the proposed improvement of the ALLEY IN BLOCK 146, UNIVERSITY HEIGHTS, between the north line of Polk Avenue and the south line of Howard Avenue, in the City of San Diego, California, which report shall contain, in addition to the matters mentioned in Section 2 of said Act, the following information, towit: A. Map, plat or diagram showing: 1. The nature, location and extent of the improvement. 2. Each separate lot or parcel of land to be assessed. B. The total estimated improvement cost: 1. Indicental expenses to be separately shown. 2. Cost of each class of construction must be separately shown. C. Assessed value as per latest equalized County Assessment Roll. 1. Of each parcel to be assessed. 2. The total assessed value of all lands to be assessed. D. The total assessed value of improvements within the district. E. Total true value of all lands to be assessed, determined as per Section 2 of said Act. F. The true value of each parcel of the lands to be assessed. G. The per parcel, and the total outstanding special assessments (exclusive of interest and penalties); showing: 1. Direct special assessments (as under 1911 Street Act). 2. Unpaid, levied advalorem special assessments. H. Unlevied advalorem special assessments which will be levied upon each parcel of land to be assessed to pay principal of bonds theretofore issued. 1. Estimated on each parcel of land to be assessed. 2. Total estimated amount of such special assessments upon all the lands to be assessed. Said estimates to be proportioned according to the assessed value on said last equalized assessment roll, and also proportioned according to zones (if any), and the percentages of such zones. I. Estimated direct and advalorem special assessments in all proceedings in which a resolution ordering work has been adopted, but assessment unlevied, showing: 1. Such estimates against each parcel of land to be assessed. 2. Total upon all the parcels of land to be assessed. The advalorem assessments to be computed in the manner provided in paragraph (i) of Section 3 of said Limitatio# Act. J. Estimated assessments to be levied in this proceeding as follows: 1. Estimated assessments upon each parcel of land to be assessed. 2. Total assessment to be levied upon all the lands to be assessed. K. Serial bonds to be issued to represent assessments of \$25.00 or over. 1. Number of years to run. . 2. Actual rate of interest. The full report to be made in conformity with the provisions of the "Special Assessment Investigation, Limitation and Majority Protest Act of 1931," and particularly with Section 3 thereof, and delivered to the Council. Passed and adopted by the said Council of the said City of San Diego, California, this 1st day of November, 1938, by the following vote, to-wit: YEAS-Councilmen: Crandall, Wansley, Housh, Fish, Stannard, Siebert and Mayor Benbough NAYS-Councilmen: None ABSENT-Councilmen: None ATTEST: P.J.BENBOUGH Mayor of the City of San Diego, California J.M.ASHLEY (SEAL) City Clerk of the City of San Diego, California By CLARK M. HOOTE, JR Deputy. I HEREBY CERTIFY that the above and foregoing resolution was passed by the Council of the said City of San Diego, at the time and by the vote, above stated. J.M.ASHLEY City Clerk of the City of San Diego, California (SEAL) By CLARK M.FOOTE, JR Deputy.

269

RESOLUTION NO. 68427 BE IT RESOLVED by the Council of the City of San Diego, as follows: That Change Order No. 4 in connection with the contract for constructing Police Headquarters, City Jail and Court Rooms on the Market Street site (Federal Works Project No. 1596-F), as recommended by the Supervising Architect and the City Manager, be, and the same is hereby approved; said change order being as follows: For changing cold water pipes buried in the ground under the concrete floor slabs - from galvanized steel pipe to Type K Copper pipe (pipe in tunnels excluded) -Cost of copper pipe and fittings, including the difference \$ 823.72 for profit, overhead and sales tax, Credit for galvanized steel pipe and fittings omitted, 214.30 \$ 609.42 Net addition, Presented by: R.W.FLACK Approved as to form by: H.B.DANIEL Passed and adopted by the said Council of the said City of San Diego, California, this 1st day of November, 1938, by the following vote, to-wit: YEAS-Councilmen: Crandall, Wansley, Housh, Fish, Stannard and Siebert NAYS-MayoriBenbough ABSENT-Councilmen: None ATTEST: P.J.BENBOUGH Mayor of the City of San Diego, California J.M.ASHLEY City Clerk of the City of San Diego, California (SEAL) By CLARK M. FOOTE, JR Deputy. I HEREBY CERTIFY that the above and foregoing resolution was passed by the Council of the said City of San Diego, at the time and by the vote, above stated. J.M.ASHLEY (SEAL) City Clerk of the City of San Diego, California By CLARK M. FOOTE, JR Deputy. RESOLUTION NO. 68428 BE IT RESOLVED by the Council of the City of San Diego, as follows: That the No Parking Zone on the west side of Second Avenue, just south of Broadway, is hereby abolished. This zone was originally sixteen feet in length. RESOLUTION NO. 68429 BE IT RESOLVED by the Council of the City of San Diego, as follows: That a requisition be, and it is hereby authorized to be drawn against The Adver-tising and Publicity Fund of San Diego to cover the cost and expenses of entertaining the San Diego Division of the League of California Municipalities, at the San Diego Club, Friday, November 4th, 1938. RESOLUTION NO. 68430 BE IT RESOLVED by the Council of the City of San Diego, as follows: That the deed of John Q. Vermillion and Priscilla May Vermillion, executed in favor of the City of San Diego, bearing date October 25, 1938, conveying to said City an easement and right of way for sewer purposes through, along and across the south 4 feet of the east 75 feet of Lot 2, in Block 2, Chester Park, according to Map thereof No. 1354 on file in the office of the County Recorder of San Diego County, California, be, and the same is hereby accepted on the conditions therein expressed; And the City Clerk of said City is hereby authorized and directed to file the said deed of record in the office of the County Recorder of San Diego County, California, together with a certified copy of this resolution. RESOLUTION NO. 68431 BE IT RESOLVED by the Council of the City of San Diego, as follows: That the deed of James G. Frost and Mildred Frost, executed in favor of the City of San Diego, bearing date October 27, 1938, conveying to said City an easement and right of way for sewer purposes through, along and across the north 4 feet of the west 49 feet of

Lot 27, Block 58, of Park Villas, according to map thereof No. 439, filed in the office of the County Recorder of San Diego County, California, October 10, 1887, be, and the same is hereby accepted on the conditions therein expressed; And the City Clerk of said City is hereby authorized and directed to file the said deed of record in the office of the County Recorder of San Diego County, California,

together with a certified copy of this resolution.

270

RESOLUTION NO. 68432

BE IT RESOLVED by the Council of the City of San Diego, as follows: That the application for license to conduct Public Dance on premises where intoxi cating liquor is sold at 942 Columbia Street, filed by Leo Benedict Fundaro, under the provisions of Ordinance No. 898, New Series, is hereby granted.

RESOLUTION NO. 68433

BE IT RESOLVED by the Council of the City of San Diego, as follows: That the application of Leo Benedict Fundaro for permission to conduct a floor show of paid entertainment for the period from October 1938 to March 31, 1939, at 942 Columbia Street, is hereby granted.

RESOLUTION NO. 68434

BE IT RESOLVED by the Council of the ^City of San Diego, as follows: That the application for license to conduct Public Dance on premises where intoxicating liquor is sold at 4691 University Avenue, filed by James K. Matheson, under the provisions of Ordinance No. 898, New Series, is hereby granted.

RESOLUTION NO. 68435

BE IT RESOLVED by the Council of the City of San Diego, as follows: That permission be, and it is hereby granted to Fred K. Williams and Alex H. Sargent to erect and operate four single family dwellings in Zone R-1 on Lots 21, 22 and 23, Block 5, Point Loma Heights; each building site to contain over 5000 square feet of ground.

That a variance to the restrictions of Ordinance No. 31, New Series, of the Ordinances of the City of San Diego, California, be and it is hereby granted, in so far as said restrictions relate to the property mentioned above.

RESOLUTION NO. 68436

BE IT RESOLVED by the Council of the City of San Diego, as follows:

That permission be, and it is hereby granted to San Diego Unified School District, 825 Union Street, to erect and operate a Public School and facilities in Zone R-1, on Blocks 54 and 55, Morena, in Zone R-1.

That a variance to the restrictions of Ordinance No. 100, New Series, of the Ordinances of the City of San Diego, California, be and it is hereby granted, in so far as said restrictions relate to the property mentioned above.

RESOLUTION NO. 68437

BE IT RESOLVED by the Council of the City of San Diego, as follows: That permission be, and it is hereby granted to Guy C. Lichty, 4249 Adams Avenue, to erect a residence in Zone R-1 with a rear yard of ten feet on Lot 91, Kensington Heights No. 2.

That a variance to the restrictions of Section 8a of Ordinance No. 8924, of the Ordinances of the City of San Diego, California, be and it is hereby granted, in so far as said restrictions relate to the property mentioned above.

RESOLUTION NO. 68438

BE IT RESOLVED by the Council of the City of San Diego, as follows:

That permission be, and it is hereby granted to Matthias L. Vatnsdal, 4054 - 40th Street, to erect a single family residence in Zone R-1 with a rear yard of sixteen feet on Lot 366, Talmadge Park No. 2, on Jefferson Street near Alder Place.

That a variance to the restrictions of Section 8-a of Ordinance No. 8924, of the Ordinances of the City of San Diego, California, be and it is hereby granted, in so far as said restrictions relate to the property mentioned above.

RESOLUTION NO. 68439

BE IT RESOLVED by the Council of the City of San Diego, as follows: That the petition of Harry Radin, contained in Document No. 310685, for permission to conduct an auction sale of plumbing supplies from the stock of Kelly Supply Company, 3649 India Street, is hereby referred to the City Manager with power to act.

RESOLUTION NO. 68440

BE IT RESOLVED by the Council of the City of San Diego, as follows: That the petition of Mission Bell Market, by its owner, for a loading and unloading zone of eighteen feet in front of No. 802 B Street, is hereby denied.

RESOLUTION NO. 68441

BE IT RESOLVED by the Council of the City of San Diego, as follows: That an extension of time, for a period of thirty days from the date of this resolution, is hereby granted to the San Diego Clock Company, to operate a Neon illuminated clock at 3019 El Cajon Boulevard, sounding chimes every fifteen minutes with a volume radius of between 150 and 200 feet. Temporary permission to operate this clock was originally granted by Resolution No. 68283.

RESOLUTION NO. 68442

BE IT RESOLVED by the Council of the City of San Diego, as follows: That Resolution No. 68206 of the Resolutions of the Council of the City of San Diego, passed and adopted on the 13th day of September, 1938, be, and the same is hereby repealed.

RESOLUTION NO. 68443

BE IT RESOLVED by the Council of the City of San Diego, as follows: That the City Auditor and Comptroller of the City of San Diego be, and he is hereby authorized and directed to expend from the moneys heretofore appropriated by Ordinance No. 1451 (New Series) of the ordinances of said City, entitled, "An Ordinance appropriating the sum of \$10,000.00 from the Acquisition and Investigation Water Bond Fund of the City of San Diego, for the purpose of providing funds for engineering, investigations and other expenses in connection with the San Vicente River Project, the sum of \$600.00 for the purpose only and exclusively of purchasing miscellaneous rights-of-way, and incidental expenses in connection therewith, on the proposed San Vicente project.

Presented by R.W.FLACK

Approved as to form by: H.B.DANIEL

November 1, 1938 Approved as to funds available G.F.WATERBURY, City Auditor and Comptroller.

RESOLUTION NO. 68444

BE IT RESOLVED by the Council of the City of San Diego, as follows: That Document No. 310706, a Report of Councilman Raymond M. Wansley on the status of the Rosecrans Street and the Washington Street projects, is hereby referred to the City Manager to expedite securing rights of way for abuttments of two bridges on Washington

Street; and to contact District Engineer E.E.Wallace of the Highway Division to facilitate plans for the bridges.

RESOLUTION NO. 68445

BE IT RESOLVED by the Council of the City of San Diego, as follows:

That the City Manager is to request a report from the Chief of Police as to what action has been taken in the matter of enforcement of State law regarding automobile windshield stickers. RESOLUTION NO. 68446

BE IT RESOLVED by the Council of the City of San Diego, as follows: That the claim of J.S.Weaver, filed on October 1st, 1938, against the City of San Diego, in the amount of \$27.02, on account of alleged damage done to his car where it collided with a City patrol car, is hereby denied.

RESOLUTION NO. 68447

BE IT RESOLVED by the Council of the City of San Diego, as follows: That the claim of McCormick Steamship Company, filed on September 27th, 1938, against the City of San Diego in the amount of \$96.17, for a refund of taxes paid under protest, is hereby denied.

R E'S O L U T I O N NO, 68448 BE IT RESOLVED by the Council of the City of San Diego, as follows: That the claim of Lucile Jardeau of 960 South Coast Boulevard, filed on June 17th, 1938, against the City of San Diego, in the amount of \$2,277.50; said amount alleged to be due for personal injuries sustained by the claimant by reason of falling into an unguarded open place in the pavement in Girard Street; is hereby denied.

RESOLUTION NO. 68449

BE IT RESOLVED by the Council of the City of San Diego, as follows: That the claim of Mrs. Emily M. Metcalf, filed on September 15th, 1938, against the City of San Diego in the amount of \$4.00; said amount alleged to be due for property damage sustained by the claimant, caused by a stone snapping from under a truck tire and breaking a window in her home; is hereby denied. Said claim stated that City Truck #305 was involved.

RESOLUTION NO. 68450

A RESOLUTION AUTHORIZING THE REFUND OF \$10.00 TO DIAMOND CONSTRUCTION COMPANY. ON ACCOUNT OF OVERCHARGE ON SEWER CONNECTIONS.

WHEREAS, Diamond Construction Company, 1245 Garnet Avenue, Pacific Beach, on October 24, 1938, filed with the City Auditor and Comptroller a claim for refund of the sum of \$10.00, being overpayment of fee for sewer connections; and

WHEREAS, the Public Works Director of the City of San Diego has recommended the refund of such overpayment; NOW, THEREFORE,

BE IT RESOLVED by the Council of the City of San Diego, as follows:

That the claim of Diamond Construction Company, 1245 Garnet Avenue, Pacific Beach, filed with the City Auditor and Comptroller on the 24th day of October, 1938, for the refund of the sum of \$10.00, being overpayment of fee for sewer connections, be, and the same is hereby allowed; and the City Auditor and Comptroller of the City of San Diego be, and he is hereby authorized and directed to refund to Diamond Construction Company the sum of \$10.00; said sum to be refunded from the Department of Public Works Fund - Division of Sewers (Series GB-562), as provided by Section 31 of Ordinance No. 1415 (New Series) of the ordinances of said City.

Approved as to form by: H.B.DANIEL

Passed and adopted by the said Council of the said City of San Diego, California, this 1st day of November, 1938, by the following vote, to-wit: YEAS-Councilmen: Crandall, Wansley, Housh, Fish, Stannard, Siebert and Mayor Benbough

NAYS-Councilmen: None ABSENT-Councilmen: None

(SEAL)

J.M.ASHLEY City Clerk of the City of San Diego, California By CLARK M. FOOTE JR. Deputy. I HEREBY CERTIFY that the above and foregoing resolution was passed by the Council of the said City of San Diego, at the time and by the vote, above stated.

J.M.ASHLEY

(SEAL)

City Clerk of the City of San Diego, California By CLARK M. FOOTE, JR

ATTEST: P.J.BENBOUGH Mayor of the City of San Diego, California.

Deputy.

RESOLUTION NO. 68451

BE IT RESOLVED by the Council of the City of San Diego, as follows:

That the bid of the Western Metal Supply Company to furnish The City of San Diego with 20,000 feet 3/4" copper pipe or tubing and 2,000 feet 1" copper pipe or tubing, for the sum of \$3102.00 be, and the same is hereby accepted; and the contract for furnishing same is hereby awarded to said Western Metal Supply Company.

BE IT FURTHER RESOLVED that the City Manager of the City of San Diego is hereby authorized and instructed to enter into and execute on behalf of the City of San Diego, a contract with said Western Metal Supply Company for furnishing of said copper pipe or tubing, pursuant to the plans and specifications therefor on file in the office of the City Clerk.

CERTIFICATE OF CITY AUDITOR AND COMPTROLLER. I HEREBY CERTIFY that the indebtedness and obligation to be incurred by the contract or agreement authorized by the hereto attached resolution, can be incurred without the violation of any of the provisions of the Charter of the City of San Diego; and I do hereby further certify, in conformity with the requirements of Section 80 of the Charter of the City of San Diego, that sufficient moneys to meet the obligations of said contract are actually in the Treasury, or are anticipated to come into the Treasury, to the credit of the appropriation from which the same are to be drawn, and that the said moneys now actually in the Treasury, together with the moneys anti cipated to come into the Treasury, to the credit of said appropriation, are otherwise unencumbered.

Dated November 1, 1938.

G.F.WATERBURY

Auditor and Comptroller of the City of San Diego, California. To be paid out of Series FA-B, Water Distribution, Account 541-2. Limited to \$3,102.00.

RESOLUTION NO. 68452 BE IT RESOLVED by the Council of the City of San Diego, as follows: That the San Diego Consolidated Gas and Electric Company is hereby authorized and directed to install 400 c.p. street lights at the following locations: Biona Drive at Evelyn Place; Vista Street at Evelyn Place; Biona Drive at Evelyn Place; Jefferson Street at Biona Drive; Jefferson Street at Vista Street; Texas Street at Landis Street; Pennsylvania Avenue at Godsal Lane. RESOLUTION NO. 68453 BE IT RESOLVED by the Council of the City of San Diego, as follows: That the San Diego Consolidated Gas and Electric Company is hereby authorized and directed to install 400 c.p. street lights at the following intersections: Upas Street at Louisiana Street; 5th Avenue at Nutmeg Street; 50th Streeteat! NalegWay; . . ; 59th Street at Estelle Street; RESOLUTION NO. 68454 BE IT RESOLVED by the Council of the City of San Diego, as follows: That the San Diego Consolidated Gas and Electric Company is hereby authorized and directed to install 400 c.p. street lights at the following locations: Market Street at 36th Street; Adelaide Street at 61st Street; 18th Street at E Street; Mountain View Drive at Ellison Place; Main Street at Siva Street; Main Street at Yama Street. RESOLUTION NO. 68455 BE IT RESOLVED by the Council of the City of San Diego, as follows: That the San Diego Consolidated Gas and Electric Company is hereby authorized and directed to install 400 c.p. street lights at the following locations: Miraflores Drive at Las Flores Terrace. Olvera Avenue at Bonita Drive; RESOLUTION NO. 68456 BE IT RESOLVED by the Council of the City of San Diego, as follows: That the present regulations for fishing on City-owned reservoirs are hereby changed to allow anglers to fish in the morning. Lakes on which this change is effective shall be at the discretion of the Water Department, Division of Development and Conservation. No boats shall be released to Anglers until after 7:30 o'clock A.M. and no outboard motors shall be allowed on the lakes until 12:00 o'clock noon. RESOLUTION NO. 68457 BE IT RESOLVED by the Council of the City of San Diego, as follows: That a requisition for \$180.00 is hereby authorized to be drawn on the Advertising and Publicity Fund for advertisement in the San Diego Sun in connection with the traffic safety campaign. RESOLUTION NO. 68458 BE IT RESOLVED by the Council of the City of San Diego, as follows: That Mayor P.J.Benbough, Councilman Addison E. Housh and Councilman John S. Siebert are hereby appointed on a committee regarding the furnishing of the Civic Center Building. RESOLUTION NO. 68459 BE IT RESOLVED by the Council of the City of San Diego, as follows: That the City Manager is hereby requested to confer with Councilman John S. Siebert regarding the advisability of securing an extension of time from the United States Government for the construction contract on the Police Headquarters and Jail Building. I HEREBY CERTIFY that the above and foregoing is a full, true and correct copy of Resolutions Nos. 68424 to 68458 inclusive of the Resolutions of the City of San Diego, California, as passed and adopted by the Council of said City on the 1st day of November,

J.M.ASHLEY

m

City Clerk of the City of San Diego, California.

Deputy.

RESOLUTION NO. 68460 EIGHTH AVENUE LIGHTING DISTRICT NO. 1.

1938.

BE IT RESOLVED by the Council of the City of San Diego, as follows:

That the proposed assessment of the total amount of the costs and expenses of the work or improvement of furnishing electric current for the lighting of EIGHTH AVENUE, between the northerly line of Pennsylvania Avenue produced easterly and a line parallel to and distant 125 feet north of the north line of Brooks Avenue; and on PENNSYLVANIA AVENUE, between the west line of Eighth Avenue and the east line of the Alley in Block 7, Crittenden's Addition, produced south, in the City of San Diego, California, made and filed with the Clerk of said Council by the City Engineer of said City of San Diego, and which said proposed assessment is contained in the document entitled, "Engineer's Report and Assessment for Eighth Avenue Lighting District No. 1", filed in the office of said City Clerk October 10, 1938, be, and the same is hereby confirmed.

BE IT FURTHER RESOLVED, that the report of said City Engineer, heretofore made and filed with the Clerk of said Council, being contained in said document hereinabove referred to, be, and the same is hereby adopted as a whole.

RESOLUTION NO. 68461

SEVENTH AVENUE LIGHTING DISTRICT NO.1.

BE IT RESOLVED by the Council of the City of San Diego, as follows:

That the proposed assessment of the total amount of the costs and expenses of the work or improvement of furnishing electric current for the lighting of SEVENTH AVENUE, between the north line of Upas Street and a line parallel to and distant 680 feet north of the north line of Upas Street, in the City of San Diego, California, made and filed with the Clerk of said Council by the City Engineer of said City of San Diego, and which said proposed assessment is contained in the document entitled, "Engineer's Report and Assessment for Seventh Avenue Lighting District No. 1", filed in the office of said City Clerk October 10, 1938, be, and the same is hereby confirmed.

BE IT FURTHER RESOLVED, that the report of said City Engineer, heretofore made and filed with the Clerk of said Council, being contained in said document hereinabove referred to, be, and the same is hereby adopted as a whole.

> RESOLUTION ORDERING IMPROVEMENT NO. 68462 LA JOLLA LIGHTING DISTRICT NO. 1.

RESOLVED, by the Council of the City of San Diego, California, that the public interest and convenience of said City require that the following improvement be made within said City, and therefore the said Council hereby orders the said following improvement to be made, to-wit:

The furnishing of electric current for the lighting of the ornamental street lights located on the following streets, in the City of San Diego, California, to-wit:

LA JOLLA BOULEVARD, between the westerly production of the southerly line of Genter Street and the southeasterly line of Prospect Street;

PROSPECT STREET, between La Jolla Boulevard and Cave Street;

PROSPECT PLACE, between Cave Street and Blue Bird Lane; GIRARD AVENUE, between Silverado Street and Prospect Street;

HERSCHEL AVENUE, between Silverado Street and Prospect Street; and

WALL STREET, between Girard Avenue and Ivanhoe Avenue.

Such furnishing of electric current shall be for the period of one year from and including January 1, 1939, to-wit, to and including December 31, 1939. All of said work shall be done strictly in accordance with the plans and speci-

fications contained in the report of the City Engineer of said City, being document entitled "Engineer's Report and Assessment for La Jolla Lighting District No. 1," filed October 3, 1938 in the office of the City Clerk of said City.

AND BE IT FURTHER RESOLVED that said Council declares, and said Council does hereby declare, that on the 1st day of November, 1938, said Council did by Resolution No. 68424 confirm the proposed assessment of the total amount of the costs and expenses of said proposed improvement, heretofore made and filed with the Clerk of said Council by the City Engineer of said City, and which said proposed assessment is contained in document entitled, "Engineer's Report and Assessment for La Jolla Lighting District No. 1," on file in the office of said City Clerk; and adopted as a whole the report of said City Engineer, as contained in said document.

AND BE It FURTHER RESOLVED that the said assessment is hereby levied upon the respective subdivisions of land in the assessment district, more particularly described in said assessment and report, and the diagram attached thereto, and made a part thereof.

That the Clerk of said City of San Diego is hereby directed to transmit to the Treasurer of the said City of San Diego, the diagram and assessment contained in said report of said City Engineer.

Passed and adopted by the said Council of the said City of San Diego, California, this 9th day of November, 1938, by the following vote, to-wit: YEAS-Councilmen: Crandall, Wansley, Housh, Fish, Siebert and Mayor Benbough NAYS-Councilmen: None ABSENT-Councilman: Stannard

ATTEST: P.J.BENBOUGH

Mayor of the City of San Diego, California. J.M.ASHLEY

(SEAL)

City Clerk of the City of San Diego, California By CLARK M. FOOTE, JR

Deputy.

I HEREBY CERTIFY that the above and foregoing resolution was passed by the Council of the said City of San Diego, at the time and by the vote above stated. J.M.ASHLEY

(SEAL)

City Clerk of the City of San Diego, California By CLARK M. FOOTE, JR

Deputy.

RESOLUTION NO. 68463

DIRECTING NOTICE OF FILING OF ASSESSMENT AND OF THE TIME AND PLACE OF HEARING THEREOF.

RESOLVED, By the Council of the City of San Diego, California:

That the City Clerk of said City be, and he is hereby, authorized and directed to give notice of the filing by the Superintendent of Streets of said City of his assessment No. 1671, made to cover the costs and expenses of the work done upon North and South Alley in Block 109, University Heights, in said City, under Resolution of Intention No. 67683, adopted June 7, 1938, by said Council and also of the time and the place, to be therein fixed by said Clerk, when all persons interested in said work or assessment will be heard by said Council, by posting, mailing and publishing such notice in manner and form required by law, requiring all persons interested therein and feeling aggrieved thereby, to file in writing their appeals therefrom, prior to the day fixed for said hearing. Such notice shall be published twice in the San Diego Sun, a newspaper published and circulated daily in said City and hereby designated for that purpose. The first publication of such notice shall be not less than fifteen (15) days before the time fixed for such hearing.

274

RESOLUTION NO. 68464

BE IT RESOLVED by the Council of the City of San Diego, as follows:

That the City Clerk is hereby authorized and instructed to return all bid checks accompanying bids submitted October 21, 1938, for furnishing The City of San Diego with 1000 feet of 3" fire hose, with the exception of checks accompanying the three low bids submitted, which will be held by the City Clerk until contract is executed between the City and the low bidder.

Approved as to form: H.B.DANIEL

RESOLUTION NO. 68465

BE IT RESOLVED by the Council of the City of San Diego, as follows:

That the City Clerk is hereby authorized and instructed to return all bid checks accompanying bids submitted October 26th, 1938, for furnighing The City of San Diego with 20,000 feet of 3/4 inch copper pipe or tubing, with the exception of checks accompanying the three low bids submitted, which will be held by the City Clerk until contract is executed between the City and the low bidder.

RESOLUTION NO. 68466

A RESOLUTION DETERMINING AND DECLARING THAT THE PUBLIC INTEREST, CONVENIENCE AND NECESSITY OF THE CITY OF SAN DIEGO, CALIFORNIA, AND THE INHABITANTS THEREOF, REQUIRE THE WIDENING OF THAT CERTAIN PUBLIC ROAD KNOWN AS CAMINO DEL RIO. SITUATED WITHIN THE CITY OF SAN DIEGO, BETWEEN THE SOUTHEASTERLY LINE OF TAYLOR STREET AND A NORTHEAST-ERLY LINE OF LOT 7 IN PUEBLO LOT 1113, AS SHOWN ON PLAT OF LOT 32, EX MISSION RANCHO AND PART OF PUEBLO LOT 1113, BEING MAP NO. 875, ON FILE IN THE OFFICE OF THE COUNTY RECORDER OF SAN DIEGO COUNTY, CALIFORNIA; AND THAT THE PUBLIC INTEREST, CONVENIENCE AND NECESSITY DEMAND THE AC-QUISITION OF THE LAND TO BE USED BY SAID CITY FOR THE WIDENING OF SAID ROAD KNOWN AS CAMINO DEL RIO, WITHIN THE AREA AFORESAID; AND DECLARING THE INTENTION OF THE CITY OF SAN DIEGO TO ACQUIRE SAID LANDS AND RIGHTS UNDER EMI-NENT DOMAIN PROCEEDINGS; AND DIRECTING THE CITY ATTORNEY OF THE CITY OF SAN DIEGO TO COMMENCE AN ACTION IN THE SUPERIOR COURT OF THE COUNTY OF SAN DIEGO, STATE OF CALIFORNIA, FOR THE PURPOSE OF CONDEMNING AND ACQUIRING SAID LAND.

275

BE IT RESOLVED by the Council of the City of San Diego, as follows:

Section 1. That the public interest, convenience and necessity of the City of San Diego, State of California, and the inhabitants thereof, require the widening of that certain road known as Camino del Rio, within The City of San Diego, between the southeasterly line of Taylor Street and a northeasterly line of Lot 7 in Pueblo Lot 1113, as shown on Plat of Lot 32, Ex Mission Rancho and Part of Pueblo Lot 1113, being Map No. 875, on file in the office of the County Clerk of said San Diego County, California.

Section 2. That the public interest, convenience and necessity of said City of San Diego, and of the inhabitants thereof, demand the acquisition and taking of said lands for the widening of that certain road known as Camino del Rio, situated within The City of San Diego, between the limits thereof as hereinbefore described.

Section 3. That the property to be taken by said City hereinabove referred to is described as follows, to-wit:

PARCEL 1. All that portion of Lot 1, Block 415, Old San Diego, in the City of San Diego, County of San Diego, State of California, according to Map thereof made by James Pascoe, a certified copy of which map is filed as Miscellaneous Map No. 40, in the Office of the County Recorder of said County of San Diego, together with all that portion of the northeasterly half of Fort Stockton Drive, shown as Walnut Street on said Miscellaneous Map No. 40, closed to public use May 11, 1925 by Resolution No. 34024 of the Common Council of said City of San Diego, lying contiguous to and adjoining said Lot 1 on the southwest, particularly described as follows:

Beginning at a point on the southeasterly line of said Lot 1 which bears north 36° 09' 45" east 82.87 feet from the most southerly corner of said Lot 1; thence north 83° 12' 15" west a distance of 172.12 feet to a point on the southwesterly prolongation of the northwesterly line of said Block 415 which bears south 36° 09' 45" west 0.25 of a foot from the most westerly corner of said Block 415; thence south 36° 09' 45" west along the southwesterly prolongation of the northwesterly line of said Block 415; thence south 36° 09' 45" west along the southwesterly prolongation of the northwesterly line of said Block 415, a distance of 24.75 feet to the center line of original Walnut Street as shown on said Miscellaneous Map No. 40; thence south 53° 50' 15" East along the center line of said original Walnut Street, a distance of 150.00 feet to an intersection with the southwesterly prolongation of the southeasterly line of said Lot 1 as shown on said Miscellaneous Map No. 40; thence north 36° 09' 45" east along the southwesterly prolongation of the southeasterly line of said Lot 1 and along the southeasterly line of said Lot 1, a distance of 107.87 feet to the point or place of beginning; Containing 9947 square feet.

PARCEL 2. All that portion of Lot 3, Block 415, Old San Diego, in the City of San Diego, County of San Diego, State of California, according to Map thereof made by James Pascoe, a certified copy of which map is filed as Miscellaneous Map No. 40, in the Office of the County Recorder of said County of San Diego, particularly described as follows:

the County Recorder of said County of San Diego, particularly described as follows: Beginning at the most southerly corner of said Lot 3; thence north 36° 09' 45" east along the southeasterly line of said Lot 3, a distance of 18.57 feet to a point; thence north 83° 12' 15" west a distance of 37.87 feet to a point on the southwesterly line of said Lot 3 which bears north 53° 50' 15" west 33.00 feet from the most southerly corner of said Lot 3; thence south 53° 50' 15" east along the southwesterly line of said Lot 3, a distance of 33.00 feet to the point or place of beginning; Containing 306 square feet.

PARCEL 3. All that portion of Lot 4, Block 415, Old San Diego, in the City of San Diego, County of San Diego, State of California, according to Map thereof made by James Pas coe, a certified copy of which map is filed as Miscellaneous Map No. 40 in the Office of the County Recorder of said County of San Diego, together with all that portion of the northeasterly half of Fort Stockton Drive, shown as Walnut Street on said Miscellaneous Map No. 40, closed to public use May 11, 1925, by Resolution No. 34024 of the Common Council of said City of San Diego, lying contiguous to and adjoining said Lot 4 on the southwest, particularly described as follows: Beginning at the most easterly corner of said Lot 4; thence north 53° 50' 15" west along the northeasterly line of said Lot 4, a distance of 33.00 feet to a point; thence north 83° 12' 15" west a distance of 134.25 feet to a point on the northwesterly line of said Lot 4 which bears north 36° 09' 45" east 82.87 feet from the most westerly corner of said Lot 4 as shown on said Miscellaneous Map No. 40; thence South 36° 09' 45" west along the northwesterly line of said Lot 4 and along the southwesterly prolongation thereof, a distance of 107.87 feet to an intersection with the center line of said original Walnut Street as shown on said Miscellaneous Map No. 40; thence south 53° 50' 15" east along the center line of said original Walnut Street, a distance of 111.88 feet to a point; thence south 83° 12' 15" east a distance of 43.75 feet to a point on the southwesterly prolongation of the southeasterly line of said Block 415 which bears south 36° 09' 45" west 153.54 feet from the most easterly corner of said Lot 4; thence north 36° 09' 45" east along the southwesterly prolongation of the southeasterly line of said Block 415 and along the southeaster ly line of said Block 415, a distance of 153.54 feet to the point or place of beginning; Containing 21,904 square feet. PARCEL 4. All that portion of Lot 2, Block 470, Old San Diego, in the City of San Diego, County of San Diego, State of California, according to Map thereof made by James Pas coe, a certified copy of which map is filed as Miscellaneous Map No. 40, in the Office of the County Recorder of said County of San Diego, particularly described as follows: Beginning at a point on the northwesterly line of said Lot 2 which bears south 36 07' 15" west 31.90 feet from the most northerly corner of said Lot 2; thence south 84° 31' 48" east a distance of 62.57 feet to a point on the northeasterly line of said Lot 2 which bears south 53° 52' 45" east 53.83 feet from the most northerly corner of said Lot 2; thence north 53° 52' 45" west along the northeasterly line of said Lot 2, a distance of 5.89 feet to a point on the southerly line of Camino del Rio as the same now exists; thence north 85° 18' 15" west along said southerly line of Camino del Rio, a distance of 56.18 feet to a

point on the northwesterly line of said Lot 2 which bears north 36° 07' 15" east 2.61 feet from the point of beginning; thence south 36° 07' 15" west along the northwesterly line of said Lot 2, a distance of 2.61 feet to the point or place of beginning; Containing 158 square feet.

PARCEL 5. All that portion of Lot 4, Block 471, Old San Diego, in the City of San Diego, County of San Diego, State of California, according to Map thereof made by James Pascoe, a certified copy of which map is filed as Miscellaneous Map No. 40 in the Office of the County Recorder of said County of San Diego, particularly described as follows:

Beginning at a point on the southeasterly line of said Lot 4 which bears north 36% 07' 15" east 95.78 feet from the most southerly corner of said Lot 4; thence north 84° 31' 48" west a distance of 187.89 feet to a point on the northwesterly line of said Lot 4 which bears north 36° 07' 15" east 7.02 feet from the most westerly corner of said Lot 4; thence North 36° 07' 15" east along the northwesterly line of said Lot 4, a distance of 5.33 feet to the southerly line of Camino del Rio as the same now exists; thence South 85° 18' 15" to the southerly line of Camino del Rio as the same now exists; thence South 85° 18' 15" east along the said southerly line of Camino del Rio, a distance of 21.62 feet to a point on the southwesterly line of Five Acre Lot 12, Joseph Reiner's Subdivision of Pueblo Lot 1103, according to Map thereof filed in Book 1, Page 183, of Deeds, records of said County Recorder, which bears north 15° 12' 45" west 1.38 feet from the most southerly corner of said Five Acre Lot 12; thence South 15° 12' 45" east along the southwesterly line of said Five Acre Lot 12, a distance of 1.38 feet to the most southerly corner thereof; thence north 74° 47' 15" east along the southeasterly line of said Five Acre Lot 12, a distance of 7.45 feet to a point on said southerly line of Camino del Rio; thence South 85° 18' 15" East along the said southerly line of Camino del Rio; a distance of 154.16 feet to a point on the southeasterly line of said Lot 4 which bears north 36° 07' 15" west a distance of 8.22 feet to the point or place of beginning; Containing 880 square feet. PARCEL 6. All that portion of Five Acre Lot 12, Joseph Reiner's Subdivision of Pueblo Lot 1103, in the City of San Diego, County of San Diego, State of California, ac-

Pueblo Lot 1103, in the City of San Diego, County of San Diego, State of California, ac-cording to Map thereof in Book 1, at page 183, of Deeds, records of the County Recorder of said County of San Diego, particularly described as follows:

Beginning at the most southerly corner of saidFive Acre Lot 12; thence north 74° 47' 15" east along the southeasterly line of said Five Acre Lot 12, a distance of 7.45 feet to a point on the southerly line of Camino del Rio as the same now exists; thence north 85° 18' 15" west along the westerly prolongation of said southerly line of Camino del Rio, a distance of 7.58 feet to a point on the southwesterly line of said Five Acre Lot 12 which bears north 15° 12' 45" west 1.38 feet from the most southerly corner of said Five Acre Lot 12; thence south 15° 12' 45" east along the southwesterly line of said Five Acre Lot 12, a distance of 1.38 feet to the point or place of beginning; Containing 5 square feet.

PARCEL 7. All that portion of Five Acre Lot 12, Joseph Reiner's Subdivision of Pueblo Lot 1103, in the City of San Diego, County of San Diego, State of California, ac-cording to Map thereof in Book 1, at page 183, of Deeds, records of the County Recorder of said County of San Diego, particularly described as follows:

Beginning at the most southerly corner of said Five Acre Lot 12; thence north 74° 47' 15" east along the southeasterly line of said Five Acre Lot 12, a distance of 7.45 feet to the TRUE POINT OF BEGINNING; thence continuing north 74° 47' 15" east along the southeasterly line of said Five Acre Lot 12, a distance of 263.19 feet to a point; thence north 84° 31' 48" west a distance of 289.06 feet to a point on the southwesterly line of said Five Acre Lot 12 which bears north 15° 12' 45" west 101.54 feet from the point of beginning thence south 15° 12' 45" east along the southwesterly line of said Five Acre Lot 12, a dis-tance of 100.16 feet to a point; thence south 85° 18' 15" east a distance of 7.58 feet to the

true point of beginning; Containing 13,735 square feet, or 0.315 of an acre. PARCEL 8. All that portion of Lot 1, Block 472, Old San Diego, in the City of San Diego, County of San Diego, State of California, according to Map thereof made by James Pas coe in 1870, a certified copy of which map is filed as Miscellaneous Map No. 40, in the

Office of the County Recorder of said County of San Diego, particularly described as follows: Beginning at the most northerly corner of said Lot 1; thence south 53° 52' 45" east along the northeasterly line of said Lot 1, a distance of 41.50 feet to a point; thence north 84° 31' 48" west a distance of 48.23 feet to a point on the northwesterly line of said Lot 1 which bears south 36° 07' 15" west 24.59 feet from the most northerly corner of said Lot 1; thence north 36° 07' 15" wast along the northwesterly line of said Lot 1, a distance of 24.59 feet to the point or place of beginning; Containing 510 square feet. PARCEL 9. All that portion of Lot 2, Block 472, Old San Diego, in the City of San

Diego, County of San Diego, State of California, according to Map thereof made by James Pascoe in 1870, a certified copy of which map is filed as Miscellaneous Map No. 40, in the Office of the County Recorder of said County of San Diego, particularly described as follows:

Beginning at the most westerly corner of said Lot 2; thence north 36° 07' 15" east along the northwesterly line of said Lot 2, a distance of 91.65 feet to a point; thence south 84° 31' 48" east a distance of 114.46 feet to a point on the northeasterly line of said Lot 2 which bears north 53° 52' 45" west 51.54 feet from the most easterly corner of said Lot 2; thence south 53° 52' 45" east along the northeasterly line of said Lot 2, a distance of 51.54 feet to the most easterly corner of said Lot 2; thence south 36° 07' 15" west along the southeasterly line of said Lot 2, a distance of 85.70 feet to a point; thence north 84° 31' 48" west a distance of 126.12 feet to a point on the southwesterly line of said Lot 2 which bears south 53° 52' 45" east 41.50 feet from the most westerly corner of said Lot 2; thence north 53° 52' 45" west along the southwesterly line of said Lot 2, a distance of 41.50 feet to the point or place of beginning; Containing 15,462 square feet.

PARCEL 10. All that portion of Lot 3, Block 472, Old San Diego, in the City of Sar Diego, County of San Diego, State of California, according to Map thereof made by James Pascoe in 1870, a certified copy of which map is filed as Miscellaneous Map No. 40, in the Office

of the County Recorder of said County of San Diego, particularly described as follows: Beginning at the most northerly corner of said Lot 3; thence south 53° 52' 45" east along the northeasterly line of said Lot 3, a distance of 144.61 feet to a point which bears north 53° 52' 45" west 5.59 feet from the most easterly corner of said Lot 3; thence north 84° 31' 48" west a distance of 168.11 feet to a point on the northwesterly line of said Lot 3 which bears south 36° 07' 15" west 85.70 feet from the most northerly corner of said Lot 3; thence north 36° 07' 15" east along the northwesterly line of said Lot 3, a dis-tance of 85.70 feet to the point or place of beginning; Containing 6197 square feet.

PARCEL 11. All that portion of Pueblo Lot 1120, of the Pueblo Lands of San Diego, in the City of San Diego, County of San Diego, State of California, according to Map thereof made by James Pascoe in 1870, a certified copy of which map is filed as Miscellaneous Map No. 36, in the Office of the County Recorder of said County of San Diego, particularly described as follows:

Beginning at a point on the northeasterly line of Block 472, Old San Diego, accord ing to Map thereof made by James Pascoe in 1870, a certified copy of which map is filed as Miscellaneous Map No. 40, in the Office of said County Recorder, which bears north 53° 52' 45" west 5.59 feet from the most easterly corner of said Block 472; thence south 84° 31' 48" east a distance of 482.33 feet to a point on the southeasterly line of that certain tract of land described in deed from Jelle Van Arum and Nella Mae Van Arum, husband and wife, to Byrdina R. Clay and Marcia E. Clay, mother and daughter, dated December 15, 1936, recorded

in Book 591 of Official Records, at page 462, records of said County Recorder; thence north 70° 45' east along a southeasterly line of said tract of land described in said deed to Byrdina R. Clay and Marcia E. Clay, a distance of 58.09 feet to an angle point in the exterior boundary line of said tract of land described in said deed; thence north 48° 25' east along a southeasterly line of said tract of land described in said deed to Byrdina R. Clay

and Marcia E. Clay, a distance of 103.37 feet to a point; thence north 84° 31' 48" west a distance of 774.27 feet to a point on the northeasterly line of said Block 472 which bears north 53° 52' 45" west 196.15 feet from the point of beginning of this description; thence south 53° 52' 45" east along the northeasterly line of said Block 472, a distance of 196.15 feet to the point or place of beginning; Containing 30,448 square feet, or 0.699 of an acre. PARCEL 12. All that portion of Pueblo Lot 1120, of the Pueblo Lands of San Diego,

in the City of San Diego, County of San Diego, State of California, according to Map thereof made by James Pascoe in 1870, a certified copy of which map is filed as Miscellaneous Map No. 36, in the Office of the County Recorder of said County of San Diego, particularly described as follows:

Beginning at a point on the northeasterly line of Block 472, Old San Diego, according to Map thereof made by James Pascoe in 1870, a certified copy of which map is filed as Miscellaneous Map No. 40, in the Office of said County Recorder, which bears north 53° 52' 45" west 5.59 feet from the most easterly corner of said Block 472; thence south 84° 31' 48" east a distance of 482.33 feet to a point on a northwesterly line of that certain tract of land described in deed from Clara Sturges Johnson to Hiram D. Newton and Lucile Newton, husband and wife, dated February 18, 1936, recorded in Book 482 of Official Records, at page 431, records of said County Recorder, said last described point also being a point on a southeasterly line of that certain tract of land described in deed from Jelle Van Arum and Nella Mae Van Arum, husband and wife, to Byrdina R. Clay and Marcia E. Clay, mother and daughter, dated December 15, 1936, recorded in Book 591 of Official Records, at page 462, records of said County Recorder, the TRUE POINT OF BEGINNING; thence continuing South 84° 31' 48" east a distance of 464.61 feet to a point on the east line of said tract of land described in said deed to Hiram D. Newton and Lucile Newton as said east line was establish ed and defined by that certain R. of S. Map No. 577, made by Norman C. Glover, Licensed Sur veyor No. 1880, filed in the Office of the County Recorder of said County of San Diego; thence north along said east line as established and defined by said R. of S. Map. a distance of 8.97 feet to a point on the southerly line of Camino del Rio as the same now exists; thence north 85° 04' 41" west along said southerly line of Camino del Rio, a distance of 453.75 feet to a point on a northwesterly line of said tract of land described in said deed to Hiram D. Newton and Lucile Newton which bears north 70° 45' east 11.05 feet from the true point of beginning of this description; thence south 70° 45' west along said northwesterly line, a distance of 11.05 feet to the true point of beginning; Containing 3096 : ... square feet, or 0.071 of an acre.

PARCEL 13. All that portion of Pueblo Lot 1120, of the Pueblo Lands of San Diego, in the City of San Diego, County of San Diego, State of California, according to Map thereof made by James Pascoe in 1870, a certified copy of which map is filed as Miscellaneous Map No. 36, in the Office of the County Recorder of said County of San Diego, particularly described as follows:

Beginning at a point on the northeasterly line of Block 472, Old San Diego, according to Map thereof made by James Pascoe in 1870, a certified copy of which map is filed as Miscellaneous Map No. 40, in the Office of said County Recorder, which bears north 53° 52' 45" west 5.59 feet from the most easterly corner of said Block 472; thence south 84° 31 48" east a distance of 482.33 feet to a point on a northwesterly line of that certain tract of land described in deed from Clara Sturges Johnson to Hiram D. Newton and Lucile Newton, husband and wife, dated February 18, 1936, recorded in Book 482 of Official Records, at page 431, records of said County Recorder, said last described point also being a point on a southeasterly line of that certain tract of land described in deed from Jelle Van Arum and Nella Mae Van Arum, husband and wife, to Byrdina R. Clay and Marcia E. Clay, mother and daughter, dated December 15, 1936, recorded in Book 591 of Official Records, at page 462, records of said County Recorder; thence north 70° 45' east along said northwesterly line of said tract of land described in said deed to Hiram D. Newton and Lucile Newton, husband and wife, being also along said southeasterly line of said tract of land described in said deed to Byrdina R. Clay and Marcia E. Clay, a distance of 11.05 feet to the southwesterly corner of that certain parcel of highway right of way described in deed from Hiram D. Newton and Lucile Newton, husband and wife, to The City of San Diego, dated October 8, 1936, recorded in Book 613 of Official Records, at page 242, records of said County Recorder, the TRUE POINT OF BEGINNING; thence south 85° 04' 41" east along the southerly line of said parcel of highway right of way described in said deed to The City of San Diego, a distance of 453.75 feet to a point on the east line of said tract of land described in said deed to Hiram D. Newton and Lucile Newton, husband and wife, as said east line was established and defined by that certain R. of S. Map #577, made by Norman C. Glover, Licensed Surveyor #1880, filed in the Office of said County Recorder; thence North along said east line a distance of 64.70 feet to a point on a southwesterly line of that certain tract or parcel of land described in deed from S.D.Allen and Phernie A. Allen, husband and wife, to Ernest Benard, dated March 25, 1898, recorded in Book 270 of Deeds, at page 6, records of said County Recorder, asisaid southwesterly line was established and defined by said R. of S. Map No. 577; thence North 71° 55' West along said southwesterly line, a distance of 122.12 feet to a point on the northerly line of said parcel of highway right of way described in said deed to The City of San Diego; thence north 84° 31' 48" west along the northerly line of said parcel of highway right of way described in said deed to The City of San Diego, a distance of 215.22 feet to a point on a northwesterly line of said tract of land described in said deed to Hiram D. Newton and Lucile Newton, husband and wife, being also a point on a southeaster ly line of said tract of land described in said deed to Byrdina R. Clay and Marcia E. Clay, mother and daughter; thence south 48° 25' west along said northwesterly line of said tract of land described in said deed to Hiram D. Newton and Lucile Newton, husband and wife, be-ing also along a southeasterly line of said tract of land described in said deed to Byrdina R. Clay and Marcia E. Clay, mother and daughter, a distance of 103.37 feet to an angle point; thence south 70° 45' west along a northwesterly line of said tract of land described in said deed to Hiram D. Newton and Lucile Newton, husband and wife, being also along a southeaster ly line of said tract of land described in said deed to Byrdina R. Clay and Marcia E. Clay, mother and daughter, a distance of 47.04 feet to the True Point of Beginning; Containing 34,126 square feet, or 0.783 of an acre. PARCEL 14. All that portion of Pueblo Lot 1120 of the Pueblo Lands of San Diego,

PARCEL 14. All that portion of Pueblo Lot 1120 of the Pueblo Lands of San Diego, in the City of San Diego, County of San Diego, State of California, according to Map thereof made by James Pascoe in 1870, a certified copy of which map is filed as Miscellaneous Map No. 36, in the Office of the County Recorder of said County of San Diego, particularly described as follows:

Beginning at a point on the northeasterly line of Block 472, Old San Diego, according to Map thereof made by James Pascoe in 1870, a certified copy of which map is filed as Miscellaneous Map No. 40, in the Office of said County Recorder, which bears north 53° 52' 45" west 5.59 feet from the most easterly corner of said Block 472; thence south 84° 31 48" east a distance of 946.94 feet to a point on the west line of that certain tract of land described in deed from S.D.Allen and Phernie A. Allen, husband and wife, to Ernest Benard,

-. 0

dated March 25, 1898, recorded in Book 270 of Deeds, at page 6, records of said County Recorder, as said west line was established and defined by that certain R. of S. Map No. 577, made by Norman C. Glover, Licensed Surveyor No. 1880, filed in the Office of said County Recorder, the TRUE POINT OF BEGINNING; thence continuing south 84° 31' 48" east a distance of 35.58 feet to the point of a tangent curve concaved northerly having a radius of 2050 feet; thence easterly along the arc of said curve a distance of 136.08 feet to a point of tangency; thence south 88° 20' east, tangent to said curve, a distance of 254.94 feet to a point on the easterly line of said tract of land described in said deed to Ernest Benard; thence north 15° 47' 30" east along said easterly line a distance of 77.28 feet to the northwester ly corner of that certain strip or parcel of land conveyed to The City of San Diego by deed from S.D.Allen and H.D.Allen, dated March 9th, 1915; recorded in Book 680 of Deeds, at page 286, records of said County Recorder; said last described point also being a point on a curve concaved northerly having a radius which bears north 1° 14' east 975 feet therefrom; thence easterly along the arc of said last described curve being also along the northerly line of said strip or parcel of land so conveyed to the City of San Diego, a distance of 15.33 feet to a point of tangency; thence south 88° 20' east, tangent to said last describ-ed curve, and along the northerly line of said strip or parcel of land so conveyed to the City of San Diego, a distance of 59.67 feet to the southeasterly corner of that certain tract of parcel of land described in deed from Harvey D. Allen and Stella D. Allen, husband and wife, to Ernest Benard, dated September 2, 1915, recorded in Book 688 of Deeds, at page 256, records of said County Recorder; thence north 9° 19' 16" east along the easterly line of said tract or parcel of land described in said deed from Harvey D. Allen and Stella H. Allen, husband and wife, to Ernest Benard, a distance of 24.54 feet to the northwesterly corner of that most northerly strip or parcel of highway right of way conveyed to the City of San Diego by deed from Harvey D. Allen and Stella H. Allen, husband and wife, dated September 5, 1929, recorded in Book 1690 of Deeds, at page 347, records of said County Recorder; thence north 88° 20' west a distance of 352.42 feet to the point of a tangent curve concaved northerly having a radius of 1950.00 feet; thence westerly along the arc of said last described curve a distance of 129.44 feet to a point of tangency; thence north 84° 31' 48" west a distance of 161.78 feet to an intersection with a southwesterly line of said tract of land described in said deed to Ernest Benard from S.D.Allen and Phernie A. Allen, husband and wife, as said southwesterly line is located and defined by said R. of S. Map No. 577; thence south 71° 55' east along said last described southwesterly line a dis-tance of 122.12 feet to an angle point in the exterior boundary line of said tract of land described in said deed to Ernest Benard from S.D. Allen and Phernie A. Allen, husband and wife, as said angle point is shown on said R. of S. Map No. 577; thence south along the west line of said tract of land last above described, a distance of 73.67 feet to the True Point of Beginning; Containing 44,310 square feet, or 1.017 acres.

PARCEL 15. All that portion of Pueblo Lot 1120, of the Pueblo Lands of San Diego, in the City of San Diego, County of San Diego, State of California, according to Map thereof made by James Pascoe in 1870, a certified copy of which map is filed as Miscellaneous Map No. 36, in the Office of the County Recorder of said County of San Diego, particularly described as follows:

Beginning at a point on the northeasterly line of Block 472, Old San Diego, according to Map thereof made by James Pascoe in 1870, a certified copy of which map is filed as Miscellaneous Map No. 40, in the Office of said County Recorder, which bears north 53° 52' 45" west 5.59 feet from the most easterly corner of said Block 472; thence South 84° 31 48" east a distance of 982.52 feet to the point of a tangent curve concaved northerly having a radius of 2050.00 feet; thence easterly along the arc of said curve, a distance of 136.08 feet to a point of tangency; thence south 88° 20' east tangent to said curve a distance of 254.94 feet to a point on the westerly line of that certain tract of land described in deed from Sereno D. Allen and Phernie A. Allen, husband and wife, to Harvey D. Allen, dated October 17, 1899, recorded in Book 281 of Deeds, at page 497, records of said County Record er, the TRUE POINT OF BEGINNING; thence north 15° 47' 30" east along the westerly line of said tract of land described in said deed to Harvey D. Allen, a distance of 9.54 feet to the southwesterly corner of the most southerly strip or parcel of highway right of way conveyed to The City of San Diego by deed from Harvey D. Allen and Stalla H. Allen, husband and wife, dated September 5, 1929; recorded in Book 1690 of Deeds, at page 347, records of said County Recorder; thence south 85° 18' 15" east along the southerly line of said strip or parcel of right of way, a distance of 120.96 feet to the point of a tangent curve concaved northerly having a radius of 2050.00 feet; thence easterly along the arc of said last described curve, being also along the southerly line of said strip or parcel of right of way, a distance of 108.38 feet to a point which bears north 88° 20' east 231.45 feet from the true point of beginning of this description; thence south 88° 20' west 231.45 feet to the True Point of Beginning 1710 square feet, or 0.039 of an acre.

PARCEL 16. All that portion of Pueblo Lot 1119 of the Pueblo Lands of San Diego, in the City of San Diego, County of San Diego, State of California, according to Map thereof made by James Pascoe in 1870, a certified copy of which map is filed as Miscellaneous Map No. 36, in the Office of the County Recorder of said County of San Diego, particularly described as follows:

Beginning at a point on the westerly line of Pueblo Lot 1105, according to Partition Map of Pueblo Lots 1104 and 1105 on file in the Office of the County Clerk of said County in Civil Action #1029 in the Superior Court of said County of San Diego which bears north 15° 33' west 52.00 feet from the southwesterly corner of said Pueblo Lot 1105; thence continuing north 15° 33' west along the westerly line of said Pueblo Lot 1105, a distance of 25.55 feet to a point; thence south 75° 08' west a distance of 759.95 feet to an intersection with the west line of that certain tract of land described in deed from Robert M. Baldick and Ellen Jane Baldick, to Waldo Tarbox, dated June 6, 1905, recorded June 6, 1905, in Book 366 of Deeds, at page 234, records of said County Recorder; thence south along said west line, a distance of 30.37 feet to the northwesterly corner of that certain strip or parcel of land conveyed to the City of San Diego by deed from J.C.Merrill dated March 11, 1915, recorded May 21, 1915, in Book 680 of Deeds, at page 285, records of said County Recorder; thence north 74° 51' east along the northerly line of said strip or parcel of land so conveyed to the City of San Diego by said deed from J.G.Merrill, a distance of 768.06 feet to the point or place of beginning; Containing 20,968 square feet, or 0.481 of an acre. PARCEL 17. All that portion of Pueblo Lot 1119 of the Pueblo Lands of San Diego, in the City of San Diego, County of San Diego, State of California, according to Map thereof made by James Pascoe in 1870, a certified copy of which map is filed as Miscellaneous Map No. 36, in the Office of the County Recorder of said County of San Diego, particularly de-

scribed as follows: Beginning at the southwesterly corner of Pueblo Lot 1105, according to Partition Map of Pueblo Lots 1104 and 1105 on file in the Office of the County Clerk of said County of San Diego in Civil Action #1029 in the Superior Court of said County; thence north 15° 33' west along the westerly line of said Pueblo Lot 1105, a distance of 2.00 feet to the southeasterly corner of that certain strip or parcel of land conveyed to the City of San Diego by deed from J.G.Merrill dated March 11, 1915, recorded May 21, 1915, in Book 680 of Deeds, at page 285, records of said County Recorder; thence south 74° 54' west along the southerly line of said strip or parcel of land so conveyed to the City of San Diego by said deed from J.G.Merrill, a distance of 18.76 feet to an intersection with the northerly line of that certain tract of land described in deed from Robert M. Baldick and Ellen J. Baldick, husband and wife, to H.A.Clark and Eliza Clark, husband and wife, dated August 29, 1906, recorded in Book 395 of Deeds, at page 278, records of said County Recorder; thence north 80° 33' 30" east (Record: North 74-1/2° East) along the northerly line of said tract of land described in said deed to H.A.Clark and Eliza Clark, husband and wife, a distance of 18.88 feet to the point or place of beginning; Containing 19.00 square feet, or 0.0004 of an acre.

PARCEL 18. All that portion of Pueblo Lot 1119 of the Pueblo Lands of San Diego, in the City of San Diego, County of San Diego, State of California, according to Map thereof made by James Pascoe in 1870, a certified copy of which map is filed as Miscellaneous Map No. 36, in the Office of the County Recorder of said County of San Diego, particularly described as follows:

Beginning at the southwesterly corner of Pueblo Lot 1105, according to Partition Map of Pueblo Lots 1104 and 1105, filed in the Office of the County Clerk of said County of San Diego in Civil Action No. 1029 of the Superior Court of the State of California, in and for said County of San Diego; thence South 77° 08' 01" west (Record: South 74-1/2° West) along the southerly line of that certain tract of land described in deed from Robert M. Baldick and Ellen Jane Baldick, husband and wife, to Waldo Tarbox, dated June 6, 1905, recorded in Book 366 of Deeds, at page 234, records of said County Recorder, a distance of 347.96 feet to an intersection with the west line of that certain tract of land described in deed from Robert M. Baldick and Ellen J. Baldick, husband and wife, to H.A.Clark and Eliza Clark, husband and wife, dated August 29, 1906, recorded in Book 395 of Deeds, at page 278, records of said County Recorder; thence north along the west line of said tract of land described in said deed to H.A.Clark and Eliza Clark, a distance of 21.07 feet to the northwesterly corner thereof; thence north 80° 33' 30" east along the northerly line of said tract of land described in said deed to H.A.Clark and Eliza Clark a distance of 343.87 feet to the point or place of beginning; Containing 3573 square feet, or 0.082 of an acre. PARCEL 19. All that portion of Pueblo Lot 1119 of the Pueblo Lands of San Diego,

PARCEL 19. All that portion of Pueblo Lot 1119 of the Pueblo Lands of San Diego, in the City of San Diego, County of San Diego, State of California, according to Map thereof made by James Pascoe in 1870, a certified copy of which map is filed as Miscellaneous Map No. 36, in the Office of the County Recorder of said County of San Diego, particularly described as follows:

Beginning at the southwesterly corner of Pueblo Lot 1105, according to Partition Map of Pueblo Lots 1104 and 1105, filed in the Office of the County Clerk of said County of San Diego in Civil Action #1029 of the Superior Court of the State of California, in and for the County of San Diego; thence south 77° 08' 01" west (Record: South 74-1/2° West) along the southerly line of that certain tract of land described in deed from Robert M. Baldick and Ellen Jane Baldick, husband and wife, to Waldo Tarbox, dated June 6, 1905, recorded in Book 366 of Deeds, at page 234, records of said County Recorder, a distance of 347.96 feet to an intersection with the east line of that certain tract of land described in deed from Robert M. Baldick and Ellen Jane Baldick, husband and wife, to Henry Grey, dated June 6, 1905, recorded in Book of Deeds 366, at page 379, records of said County Recorder, the TRUE POINT OF BEGINNING; thence north along the east line of said tract of land described in said deed to Henry Grey, a distance of 21.07 feet to the northeasterly corner thereof; thence south 74° 26' 16" west (Record: South 74-1/2° West) along the northerly line of said tract of land described in said deed to Henry Grey, a distance of 436.77 feet to the northwest corner of said tract of land described in said deed to Henry Grey; thence north 77° 08' 01" east along the southerly line of said tract of land described in said deed tance of 431.60 feet to the True Point of Beginning; Containing 4443 square feet, or 0.102

PARCEL 20. All that portion of Pueblo Lot 1119 of the Pueblo Lands of San Diego, in the City of San Diego, County of San Diego, State of California, according to Map thereof made by JamesPascoe in 1870, a certified copy of which map is filed as Miscellaneous Map No. 36, in the Office of the County Recorder of said County of San Diego, particularly described as follows:

Beginning at the southwesterly corner of Pueblo Lot 1105, according to Partition Map of Pueblo Lots 1104 and 1105, filed in the Office of the County Clerk of said County of San Diego in Civil Action #1029 of the Superior Court of the State of California, in and for the County of San Diego; thence south 77° 08' 01" west (Record: South 74-1/2° West) along the southerly line of that certain tract of land described in deed from Robert M. Baldick and Ellen Jane Baldick, husband and wife, to Waldo Tarbox, dated June 6, 1905, recorded in Book 366 of Deeds, at page 234, records of said County Recorder, a distance of 347.96 feet to an intersection with the east line of that certain tract of land described in deed from Robert M. Baldick and Ellen Jane Baldick, husband and wife, to Henry Grey, dated June 6,1905, recorded in Book 366 of Deeds, at page 379, records of said County Recorder, the TRUE POINT OF BEGINNING; thence south along the east line of said tract of land described in said deed to Henry Grey, a distance of 13.84 feet to the northeasterly corner of that certain strip or parcel of highway right of way conveyed to the City of San Diego by deed from Henry Grey dated August 1, 1929, recorded in Book 1704 of Deeds, at page 107, records of said County Recorder; thence south 74° 46' 46" west (Record: South 74° 51' West) along the northerly line of said strip or parcel of highway right of way so conveyed to the City of San Diego by Henry Grey, a distance of 436.06 feet to the northwesterly corner thereof, said last described point being also a point on the west line of said tract of land described in said deed to Henry Grey; thence north along said west line a distance of 32.21 feet to the northwesterly corner of said tract of land described in said deed to Henry Grey; thence north 77 08' 01" east (Record: North 74-1/2° East) along the southerly line of said tract of land described in said deed to Waldo Tarbox, a distance of 431.60 feet to the True Point of Beginning; Containing 9695 square feet, or 0.223 of an acre. PÁRCEL 21. All that portion of Pueblo Lot 1119 of the Pueblo Lands of San Diego, in the City of San Diego, County of San Diego, State of California, according to Map thereof made by James Pascoe in 1870, a certified copy of which map is filed as Miscellaneous Map No. 36, in the Office of the County Recorder of said County of San Diego, particularly described as follows: Beginning at the southwesterly corner of Pueblo Lot 1105, according to Partition Map of Pueblo Lots 1104 and 1105, filed in the Office of the County Clerk of said County of San Diego in Civil Action No. 1029 of the Superior Court of the State of California, in and for said County of San Diego; thence south 77° 08' 01" west (Record: South 74-1/2° West) along the southerly line of that certain tract of land described in deed from Robert M. Baldick and Ellen Jane Baldick, husband and wife, to Waldo Tarbox, dated June 6, 1905, recorded in Book 366 of Deeds, at page 234, records of said County Recorder, a distance of 347.96 feet to an intersection with the west line of that certain tract of land described in deed from Robert M. Baldick and Ellen J. Baldick, husband and wife, to H.A.Clark and Eliza Clark, husband and wife, dated August 29, 1906, recorded in Book 395 of Deeds, at page 278, records of said County Recorder; thence south along the west line of said tract of land so conveyed to H.A.Clark and Eliza Clark, husband and wife, a distance of 13.84 feet to the northwesterly corner of that certain parcel of street or highway right of way described in deed of easement from Harland A. Clark, a widower, to The City of San Diego, dated September 23, 1936, recorded in Book 607 of Official Records, at page 385, records of said County Recorder; thence north 74° 51' wast along the northerly line of said parcel of right of way described in said deed from Harland A. Clark, a distance of 63.86 feet to an angle point; thence north 74° 54'

east along the northerly line of said parcel of right of way described in said deed from Harland A. Clark, a distance of 286.48 feet to the point or place of beginning; Containing 2331 square feet, or 0.054 of an acre.

PARCEL 22. All that portion of Pueblo Lot 1119 of the Pueblo Lands of San Diego, in the City of San Diego, County of San Diego, State of California, according to Map there of made by James Pascoe in 1870, a certified copy of which map is filed as Miscellaneous Map No. 36, in the Office of the County Recorder of said County of San Diego, particularly described as follows:

Beginning at the southwesterly corner of Pueblo Lot 1105, according to Partition Map of Pueblo Lots 1104 and 1105, filed in the Office of the County Clerk of said County of San Diego in Civil Action No. 1029 of the Superior Court of the State of California, in and for the County of San Diego; thence south 74° 54' west along the northerly line of that cert tain parcel of street or highway right of way described in deed of easement from Harland A. Clark to the City of San Diego, dated September 23, 1936, recorded in Book 607 of Official Records, at page 385, records of said County Recorder, a distance of 286.48 feet to an angle point; thence south 74° 51' west along the northerly line of said parcel of right of way a distance of 63.86 feet to the northwesterly corner thereof, said last described point being also a point on the west line of that certain tract of land described in deed from Robert M. Baldick and Ellen J. Baldick, husband and wife, to H.A.Clark and Eliza Clark, husband and wife, dated August 29, 1906, recorded in Book of Deeds 395, at page 278, records of said County Recorder; thence south along said west line a distance of 23.50 feet to the southeasterly corner of that certain strip or parcel of highway right of way described in deed of easement from Henry Grey to The City of San Diego, dated August 1, 1929, recorded in Book of Deeds 1704, at page 107, records of said County Recorder; thence north 75° 08' east a distance of 18.51 feet to a point on the easterly line of said tract of land described in said deed from Robert M. Baldick and Ellen J. Baldick, husband and wife, to H. A.Clark and Eliza Clark, husband and wife; thence north 4° 30' west along said easterly line a distance of 18.51 feet to a point on the southerly line of said Pueblo Lot 1119, said last described point being also a point on the southerly line of said Pueblo Lot 1105; thence south 75° 21' west along said northerly line of said Pueblo Lot 1105; the southerly line of said Pueblo Lot 1105, a distance of 901.47 feet to the po

of beginning; Containing 25,390 square feet, or 0.583 of an acre. PARCEL 23. All that portion of Lot 3, in Pueblo Lot 1105, in the City of San Diego, County of San Diego, State of California, according to Partition Map of Pueblo Lots 1104 and 1105, filed in the Office of the County Clerk of said County of San Diego, in Civil Action No. 1029 of the Superior Court of the State of California, in and for the County of San Diego, particularly described as follows:

Beginning at the southwesterly corner of said Pueblo Lot 1105; thence north 75° 21' east along the southerly line of said Pueblo Lot 1105, a distance of 901.47 feet to a point on the easterly line of that certain tract or parcel of land described in that certain deed from Robert M. Baldick and Ellen J. Baldick, husband and wife, to H.A.Clark and Eliza Clark, husband and wife, dated August 29, 1906, recorded in Book 395 of Deeds, at page 278, in the Office of the County Recorder of said County of San Diego; thence north 4° 30' west along the easterly line of said tract or parcel of land described in said deed to said H.A.Clark and Eliza Clark, a distance of 10.16 feet to the southeasterly corner of that certain strip or parcel of land described in that certain deed from H.A.Clark and Eliza Clark, husband and wife, to The City of San Diego, dated March 16, 1915, recorded in Book 680 of Deeds, at page 289, in the Office of said County Recorder; thence south 74° 51' west along the southerly line of said strip or parcel of land described in said deed to The City of San Diego, a distance of 903.32 feet to a point on the westerly line of said Pueblo Lot 1105 which bears north 15° 33' west 2.00 feet from the point of beginning; thence south 15° 33' east along the westerly line of said Pueblo Lot 1105, a distance of 2.00 feet to the point or place of beginning; Containing 5414 square feet, or 0.124 of an acre.

PARCEL 24. All that portion of Pueblo Lot 1119 of the Pueblo Lands of San Diego, in the City of San Diego, County of San Diego, State of California, according to Map thereof made by James Pascoe in 1870, a certified copy of which map is filed as Miscellaneous Map No. 36, in the Office of the County Recorder of said County of San Diego, particularly described as follows:

Beginning at the most easterly northeasterly corner of said Pueblo Lot 1119, said point of beginning also being the most westerly northwesterly corner of Pueblo Lot 1118, according to said Pascoe Map; thence south 75° 21' west along a northerly line of said Pueblo Lot 1119, a distance of 238.14 feet to an intersection with the easterly line of that certain tract of land described in deed from Robert M. Baldick and Ellen J. Baldick, husband and wife, to H.A.Clark and Eliza Clark, husband and wife, dated August 29, 1906, recorded in Book 395 of Deeds, at page 278, in the Office of said County Recorder; thence south 4° 30' east along said easterly line, a distance of 18.51 feet to a point; thence north 75° 08' east, a distance of 236.80 feet to a point on the east line of said Pueblo Lot 1119 which bears south 17.62 feet from the point of beginning; thence north along said east line, a distance of 17.62 feet to the point or place of beginning; containing 4184 square feet, or 0.096 of an acre.

PARCEL 25. All that portion of Pueblo Lot 1118 of the Pueblo Lands of San Diego,

280

1

in the City of San Diego, County of San Diego, State of California, according to Map thereof made by James Pascoe in 1870, a certified copy of which map is filed as Miscellaneous Map No. 36, in the Office of the County Recorder of said County of San Diego, particularly described as follows:

Beginning at a point on a northerly line of said Pueblo Lot 1118 which bears north 75° 21' east 144.82 feet from the most westerly northwesterly corner of said Pueblo Lot 111 thence continuing north 75° 21' east along said northerly line of said Pueblo Lot 1118, a distance of 390.69 feet to the northwesterly corner of that certain strip or parcel of high way right of way described in deed from the County of San Diego to The City of San Diego, a municipal corporation, dated April 14, 1930, recorded in Book 1765 of Deeds, at page 365, in the Office of said County Recorder; thence south 14° 39' east (Record: south 15° 19' east) along the westerly line of said strip or parcel of highway right of way described in said deed to The City of San Diego, a distance of 14.87 feet to a point, said last described point being also a point on a curve concaved northerly whose center bears north 17° 37' 10" west 1050 feet from said last described point; thence westerly along the arc of said curve a distance of 50.45 feet to a point of tangency; thence south 75° 08' west a distance of 343.76 feet to a point which bears south 4° 30' east 17.10 feet from the point of beginning of this description; thence north 4° 30' west a distance of 17.10 feet to the point or place of beginning; containing 6,442 square feet, or 0.148 of an acre.

PARCEL 26. All that portion of P_ueblo Lot 1118 of the Pueblo Lands of San Diego, in the City of San Diego, County of San Diego, State of California, according to Map thereof made by James Pascoe in 1870, a certified copy of which map is filed as Miscellaneous Map No. 36, in the Office of the County Recorder of said County of San Diego, particularly described as follows: Beginning at the most easterly northeasterly corner of Pueblo Lot 1119, according to said Pascoe Map, said point of beginning also being the most westerly northwesterly corner of said Pueblo Lot 1118; thence north 75° 21' east along a northerly line of said Pueblo Lot 1118, a distance of 135.66 feet to a point; thence south 4° 30' east a distance of 17.13 feet to a point; thence south 75° 08' west a distance of 137.00 feet to a point on the west line of said Pueblo Lot 1118 which bears south 17.62 feet from the point of beginning of this description; thence north along said west line a distance of 17.62 feet to the point or place of beginning; containing 2307 square feet, or 0.053 of an acre.

PARCEL 27. All that portion of Pueblo Lot 1118 of the Pueblo Lands of San Diego, in the City of San Diego, County of San Diego, State of California, according to Map thereof made by James Pascoe in 1870, a certified copy of which map is filed as Miscellaneous Map No. 36, in the Office of the County Recorder of said County of San Diego, particularly described as follows:

Beginning at a point on a northerly line of said Pueblo Lot 1118 which bears north 75° 21' east 135.66 feet from the most westerly northwesterly corner of said Pueblo Lot 1118; thence continuing north 75° 21' east along said northerly line of said Pueblo Lot 1118, a distance of 9.16 feet to a point; thence south 4° 30' east, a distance of 17.10 feet; thence south 75° 08' west a distance of 9.16 feet to a point; thence north 4° 30' west a distance of 17.13 feet to the point or place of beginning; containing 154 square feet, or 0.004 of an acre.

PARCEL 28. All that portion of Lot 4, in Pueblo Lot 1105, in the City of San Diego, County of San Diego, State of California, according to Partition Map of Pueblo Lots 1104 and 1105, filed in the Office of the County Clerk of said County of San Diego, in Civil Action No. 1029 of the Superior Court of the State of California, in and for the County of San Diego, particularly described as follows:

Beginning at the most westerly southwesterly corner of said Lot 4; thence north 75° 21' east (Record: north 74° 30' east) along the northerly line of Lot 3, said Pueblo Lot 1105, being also along a southerly line of said Lot 4, a distance of 400.69 feet to the northeasterly corner of said Lot 3; thence south 4° 30' east along the easterly line of said Lot 3, a distance of 16.41 feet to the TRUE POINT OF BEGINNING; thence continuing south 4° 30' east along the easterly line of said Lot 3, a distance of said Lot 3; thence north 75° 21' east along the southerly line of said Lot 3; thence north 75° 21' east along the southerly line of said Lot 1105, a distance of 419.85 feet to the northeasterly corner of that certain strippor parcel of highway right of way described in deed of easement from the County of San Diego to the City of San Diego, a municipal corporation, dated April 14, 1930, recorded in Book 1765 of Deeds, at page 365, in the Office of the County Recorder of said County of San Diego; thence north 14° 39' west (Record: north 15° 19' west) along the northerly prolongation of the easterly line of said strip or parcel of highway right of way described in said deed to the City of San Diego, a distance of 13.16 feet to a point; thence south 75° 21' west, a distance of 417.50 feet to the True Point of Beginning; containing 5502 square feet, or 0.126 of an acre.

PARCEL 29. All that portion of Lot 3, in Pueblo Lot 1105, in the City of San Diego, County of San Diego, State of California, according to Partition Map of Pueblo Lots 1104 and 1105, filed in the Office of the County Clerk of said County of San Diego, in Civil Action No. 1029 of the Superior Court of the State of California, in and for the County of San Diego, particularly described as follows:

Beginning at the most westerly southwesterly corner of Lot 4, said Pueblo Lot 1105; thence north 75° 21' east (Record: north 74° 30' east) along the northerly line of said Lot 3, a distance of 26.89 feet to the northeasterly corner of that certain tract of land described in deed from Robert M. Baldick and Ellen J. Baldick, husband and wife, to H.A.Clark and Eliza Clark, husband and wife, dated August 29, 1906, recorded in Book 395, of Deeds, at page 278, in the Office of theCounty Recorder of said County of San Diego, the TRUE POINT OF BEGINNING; thence continuing north 75° 21' east along the northerly line of said Lot 3, a distance of 373.80 feet to the northeasterly corner of said Lot 3; thence south 4° 30' east along the easterly line of said Lot 3, a distance of 29.76 feet to a point on the southerly line of said Pueblo Lot 1105; thence south 75° 21' west along the southerly line of said Pueblo Lot 1105, being also along the southerly line of said Lot 3, a distance of 373.80 feet to a point on the easterly line of said tract of land so conveyed to H.A.Clark and Eliza Clark, husband and wife, by said deed from Robert M. Baldick and Ellen J. Baldick, husband and wife, which bears south 4° 30' east 29.76 feet from the true point of beginning; thence north 4° 30' west along the easterly line of said Clark tract a distance of 29.76 feet to the True Point of Beginning; containing 10,950 square feet, or 0.251 of an acre.

PARCEL 30. All that portion of Lot 4, in Pueblo Lot 1105, in the City of San Diego, County of San Diego, State of California, according to Partition Map of Pueblo Lots 1104 and 1105, filed in the Office of the County Clerk of said County of San Diego, in Civil Action No. 1029 of the Superior Court of the State of California, in and for the County of San Diego, particularly described as follows:

Beginning at the most westerly southwesterly corner of said Lot 4; thence north 75° 21' east along a southerly line of said Lot 4, being also along the northerly line of Lot 3, said Pueblo Lot 1105, a distance of 400.69 feet to the northeasterly corner of said Lot 3; thence south 4° 30' east along the easterly line of said Lot 3, a distance of 16.41 feet to a point; thence north 75° 21' east a distance of 703.60 feet to an intersection with the easterly line of said Lot 4; thence north 14° 36' west along the easterly line of said Lot 4, a distance of 142.87 feet to the northwesterly corner of that certain parcel of highway right of way conveyed to The City of San Diego, a municipal corporation, by deed of easement from Lida Scripps, dated November 16, 1936, recorded in Book 609 of Official Records at page 282, in the Office of the County Recorder of said County of San Diego, said last described point being also a point on a curve concave to the northwest whose center bears north 36° 57' 36" west 950.00 feet from said last described point; thence southwesterly along the arc of said curve, a distance of 745.49 feet to an intersection with a westerly line of said Lot 4; thence south 15° 33' east along said westerly line of said Lot 4, a distance of 52.50 feet to the point or place of beginning; containing 71,016 square feet, or 1.630 acres.

PARCEL 31. All that portion of Pueblo Lot 1118 of the Pueblo Lands of San Diego, in the City of San Diego, County of San Diego, State of California, according to Map thereof made by James Pascoe in 1870, a certified copy of which map is filed as Miscellaneous Map No. 36, in the Office of the County Recorder of said County of San Diego, particularly described as follows:

Beginning at a point on a northerly line of said Pueblo Lot 1118 which bears north 75° 21' east 556.85 feet from the most westerly northwesterly corner of said Pueblo Lot 1118, said point of beginning being the northeasterly corner of that certain strip or parcel of highway right of way described in deed of easement from the County of San Diego to The City of San Diego, a municipal corporation, dated April 14, 1930, recorded in Book 1765 of Deeds, at page 365, in the Office of said County Recorder; thence continuing north 75° 21' east a distance of 112.22 feet to a point, said last described point being also a point on a curve concaved northwesterly whose center bears north 24° 53' 05" west 1050 feet from said last described point; thence southwesterly and westerly along the arc of said curve a distance of 113.10 feet to an intersection with the easterly line of said strip or parcel of highway right of way described in said deed to The City of San Diego at a point which bears south 14° 39' east (Record: south 15° 19' east) 13.66 feet from the point of beginning of this description; thence north 14° 39' west along said easterly line a distance of 13.66 feet to the point or place of beginning; containing 685 square feet, or 0.016 of an acre.

PARCEL 32. All that portion of Lot 4 in Pueblo Lot 1105, in the City of San Diego, County of San Diego, State of California, according to Partition Map of Pueblo Lots 1104 and 1105, filed in the Office of the County Clerk of said County of San Diego in Civil Action No. 1029 of the Superior Court of the State of California, in and for the County of San Diego, particularly described as follows:

Beginning at a point on a southerly line of said Lot 4, said point of beginning also being a point on a northerly line of Pueblo Lot 1118, according to Map of the Pueblo Lands of San Diego made by James Pascoe in 1870, a certified copy of which map is filed as Miscellaneous Map No. 36, in the Office of the County Recorder of said County of San Diego which bears north 75° 21' east 556.85 feet from the most westerly northwesterly corner of said Pueblo Lot 1118, said point of beginning being also the northeasterly commer of that certain strip or parcel of highway right of way described in deed of easement from the County of San Diego to The City of San Diego, a municipal corporation, dated April 14,1930 recorded in Book 1765 of Deeds, at page 365, in the Office of said County Recorder; thence continuing north 75° 21' east along said southerly line of said Lot 4, being also along said northerly line of said Pueblo Lot 1118, a distance of 112.22 feet to a point, said last described point being also a point on a curve concaved northwesterly whose center bears north 24° 53' 05" west 1050 feet therefrom; thence northeasterly along the arc of said curve, a distance of 56.80 feet to a point; thence south 75° 21' west a distance of 167.74 feet to an intersection with the northerly prolongation of the easterly line of said strip or parcel of highway right of way described in said deed from the County of San Diego to the City of San Diego at a point which bears north 14° 39' west (Record: north 15° 19! west) 13.16 feet from the point of beginning of this description; thence south 14° 39' east along the northerly prolongation of the easterly line of said strip or parcel of highway right of way a distance of 13.16 feet to the point or place of beginning; containing

1022 square feet, or 0.024 of an acre. PARCEL 33. All that portion of Lot 5 in Pueblo Lot 1105, in the City of San Diego, County of San Diego, State of California, according to Partition Map of Pueblo Lots 1104 and 1105, filed in the Office of the County Clerk of said County of San Diego in Vivil Action No. 1029 of the Superior Court of the State of California, in and for the County of San Diego, particularly described as follows:

Beginning at a point on the easterly line of said Lot 5 which bears north 15° 20' west 10.00 feet from the southwesterly corner of Pueblo Lot 1106, according to Map thereof made by James Pascoe in 1870, a certified copy of which map is filed as Miscellaneous Map No. 36, in the Office of the County Recorder of said County of San Diego; thence continuing north 15° 20' west along said easterly line a distance of 28.26 feet to a point on a curve concaved southeasterly whose center bears south 23° 50' 01" east 1050.00 feet from said last described point; thence southwesterly along the arc of said curve a distance of 20.26 feet to a point; thence south 15° 20' east a distance of 25.04 feet to a point; thence north 74° 44' 10" east a distance of 20.00 feet to the point or place of beginning; containing 533 square feet, or 0.012 of an acre.

taining 533 square feet, or 0.012 of an acre. PARCEL 34. All that portion of Lot 13, E.W.Morse's Subdivision of the West Half of Pueblo Lot 1106, in the City of San Diego, County of San Diego, State of California, according to Map thereof No. 103, filed in the Office of the County Recorder of said County of San Diego, particularly described as follows:

Beginning at the southeasterly corner of said Lot 13; thence north 15° 20' west along the easterly line of said Lot 13, a distance of 25.00 feet to a point; thence south 74° 44' 10" west a distance of 173.38 feet to the point of a tangent curve concaved southerly having a radius of 1050.00 feet; thence westerly along the arc of said curve a distance of 157.20 feet to a point on the westerly line of said Lot 13 which bears north 15° 20' west 13.26 feet from the southwesterly corner of said Lot 13; thence south 15° 20' east along the westerly line of said Lot 13, a distance of 13.26 feet to the southwesterly corner thereof; thence north 74° 44' 10" east a distance of 330.00 feet to the point or place of beginning; containing 7332 square feet, of 0.168 of an acre.

PARCEL 35. All that portion of Lot 14, E.W.Morse's Subdivision of the West Half of Pueblo Lot 1106, in the City of San Diego, County of San Diego, State of California, according to Map thereof No. 103, filed in the Office of the County Recorder of said County of San Diego, particularly described as follows:

Beginning at the southwesterly corner of said Lot 14; thence north 74° 44' 10" east along the southerly line of said Lot 14, a distance of 208.42 feet to the point of a tangent curve concaved northwesterly having a radius of 96.56 feet; thence northeasterly and northerly along the arc of said curve a distance of 151.67 feet to a point on the easterly line of said Lot 14, said last described point being also a point on a curve concaved northwesterly whose center bears south 74° 45' 40" west 71.55 feet from said last described point; thence southerly and southwesterly along the arc of said last described curve, a distance of 112.39 feet to a point of tangency; thence south 74° 44' 10" west tangent to said last described curve a distance of 233.45 feet from the point of beginning; thence south 15° 20' east along the westerly line of said Lot 14, a distance of 25.00 feet to the point or place of beginning; containing 6333 square feet, or 0.153 of an acre. PARCEL 36. All that portion of Pueblo Lot 1118 of the Pueblo Lands of San Diego,

PARCEL 36. All that portion of Pueblo Lot 1118 of the Pueblo Lands of San Diego, in the City of San Diego, County of San Diego, State of California, according to Map thereof made by James Pascoe in 1870, a certified copy of which map is filed as Miscellaneous Map No. 36, in the Office of the County Recorder of said County of San Diego, particularly described as follows:

Beginning at the northeasterly corner of said Pueblo Lot 1118, said point of beginning being also the most westerly northwesterly corner of Pueblo Lot 1112 of the Pueblo Lands of San Diego, according to said Pascoe Map; thence south 74° 44' 10" west along the northerly line of said Pueblo Lot 1118, being also along the southerly line of Pueblo Lot 1106 of the Pueblo Lands of San Diego, according to said Pascoe Map, a distance of 1318.07 feet to the southwesterly corner of said Pueblo Lot 1106; thence south 15° 20' east along a westerly line of said Pueblo Lot 1118, a distance of 25.00 feet to a point; thence north 74° 44' 10" east a distance of 1311.26 feet to a point on the easterly line of said Pueblo Lot 1118 which bears south 0° 28' 50" east 25.86 feet from the point of beginning; thence north 0° 28' 50" west along the easterly line of said Pueblo Lot 1118, a distance of 25.86 feet to the point or place of beginning; containing 32,870 square feet, or 0.755 of an acre. PARCEL 37. All that portion of Pueblo Lot 1118 of the Pueblo Lands of San Diego,

in the City of San Diego, County of San Diego, State of California, a ccording to Map thereof made by James Pascoe in 1870, a certified copy of which map is filed as Miscellaneous Map No. 36, in the Office of the County Recorder of said County of San Diego, particularly described as follows: Beginning at a point on the easterly line of said Pueblo Lot 1118 which bears south 0° 28' 50" east 51.72 feet from the northeasterly corner of said Pueblo Lot 1118; thence south 74° 44' 10" west a distance of 1147.42 feet to the point of a tangent curve concaved southerly having a radius of 950.00 feet; thence westerly along the arc of said curve, a distance of 46.99 feet to the point of a compound curve having a radius of 73.88 feet; thence westerly, southwesterly and southerly along the arc of said compound curve a distance of 112.31 feet to a point on the easterly line of Sixth Street Extension as now located and established, said last described point being also a point on a curve whose center bears north 74° 40' east 100 feet therefrom; thence northerly, northeasterly and easter ly along the arc of said last described curve, a distance of 156.96 feet to a point of tangency; thence north 74° 44' 10" east tangent to said last described curve, a distance of 1171.26 feet to a point on the easterly line of said Pueblo Lot 1118 which bears south 0° 28' 50" east 25.86 feet from the northeasterly corner of said Pueblo Lot 1118; thence south 0° 28' 50" east along the easterly line of said Pueblo Lot 1118, a distance of 25.86 feet to the point or place of beginning; containing 30.050 square feet, or 0.690 of an acre.

to the point or place of beginning; containing 30,050 square feet, or 0.690 of an acre. PARCEL 38. All that portion of Lot 15, E.W.Morse's Subdivision of the West Half of Pueblo Lot 1106, in the City of San Diego, County of San Diego, State of California, according to the Map thereof No. 103, filed in the Office of the County Recorder of said County of San Diego, particularly described as follows:

Beginning at the southwesterly commer of said Lot 15; thence north 15° 15' 50" west along the westerly line of said Lot 15, a distance of 28.56 feet to a point on a curve concaved westerly whose center bears north 80° 21' 05" west 161.56 feet from said last described point; thence northerly along the arc of said curve a distance of 70.18 feet to a point on the easterly line of Sixth Street Extension as now located and established, said last described point being also a point on a curve concaved northeasterly whose center bears north 74° 45' 40" east 71.55 feet from said last described point; thence southeasterly and easterly along the arc of said last described curve a distance of 112.42 feet to a point of tangency; thence north 74° 445' 10" east tangent to said last described curve, a distance of 218.45 feet to a point on the easterly line of said Lot 15 which bears north 15° 15' 50" west 25.00 feet from the southeasterly corner of said Lot 15; thence south 15° 15' 50" east along the easterly line of said Lot 15, a distance of 25.00 feet to the southeasterly corner thereof; thence south 74° 44' 10" west along the southerly line of said Lot 15, a distance of 305.00 feet to the point or place of beginning; containing 9087 square feet, or 0.209 of an acre.

PARCEL 39. All that portion of Lot 16, E.W.Morse's Subdivision of the West Half of Pueblo Lot 1106, in the City of San Diego, County of San Diego, State of California, according to the Map thereof No. 103, filed in the Office of the County Recorder of said County of San Diego, particularly described as follows:

Beginning at the southwesterly corner of said Lot 16; thence north 15° 15' 50" west along the westerly line of said Lot 16, a distance of 25.00 feet to a point; thence north 74° 44' 10" east a distance of 330.00 feet to a point on the easterly line of said Lot 16 which bears north 15° 15' 50" west 25.00 feet from the southeasterly corner of said Lot 16; thence south 15° 15' 50" east along the easterly line of said Lot 16, a distance of 25.00 feet to the southeasterly corner of said Lot 16; thence south 74° 44' 10" west along the southerly line of said Lot 16, a distance of 330.00 feet to the point or place of beginning; containing 8250 square feet, or 0.189 of an acre.

PARCEL 40. All that portion of the East Half of Pueblo Lot 1106 of the Pueblo Lands of San Diego, in the City of San Diego, County of San Diego, State of California, according to Map thereof made by James Pascoe in the year 1870, a certified copy of which map is filed as Miscellaneous Map No. 36, in the Office of the County Recorder of said County of San Diego, particularly described as follows:

Beginning at the southeasterly corner of said Pueblo Lot 1106; thence south 74° 44' 10" west along the southerly line of said Pueblo Lot 1106 a distance of 1323.93 feet to an intersection with the southerly prolongation of the easterly line of Lot 16, E.W.Morse's Subdivision of the West Half of Pueblo Lot 1106, according to Map thereof No. 103, filed in the Office of said County Recorder; thence north 15° 15' 50" west along the southerly prolongation of the easterly line of said Lot 16 and the easterly line of said Lot 16, a distance of 50.00 feet to a pôint; thence north 73° 40' 10" east a distance of 1303.08 feet to the point of a tangent curve concaved northwesterly having a radius of 950.00 feet; thence northeasterly along the arc of said curve a distance of 22.25 feet to a point on the easterly line of said Pueblo Lot 1106 which bears north 14° 22' 30" west 74.95 feet from the southeasterly corner thereof; thence south 14° 22' 30" east along the easterly line of said Pueblo Lot 1106 a distance of 74.95 feet to the point or place of beginning; containing 82,719 square feet, or 1.90 acres.

PARCEL 43. All that portion of the Southwest Quarter of Pueblo Lot 1107 of the Pueblo Lands of San Diego, in the City of San Diego, County of San Diego, State of California, according to Map thereof Made by James Pascoe in 1870, a certified copy of which map is filed as Miscellaneous Map No. 36, in the Office of the County Recorder of said County of San Diego, particularly described as follows:

Beginning at a point on the southerly line of said Pueblo Lot 1107 which bears 74° 44' 40" east 261.04 feet from the southwesterly corner of said Pueblo Lot 1107; thence 59° 04' 40" east a distance of 40.70 feet to the point of a tangent curve concave to the southeast having a radius of 1050.00 feet; thence northeasterly along the arc of said curve a distance of 287.10 feet to a point of tangency; thence north 74° 44' 40" east tangent to said curve a distance of 317.55 feet to a point of intersection with the easterly line of that certain tract of land described in deed from The Federal Land Bank of Berkeley to W.B.Miller, dated November 14, 1934, recorded in Book 343 of Official Records, at page 468, in the Office of said County Recorder, thence south 15° 13' east along the easterly line of said tract of land described in said deed to W.B.Miller, a distance of 50.00 feet to the southeasterly corner of said tract of land described in said deed to W.B.Miller, thence south 74° 44' 40" west along the southerly line of said Pueblo Lot 1107, a distance of 640.64 feet to the point or place of beginning; containing 26,427 square feet, or 0.607 of an acre. PARCEL 44. All that portion of the Southwest Quarter of Pueblo Lot 1107 of the Pueblo Lands of San Diego, in the City of San Diego, County of San Diego, State of California, according to Map thereof made by James Pascoe in 1870, a certified copy of which map is filed as Miscellaneous Map No. 36, in the Office of the County Recorder of said County of San Diego, particularly described as follows: Beginning at the southeast corner of the southwest quarter of said Pueblo Lot 1107; thence north 15° 13' west along the easterly line of the southwest quarter of said Pueblo Lot 1107, a distance of 50.00 feet to a point; thence south 74° 44' 40" west a distance of 420.00 feet to a point of intersection with the easterly line of that certain tract of land described in deed from The Federal Land Bank of Berkeley to W.B.Miller, dated November 14, 1934, recorded in Book 343 of Official Records, at page 468, in the Office of said County Recorder; thence south 15° 13' east along the easterly line of said tract of land described in said deed to W.B.Miller, a distance of 50.00 feet to a point on the southerly line of said Pueblo Lot 1107; thence north 74° 44' 40" east along the southerly line of said Pueblo Lot 1107, a distance of 420.00 feet to the point or place of beginning; containing 21,000 square feet, or 0.482 of an acre.

PARCEL 45. That Portion of the Southeast Quarter of Pueblo Lot 1107, of the Pueblo Lands of San Diego, in the City of San Diego, County of San Diego, State of California, according to Map thereof made by James Pascoe in 1870, a certified copy of which map is filed as Miscellaneous Map No. 36, in the Office of the County Recorder of said County of San Diego, particularly described as follows:

Beginning at the southeasterly corner of said Pueblo Lot 1107; thence north 15° 13' west along the easterly line of said Pueblo Lot 1107, a distance of 50.00 feet to a point; thence south 74° 44' 40" west on a line parallel with the southerly line of said Pueblo Lot 1107, a distance of 1321.68 feet to a point on the westerly line of the Southeast Quarter of said Pueblo Lot 1107 which bears north 15° 13' west 50.00 feet from the southwesterly corner of said Southeast Quarter; thence south 15° 13' east along said westerly line, a distance of 50.00 feet to said southwesterly corner; thence north 74° 44' 40" east along the southerly line of said Pueblo Lot 1107, a distance of 1321.68 feet to the point or place of beginning; containing 66,084 square feet, or 1.517 acres.

PARCEL 46. That portion of Lot B in Pueblo Lot 1111, as shown on Referees' Map Partition of Lot 3 of Pueblo Lot 1111, in the City of San Diego, County of San Diego, State of California, said Map being filed in the Office of the County Clerk of said County of San Diego in Civil Case No. 13838 of the SuperiornCourt of the State of California, in and for the County of San Diego, particularly described as follows:

Beginning at the southeasterly corner of Pueblo Lot 1107 of the Pueblo Lands of San Diego, according to Map thereof made by James Pascoe in 1870, a certified copy of which map is filed as Miscellaneous Map No. 36, in the Office of the County Recorder of said County of San Diego; thence north 74° 44' 40" east along the southerly line of that certain parcel of highway right of way described in deed from the San Diego Unified School District of San Diego County, California, to the City of San Diego, dated February 28, 1938, recorded in Book 748, of Official Records, at page 427, in the Office of said County Recorder, a distance of 75.00 feet to the southeasterly corner of said parcel of right of way; thence north 15° 13' west along the easterly line of said parcel of right of way, a distance of 50.00 feet to the northeasterly corner thereof; thence north 74° 44' 40" east a distance of 57.93 feet to the point of a tangent curve concaved northwesterly having a radius of 950.00 feet; thence easterly along the arc of said curve, a distance of 79.93 feet to a point of intersection with the easterly line of said Lot B; thence south 0° 07' 40" east (Record: South) along the easterly line of said Lot B, a distance of 103.65 feet, said last described point being a point on a curve concaved northwesterly whose center bears north 18° 08' 11" west 1050.00 feet therefrom; thence westerly along the arc of said last de-scribed curve, a distance of 52.79 feet to a point of tangency; thence south 74° 44' 40" west tangent to said last described curve, a distance of 896.69 feet to a point on a west line of said Lot B, said west line being also the east line of Lot 2 in Pueblo Lot 1111 as described in the Decree and as shown on Referees' Map of Partition of Lot 3 of Pueblo Lot 1111 designated as "Exhibit A," filed in the Office of said County Clerk in Superior Court Case No. 8716, which bears south 51.88 feet therealong from the southerly line of said Pueblo Lot 1107; thence north along said west line of said Lot B, a distance of 51.88 feet to a point on the southerly line of said Pueblo Lot 1107, said last described point being also a northwesterly corner of said Lot B; thence north 74° 44' 40" east along the southerly line of said Pueblo Lot 1107, being also along a northerly line of said Lot B, a distance of 738.40 feet to the point or place of beginning; containing 53,733 square feet, or 1.234 acres.

PARCEL 47. That portion of Lot 2, in Pueblo Lot 1111, as said Lot 2 is described in the Decree and is shown on Referees' Map of Partition of Lot 3 of Pueblo Lot 1111, in the City of San Diego, County of San Diego, State of California, said Map designated as "Exhibit A" and said Decree being filed in the Office of the County Clerk of said County of San Diego in Civil Case No. 8716 of the Superior Court of the State of California, in and for the County of San Diego, particularly described as follows:

Beginning at a point on the southerly line of Pueblo Lot 1107 of the Pueblo Lands of San Diego, according to Map thereof made by James Pascoe in 1870, a certified copy of which map is filed as Miscellaneous Map No. 36, in the Office of the County Recorder of said County of San Diego, being also a point on a northerly line of Pueblo Lot 1111, according to said Pascoe Map, which bears south 74° 44′ 40″ west 738.40 feet from the southeasterly corner of said Pueblo Lot 1107, said point of beginning being also the northeasterly corner of said Lot 2; thence south along the east line of said Lot 2, a distance of 51.88 feet to a point; thence south 74° 44′ 40″ west on a line parallel with the southerly line of said Pueblo Lot 1107, a distance of 441.11 feet to a point on the westerly line of said Lot 2 which bears south 0° 14′ 10″ west (Record: south 0° 47′ east) 51.88 feet therealong from the southerly line of said Pueblo Lot 1107; thence north 0° 14′ 10″ east along said westerly line a distance of 51.88 feet to a point on the southerly line of said Pueblo Lot 1107, said last described point being also the northwesterly corner of said Lot 2; thence north 74° 44′ 40″ east along the southerly line of said Pueblo Lot 1107, being also along the northerly line of said Lot 2, a distance of 440.90 feet to the point or place of beginning, containing 22,060 square feet, or 0.506 of an acre.

PARCEL 48. That portion of the Southwest Quarter of Pueblo Lot 1108 of the Pueblo Lands of San Diego, in the City of San Diego, County of San Diego, State of California, according to Map thereof made by James Pascoe in 1870, a certified copy of which map is filed as Miscellaneous Map No. 36, in the Office of the County Recorder of said County of San Diego, particularly described as follows: Beginning at the southeasterly corner of the Southwest Quarter of said Pueblo Lot 1108; thence north 15° 13' west along the easterly line of the Southwest Quarter of said Pueblo Lot 1108, a distance of 50.00 feet to a point; thence south 74° 43' 10" west on a line parallel with the southerly line of said Pueblo Lot 1108, a distance of 148.73 feet to the point of a tangent curve concaved southeasterly having a radius of 1050.00 feet; thence southwesterly along the arc of said curve, a distance of 325.34 feet to a point on the southerly line of said Pueblo Lot 1108 which bears south 74° 43' 10" west 468.85 feet from the point of beginning; thence north 74° 43' 10" east along the southerly line of said Pueblo Lot 1108, a distance of 468.85 feet to the point or place of beginning; containing 18,180 square feet, or 0.417 of an acre.

PARCEL 49. That portion of Lot A in Pueblo Lot 1111, as shown on Referees' Map of Partition of Lot 3 of Pueblo Lot 1111, in the City of San Diego, County of San Diego, State of California, said Map being filed in the Office of the County Clerk of said County of San Diego in Civil Case No. 13838 of the Superior Court of the State of California, in the County of San Diego, particularly described as follows:

Beginning at the northeasterly corner of said Lot A; thence south along the easterly line of said Lot A, a distance of 51.83 feet to a point; thence south 74° 43' 10" west a distance of 18.55 feet to the point of a tangent curve concaved southeasterly having a radius of 950.00 feet; thence southwesterly along the arc of said curve, a distance of 417.74 feet to a point of tangency; thence south 49° 31' 30" west tangent to said curve a distance of 210.46 feet to the point of a tangent curve concaved northwesterly having a radius of 1050.00 feet; thence southwesterly along the arc of said last described curve a distance of 409.38 feet to a point on the westerly line of said Lot A; thence north 0° 07' 40" west (Record: north) along the westerly line of said Lot A, a distance of 103.65 feet to a point, said last described point being a point on a curve concaved northwesterly whose

center bears north 20° 04' 34" west 950.00 feet therefrom; thence northeasterly along the arc of said last described curve a distance of 338.22 feet to a point of tangency; thence north 49° 31' 30" east tangent to said last described curve a distance of 210.46 feet to the point of a tangent curve concaved southeasterly having a radius of 1050.00 feet; thence northeasterly along the arc of said last described curve a distance of 136.38 feet to a point on the northerly line of said Lot A which bears north 74° 43' 10" east 578.55 feet from the northwesterly corner of said Lot A; thence north 74° 43' 10" east along the northerly line of said Lot A a distance of 365.67 feet to the point or place of beginning; ∞ ntaining 97,512 square feet, or 2,239 acres.

PARCEL 50. That portion of Lot 4 in Pueblo Lot 1111 as said Lot 4 is described in the Decree and is shown on Referees! Map of Partition of Lot 3 of Pueblo Lot 1111, in the City of San Diego, County of San Diego, State of California, said Map designated as "Exhibit A" and said Decree being filed in the Office of the County Clerk of said County of San Diego in Civol Case No. 8716 of the Superior Court of the State of California, in and for the County of San Diego, particularly described as follows:

Beginning at the northeast corner of Lot A as shown on Referees' Map of Partition of Lot 3 of Pueblo Lot 1111, filed in the Office of the County Clerk of said County of San Diego in Superior Court Case No. 13838, said point of beginning being also the northwest corner of said Lot 4 and being also a point on the southerly line of Pueblo Lot 1108 of the Pueblo Lands of San Diego, according to Map thereof made by James Pascoe in 1870, a certified copy of which map is filed as Miscellaneous Map No. 36, in the Office of the County Recorder of said County of San Diego; thence north 74° 43' 10" east along the southerly line of said Pueblo Lot 1108, being also along the northerly line of said Lot 4, a distance of 232.32 feet to the northeasterly corner of said Lot 4, said last described point being also the most northerly northeasterly corner of Pueblo Lot 1111, according to said Pascoe Map; thence south 0° 52' east along the easterly line of said Lot 4, being also along the easterly line of said Pueblo Lot 1111, a distance of 51.63 feet to a point; thence south 74° 43' 10" west on a line parallel with a northerly line of said Pueblo Lot 1111, a distance of 233.13 feet to a point on the west line of said Lot 4, being also a point on the east line of said Lot A, which bears south 51.83 feet from the point of beginning; thence north along said last described line, a distance of 51.83 feet to the point or place of beginning; containing 11,636 square feet, or 0.277 of an acre.

PARCEL 51. All that portion of the Southeast Quarter of Pueblo Lot 1108 of the Pueblo Lands of San Diego, in the City of San Diego, County of San Diego, State of California, according to Map thereof made by James Pascoe in 1870, a dertified copy of which map is filed as Miscellaneous Map No. 36, in the Office of the County Recorder of said County of San Diego, particularly described as follows:

Beginning at the southwesterly corner of the Southeast Quarter of said Pueblo Lot 1108; thence north 15° 13' west along the westerly line of the Southeast Quarter of said Pueblo Lot 1108, a distance of 50.00 feet to a point; thence north 74° 43' 10" east a dis-tance of 1128.05 feet to the point of a tangent curve concaved southerly having a radius of 1050.00 feet; thence easterly along the arc of said curve, a distance of 196.30 feet to a point on the easterly line of said Pueblo Lot 1108 distant therealong 31.76 feet north 15° 52' 25" west from the southeasterly corner of said Pueblo Lot 1108; thence south 15° 52' 25" east along the easterly line of said Pueblo Lot 1108, a distance of 31.76 feet to the southeasterly corner of said Pueblo Lot 1108; thence south 74° 43' 10" west along the southerly line of said Pueblo Lot 100 1108, a distance of 1323.60 feet to the point or place of be-ginning; containing 61,880 square feet, or 1.421_acres.

PARCEL 52. All that portion of Pueblo Lot 1110 of the Pueblo Lands of San Diego, in the City of San Diego, County of San Diego, State of California, according to Map thereof made by James Pascoe in 1870, a certified copy of which map is filed as Miscellaneous Map No. 36, in the Office of the County Recorder of said County of San Diego, particularly described as follows:

Beginning at the southeasterly corner of Pueblo Lot 1108 of the Pueblo Lands of San Diego, according to said Pascoe Map; thence north 15° 52' 25" west along the easterly line of said Pueblo Lot 1108, a distance of 31.76 feet to a point on a curve concaved southerly having a radius of 1050.00 feet and whose center bears south 4° 34' 08" east from said last described point; thence easterly along the arc of said curve, a distance of 20.74 feet to an intersection with the easterly line of that certain strip or parcel of land conveyed to Tom Ming Ock by deed from Hom Bong, dated May 22, 1926, recorded in Book 1221, at page 103, of Deeds, Records of said County Recorder; thence south 15° 52' 25" east along the easterly line of said strip or parcel of land so conveyed to Tom Ming Ock, a distance of 27.56 feet to the southeasterly corner thereof; thence south 74° 43' 10" west along the southerly line of said strip or parcel of land so conveyed to Tom Ming Ock, a distance of 20.00 feet to the point or place of beginning; containing 593 square feet, or 0.014 of an acre. PARCEL 53. All that portion of Pueblo Lot 1110 of the Pueblo Lands of San Diego,

in the City of San Diego, County of San Diego, State of California, according to Map thereof made by James Pascoe in 1870, a certified copy of which map is filed as Miscellaneous Map No. 36, in the Office of the County Recorder of said County of San Diego, particularly described as follows:

as follows: Beginning at a point on the southerly line of Pueblo Lot 1108 of the Pueblo Lands of San Diego, according to said Pascoe Map, said point also being on a northerly line of said Pueblo Lot 1110, distant therealong 429.00 feet south 74° 43' 10" west from the southeasterly corner of said Pueblo Lot 1108, said point of beginning being also the northeasterly corner of that certain tract of land conveyed to A.J. Lindsay and Frances T. Lindsay, husband and wife, by deed from C.S.Bond and Lillian R. Bond, husband and wife, dated January 10, 1930, recorded in Book 1720, at page 453, of Deeds, Records of said County Recorder; thence south 74° 43' 10" west along the southerly line of said Pueblo Lot 1108 and being also along a northerly line of said Pueblo Lot 1110, a distance of 429.00 feet to the northwesterly corner of said tract of land so conveyed to A.J.Lindsay and Frances T. Lindsay, husband and wife, said last described point being also the northeasterly corner of that certain strip or par-cel of highway right of way conveyed to the City of San Diego by deed from L.E. Landes and said last described point being also the northeasterly corner of that certain strip of par-cel of highway right of way conveyed to the City of San Diego by deed from L.E. Landes and Bessie E. Landes, husband and wife, dated September 28, 1929, recorded in Book 1688, at page 373, of Deeds Records of said County Recorder; thence south 0° 50' east along the westerly line of said tract of land so conveyed to A.J.Lindsay and Frances T. Lindsay, husband and wife being also elements of way conversed to A.J.Lindsay and Frances T. Lindsay, husband and wife, being also along the easterly line of said strip or parcel of highway right of way so conveyed to the City of San Diego by deed from L.E.Landes and Bessie E. Landes, husband and wife, a distance of 51.63 feet to the southeasterly corner of said strip or parcel of highway right of way so conveyed to the City of San Diego by deed from L.E.Landes and Bessie E. Landes, husband and wife; thence north 74° 43' 10" east parallel with the southerly line of said Pueblo Lot 1108, a distance of 429.00 feet to an intersection with the easterly line of said tract of land so conveyed to A.J.Lindsay and Frances T. Lindsay, husband and wife; thence north 0° 508 west along the easterly line of said tract of land so conveyed to A.J. Lindsay and Frances T. Lindsay, husband and wife, a distance of 51.63 feet to the point or place of beginning; containing 21450 square feet, or 0.492 of an acre.

PARCEL 54. All that portion of Pueblo Lot 1110 of the Pueblo Lands of San Diego, in the City of San Diego, County of San Diego, State of California, according to Map thereof made by James Pascoe in 1870, a certified copy of which map is filed as Miscellaneous Map No. 36, in the Office of the County Recorder of said County of San Diego, particularly described

as follows:

Beginning at the southeasterly corner of Pueblo Lot 1108, according to said Pascoe Map; thence south 0° 50' east a distance of 131.52 feet to a point; thence south 89° 10' west a distance of 50.00 feet to the point of a curve whose center bears south 89° 10' west 50.00 feet from said last described point; thence northerly, northwesterly and westerly a-long the arc of said curve, a distance of 87.49 feet to the point of a compound curve having a radius which bears south 11° 05' 21" east 950.00 feet from said last described point thence westerly along the arc of said compound curve a distance of 69.50 feet to a point of tangency; thence south 74° 43' 10" west a distance of 246.44 feet to a point on the easterly line of that certain tract of land described in deed from C.S.Bond and Lillian R. Bond, husband and wife, to A.J.Lindsay and Frances T. Lindsay, husband and wife, dated January 10, 1930, recorded in Book 1720 of Deeds, at page 453, in the Office of said County Recorder; thence north 0° 50' west along said easterly line a distance of 51.63 feet to a point on the southerly line of said Pueblo Lot 1108 being also a point on a northerly line of said Pueblo Lot 1110 which bears south 74° 43' 10" west 429.00 feet from the point of beginning; thence north 74° 43' 10" east along the southerly line of said Pueblo Lot 1108, being also along a northerly line of said Pueblo Lot 1110, a distance of 429.00 feet to the point or place of beginning; containing 27,365 square feet, or 0.628 of an acre.

PARCEL 55. All that portion of Pueblo Lot 1110 of the Pueblo Lands of San Diego, in the City of San Diego, County of San Diego, State of California, according to Map thereof made by James Pascoe in 1870, a certified copy of which map is filed as Miscellaneous Map No. 36, in the Office of the County Recorder of said County of San Diego, particularly described as follows:

Beginning at the southeasterly corner of Pueblo Lot 1108, according to said Pascoe Map; thence south 0° 50' east along a westerly line of that certain tract of land described in deed from W.S.Mitchell and Nellie Mitchell, husband and wife, to Rudy Flaugh, dated November 12, 1925, recorded in Book 1125 of Deeds, at page 249, Records of said County Recorder, a distance of 47.00 feet to a southwesterly corner of said tract of land described in said deed from W.S.Mitchell and Nellie Mitchell, husband and wife, to Rudy Flaugh; thence south 82° 26' 37" east along the southerly line of said tract of land de-scribed in said deed to Rudy Flaugh, a distance of 272.70 feet to the southeasterly corner thereof, said last described point being also the southwesterly corner of that certain parcel of highway right of way described in deed from Hurschel C. Tanner and Leola G. Tanner, husband and wife, to The City of San Diego, dated October 14, 1936, recorded in Book 607, of Official Records, at page 384, in the Office of said County Recorder; thence north 0° 50' west along the easterly line of said tract of land described in said deed to Rudy Flaugh, being also along the westerly line of said Parcel of right of way described in said deed to The City of San Diego, a distance of 100.90 feet to the northwesterly corner of said parcel of right of way described in said deed to The City of San Diego; thence north 83° 09' 50" west a distance of 70.05 feet to the point of a tangent curve concaved southerly having a radius of 1050.00 feet; thence westerly along the arc of said curve, a distance of 188.26 feet to a point on the easterly line of that certain strip or parcel of land in said Pueblo Lot 1110 described in deed from Hom Bong to Tom Ming Ock, dated May 22, 1926, recorded in Book 1221 of Deeds, at page 103, in the Office of said County Recorder, distant therealong 27.56 feet north 15° 52' 25" west from the southeasterly corner of said strip or parcel of land described in said deed to Tom Ming Ock; thence south 15° 52' 25" east along the easterly line of said strip or parcel of land described in said deed to Tom Ming Ock, a distance of 27.56 feet to the southeasterly corner thereof; thence south 74° 43' 10" west along the southerly line of said strip or parcel of land described in said deed to Tom Ming Ock, a distance of 20.00 feet to the point or place of beginning; containing 27,920 square feet, or 0.641 of an acre.

PARCEL 56. All that portion of Pueblo Lot 1110 of the Pueblo Lands of San Diego, in the City of San Diego, County of San Diego, State of California, according to Map thereof made by James Pascoe in 1870, a certified copy of which map is filed as Miscellaneous Map No. 36, in the Office of the County Recorder of said County of San Diego, particularly described as follows:

Beginning at a point on the westerly line of Lot 8, Subdivision of Lot 32, Ex-Mission Rancho and part of Pueblo Lot 1113, according to Map thereof No. 875, filed in the Office of said County Recorder, which bears south 1° 52' west 414.85 feet from the northwesterly corner of said Lot 8, said point of beginning being also the northwesterly corner of that certain strip or parcel of highway right of way conveyed to the City of San Diego by deed from H.A. Jepsen and Augusta Jepsen, husband and wife, dated October 4, 1929, recorded in Book 1700 of Deeds, at page 377, Records of said County Recorder; thence south 73° 39' 30" west a distance of 993.63 feet to the point of a tangent curve concaved northerly having a radius of 950.00 feet; thence westerly along the arc of said curve a distance of 384.30 feet to a point of tangency; thence north 83° 09' 50" west tangent to said curve, a distance of 13.46 feet to the northeasterly corner of that certain strip or parcel of highway right of way conveyed to The City of San Diego by deed from Hurschel C. Tanner and Leola G. Tanner, husband and wife, dated October 14, 1936, recorded in Book 607 of Official Records, at page 384, Records of said County Recorder; thence south0° 50' east along the easterly line of said strip or parcel of highway right of way so conveyed to The City of San Diego by said deed from Hurschel C. Tanner and Leola G. Tanner, husband and wife, a distance of 100.90 feet to the southeasterly corner thereof, said last described point being also a point on a curve concaved northerly whose center bears north 6° 50' 10" east 1050.00 feet therefrom; thence easterly along the arc of said last described curve a distance of 424.75 feet to a point of tangency; thence north 73° 39' 30" east tangent to said curve a distance of 960.74 feet to the southwesterly corner of said strip or parcel of highway right of way so conveyed to The City of San Diego by said deed from H.A.Jepsen and Augusta Jepsen, husband and wife. thence north 1° 52' east along the westerly line of said Lot 8 a distance of 105.27 feet to the point or place of beginning; containing 138,844 square feet, or 3.187 acres. PARCEL 57. That portion of Lot 7 in Pueblo Lot 1113, in the City of San Diego, County of San Diego, State of California, according to Map thereof No. 875 entitled "Plat of Lot 32 Ex-Mission Rancho and part of Pueblo Lot 1113 in San Diego County, California," made in October, 1899, by G.A. d'Hemecourt and filed in the Office of the County Recorder of said County of San Diego, described in deed from Charles J. Smith and Grace C.Smith, husband and wife, to John Huckfeldt, dated June 29, 1926, recorded in Book 1248 of Deeds, at page 79, in the Office of said County Recorder, lying southerly and southeasterly from the following described line: Beginning at Corner No. 11 on the southwesterly line of Lot 32, Partition of Rancho Mission of San Diego, according to Partition Map thereof made in Civil Case No.348, of the Superior Court of the State of California, in and for the County of San Diego, entitled, Juan M. Luco, et al. v. Commercial Bank of San Diego, et al., on file in the Office of the County Clerk of said County of San Diego, said point of beginning being also a point on the northeasterly line of said Lot 7; thence north 27° 15' 30" west along the southwesterly line of said Lot 32, being also along the northeasterly line of said Lot 7, a distance of 65.50 feet to a point on a curve concaved northerly whose center bears north 14° 13' 49" west 1914.96 feet therefrom; thence westerly along the arc of said curve a distance of 139.99 feet to a point of tangency; thence south 79° 57' 30" west tangent to said curve a distance of 295.79 feet to the southeasterly corner of that certain strip or parcel of highway right of way granted to the City of San Diego by H.A.Jepsen and Augusta Jepsen, husband

286

and wife, by deed dated October 4, 1929, recorded in Book 1700 of Deeds, at page 377, said last described point being also on the westerly line of said Lot 7; thence north 1° 55' east along the westerly line of said Lot 7, a distance of 102.22 feet to the TRUE POINT OF BEGINNING; thence north 79° 57' 30" east, a distance of 274.61 feet to an intersection with the northeasterly line of said tract of land described in saiddeed to John Huckfeldt; containing 8235 square feet, or 0.189 of an acre.

 28°

PARCEL 58. That portion of Lot 7 in Pueblo Lot 1113, in The City of San Diego, County of San Diego, State of California, according to Map thereof No. 875, entitled, "Plat of Lot 32 Ex Mission Rancho and part of Pueblo Lot 1113 in San Diego County, California," made in October, 1899, by G.A.d'Hemecourt, and filed in the Office of the County Recorder of said County of San Diego, described in deed from Marion Chaflin Reton to John Reiland and Mina M. Reiland, husband and wife, dated August 10, 1925, recorded in Book 1091 of Deeds at page 361, in the Office of said County Recorder, lying northerly from the following described line:

Beginning at Corner No. 11 on the southwesterly line of Lot 32, Partition of Rancho Mission of San Diego, according to Partition Map thereof made in Civil Case No. 348 of the Superior Court of the State of California, in and for the County of San Diego, entitled, Juan M. Luco, et al. v. Commercial Bank of San Diego, et al., on file in the Office of the County Clerk of said County of San Diego, said point of beginning being also a point on the northeasterly line of said Lot 7; thence north 27° 15' 30" west along the southwesterly line of said Lot 32, being also along the northeasterly line of said Lot 7, a distance of 65.50 feet to a point on a curve concaved northerly whose center bears north 14° 13' 49" west 1914.96 feet therefrom; thence westerly along the arc of said curve a distance of 139.99 feet to a point of tangency; thence south 79° 57' 30" west on a line tangent to said curve, a distance of 47.29 feet to an intersection with the easterly line of said tract of land described in said deed to John Reiland and Mina M. Reiland, husband and wife, the TRUE POINT OF BEGINNING; thence continuing south 79° 57' 30" west a distance of 248.50 feet to an intersection with the westerly line of said Lot 7, being also a point on the westerly line of said tract of land described in said deed to John Reiland and Mina M. Reiland, husband and wife, said last described point being also the southeasterly corner of that certain strip or parcel of highway right of way granted to The City of San Diego by deed from H.A. Jepsen and Augusta Jepsen, husband and wife, dated October 4, 1929; recorded in Book of Deeds 1700, at page 377; containing 17,044 square feet, or 0.391 of an acre.

PARCEL 59. That portion of Lot 7 in Pueblo Lot 1113, in the City of San Diego, County of San Diego, State of California, according to Map thereof No. 875, entitled, "Plat of Lot 32 Ex Mission Rancho and part of Pueblo Lot 1113 in San Diego County, California," made in October, 1899, by G.A.d'Hemecourt and filed in the Office of the County Recorder of said County of San Diego, described in deed from Albert M. Lane and Queene L. Lane, husband and wife, to Harriet M. Pruit, a single woman, dated November 4, 1927, recorded in Book 1388 of Deeds, at page 311, Records of said County Recorder, lying northerly from the following described line:

Beginning at Corner No. 11 on the southwesterly line of Lot 32, Partition of Rancho Mission of San Diego, according to Partition Map thereof made in Civil Case No. 348, of the Superior Court of the State of California, in and for the County of San Diego, entit led, Juan M. Euco, et al. v. Commercial Bank of San Diego, et al., on file in the Office of the County Clerk of said County of San Diego, said point of beginning being also a point on the northeasterly line of said Lot 7; thence north 27° 15' 30" west along the southwesterly line of said Lot 32, being also along the northeasterly line of said Lot 7, a distance of 65.50 feet to a point on a curve concaved northerly whose center bears north 14° 13' 49" west 1914.96 feet therefrom, the TRUE POINT OF BEGINNING; thence westerly along the arc of said curve a distance of 139.99 feet to a point of tangency; thence south 79° 57' 30" west tangent to said curve, a distance of 47.29 feet to an intersection with the westerly line of said tract of land described in said deed to Harriet M. Pruit; fontaining 12,287 square feet, or 0.282 of an acre.

PARCEL 60. That portion of Lot 7 in Pueblo Lot 1113, in the City of San Diego, County of San Diego, State of California, according to Map thereof No. 875, entitled, "Plat of Lot 32 Ex Mission Rancho and part of Pueblo Lot 1113 in San Diego County, California," made in October, 1899, by G.A. d'Hemecourt, filed in the Office of the County Recorder of said County of San Diego, described in deed from Albert M. Lane and Queene L. Lane, husband and wife, to Harriet M. Pruit, a single woman, dated November 4, 1927, recorded in Book of Deeds 1388, at page 311, in the Office of said County Recorder, described as a strip of land 12.00 feet in width, 6.00 feet on each side of the following described center line:

Beginning at Corner No. 11 on the southwesterly line of Lot 32, Partition of Rancho Mission of San Diego, according to Partition Map thereof made in Civil Case No. 348 of the Superior Court of the State of California, in and for the County of San Diego, entitled Juan M. Luco et al. v. Commerical Bank of San Diego, et al., on file in the Office of the County Clerk of said County of San Diego, said point of beginning being also a point on the northeasterly line of said Lot 7; thence north 27° 15' 30" west along the southwesterly line of said Lot 32, being also along the northeasterly line of said Lot 7, a distance of 112.64 feet to a point; thence south 79° 57' 30" west a distance of 27.13 feet to a point; thence south 8° 42' 30" east a distance of 47.49 feet to a point on a curve concaved north-

erly whose center bears north 7° 11' 55" west 1914.96 feet therefrom, the TRUE POINT OF BE-GINNING; thence continuing south 8° 42' 30" east a distance of 271.50 feet to a point; containing 3258 square feet, or 0.074 of an acre.

The side lines of said above described strip of land shall be prolonged or shortened so as to terminate in the arc of said above described curve.

PARCEL 61. That portion of Lot 7 in Pueblo Lot 1113, in the City of San Diego, County of San Diego, State of California, according to Map thereof No. 875, entitled, "Plat of Lot 32 Ex Mission Rancho and part of Pueblo Lot 1113 in San Diego County, California," made in October, 1899, by G.A. d'Hemecourt, filed in the Office of the County Recorder of said County of San Diego, described in deed from Albert M. Lane and Queene L. Lane, husband and wife, to Harriet M. Pruit, a single woman, dated November 4, 1927, recorded in Book of Deeds 1388, at page 311, in the Office of said County Recorder, particularly described as follows:

Beginning at Corner No. 11 on the southwesterly line of Lot 32, Partition of Ranch Mission of San Diego, according to Partition Map thereof made in Civil Case No. 348 of the Superior Court of the State of California, in and for the County of San Diego, entitled, Juan M. Luco, et al. v. Commercial Bank of San Diego, et al., on file in the Office of the County Clerk of said County of San Diego, said point of beginning being also a point on the northeasterly line of said Lot 7; thence north 27° 15' 30" west along the southwesterly line of said Lot 32, being also along the northeasterly line of said Lot 7, a distance of 112.64 feet to a point; thence south 79° 57' 30" west a distance of 27.13 feet to a point; thence south 8° 42' 30" east a distance of 318.99 feet to the TRUE POINT OF BEGINNING; thence westerly at right angles to said last described line, a distance of 12.00 feet to a point; thence easterly at right angles to said last described line, a distance of 30.00 feet to a point; thence easterly at right angles to said last described line, a distance of 30.00 feet to a point; thence northerly at right angles to said last described line, a distance of 12.00 feet to a point; thence westerly at right angles to said last described line, a distance of 12.00 feet to a point; thence westerly at right angles to said last described line, a distance of 12.00 feet to a to a point; thence westerly at right angles to said last described line, a distance of 12.00 feet to a point; thence westerly at right angles to said last described line, a distance of 15.00 feet to the True Point of Beginning; containing 360 square feet, or 0.008 of an acre. 288

Section 4. That the taking and acquiring by said City of San Diego of the lands and property hereinbefore described is deemed necessary for the construction of said road by The City of San Diego and the inhabitants thereof for municipal purposes; that such use is a public use, and that for such public use it is necessary that said The City of San Diego condemn and acquire the said lands and properties hereinbefore described.

Section 5. That the City Attorney of said The City of San Diego be, and he is hereby authorized and directed to commence an action in the Superior Court of the County of San Diego, State of California, in the name and on behalf of said The City of San Diego against all owners and claimants of the above described lands, for the purpose of condemning and acquiring said lands and properties, for the use of said City, as aforesaid.

Section 6. That the public necessity and convenience require, and it is hereby ordered that the plaintiff in said condemnation action, to-wit, The City of San Diego, take immediate possession and use of all, or any portion, of the property sought to be condemned therein, upon complying with the requirements of the law applicable thereto.

Passed and adopted by the said Council of the said City of San Diego, California, this 9th day of November, 1938, by the following vote, to-wit: YEAS-Councilmen: Crandall, Wansley, Housh, Fish, Siebert and Mayor Benbough NAYS-Councilmen: None

ABSENT-Councilman: Stannard

ATTEST: P.J.BENBOUGH

Mayor of the City of San Diego, California J.M.ASHLEY

(SEAL)

City Clerk of the City of San Diego, California By A.M.WADSTROM

Deputy.

I HEREBY CERTIFY that the above and foregoing resolution was passed by the Council of the said City of San Diego, at the time and by the vote, above stated.

J.M.ASHLEY

City Clerk of the City of San Diego, California

By A.M.WADSTROM

Deputy.

RESOLUTION NO. 68467

RESOLUTION DETERMINING AND PROPOSING TO GRANT A FRAN-CHISE TO SAN DIEGO ELECTRIC RAILWAY COMPANY, A CORPORA-TION, FOR AUTHORITY TO OPERATE AUTOMOBILE BUSSES, STAGES AND/OR OTHER SELF-PROPELLED VEHICLES FOR THE TRANSPORTA-TION OF PASSENGERS FOR HIRE ALONG AND UPON CERTAIN STREETS IN THE CITY OF SAN DIEGO NAMED IN THE APPLICATION FOR SUCH FRANCHISE HERETOFORE FILED AND DATED SEPTEMBER 23, 1938; THE TERM OF SAID FRANCHISE TO COMMENCE UPON THE EFFECTIVE DATE OF THE ORDINANCE OF FINAL GRANT AND TO CONTINUE UNTIL THE 10TH DAY OF NOVEMBER, 1973; AND ORDERING NOTICE OF SAID APPLICATION AND OF THE DETERMINATION OF THE COUNCIL TO GRANT THE SAME TO BE HAD BY PUBLICATION IN THE OFFICIAL NEWSPAPER OF SAID CITY AND FIXING THE AMOUNT OF THE BOND.

WHEREAS, San Diego Electric Railway Company, a corporation, on September 23, 1938, filed a: written application to the Council of the City of San Diego for the grant to it of the franchise and authority to operate automobile busses, stages and/or other self-propelled vehicles for the transportation of passengers for hire along and upon certain streets in the City of San Diego, the term of said franchise so applied for to commence upon the effective date of the ordinance of final grant and to continue until November 10, 1973, which said application is on file with the City Clerk of the City of San Diego and is marked in the files of said Clerk as Document No. 310153; and

WHEREAS, upon due consideration of said application said Council has determined that it is for the best interests of said City that such franchise and authority be granted, and that the said Council proposes to grant the same; NOW, THEREFORE,

BE IT RESOLVED by the Council of the City of San Diego, as follows:

That it is now determined that such franchise and authority shall be granted for the period named and as applied for in said application.

That the City Clerk be, and he is hereby directed to advertise the fact of said application, together with a statement that it is proposed to grant the same as applied for and stating that bids will be received for such franchise and authority, and that it will be sold, struck off and awarded to the highest cash bidder therefor, by publication in the official newspaper of said City, to-wit: The San Diego Sun, once a day for ten successive days; and said City Clerk is hereby further directed to sign said notice and advertisement, and to state in said notice the character of said franchise and authority proposed to be granted, the term for which it is to be granted as to each route, and the routes to be traversed; and that sealed bids therefor will be received up to the hour of 10:00 o'clock A.M., on Tuesday, the 6th day of December, 1938, when in open session said Council will open and publicly declare all bids; and that the successful bidder and assigns must during the life of said franchise pay to said City two per centum (2%) of the gross annual receipts of the person, partnership or corporation to whom the franchise is awarded arising from its use, operation or possession, such percentage to be payable annually, and to commence to accrue from the date of taking effect of the ordinance granting the granchise; and that the successful bidder will be required to file a bond running to the City of San Diego, with at least two good and sufficient sureties, to be approved by the City Council, in the penal sum of One Thousand Dollars (\$1,000.00), conditioned that such bidder shall well and truly observe, fulfill and perform each and every term and condition of such franchise, and that in case of any breach of condition of such bond, the whole amount of the penal sum therein named shall be taken and deemed to be liquidated damages and shall be recoverable from the principal and sureties upon said bond. Said advertisement shall also contain and set forth all other matters and things required by law. Approved as to form by: D.L.AULT

(SEAL)

Passed and adopted by the said Council of the said City of San Diego, California, this 9th day of November, 1938, by the following vote, to-wit: YEAS-Councilmen: Crandall, Wansley, Housh, Fish, Siebert and Mayor Benbough NAYS-Councilmen: None ABSENT-Councilman: Stannard

ATTEST: P.J.BENBOUGH Mayor of the City of San Diego, California J.M.ASHLEY City Clerk of the City of San Diego, California By CLARK M. FOOTE, JR Deputy.

(SEAL)

I HEREBY CERTIFY that the above and foregoing resolution was passed by the Council of the said City of San Diego, at the time and by the vote, above stated. J.M.ASHLEY (SEAL) City Clerk of the City of San Diego, California By CLARK M. FOOTE, JR Deputy. RESOLUTION NO. 68468 BE IT RESOLVED by the Council of the City of San Diego, as follows: That Change Order No. 51 in connection with the contract for completing the Civic Center Administration Building, as recommended by the Building Committee, be, and the same is hereby approved. This Change Order is for providing and finishing, complete and ready for use, wash rooms and locker rooms in the southeast corner of Assessor's Storage Room #006, all as per draw-is hereby approved. This Change Order is for providing concrete floor fill finished with the asphalt floor tile and cement base, complete, in Assessor's Storage Room #006 in Ground Floor, . . \$2,538.11 That Change Order No. 53 in connection with the contract for completing the Civic Center Administration Building, as recommended by the Building Committee, be, and the same is hereby approved. This Change Order is for providing floor file, asphalt tile and cement base complete in entire Area "E" of Ground Floor, except where floors have already been finished, in wash rooms, etc. This includes County Treasurer's Storage Room #011A County Auditor's Storage Room #012 County Tax Collector's Storage Room 001 and ••••\$3,982.88 complete in Lobby, Ground Floor, #036, including 440.00 \$4,422.88 BE IT FURTHER RESOLVED, that this resolution shall be null and void and of no force and effect unless and until the Board of Supervisors of the County of San Diego shall have passed and adopted a resolution identical in substance and effect. BE IT FURTHER RESOLVED, that Resolutions numbered 68403, 68404 and 68405, adopted by the Council of said City on October 25, 1938, be, and the same are hereby repealed. Approved as to form by: H.B.DANIEL Passed and adopted by the said Council of the said City of San Diego, California, this 9th day of November, 1938, by the following vote, to-wit: YEAS-Councilmen: Crandall, Wansley, Housh, Fish, Siebert and Mayor Benbough NAYS-Councilmen: None ABSENT-Councilman: Stannard ATTEST: P.J.BENBOUGH Mayor of the City of San Diego, California. J.M.ASHLEY (SEAL) City Clerk of the City of San Diego, California By A.M.WADSTROM Deputy. I HEREBY CERTIFY that the above and foregoing resolution was passed by the Council of the said City of San Diego, at the time and by the vote, above stated. J.M.ASHLEY (SEAL) City Clerk of the City of San Diego, California By A.M.WADSTROM Deputy. RESOLUTION NO. 68469 WHEREAS, in accordance with the provisions of Sections 194 and 195 of the Streets and Highway Code, the Department of Public Works of the State of California shall expend or cause to be expended within the cities of the State from the State Highway Fund, an amount equal to the net revenue derived from the quarter cent per gallon of tax on motor vehicle

tive bodies of the cities of this State; NOW, THEREFORE, BE IT RESOLVED by the Council of the City of San Diego. as follows:

That the City Manager of said City be, and he is hereby authorized to execute and forward to the Division of Public Works of the State of California the project statement covering the expenditure of funds for the improvement of WASHINGTON STREET EXTENSION, within the limits of the City of San Diego, as set forth in Document No. 310795, on file in the office of the City Clerk of said City.

fuel upon streets of major importance as are agreed upon by the Department and the legisla-

BE IT FURTHER RESOLVED, that the City Clerk of said City be, and he is hereby authorized and directed to forward a certified copy of this resolution to the Secretary of the California Highway Commission of the State of California.

Presented by: R.W.FLACK

Approved as to form by: H.B.DANIEL

Passed and adopted by the said Council of the said City of San Diego, California, this 9th day of November, 1938, by the following vote, to-wit: YEAS-Councilmen: Crandall, Wansley, Housh, Fish, Siebert and Mayor Benbough NAYS-Councilmen: None ABSENT-Councilman: Stannard

> ATTEST: P.J.BENBOUGH Mayor of the City of San Diego, California J.M.ASHLEY City Clerk of the City of San Diego, California By A.M.WADSTROM

> > Deputy.

289

I HEREBY CERTIFY that the above and foregoing resolution was passed by the Council of the said City of San Diego, at the time and by the vote, above stated. J.M.ASHLEY

(SEAL)

(SEAL)

City Clerk of the City of San Diego, California By A.M.WADSTROM

Deputy.

R E S O L U T I O N NO. 68470.

BE IT RESOLVED by the Council of the City of San Diego, as follows:

That the matter of exclusion from Balboa Park of the east side of Sixth Avenue. between Date and Upas Streets; Park Boulevard between Russ Boulevard and Upas Street; Pershing Drive; Cabrillo "Canyon; Florida Street Canyon; and portions of 28th Street is hereby referred to the City Planning Commission.

RESOLUTION NO. 68471

BE IT RESOLVED by the Council of the City of San Diego, as follows: That the matter of lease with the United States Department of Agriculture, regarding the portion of the land now in Torrey Pines Park, is hereby referred to the Legal Department.

The matter of squatters in Torrey Pines Park is hereby referred to the City Manager and the City Attorney.

RESOLUTION NO. 68472

BE TT RESOLVED by the Council of the City of San Diego, as follows: That the Tentative Map of BEVERLY HEIGHTS, be and it is hereby approved, as recommended by the City Engineer and City Planning Commission under Document No. 310779.

RESOLUTION NO. 68473

BE IT RESOLVED by the Council of the City of San Diego, as follows: That the San Diego Consolidated Gas and Electric Company is hereby authorized and directed to install 400 c.p. overhead street lights at the following locations: Montalvo Street at Clovis Street; Montalvo Street at Camulos Street.

RESOLUTION NO. 68474

BE IT RESOLVED by the Council of the City of San Diego, as follows:

That the petition for paving the Alley in Block H, Altadena, is hereby granted, as contained in Document No. 310734. The City Engineer is hereby authorized and directed to submit a description of

the district of lands to be assessed for this proposed improvement.

RESOLUTION NO. 68475

BE IT RESOLVED by the Council of the City of San Diego, as follows: That the petition contained in Document No. 310744, for better transportation service on Highland Avenue, south of National Avenue, is hereby referred to the City Attorney for written instructions on the rights and duties of the Council in such matters.

RESOLUTION NO. 68476

BE IT RESOLVED by the Council of the City of San Diego, as follows:

That permission be, and it is hereby granted to Mrs. Edna Martin, 2033 Dale Street, to erect and operate a single family dwelling in Zone R-1 on the easterly fifty feet of Villa Lot 146, Normal Heights.

That a variance to the restrictions of Ordinance No. 12989, of the Ordinances of the City of San Diego, California, be and it is hereby granted, in so far as said restrictions relate to the property mentioned above.

RESOLUTION NO. 68477

BE IT RESOLVED By the Council of the City of San Diego, as follows:

That permission be, and it is hereby granted to G.W.Converse, 3994 Park Boulevard, to erect a single family residence on Lot 21, Block I, Redland Gardens Extension, not closer to the property line on Hinson Place than four feet, with a four-foot side yard for one corner of the garage.

That the provisions of Setback Ordinance No. 12321, of the ordinances of the City of San Diego, California, be and they are hereby suspended, in so far as they relate to the property mentioned above.

RESOLUTION NO. 68478

BE IT RESOLVED by the Council of the City of San Diego, as follows:

That permission be, and it is hereby granted to W.C.Gill, 3856 - 6th Avenue, for the Bureau of Radio & Electrical Appliances of San Diego County, to install temporary wiring in the Federal Housing Building in Balboa Park for the Electrical Exposition to be held from November 29th to December 4th, 1938. This wiring is to be open type under the flooring; installed under the supervision of the City Electrical Department; and removed when the Electrical Exposition closes. Inspections shall be made without fees.

RESOLUTION NO. 68479

BE IT RESOLVED by the Council of the City of San Diego, as follows: That the application for license to conduct Public Dance on premises where intoxicating liquor is sold at South Sea's Cafe, 3877 Pacific Highway, filed by Mrs. Ruth W. Becker under the provisions of Ordinance No. 898, New Series, is hereby granted.

RESOLUTION NO. 68480

BE IT RESOLVED by the Council of the City of San Diego, as follows: That a renewal of license be, and it is hereby granted to Mrs. Ruth W. Becker, to operate a Floor Show at the South Sea's Cafe, 3877 Pacific Highway, under the provisions of Ordinance No. 507, New Series.

RESOLUTION NO. 68481

BE IT RESOLVED by the Council of the City of San Diego, as follows:

That a license be, and it is hereby granted to John S. Ewing, 1040 - 3rd Avenue, to operate a Floor Show at the Tropic Cafe, under the provisions of Ordinance No. 507, New Series.

BE IT RESOLVED by the Council of the City of San Diego, as follows: That a request of A. Grindl for an extension of time, to expire January 15th, 1939, within which time he promises to remove certain garages from Palm Street; be and said request is hereby granted, as recommended by the City Manager under Document No. 310778.

RESOLUTION NO. 68483

BE IT RESOLVED by the Council of the City of San Diego, as follows: That Document No. 310749, a Communication from the City Manager relative to rates for water to be used at North Island, is hereby referred to the City Attorney for preparation of a contract, along the lines outlined in said communication. The contract is to a specify that the City shall not be required to maintain the pipe line.

RESOLUTION NO. 68484

BE IT RESOLVED by the Council of the City of San Diego, as follows: That the claim of Muriel Cleary, of 3082 University Avenue, against the City of San Diego for injuries alleged to have been sustained by her on July 22, 1938, on account of a defect in the street and sidewalk near Thirty-first Street and Imperial Avenue, be and said claim is hereby denied in full.

RESOLUTION NO. 68485

BE IT RESOLVED by the Council of the City of San Diego, as follows: That the request of Theodore N. Burrell, Supervisor Historical Records Survey, San Diego Area, Works Progress Administration, to borrow the original Book #1 and Book A of the Council Minutes, is hereby referred to the City Clerk to use his discretion in the matter.

RESOLUTION NO. 68486

WHEREAS, a Public Works Administration project was approved and a contract for the Lockwood Mesa-Torrey Pines Pipeline Reconstruction was let to Fred W. Weber, under date of August 9, 1938, filed in the office of the City Clerk as Document No. 309552 and further identified as Public Works Administration Docket Calif. 1526-F; and

WHEREAS, the said contract has been performed and said Lockwood Mesa-Torrey Pines Pipeline Reconstruction completed in accordance with the plans, specifications and approved change order and to the satisfaction of the Council of the City of San Diego, and the same was actually completed on November 9, 1938; NOW, THEREFORE,

BE IT RESOLVED by the Council of the City of San Diego, as follows:

That the materials furnished and work performed in the reconstruction of said Lockwood Mesa-Torrey Pines Pipeline by said Fred W. Weber, the contractor under said contract, be, and the same are hereby accepted.

BE IT FURTHER RESOLVED, that the City Clerk of said City be, and he is hereby authorized to sign a "Notice of Completion" and cause the same to be filed with the County Recorder of the County of San Diego. Presented by: R.W.FLACK

Approved as to formby: H.B.DANIEL

Passed and adopted by the said Council of the said City of San Diego, California, this 9th day of November, 1938, by the following vote, to-wit: YEAS-Councilmen: Crandall, Wansley, Housh, Fish, Stannard and Mayor Benbough NAYS-Councilmen: None ABSENT-Councilman: Stannard

> ATTEST: P.J.BENBOUGH Mayor of the City of San Diego, California J.M.ASHIEY City Clerk of the City of San Diego, California By CLARK M. FOOTE, JR

Deputy. I HEREBY CERTIFY that the above and foregoing resolution was passed by the Council of the said City of San Diego, at the time and by the vote, above stated. J.M.ASHLEY

(SEAL)

(SEAL)

City Clerk of the City of SanDiego, California By CLARK M. FOOTE, JR Deputy. 291

RESOLUTION NO. 68487 ADOPTING MAP OF BEVERLY HEIGHTS AND ACCEPTING THE

PUBLIC EASEMENTS THEREIN.

BE IT RESOLVED, by the Council of the City of San Diego, as follows: Said Council hereby finds that that certain map, entitled, "Beverley Heights, being a subdivision of: Lots 17 to 48 inclusive, in Block 5; and all of Blocks 8,9,10,11, 12 and 13 in Center Addition to La Jolla Park, in the City of San Diego, County of San Diego, State of California, according to map thereof No. 915 filed in the office of the County Recorder of San Diego County August 4, 1904, and of that portion of the westerly 10 feet of Mar Avenue adjoining Lots 29 to 48, inclusive, in Block 5, on the East, as vacated and closed to public use June 4, 1923 by Resolution No. 29354 of the Common Council of the City of San Diego, and of Outlook Drive and the streets, avenues and alleys adjoining the above described property, vacated and closed to public use April 19, 1936 by Resolution No. 67446 of the Council of the City of San Diego, more particularly described as follows: Beginning at the southeasterly line of Center Addition to La Jolla Park; thence S 74° 39' W along the southeasterly line of Center Addition to La Jolla Park 799.06 feet; thence N 15° 16' 20" W. 399.55 feet; thence N 15° 14' 30" W 200.00 feet; thence N 17° 39' E 132.75 feet; thence S 15° 14' E 188.30 feet; thence N 89° 38' 30" E 341.36 feet; thence S 15° 01' 30" E 492.94 feet to the point of beginning. Excepting therefrom those portions thereof included within the lines of those certain easements and rights of way conveyed to the City of San Diego by deed dated December 4, 1937 and recorded May 20, 1938 in Book 776, Page 391 of Official Records in the Office of the County Recorder of San Diego County, California." is made in the manner and form prescribed by law, and conforms to the surrounding surveys; and that said map and the subdivision of land shown thereon is hereby allowed; and said Council hereby accepts on behalf of the public the easements shown thereon for public purposes. And said easements are hereby declared to be public easements and dedicated to the p

The Clerk of said City is hereby authorized and directed to endorse upon said map, as and for the act of this Council, that said easements are accepted on behalf of the public as hereinbefore stated; and said City Clerk is hereby directed to transmit said map to the

¹_

Clerk of the Board of Supervisors of the County of San Diego, California. Approved By H.B.DANIEL Passed and adopted by the said Council of the said City of San Diego, California, this 9th day of November, 1938, by the following vote, to-wit: YEAS-Councilmen: Crandall, Wansley, Housh, Fish, Siebert and Mayor Benbough NAYS-Councilmen: None ABSENT-Councilman: Stannard ATTEST: P.J.BENBOUGH Mayor of the City of San Diego, California J.M.ASHLEY (SEAL) City Clerk of the City of San Diego, California By CLARK M. FOOTE, JR Deputy. I HEREBY CERTIFY that the above and foregoing resolution was passed by the Council of the said City of San Diego, at the time and by the vote, above stated. J.M.ASHLEY City Clerk of the City of San Diego, California (SEAL) By CLARK M. FOOTE, JR Deputy. RESOLUTION NO. 68488 BE IT RESOLVED by the Council of the City of San Diego, as follows: That the matter of traffic regulation at 33rd Street and University Avenue is hereby referred to the Municipal Traffic Commission and the Public Safety Committee. RESOLUTION NO. 68489 BE IT RESOLVED by the Council of the City of San Diego, as follows: That the matter of establishing a two-hour parking limit on Prospect Street, between Girard Avenue and Fay Avenue, is hereby referred to the Municipal Traffic Commission and the Public Safety Committee. I HEREBY CERTIFY that the above and foregoing is a full, true and correct copy of Resolutions Nos. 68460 to 68489 inclusive of the Resolutions of the City of San Diego, California, as passed and adopted by the Council of said City on the 9th day of November, 1938. J.M.ASHLEY City Clerk of the City of San Diego, California. ____ Kelen In Willig Deputy. By____ RESOLUTION NO. 68490 OVERRULING AND SUSTAINING APPEALS AND MODIFYING DIAGRAM AND ASSESSMENT - ALLEY IN BLOCK 145, UNIVERSITY HEIGHTS. BE IT RESOLVED, by the Council of the City of San Diego, as follows: That the appeal of Percy H. Goodwin Company, filed in the office of the City Clerk October 28, 1938, under Document No. 310645; and the appeal of May A. Gilmer, filed in the office of the City Clerk N vember 5, 1938, under Document No. 310759; the first said appeal being from the work of grading, paving and otherwise improving the Alley in Block 145, University Heights, and the remaining said appeal being from the City Engineer's assessment made to cover the costs and expenses of the work done upon the Alley in Block 145, University Heights, in the City of San Diego, under Resolution of Intention No. 67685, adopted by the Council on June 7, 1938, be, and the said appeals are, and each of them is, hereby over ruled. BE IT FURTHER RESOLVED, that the appeal of Central Liquidating Company, filed in the office of the City Clerk November 1, 1938, under Document No. 310736, from the City Engineer's Assessment for the above mentioned work, be, and the said appeal is hereby sustain ed. BE IT FURTHER RESOLVED, that the City Engineer be, and he is hereby ordered and directed to modify and correct the diagram of the property affected and benefited by the work and improvement, as described in said Resolution of Intention No. 67685, adopted by the Council on June 7, 1938, in the following particulars, to-wit: Change the lot and parcel of land represented on said diagram by Assessment No. 29 to conform to the following description, to-wit:

The West 37.5 feet of Lot 25, Block 145, University Heights; Change the lot and parcel of land represented on said diagram by Assessment No.

30 to conform to the following description, to-wit: The West 37.5 feet of Lot 26, Block 145, University Heights; Change the lot and parcel of land represented on said diagram by Assessment No. 31 to conform to the following description, to-wit: The West 37.5 feet of Lot 27, Block 145, University Heights; Change the lot and parcel of land represented on said diagram by Assessment No. 32 to conform to the following description, to-wit: The West 37.5 feet of Lot 28, Block 145, University Heights; That Assessment No. 54 shall represent the East 37.5 feet of the West 75 feet of Lot 25, Block 145, University Heights; That Assessment No. 55 shall represent the East 37.5 feet of the West 75 feet of Lot 26, Block 145, University Heights; That Assessment No. 56 shall represent the East 37.5 feet of the West 75 feet of Lot 27, Block 145, University Heights; That Assessment No. 57 shall represent the East 37.5 feet of the West 75 feet of Lot 28, Block 145, University Heights; That Assessment No. 58 shall represent the East 65 feet of Lot 25, Block 145, University Heights; That Assessment No. 59 shall represent the East 65 feet of Lot 26, Block 145, University Heights; That Assessment No. 60 shall represent the South 5 feet of the East 65 feet of Lot 27, Block 145, University Heights; That Assessment No. 61 shall represent the North 20 feet of the East 65 feet of Lot 27, Block 145, University Heights; That Assessment No. 62 shall represent the East 65 feet of Lot 28, Block 145, University Heights.

ï

292

BE IT FURTHER RESOLVED, that the City Engineer's Assessment No. 1669, made to cover the costs and expenses of the work hereinbefore described, under said Resolution of Intention No. 67685, be, and the same is hereby modified in the following particulars, towit: The amount represented by Assessment No. 29 is changed from \$52.17 to \$48.37; The amount represented by Assessment No. 30 is changed from \$63.25 to \$59.45; The amount represented by Assessment No. 31 is changed from \$63.25 to \$ 59.45; The amount represented by Assessment No. 32 is changed from \$52.17 to \$48.37; Assess the lands represented by Assessment No. 54 for the sum of \$1.38; Assess the lands represented by Assessment No. 55 for the sum of \$1.38; Assess the lands represented by Assessment No. 56 for the sum of \$1.38; Assess the lands represented by Assessment No. 57 for the sum of \$1.38; Assess the lands represented by Assessment No. 58 for the sum of \$2.42; Assess the lands represented by Assessment No. 59 for the sum of \$2.42; Assess the lands represented by Assessment No. 60 for the sum of \$0.48; Assess the lands represented by Assessment No. 61 for the sum of \$1.94; Assess the lands represented by Assessment No. 62 for the sum of \$2.42; AND BE IT FURTHER RESOLVED, that the said City Engineer be, and he is hereby authorized and directed to amend and modify the diagram and original Assessment No. 1669 to conform to the modifications thereof as hereinabove determined. That the said modifications and corrections having been made in conformity herewith, the said diagram and assessment are hereby confirmed and approved as amended, and the City Engineer is hereby authorized and directed to attach his warrant to the said assessment and record and issue the same in the manner and form required by law. Passed and adopted by the said Council of the said City of San Diego, California, this 15th day of November, 1938, by the following vote, to-wit: YEAS-Councilmen: Crandall, Wansley, Housh, Fish, Stannard, Siebert and Mayor Benbough NAYS-Councilmen: None ABSENT-Councilmen: None ATTEST: P.J.BENBOUGH Mayor of the City of San Diego, California J.M.ASHLEY City Clerk of the City of San Diego, California (SEAL) By CLARK M. FOOTE, JR Deputy. I HEREBY CERTIFY that the above and foregoing resolution was passed by the Council of the said City of San Diego, at the time and by the vote, above stated. J.M.ASHLEY City Clerk of the City of San Diego, California (SEAL) By CLARK M. FOOTE, JR Deputy. RESOLUTION NO. 68491 CONFIRMING THE CITY ENGINEER'S ASSESSMENT NO. 1670 FOR WORK UPON LANDIS STREET IN THE CITY OF SAN DIEGO, CALI-FORNIA, UNDER RESOLUTION OF INTENTION NO. 67685. Notice of the time and place fixed for the hearing of appeals in the matter of Assessment No. 1670, made by the City Engineer of said City to cover the cost and expenses of the work done upon Landis Street in said City, under Resolution of Intention No. 67685, adopted by the Council on the 7th day of June, 1938, having been duly given and made in the manner required by law, and the legal time for filing such appeals and the time fixed for hearing thereon having passed and elapsed, and no appeals in the matter of said assessment having been filed, and the Council being satisfied with the correctness of said assessment; NOW, THEREFORE, BE IT RESOLVED by the Council of the City of San Diego, that the said Assessment No. 1670 of the said City Engineer made to cover the cost and expenses of the work done upon Landis Street within the limits as described in said Resolution of Intention No. 67685, be, and the same is hereby approved and coffirmed, and the City Engineer is hereby authorized to attach his warrant thereto and record the same in the manner and form required by law. Said warrant shall bear date of this order. RESOLUTION OF AWARD NO. 68492 LOGAN AVENUE LIGHTING DISTRICT NO.1. RESOLVED that the Council of the City of San Diego, California, having in open session on the 9th day of November, 1938, opened, examined and publicly declared all sealed proposals or bids offered for doing the following work, to-wit: The furnishing of electric current for the lighting of the ornamental street lights located on the following streets in the City of San Diego, California, to-wit: LOGAN AVENUE, between the northwesterly line of Evans Street and the easterly

293

line of 26th Street; and

26th STREET, between the westerly prolongation of the southerly line of Marcy Avenue and the northerly line of National Avenue.

Such furnishing of electric current shall be for a period of one year from and including November 16, 1938, to-wit, to and including November 15, 1939. All of said work shall be done strictly in accordance with the plans and specifi-

All of said work shall be done strictly in accordance with the plans and specifications contained in the report of the City Engineer of said City, being document entitled, "Engineer's Report and Assessment for Logan Avenue Lighting District No. 1," filed August 22, 1938 in the office of the City Clerk of said City.

Said Council hereby rejects all of said proposals or bids, except the next herein mentioned, and hereby awards the contract for said work to the lowest responsible bidder, towit: To SAN DIEGO CONSOLIDATED GAS & ELECTRIC COMPANY, at the prices specified in its bid for said work, on file in the office of the Clerk of said City of San Diego, to-wit: THREE HUNDRED EIGHTY-FIVE AND 80/100 DOLLARS (\$385.80).

And said Council does hereby require and fix the sum of NINETY-SEVEN DOLLARS (\$97.00) as the penal sum of the undertaking to be given for the faithful performance of the contract for the doing of said work.

The Clerk of said City of San Diego is hereby directed to serve written notice upon the said SAN DIEGO CONSOLIDATED GAS & ELECTRIC COMPANY, the bidder depositing the said lowest responsible bid, that the contract has been awarded to said bidder, for the doing of said work.

AND BE IT FURTHER RESOLVED, that a majority of the members of the Council of said City of San Diego be, and they are, authorized and directed to enter into said contract with said SAN DIEGO CONSOLIDATED GAS & ELECTRIC COMPANY, on behalf of said City of San Diego. Passed and adopted by the said Council of the said City of San Diego, California, this 15th day of November, 1938, by the following vote, to-wit: YEAS-Councilmen: Crandall, Wansley, Housh, Fish, Stannard, Siebert and Mayor Benbough NAYS-Councilmen: None ABSENT-Councilmen: None ATTEST: P.J.BENBOUGH Mayor of the City of San Diego, California J.M.ASHLEY

(SEAL) City Clerk of the City of San Diego, California By CLARK M. FOOTE, JR

Deputy.

Deputy.

I HEREBY CERTIFY that the above and foregoing resolution was passed by the Council of the said City of San Diego, at the time and by the vote, above stated. J.M.ASHLEY

(SEAL)

RESOLUTION OF AWARD NO. 68493

LA PLAYA LIGHTING DISTRICT NO. 1.

RESOLVED, that the Council of the City of San Diego, California, having in open session on the 9th day of November, 1938, opened, examined and publicly declared all sealed proposals or bids offered for doing the following work, to-wit:

The furnishing of electric current for the lighting of the ornamental street lights located on the following streets, in the City of San Diego, California, to-wit:

The westerly side of SAN GORGONIO STREET, between the westerly prolongation of the southerly line of Block 127, La Playa and the westerly prolongation of the northerly line of Block 150, La Playa;

LA CRESENTIA DRIVE, for its entire length; and

SAN REMO WAY, for its entire length;

Such furnishing of electric current shall be for a period of one year from and including November 25, 1938, to-wit, to and including November 24, 1939.

All of said work shall be done strictly in accordance with the plans and specifications contained in the report of the City Engineer of said City, being document entitled, "Engineer's Report and Assessment for La Playa Lighting District No. 1," filed August 26, 1938, in the office of the City Clerk of said City.

Said Council hereby rejects all of said proposals or bids, except the next herein mentioned, and hereby awards the contract for said work to the lowest responsible bidder, to-wit: To SAN DIEGO CONSOLIDATED GAS & ELECTRIC COMPANY, at the prices specified in its bid for said work, on file in the office of the Clerk of said City of San Diego, to-wit: THREE HUNDRED TWO AND 40/100 DOLLARS (\$302.40).

And said Council does hereby require and fix the sum of SEVENTY-SIX DOLLARS (\$76.00) as the penal sum of the undertaking to be given for the faithful performance of the contract for the doing of said work.

The Clerk of said City of San Diego is hereby directed to serve written notice upon the said SAN DIEGO CONSOLIDATED GAS & ELECTRIC COMPANY, the bidder depositing the said lowest responsible bid, that the contract has been awarded to said bidder, for the doing of said work.

AND BE IT FURTHER RESOLVED, that a majority of the members of the Council of said City of San Diego be, and they are, authorized and directed to enter into said contract with said SAN DIEGO CONSOLIDATED GAS & ELECTRIC COMPANY on behalf of said City of San Diego.

Passed and adopted by the said Council of the said City of San Diego, California, this 15th day of November, 1938, by the following vote, to-wit: YEAS-Councilmen: Crandall, Wansley, Housh, Fish, Stannard, Siebert and Mayor Benbough NAYS-Councilmen: None ABSENT-Councilmen: None

ATTEST: P.J.BENBOUGH

City Clerk of the City of San Diego, California

By CLARK M. FOOTE, JR

Mayor of the City of San Diego, California. J.M.ASHLEY

(SEAL)

(SEAL)

City Clerk of the City of San Diego, California. By CLARK M. FOOTE, JR

Deputy1

I HEREBY CERTIFY that the above and foregoing resolution was passed by the Council of the said City of San Diego, at the time and by the vote, above stated.

J.M.ASHLEY

City Clerk of the City of San Diego, California

By CLARK M. FOOTE, JR

Deputy.

RESOLUTION ORDERING IMPROVEMENT NO. 68494

EIGHTH AVENUE LIGHTING DISTRICT NO.1.

RESOLVED, by the Council of the City of San Diego, California, that the public interest and convenience of said City require that the following improvement be made within said City, and therefore the said Council hereby orders the said following improvement to be made, to-wit:

The furnishing of electric current for the lighting of the ornamental street located on EIGHTH AVENUE, between the northerly line of Pennsylvania Avenue produced easterly and a line parallel to and distant 125 feet north of the north line of Brookes Avenue; and on PENNSYLVANIA AVENUE, between the west line of Eighth Avenue and the east line of the Alley in Block 7, Crittenden's Addition, produced south, in the City of San Diego, California.

Such furnishing of electric current shall be for the period of one year, from and including January 1, 1939, to-wit, to and including December 31, 1939.

All of said work shall be done strictly in accordance with the plans and specifications contained in the report of the City Engineer of said City, being document entitled, "Engineer's Report and Assessment for Eighth Avenue Lighting District No. 1," filed October 10, 1938 in the Office of the City Clerk of said City.

AND BE IT FURTHER RESOLVED that said Council declares, and said Council does hereby declare, that on the 9th day of November, 1938, said Council did by Resolution No. 68460 confirm the proposed assessment of the total amount of the costs and expenses of said proposed improvement, heretofore made and filed with the Clerk of said Council by the City Engineer of said City, and which said proposed assessment is contained in document entitled, "Engineer's Report and Assessment for Eighth Avenue Lighting District No. 1," on file in the office of said City Clerk; and adopted as a whole the report of said City Engineer, as contained in said document.

AND BE IT FURTHER RESOLVED that the said assessment is hereby levied upon the respective subdivisions of land in the assessment district, more particularly described in said assessment and report, and the diagram attached thereto, and made a part thereof. That the Clerk of said City of San Diego is hereby directed to transmit to the Treasurer of the said City of San Diego, the diagram and assessment contained in said report of said City Engineer. Passed and adopted by the said Council of the said City of San Diego, California, this 15th day of November, 1938, by the following vote, to-wit: YEAS-Councilmen: Crandall, Wansley, Housh, Fish, Stannard, Siebert and Mayor Benbough NAYS-Councilmen: None ABSENT-Councilmen: None ATTEST: P.J.BENBOUGH Mayor of the City of San Diego, California J.M.ASHLEY (SEAL) City Clerk of the City of San Diego, California By CLARK M. FOOTE, JR Deputy. I HEREBY CERTIFY that the above and foregoing resolution was passed by the Council of the said City of San Diego, at the time and by the vote above stated. J.M.ASHLEY (SEAL) City Clerk of the City of San Diego, California By CLARK M. FOOTE, JR Deputy. RESOLUTION ORDERING IMPROVEMENT NO. 68495 SEVENTH AVENUE LIGHTING DISTRICT NO.1 RESOLVED by the Council of the City of San Diego, California, that the public interest and convenience of said City require that the following improvement be made within said City, and therefore the said Council hereby orders the said following improvement to be made, to-wit: The furnishing of electric current for the lighting of the ornamental street lights located on SEVENTH AVENUE, between the north line of Upas Street and a line parallel to and distant 680 feet north of the north line of Upas Street, in the City of San Diego, California. Such furnishing of electric current shall be for a period of one year from and including January 1, 1939, to-wit, to and including December 31, 1939. All of said work shall be done strictly in accordance with the plans and specifications contained in the report of the City Engineer of said City, being document entitled, "Engineer's Report and Assessment for Seventh Avenue Lighting District No. 1," filed October 10, 1938 in the office of the City Clerk of said City. AND BE IT FURTHER RESOLVED that said Council declares, and said Council does herebyndeclare, that on the 9th day of November, 1938, said Council did by Resolution No. 68461 confirm the proposed assessment of the total amount of the costs and expenses of said proposed improvement, heretofore made and filed with the Clerk of said Council by the City Engineer of said City, and which said proposed assessment is contained in document entitled, "Engineer's Report and Assessment for Seventh Avenue Lighting District No. 1," On file in the office of said City Clerk; and adopted as a whole the report of said City Engineer, as contained in said document. AND BE IT FURTHER RESOLVED that the said assessment is hereby levied upon the respective subdivisions of land in the assessment district, more particularly described in said assessment and report, and the diagram attached thereto, and made a part thereof. That the Clerk of said City of San Diego is hereby directed to transmit to the Treasurer of the said City of San Diego, the diagram and assessment contained in said report of said City Engineer. Passed and adopted by the said Council of the said City of San Diego, California, this 15th day of November, 1938, by the following vote, to-wit: YEAS-Councilmen: Crandall, Wansley, Housh, Fish, Stannard, Siebert and Mayor Benbough NAYS-Councilmen: None ABSENT-Councilmen: None ATTEST: P.J.BENBOUGH Mayor of the City of San Diego, California. J.M.ASHLEY (SEAL) City Clerk of the City of San Diego, California By CLARK M. FOOTE, JR Deputy. I HEREBY CERTIFY that the above and foregoing resolution was passed by the Council of the said City of San Diego, at the time and by the vote above stated. J.M.ASHLEY (SEAL)

City Clerk of the City of San Diego, California

By CLARK M. FOOTE, JR

Deputy.

295

RESOLUTION NO. 68496

SPECIAL ASSESSMENT PROCEEDINGS FOR THE IMPROVEMENT OF

PORTION OF PACIFIC HIGHWAY.

WHEREAS, this Council did by its Resolution No. 68267, do and determine all the things required by Sections 2 and 13 of the "Special Assessment Investigation, Limitation and Majority Protest Act of 1931"; and

WHEREAS, the owners of more than fifteen per cent of the area of the proposed assessment district, as described in said Resolution No. 68267, did by their return post cards demand the investigation provided for by said Act, NOW, THEREFORE,

BE IT RESOLVED by thes Council that it be, and it is hereby determined that the owners of more than fifteen per cent of the area of said assessment district by their return post cards did demand the making of the investigation as provided by said Act.

BE IT FURTHER RESOLVED, that the City Engineer of said City be, and he is hereby authorized and directed to prepare a written report upon the proposed improvement of PACIFIC HIGHWAY, between the southeasterly line of Harasthy Street and the westerly prolongation of the center line of B Street, now closed, in the City of San Diego, California, which report shall contain, in addition to the matters mentioned in Section 2 of said Act, the following information, to-wit:

A. Map, plat or diagram showing:

1. The nature, location and extent of the improvement.

2. Each separate lot or parcel of land to be assessed.

B. The total estimated improvement cost:

1. Incidental expenses to be separately shown.

2. Cost of each class of construction must be separately shown.

296

C. Assessed value as per latest equalized County Assessment Roll. 1. Of each parcel to be assessed. 2. The total assessed value of all lands to be assessed. D. The total assessed value of improvements within the district.

E. Total true value of all lands to be assessed, determined as per Section 2 of

said Act.

F. The true value of each parcel of the lands to be assessed.

G. The per parcel, and the total outstanding special assessments (exclusive of interest and penalties); showing:

1. Direct special assessments (as under 1911 Street Act).

2. Unpaid, levied advalorem special assessments.

H. Unlevied advalorem special assessments which will be levied upon each parcel of land to be assessed to pay principal of bonds theretofore issued.

1. Estimated on each parcel of land to be assessed.

2. Total estimated amount of such special assessments upon all the lands to be assessed. Said estimates to be proportioned according to the assessed value on said last equalized assessment roll, and also proportioned according to zones (if any), and the percentages of such zones.

I. Estimated direct and advalorem special assessments in all proceedings in which a resolution ordering work has been adopted, but assessment unlevied, showing:

1. Such estimates against each parcel of land to be assessed. 2. Total upon all the parcels of land to be assessed. The advalorem assess-

ments to be computed in the manner provided in paragraph (i) of Section 3 of said Limitation Act.

J. Estimated assessments to be levied in this proceeding as follows:

1. Estimated assessments upon each parcel of land to be assessed.

2. Total assessment to be levied upon all the lands to be assessed. K. Serial bonds to be issued to represent assessments of \$25.00 or over. 1. Number of years to run.

2. Actual rate of interest.

The full report to be made in conformity with the provisions of the "Special Assessment Investigation, Limitation and Majority Protest Act of 1931," and particularly with Section 3 thereof, and delivered to the Council.

Passed and adopted by the said Council of the said City of San Diego, California, this 15th day of November, 1938, by the following vote, to-wit: YEAS-Councilmen: Crandall, Wansley, Housh, Fish, Stannard, Siebert and Mayor Benbough

NAYS-Councilmen: None ABSENT-Councilmen: None

ATTEST: P.J.BENBOUGH

Mayor of the City of San Diego, California J.M.ASHLEY

(SEAL)

(SEAL)

City Clerk of the City of San Diego, California By A.M.WADSTROM

Deputy.

I HEREBY CERTIFY that the above and foregoing resolution was passed by the Council of the said City of San Diego, at the time and by the vote, above stated.

J.M.ASHLEY

City Clerk of the City of San Diego, California By A.M.WADSTROM

Deputy.

RESOLUTION NO. 68497 DIRECTING NOTICE INVITING SEALED PROPOSALS. LA JOLLA LIGHTING DISTRICT NO. 1.

BE IT RESOLVED By the Council of the City of San Diego, California, as follows: That the City Clerk of the City of San Diego, California, be, and he hereby is, directed to publish for two days, in the newspaper hereinafter designated, in the manner and form required by law, notice inviting sealed proposals or bids for doing all of the following work, to-wit:

The furnishing of electric current for the lighting of the ornamental street lights located on the following streets, in the City of San Diego, California, to-wit: LA JOLLA BOULEVARD, between the westerly production of the southerly line of

Genter Street and the southeasterly line of Prospect Street;

PROSPECT STREET, between La Jolla Boulevard and Cave Street;

PROSPECT PLACE, between Cave Street and Blue Bird Lane;

GIRARD AVENUE, between Silverado Street and Prospect Street;

HERSCHEL AVENUE, between Silverado Street and Prospect Street; and

WALL STREET, between Girard Avenue and Ivanhoe Avenue.

Such furnishing of electric current shall be for the period of one year from and including January 1, 1939, to-wit, to and including December 31, 1939. All of said work shall be done strictly in accordance with the plans and specifications contained in the report of the City Engineer of said City, being document entitled, "Engineer's Report and Assessment for La Jolla Lighting District No. 1," filed October 3, 1938 in the office of the City Clerk of said City. That The SAN DIEGO SUN, a daily newspaper, published and circulated and of general circulation in said City of San Diego, is hereby designated as the newspaper in which said notice inviting sealed proposals for doing the said work, shall be published, in the manner and form, and by the persons required by law. Passed and adopted by the said Council of the said City of San Diego, California, this 15th day of November, 1938, by the following vote, to-wit: YEAS-Councilmen: Crandall, Wansley, Housh, Fish, Stannard, Siebert and Mayor Benbough NAYS-Councilmen: None ABSENT-Councilmen: None ATTEST: P.J.BENBOUGH Mayor of the City of San Diego; California J.M.ASHLEY City Clerk of the City of San Diego, California (SEAL) By A.M.WADSTROM Deputy. I HEREBY CERTIFY that the above and foregoing resolution was passed by the Council of the said City of San Diego, at the time and by the vote above stated. J.M.ASHLEY (SEAL) City Clerk of the City of San Diego, California By A.M.WADSTROM Deputy.

ALLEY IN BLOCK 148, UNIVERSITY HEIGHTS.

WHEREAS, the Council of the City of San Diego proposes to adopt a resolution of intention under the Improvement Act of 1911, Stat. 1911, p. 730, and amendments thereto, for the grading, paving and otherwise improving of the ALLEY IN BLOCK 148, UNIVERSITY HEIGHTS, in said City, between the north line of Polk Avenue and the easterly prolongation of the north line of Lot 3, said Block 148; and

WHEREAS, the Council of the City of San Diego, pursuant to the authority vested in them by the provisions of the Improvement Act of 1911, and amendments thereto, will invite sealed proposals or bids for doing all of the work hereinbefore described, within said above described limits; NOW, THEREFORE,

BE IT RESOLVED by the Council of the City of San Diego, as follows:

That in connection with said work and in accordance with the provisions of Art. XII of the Charter of the City of San Diego, this Council does hereby ascertain and declare that the prevailing rate of per diem wages paid by private employers in the City of San Diego for the same quality of service for a day of eight (8) hours for each craft, laborer, type of workman or mechanic needed to execute said work is as follows:

| | orkman or meenanic needed to execute | | |
|-----------|---------------------------------------|-------------------------|-------------------|
| | | Per 8 hour day | <u>Per hour</u> |
| | Asphalt raker | \$ 5.00 | \$ 0.625 |
| | Asphalt spreader | 5.00 | 0.625 |
| | Auto mechanic | 6.00 | 0.75 |
| | Backfill machine operator | 6.00 | 0.75 |
| | Blacksmith | 6.00 | 0.75 |
| | Blademan | 6.00 | 0.75 |
| | | 12.00 | 1.50 |
| | Bricklayer Bricklayer tender | 7.00 | 0.875 |
| | Bulldozer operator | 6.00 | |
| | Bulldozer operator over 50 HD | | 0.75 |
| | Bulldozer operator over 50 HP | 10.00 | 1.25 |
| | Carpenter | 8.00 | 1.00 |
| | Caulker | 6.00 | 0.75 |
| | Cement finisher | 10.00 | 1.25 |
| | Clerk | 6.00 | 0.75 |
| | Compressor operator | 10:00 | 1.25 |
| | Concrete mixerman | 10.00 | 1.25 |
| | Concrete spreader | 5.00 | 0.625 |
| | Concrete tamper Crane operator | 5.00 | 0.625 |
| | Crane operator | 9.00 | 1.125 |
| | Driller | 7.00 | 0.875 |
| | | | |
| | Drill sharpener | 6.00 | °•75 |
| | Electrician | 10.00 | 1.25 |
| | Engineer, hoisting | 10.00 | 1.25 |
| | Engineer, asphalt plant | 10.00 | 1.25 |
| | Finish machine operator | 6.00 | °•75 |
| | Form setter | 6.00 | 0.ŻŚ |
| | Jackhammer man | 7.00 | 0.875 |
| | Kettleman, asphalt or lead | 6.00 | 0.75 |
| | Laborer, common | 5.00 | 0.625 |
| | Materialman | 6.00 | |
| | Pipelayer | 6.00 | 0.75 |
| - | Plumber | | 0.75 |
| | | 10.00 | 1.25 |
| | Powderman | 6.00 | 0.75 0.75 |
| | Pumpman | 6.00 | ° . 75 |
| | Reinforcing steel worker | 9.00 | 1.125 |
| | Road grader operator | 6.00 | 0.75 |
| | Roller operator | 10.00 | 1.25 |
| | Shovel operator, 1 yard and over | 10.00 | 1.25 |
| | Shovel operator, less than 1 yard | 8.00 | ī.ōó |
| | Shovel fireman and watchman | 7.00 | 0.875 |
| | Shovel oiler | 6.00 | |
| | Teamster | | 0.75 |
| * | | 5.00 | 0.625 |
| | Tractor operator, over 50 HP | 10.00 | 1.25 |
| | Tractor operator, 50 HP and under | 6.00 | 0.75 |
| | Timekeeper | 6.00 | °.75 |
| | Trenching machine operator | 10.00 | 1.25 |
| | Truck driver, 15,500 lbs and under | 5.44 | 0.68 |
| | Truck driver, over 15,500 lbs | 6.00 | 0.75 |
| | Watchman | 5.00 | 0.625 |
| | Welder | 11.00 | 1.375 |
| | Skilled labor not above listed | 8.00 | 1.00 |
| | | | |
| week and | Legal holidays, including Sundays and | to be noted for the | s work a live day |
| week, and | other overtime when permitted by law | , to be paid for at the | rate of time and |

one half.

The foregoing schedule of prevailing rates of per diem wages and rates for overtime and legal holidays, is based, unless otherwise specified, upon a working day of eight hours. In the event that laborers, workmen and mechanics are employed less than eight hours per day, or other basis specified, the per diem wages shall be deemed to be that fraction of the foregoing rates that the number of hours of employment bears to eight hours, or other basis specified.

Passed and adopted by the said Council of the said City of San Diego, California, this 15th day of November, 1938, by the following vote, to-wit: YEAS-Councilmen: Crandall, Wansley, Housh, Fish, Stannard, Siebert and Mayor Benbough NAYS-Councilmen: None ABSENT-Councilmen: None

> ATTEST: P.J.BENBOUGH Mayor of the City of San Diego; California J.M.ASHLEY City Clerk of the City of San Diego, California By A.M.WADSTROM

> > Deputy.

I HEREBY CERTIFY that the above and foregoing resolution was passed by the Council of the said City of San Diego, at the time and by the vote, above stated. J.M.ASHLEY (SEAL) City Clerk of the City of San Diego, California By A.M.WADSTROM

(SEAL)

Deputy.

BE IT RESOLVED by the Council of the City of San Diego, as follows:

That the proposal, under date of November 12th, 1938, submitted by Hotchkiss & Anewalt, to exchange Blocks 2, 4, 6, 8, 10 and 12, La Binda Park for the Rose Park Playground plus \$2500.00 in cash, is hereby referred to the City Attorney and the Right-ofway Agent for a report to the Council---said report to be expedited as much as possible.

RESOLUTION NO. 68500

BE IT RESOLVED by the Council of the City of San Diego, as follows: That the annual audit report for the fiscal year ended June 30th, 1938, furnished by Carl M. Esenoff, be and it is hereby accepted by the Council. APPROVED NOV. 10, 1938 R.W.FLACK, City Manager.

RESOLUTION NO. 68501

BE IT RESOLVED by the Council of the City of San Diego, as follows: That the City Auditor and City Treasurer of the City of San Diego be, and they are hereby authorized to accept payment from Investment Securites Company, as owner of the property listed below, the following amounts for the redemption of the following street lighting certificates in Roseville Lighting District Nol 1; all of which were sold on December 22, 1932;

| Certificate | No. | 2678 - | \mathtt{Lot} | 10, | Westcliffe, | | 12.46 |
|-------------|-----|--------|----------------|-----|-------------|-----|-------|
| Certificate | No. | 2679 - | Lot | 12, | Westcliffe, | | 8.82 |
| Certificate | No. | 2680 - | \mathtt{Lot} | 13, | Westcliffe, | | 8.49 |
| | | | | | Westcliffe, | - | 8.4í |
| | | | | | Westcliffe, | \$ | 10.74 |
| Certificate | | | | | Westcliffe, | _\$ | 8.82 |
| Certificate | No. | 2685 - | \mathtt{Lot} | 25, | Westcliffe, | | 8.82 |
| Certificate | No. | 2688 - | Lot | 26, | Westcliffe, | _\$ | 8.45 |
| | | | | | | \$ | 75.01 |

Approved as to form by: H.B.DANIEL

RESOLUTION NO. 68502

BE IT RESOLVED by the Council of the City of San Diego, as follows:

That the deed of Flora V. Wadsworth now Flora V. Atkinson, and Luna O. Wadsworth now Luna O. Taylor, executed in favor of the City of San Diego, bearing date October 25, 1938, conveying to said City an easement and right of way for street purposes through, along and across a portion of that certain strip or parcel of land designated "California Central Railroad" on the Map of Marilou Park No. 517, filed in the office of the County Recorder of San Diego County, California, be, and the same is hereby accepted on the conditions therein expressed; and the land therein conveyed is hereby set aside and dedicated to the public use as and for a public street and the same is hereby named HOME AVENUE;

And the City Clerk of said City is hereby authorized and directed to file the said deed of record in the office of the County Recorder of San Diego County, California, together with a certified copy of this resolution.

RESOLUTION NO. 68503

BE IT RESOLVED by the Council of the City of San Diego, as follows: That the deed of Clarence Dudney and Leah R. Dudney, executed in favor of the City of San Diego, bearing date October 31, 1938, conveying to said City an easement and right of way for street purposes through, along and across a portion of the southeast quarter of Lot 10, Ex-Mission Lands of San Diego, also known as Horton's Purchase, according to map thereof No. 283, filed in the office of the County Recorder of San Diego County, California, be, and the same is hereby accepted on the conditions therein expressed; and the land therein conveyed is hereby set aside and dedicated to the public use as and for a public street and the same is hereby named HOME AVENUE;

And the City Clerk of said City is hereby authorized and directed to file the said deed of record in the office of the County Recorder of San Diego County, California, together with a certified copy of this resolution.

RESOLUTION NO. 68504

BE IT RESOLVED by the Council of the City of San Diego, as follows: That the deed of Laura M. Williamson, executed in favor of The City of San Diego, bearing date November 9, 1938, conveying to said City an easement and right of way for street purposes through, along and across a portion of Lot 11, Ex Mission Lands of San Diego, also known as Horton's Purchase, according to the Map thereof No. 283, filed in the office of the County Recorder of San Diego County, California, be, and the same is hereby accepted on the conditions therein expressed; and the lands therein conveyed are hereby set aside and dedicated to the public use as and for a public street and the same is hereby named HOME AVENUE;

And the City Clerk of said City is hereby authorized and directed to file the said deed of record in the office of the County Recorder of San Diego County, California, together with a certified copy of this resolution.

RESOLUTION NO. 68505

BE IT RESOLVED by the Council of the City of San Diego, as follows:

That the deed of Guy McMains and Emma McMains, executed in favor of the City of San Diego, bearing date October 18, 1938, conveying to said City an easement and right of way for drainage purposes through, along and across the east 2.98 feet of Lot 17, Block 1, North Highland Park, according to Map thereof No. 1073, filed in the office of the County Recorder of San Diego County, California, be, and the same is hereby accepted on the conditions therein expressed; and the City Clerk of said City is hereby authorized and directed to file the said deed of record in the office of the County Recorder of San Diego County, California, together with a certified copy of this resolution.

RESOLUTION NO. 68506

BE IT RESOLVED by the Council of the City of San Diego, as follows: That the deed of Jeanette E. Daley, executed in favor of the City of San Diego, bearing date October 18, 1938, conveying to said City an easement and right of way for drainage purposes through, along and across the west 9.52 feet of Lot 16, Block 1, North Highland Park, according to Map thereof No. 1073, filed in the office of the County Recorder of San Diego County, California, be, and the same is hereby accepted on the conditions therein expressed; And the City Clerk of said City is hereby authorized and directed to file the said deed of record in the Office of the County Recorder of San Diego County, California, together with a certified copy of this resolution.

RESOLUTION NO. 68507

BE IT RESOLVED by the Council of the City of San Diego, as follows: That the subordination agreement executed by the Union Trust Company of San Diego subordinates all its right, title and interest under a certain deed of trust executed by Arthur L. Mundo and Clara E. Mundo under date of April 20, 1936, recorded in Book 484 of Official Records in the office of the County Recorder of San Diego County, California, at page 477, to the right of way and easement for drainage purposes to be conveyed by said Arthur L. Mundo and Clara E. Mundo to the City of San Diego through, along and across a portion of Lot 5, Cuesta Loma, according to Map thereof No. 1910 filed in the office of said County Recorder, be, and the same is hereby accepted on the conditions therein expressed; and the City Clerk of said City is hereby authorized and directed to file the said subordination agreement of record in the office of the County Recorder of San Diego County, California, together with a certified copy of this resolution.

RESOLUTION NO. 68508

BE IT RESOLVED by the Council of the City of San Diego, as follows: That Donald Hanson, the new president of the Chamber of Commerce, is hereby extended a vote of thanks for his appearance and friendly comment to the Council, on November 15th, 1938.

RESOLUTION NO. 68509

BE IT RESOLVED by the Council of the City of San Diego, as follows: That permission be, and it is hereby granted to L.D.Lewis, 236 Lewis Street, to erect and operate five residences in Zone R-1 on a portion of Lot 12, Ex Mission Rancho, in accordance with a sketch contained in Document No. 310761, under the following conditions:

(1) That the owner deed 30 feet additional to widen 69th Street;

(2) That he lay a water main to serve each lot, acceptable to the City Water Department;

(3) That he grade Madrone Avenue from the east line of his property to 69th Street;

(4) That he file a map of the subdivision as soon as possible.

(5) That land to be used for roadway shall be free and clear of taxes.

That a variance to the restrictions of Ordinance No. 117, New Series, of the Ordinances of the City of San Diego, California, be and it is hereby granted, in so far as said restrictions relate to the property mentioned above.

RESOLUTION NO. 68510

BE IT RESOLVED by the Council of the City of San Diego, as follows: That permission be, and it is hereby granted to Della Kuhlman Petersen, 3650 -32nd Street, to erect a private garage not closer to the property line on Mendocino Boulevard than five feet, on Lot 36, Block 12, Loma Alta No. 1. That the provisions of Setback Ordinance No. 12321, of the Ordinances of the City

That the provisions of Setback Ordinance No. 12321, of the Ordinances of the City of San Diego, California, be and they are hereby suspended in so far as they relate to the property mentioned above.

RESOLUTION NO. 68511

BE IT RESOLVED by the Council of the City of San Diego, as follows: That permission be, and it is hereby granted to E.B.Mattingly to construct a residence with a 13-foot rear yard not closer to the property line on Quince Street than five feet on the south 43 feet of Lot 28, and lots 29 and 30, Block 10, Frary Heights. That the provisions of Setback Ordinance No. 12321, of the Ordinances of the City

of San Diego, California, be and they are hereby suspended, in so far as they relate to the property mentioned above.

RESOLUTION NO. 68512

BE IT RESOLVED by the Council of the City of San Diego, as follows: That the request of Oglethorpe University, Georgia, for a donation of one hundred rose bushes in memory of the Gallant Men who made the supreme sacrifice in the late World War, is hereby referred to the City Manager and the Park Commission with power to act.

RESOLUTION NO. 68513

BE IT RESOLVED by the Council of the City of San Diego, as follows: That the City Manager is hereby authorized to sign an occupancy permit to the Door of Hope Home of San Diego, Inc. for use of a portion of Collier Park; as recommended by the Assistant Park Director under Document No. 310870.

RESOLUTION NO. 68514

BE IT RESOLVED by the Council of the City of San Diego, as follows: That the City Manager is hereby authorized to sign an exclusive use and occupancy permit to the San Diego Symphony Orchestra Association for a continued occupancy of the Palace of Entertainment until July 1, 1939; as recommended by the Assistant Park Director under Document No. 310871.

RESOLUTION NO. 68515

BE IT RESOLVED by the Council of the City of San Diego, as follows:

That the Council hereby declares its permanent policy to be that CABRILLO CANYON ROADWAY in Balboa Park will be and remain available for traffic in accordance with the amendment to the Major Street Plan of the City of San Diego, as presented by the City Planning Commission and approved by Ordinance No. 1420, new series, adopted by the Council on July 12th, 1938.

BE IT RESOLVED by the Council of the City of San Diego, as follows:

That the communication from Walter Vernon, contained in Document No. 310876, regarding the need of North Park Residents for a community office at which water bills may be paid, is hereby referred to the City Manager with power to act.

RESOLUTION NO. $6851\hat{\phi}$

BE IT RESOLVED by the Council of the City of San Diego, as follows: That the City Manager is hereby authorized to install such additional facilities at the Balboa Park Recreational Center as are necessary to supply sufficient hot water.

I HEREBY CERTIFY that the above and foregoing is a full, true and correct copy of Resolutions Nos. 68490 to 68517 inclusive of the Resolutions of the City of San Diego, California, as passed and adopted by the Council of said City on the 15th day of November, 1938.

> J.M.ASHLEY City Clerk of the City of San Diego, California

By Kilin M. Willig Deputy.

R E S O L U T I O N NO. 68518 ALLEY IN BLOCK 148, UNIVERSITY HEIGHTS. BE IT RESOLVED, by the Council of the City of San Diego, as follows:

That the plans, drawings, typical cross-sections, profiles and specifications for the grading, paving and otherwise improving of the ALLEY IN BLOCK 148, UNIVERSITY HEIGHTS, in said City, between the north line of Polk Avenue and the easterly prolongation of the north line of Lot 3, said Block 148, as prepared by the City Engineer of the City of San Diego and filed in the office of the City Clerk of said City on November 7, 1938, under Document No. 310767, be, and the same are hereby approved and adopted as the official plans, drawings, typical cross-section, profiles and specifications for said work and improvement.

BE IT FURTHER RESOLVED, that that certain Plat No. 1718, showing the exterior boundaries of the district to be included in the assessment for the work and improvement upon the said alley hereinabove mentioned, be, and the same is hereby approved; and the City Clerk of said City is hereby directed to file said plat in the office of the City Engineer of said City.

RESOLUTION OF INTENTION NO. 68519

ALLEY IN BLOCK 148, UNIVERSITY HEIGHTS.

RESOLVED, that it is the intention of the Council of the City of San Diego, California, to order the following work to be done and improvement to be made in said City, to-wit:

That the ALLEY IN BLOCK 148, UNIVERSITY HEIGHTS, in said City between the north line of Polk Avenue and the easterly prolongation of the north line of Lot 3, said Block 148, be graded, and the subgrade prepared and paved with a Portland cement concrete pavement, and that cement concrete sewer laterals and appurtenances be constructed therein.

All of the said work hereinbefore generally described shall be constructed in the manner, at the locations, within the limits, of the materials, and of the dimensions as shown upon and in accordance with the plans, profiles, drawings, typical cross-sections and specifications therefor contained in Document No. 310767, on file in the Office of the City Clerk of said City, and copies of which are on file in the office of the City Engineer of said City, and by this reference thereto all said plans, profiles, drawings, typical cross-sections and specifications are made a part hereof.

The said Council hereby determines and declares that serial bonds shall be issued to represent each assessment of twenty-five dollars or more remaining unpaid after the full expiration of thirty days from the date of the warrant, to represent the expenses of said work and improvement. Said serial bonds shall extend over a period ending nine years from the second day of January next succeeding the fifteenth day of the next October following their date, and an even annual proportion of the principal sum thereof shall be payable by coupon on the second day of January every year after the fifteenth day of the next October following their date until the whole is paid. Said bonds shall bear interest at the rate of six per cent per annum, interest payable semi-annually by coupon, on all sums unpaid until the whole of said principal and interest are paid. Said bonds shall be issued and the principal and interest thereof shall be paid under and in pursuance of the Improvement Act of 1911, and amendments thereto.

That the contemplated work and improvement hereinbefore mentioned is in the opinion of said Council of more than local and ordinary public benefit, and the expenses of such work and improvement are made chargeable upon the district hereinafter described, and said Council does hereby declare said district to be the district benefited by said work and improvement, and to be assessed to pay the costs and expenses thereof. Said district is described as follows, to-wit: All that real property in the said City of San Diego included within the exterior boundary lines of said district, as shown upon that certain plat No. 1718, indicating the exterior boundary lines of such district, which plat, approved by the Council, is on file in the office of the City Engineer of said City; excepting therefrom all public streets, roads, alleys, avenue and highways. Reference is hereby made to said plat for a particular description of such district. The Council in accordance with the provisions of Art. XII of the Charter of said City, have ascertained and declared by the adoption of Resolution No. 68498, adopted on the 15th day of November, 1938, that the prevailing rate of per diem wages paid by private employers in the said City of San Diego, for the same quality of service for a day of eight (8) hours for each craft, labor, type of workman or mechanic needed to execute said work, is as follows:

300

| | Per 8 hour day | Per hour |
|-------------------------------|----------------|----------|
| Asphalt raker | \$5.00 | \$ 0.625 |
| Asphalt spreader | 5.00 | 0.625 |
| Auto mechanic | 6.00 | 0.75 |
| Backfill machine operator | 6.00 | 0.75 |
| Blacksmith | 6.00 | 0.75 |
| Blademan | 6.00 | 0.75 |
| Bricklayer | 12.00 | 1.50 |
| Bricklayer tender | 7.00 | 0.875 |
| Bulldozer operator | 6.00 | 0.75 |
| Bulldozer operator over 50 HP | 10.00 | 1.25 |
| Carpenter | 8.00 | 1.00 |
| Caulker | 6.00 | 0.75 |
| Cement finisher | 10.00 | 1.25 |
| | | |

:·:

0.75

1.25

1.25

0.625

0.625

0.875

0.75

1.25

1.25

1.25

0.75 0.75

0.75

0.75

1.25

0.75 0.75

1.125

0.75

1.25

1.25

1.00

0.75

1.25

0.75

0.75 1.25 0.68

0.75

0.625

1.375

1.00

0.875

0.625

0.875

0.625

6.00 Clerk 10.00 Compressor operator 10.00 Concrete mixerman Concrete spreader 5.00 5.00 Concrete tamper 9.00 Crane operator Driller 7.00 6.00 Drill sharpener Electrician 10.00 10.00 Engineer, hoisting 10.00 Engineer, asphalt plant Finish machine operator 6.00 6.00 Form setter Jackhammer man 7.00 6.00 Kettleman, asphalt or lead 5.00 Laborer, common 6.00 Materialman 6.00 Pipelayer 10.00 Plumber 6.00 Powderman 6.00 Pumpman Reinforcing steel worker 9.00 6.00 Road grader operator Roller operator 10.00 Shovel operator, 1 yard and over, 10.00 8.00 Shovel operator, less than 1 yard Shovel fireman and watchman 7.00 6.00 Shovel oiler 5.00 Teamster 10.00 Tractor operator, over 50 HP Tractor operator, 50 HP and under). 6.00 6.00 Timekeeper 10.00 Trenching machine operator Truck driver, 15,500 lbs and under 5.44 Truck driver, over 15,500 lbs 5.00 Watchman 11.00 Welder

Skilled labor not above listed Legal holidays, including Sundays ar

Legal holidays, including Sundays and Saturdays where crafts work a five day week, and other overtime when permitted by law, to be paid for at the rate of time and one half. NOTICE IS HEREBY GIVEN, that on Tuesday, the 20th day of December, 1938, at 10:00

8.00

o'clock A.M., in the Council Chamber of the City Hall of said The City of San Diego, any and all persons having any objections to the proposed work or improvement, to the grade at which said work is to be done, or to the extent of the district to be assessed to pay the costs and expenses of said proposed work or improvement, may appear before said Council and show cause why said proposed improvement should not be carried out in accordance with this Resolution.

That the Clerk of said City be, and he is hereby directed to cause this Resolution of Intention to be published twice in the SAN DIEGO SUN, a daily newspaper published and circulated in saidCity, and hereby designated for that purpose by the Council.

That the City Engineer of said City shall, after the adoption of this Resolution of Intention, cause to be conspicuously posted along the line of said contemplated work or improvement, at not more than three hundred feet in distance apart, but not less than three in all, notices of the passage of this Resolution of Intention, and when the work to be done is only upon an entire crossing or intersection, or any part thereof, he shall cause such notices to be conspicuously posted in front of each quarter block or irregular block liable to be assessed, and when the work is chargeable upon a district, he shall cause such notices to be conspicuously posted upon all open streets within such district at not more than three hundred feet in distance apart on each street so posted; all in the time, form and manner required by law; and thereupon said City Engineer shall cause to be filed in the office of the City Clerk of said City. an affidavit showing the posting of said notices of improvement.

the City Clerk of said City, an affidavit showing the posting of said notices of improvement. The Council does not deem it advisable that the Clerk mail copies of the notice of improvement to owners or reputed owners, and he is not required to mail the same.

All of the herein proposed work shall be done in pursuance of an Act of the Legislature of the State of California, designated as the "Improvement Act of 1911," approved April 7, 1911, and amendments thereto.

Passed and adopted by the said Council of the said City of San Diego, California, this 22nd day of November, 1938, by the following vote, to-wit: YEAS-Councilmen: Crandall, Wansley, Housh, Fish, Stannard and Mayor Benbough

NAYS-Councilmen: Crandall, Wansley, Housh, Fish, Stannard and Mayor Bendou NAYS-Councilmen: None

ABSENT-Councilman: Siebert ATTEST: P.J.BENBOUGH Mayor of the City of San Diego, California J.M.ASHLEY City Clerk of the City of San Diego, California (SEAL) By CLARK M. FOOTE, JR Deputy. I HEREBY CERTIFY that the above and foregoing resolution was passed by the Council of the said City of San Diego, at the time and by the vote, above stated. J.M.ASHLEY (SEAL) City Clerk of the City of San Diego, California By CLARK M. FOOTE, JR Deputy. RESOLUTION NO. 68520

301

DIRECTING NOTICE INVITING SEALED PROPOSALS. EIGHTH AVENUE LIGHTING DISTRICT NO. 1.

BE IT RESOLVED, by the Council of the City of San Diego, California, as follows: That the City Clerk of the City of San Diego, California, be, and he hereby is, directed to publish for two days, in the newspaper hereinafter designated, in the manner and form required by law, notice inviting sealed proposals or bids for doing all of the following work, to-wit:

The furnishing of electric current for the lighting of the ornamental street lights located on EIGHTH AVENUE, between the northerly line of Pennsylvania Avenue produced easterly and a line parallel to and distant 125 feet north of the north line of Brookes Avenue; and on PENNSYLVANIA AVENUE, between the west line of Eighth Avenue and the east line of the Alley in Block 7, Crittenden's Addition, produced south, in the City of San Diego, California, 302Such furnishing of electric current shall be for the period of one year, from and including January 1, 1939, to-wit, to and including December 31, 1939. All of said work shall be done strictly in accordance with the plans and specifications contained in the report of the City Engineer of said City, being document entitled, "Engineer's Report and Assessment for Eighth Avenue Lighting District No. 1," filed October 10, 1938 in the office of the City Clerk of said City. That The SAN DIEGO SUN, a daily newspaper, published and circulated and of gener-al circulation in said City of San Diego, is hereby designated as the newspaper in which said notice inviting sealed proposals for doing the said work, shall be published, in the manner and form, and by the persons required by law. Passed and adopted by the said Council of the said City of San Diego, California, this 22nd day of November, 1938, by the following vote, to-wit: YEAS-Councilmen: Crandall, Wansley, Housh, Fish, Stannard and Mayor Benbough NAYS-Councilmen: None ABSENT-Councilman: Siebert ATTEST: P.J.BENBOUGH Mayor of the City of San Diego, California J.M.ASHLEY (SEAL) · City Clerk of the City of San Diego, California By CLARK M. FOOTE, JR Deputy. I HEREBY CERTIFY that the above and foregoing resolution was passed by the Council of the said City of San Diego, at the time and by the vote above stated. J.M.ASHLEY City Clerk of the City of San Diego, California By CLARK M. FOOTE, JR (SEAL) Deputy. RESOLUTION NO. 68521 DIRECTING NOTICE INVITING SEALED PROPOSALS. SEVENTH AVENUE LIGHTING DISTRICT NO. 1. BE IT RESOLVED by the Council of the City of San Diego, California, as follows: That the City Clerk of the City of San Diego, California, be, ane he hereby is, directed to publish for two days, in the newspaper hereinafter designated, in the manner and form required by law, notice inviting sealed proposals or bids for doing all of the following work, to-wit: The furnishing of electric current for the lighting of the ornamental street lights located on SEVENTH AVENUE, between the north line of Upas Street and a line parallel to and distant 680 feet north of the north line of Upas Street, in the City of San Diego, California. Such furnishing of electric current shall be for a period of one year from and including January 1, 1939, to-wit, to and including December 31, 1939. All of said work shall be done strictly in accordance with the plans and specifications contained in the report of the City Engineer of said City, being document entitled, "Engineer's Report and Assessment for Seventh Avenue Lighting District No. 1," filed October 10, 1938, in the office of the City Clerk of said City. That the SAN DIEGO SUN, a daily newspaper, published and circulated and of general circulation in said City of San Diego, is hereby designated as the newspaper in which said notice inviting sealed proposals for doing the said work, shall be published, in the manner and form, and by the persons required by law. Passed and adopted by the said Council of the said City of San Diego, California, this 22nd day of November, 1938, by the following vote, to-wit: YEAS-Councilmen: Crandall, Wansley, Housh, Fish, Stannard and Mayor Benbough NAYS-Councilmen: None ABSENT-Councilman: Siebert ATTEST: P.J.BENBOUGH Mayor of the City of San Diego, California J.M.ASHLEY City Clerk of the City of San Diego, California (SEAL) By CLARK M. FOOTE, JR Deputy. I HEREBY CERTIFY that the above and foregoing resolution was passed by the Council of the said City of San Diego, at the time and by the vote above stated. J.M.ASHLEY (SEAL) City Clerk of the City of San Diego, California By CLARK M. FOOTE, JR Deputy.

RESOLUTION NO. 68522

APPROVING ENGINEER'S REPORT AND FIXING TIME AND PLACE FOR HEARING THEREON. ALLEY IN BLOCK 146, UNIVERSITY HEIGHTS.

WHEREAS, the City Engineer of the City of San Diego, California, having made and filed on the 10th day of November, 1938, with the Clerk of the Council of said City of San Diego, a report in writing, on the proposed improvement of the ALLEY IN BLOCK 146, UNIVER-SITY HEIGHTS, between the north line of Polk Avenue and the south line of Howard Avenue, in said City, in conformity with the provisions of the Special Assessment, Investigation, Limitation and Majority Protest Act of 1931; and

WHEREAS, this Council has duly considered said report; NOW, THEREFORE,

BE IT RESOLVED, by the Council of the City of San Diego, as follows:

That said report of the City Engineer be, and the same is hereby approved by this Council.

BE IT FURTHER RESOLVED, that Tuesday, the 27th day of December, 1938, at 10:00 o'clock in the fore noon of said day and the Council Chamber on the second floor of the City Hall, in said City of San Diegol; be, and the same hereby are appointed as the time and place for hearing on said report; that it be, and it is hereby ordered that such hearing shall be held before the Council of said City; and that the City Clerk of said City be, and he is hereby authorized and directed to mail notice, with postage thereon prepaid, to each person to whom land in the proposed assessment district is assessed on the last equalized assessment County assessment roll, at his address as shown on said roll, and to any person, whether owner in fee or having a lien upon or legal or equitable interest in any land within the proposed district, who has filed his name and address and a designation of the lands in which he is interested with said Clerk; said notice to be mailed at least thirty (30) days prior to the date of said hearing. Passed and adopted by the said Council of the said City of San Diego, California, this 22nd day of November, 1938, by the following vote, to-wit: YEAS-Councilmen: Crandall, Wansley, Housh, Fish, Stannard and Mayor Benbough NAYS-Councilme: None ABSENT-Councilman: Siebert

> ATTEST: P.J.BENBOUGH Mayor of the City of San Diego, California. J.M.ASHLEY City Clerk of the City of San Diego, California By CLARK M. FOOTE, JR

> City Clerk of the City of San Diego, California

By CLARK M. FOOTE, JR

Deputy.

303

(SEAL)

Deputy. I HEREBY CERTIFY that the above and foregoing resolution was passed by the Council of the said City of San Diego, at the time and by the vote, above stated. J.M.ASHLEY

(SEAL)

RESOLUTION NO. 68523

RELATING TO PROPOSED ASSESSMENT FOR IMPROVEMENTS IN NORTH AND SOUTH ALLEY IN BLOCK 111, UNIVERSITY HEIGHTS; AND THE EAST AND WEST ALLEY IN BLOCK 111, UNIVERSITY HEIGHTS.

BE IT RESOLVED, by the Council of the City of San Diego, California, that it contemplates the passage of a resolution of intention to make certain improvements for which an assessment will be levied, and that it is hereby determined as follows:

1. That the proposed improvement consists of the grading, paving and otherwise improving of the north and south ALLEY IN BLOCK 111, UNIVERSITY HEIGHTS, between the south line of Meade Avenue and the north line of the east and west alley in said Block 111; and the east and west ALLEY IN BLOCK 111, UNIVERSITY HEIGHTS, between the east line of 30th Street and the west line of Ohio Street, in the City of San Diego, California.

2. That the boundary of the proposed district of lands to be assessed to pay the costs and expenses of said contemplated improvement is shown upon that certain plat on file in the office of the City Clerk of said City under Document No. 310873. Reference is hereby made to said plat for a particular description of such district.

3. That said proposed improvement and said proposed assessment is to be done and made under the provisions of that certain act of the legislature of California commonly known and designated as the "Improvement Act of 1911" (Statutes of 1911, p. 730), and amend ments thereto.

4. That, after considering the preliminary report of the City Engineer thereon and having determined the above matters, the initial view of this Council is that the said contemplated improvement is one in which the probable assessments will not exceed the limit ations set up by the "Special Assessment, Investigation, Limitation and Majority Protest Act of 1931."

BE IT FURTHER RESOLVED, that the City Clerk of said City of San Diego be, and he is hereby authorized and directed to mail, prepaid, post cards, each with an addressed reply post card attached thereto, with the return postage thereon guaranteed, giving notice of said contemplated action, by addressing and mailing said cards to each person to whom land in the proposed assessment district is assessed on the last equalized County Assessment Roll, at his address as shown upon such roll, and to any person, whether owner in fee or having a lien upon, or legal or equitable interest in any land within said proposed district, who has filed his name and address and the designation of the land in which he is interested with the said City Clerk. Said return post card as sent out shall be addressed to the City Clerk of San Diego; said Clerk shall file his affidavit of mailing such notices and must in clude therein a list of the names and addresses to whom such notices were sent, all in manner and form as provided by law.

Passed and adopted by the said Council of the said City of San Diego, California, this 22nd day of November, 1938, by the following vote, to-wit: YEAS-Councilmen: Crandall, Wahsley, Housh, Fish, Stannard and Mayor Benbough NAYS-Councilmen: None ABSENT-Councilman: Siebert ATTEST: P.J.BENBOUGH

(SEAL)

(SEAL)

J.M.ASHLEY City Clerk of the City of San Diego, California By CLARK M. FOOTE, JR

Mayor of the City of San Diego, California

Deputy.

I HEREBY CERTIFY that the above and foregoing resolution was passed by the Council of the said City of San Diego, at the time and by the vote, above stated. J.M.ASHLEY

City Clerk of the City of San Diego, California By CLARK M. FOOTE, JR

Deputy.

RESOLUTION NO. 68524

RELATING TO PROPOSED ASSESSMENT FOR IMPROVEMENTS IN

ALLEY IN BLOCK 143, UNIVERSITY HEIGHTS; FLORIDA STREET AND PUBLIC RIGHT OF WAY.

BE IT RESOLVED by the Council of the City of San Diego, California, that it contemplates the passage of a resolution of intention to make certain improvements for which

an assessment will be levied, and that it is hereby determined as follows: 1. That the proposed improvement consists of the grading, paving and otherwise im-proving of the ALLEY IN BLOCK 143, UNIVERSITY HEIGHTS, between the north line of Polk Avenue and the south line of Howard Avenue; the westerly 10 feet of FLORIDA STREET, between the north line of Polk Avenue and the south line of Howard Avenue; and PUBLIC RIGHT OF WAY, in the City of San Diego, California.

2. That the boundary of the proposed district of lands to be assessed to pay the costs and expenses of said contemplated improvement is shown upon that certain plat on file in the office of the City Clerk of said City under Document No. 310874. Reference is hereby made to said plat for a particular description of such district.

3. That said proposed improvement and said proposed assessment is to be done and made under the provisions of that certain act of the legislature of California commonly known and designated as the "Improvement Act of 1911" (Statutes of 1911, p. 730), and amend ments thereto.

4. That, after considering the preliminary report of the City Engineer thereon and having determined the above matters, the initial view of this Council is that the said contemplated improvement is one in which the probable assessments will not exceed the limitations set up by the "Special Assessment, Investigation, Limitation and Majority Protest Act of 1931."

BE IT FURTHER RESOLVED, that the City Clerk of said City of San Diego be, and he is hereby authorized and directed to mail, prepaid, post cards, each with an addressed reply post card attached thereto, with the return postage thereon guaranteed, giving notice of said contemplated action, by addressing and mailing said cards to each person to whom land in the proposed assessment district is assessed on the last equalized County Assessment Roll, at his address as shown upon such roll, and to any person, whether owner in fee or having a lien upon, or legal or equitable interest in any land within said proposed district, who has filed his name and address and the designation of the land in which he is interest ed with the said City Clerk. Said return post card as sent out shall be addressed to the City Clerk of San Diego; said Clerk shall file his affidavit of mailing such notices and must include therein a list of the names and addresses to whom such notices werensent, all in manner and form as provided by law.

Passed and adopted by the said Council of the said City of San Diego, California this 22nd day of November, 1938, by the following vote, to-wit: YEAS-Councilmen: Crandall, Wansley, Housh, Fish, Stannard, Siebert and Mayor Benbough NAYS-Councilmen: None ABSENT-Councilmen: None

I HEREBY CERTIFY that the above and foregoing resolution was passed by the Coun-

ATTEST: P.J.BENBOUGH Mayor of the City of San Diego, California J.M.ASHLEY City Clerk of the City of San Diego, California

(SEAL)

cil of the said City of San Diego, at the time and by the vote, above stated. J.M.ASHLEY

By CLARK M. FOOTE, JR

(SEAL)

City Clerk of the City of San Diego, California

By CLARK M. FOOTE, JR

Deputy.

Deputy.

R E S O L U T I O N NO. 68525 RELATING TO PROPOSED ASSESSMENT FOR IMPROVEMENTS IN PORTION OF ALLEY IN BLOCK 113, UNIVERSITY HEIGHTS.

BE IT RESOLVED by the Council of the City of San Diego, California, that it contemplates the passage of a resolution of intention to make certain improvements for which an assessment will be levied, and that it is hereby determined as follows:

1. That the proposed improvement consists of the grading, paving and otherwise improving of the north and south ALLEY IN BLOCK 113, UNIVERSITY HEIGHTS, between the south line of Meade Avenue and the north line of the east and west alley in said Block 113, in the City of San Diego, California.

2. That the boundary of the proposed district of lands to be assessed to pay the costs and expenses of said contemplated improvement is shown upon that certain plat on file in the office of the City Clerk of said City under Document No. 310964. Reference is here by made to said plat for a particular description of such district.

3. That said proposed improvement and said proposed assessment is to be done and made under the provisions of that certain act of the legislature of California commonly known and designated as the "Improvement Act of 1911" (Statutes of 1911, p. 730), and amendments thereto.

4. That, after considering the preliminary report of the City Engineer thereon and having determined the above matters, the initial view of this Council is that the said contemplated improvement is one in which the probable assessments will not exceed the limitations set up by the "Special Assessment, 'Investigation, Limitation and Majority Protest Act of 1931."

BE IT RURTHER RESOLVED, that the City Clerk of said City of San Diego be, and he is hereby authorized and directed to mail, prepaid, post cards, each with an addressed reply post card attached thereto, with the return postage thereon guaranteed, giving notice of said contemplated action, by addressing and mailing said cards to each person to whom land in the proposed assessment district is assessed on the last equalized County Assessment Roll, at his address as shown upon such roll, and to any person, whether owner in fee or having a lien upon, or legal or equitable interest in any land within said proposed district, who has filed his name and address and the designation of the land in which he is interested with the said City Clerk. Said return post card as sent out shall be addressed to the City Clerk of San Diego; said Clerk shall file his affidavit of mailing such notices and must include therein a list of the names and addresses to whom such notices were sent, all in manner and form as provided by law. Passed and adopted by the said Council of the said City of San Diego, California, this 22nd day of November, 1938, by the following vote, to-wit: YEAS-Councilmen: Crandall, Wansley, Housh, Fish, Stannard, Siebert and Mayor Benbough NAYS-Councilmen: None ABSENT-Councilmen: None ATTEST: P.J.BENBOUGH Mayor of the City of San Diego, California J.M.ASHLEY (SEAL) City Clerk of the City of San Diego, California By CLARK M. FOOTE, JR Deputy. I HEREBY CERTIFY that the above and foregoing resolution was passed by the Council of the said City of San Diego, at the time and by the vote, above stated. H.M.ASHLEY (SEAL) City Clerk of the City of San Diego, California By CLARK M. FOOTE, JR Deputy.

304

RESOLUTION NO. 68526

WHEREAS, in accordance with the provisions of Sections 194 and 195 of the Streets and Highway Code, the Department of Public Works of the State of California shall expend or cause to be expended within the cities of the State from the State Highway Fund an amount equal to the net revenue derived from the quarter cent per gallon of tax on motor vehicle fuel upon streets of major importance as are agreed upon by the Department and the legislative bodies of the cities of this state; NOW, THEREFORE,

BE IT RESOLVED by the Council of the City of San Diego, as follows:

That the City Manager of said City be, and he is hereby authorized to execute and forward to the Division of Public Works of the State of California the Memorandum of Agreement for Expenditure of 1/4 Cent Gas Tax on Streets of Major Importance covering the expenditure of funds for the improvement of Washington Street Extension, within the limits of the City of San Diego, as set forth in Document No. 310957, on file in the office of the City Clerk of said City. BE IT FURTHER RESOLVED, that the City Clerk of said City be, and he is hereby authorized and directed to forward a certified copy of this resolution to the Secretary of the California Highway Commission of the State of California. Presented by: R.W.FLACK Approved as to form by: D.L.AULT Passed and adopted by the said Council of the said City of San Diego, California, this 22nd day of November, 1938, by the following vote, to-wit: YEAS-Councilmen: Crandall, Wansley, Housh, Fish, Stannard, Siebert and Mayor Benbough NAYS-Councilmen: None ABSENT-Councilmen: None ATTEST: P.J.BENBOUGH Mayor of the City of San Diego, California J.M.ASHLEY (SEAL) City Clerk of the City of San Diego, California By CLARK M. FOOTE, JR Deputy. I HEREBY CERTIFY that the above and foregoing resolution was passed by the Council of the said City of San Diego, at the time and by the vote, above stated. J.M.ASHLEY (SEAL) City Clerk of the City of San Diego, California By CLARK M. FOOTE, JR Deputy. RESOLUTION NO. 68527 WHEREAS, the County of San Diego filed in the Superior Court of the State of California, in and for the County of San Diego, an action in eminent domain to condemn certain land in said county, for road purposes, being County Road Survey No. 720, which action is entitled, "County of San Diego, plaintiff, v. Vincent Guglielmetti, et al., de-fendants, No. 88030," now on file with the Clerk of said Court, reference to which is hereby made for further particulars; and WHEREAS, said County of San Diego deposited in court the necessary sums for immediate possession of said lands for road purposes, in accordance with the appraiser's estimate of the value of said land filed in said action; and WHEREAS, The City of San Diego, one of the defendants in said action, is the owner of a portion of said land described as Parcel 9-A in said Complaint and shown on Exhibit "G" thereof, reference to which is hereby made for further particulars, and for which parcel the Court ordered deposited the sum of Five and 80/100 Dollars (\$5.80) as being the reasonable value of said land so taken for road purposes, as aforesaid; and WHEREAS, The City of San Diego is desirous of cooperating with the County of San Diego in this regard; NOW, THEREFORE, BE IT RESOLVED by the Council of the City of San Diego, as follows: That the City Attorney be, and he is hereby authorized and directed to accept said sum of Five and 80/100 Dollars (\$5.80) as being the value of the property owned by said City and sought to be condemned, as hereinbefore described, and to enter into a stipulation with said County as plaintiff in said action for entry of judgment in said proceeding, and to do and perform any and all things which he may deem necessary in connection therewith. Approved as to form by: JAMES J. BRECKENRIDGE Passed and adopted by the said Council of the said City of San Diego, California, this 22nd day of November, 1938, by the following vote, to-wit: YEAS-Councilmen: Crandall, Wansley, Housh, Fish, Stannard, Siebert and Mayor Benbough NAYS-Councilmen: None ABSENT-Councilmen: None ATTEST: P.J.BENBOUGH Mayor of the City of San Diego, California J.M.ASHLEY (SEAL) City Clerk of the City of San Diego, California By CLARK M. FOOTE, JR Deputy. I HEREBY CERTIFY that the above and foregoing resolution was passed by the Council of the said City of San Diego, at the time and by the vote, above stated. J.M.ASHLEY (SEAL) City Clerk of the City of San Diego, California By CLARK M. FOOTE, JR Deputy.

305

RESOLUTION NO. 68528

BE IT RESOLVED by the Council of the City of San Diego, as follows:

That the Diagram of the property affected or benefited by the work of improvement to be done on THE ALLEY IN BLOCK A, STERLINGWORTH, in said City of San Diego, as described in Resolution of Intention No. 67894, and to be assessed to pay the expenses thereof, which said diagram has been made by the City Engineer of the City of San Diego, pursuant to directions from this Council, and which said diagram is dated November 19th, 1938, be, and the same is hereby approved.

And the Clerk of said City is directed at the same time of this approval, to certify the fact and date thereof, and to immediately deliver said diagram so certified to the City Engineer of said City.

RESOLUTION NO. 68529

DIRECTING NOTICE OF FILING OF ASSESSMENT AND OF THE TIME AND PLACE OF HEARING THEREOF.

RESOLVED, by the Council of the City of San Diego, California:

That the City Clerk of said City be, and he is hereby, authorized and directed to give notice of the filing by the City Engineer of said City of his assessment No. 1673, made to cover the costs and expenses of the work done upon The Alley in Block 8, City Heights Annex No. 2, in said City, under Resolution of Intention No. 67855, adopted July 12th, 1938 by said Council and also of the time and the place, to be therein fixed by said Clerk, when all persons interested in said work or assessment will be heard by said Council, by posting, mailing and publishing such notice in manner and form required by law, requiring all persons interested therein and feeling aggrieved thereby, to file in writing their appeals therefrom, prior to the day fixed for said hearing. Such notice shall be published twice in the SAN DIEGO SUN, a newspaper published and circulated daily in said City and hereby designated for that purpose. The first publication of such notice shall be not less than fifteen (15) days before the time fixed for such hearing.

RESOLUTION NO. 68530

DIRECTING NOTICE OF FILING OF ASSESSMENT AND OF THE TIME AND PLACE OF HEARING THEREOF.

RESOLVED, by the Council of the City of San Diego, California:

That the City Clerk of said City be, and he is hereby, authorized and directed to give notice of the filing by the City Engineer of said City of his assessment No. 1672, made to cover the costs and expenses of the work done upon The Alley in Block A, Sterlingworth, in said City, under Resolution of Intention No. 67894, adopted July 19th, 1938, by said Council and also of the time and the place, to be therein fixed by said Clerk, when all persons interested in said work or assessment will be heard by said Council, by posting, mailing and publishing such notice in manner and form required by law, requiring all persons interested therein and feeling aggrieved thereby, to file in writing their appeals therefrom, prior to the day fixed for said hearing. Such notice shall be published twice in the SAN DIEGO SUN, a newspaper published and circulated daily in said City and hereby designated for that purpose. The first publication of such notice shall be not less than fifteen (15) days before the time fixed for such hearing.

RESOLUTION NO. 68531

BE IT RESOLVED by the Council of the City of San Diego, as follows:

That any liability under the bond of William E. Friend, Jr., executed by the Standard Accident Insurance Company and said William E. Friend, Jr. to The City of San Diego, for any act of said William E. Friend, Jr. in the performance of his duty on and after July 3, 1938, be considered as not covered by the terms of said bond; and that from and after said date of July 3, 1938, said Standard Accident Insurance Company; as surety, be released from future liability for any act committed by the said William E. Friend, Jr.

Approved as to form by: J.H.McKINNEY

RESOLUTION NO. 68532

BE IT RESOLVED by the Council of the City of San Diego, as follows:

That the deed of E. Delbert Morrison and Cora L. Morrison, executed in favor of The City of San Diego, bearing date September 23, 1938, conveying to said City an easement and right of way for sewer purposes through, along and across a portion of Villa Lot 143, of Normal Heights, according to Map thereof No. 985, filed in the office of the County Recorder of San Diego County, California, May 9, 1906, be, and the same is hereby accepted on the conditions therein expressed;

And the City Clerk of said City is hereby authorized and directed to file the said deed of record in the office of the County Recorder of San Diego County, California, together with a certified copy of this resolution.

RESOLUTION NO. 68533

BE IT RESOLVED by the Council of the City of San Diego, as follows:

That the deed of Frances Ward Ellis, executed in favor of the City of San Diego, bearing date November 18, 1938, conveying to said City an easement and right of way for sewer purposes through, along and across Lots 25 and 26, in Block 169, University Heights, recorded in the office of the County Recorder of San Diego County, California, in Book 8, page 36 Lis Pendens, in March 1900, be, and the same is hereby accepted on the conditions therein expressed;

And the City Clerk of said City is hereby authorized and directed to file the said deed of record in the office of the County Recorder of San Diego County, California, together with a certified copy of this resolution.

RESOLUTION NO. 68534

BE IT RESOLVED by the Council of the City of San Diego, as follows:

That the deed of William O. Gaines and Mabel D. Gaines, executed in favor of The City of San Diego, bearing date November 15, 1938, conveying to said City an easement and right of way for sewer purposes through, along and across the west 3 feet of the north 10 feet of Lot 29, and the west 3 feet of Lots 30, 31 and 32, in Block 16 of Centre Addition to La Jolla Park, according to Map thereof No. 915 filed in the office of the County Recorder of San Diego County, California, August 4, 1904, be, and the same is hereby accepted on the conditions therein expressed;

And the City Clerk of said City is hereby authorized and directed to file the

said deed of record in the office of the County Recorder of San Diego County, California, together with a certified copy of this resolution.

RESOLUTION NO. 68535

BE IT RESOLVED by the Council of the City of San Diego, as follows: That the deed of Maier Kaplan and Rose B. Kaplan, executed in favor of the City of San Diego, bearing date November 8, 1938, conveying to said City an easement and right of way for sewer purposes through, along and across Lots 23 and 24, of Block 188, City Heights Addition, as shown by official map No. 1007 filed in the office of the County Recorder of San Diego County, California, October 3, 1906, be, and the same is hereby accepted on the conditions therein expressed;

And the City Clerk of said City is hereby authorized and directed to file the said deed of record in the office of the County Recorder of San Diego County, California, together with a certified copy of this resolution.

RESOLUTION NO. 68536

BE IT RESOLVED by the Council of the City of San Diego, as follows:

That the deed of Sidney G. Evans, executed in favor of the City of San Diego, bearing date November 10, 1938, conveying to said City an easement and right of way for sewer purposes through, along and across Lots 22 and 23, Block 194, University Heights, according to Amended Map thereof made by G.A.d'Hemecourt filed in the Office of the County Recorder of San Diego County, California, in Book 8, page 36 et seq., of Lis Pendens, be, and the same is hereby accepted on the conditions therein expressed;

And the City Clerk of said City is hereby authorized and directed to file the said deed of record in the office of the County Recorder of San Diego County, California, together with a certified copy of this resolution.

BE IT RESOLVED by the Council of the City of San Diego, as follows:

That the deed of Harold Abrams, executed in favor of The City of San Diego, bearing date November 14, 1938, conveying to said City an easement and right of way for sewer purposes through, along and across Lot 22, in Block 40, of La Jolla Park, according to Map No. 352, recorded in the office of the County Recorder of San Diego County, California, November 27, 1914, be, and the same is hereby accepted on the conditions therein expressed; And the City Clerk of said City is hereby authorized and directed to file the said deed of record in the office of the County Recorder of San Diego County, California, together with a certified copy of this resolution.

RESOLUTION NO. 68538.

BE IT RESOLVED by the Council of the City of San Diego, as follows:

That the deed of George H. Stone and Gladys B. Stone, executed in favor of the City of San Diego, bearing date November 7, 1938, conveying to said City an easement and right of way for drainage purposes through, along and across a portion of the SW 1/4 of Pueblo Lot 175 of the Pueblo Lands of San Diego, according to Map thereof made by James Pascoe in the year 1870, a copy of which map is filed as Miscellaneous Map No. 36, in the office of the County Recorder of San Diego County, California, be, and the same is hereby accepted on the conditions therein expressed;

AND THE City Clerk of said City is hereby authorized and directed to file the said deed of record in the office of the County Recorder of San Diego County, California, together with a certified copy of this resolution.

RESOLUTION NO. 68539

BE IT RESOLVED by the Council of the City of San Diego, as follows: That the deed of Walter Trepte and Margaret T. Trepte, executed in favor of The

City of San Diego, bearing date November 12, 1938, conveying to said City an easement and right of way for drainage purposes through, along and across a portion of the SW 1/4 of Pueblo Lot 175 of the Pueblo Lands of San Diego, according to Map thereof made by James Pascoe in the year 1870, a copy of which map is filed as Miscellaneous Map No. 36, in the office of the County Recorder of San Diego County, California, be, and the same is hereby accepted on the conditions therein expressed;

And the City Clerk of said City is hereby authorized and directed to file the said deed of record in the office of the County Recorder of San Diego County, California, together with a certified copy of this resolution.

RESOLUTION NO. 68540

BE IT RESOLVED by the Council of the City of San Diego, as follows: That permission be, and it is hereby granted to property owners to improve at private contract Roseland Drive, Avenida Alamar, Little Street, Torrey Pines Road, Spindrift Drive and Paseo Dorado, in accordance with plans and specifications contained in Document No. 310966; the work to be done under City inspection.

RESOLUTION NO. 68541

BE IT RESOLVED by the Council of the City of San Diego, as follows: That permission be, and it is hereby granted to Harold Abrams to connect a soil line for an office at 1152 Silverado Street, to an existing soil line from a house at 1150 Silverado Street, on Lot 22, Block 40, La Jolla Park; both places having the same owner. That the provisions of Ordinance No. 11648, Sections 225, 226 and 227 are hereby suspended to permit this construction.

RESOLUTION NO. 68542

BE IT RESOLVED by the Council of the City of San Diego, as follows: That the petition of Emma Griffith, Route 1, El Cajon, California, for permission to conduct the poultry business, (including slaughtering), in Zone C, on Lots 9 and 10, Block 47, City Heights, contained in Document No. 310934, is hereby denied.

RESOLUTION NO. 68543

BE IT RESOLVED by the Council of the City of San Diego, as follows:

That permission be, and it is hereby granted to Mary C. Chiappe, 2095 West California Street, to alter an existing building and construct a second living unit in Zone R-1, on Lot 12, Block 214, Middletown.

That a variance to the restrictions of Ordinance No. 12990, of the Ordinances of the City of San Diego, California, be and it is hereby granted, in so far as said restrict-

ions relate to the property mentioned above.

RESOLUTION NO. 68544

BE IT RESOLVED by the Council of the City of San Diego, as follows: That the petition of C.L.Smith, contained in Document No. 310938, for a 35-foot driveway on a 50-foot frontage at 1142 Seventh Avenue, is hereby denied.

RESOLUTION NO. 68545

BE IT RESOLVED by the Council of the City of San Diego, as follows: That the claim of C.W.Gray, 4706 Brighton Avenue, Ocean Beach, against the City of San Diego, in the amount of \$15.00, is hereby granted. This claim is in the nature of a demand for a refund, the claimant having paid for the installation of two water meters whereas the installation of one meter was all that was required.

RESOLUTION NO. 68546

BE IT RESOLVED by the Council of the City of San Diego, as follows: That Document No. 310945, a Communication from the Traffic Commission relative to regulation of traffic at 33rd Street and University Avenue, is hereby referred to the City Manager with power to act.

RESOLUTION NO. 68547

BE IT RESOLVED by the Council of the City of San Diego, as follows: That the City Attorney is hereby authorized and directed to draft an ordinance es tablishing one-hour parking limits on Prospect Street, for half a block on both sides of the R E S O L U T I O N NO. 68548 BE IT RESOLVED by the Council of the City of San Diego, as follows: That Document No. 310947, endorsed "Communication from C. Leon deAryan relative to Vice conditions in San Diego" is hereby referred to the City Attorney for a written opinion. R E S O L U T I O N NO. 68549 BE IT RESOLVED by the Council of the City of San Diego, as follows: That permission be, and it is hereby granted Mrs. Edna Martin, 2033 Dale Street,

to construct a private gafage sixty feet back from the front property line and one foot from the side lot line, on Villa Lot 146, Normal Heights. That a variance to the restrictions of Ordinance No. 12989, of the Ordinances of the City of San Diego, California, be and it is hereby granted, in so far as said restrictions relate to the property mentioned above. RESOLUTION NO. 68550 BE IT RESOLVED by the Council of the City of San Diego, as follows: That the City Attorney is hereby authorized and directed to prepare the necessary documents for placing before the electors at the time of the next Primary Election: City-County Consolidation. Fireworks referendum. Park lands dedication for Naval Hospital. Tidelands grant for use of the Destroyer Base. Allocation of tidelands for State Buildings. San Dieguito refinancing. Tidelands contract for Crystal pier lease. Government Experimental Station, Torrey Pines Park.

RESOLUTION NO. 68551

BE IT RESOLVED by the Council of the City of San Diego, as follows: That the City Attorney is hereby authorized and directed to prepare the necessary documents for placing before the electors at the time of the next General Election: San Vicente Bonds.

> Upas Street distribution system bonds. All American Canal bonds.

RESOLUTION NO. 68552

BE IT RESOLVED by the Council of the City of San Diego, as follows: That the City Attorney is hereby authorized and directed to prepare formal notices regarding the City's exercising it's option on the San Diego Water Company lease contract.

RESOLUTION NO. 68553

BE IT RESOLVED by the Council of the City of San Diego, as follows: That the City Attorney is hereby authorized to prepare legal notices of termination of tenancy, in connection with properties used by the City Departments, and listed in Document No. 310980.

RESOLUTION NO. 68554

BE IT RESOLVED by the Council of the City of San Diego, as follows: That the tentative program for moving City Offices to the Civic Center Administration Building, contained in Document No. 310977, is hereby adopted by the Council.

RESOLUTION NO. 68555

BE IT RESOLVED by the Council of the City of San Diego, as follows: That the priority list submitted by the Playground Commission for additions and betterments to recreational facilities, contained in Document No. 310978, is hereby approved. This list includes, for action under a W.P.A. Project: 1. Dressing rooms at Municipal Gymnasium; 2. McKinley School; 3. University Heights club house and tennis courts; 4. Equipment for Grant School; 5. Cabrillo School; 6. Facilities for Garfield, Euclid, Florence and Mountain View; 7. Horace Mann; 8. North Park Recreation Center; and 9. Ocean Beach.

308

RESOLUTION NO. 68556

BE IT RESOLVED by the Council of the City of San Diego, as follows:

That the City Manager is hereby authorized to execute a W.P.A.sewer project for work south of El Cajon Boulevard and east of Euclid Avenue. It is understood that an appropriation of \$4500.00 will be necessary to defray the expense of supervision and equipment.

RESOLUTION NO. 68557

BE IT RESOLVED by the Council of the City of San Diego, as follows:

That the bills submitted by the San Diego Convention and Tourist Bureau, in the sum of \$618.78 and being for the period from October 7th to November 7th, 1938, be, and they are hereby approved for payment, as recommended by the City Manager under Document No. 310991; and

BE IT FURTHER RESOLVED that a requisition be and it is hereby authorized to be drawn on the Advertising and Publicity Fund of the City of San Diego for said amount.

RESOLUTION NO. 68558

BE IT RESOLVED by the Council of the City of San Diego, as follows:

That the matter of proper procedure to extend the effective date of the City Manager's resignation to December 31st, 1938, is hereby referred to the City Attorney for advice.

A RESOLUTION AUTHORIZING THE REFUND OF \$45.00 TO EDWARD V. LANEY, ON ACCOUNT OF OVERCHARGE ON SEWER CONNECTIONS.

WHEREAS, Edward V. Laney, 4470 - 48th Street, San Diego, California, filed with the City Auditor Comptroller a claim for refund of the sum of \$45.00, on November 19, 1938, being overpayment of fee for sewer connections; and WHEREAS, the Public Works Director of the City of San Diego has recommended the

refund of such overpayment; NOW, THEREFORE, BE IT RESOLVED, by the Council of the City of San Diego, as follows: That the claim of Edward V. Laney, 4470 - 48th Street, San Diego, California,

filed with the City Auditor and Comptroller on the 19th day of November, 1938, for the re-fund of the sum of \$45.00, being overpayment of fee for sewer connections, be, and the same is hereby allowed: and the City Auditor and Comptroller of the City of San Diego be, and he is hereby authorized and directed to refund to Edward V. Laney the sum of \$45.00; said sum to be refunded from the Department of Public Works Fund - Division of Sewers (Series BG-562), as provided by Section 31 of Ordinance No. 1415 (New Series) of the ordinances of said City. Approved as to form by: H.B.DANIEL.

Passed and adopted by the said Council of the said City of San Diego, California, this 22nd day of November, 1938, by the following vote, to-wit: YEAS-Councilmen: Crandall, Wansley, Housh, Fish, Stannard, Siebert and Mayor Benbough NAYS-Councilmen: None ABSENT-Councilmen: None

> ATTEST: P.J.BENBOUGH Mayor of the City of San Diego, California

(SEAL)

City Clerk of the City of San Diego, California By CLARK M. FOOTE, JR

J.M.ASHLEY

Deputy.

309

I HEREBY CERTIFY that the above and foregoing resolution owas passed by the Council of the said City of San Diego, at the time and by the vote, above stated. J.M.ASHLEY

(SEAL)

.1

City Clerk of the City of San Diego, California

By CLARK M. FOOTE, JR

Deputy.

RESOLUTION NO. 68560

BE IT RESOLVED by the Council of the City of San Diego, as follows: That the claim of the San Diego Consolidated Gas and Electric Company against the City of San Diego, in the amount of \$17.73; alleged to be due on account of damage caused to an electric cable while excavating for a storm drain on the east side of Fifth Avenue, between Ash and A Streets; is hereby granted.

The City Auditor is hereby authorized and directed to pay \$17.73 in full settlement of this claim from the "Small Claims Payment Fund".

RESOLUTION NO. 68561

BE IT RESOLVED by the Council of the City of San Diego, as follows: That the City Attorney is hereby requested to bring in a report as to what may be legally possible, regarding Civic Center buildings and grounds maintenance.

RESOLUTION NO. 68562

BE IT RESOLVED by the Council of the City of San Diego, as follows: That the recommendation of the Civic Center Building Committee for adding the City and County legal representatives' names and the name of the contractor completing, the building to the Civic Center Administration Building bronze placques; be and said recommendation is hereby adopted.

I HEREBY CERTIFY that the above and foregoing is a full, true and correct copy of Resolutions Nos. 68518 to 68562 inclusive of the Resolutions of the City of San Diego, California, as passed and adopted by the Council of said City on the 15th day of November, 1938.

> J.M.ASHLEY City Clerk of the City of San Diego, California.

By_____ Kelen In. Willig___ Deputy.

RESOLUTION NO. 68563 CONFIRMING THE CITY ENGINEER'S ASSESSMENT NO. 1671 FOR WORK UPON THE NORTH AND SOUTH ALLEY IN BLOCK 109, UNIVERSITY HEIGHTS IN THE CITY OF SAN DIEGO CALIFORNIA, UNDER RESOLUTION OF INTENTION NO.67683.

Notice of the time and place fixed for the hearing of appeals in the matter of Assessment No. 1671, made by the City Engineer of said City to cover the cost and expenses of the work done upon The North and South Alley in Block 109, University Heights, in said City, under Resolution of Intention No. 67683, adopted by the Council on the 7th day of June, 1938, having been duly given and made in the manner required by law, and the legal time for filing such appeals and the time fixed for hearing thereon having passed and elapsed, and no appeals in the matter of said assessment having been filed, and the Council be-ing satisfied with the correctness of said assessment; NOW THEREFORE,

BE IT RESOLVED by the Council of the City of San Diego, that the said Assessment No. 1671 of the said City Engineer made to cover the cost and expenses of the work done upon The North and South Alley in Block 109, University Heights, within the limits as describ-ed in said Resolution of Intention No. 67683, be, and the same is hereby approved and confirmed, and the City Engineer is hereby authorized to attach his warrant thereto and record the same in the manner and form required by law. Said warrant shall bear date of this order.

RESOLUTION OF AWARD NO. 68564

EL CAJON BOULEVARD LIGHTING DISTRICT NO. 1.

RESOLVED, that the Council of the City of San Diego, California, having in open session on the 22nd day of November, 1938, opened, examined and publicly declared all sealed proposals or bids offered for doing the following work, to-wit:

The furnishing of electric current for the lighting of the ornamental street lights located on EL CAJON BOULEVARD, between the west line of Texas Street and the west line of Fairmount Avenue. Such furnishing of electric current shall be for the period of one year from and

including December 1, 1938, to-wit, to and including November 30, 1939.

All of said work shall be done strictly in accordance with the plans and specifications contained in the report of the City Engineer of said City, being document entitled, "Engineer's Report and Assessment for El Cajon Boulevard Lighting District No. 1", filed September 12, 1938 in the office of the City Clerk of said City. Said Council hereby rejects all of said proposals or bids, except the next here-

Said Council hereby rejects all of said proposals or bids, except the next herein mentioned, and hereby awards the contract for said work to the lowest responsible bidder, to-wit: To SAN DIEGO CONSOLIDATED GAS & ELECTRIC COMPANY, at the prices specified in its bid for said work, on file in the office of the Clerk of said City of San Diego, to-wit: TWO THOUSAND THREE HUNDRED SEVENTY-ONE AND 20/100 DOLLARS (\$2,371.20).

And said Council does hereby require and fix the sum of FIVE HUNDRED NINETY-THREE DOLLARS (\$593.00) as the penal sum of the undertaking to be given for the faithful performance of the contract for the doing of said work.

The Clerk of said City of San Diego is hereby directed to serve written notice upon the said SAN DIEGO CONSOLIDATED GAS & ELECTRIC COMPANY, the bidder depositing the said lowest responsible bid, that the contract has been awarded to said bidder, for the doing of said work.

AND BE IT FURTHER RESOLVED, that a majority of the members of the Council of said City of San Diego be, and they are, authorized and directed to enter into said contract with said SAN DIEGO CONSOLIDATED GAS & ELECTRIC COMPANY on behalf of said City of San Diego.

Passed and adopted by the said Council of the said City of San Diego, California, this 29th day of November, 1938, by the following vote, to-wit: YEAS-Councilmen: Crandall, Wansley, Housh, Fish, Stannard, Siebert and Mayor Behbough NAYS-Councilmen: None ABSENT-Councilmen: None

ATTEST: P.J.BENBOUGH

Mayor of the City of San Diego, California. J.M.ASHLEY

City Clerk of the City of San Diego, California By CLARK M. FOOTE, JR

Deputy.

I HEREBY CERTIFY that the above and foregoing resolution was passed by the Council of the said City of San Diego, at the time and by the vote, above stated. J.M.ASHLEY

(SEAL)

(SEAL)

City Clerk of the City of San Diego, Čalifornia. By CLARK M. FOOTE, JR

Deputy.

RESOLUTION OF INTENTION NO. 68565

UNIVERSITY AVENUE LIGHTING DISTRICT NUMBER TWO.

RESOLVED, that it is the intention of the Council of the City of San Diego, California, pursuant to the provisions of the Lighting District Ordinance of 1938, to order the following work to be done and improvement to be made in said City, to-wit:

The furnishing of electric current for the lighting of the ornamental street lights located on the curb lines of the following streets in thefity of San Diego, California, to-wit:

FOURTH AVENUE between the south line of Washington Street and the north line of Robinson Avenue;

FIFTH AVENUE between the south line of University Avenue and the north line of Robinson Avenue;

UNIVERSITY AVENUE between the easterly line of Third Avenue and the westerly line of Park Boulevard.

Such furnishing of electric current shall be for a period of one year from and including March 16, 1939, to-wit, to and including March 15, 1940;

Said work of improvement shall be done in all respects according to, at the places shown by, and of the materials provided for, in the plans and specifications therefor to be hereafter prepared by the City Engineer of said City, and furnished to this Council, as hereinafter set forth.

That the exterior boundaries of the district in said City of San Diego to be benefited by said improvement, and to be assessed to pay the costs and expenses thereof, and to be known as the assessment district, are hereby specified as follows, to-wit:

Beginning at a point on the east line of Third Avenue distant 60 feet north of the north line of University Avenue; thence east along a line parallel to and distant 60 feet north of the north line of University Avenue to a point distant 135 feet west of the west line of Fourth Avenue; thence north along a line parallel to and distant 135 feet west of the west line of Fourth Avenue to the south line of Washington Street; thence east along the south line of Washington Street to a point distant 135 feet east of the east line of Fourth Avenue; thence south along a line parallel to and distant 135 feet east of the east line of Fourth Avenue to a point distant 60 feet north of the north line of University Avenue; thence east along a line parallel to and distant 60 feet north of the north line of University Avenue to the west line of Fifth Avenue; thence northeasterly in a direct line to a point on the east line of Fifth Avenue distant 50 feet north of the north line of University Avenue; thence east along a line parallel to and distant 50 feet north of the north, line of University Avenue to the west line of Tenth Avenue; thence northeasterly in a direct line to a point on the east line of Tenth Avenue distant 50 feet north of the northwesterly line of Cleveland Avenue; thence northeasterly along a line parallel to and distant 50 feet north of the northwesterly line of Cleveland Avenue to the east line of Lot 29, Block 187, University Heights; thence south along the east line of said Lot 29, to the southeasterly corner thereof; thence easterly in a direct line to a point on the east line of Vermont Street distant 50 feet north of the north line of University Avenue; thence east along a line parallel to and distant 50 feet north of the north line of University Avenue to the northeasterly line of Lot 20, Block 189, University Heights; thence southeasterly along the northeasterly line of said Lot 20 to the most easterly corner thereof; thence easterly in a direct line to the most northerly corner of Lot 9, Block 190, University Heights; thence southeasterly along the northeasterly line of said Lot 9, to the most easterly corner there of; thence northeasterly in a direct line to the most northerly corner of Lot 10, Block 190 University Heights; thence southeasterly along the northeasterly line of said Lot 10, a dis tance of 40 feet to a point; thence northeasterly in a direct line to a point on the northeasterly line of Lot 11, Block 190, University Heights, distant 40 feet southeasterly from the most northerly corner thereof; thence southeasterly along the northeasterly line of said Lot 11, to the most easterly corner thereof; thence northeasterly to the point of intersect ion of the southeasterly line of Centre Street with a line parallel to and distant 40 feet north of the north line of University Avenue; thence east along said parallel line to the northeasterly line of Lot 25, Block 193, University Heights; thence southeasterly along the

310

northeasterly line of said Lot 25, to the west line of Park Boulevard; thence south along the east line of said Lot 25 to the southeast corner thereof; thence southeasterly in a direct line to the point of intersection of the south line of University Avenue with the west line of Park Boulevard; thence south along the west line of Park Boulevard a distance of 25 feet to a point; thence west along a line parallel to and distant 25 feet south of the south line of University Avenue to the east line of Sixth Avenue; thence southwesterly in a direct line to the southeast corner of Lot 18, Block 4, Nutt's Addition; thence west along the south line of said Lot 18 to the southwest corner thereof; thence south along a line parallel to and distant 100 feet east of the east line of Fifth Avenue to the north line of Robinson Avenue; thence west along the north line of Robinson Avenue to a point distant 135 feet west of the west line of Fourth Avenue; thence north along a line parallel to and distant 135 feet west of the west line of Fourth Avenue to a point distant 41 feet south of the south line of University Avenue; thence west along a line parallel to and distant 41 feet south of the south line of University Avenue; thence west along a line parallel to and distant 41 feet south of the south line of University Avenue to the east line of 3rd Avenue; thence north along the east line of Third Avenue to the point or place of beginning; excepting therefrom all public streets, roads, alleys, avenues and highways.

Said Council does hereby order that the entire amount of the costs and expenses of said improvement shall be assessed upon the district above described.

That the proposed improvement is hereby referred to the City Engineer of said City, and said City Engineer is hereby directed to make and file, with the Clerk of said Council, a report, in writing, presenting the following:

1. Plans and specifications for the work required in order to make said improvements;

2. An estimate of the cost of said improvement and of the incidental expenses in connection therewith;

3. A diagram showing the district referred to, and also the boundaries and dimensions of the respective subdivisions of the land within said district, each of which subdivisions shall be given a separate number in red ink upon said diagram.

4. A proposed assessment of the total amount of the costs and expenses of the proposed improvement upon the several subdivisions of land in said district in proportion to the estimated benefits to be received by such subdivisions, respectively, from said improvement. Said assessment shall refer to such subdivisions upon said diagram by the respective red ink numbers thereof, and shall show the names of the owners, if known, otherwise designating them as unknown. No mistake in the name of the owner of any parcel of land shall affect the validity of the assessment thereon.

5. BE IT FURTHER RESOLVED, that this Council by virtue of authority vested in it by provisions of "Lighting District Ordinance of 1938" does hereby determine to exercise the right, to the exclusion of all other bidders, to acquire in the name of the City of San Diego, California, at the sale for any delinquency arising from the non-payment of any assessment which shall be made and levied in these proceedings, any lien which shall accrue, or any property which is required to be sold, under the provisions of said ordinance appertaining to said proceedings, for the non-payment of any such assessment or any delinquency incurred by the non-payment thereof.

6. That the Auditor and Comptroller of the City of San Diego, California, be, and he is hereby designated for the purpose and is hereby directed to attend at any sale of property to be made for any delinquency of any assessment to be made and levied in this proceeding and at such sale he is hereby empowered to bid in and acquire, in the name of the City of San Diego, California, to the exclusion of other bidders, all liens and delinquent property at such delinquent sales.

This proceeding shall be designated as University Avenue Lighting District Number Two.

Passed and adopted by the said Council of the said City of San Diego, California, this 29th day of November, 1938, by the following vote, to-wit: YEAS-Councilmen: Crandall, Wansley, Housh, Fish, Stannard, Siebert and Mayor Benbough NAYS-Councilmen: None ABSENT-Councilmen: None

> ATTEST: P.J.BENBOUGH Mayor of the City of San Diego, California J.M.ASHLEY v Clerk of the City of San Diego. California

City Clerk of the City of San Diego, California By CLARK M. FOOTE, JR

Deputy.

I HEREBY CERTIFY that the above and foregoing resolution was passed by the Council of the said City of San Diego, at the time and by the vote, above stated: J.M.ASHLEY.

(SEAL)

(SEAL)

City Clerk of the City of San Diego, California By CLARK M. FOOTE, JR

Deputy.

311

RESOLUTION ORDERING WORK NO. 68566

COAST BOULEVARD SOUTH, COAST BOULEVARD AND CUVIER STREET.

RESOLVED, by the Council of the City of San Diego, California, that the public interest and convenience of said City require the work hereinafter described to be done, and the time prescribed during which objections to said work and improvement might be made having expired, and no objection thereto having been made, and said Council hereby finding that no assessment is necessary therefor:

NOW, THEREFORE, the said Council hereby orders the following work to be done in said City, to-wit:

The closing of those portions of COAST BOULEVARD SOUTH, COAST BOULEVARD and CUVIER STREET lying within the following described boundary lines: Beginning at the intersection of the southeasterly line of Coast Boulevard South with the southwesterly line of Eads Avenue; thence southwesterly in a direct line making an angle of 90° 46' to the right from the southwesterly line of said Eads Avenue a distance of 109.55 feet to the point of a tangent curve concaved northwesterly having a radius of 760.00 feet; thence southwesterly along the arc of said curve a distance of 93.29 feet to a point of tangency; thence southwesterly along a line tangent to said curve a distance of 100.41 feet to the point of a tan gent curve concaved southeasterly having a radius of 235.00 feet; thence southwesterly along the arc of the last described curve a distance of 106.64 feet to the point of a reverse curve concaved northwesterly having a radius of 972.86 feet; thence southwesterly along the arc of said reverse curve a distance of 70.75 feet to the point of a compound curve concaved northwesterly having a radius of 523.70 feet; thence southwesterly along the arc of said com-pound curve a distance of 67.33 feet to a point of tangency; thence southwesterly along a line tangent to said compound curve a distance of 15.78 feet to the point of a tangent curve concaved northwesterly having a radius of 702.84 feet; thence southwesterly along the arc of the last described curve a distance of 61.33 feet to the point of a compound curve concaved northwesterly having a radius of 65.91 feet; thence southwesterly along the arc of the last described compound curve a distance of 19.61 feet to the point of intersection with a curve concaved southwesterly having a radius of 259.06 feet, the radial line of the last

described curve bears southwesterly from said point of intersection and makes an angle of 90° 56' 00" from the radial line of the last described compound curve, which said radial line of the last described compound curve bears northwesterly from said point of intersection; thence southeasterly along the arc of said curve having a radius of 259.86 feet a distance of 41.58 feet to the point of a compound curve concaved southwesterly having a radius of 208.60 feet; thence southeasterly and southerly along the arc of the last describ ed compound curve a distance of 72.33 feet to the point of a compound curve concaved wester ly having a radius of 175.43 feet; thence southerly along the arc of the last described compound curve a distance of 72.06 feet to the point of a reverse curve concaved easterly having a radius of 217.32 feet; thence southerly along the arc of the last described reverse curve a distance of 50.57 feet to the point of a compound curve concaved easterly having a radius of 331.60 feet; thence southerly along the arc of the last described compound curve a distance of 51.70 feet to a point; thence easterly along the radial line from the last described point a distance of 8.04 feet to the most southerly corner of Block 35 of La Jolla Park, according to the map thereof No. 352, filed in the office of the County Recorder of San Diego County, California, said corner being also the point of intersection of the easterly line of Cuvier Street with the northwesterly line of Prospect Street; thence northerly

and northeasterly along the westerly and northwesterly lines of said Block 35 to the most northerly corner of said Block 35; thence northeasterly in a direct line to the point or place of beginning.

And the said portions of said streets are hereby closed.

Passed and adopted by the said Council of the said City of San Diego, California, this 29th day of November, 1938, by the following vote, to-wit: YEAS-Councilmen: Crandall, Wansley, Housh, Fish, Stannard, Siebert and Mayor Benbough NAYS-Councilmen: None ABSENT-Councilmen: None

ATTEST: P.J.BENBOUGH

Mayor of the City of San Diego, California

City Clerk of the City of San Diego, California

J.M.ASHLEY

(SEAL)

By CLARK M. FOOTE, JR Deputy. I HEREBY CERTIFY that the above and foregoing resolution was passed by the Council of the said City of San Diego, at the time and by the vote, above stated.

(SEAL)

J.M.ASHLEY City Clerk of the City of San Diego, California By CLARK M.FOOTE JR

Deputy.

RESOLUTION ORDERING WORK NO. 68567 GUY STREET

RESOLVED by the Council of the City of San Diego, California, that the public interest and covenience require the work hereinafter described to be done, and therefore the said Council hereby orders the following work to be done and improvement to be made in said City, to-wit:

All the street work and improvement described in Resolution of Intention No. 68392, a dopted by the Council on October 25, 1938, and on file in the office of the City Clerk of said City for the grading, surfacing, and otherwise improving of GUY STREET, in the City of San Diego, California, within the limits and as particularly described in said Resolution of Intention.

For a particular description of the work reference is hereby made to said Resolution of Intention.

The costs and expenses of said work and improvement are to be assessed upon the district which is more particularly described in said Resolution of Intention.

The said Council determined that serial bonds extending over a period ending nine years from the second day of January next succeeding the fifteenth day of the next October following their date, bearing interest at the rate of six per cent per annum, shall be issued to represent assessments of twenty-five dollars or more for the expenses of said work and improvement, as provided by the Improvement Act of 1911, and amendments thereto.

For further particulars, reference is hereby made to said Resolution of Intention The City Clerk of said City is hereby directed to post conspicuously for five (5)

days, on or near the Council chamber door of the said Council, in the manner and form required by law, a notice, with specifications, together with a copy of the prevailing wage adopted by Resolution No. 68309, adopted on the 4th day of October, 1938, all of which is more particularly set forth in the Resolution of Intention, inviting sealed proposals or bids for doing the work ordered; and said Clerk is hereby directed to publish twice in the San Diego Sun a daily newspaper published and circulated in said City, and hereby designate for that purpose by said Council a notice inviting such proposals for doing the said work, and referring to the specifications and prevailing wage schedule posted or on file.

Passed and adopted by the said Council of the said City of San Diego, California, this 29th day of November, 1938, by the following vote, to-wit: YEAS-Councilmen: Crandall, Wansley, Housh, Fish, Stannard, Siebert and Mayor Benbough NAYS-Councilmen: None ABSENT-Councilmen: None ATTEST: P.J.BENBOUGH Mayor of the City of San Diego, California J.M.ASHLEY (SEAL) City Clerk of the City of San Diego, California By CLARK M. FOOTE, JR Deputy. I HEREBY CERTIFY that the above and foregoing resolution was passed by the Council of the said City of San Diego, at the time and by the vote, above stated. J.M.ASHLEY City Clerk of the City of San Diego, California (SEAL) By CLARK M. FOOTE, JR Deputy. RESOLUTION NO. 68568

RESOLUTION DIRECTING THE WORK TO BE DONE UNDER THE DIR-ECTION OF THE CITY ENGINEER - GUY STREET.

WHEREAS, the Council of the City of San Diego did, on the 25th day of October, 1938, pass its Resolution of Intention No. 68392 to order certain work to be done and improvement to be made in GUY STREET, which Resolution of Intention is hereby expressly referred to for further particulars, and said Council did thereafter on the 29th day of November, 1938, duly pass its Resolution Ordering Work No. 68567, ordering said work to be done and said improvement to be made in said Guy Street, which said Resolution Ordering Work is also hereby referred to for further particulars; and

WHEREAS, said Council desires that said work be done under the direction of the City Engineer of said City; NOW, THEREFORE, BE IT RESOLVED by the Council of the City of San Diego, as follows: That said Council does hereby direct that the aforesaid work shall be done under the direction of the City Engineer of said City, and the materials used shall comply with said specifications and be to the satisfaction of said City Engineer, instead of the Superintendent of Streets of said City. Passed and adopted by the said Council of the said City of San Diego, California, this 29th day of November, 1938, by the following vote, to-wit: YEAS-Councilmen: Crandall, Wansley, Housh, Fish, Stannard, Siebert and Mayor Benbough NAYS-Councilmen: None ABSENT-Councilmen: None ATTEST: P.J.BENBOUGH Mayor of the City of San Diego, California J.M.ASHLEY (SEAL) City Clerk of the City of San Diego, California By CLARK M. FOOTE, JR Deputy. I HEREBY CERTIFY that the above and foregoing resolution was passed by the Council of the said City of San Diego, at the time and by the vote, above stated. J.M.ASHLEY (SEAL) City Clerk of the City of San Diego, California By CLARK M. FOOTE, JR Deputy. R.E.SOLUTION NO. 68569 RESOLUTION DIRECTING THE ASSESSMENT TO BE MADE AND SIGNED BY THE CITY ENGINEER - GUY STREET. WHEREAS, The Council of the City of San Diego, did on the 25th day of October, 1938, pass Resolution of Intention No. 68392, ordering certain work and improvements to be made in pursuance of proceedings taken under the "Improvement Act of 1911" and which are described in said Resolution of Intention, reference to said Resolution being hereby expressly made for further particulars; and WHEREAS, said Council desires that the assessment hereafter to be made in the proceeding shall be made and signed by the City Engineer; NOW, THEREFORE, BE IT RESOLVED by the Council of the City of San Diego, as follows: That the assessment hereafter to be made, covering cost and expenses of the work to be done and improvement to be made, as described in said Resolution of Intention No. 68392, shall be made and signed by the City Engineer instead of by the Superintendent of Streets of said City. Passed and adopted by the said Council of the said City of San Diego, California, this 29th day of November, 1938, by the following vote, to-wit: YEAS-Councilmen: Crandall, Wansley, Housh, Fish, Stannard, Siebert and Mayor Benbough NAYS-Councilmen: None ABSENT-Councilmen: None ATTEST: P.J.BENBOUGH Mayor of the City of San Diego, California J.M.ASHLEY City Clerk of the City of San Diego, California (SEAL) By CLARK M. FOOTE, JR Deputy. I HEREBY CERTIFY that the above and foregoing resolution was passed by the Council of the said City of San Diego, at the time and by the vote, above stated. J.M.ASHLEY City Clerk of the City of San Diego, California (SEAL) By CLARK M. FOOTE, JR Deputy. RESOLUTION NO. 68570 SPECIAL ASSESSMENT PROCEEDINGS FOR THE IMPROVEMENT OF THE ALLEY IN BLOCK 1, NORTH HIGHLAND PARK. WHEREAS, this Council did by its Resolution No. 68363, do and determine all the things required by Sections 2 and 13 of the "Special Assessment Investigation, Limitation and Majority Protest Act of 1931"; and WHEREAS, the owners of more than fifteen per cent of the area of the proposed assessment district, as described in said Resolution No. 68363, did by their return post cards demand the investigation provided for by said Act, NOW, THEREFORE, BE IT RESOLVED, by this Council that it be, and it is hereby determined that the owners of more than fifteen per cent of the area of said assessment district by their return post cards did demand the making of the investigation as provided by said Act. BE IT FURTHER RESOLVED that the City Engineer of said City be, and he is hereby authorized and directed to prepare a written report upon the proposed improvement of the ALLEY IN BLOCK 1, NORTH HIGHLAND PARK, between the northeasterly line of Boundary Street and the southerly prolongation of the east line of Lot 20, said Block 1, in the City of San Diego, California, which report shall contain, in addition to the matters mentioned in Section 2 of said Act, the following information, to-wit: A. Map, plat or diagram showing: 1. The nature, location and extent of the improvement. 2. Each separate lot or parcel of land to be assessed. B. The total estimated improvement cost: 1. Incidental expenses to be separately shown. 2. Cost of each class of construction must be separately shown. C. Assessed value as per latest equalized County Assessment Roll. 1. Of each parcel to be assessed. 2. The total assessed value of all lands to be assessed. D. The total assessed value of improvements within the district. E. Total true value of all lands to be assessed, determined as per Section 2 of said Act. F. The true value of each parcel of the lands to be assessed. G. The per parcel, and the total outstanding special assessments (exclusive of interest and penalties); showing: 1. Direct special assessments (as under 1911 Street Act). 2. Unpaid, levied advalorem special assessments. H. Unlevied advalorem special assessments which will be levied upon each parcel of land to be assessed to pay principal of bonds theretofore issued. 1. Estimated on each parcel of land to be assessed.

313

2. Total estimated amount of such special assessments upon all the lands to be assessed. Said estimates to be proportioned according, to the assessed value on said last equalized assessment roll, and also proportioned according to zones (if any), and the percentages of such zones. I. Estimated direct and advalorem special assessments in all proceedings in which a resolution ordering work has been adopted, but assessment unlevied, showing: 1. Such estimates against each parcel of land to be assessed. 2. Total upon all the parcels of land to be assessed. The advalorem assessments to be computed in the manner provided in paragraph (i) of Section 3 of said Limitation Act. J. Estimated assessments to be levied in this proceeding as follows: 1. Estimated assessments upon each parcel of land to be assessed. 2. Total assessment to be levied upon all the lands to be assessed. K. Serial bonds to be issued to represent assessments of \$25.00 or over. 1. Number of years to run. 2. Actual rate of interest. The full report to be made in conformity with the provisions of the "Special Assessment, Investigation, Limitation and Majority Protest Act of 1931," and particularly with Section 3 thereof, and delivered to the Council. Passed and adopted by the said Council of the said City of San Diego, California, this 29th day of November, 1938, by the following vote, to-wit: YEAS-Councilmen: Crandall, Wansley, Housh, Fish, Stannard, Siebert and Mayor Benbough NAYS-Councilmen: None ABSENT-Councilmen: None ATTEST: P.J.BENBOUGH Mayor of the City of San Diego, California J.M.ASHLEY (SEAL) City Clerk of the City of San Diego, California By CLARK M. FOOTE, JR Deputy. I HEREBY CERTIFY that the above and foregoing resolution was passed by the Council of the said City of San Diego, at the time and by the vote, above stated. J.M.ASHLEY (SEAL) City Clerk of the City of San Diego, California By CLARK M. FOOTE, JR Deputy. RESOLUTION NO. 68571

314

BE IT RESOLVED by the Council of the City of San Diego, as follows: That the Diagram of the property affected or benefited by the work of improvement to be done on Soria Drive, in said City of San Diego, as described in Resolution of Intention No. 67896, and to be assessed to pay the expenses thereof, which said diagram has been made by the City Engineer of the City of San Diego, California, pursuant to directions from this Council, and which said diagram is dated November 26th, 1938, be, and the same is here by approved.

And the Clerk of said City is directed at the same time of this approval, to certify the fact and date thereof, and to immediately deliver said diagram so certified to the City Engineer of said City.

RESOLUTION NO. 68572

BE IT RESOLVED by the Council of the City of San Diego, as follows:

That the Diagram of the property affected or benefited by the work of improvement to be done on The Alley in Block 4, Wilshire Place, in said City of San Diego, as described in Resolution of Intention No. 68044, and to be assessed to pay the expenses thereof, which said diagram has been made by the City Engineer of the City of San Diego, California, pursuant to directions from this Council, and which said diagram is dated November 26th, 1938, be, and the same is hereby approved.

And the Clerk of said City is directed at the same time of this approval, to certify the fact and date thereof, and to immediately deliver said diagram so certified to the City Engineer of said City.

RESOLUTION NO. 68573

BE IT RESOLVED by the Council of the City of San Diego, as follows:

That the Diagram of the property affected or benefited by the work of improvement to be done on Dwight Street, in said City of San Diego, as described in Resolution of Intention No. 68042, and to be assessed to pay the expenses thereof, which said diagram has been made by the City Engineer of the City of San Diego, California, pursuant to directions from this Council, and which said diagram is dated November 26th, 1938, be, and the same is here by approved. And the Clerk of said City is directed at the same time of this approval, to certify the fact and date thereof, and to immediately deliver said diagram so certified to the City Engineer of said City.

RESOLUTION NO. 68574

BE IT RESOLVED by the Council of the City of San Diego, as follows:

That the deed of Maier Kaplan and Rose B. Kaplan, executed in favor of the City of San Diego, bearing date November 25, 1938, conveying to said City an easement and right of way for sewer purposes through, along and across Lots 23 and 24, Block 188, City Heights Addition, according to Map thereof No. 1007, filed in the Office of the County Recorder of San Diego County, California, be, and the same is hereby accepted on the conditions therein expressed;

And the City Clerk of said City is hereby authorized and directed to file the said deed of record in the office of the County Recorder of San Diego County, California, together with a certified copy of this resolution.

RESOLUTION NO. 68575

BE IT RESOLVED by the Council of the City of San Diego, as follows:

That the deed of Edward H. Morath, executed in favor of the City of San Diego, bearing date November 18, 1938, conveying to said City an easement and right of way for sewer purposes through, along and across the north 90 feet of Lots 4 and 5, Block 68, in Arnold & Choate's Addition, Resub. of Block 68, according to Map thereof No. 1124 filed in the office of the County Recorder of San Diego County, California, be, and the same is hereby accepted on the conditions therein expressed;

And the City Clerk of said City is hereby authorized and directed to file the said deed of record in the office of the County Recorder of San Diego County, California, together with a certified copy of this resolution.

RESOLUTION NO. 68576

BE IT RESOLVED by the Council of the City of San Diego, as follows: That the City Auditor and Comptroller be, and he is hereby authorized and directed to transfer within the City Auditor and Comptroller's Fund the sum of \$175.00 from "Maintenance and Support" to "Outlay". Approved as to form by: H.B.DANIEL

RESOLUTION NO. 68577

BE IT RESOLVED by the Council of the City of San Diego, as follows: That the City Attorney is hereby directed to submit an ordinance that would require merchandise to be in storage in the City for a given length of time before it can be auctioned; and such an ordinance as will further strengthen existing auction laws.

RESOLUTION NO. 68578

BE IT RESOLVED by the Council of the City of San Diego, as follows: That permission be, and it is hereby granted to Nevins D. Young, c/o Foster Wilmurt, 521 B Street, to erect anresidence and garage not closer to the property line on San Fernando Street than four feet on the north half of Lot 1, Block 139, La Playa. That the provisions of Setback Ordinance No. 12321, of the ordinances of the City of San Diego, California, be and it is hereby suspended, in so far as they relate to the property mentioned above.

RESOLUTION NO. 68579

BE IT RESOLVED by the Council of the City of San Diego, as follows: That Hydraulic Engineer Fred D. Pyle is hereby authorized to go to Sacramento at the City's expense, to attempt to have a \$10,000.00 appropriation placed in the Governor's budget for rehabilitation of the San Dieguito Dam.

RESOLUTION NO. 68580

BE IT RESOLVED by the Council of the City of San Diego, as follows: That the recommendation of the Civic Center Building and Grounds Committee regard ing the services of Mr. W.E.Roberts is hereby adopted.

The recommendation is that Mr. Roberts be continued as an inspector at the Civic Center Building until a Superintendent or Custodian is appointed; and that he assist in the deliberations of the Civic Center Building and Grounds Committee.

RESOLUTION NO. 68581

BE IT RESOLVED by the Council of the City of San Diego, as follows: That Document No. 311072, a communication from the City Manager regarding the retirement of the Park Director, is hereby referred to the City Manager and the City Attorney with power to act; carrying out the suggestions contained in said Document. The matter of re-adjusting the size of the Superintendent's home property is included in this reference.

RESOLUTION NO. 68582

BE IT RESOLVED by the Council of the City of San Diego, as follows: That the matter of the San Diego Electric Railway Company's right of way in Mission Beach is hereby referred to the City Attorney, to see what may be done to remedy the existing dangerous condition.

RESOLUTION NO. 68583

A RESOLUTION AUTHORIZING THE REFUND OF \$25.00 TO JOSEPH A. GORDON, 2536 UNIVERSITY AVENUE, ON AC-COUNT OF OVERCHARGE FOR INSTALLATION OF WATER METER.

WHEREAS, Joseph A. Gordon, 2536 University Avenue, San Diego, California, filed with the City Auditor Comptroller a claim for refund of the sum of \$25.00, on November 21, 1938, being overpayment of fee for installation of water meter at 3093 Redwood Street; and WHEREAS, the Chief Clerk Accountant in the Water Department verifies such overpayment: and it appears to this Council that Jospen A. Conden is entitled to the meter of

payment; and it appears to this Council that Jospeh A. Gordon is entitled to the refund of the sum of \$25.00; NOW, THEREFORE,

BE IT RESOLVED by the Council of the City of San Diego, as follows:

That the City Auditor and Comptroller of the City of San Diego be, and he is here by authorized and directed to refund to Joseph A. Gordon, 2536 University Avenue, San Diego, California, the sum of Twenty-five Dollars (\$25.00), being overpayment for installation of water meter at 3093 Redwood Street; said sum to be refunded from the Water Department Fund of The City of San Diego (Series FA-B-561), as provided by Section 24 of Ordinance No. 1415 (New Series) of the ordinances of said City.

Approved as to form by: H.B.DANIEL

(SEAL)

Passed and adopted by the said Council of the said City of San Diego, California, this 29th day of November, 1938, by the following vote, to-wit: YEAS-Councilmen: Crandall, Wansley, Housh, Fish, Stannard, Siebert and Mayor Benbough NAYS-Councilmen: None ABSENT-Councilmen: None

> ATTEST: P.J.BENBOUGH Mayor of the City of San Diego, California. J.M.ASHLEY City Clerk of the City of San Diego, California By 6LARK M. FOOTE, JR

I HEREBY CERTIFY that the above and foregoing resolution was passed by the Council of the said City of San Diego, at the time and by the vote, above stated. J.M.ASHLEY (SEAL) City Clerk of the City of San Diego, California By CLARK M. FOOTE, JR

Deputy.

315

BE IT RESOLVED by the Council of the City of San Diego, as follows: That Document No. 311103, a petition of the East San Diego Chamber of Commerce, by Glenn Markham, for permission to erect an illuminated Christmas display on University Avenue, between Central Avenue and 44th Street, covering a period from December 10th to January 12th, is hereby referred to the City Manager with power to act.

RESOLUTION NO. 68585

BE IT RESOLVED by the Council of the City of San Diego, as follows: That consent is hereby given to the City Manager to withdraw his resignation heretofore filed and which would become effective November 30, 1938. BE IT FURTHER RESOLVED, that the City Clerk be, and he is hereby instructed forthwith to return said resignation to the City Manager.

I HEREBY CERTIFY that the above and foregoing is a full, true and correct copy of Resolutions Nos. 68563 to 68585 inclusive of the Resolutions of the City of San Diego, California, as passed and adopted by the Council of said City on the 29th day of November, 1938.

> J.M.ASHLEY City Clerk of the City of San Diego, California.

By Aklen m. Willig Deputy.

RESOLUTION NO. 68586 GRANTING AN EXTENSION OF TIME TO M.J.FIELDING, DOING BUSINESS AS THE FIELDING ELECTRIC, WITHIN WHICH TO COM-PLETE HIS CONSTRUCTION CONTRACT ON THE CITY AND COUNTY ADMINISTRATION BUILDING.

WHEREAS, the City of San Diego and the County of San Diego, acting jointly, heretofore entered into a contract with M.J.Fielding, doing business as Fielding Electric, as contractor, for furnishing and installing complete the electrical fixtures in the City and County Administration Building on the Civic Center Site on the tidelands between Ash Street and Grape Street, in the City of San Diego, California, which said contract bears date of August 16, 1938, and is on file in the office of the City Clerk of said City as Document. No. 309646; which said contract by its terms required the contractor to complete the work covered thereby on or before December 1, 1938, or within such extra time as might be allow ed for delays by extensions granted as provided therein; and

WHEREAS, Article XLIV of the General Conditions in said contract documents provides as follows:

"XLIV. DELAYS. If the Contractor be delayed in the completion of the work by any act or neglect of the Owner or the Architect, or of any employees of either, or by any other Contractor employed by the Owner, or by changes ordered in the work, or by strikes, lockouts, fire, unusual delay by common carriers, unavoidable casualties or any causes beyond the Contractor's control, or by any cause which the Architect shall decide to justify the delay, then the time of completion shall be extended for such reasonable time as the Architect may decide, subject to the approval of the City Council of the City of San Diego and the Board of Supervisors of the County of San Diego, evidenced by resolutions.

No such extension shall be made for delay occurring more than seven days before claim therefor is made in writing to the Architect. In the case of a continuing cause of delay, only one claim is necessary."

and

(SEAL)

(SEAL)

WHEREAS, said contractor heretofore and seasonably, as required by the provisions of said contract, made application in writing for an extension of time within which to complete the work covered by said contract, on account of delay suffered by him occasioned by causes beyond his control, to-wit: Because of the condition of the work in the joint City and County Administration Building being done by the General Contractor, Charles L. Hoskins, it will be impossible for the work under the separate contract with M.J.Fielding to be completed on the completion date specified in said contract; and

WHEREAS, the architects in charge of the supervision of the performance of said contract have decided and recommended to the Council that time for the completion of said contract be extended for the reasons aforesaid from December 1, 1938, to December 31, 1938 NOW, THEREFORE,

BE IT RESOLVED by the Council of the City of San Diego, as follows: That the completion date of the contract referred to in the preamble of this resolution be, and the same is hereby extended from December 1, 1938, to December 31, 1938; and that the said contractor, M.J.Fielding, doing business as Fielding Electric, De. anu he is hereby given to and including said last named date within which to complete his said contract. BE IT FURTHER RESOLVED that anything herein to the contrary notwithstanding, this resolution shall be of no force and effect until or unless the Board of Supervisors of the County of San Diego shall pass and adopt a resolution of similar force and effect. Presented by: JOHN S. SIEBERT Approved as to form by: D.L.AULT

316

Passed and adopted by the said Council of the said City of San Diego, California, this 30th day of November, 1938, by the following vote, to-wit: YEAS-Councilmen: Crandall, Wansley, Housh, Fish, Stannard and Siebert NAYS-Councilmen: None ABSENT-Mayor Benbough

ATTEST: JOHN S. SIEBERT Vice Mayor of the City of San Diego, California J.M.ASHLEY City Clerk of the City of San Diego, California By CLARK M. FOOTE, JR Deputy. I HEREBY CERTIFY that the above and foregoing resolution was passed by the Council of the said City of San Diego, at the time and by the vote, above stated. J.M.ASHLEY City Clerk of the City of San Diego, California By CLARK M. FOOTE, JR

Deputy.

GRANTING AN EXTENSION OF TIME TO O.B.McCLINTOCK COMPANY WITHIN WHICH TO COMPLETE ITS CONSTRUCTION CONTRACT ON THE CITY AND COUNTY ADMINISTRATION BUILDING.

WHEREAS, The City of San Diego and the County of San Diego, acting jointly, heretofore entered into a contract with O.B.McClintock Company, as contractor, for furnishing and installing complete the burglar alarm systems in the City and County Administration Building on the Civic Center Site on the tidelands between Ash Street and Grape Street, in the City of San Diego, California, which said contract bears date of Agust 16, 1938, and is on file in the office of the City Clerk of said City as Document No. 309645, which said contract by its terms required the contractor to complete the work covered thereby on or before December 1, 1938, or within such extra time as might be allowed for delays by extensions granted as provided therein; and

WHEREAS, Article XLIV of the General Conditions in said contract documents provides as follows:

"XLIV. DELAYS. If the Contractor be delayed in the completion of the work by any act or neglect of the Owner or the Architect, or of any employees of either, or by any other Contractor employed by the Owner, or by changes ordered in the work, or by strikes, lockouts, fire, unusual delay by common carriers, unavoidable casualties or any causes beyond the Contractor's control, or by any cause which the Architect shall decide to justify the delay, then the time of completion shall be extended for such reasonable time as the Architect may decide, subject to the approval of the City Council of the City of San Diego and the Board of Supervisors of the County of San Diego, evidenced by resolutions.

No such extension shall be made for delay occurring more than seven days before claim therefor is made in writing to the Architect. In the case of a continuing cause of delay, only one claim is necessary."

and

WHEREAS, said contractor heretofore and seasonably, as required by the provisions of said contract, made application in whiting for an extension of time within which to complete the work covered by said contract, on account of delay suffered by it occasioned by causes beyond its control, to-wit: Because of the condition of the work in the joint City and County Administration Building being done by the General Contractor, Charles L. Hoskins, it will be impossible for the work under the separate contract with O.B.McClintock Company to be completed on the completion date specified in said contract; and

WHEREAS, the architects in charge of the supervision of the performance of said contract have decided and recommended to the Council that time for the completion of said contract be extended for the reasons aforesaid from December 1, 1938, to December 31, 1938; NOW, THEREFORE,

BE IT RESOLVED by the Council of the City of San Diego, as follows:

That the completion date of the contract referred to in the preamble of this resolution be, and the same is hereby extended from December 1, 1938; to December 31, 1938; and that the said contractor, O.B.McClintock Company be, and it is hereby given to and including said last named date within which to complete its said contract.

BE IT FURTHER RESOLVED that anything herein to the contrary notwithstanding, this resolution shall be of no force and effect until or unless the Board of Supervisors of the County of San Diego shall pass and adopt a resolution of similar force and effect. Presented by: JOHN S. SIEBERT

Approved as to form by: D.L.AULT

Passed and adopted by the said Council of the said City of San Diego, California, this 30th day of November, 1938, by the following vote, to-wit: YEAS-Councilmen: Crandall, Wansley, Housh, Fish, Stannard and Siebert NAYS-Councilmen: None ABSENT-Mayor Benbough

ABSENT-Mayor Benbough

ATTEST: JOHN S. SIEBERT Vice Mayor of the City of San Diego, California J.M.ASHLEY City Clerk of the City of San Diego, California By CLARK M. FOOTE JR Deputy.

I HEREBY CERTIFY that the above and foregoing resolution was passed by the Council of the said City of San Diego, at the time and by the vote, above stated. J.M.ASHLEY

(SEAL)

(SEAL)

City Clerk of the City of San Diego, California By CLARK M. FOOTE, JR

Deputy.

317

RESOLUTION NO. 68588 GRANTING AN EXTENSION OF TIME TO HERRING-HALL-MARVIN

SAFE CO. WITHIN WHICH TO COMPLETE ITS CONSTRUCTION CONTRACT ON THE CITY AND COUNTY ADMINISTRATION BUILD-ING.

WHEREAS, The City of San Diego and the County of San Diego, acting jointly, heretofore entered into a contract with Herring-Hall-Marvin Safe Co., as contractor, for furnishing and installing complete the vault doors in the City and County Administration Building on the Civic Center Site on the tidelands between Ash Street and Grape Street, in The City of San Diego, California, which said contract bears date of August 16, 1938, and is on file in the office of the City Clerk of said City as Document No. 309644, which said contract by its terms required the contractor to complete the work covered thereby on or before December 1, 1938, or within such extra time as might be allowed for delays by extensions granted as provided therein; and

WHEREAS, Article XLIV of the General Conditions in said contract documents provides as follows:

"XLIV. DELAYS. If the Contractor be delayed in the completion of the work by any any act of neglect of the Owner or the Architect, or of any employees of either, or by any other Contractor employed by the Owner, or by changes ordered in the work, or by strikes, lockouts, fire, unusual delay by common carriers, unavoidable casualties or any causes beyond the Contractor's control, or by any cause which the Architect shall decide to justify the delay, then the time of completion shall be extended for such reasonable time as the Architect may decide, subject to the approval of the City Council of the City of San Diego and the Board of Supervisors of the County of San Diego, evidenced by resolutions.

No such extension shall be made for delay occurring more than seven days before claim therefor is made in writing to the Architect. In the case of a continuing cause of delay, only one claim is necessary."

and

WHEREAS, said contractor heretofore and seasonably, as required by the provisions of said contract, made application in writing for an extension of time within which to complete the work covered by said contract, on account of delay suffered by it occasioned by causes beyond its control, to-wit: Because of the condition of the work in the joint City and County Administration Building being done by the General Contractor, Charles L. Hoskins, it will be impossible for the work under the separate contract with Herring-Hall-Marvin Safe Co. to be completed on the completion date specified in said contract; and

WHEREAS, the architects in charge of the supervision of the performance of said contract have decided and recommended to the Council that time for the completion of said contract be extended for the reasons aforesaid from December 1, 1938, to December 31,1938; NOW, THEREFORE,

BE IT RESOLVED by the Council of the City of San Diego, as follows:

That the completion date of the contract referred to in the preamble of this resolution be, and the same is hereby extended from December 1, 1938, to December 31,1938; and that the said contractor, Herring-Hall-Marvin Safe Co. be, and it is hereby given to and including said last named date within which to complete its said contract.

BE IT FURTHER RESOLVED that anything herein to the contrary notwithstanding, this resolution shall be of no force and effect until or unless the Board of Supervisors of the County of San Diego shall pass and adopt a resolution of similar force and effect. Presented by: JOHN S. SIEBERT

Approved as to form by: D.L.AULT

Passed and adopted by the said Council of the said City of San Diego, California, this 30th day of November, 1938, by the following vote, to-wit: YEAS-Councilmen: Crandall, Wansley, Housh, Fish, Stannard and Siebert NAYS-Councilmen: None ABSENT-Mayor Benbough

> ATTEST: JOHN S. SIEBERT Mayor of the City of San Diego, California J.M.ASHLEY City Clerk of the City of San Diego, California By CLARK M. FOOTE, JR

(SEAL)

Deputy. I HEREBY CERTIFY that the above and foregoing Resolution was passed by the Council of the said City of San Diego, at the time and by the vote, above stated. J.M.ASHLEY

(SEAL)

City Clerk of the City of San Diego, California By CLARK M. FOOTE, JR

Deputy.

I HEREBY CERTIFY that the above and foregoing is a full, true and correct copy of Resolutions Nos. 68586, 68587 and 68588 of the Resolutions of the City of San Diego, California, as passed and adopted by the Council of said City on the 30th day of November, 1938.

> J.M.ASHLEY City Clerk of the City of San Diego, California.

By______ Deputy.

RESOLUTION NO. 68589

BE IT RESOLVED by the Council of the City of San Diego, as follows: That the protest of Clyde P. Martin, et al, filed in the office of the City Clerk, November 29th, 1938, under Document No. 311104; and the protest of C.R.Ennis, filed in the office of the City Clerk, November 28th, 1938, under Document No. 311085, against the Engineer's estimated cost of the proposed paving and otherwise improving of the Alley in Block B, Sterlingworth, be, and they are hereby overruled and denied.

RESOLUTION NO. 68590

BE IT RESOLVED by the Council of the City of San Diego, as follows: WHEREAS, it appears that the W.P.A. as established under the emergency relief act of 1938 is primarily organized to give employment to individuals in need of employment by conditions caused by the fact that they are in need due to and caused by unemployment and inasmuch as present administrative rulings of the W.P.A. tend to indicate that the W.P.A. is being operated as an efficiency program rather than to provide work for those in need due to and caused by unemployment; and

WHEREAS, this method of operation of theW.P.A. in San Diego County has resulted in the laying off by W.P.A. of a large number of the Class A and Class B workers by reason of the failure of W.P.A. to furnish necessary administrative and supervisorial facilities for the employment of such men within a reasonable distance from their homes; and WHEREAS, these same administrative regulations are not, according to good authority, applied in northern California; and

318

WHEREAS, there are now projects which have been approved by the local offices of the W.P.A. and in Washington, to provide employment for more than the number of people available for W.P.A. employment;

NOW, THEREFORE, the Council of the City of San Diego, California, hereby protest to the W.P.A. authorities that the rules recently promulgated by the W.P.A. in Washington and attempted to be put in force in San Diego County, have resulted in discrimination against many workers who are available for work under the W.P.A. and who are in great need of work by reason of unemployment conditions now existing in San Diego County, and respect fully request that the rules under which the W.P.A. is now operating in San Diego County be modified so as to prevent discrimination against W.P.A. workers now on the W.P.A. in San Diego County, and others who may hereafter become eligible for employment under W.P.A. BE IT FURTHER RESOLVED that certified copies of this resolution be forwarded to Thomas H. Holmes, San Diego W.P.A. Administrator; Colonel Connolly, Administrator of Southern California W.P.A., Los Angeles; Regional Director of W.P.A. of Salt Lake City, Utah; National Administrator of W.P.A., Washington, D.C.; Honorable Harry L. Hopkins, Washington, D.C.; President Roosevelt, Washington, D.C.; Honorable Ed V. Izac, Washington, D.C.; Honorable Frank F. Merriam, Governor of the State of California, and Honorable Culbert L. Olson, Governor-elect of the State of California.

$\mathbf{R}_{\mathbf{E}} \mathbf{E} \mathbf{S} \mathbf{O} \mathbf{L} \mathbf{U} \mathbf{T} \mathbf{I} \mathbf{O} \mathbf{N} \mathbf{NO} \mathbf{O} \mathbf{O} \mathbf{S} \mathbf{S} \mathbf{S} \mathbf{S} \mathbf{S}$

WHEREAS, it appears by a communication from Associated Architects and H.E.Moore, Chief Inspector for the City and County, dated December 3rd, 1938, on file with the City Clerk, and filed with the Board of Supervisors on December 3rd, 1938, that the work to be performed by Chas. L. Hoskins under his contract for completing the construction and the finishing of the San Diego City and County Administration Building, Civic Center, San Diego, California, which said contract is dated May 24, 1938, and is on file in the office of the City Clerk of said City as Document No. 307481, and is also on file in the office of the Board of Supervisors, has been performed and completed in accordance with the plans, drawings and specifications therefor to the satisfaction of the Associated Architects and said Cheif Inspector in charge of and having supervision over the performance of said work, and the acceptance thereof by the City and County is recommended by them; NOW, THEREFORE, BE IT RESOLVED by the Council of the City of San Diego, as follows:

That the materials furnished and work performed in completing the construction and the finishing of the San Diego City and County Administration Building, Civic Center, San Diego, California, by Chas. L. Hoskins, the contractor under said contract, be, and the same are hereby accepted by The City of San Diego.

BE IT FURTHER RESOLVED that any and all moneys withheld from said contractor under the provisions of said contract shall be payable at the time, in the manner, upon the conditions, and subject to the provisions, all as set forth in Paragraph LXXI, Page A-26 of the General Conditions of said Contract-Specifications.

BE IT FURTHER RESOLVED that the City Clerk be, and he is hereby instructed, immediately upon the adoption by the Board of Supervisors of the County of San Diego of a resolution of acceptance similar to this resolution, to execute and file jointly with the County Clerk for record, or cause to be filed for record, on behalf of the City of San Diego and the County of San Diego, with the County Recorder of said County a notice of the completion and acceptance of said contract work by said City and said County.

BE IT FURTHER RESOLVED that this resolution shall be null and void, and of no force and effect, unless and until the Board of Supervisors of the County of San Diego Shall have passed and adopted a resolution identical in substance and effect. Approved as to form by: H.B.DANIEL

Passed and adopted by the said Council of the said City of San Diego, California, this 6th day of December, 1938, by the following vote, to-wit: YEAS-Councilmen: Crandall, Wansley, Housh, Fish, Stannard, Siebert and Mayor Benbough NAYS-Councilmen: None ABSENT-Councilmen: None

> ATTEST: P.J.BENBOUGH Mayor of the City of San Diego, California

(SEAL)

J.M.ASHLEY City Clerk of the City of San Diego, California By CLARK M. FOOTE, JR

City Clerk of the City of San Diego, California

By CLARK M. FOOTE, JR

Deputy.

Deputy.

319

I HEREBY CERTIFY that the above and foregoing resolution was passed by the Council of the said City of San Diego, at the time and by the vote, above stated. J.M.ASHLEY

(SEAL)

(SEAL)

RESOLUTION NO. 68592 WHEREAS, it appears by a communication from Associated Architects and H.E.Moore, Chief Inspector for the City and County, dated December 3rd, 1938, on file with the City Clerk, and filed with the Board of Supervisors of December 5th, 1938, that the work to be performed by Herring-Hall-Marvin Safe Company, a corporation, under its contract for furnishing and installing complete the Vault Doors in the San Diego City and County Administra tion Building, Civic Center, San Diego, California, which said contract is dated August 16, 1938, and is on file in the office of the City Clerk of said City as Document No. 309644, and is also on file in the office of the Board of Supervisors, has been performed and completed in accordance with the plans, drawings and specifications therefor to the satisfaction of the Associated Architects and said Chief Inspector in charge of and having supervision over the performance of said work, and the acceptance thereof by the City and County is recommended by them; NOW, THEREFORE,

BE IT RESOLVED by the Council of the City of San Diego, as follows:

That the materials furnished and work performed in furnishing and installing complete the vault doors in the San Diego City and County Administration Building, Civic Center, San Diego, California, by Herring-Hall-Marvin Safe Company, the contractor under said contract, be, and the same are hereby accepted by the City of San Diego.

BE IT FURTHER RESOLVED that any and all moneys withheld from said contractor under the provisions of said contract shall be payable at the time, in the manner, upon the condi tions, and subject to the provisions, all as set forth in Paragraph LXIII, Page A-21 of the General Conditions of said Contract Specifications.

BE IT FURTHER RESOLVED that the City Clerk be, and he is hereby instructed, immediately upon the adoption by the Board of Supervisors of the County of San Diego of a resolution of acceptance similar to this resolution, to execute and file jointly with the County Clerk for record, or cause to be filed for record, on behalf of the City of San Diego and the County of San Diego, with the County Recorder of said County a notice of the comple# tion and acceptance of said contract work by said City and said County. BE IT FURTHER RESOLVED that this resolution shall be null and void, and of no force and effect, unless and until the Board of Supervisors of the County of San Diego shall have passed and adopted a resolution identical in substance and effect. Approved as to form by: H.B.DANIEL

Passed and adopted by the said Council of the said City of San Diego, California, this 6th day of December, 1938, by the following vote, to-wit: YEAS-Councilmen: Crandall, Wansley, Housh, Fish, Stannard, Siebert and Mayor Benbough NAYS-Councilmen: None ABSENT-Councilmen: None

Mayor of the City of San Diego, California J.M.ASHLEY City Clerk of the City of San Diego, California (SEAL) By CLARK M. FOOTE, JR I HEREBY CERTIFY that the above and foregoing resolution was passed by the Council of the said City of San Diego, at the time and by the vote, above stated. J.M.ASHLEY

City Clerk of the City of San Diego, California By CLARK M. FOOTE, JR

ATTEST: P.J.BENBOUGH

Deputy.

Deputy.

BE IT RESOLVED by the Council of the City of San Diego, as follows:

That the City Manager is hereby instructed to furnish such labor and such supplies as are called for in the report of W.E.Roberts, Civic Center Inspector, dated December 3rd, 1938, for the purpose of meeting the City's half of requirements for the next two months; or until such time as a permanent arrangement is entered into.

RESOLUTION NO. 68594

WHEREAS, under date of October 5, 1925, the City of San Diego entered into a lease and option to purchase agreement with San Dieguito Water Company, the name of which said company was subsequently changed to San Diego Water Supply Company, providing for the possession and operation of the water properties of said San Dieguito Water Company described in said lease, and providing for their ultimate acquisition by The City of San Diego, upon the terms and conditions provided for therein; and

WHEREAS, by Article XVI of said lease it is provided that

"At any time after the payment of said five hundred thousand dollars (\$500,000.00) and so long as lessee is in no way in default in respect to any of the covenants in this indenture contained, lessee shall, if it elects to exercise said option, give notice thereof in writing to the lessor, which notice shall state that lessee has elected to purchase said property, and the date on which lessee intends to consummate said purchase, which date must be one of the dates set forth in Column No. 1 of the table next following, provided, however, that said notice must be given at least one year but not more than two years in advance of the date fixed in said notice as aforesaid for the consummation of said purchase;"

and

320

WHEREAS, this Council is of the opinion that the acquisition in the near future by the City of the title to the properties now under lease by the City from said Company is economically advisable and in the best interests of the people of the City of San Diego; NOW, THEREFORE,

BE IT RESOLVED by the Council of the City of San Diego, as follows:

That the City of San Diego, as lessee in that certain lease and option referred to in the preamble of this resolution, does hereby elect to exercise the option to purchase the properties now under lease by it, upon the terms and conditions and in the manner set forth in said lease and option; and that pursuant to the requirements of Article XVI of said lease it is hereby declared that the date upon which the City intends to consummate said purchase is the 31st day of December, 1939.

BE IT FURTHER RESOLVED, that the City Manager be, and he is hereby authorized and directed on or before the 31st day of December, 1938, to notify said San Diego Water Supply Company of the City's election to purchase said property as herein declared, and to forward with such notice a certified copy of this resolution. Presented by R.W.FLACK

Approved as to form: D.L.AULT

Passed and adopted by the said Council of the said City of San Diego, California, this 6th day of December, 1938, by the following vote, to-wit: YEAS-Councilmen: Crandall, Wansley, Housh, Fish, Stannard, Siebert and Mayor Benbough NAYS-Councilmen: None ABSENT-Councilmen: None

ATTEST: P.J.BENBOUGH

City Clerk of the City of San Diego, California

Mayor of the City of San Diego, California. J.M.ASHLEY

(SEAL)

By CLARK M. FOOTE, JR Deputy.

I HEREBY CERTIFY that the above and foregoing resolution was passed by the Council of the said City of San Diego, at the time and by the vote, above stated.

(SEAL)

J.M.ASHLEY City Clerk of the City of San Diego, California By CLARK M. FOOTE, JR

Deputy.

RESOLUTION NO. 68595

WHEREAS, the Harbor Commission of the City of San Diego, pursuant to the powers vested in said Commission by Section 54 of the Charter of said City, is about to enter into a lease of certain portions of the tidelands with SAN DIEGO WINTER SPORTS, INC., a California corporation, for a period of ten (10) years beginning on the 6th day of December, 1938, upon the terms and conditions contained in the form of lease, copy of which is hereto attached and made a part of this resolution; NOW, THEREFORE,

BE IT RESOLVED by the Council of the City of San Diego, as follows:

That said lease, copy of which is hereto attached, between the Harbor Commission and San Diego Winter Sports, Inc., be, and the same is hereby in all respects ratified, confirmed and approved.

BE IT FURTHER RESOLVED that the City Clerk be, and he is hereby directed to cause certified copies of this resolution to be attached to the original and duplicate original of said lease.

Approved as to form by: H.B.DANIEL

LEASE

THIS INDENTURE OF LEASE, made and entered into this ______ day of _____, 1938, by and between THE CITY OF SAN DIEGO, a municipal corporation in the County of San Diego, State of California, acting by and through the Harbor Commission of said City, as Lessor, hereinafter sometimes called the City, and SAN DIEGO WINTER SPORTS, INC., a California corporation, hereinafter designated as the Lessee, WITNESSETH:

That the City, lessor as aforesaid, does by these presents demise and let unto the lessee, upon the terms and conditions, and for the purposes and uses hereinafter recited, and the lessee hereby hires and accepts from the City, upon the terms and conditions and for the uses and purposes hereinafter recited, all those lands bordering and extending into the Bay of San Diego, and being a portion of those lands conveyed to the City of San Diego by the State of California under the provisions of that certain Act of the Legislature, entitled, "An Act conveying certain tidelands and lands lying under inland navigable waters situated in the Bay of San Diego to the City of San Diego, in furtherance of navigation and commerce and the fisheries, and providing for the government, management and control thereof," approved on the first day of May, 1911, and as subsequently amended, more particularly described as follows, to-wit:

Beginning at Engineer's Station 45482.06, being a point on the U.S.Bulkhead Line, as said U.S.Bulkhead Line is now established for the Bay of San Diego, distant north 50° 50' west 1115.75 feet from U.S.Bulkhead Station 183; thence north 39° 10' east at right angles to said U.S.Bulkhead Line, a distance of 125 feet to a point; thence north 70° 50' east a distance of 352.48 feet to the true point or place of beginning, said point of beginning being the most northerly corner of that tideland area now under lease to the Campbell Machine Company; thence continuing north 70° 50' east a distance of 504.32 feet to the point of beginning of a tangent curve concave to the south and having a radius of 30 feet; thence east erly along the arc of said curve an arc distance of 29.84 feet to a point of compound curve having a radius of 2654.93 feet, the center of which bears south 37° 50' west; thence south easterly along the arc of said compound curve an arc distance of 216.62 feet; thence south 70° 50' west a distance of 516.61 feet to a point, said point being on the northeasterly boundary line of that tideland area now under lease to the Campbell Machine Company; thence north 50° 50'west along said northeasterly boundary line a distance of 234.99 feet to the true point or place of beginning, containing an area of 104,080 square feet.

The lands hereinabove described being shown on the map or plat attached hereto, marked Exhibit "A", and made a part of this lease.

TO HAVE AND TO HOLD the said premises and each and every part thereof unto the said lessee for the period of ten (10) years beginning on the _____ day of December, 1938, and ending on the _____ day of November, 1948, unless sooner terminated as herein provided, at the following rentals:

A sum of money equal to two per cent (2%) of the total gross receipts resulting from the use of said premises by the said lessee, by its sublessees and concessionaires, payable monthly, and computed upon the preceding month's total gross receipts; provided, nevertheless, that in any event the lessee shall pay monthly, as a minimum guaranteed rental, a sum not less than two cents (2ϕ) per square foot per year for the first two years of said term; and a sum not less than three cents (3ϕ) per square foot per year for the third year of said term; and a sum not less than four cents (4ϕ) per square foot per year for the last two years of the first five-year period of said term; and that for the second five-year period of said term the lessee shall pay monthly a guaranteed minimum rental to be determined by the Harbor Commission, which minimum guaranteed rental shall be not less than four cents (4ϕ) per square foot per year, nor more than six cents (6ϕ) per square foot per year.

It is understood and agreed that no rentals shall become due or payable hereunder by the lessee until the month beginning May 1, 1939, unless the improvements to be erected upon the premises hereby leased shall be ready for occupancy by the lessee prior to said date, in which latter event the rental shall begin as of the date said improvements are ready for occupancy.

In this connection the lessee hereby covenants and agrees that it will at all times during the life of this lease keep true, accurate and complete records of its gross receipts derived by it from the use and occupancy of the leased premises; and will also require all of its subtenants or concessionaires likewise to keep true, accurate and complete records of all of their gross receipts; and that the lessee will each month during the term of this lease carefully check and audit such records, and will not later than the tenth of each month during the life of this lease render a statement to the lessor in such form and detail as may be required by the Harbor Department, or by the Auditor and Comptroller of said City, showing the total gross receipts of the lessee, together with the total gross receipts of each and every subtenant, sublessee or concessionaire, resulting from the use and occupancy of the leased premises, or any portion thereof, during the preceding month, and will accompany the same with a remittance of an amount equal to two per cent (2%) of all said total gross receipts; provided, however, that the lessor shall, through its duly authorized agents and representatives, have the right at all reasonable times to examine and audit said records for the purpose of determining the accuracy thereof and of the monthly statements hereinabove required to be made.

It is agreed and understood that portions of the leased premises may be used by subtenants, and that concessions may be granted by the lessee without further consent of the lessor; but it is further understood and agreed that neither the whole nor any part of this lease shall be assigned so as to relieve the lessee herein mentioned without the consent of the Harbor Commission evidenced by resolution duly adopted; and provided, further, that said lessee shall remain as fully obligated to the lessor as if this consent to sublease or to grant concessions did not exist.

The Council of said City and the Harbor Commission of said City and the people of said City hereby reserve the right and privilege to annul, change or modify this lease if and when the leased property shall be needed for public use, upon the payment to said lessee of reasonable compensation for damages occasioned by said annulment, change or modification. The reasonable compensation herein provided to be paid to the lessee shall be based upon and limited to compensation for the actual value of such buildings, structures and physical improvements placed upon the demised premises by the lessee as are required, authorized or permitted under the terms of this lease, and shall not be held to include compensation to said lessee for any damage to, interference with, or loss of business or franchise occasioned by any such amendment, change or modifications.

In addition to the foregoing provisions, it is hereby agreed by the parties to this lease that the same is granted and accepted upon the further terms and conditions hereinafter provided, to-wit:

(1) That the demised premises shall be used primarily for the purpose of erecting, constructing, conducting and maintaining thereon an ice skating rink, and such other inci-

dental and subsidiary purposes and businesses, including the granting of concessions, ordinarily operated or carried on in connection with the maintenance and operation of skating rinks. The lessee is also authorized to permit, if it shall so desire, the occasional use of said premises for exhibitions, games, dances, entertainments, conventions and public gatherings, but shall not permit any boxing or wrestling matches or exhibitions thereon, without first having secured the written consent of the Harbor Commission so to do.

In this connection lessee hereby covenants and agrees that it will at no time during the life of this lease permit any wine, beer or intoxicating beverages of any character whatsoever to be sold, served or given away upon any part of said leased premises without first having secured the written consent of the Harbor Commission of the City of San Diego so to do; and also such permit or license as may be required by law.

(2) That all plans for buildings, structures and improvements to be erected or placed upon said leased premises shall comply with all the ordinances and regulations of The City of San Diego, and shall be subject to the approval of the Harbor Commission and the Planning Commission of said City.

(3) Prior to the expiration of the term of this lease the lessee may remove, and within thirty (30) days from the termination or cancellation of this lease shall remove, any and all structures and equipment, whether affixed to the soil or not, erected or placed by the lessee upon said premises, at its own cost and expense, but if the same are not so removed they shall become the property of the lessor without cost.
(4) At no time during the life of this lease shall The City of San Diego be re-

(4) At no time during the life of this lease shall The City of San Diego be required to make any improvement on or for the benefit of the said leased lands hereinabove described.

(5) In the event the lessee shall fail to fulfill in any manner the uses and purposes for which the said premises are leased, as above stated, or shall fail or refuse to perform the obligations by it under this lease undertaken, and shall persist in any such failure or refusal for a period of thirty (30) days after receiving notice from the lessor requiring it to comply with the provisions of this lease in any and all respects wherein the

322

lessee may be in default, then and in that event this lease shall terminate, and said lesse shall have no further rights hereunder, and the said lessee shall thereupon forthwith remove from said premises, and shall have no further right or claim thereto, and that the said City shall immediately thereupon, without recourse to the courts, have the right to take possess ion of said premises, and said lessee shall forfeit all rights and claims thereto and there under; and said lessee in accepting this lease, hereby acknowledges the right of said City to take possession of said premises immediately upon the neglect or refusal of said lessee to comply with the terms and conditions hereinbefore mentioned.

(6) That the lessee, upon the payment of the first installment of rent, as herein provided, and the execution of this lease, shall be placed in possession, and upon the faith-ful and timely performing and observing of all the covénants and conditions herein contained the lessee may peaceably hold and enjoy the said premises during the said term without any interruption by the lessor, subject to the terms of this lease.

(7) Reference is hereby made to all laws as now existing, and as hereafter amended or enacted, applicable to the leasing of tidelands by the City of San Diego, and by such reference all restrictions or conditions imposed or reservations made thereby are made a part of this lease with like effect as though the same were expressly set forth herein.

It is further understood and agreed that at the expiration of the term of this lease, if the lessee shall have faithfully performed all the terms, conditions and obligations of this lease, it shall be entitled to an extension of said term for an additional period of ten (10) years, upon the same terms and conditions as are herein contained. If the lessee shall desire and intend to avail itself of the right herein reserved to such extended term, it shall notify the City in writing thereof at least ninety (90) days prior to the expiration of the ten-year term of this lease. The failure of the lessee so to do shall relieve the City from any obligation to make such extension.

IN WITNESS WHEREOF, a majority of the members of the Harbor Commission of the City of San Diego have hereunto subscribed their names as and for the act of said City, and the said Corporation, lessee as aforesaid, has caused this instrument to be executed, and its corporate name and seal to be hereunto affixed by its proper officers, the day and year first hereinabove written.

This instrument is executed in duplicate, THE CITY OF SAN DIEGO both of which shall be deemed originals.

> Members of the Harbor Commission of The City of San Diego.

Ву _____

ATTEST: P.J.BENBOUGH Mayor of the City of San Diego, California

J.M.ASHLEY

SAN DIEGO WINTER SPORTS, INC. Lessee Ву ____

ATTEST:

I hereby approve the form of the foregoing Lease this _____ day of December, 1938. CTTY ATTORNEY.

By _____Assistant City Agtorney. Passed and adopted by the said Council of the said City of San Diego, California, this 6th day of December, 1938, by the following vote, to-wit: YEAS-Councilmen: Crandall, Wansley, Housh, Fish, Stannard, Siebert and Mayor Benbough NAYS-Councilmen: None ABSENT-Councilmen: None

(SEAL)

City Clerk of the City of San Diego, California By CLARK M. FOOTE, JR Deputy. I HEREBY CERTIFY that the above and foregoing resolution was passed by the Council of the said City of San Diego, at the time and by the vote, above stated. J.M.ASHLEY City Clerk of the City of San Diego, California (SEAL) By CLARK M. FOOTE, JR

Deputy.

RESOLUTION NO. 68596

BE IT RESOLVED by the Council of the City of San Diego, as follows: That the deed of Jean S. Stewart and E.F.Stewart, executed in favor of the City of San Diego, bearing date November 28, 1938, conveying to said City an easement and right of way for sewer purposes through, along and across Lot 1, Block 2, North Highland Park, according to Map No. 1073 filed in the office of the County Recorder of San Diego County, California, August 5, 1907, be, and the same is hereby accepted on the conditionsntherein expressed;

And the City Clerk of said City is hereby authorized and directed to file the

said deed of record in the office of the County Recorder of San Diego County, California, together with a certified copy of this resolution.

RESOLUTION NO. 68597

BE IT RESOLVED by the Council of the City of San Diego, as follows:

That the deed of Reuben Snyder and Alice C. Snyder, executed in favor of the City of San Diego, bearing date November 28, 1938, conveying to said City an easement and right of way for sewer purposes through, along and across the south 2 feet of the west 65 feet of Lot 48, Block 175 of University Heights, according to Amended Map thereof made by G.A.d'Heme-court in Book 8, page 36 et seq. of Lis Pendens, in the office of the County Recorder of San Diego County California be and the some is barat Diego County, California, be, and the same is hereby accepted on the conditions therein expressed;

And the City Clerk of said City is hereby authorized and directed to file the said deed of record in the office of the County Recorder of San Diego County, California, together with a certified copy of this resolution.

RESOLUTION NO. 68598

BE IT RESOLVED by the Council of the City of San Diego, as follows: That the deed of Anna J. Watson, executed in favor of the City of San Diego, bearing date December 2, 1938, conveying to said City an easement and right of way for sewer pur poses through, along and across the south 4 feet of Lot 6, in Block 38 of Eastern Addition, excepting therefrom the east 48 feet, according to Map thereof No. 295, filed in the Office of the County Recorder of San Diego County, California, be, and the same is hereby accepted on the conditions therein expressed;

And the City Clerk of said City is hereby authorized and directed to file the said deed of record in the office of the County Recorder of San Diego County, California, together with a certified copy of this resolution.

RELATING TO PROPOSED ASSESSMENT FOR IMPROVEMENTS IN

THE ALLEY IN BLOCK H, ALTADENA.

BE IT RESOLVED by the Council of the City of San Diego, California, that it contemplates the passage of a resolution of intention to make certain improvements for which an assessment will be levied, and that it is hereby determined as follows:

1. That the proposed improvement consists of the grading and paving of the ALLEY IN BLOCK H, ALTADENA, between the north line of Redwood Street and the westerly line of Mc-Kinley Street, in the City of San Diego, California.

2. That the boundary of the proposed district of lands to be assessed to pay the costs and expenses of said contemplated improvement is shown upon that certain plat on file in the office of the City Clerk of said City under Document No. 311086. Reference is hereby made to said plat for a particular description of such district.

3. That said proposed improvement and said proposed assessment is to be done and made under the provisions of that certain act of the legislature of California commonly known and designated as the "Improvement Act of 1911" (Statutes of 1911, p. 730), and amendments thereto.

4. That, after considering the preliminary report of the City Engineer thereon and having determined the above matters, the initial view of this Council is that the said contemplated improvement is one in which the probable assessments will not exceed the limit ations set up by the "Special Assessment, Investigation, Limitation and Majority Protest Act of 1931."

BE IT FURTHER RESOLVED, that the City Clerk of said City of San Diego be, and he is hereby authorized and directed to mail, prepaid, post cards, each with an addressed reply post card attached thereto, with the return postage thereon guaranteed, giving notice of said contemplated action, by addressing and mailing said cards to each person to whom land in the proposed assessment district is assessed on the last equalized County Assessment Roll, at his address as shown upon such roll, and to any person, whether owner in fee or having a lien upon, or legal or equitable interest in any land within said proposed district, who has filed his name and address and the designation of the land in which he is interested with the said City Clerk. Said return post card as sent out shall be addressed to the City Clerk of San Diego; said Clerk shall file his affidavit of mailing such notices and must in clude therein a list of the names and addresses to whom such notices were sent, all in manner and form as provided by law.

Passed and adopted by the said Council of the said City of San Diego, California, this 6th day of December, 1938, by the following vote, to-wit: YEAS-Councilmen: Crandall, Wansley, Housh, Fish, Stannard, Siebert and Mayor Benbough NAYS-Councilmen: None ABSENT-Councilmen: None

| | | ATTEST: P.J.BENBOUGH |
|--------|--------|---|
| , | •. | Mayor of the City of San Diego, California |
| | | J.M.ASHLEY |
| (SEAL) | . 5 | City Clerk of the City of San Diego, California |
| | | By CLARK M. FOOTE, JR |
| | | Deputy. |

I HEREBY CERTIFY that the above and foregoing resolution was passed by the Council of the said City of San Diego, at the time and by the vote, above stated. J.M.ASHLEY

(SEAL)

clockl

City Clerk of the City of San Diego, California By CLARK M. FOOTE, JR

Deputy.

RESOLUTION NO. 68600

BE IT RESOLVED by the Council of the City of San Diego, as follows: That permission be, and it is hereby granted to the San Diego Clock Company, by T.J.Lillis, to operate a clock with chimes at 3019 El Cajon Boulevard, for a period of two years from the date of this resolution. This is a renewal of an existing permit, and it is understood that there will be no change in the manner of operation or sound volume of this

RESOLUTION NO. 68601

BE IT RESOLVED by the Council of the City of San Diego, as follows: That permission and free inspection is hereby granted to the North Park Business Club, by 0.H.Stevenson, 3230 Bancroft Street, for Christmas Decorations and electrical installation in the North Park Section. This permission includes special lighting and the use of garlands, etc., on poles and wires on University Avenue and on 30th Street; using open type wiring on the condition that it is installed and maintained in a safe operating condition, subject to approval of the electrical inspector.

323

RESOLUTION NO. 68602

BE IT RESOLVED by the Council of the City of San Diego, as follows:

That permission be, and it is hereby granted to Daniel A. Deacon, 851 - 7th Avenue, to use the Deaconveyor Trailer Camp 2-way fitting, connected directly to the 4" soil line, as illustrated in Document No. 311148.

This installation is to be made at the States Auto Court, 4224 Taylor Street.

RESOLUTION NO. 68603

BE IT RESOLVED by the Council of the City of San Diego, as follows: That, providing a setback line of fifteen feet is maintained along Lowell Street, permission is hereby granted to H.W.Holcomb and Fred O'Farrell to erect two dwellings on Lots 11 and 12, Block 100, Roseville, in Zone R-1, the dwellings to face on Willow Street, instead of on Lowell Street as originally subdivided.

That a variance to the restrictions of Ordinance No. 31, New Series, of the ordinances of the City of San Diego, California, be and it is hereby granted, in so far as said restrictions relate to the property mentioned above.

RESOLUTION NO. 68604

BE IT RESOLVED by the Council of the City of San Diego, as follows:

That, providing the exterior design of the buildings be approved by the Planning Commission; and also providing that ten feet be added to the width of Detroit Avenue through the property; permission is hereby granted to Capital Incomes Corporation, by Arthur Shepard, 5873 El Cajon Boulevard, to construct six residences on Lot C, Encanto, in Zone R-1; each dwelling to be on a plot of ground approximately an acre in size.

That a variance to the restrictions of Ordinance No. 116, New Series, of the Ordinances of the City of San Diego, California is hereby granted, in so far as said restrictions relate to the property mentioned above.

RESOLUTION NO. 68605

BE IT RESOLVED by the Council of the City of San Diego, as follows: . That, providing the setback lines are maintained on the streets involved, per-mission is hereby granted to Griffith Company, 807 California Theatre Building, to erect and operate two dwellings in Zone R-1 on Lots 20, 21 and 22, Block 1, Roseville Heights. That a variance to the restrictions of Ordinance No. 32, New Series, of the Ordinances of the City of San Diego, California, is hereby granted, in so far as said restrictions relate to the property mentioned above.

RESOLUTION NO. 68606

BE IT RESOLVED by the Council of the City of San Diego, as follows: That, providing the setback lines are maintained on the streets involved, per-mission is hereby granted to Griffith Company, 807 California Theatre Building, to erect and operate two dwellings in Zone R-1, on Lots 1, 2, 3 and 4, Block 2, Roseville Heights. That a variance to the restrictions of Ordinance No. 32, New Series, of the Ordinances of the City of San Diego, California, be and it is hereby granted, in so far as said restrictions relate to the property mentioned above.

RESOLUTION NO. 68607

BE IT RESOLVED by the Council of the City of San Diego, as follows: That, providing the setback lines are maintained on the streets involved, per-mission is hereby granted to Griffith Company, 807 California Theatre Building, to erect and operate two dwellings in Zone R-1 on Lots 37, 38, 39 and 40, Block 2, Roseville Heights. That a variance to the restrictions of Ordinance No. 32, New Series, of the Ordinances of the City of San Diego, California, be, and it is hereby granted, in so far as said restrictions relate to the property mentioned above.

RESOLUTION NO. 68608

BE IT RESOLVED by the Council of the City of San Diego, as follows: That, providing the setback lines are maintained on the streets involved, permission is hereby granted to Griffith Company, 807 California Theatre Building, to erect and operate two dwellings in Zone R-1 on Lots 18, 19 and 20, Block 10, Roseville Heights. That a variance to the restrictions of Ordinance No. 32, New Series, of the Ordinances of the City of San Diego, California, be and it is hereby granted, in so far as said restrictions relate to the property mentioned above.

RESOLUTION NO. 68609

BE IT RESOLVED by the Council of the City of San Diego, as follows: That, providing the setback lines are maintained on the streets involved, permission is hereby granted to Griffith Company, 807 California Theatre Building, to erect and operate two dwellings in Zone R-1 on Lots 21 to 26, inclusive, Block 10, Roseville Heights.

That a variance to the restrictions of Ordinance, No. 32, New Series, of the Ordinances of the City of San Diego, California, be and it is hereby granted, in so far as said restrictions relate to the property mentioned above.

RESOLUTION NO. 68610

BE IT RESOLVED by the Council of the City of San Diegol; as follows: That the City Attorney is hereby authorized and directed to draft an ordinance re-zoning portions of Redland Gardens Extension and Redland Tract. as recommended by the City Planning Commission under Document No. 311200.

RESOLUTION NO. 68611

BE IT RESOLVED by the Council of the City of San Diego, as follows: That an extension of time, from December 19th, 1938 to January 31st, 1939, is hereby granted to the Southeastern California Conference of Seventh-day Adventists, by H.M.S. Richards, to maintain a large tent for Bible lectures and gospel meetings on the southeast corner of Meade Avenue and Texas Street.

324

RESOLUTION NO. 68612

BE IT RESOLVED by the Council of the City of San Diego, as follows:

That the City Auditor and the City Treasurer are hereby authorized and directed to permit the redemption, by the Investment Securities Company, as owner of the real estate involved, the lighting certificates listed below;

> SAN DIEGO LIGHTING DISTRICT NO. 1, Sold November 2nd, 1934. Certificate No. 4356 - Lot 1, BLOCK 52, Sherman's Add. <u>\$ 10.95</u> Certificate No. 4357 - Lot 2, Block 52, Sherman's Add. <u>\$ 10.95</u> Total \$ 21.90 Certificate No. 4356 - Lot 1, Block 52, Sherman's Add. \$ 10.95

> > RESOLUTION NO. 68613

BE IT RESOLVED by the Council of the City of San Diego, as follows:

WHEREAS, the port of San Diego, by virtue of intrinsic advantages, extensive National naval and military establishments, and the rich agricultural region dependent upon its services, is becoming an increasingly important factor in the wealth and trade of California; and,

WHEREAS, San Diego is recognized as a major National tourist attraction; and, WHEREAS, highways are the principal thoroughfares for harbor traffic and for the transportation of United States forces, equipment, and supplies, and are the means of access to San Diego's scenic area; and,

WHEREAS, it is vital to the well-being of San Diego County and of Imperial County that at least one member of the California Highway Commission be a person more than ordinar ily conversant with the problems which arise in the particular district surrounding San Diego; and,

WHEREAS, San Diego County is not represented on the Commission; therefore,

BE IT RESOLVED that the Council of the City of San Diego earnestly urges the Honorable Culbert L. Olson, Governor-elect of California, to appoint a resident of San Diego <u>County to the California_Highway_Commission.</u>

RESOLUTION NO. 68614

BE IT RESOLVED by the Council of the City of San Diego, as follows: That the bills submitted by the San Diego Convention and Tourist Bureau, in the sum of \$991.07 and being for the period from November 7th to December 5th, 1938, be and they are hereby approved for payment, as recommended by the City Manager under Document No. 311193; and

BE IT FURTHER RESOLVED that a requisition be and it is hereby authorized to be drawn on the Advertising and Publicity Fund of the City of San Diego for said amount.

RESOLUTION NO. 68615

RESOLUTION STRIKING OFF, SELLING, AWARDING AND GRANTING TO SAN DIEGO ELECTRIC RAILWAY COMPANY, A CORPORATION, AS THE HIGHEST CASH BIDDER THEREFOR, ITS SUCCESSORS AND ASSIGNS, A FRANCHISE AND AUTHORITY TO OPERATE AUTOMOBILE BUSSES, STAGES AND/OR OTHER SELF-PROPELLED VEHICLES FOR THE TRANSPORTATION OF PASSENGERS FOR HIRE ALONG AND UPON CERTAIN STREETS IN THE CITY OF SAN DIEGO, FOR A PERIOD COMMENCING ON THE EFFECTIVE DATE OF THE ORDINANCE OF FINAL GRANT AND ENDING ON THE 10TH DAY OF NOVEMBER, 1973.

WHEREAS, San Diego Electric Railway Company, a corporation organized and existing under the laws of the State of California, on the 23rd day of September, 1938, filed with the Council of the City of San Diego a certain written application for a franchise and auth ority to operate, for a period commencing on the effective date of the ordinance granting said franchise, and ending on the 10th day of November, 1973, automobile busses, stages and or other self-propelled vehicles for the transportation of passengers for hire along and up on certain streets in the City of San Diego, upon certain terms and conditions fully set forth in said application, reference to which said application so on file is hereby express ly made; and

WHEREAS, the City Council of said City of San Diego, by its certain Resolution No. 68467, which was duly and regularly passed and adopted by said Council on the 9th day of November, 1938, resolved, determined and proposed to grant such franchise upon said proposed terms and conditions, and resolved that the fact of said application, together with a statement that it was proposed to grant the same, be advertised in the form and manner prescribed by law, and that the City Clerk of said City of San Diego so advertise said facts; and

WHEREAS, said notice has been so published and advertised in the form and manner and in full compliance with the terms and provisions prescribed in said Resolution, and otherwise prescribed by law, and particularly in accordance with the terms and provisions of the Charter of said City of San Diego and of that certain Act of the Legislature of the State of California entitled "An Act Providing for the Sale of Street Railroad and Other Franchises in Counties and Municipalities, and Providing Conditions for the Granting of Such Franchises by Legislative or Other Governing Bodies, and Repealing Conflicting Acts," approved March 22, 1905, as amended, and the full publication of said notice was completed not less than twenty (20) nor more than thirty (30) days before any further action was taken thereon; and

WHEREAS, on Tuesday, the 6th day of December, 1938, at the hour of 10:00 o'clock A.M., of that day (being the hour and day named in said notice up to which sealed bids for said franchise and authority would be received), all sealed bids were publicly opened by said City Council, and the only sealed bid received was the bid of San Diego Electric Railway Company, a corporation, applicant as aforesaid, said bid being in all respects in the form and manner required by law, and being accompanied by the certified check of said bidder for the full amount of its said bid, to-wit, One Hundred Thirty-five Dollars (\$135.00), and said bid not having been raised by any person, and there being no other sealed bid or any oral bid and said applicant being the highest, best and only cash bidder for said franchise and authority and being responsible, and all provisions and requirements of law with respect to the granting of such franchise to said applicant having been fully complied with and all acts and things essential to the due, proper and legal authorization of said final grant of franchise and authority having been done by said City of San Diego and the Council of said City and by said applicant, grantee, and in due and proper time, form and manner, and the Manager of said City of San Diego having recommended the granting of said franchise;

NOW, THEREFORE, in consideration of the premises, BE IT RESOLVED: That said applicant, San Diego Electric Railway Company, a corpor ation, is the highest, best and only bidder for said franchise; and

BE IT FURTHER RESOLVED: That said franchise be, and it hereby is, struck off, sold and awarded to said San Diego Electric Railway Company; and

BE IT FURTHER RESOLVED: That said franchise be awarded by proper ordinance of final grant to said applicant, San Diego Electric Railway Company, upon the filing by said applicant of a bond in the sum of One Thousand Dollars (\$1,000.00), as set forth in said notice and advertisement, and upon the approval of such bond by the City Council of the City of San Diego.

Approved as to form by: D.L.AULT

Passed and adopted by the said Council of the said City of San Diego, California, this 6th day of December, 1938, by the following vote, to-wit: YEAS-Councilmen: Crandall, Wansley, Housh, Fish, Stannard, Siebert and Mayor Benbough NAYS-Councilmen: None ABSENT-Councilmen: None ATTEST: P.J.BENBOUGH Mayor of the City of San Diego, California J.M.ASHLEY (SEAL) City Clerk of the City of San Diego, California By CLARK M. FOOTE, JR Deputy. I HEREBY CERTIFY that the above and foregoing resolution was passed by the Council of the said City of San Diego, at the time and by the vote, above stated. J.M.ASHLEY City Clerk of the City of San Diego, California (SEAL) By CLARK M. FOOTE, JR Deputy. RESOLUTION NO. 68616 A RESOLUTION DETERMINING AND DECLARING THAT THE PUBLIC .INTEREST AND. CONVENIENCE AND NECESSITY OF THE CITY OF SAN DIEGO, CALIFORNIA, AND THE INHABITANTS THEREOF RE-QUIRE THE ACQUISITION OF A SITE FOR THE PURPOSE OF LOCATING AND MAINTAINING THEREON POLICE HEADQUARTERS, A CITY JAIL AND A CITY POLICE COURT, ON PORTIONS OF LOTS 1, 2 AND 38, BLOCK 18, NEW SAN DIEGO, ACCORDING TO THE MAP THEREOF MADE BY A.B.GRAY AND T.D.JOHNS IN

THE YEAR 1850, BEING MAP NO. 456, ON FILE IN THE OFFICE OF THE COUNTY RECORDER OF SAN DIEGO COUNTY, CALIFORNIA; AND THAT THE PUBLIC INTEREST AND CONVENIENCE AND NECESS-ITY DEMAND THE ACQUISITION OF A SITE FOR THE PURPOSE OF LOCATING AND MAINTAINING POLICE HEADQUARTERS, A CITY JATL AND CITY POLICE COURT ON SAID LANDS, AND DECLARING THE INTENTION OF THE CITY OF SAN DIEGO TO ACQUIRE SAID LANDS UNDER EMINENT DOMAIN PROCEEDINGS, AND DIRECTING THE CITY A TTORNEY OF THE CITY OF SAN DIEGO TO COMMENCE AN ACTION IN THE SUPERIOR COURT OF THE STATE OF CALIFOR-NIA, IN AND FOR THE COUNTY OF SAN DIEGO, FOR THE PURPOSE OF CONDEMNING AND ACQUIRING SAID LAND FOR SAID PURPOSE.

BE IT RESOLVED by the Council of the City of San Diego, as follows: Section 1. That the public interest, convenience and necessity of the City of

San Diego, State of California, and the inhabitants thereof, require the construction of Police Headquarters, a City Jail and City Police Court on the site as determined by the provisions of Ordinance No. 1024 (New Series), passed and adopted by the Council of the City of San Diego, California, on the 24th day of November, 1936, describing the boundaries of said area; reference to which is hereby made for further particulars.

Section 2. That the public interest, convenience and necessity of said The City of San Diego, and the inhabitants thereof, demand the acquisition and taking of additional lands for said purposes, lying between the southerly line of Market Street, the westerly line of Kettner Boulevard, the southerly prolongation of the easterly line of Pacific Highway, and the mean high tide line of the Bay of San Diego, as said mean high tide line was established by that certain Superior Court Action No. 35473, which said~lands are more particularly hereinafter described.

Section 3. Said lands are described as follows, to-wit:

PARCEL 1. That portion of Lot 1, Block 18, New San Diego, according to the map thereof made by A.B.Gray and T.D. Johns in the year 1850, being Map No. 456, on file in the office of the County Recorder of San Diego County, California, bounded and described as follows:

Beginning at the northeasterly corner of said Lot 1; thence southerly along the easterly line of said Lot 1 to the southeasterly corner thereof; thence westerly along the southerly line of said Lot 1 to an intersection with the mean high tide line of the Bay of San Diego, as said mean high tide line was established by that certain Superior Court Action No. 35473; thence northwesterly along said mean high tide line to an intersection with the westerly line of said Lot 1; thence northerly along the westerly line of said Lot 1 to the northwesterly corner thereof; thence easterly along the northerly line of said Lot 1 to the point of beginning.

PARCEL 2. That portion of Lot 2, Block 18, New San Diego, according to the map thereof made by A.B.Gray and T.D.Johns in the year 1850, being Map No. 456, on file in the Office of the County Recorder of San Diego County, California, bounded and described as follows:

Beginning at the northeasterly corner of said Lot 2; thence southerly along the easterly line of said Lot 2 to an intersection with the mean high tide line of the Bay of San Diego, as said mean high tide line was established by that certain Superior Court Action No. 35473; thence northwesterly along said mean high tide line to an intersection with the northerly line of said Lot 2; thence easterly along the northerly line of said Lot 2 to the point of beginning.

PARCEL 3. That portion of Lot 38, Block 18, New San Diego, according to the Map thereof made by A.B.Gray and T.D.Johns in the year 1850, being Map No. 456, on file in the Office of the County Recorder of San Diego County, California, bounded and described as follows:

Beginning at the northeasterly corner of said Lot 38; thence southerly along the easterly line of said Lot 38 a distance of 36.00 feet to a point; thence northwesterly in a direct line to a point on the westerly line of said Lot 38 distant thereon 18.00 feet southerly from the northwesterly corner of said Lot 38; thence northerly along the westerly line of said Lot 38 to the northwesterly corner thereof; thence easterly along the northerly line of said Lot 38 to the point of beginning.

Section 4. That the taking and acquiring by said The City of San Diego of said lands hereinbefore described, and any and all improvements thereon, is deemed necessary for the purpose hereinbefore set out by the City of San Diego and the inhabitants thereof for municipal purposes. That such use is a public use, and that for such public use it is necessary that said The City of San Diego condemn and acquire the said lands and properties hereinbefore described.

Section 5. That the City Attorney of said The City of San Diego be, and he is hereby authorized and directed to commence an action in the Superior Court of the State of California, in and for the County of San Diego, in the name and on behalf of said The City of San Diego, against all owners and claimants of the above described lands, for the purpose of condemning and acquiring said lands and properties for the use of said City, as aforesaid. Presented by: R.W.FLACK Approved as to form by: JAMES J. BRECKENRIDGE Passed and adopted by the said Council of the said City of San Diego, California, this 6th day of December, 1938, by the following vote, to-wit: YEAS-Councilmen: Crandall, Wansley, Housh, Fish, Stannard and Siebert NAYS-Mayor Benbough ABSENT-Councilmen: None ATTEST: P.J.BENBOUGH Mayor of the City of San Diego, California. J.M.ASHLEY City Clerk of the City of San Diego, California (SEAL) By CLARK M. FOOTE, JR Deputy I HEREBY CHRTIFY that the above and foregoing resolution was passed by the Council of the said City of San Diego, at the time and by the vote, above stated. J.M.ASHLEY City Clerk of the City of San Diego, California (SEAL) By CLARK M. FOOTE, JR Deputy. I HEREBY CERTIFY that the above and foregoing is a full, true and correct copy of Resolutions Nos. 68589 to 68616 inclusive of the Resolutions of the City of San Diego, California, as passed and adopted by the Council of said City on the 6th day of December, 1938. J.M.ASHLEY City Clerk of the City of San Diego, California. Helen m. Well By Deputy.

326

R E S O L U T I O N NO. 68617

CONFIRMING THE CITY ENGINEER'S ASSESSMENT NO. 1673

FOR WORK UPON THE ALLEY IN BLOCK 8, CITY HEIGHTS

ANNEX NO. 2, IN THE CITY OF SAN DIEGO, CALIFORNIA, UNDER RESOLUTION OF INTENTION NO. 67855.

Notice of the time and place fixed for the hearing of appeals in the matter of Assessment No. 1673, made by the City Engineer of said City to cover the cost and expenses of the work done upon The Alley in Block 8, City Heights Annex No. 2, in said City, under Resolution of Intention No. 67855, adopted by the Council on the 12th day of July, 1938, having been duly given and made in the manner required by law, and the legal time for filing such appeals and the time fixed for hearing thereon having passed and elapsed, and no appeals in the matter of said assessment having been filed, and the Council being satisfied with the correctness of said assessment; NOW THEREFORE, BE IT RESOLVED by the Council of the City of San Diego, that the said Assessment

BE IT RESOLVED by the Council of the City of San Diego, that the said Assessment No. 1673 of the said City Engineer made to cover the cost and expenses of the work done upon the Alley in Block 8, City Heights Annex No. 2, within the limits as described in said Resolution of Intention No. 67855, be, and the same is hereby approved and confirmed, and the City Engineer is hereby authorized to attach his warrant thereto and record the same in the manner and form required by law. Said warrant shall bear date of this order.

R E S O L U T I O N NO. 68618 CONFIRMING THE CITY ENGINEER'S ASSESSMENT NO. 1672 FOR WORK UPON THE ALLEY IN BLOCK A, STERLINGWORTH IN THE CITY OF SAN DIEGO, CALIFORNIA, UNDER RESOLUTION OF IN-TENTION NO. 67894.

Notice of the time and place fixed for the hearing of appeals in the matter of Assessment No. 1672, made by the City Engineer of said City to cover the cost and expenses of the work done upon The Alley in Block A, Sterlingworth in said City; under Resolution of Intention No. 67894, adopted by the Council on the 19th day of July, 1938, having been duly given and made in the manner required by law, and the legal time for filing such appeals and the time fixed for hearing thereon having passed and elapsed, and no appeals in the matter of said assessment having been filed, and the Council being satisfied with the correctness of said assessment; NOW, THEREFORE,

BE IT RESOLVED by the Council of the City of San Diego, that the said Assessment No. 1672 of the said City Engineer made to cover the cost and expenses of the work done upon the Alley in Block A, Sterlingworth, within the limits as described in said Resolution of Intention No. 67894, be, and the same is hereby approved and confirmed, and the City Engineer is hereby authorized to attach his warrant thereto and record the same in the manner and form required by law. Said warrant shall bear date of this order.

$R \in S O \cong L U T I O N NO. 68619$

BE IT RESOLVED by the Council of the City of San Diego, as follows: Whereas, the City Council has determined that the party to be given for the children in the Stadium on December 18th, 1938, is for the purpose of advertising and publicising the City of San Diego as a residential and tourist City,

Therefore, the Council hereby authorizes the expenditure of \$100.00 from the Advertising and Publicity Fund, to be used in connection with this event.

RESOLUTION OF AWARD NO. 68620 LA JOLLA LIGHTING DISTRICT NO. 1.

RESOLVED that the Council of the City of San Diego, California, having in open session on the 6th day of December, 1938, opened, examined and publicly declared all sealed proposals or bids offered for doing the following work, to-wit:

The furnishing of electric current for the lighting of the ornamental street lights located on the following streets, in the City of San Diego, California, to-wit: LA JOLLA BOULEVARD, between the westerly production of the southerly line of

Genter Street and the southeasterly line of Prospect Street;

· PROSPECT STREET, between La Jolla Boulevard and Cave Street;

PROSPECT PLACE, between Cave Street and Blue Bird Lane;

GIRARD AVENUE, between Silverado Street and Prospect Street;

HERSCHEL AVENUE, between Silverado Street and Prospect Street; and

WALL STREET, between Girard Avenue and Ivanhoe Avenue.

Such furnishing of electric current shall be for the period of one year from and including January 1, 1939, to-wit, to and including December 31, 1939.

All of said work shall be done strictly in accordance with the plans and specifications contained in the report of the City Engineer of said City, being document entitled, "Engineer's Report and Assessment for La Jolla Lighting District No. 1," filed October 3, 1938 in the office of the City Clerk of said City. Said Council hereby rejects all of said proposals or bids, except the next herein mentioned, and hereby awards the contract for said work to the lowest responsible bidder, to-wit: To: SAN DIEGO CONSOLIDATED GAS & ELECTRIC COMPANY, at the prices specified in its bid for said work, on file in the office of the Clerk of said City of San Diego, to-wit: TWO THOUSAND TWO HUNDRED FIFTEEN AND 20/100 DOLLARS (\$2,215.20).

And said Council does hereby require and fix the sum of FIVE HUNDRED FIFTY-FOUR DOLLARS (\$554.00) as the penal sum of the undertaking to be given for the faithful performance of the contract for the doing of said work.

The Clerk of said City of San Diego is hereby directed to serve written notice upon the said SAN DIEGO CONSOLIDATED GAS & ELECTRIC COMPANY, the bidder depositing the said lowest responsible bid, that the contract has been awarded to said bidder, for the doing of said work.

AND BE IT FURTHER RESOLVED, that a majority of the members of the Council of said City of San Diego be, and they are, authorized and directed to enter into said contract with said SAN DIEGO CONSOLIDATED GAS & ELECTRIC COMPANY on behalf of said City of San Diego.

Passed and adopted by the said Council of the said City of San Diego, California, this 13th day of December, 1938, by the following vote, to-wit: YEAS-Councilmen: Crandall, Wansley, Housh, Fish, Stannard, Siebert and Mayor Benbough NAYS-Councilmen: None

ABSENT-Councilmen: None

(SEAL)

ATTEST: P.J.BENBOUGH

Mayor of the City of San Diego, California.

J.M.ASHLEY

City Clerk of the City of San Diego, California

By CLARK M. FOOTE, JR

Deputy.

328

I HEREBY CERTIFY that the above and foregoing resolution was passed by the Council of the said City of San Diego, at the time and by the vote, above stated.

(SEAL)

J.M.ASHLEY City Clerk of the City of San Diego, California By CLARK M. FOOTE, JR

Deputy.

R E S O L U T I O N NO. 68621 DIRECTING NOTICE OF FILING OF ASSESSMENT AND OF THE TIME AND PLACE OF HEARING THEREOF.

RESOLVED, by the Council of the City of San Diego, California: That the City Clerk of said City be and he is hereby authorized

That the City Clerk of said City be, and he is hereby, authorized and directed to give notice of the filing by the City Engineer of said City of his assessment No. 1674, made to cover the costs and expenses of the work done upon SORIA DRIVE in said City, under Resolution of Intention No. 67896, adopted July 19th, 1938, by said Council and also of the time and the place, to be therein fixed by said Clerk, when all persons interested in said work or assessment will be heard by said Council, by posting, mailing and publishing such notice in manner and form required by law, requiring all persons interested therein and feeling aggrieved thereby, to file in writing their appeals therefrom, prior to the day fixed for said hearing. Such notice shall be published twice in the San Diego Sun, a newspaper published and circulated daily in said City and hereby designated for that purpose. The first publication of such notice shall be not less than fifteen (15) days before the time fixed for such hearing.

> R E S O L U T I O N NO. 68622 DIRECTING NOTICE OF FILING OF ASSESSMENT AND OF THE TIME AND PLACE OF HEARING THEREOF.

RESOLVED, by the Council of the City of San Diego, California:

That the City Clerk of said City be, and he is hereby, authorized and directed to give notice of the filing by the City Engineer of said City of his assessment No. 1675, made to cover the costs and expenses of the work done upon DWIGHT STREET, in said City, under Resolution of Intention No. 68042, adopted August 16th, 1938, by said Council and also of the time and the place, to be therein fixed by said Clerk, when all persons interested in said work or assessment will be heard by said Council, by posting, mailing and publishing such notice in manner and form required by law, requiring all persons interested therein and feeling aggrieved thereby, to file in writing their appeals therefrom, prior to the day fixed for said hearing. Such notice shall be published twice in the SAN DIEGO SUN, a newspaper published and circulated daily in said City and hereby designated for that purpose. The first publication of such notice shall be not less than fifteen (15) days before the time fixed for such hearing.

RĖSOLUTION NO. 68623

RESOLUTION DETERMINING THAT THE PROPOSED ASSESSMENT FOR THE IMPROVEMENT OF THE ALLEY IN BLOCK "B", STERLINGWORTH, IN THE CITY OF SAN DIEGO, WILL NOT EXCEED THE LIMITATIONS OF THE SPECIAL ASSESSMENT INVESTIGATION, LIMITATION AND MAJORITY PROTEST ACT OF 1931 AND AMENDMENTS THERETO.

WHEREAS, The City Engineer of the City of San Diego, California, did on the 17th day of October, 1938, file with the Clerk of the Council of said City a written report on the proposed improvement of the ALLEY IN BLOCK "B", STERLINGWORTH, within the limits and as particularly described in Resolution No. 67394, adopted by the Council of said City April 5, 1938, in conformity with the provisions of the Special Assessment Investigation, Limitation and Majority Protest Act of 1931 and amendments thereto; and

WHEREAS, all investigations and reports provided for by said Act in connection with the said proposed improvement have been completed; NOW, THEREFORE,

BE IT RESOLVED by the Council of the City of San Diego, as follows:

That the proposed assessment for the improvement of the ALLEY IN BLOCK "B", STER-LINGWORTH, within the limits and as particularly described in said Resolution No. 67394, will not exceed the limitations of the Special Assessment Investigation, Limitation and Majority Protest Act of 1931 and amendments thereto. BE IT FURTHER RESOLVED that the City Engineer is hereby authorized and directed

BE IT FURTHER RESOLVED that the City Engineer is hereby authorized and directed to prepare the necessary plans and specifications for the grading and paving of said Alley in Block "B", Sterlingworth, within the above described limits.

in Block "B", Sterlingworth, within the above described limits. Passed and adopted by the said Council of the said City of San Diego, California, this 13th day of December, 1938, by the following vote, to-wit: YEAS-Councilmen: Crandall, Wansley, Housh, Fish, Stannard, Siebert and Mayor Benbough

NAYS-Councilmen: None ABSENT-Councilmen: None ATTEST: P.J.BENBOUGH Mayor of the City of San Diego, California J.M.ASHLEY (SEAL) City Clerk of the City of San Diego, California By CLARK M.FOOTE, JR Deputy. I HEREBY CERTIFY that that the above and foregoing resolution was passed by the Council of the said City of San Diego, at the time and by the vote, above stated. J.M.ASHLEY (SEAL) City Clerk of the City of San Diego, California By CLARK M. FOOTE, JR Deputy. RESOLUTION NO. 68624 RELATING TO PROPOSED ASSESSMENT FOR IMPROVEMENTS IN THE ALLEY IN BLOCK 9, WILSHIRE PLACE. BE IT RESOLVED by the Council of the City of San Diego, California, that it contemplates the passage of a resolution of intention to make certain improvements for which an assessment will be levied, and that it is hereby determined as follows: 1. That the proposed improvement consists of the grading, paving and otherwise improving of the ALLEY IN BLOCK 9, WILSHIRE PLACE, between the south line of Monroe Avenue and the easterly production of the south line of Lot 12, said Block 9, in the City of San Diego, California. 2. That the boundary of the proposed district of lands to be assessed to pay the costs and expenses of said contemplated improvement is shown upon that certain plat on file in the office of the City Clerk of said City under Document No. 311182. Reference is here-

by made to said plat for a particular description of such district.

3. That said proposed improvement and said proposed assessment is to be done and made under the provisions of that certain act of the Legislature of California commonly known and designated as the "Improvement Act of 1911" (Statutes of 1911, p. 730), and amendments thereto.

4. That, after considering the preliminary report of the City Engineer thereon and having determined the above matters, the initial view of this Council is that the said contemplated improvement is one in which the probable assessments will not exceed the limitations set up by the "Special Assessment, Investigation, Limitation and Majority Protest Act of 1931."

BE IT FURTHER RESOLVED, that the City Clerk of said City of San Diego be, and he is hereby authorized and directed to mail, prepaid, post cards, each with an addressed reply post card attached thereto, with the return postage thereon guaranteed, giving notice of said contemplated action, by addressing and mailing said cards to each person to whom land in the proposed assessment district is assessed on the last equalized County Assessment Roll, at his address as shown upon such roll, and to any person, whether owner in fee or having a lien upon, or legal or equitable interest in any land within said proposed district, who has filed his name and address and the designation of the land in which he is interested with the said City Clerk. Said return post card as sent out shall be addressed to the City Clerk of San Diego; said Clerk shall file his affidavit of mailing such notices and must include therein a list of the names and addressed to whom such notices were sent, all in manner and form as provided by law.

Passed and adopted by the said Council of the said City of San Diego, California, this 13th day of December, 1938, by the following vote, to-wit: YEAS-Councilmen: Crandall, Wansley, Housh, Fish, Stannard, Siebert and Mayor Benbough NAYS-Councilmen: None ABSENT-Councilmen: None

ATTEST: P.J.BENBOUGH Mayor of the City of San Diego, California J.M.ASHLEY City Clerk of the City of San Diego, California

By CLARK M. FOOTE, JR

(SEAL)

Deputy. I HEREBY CERTIFY that the above and foregoing resolution was passed by the Council of the said City of San Diego, at the time and by the vote, above stated. J.M.ASHLEY

(SEAL)

City Clerk of the City of San Diego, California By CLARK M. FOOTE, JR

Deputy.

329

RESOLUTION OF INTENTION NO. 68625

RESOLUTION OF INTENTION TO DISCONTINUE THE USE OF LAND FOR PARK PURPOSES, AND TO CALL A SPECIAL ELECTION TO

SUBMIT TO THE QUALIFIED ELECTORS THE QUESTION OF THE

DISCONTINUANCE OF THE USE OF SUCH LAND AS A PUBLIC PARK.

WHEREAS, the City of San Diego is the owner in fee of Pueblo Lots 1326, 1330 and 1333 of the Pueblo Lands of the City of San Diego, which property has heretofore been set aside and placed in use by the City of San Diego as a public park; and

WHEREAS, the public interest and convenience now require the discontinuance of the use of a portion of said land as a public park; and

WHEREAS, in the furtherance of the public interest and convenience, it is desired to abandon portions of said property as a public park and to devote the said portions to other needed public uses; and

WHEREAS, the discontinuance and abandonment of the use of such portions of said park lands as a park will not cause the reversion of any such lands to any private ownership and will not cause the forfeiture of the ownership thereof in fee by The City of San Diego; and

WHEREAS, such portions of the park lands to be abandoned as a park were not acquired in any proceeding wherein a local assessment based on benefits was levied to provide funds for the acquisition thereof, nor were the same acquired for park purposes by the expenditure of any moneys derived from the sale of bonds authorized for park purposes; NOW, THEREFORE,

BE IT RESOLVED by the Council of the City of San Diego, as follows:

That the public interest and convenience of said City require the discontinuance of the use as a public park of those portions of the lands owned by said City; known as "Torrey Pines Park," more particularly described as follows:

PARCEL NÓ. 1: All that portion of Torrey Pines Park in Pueblo Lot 1326 of the Pueblo Lands of San Diego, according to the map thereof made by James Pascoe, being Miscellaneous Map No. 36, on file in the Office of the County Recorder of San Diego County, California, bounded and described as follows:

. Beginning at the northeast corner of Pueblo Lot 1326; thence southerly along the ine of Pueblo Lot 1326 a distance of 331.08 feet to a point; thence south 69° 11' 20" west, 2100.72 feet to a point; thence north 10° 00' 40" west to an intersection with the north line of Pueblo Lot 1326; thence easterly along the north line of Pueblo Lot 1326 to the point or place of beginning. PARCEL NO. 2: All that portion of Torrey Pines Park in Pueblo Lot 1330 of the Pueblo Lands of San Diego, according to the Map thereof made by James Pascoe, being Miscellaneous Map No. 36, on file in the Office of the County Recorder of San Diego County, California, bounded and described as follows: Beginning at a point on the north line of Pueblo Lot 1330 distant 50.00 feet east from the northwest corner of Pueblo Lot 1330; thence south 0° 22' 50" west 223.10 feet to a point; thence south 10° 00' 40" east to an intersection with the south line of Pueblo Lot 1330; thence easterly along the south line of Pueblo Lot 1330 to the southeast corner of said Lot; thence northerly along the east line of Pueblo Lot 1330 to the northeast corner of said Lot; thence westerly along the north line of Pueblo Lot 1330 to the point or place of beginning. PARCEL NO.3: All that portion of Torrey Pines Park in Pueblo Lot 1333 of the Pueblo Lands of San Diego, according to the map thereof made by James Pascoe, being Miscellaneous Map No. 36, on file in the Office of the County Recorder of San Diego County, California, bounded and described as follows: Beginning at a point on the northerly line of said Pueblo Lot 1333, distant 897.33 feet westerly from the northeast corner of said Pueblo Lot 1333, said point being also the point of intersection of the northerly line of said Pueblo Lot 1333 with the easterly boundary line of that portion of said Torrey Pines Park in said Pueblo Lot lying westerly of Paci fic Highway (formerly known as Torrey Pines Road); thence south 35° 11' 17" east along the easterly boundary line of said portion of Torrey Pines Park, a distance of 297.78 feet to the true point of beginning; thence south 21° 10' 42" east a distance of 510.81 feet to a point; thence north 79° 58' 43" east a distance of 80.00 feet to a point in said easterly boundary line of said portion of Torrey Pines Park; thence northwesterly along said easterly boundary line of said portion of Torrey Pines Park to the true point of beginning. PARCEL NO. 4: All that portion of Torrey Pines Park in Pueblo Lot 1333 of the Pueblo Lands of San Diego, according to the map thereof made by James Pascoe, being Miscellaneous Map No. 36, on file in the Office of the County Recorder of San Diego County, California, lying between the northeasterly line of Pacific Highway (formerly known as Torrey Pines Road) and the following described line:

Beginning at the northeasterly corner of said Pueblo Lot 1333; thence southerly along the easterly line of said Pueblo Lot 1333 a distance of 273.63 feet to the southeasterly line of Torrey Pines Park; thence southwesterly along the southeasterly line of Torrey Pines Park, said line making an angle of 138° 03' 46" with the easterly line of said Pueblo Lot 1333, a distance of 419.98 feet to the true point of beginning; thence northwesterly in a direct line a distance of 710.45 feet to a point on the northerly line of said Pueblo Lot 1333 distant thereon 682.57 feet westerly from the northeasterly corner of said Pueblo Lot 1333.

That the public interest and convenience of said City require that the portions of Torrey Pines Park above described be used for other public purposes, to-wit: Parcels No. 1 and No. 2, hereinabove described, to be used by the United States Government for agricultural and horticultural experimental purposes, and for public road purposes; Parcels No. 3 and No. 4, hereinabove described, for public road purposes; and that it is proposed by the Council of the City of San Diego, upon the discontinuance of the use of said real property as a public park, to permit Parcels No. 1 and No. 2, hereinabove described, to be used by the United States of America for agricultural and horticultural experimental purposes, and for public road purposes, and to permit Parcels No. 3 and 4, hereinabove described, to be used for public road purposes.

That the Council of the City of San Diego intends to call a special election to submit to the qualified electors of The City of San Diego the question of the discontinuance of the use of the portions of said Torrey Pines Park hereinabove described as a public park.

BE IT FURTHER RESOLVED that the Council of the City of San Diego does hereby fix a time and place for hearing, considering and deciding upon any written protests that may be filed by persons particularly interested in the proposed discontinuance of the use of said lands for park purposes; and it is therefore hereby resolved that said public hearing shall take place in the Council Chamber in the City Hall of the City of San Diego on the 17th day of January, 1939, at ten o'clock A.M.

BE IT FURTHER RESOLVED, that the Clerk of the City of San Diego shall cause this resolution to be published twice in The San Diego Sun, the City official newspaper, said publication to be made and completed on or before the 28th day of December, 1938.

BE IT FURTHER RESOLVED, that the Director of Public Works of the City of San Diego be, and he is hereby authorized and directed to cause notices of the adoption of this resolution to be prepared and conspicuously posted along the exterior boundaries of the area here in described proposed to be discontinued and abandoned as a public park. Said notices so posted shall be headed "Notice of Proposed Discontinuance of Public Park Lands," in letters not less than one inch in height, and shall in legible characters state the fact and date of the adoption of this resolution, and shall contain a description of the land proposed to be discontinued and abandoned as a public park and the name by which such public park is commonly known, and the disposition which it is proposed to make of such park lands. Such notice shall also contain a statement of the date, hour and place when and where any and all persons having any objection to the proposed abandonment and discontinuance may appear before the Council and show cause why the use of the land therein described for park purposes should not be discontinued, in accordance with this resolution. Such notices shall be posted along the exterior boundaries of the land herein and hereby proposed to be discontinued as a public park at not more than three hundred (300) feet in distance apart, and there shall not be less than three (3) such notices in all. Such posting shall be completed on or before the 28th day of December, 1938.

Approved as to form by: H.B.DANIEL

Passed and adopted by the said Council of the said City of San Diego, California, this 13th day of December, 1938, by the following wote, to-wit: YEAS-Councilmen: Crandall, Wansley, Housh, Fish, Stannard, Siebert and Mayor Benbough NAYS-Councilmen: None ABSENT-Councilmen: None

> ATTEST: P.J.BENBOUGH Mayor of the City of San Diego, California J.M.ASHLEY City Clerk of the City of San Diego, California By CLARK M. FOOTE, JR

(SEAL)

330

Deputy.

I HEREBY CERTIFY that the above and foregoing resolution was passed by the Council of the said City of San Diego, at the time and by the vote, above stated. J.M.ASHLEY

(SEAL)

City Clerk of the City of San Diego, California By CLARK M. FOOTE, JR

Deputy.

RESOLUTION NO. 68626

BE IT RESOLVED by the Council of the City of San Diego, as follows:

That the deed of L.D.Lewis and Margaret Lewis, executed in favor of the City of San Diego, bearing date November 22, 1938, conveying to said City an easement and right of way for street purposes through, along and across portions of Lot 12, Rancho Mission of Sar Diego, according to the Partition Map thereof filed in the office of the County Clerk of th County of San Diego, California, be, and the same is hereby accepted on the conditions therein expressed; and the lands therein described as PARCEL 1 are hereby set aside and dedicated to the public use as and for a public street and the same are hereby named 69TH STREET; and the lands therein described as PARCEL 2 are hereby set aside and dedicated to the public use as and for a public street and the same are hereby named MADRONE AVENUE;

And the City Clerk of said City is hereby authorized and directed to file the said deed of record in the office of the County Recorder of San Diego County, California, together with a certified copy of this resolution.

RESOLUTION NO. 68627

BE IT RESOLVED by the Council of the City of San Diego, as follows: That the subordination agreement executed by the Union Trust Company of San Diego, bearing date December 2, 1938, wherein said Union Trust Company of San Diego subordinates all its right, title and interest under a certain deed of trust executed by L.D.Lewis and Margaret Lewis dated April 5, 1938, recorded April 13, 1938 in Book 768, at page 111 of Official Records of the Office of the County Recorder of San Diego County, California, to the right of way and easement for street purposes heretofore conveyed to the City of San Diego through, along and across a portion of Lot 12, Rancho Mission of San Diego, according to the Partition Map thereof filed in the office of the County Clerk of said County, be, and the same is hereby accepted on the conditions therein expressed;

And the City Clerk of said City is hereby authorized and directed to file said subordination agreement of record in the office of the County Recorder of San Diego County, California, together with a certified copy of this resolution.

RESOLUTION NO. 68628

BE IT RESOLVED by the Council of the City of San Diego, as follows:

That the deed of the First National Trust and Savings Bank of San Diego, bearing date December 2, 1938, conveying to said City an easement and right of way for sewer purposes through, along and across the west 4 feet of Lots 3 to 6, inclusive, in Block 3 of North Florence Heights Addition, according to Map thereof No. 634, filed in the office of the County Recorder of San Diego County, California, June 9, 1890, be, and the same is here by accepted on the conditions therein expressed;

And the City Clerk of said City is hereby authorized and directed to file the said deed of record in the office of the County Recorder of San Diego County, California. together with a certified copy of this Resolution.

RESOLUTION NO. 68629

BE IT RESOLVED by the Council of the City of San Diego, as follows: That the deed of Cecil W. Neff and Thelma G. J. Neff, executed in favor of The City of San Diego, bearing date November 29, 1938, conveying to said City an easement and right of way for sewer purposes through, along and across a strip of land 4 feet wide in Pueblo Lot 174 of the Pueblo Lands of San Diego, in the City of San Diego, County of San Diego, State of California, be, and the same is hereby accepted on the conditions therein expressed;

And the City Clerk of said City is hereby authorized and directed to file the said deed of record in the office of the County Recorder of San Diego County, California, together with a certified copy of this resolution.

R E S O L U T I O N NO. 68630

BE IT RESOLVED by the Council of the City of San Diego, as follows:

That the deed of Thomas E. Anderson and Mildred O. Anderson, executed in favor of The City of San Diego, bearing date December 6, 1938, conveying to said City the northeast quarter of the northeast quarter of Section 20, Township 14 South, Range 1 East, S.B.M., be and the same is hereby accepted on the conditions therein expressed;

And the City Clerk of said City is hereby authorized and directed to file the said deed of record in the office of the County Recorder of San Diego County, California, together with a certified copy of this resolution.

RESOLUTION NO. 68631

BE IT RESOLVED by the Council of the City of San Diego, as follows:

That any liability under the bond of James A. Reilly executed by the said James A. Reilly and the Maryland Casualty Company to the City of San Diego, dated November 14, 1938, for any acts of said James A. Reilly in the performance of his duty as General Clerk, on and after December 8, 1938, be considered as not covered by the terms of said bond; and that from and after said date of December 8, 1938, said Maryland Casualty Company as surety, be released from future liability for any act committed by the said James A. Reilly subsequ# ent to said date.

Approved as to form by: J.H.McKINNEY.

(SEAL)

(SEAL)

RESOLUTION NO. 68632 WHEREAS, by Resolution No. 68208, 'passed and adopted by the City Council September 13, 1938, the City Attorney was authorized to arrange with such attorney or attorneys as he might select to participate on behalf of the City of San Diego in the mandamus proceedings pending in the District Court of Appeal, being the case of Lawrence Burdick et al. v. City of San Diego et al., to force the submission at a referendum election of Resolution No. 67868, directing the advertising for bids for the construction of police headquarters; and

WHEREAS, there was subsequently instituted an action in the Superior Court of San Diego County, entitled, "William E. Harper, plaintiff, v. City of San Diego, et al, defendants," No. 94222, seeking an injunction against the construction of police headquarters, etc., upon the official site designated therefor at the foot of Market Street; and

WHEREAS, it was the intention and desire of the Council that such attorney or attorneys as might be selected by the City Attorney to participate with him in the mandamus proceeding in the District Court of Appeal should also aid the City in defending the said injunction action in the Superior Court; NOW, THEREFORE,

33

BE IT RESOLVED by the Council of the City of San Diego, as follows:

That the action of the City Attorney in arranging with Albert Lee, Esq. and Richmond Jackson, Esg., to participate on behalf of the defendants in said mandamus proceeding and said injunction proceeding, be, and the same is hereby ratified, confirmed and approved.

BE IT FURTHER RESOLVED, that since no definite sum of money was agreed upon between the City Attorney and said associated counsel for their services in said litigation, a reasonable amount of compensation for services rendered by said attorneys in said litigation should be awarded to them, the amount thereof to be hereafter agreed upon. Approved as to form by: D.L.AULT

Passed and adopted by the said Council of the said City of San Diego, California, this 13th day of December, 1938, by the following vote, to-wit: YEAS-Councilmen: Crandall, Wansley, Housh, Fish, Stannard and Siebert NAYS-Mayor Benbough ABSENT-Councilmen: None

ATTEST: P.J.BENBOUGH Mayor of the City of San Diego, California J.M.ASHLEY City Clerk of the City of San Diego, California By CLARK M. FOOTE, JR Deputy. I HEREBY CERTIFY that the above and foregoing resolution was passed by the Council of the said City of San Diego, at the time and by the vote, above stated. J.M.ASHLEY City Clerk of the City of San Diego, California

> By CLARK M. FOOTE, JR Deputy.

332

RESOLUTION NO. 68633

BE IT RESOLVED by the Council of the City of San Diego, as follows: That the deed of Margaret A. Starr, executed in favor of the City of San Diego, bearing date December 9, 1938, conveying to said City an easement and right of way sewer, water and gas pipeline purposes through, along and across the west 4 feet of the east 88 feet of Lot 19, in Block 63 of the Resubdivision of Blocks 39 and 56, Normal Heights, as per map thereof No. 1048 filed in the office of the County Recorder of San Diego County, California, be, and the same is hereby accepted on the conditions therein expressed;

And the City Clerk of said City is hereby authorized and directed to file the said deed of record in the office of the County Recorder of San Diego County, California, together with a certified copy of this resolution.

RESOLUTION NO. 68634

BE IT RESOLVED by the Council of the City of San Diego, as follows: That permission be, and it is hereby granted to Harry Radin, 410 Market Street, to hold an auction sale on December 21st, 1938, one day only, at 125 East Market Street; also at 1810 Belt Street; to dispose of property of the Shockey Boiler Works; now bankrupt.

RESOLUTION NO. 68635

BE IT RESOLVED by the Council of the City of San Diego, as follows: That, provided the electrical wires are located 18 feet above the streets and that all electrical equipment is installed by a licensed Electrical Contractor in a safe approved manner, subject to inspection and approval by the City Electrical Inspector; permission is hereby granted to the Euclid Center Chamber of Commerce, by Frank R. Stanley, 4088 Estrella Avenue, to decorate both sides of University Avenue, from Menlo Avenue to the alley east of Euclid Avenue; using Christmas trees and electric lights; said decorations to remain in place through the holiday season.

RESOLUTION NO. 68636

BE IT RESOLVED by the Council of the City of San Diego, as follows:

That the request of Siebrand Bros. Circus, c/o H. Siebrand, 2695 Main Street, for permission to install temporary wiring on a lot adjoining No. 2104 Main Street, maintaining same for a period of three months from the date of this resolution, is hereby granted; providing that all wiring is installed by a licensed electrical contractor and that all wiring complies with the State Electrical Safety Orders, and that all electrical devices and equipment is effectively grounded and approved by the City Electrical Inspector.

The request of Siebrand Bros. Circus for maintaining house trailers and temporary structures near 2104 Main Street is referred to the City Planning Commission for appropriate action.

RESOLUTION NO. 68637

BE IT RESOLVED by the Council of the City of San Diego, as follows: That Document No. 311299, a petition from the Southeastern Chamber of Commerce re questing the City to decorate Logan Avenue in the vicinity of 26th Streets with flags, is hereby referred to the City Manager with power to act.

RESOLUTION NO. 68638

BE IT RESOLVED by the Council of the City of San Diego, as follows:

That the request of the Loma Portal Civic Club, by Florence V. Gustafson, 3230 Curtis Street, for an experienced playground director at the Loma Portal School for the six months beginning January 1, 1939, is hereby referred to the City Manager with authorization to comply with this request; with the approval of the Playground Director.

RESOLUTION NO. 68639 ...

BE IT RESOLVED by the Council of the City of San Diego, as follows: That Mayor P.J.Benbough and City Manager R.W.Flack are hereby authorized to arrange for the entertainment of Governor "Happy" Chandler of Kentucky, upon his arrival in San Diego.

RESOLUTION NO. 68640

BE IT RESOLVED by the Council of the City of San Diego, as follows: That the City Attorney is hereby requested to prepare a resolution authorizing the expenditure of funds for stepping stones at the Civic Center Administration Building.

RESOLUTION NO. 68641

BE IT RESOLVED by the Council of the City of San Diego, as follows:

That the matter of oiling Harbor Drive, adjacent to the Civic Center grounds, is hereby referred to the City Manager.

RESOLUTION NO. 68642

BE IT RESOLVED by the Council of the City of San Diego, as follows:

That the matter of requesting the United States Navy to move its oil-burning boats from the vicinity of the Civic Center Administration Building is hereby referred to the City Manager.

RESOLUTION NO. 68643

BE IT RESOLVED by the Council of the City of San Diego, as follows:

That the City Attorney is hereby authorized to draft a resolution terminating the services of H.E.Moore on the Civic Center Administration Building as of December 31st, 1938; and arranging for payment for services rendered.

I HEREBY CERTIFY that the above and foregoing is a full, true and correct copy of Resolutions Nos. 68617 to 68643 inclusive of the Resolutions of the City of San Diego, California, as passed and adopted by the Council of said City on the 13th day of December, 1938.

> J.M.ASHLEY City Clerk of the City of *San Diego*, California.

Helen m. Willia ____Deputy._

RESOLUTION NO. 68644

BE IT RESOLVED by the Council of the City of San Diego, as follows: That the protest of Ward Harris, filed in the office of the City Clerk, November 25th, 1938, under Document No. 311041, against the paving and otherwise improving of the Alley in Block 148, University Heights, under Resolution of Intention No. 68519, be and the said protest, and all other protests, is hereby overruled and denied.

RESOLUTION NO. 68645

BE IT RESOLVED by the Council of the City of San Diego, as follows: That protests against the proposed paving of the Alley in Block 38, Normal Heights, contained in Documents No. 310,351, 310600, 310601, et al, are hereby sustained.

RESOLUTION OF AWARD NO. 68646

EIGHTH AVENUE LIGHTING DISTRICT NO.1.

RESOLVED, that the Council of the City of San Diego, California, having in open session on the 13th day of December, 1938, opened, examined and publicly declared all sealed proposals or bids offered for doing the following work, to-wit:

The furnishing of electric current for the lighting of the ornamental street lights located on EIGHTH AVENUE, between the northerly line of Pennsylvania Avenue produced easterly and a line parallel to and distant 125 feet north of the north line of Brookes Ave nue; and on PENNSYLVANIA AVENUE, between the west line of Eighth Avenue and the east line of the Alley in Block 7, Crittenden's Addition, produced south, in the City of San Diego, California..

Such furnishing of electric current shall be for the period of one year, from and including January 1, 1939, to-wit, to and including December 31, 1939. All of said work shall be done strictly in accordance with the plans and specifi-

cations contained in the report of the City Engineer of said City, being document entitled, "Engineer's Report and Assessment for Eighth Avenue Lighting District No. 1," filed October 10, 1938 in the office of the City Clerk of said City.

Said Council hereby rejects all of said proposals or bids, except the next herein mentioned, and hereby awards the contract for said work to the lowest responsible bidder, to-wit: To: SAN DIEGO CONSOLIDATED GAS & ELECTRIC COMPANY, at the prices specified in its bid for said work, on file in the office of the Clerk of said City of San Diego, to-wit: FIFTY AND 40/100 DOLLARS (\$50.40).

And said Council does hereby require and fix the sum of THIRTEEN DOLLARS (\$13.00) as the penal sum of the undertaking to be given for the faithful performance of the contract for the doing of said work.

The Clerk of said City of San Diego is hereby directed to serve written notice upon the said SAN DIEGO CONSOLIDATED GAS & ELECTRIC COMPANY, the bidder depositing the said lowest responsible bid, that the contract has been awarded to said bidder, for the doing of said work.

AND BE IT FURTHER RESOLVED, that a majority of the members of the Council of said City of San Diego be, and they are, authorized and directed to enter into said contract with said SAN DIEGO CONSOLIDATED GAS & ELECTRIC COMPANY on behalf of said City of San Diego.

Passed and adopted by the said Council of the said City of San Diego, California, this 20th day of December, 1938, by the following vote, to-wit: YEAS-Councilmen: Crandall, Wansley, Housh, Fish, Stannard, Siebert and Mayor Benbough NAYS-Councilmen: None ABSENT-Councilmen: None

> ATTEST: P.J.BENBOUGH Mayor of the City of San Diego, California .. J.M.ASHLEY City Clerk of the City of San Diego, California By Clark M. Foote, Jr. Deputy. I HEREBY CERTIFY that the above and foregoing resolution was passed by the Coun-

cil of the said City of San Diego, at the time and by the vote, above stated. J.M.ASHLEY

(SEAL)

(SEAL)

City Clerk of the City of San Diego, California By CLARK M. FOOTE, JR

Deputy.

RESOLUTION OF AWARD NO. 68647

SEVENTH AVENUE LIGHTING DISTRICT NO.1.

RESOLVED that the Council of the City of San Diego, California, having in open session on the 13th day of December, 1938, opened, examined and publicly declared all sealed proposals or bids offered for doing the following work, to-wit:

The furnishing of electric current for the lighting of the ornamental street

lights located on SEVENTH AVENUE, between the north line of Upas Street and a line parallel to and distant 680 feet north of the north line of Upas Street, in the City of San Diego, California.

Such furnishing of electric current shall be for a period of one year from and including January 1, 1939, to-wit, to and including December 31, 1939. All of said work shall be done strictly in accordance with the plans and specifi-

cations contained in the report of the City Engineer of said City, being document entitled, "Engineer's Report and Assessment for Seventh Avenue Lighting District No. 1", filed October 10, 1938, in the office of the City Clerk of said City.

Said Council hereby rejects all of said proposals or bids, except the next herein mentioned, and hereby awards the contract for saidwork to the lowest responsible bidder, towit: To: SAN DIEGO CONSOLIDATED GAS & ELECTRIC COMPANY, at the prices specified in its bid for said work, on file in the office of the Clerk of said City of San Diego, to-wit: FORTY-FIVE DOLLARS (\$45.00).

And said Council does hereby require and fix the sum of TWELVE DOLLARS (\$12.00) as the penal sum of the undertaking to be given for the faithful performance of the contract for the doing of said work.

The Clerk of said City of San Diego is hereby directed to serve written notice upon the said SAN DIEGO CONSOLIDATED GAS & ELECTRIC COMPANY, the bidder depositing the said lowest responsible bid, that the contract has been awarded to said bidder, for the doing of said work.

AND BE IT FURTHER RESOLVED that a majority of the members of the Council of said City of San Diego be, and they are, authorized and directed to enter into said contract with said SAN DIEGO CONSOLIDATED GAS & ELECTRIC COMPANY on behalf of said City of San Diego.

Passed and adopted by the said Council of the said City of San Diego, California, this 20th day of December, 1938, by the following vote, to-wit: YEAS-Councilmen: Crandall, Wansley, Housh, Fish, Stannard, Siebert and Mayor Benbough NAYS-Councilmen: None ABSENT-Councilmen: None ATTEST: P.J.BENBOUGH Mayor of the City of San Diego, California J.M.ASHLEY (SEAL) City Clerk of the City of San Diego, California By CLARK M. FOOTE, JR Deputy. I HEREBY CERTIFY that the above and foregoing resolution was passed by the Council of the said City of San Diego, at the time and by the vote, above stated. J.M.ASHLEY (SEAL) City Clerk of the City of San Diego, California. By CLARK M. FOOTE, JR. Deputy. RESOLUTION NO. 68648 APPROVING ENGINEER'S REPORT AND FIXING TIME AND PLACE FOR HEARING THEREON. ALLEY IN BLOCK 1, NORTH HIGHLAND PARK. WHEREAS, the City Engineer of the City of San Diego, California, having made and filed on the 14th day of December, 1938, with the Clerk of the Council of said City of San Diego, a report in writing, on the proposed improvement of the ALLEY IN BLOCK 1, NORTH HIGH LAND PARK, between the northeasterly line of Boundary Street and the southerly prolongation of the east line of Lot 20, said Block 1, in the City of San Diego, California, in conformit with the provisions of the Special Assessment, Investigation, Limitation and Majority Protest Act of 1931; and WHEREAS, this Council has duly considered said report; NOW, THEREFORE, BE IT RESOLVED by the Council of the City of San Diego, as follows: That said report of the City Engineer be, and the same is hereby approved by this Council. BE IT FURTHER RESOLVED that Tuesday, the 24th day of January, 1939, at 10:00 o'clock in the fore noon of said day and the Council Chamber of the City Hall, in said City of San Diego, be, and the same hereby are appointed as the time and place for hearing on said report; that it be, and it is hereby ordered that such hearing shall be held before the Council of said City; and that the City Clerk of saidCity be, and he is hereby authorized and directed to mail notice, with postage thereon prepaid, to each person to whom land in the proposed assessment district is assessed on the last equalized assessment County assess ment roll, at his address as shown on said roll, and to any person, whether owner in fee or having a lien upon or legal or equitable interest in any land within the proposed district, who has filed his name and address and a designation of the lands in which he is interested with said Clerk; said notice to be mailed at least thirty (30) days prior to the date of said hearing. Passed and adopted by the said Council of the said City of San Diego, California, this 20th day of December, 1938, by the following vote, to-wit: YEAS-Councilmen: Crandall, Wansley, Housh, Fish, Stannard, Siebert and Mayor Benbough NAYS-Councilmen: None ABSENT-Councilmen: None ATTEST: P.J.BENBOUGH Mayor of the City of San Diego, California. J.M.ASHLEY (SEAL) City Clerk of the City of San Diego, California By CLARK M. FOOTE, JR Deputy. I HEREBY CERTIFY that the above and foregoing resolution was passed by the Council of the said City of San Diego, at the time and by the vote, above stated. J.M.ASHLEY (SEAL) City Clerk of the City of San Diego, California By CLARK M. FOOTE, JR Deputy. RESOLUTION NO. 68649 ALLEY IN BLOCK "B", STERLINGWORTH. WHEREAS, the Council of the City of San Diego proposes to adopt a resolution of intention under the Improvement Act of 1911, Stat. 1911, p. 730, and amendments thereto, for

334

the grading and paving of the ALLEY IN BLOCK "B", STERLINGWORTH, between the north line of El Cajon Boulevard and the south line of Meade Avenue, in the City of San Diego, California

and

WHEREAS, the Council of the City of San Diego, pursuant to the authority vested in them by the provisions of the Improvement Act of 1911 and amendments thereto, will invite sealed proposals or bids for doing all of the work hereinbefore described, within said above described limits; NOW, THEREFORE,

BE IT RESOLVED by the Council of the City of San Diego, as follows:

That in connection with said work and in accordance with the provisions of Art. XII of the Charter of the City of San Diego, this Council does hereby ascertain and declare that the prevailing rate of per diem wages paid by private employers in the City of San Diego for the same quality of service for a day of eight (8) hours for each craft, laborer, type of workman or mechanic needed to execute said work is as follows:

| | | Per 8 hour day | Per hour |
|---|-------------------------------|----------------|----------|
| | Asphalt raker | \$ 5.00 | \$ 0.625 |
| | Asphalt spreader | 5.00 | 0.625 |
| | Auto mechanic | 6.00 | 0.75 |
| | Backfill machine operator | 6.00 | 0.75 |
| | Blacksmith | 6.00 | 0.75 |
| | Blademan | 6.00 | 0.75 |
| | Bricklayer | 12.00 | 1.50 |
| | Bricklayer tender | 7.00 | 0.875 |
| | Bulldozer operator | 6.00 | 0.75 |
| | Bulldozer operator over 50 HP | 10.00 | 1.25 |
| | Carpenter | 8.00 | · 1.00 |
| | Caulker | 6.00 | 0.75 |
| | Cement finisher | 10.00 | 1.25 |
| | Clerk | 6.00 | 0.75 |
| | Compressor operator | 10.00 | 1.25 |
| | Concrete mixerman | 10.00 | 1.25 |
| 1 | 1 | | |

335

| | • | | |
|--|------------------------------|-------------------------------|--|
| Concrete spreader | \$ 5.00 | \$ 0.625 | |
| Concrete tamper | 5.00 | 0.625 | |
| Crane operator | 9.00 | 1.125 | |
| Driller | 7.00 | 0.875 | |
| Drill sharpener | 6.00 | 0.75 | |
| Electrician | 10.00 | 1.25 | |
| Engineer, hoisting | 10.00 | 1.25 | |
| Engineer, asphalt plant | 10.00 | · 1.25 | |
| Finish machine operator | 6.00 | 0.•75 | |
| Form setter | 6.00 | 0.75 | |
| Jackhammer man | . 7.00 | 0.875 | |
| Kettleman, asphalt or lead | 6.00 | 0.75 | |
| Laborer, Common | 5.00 | 0.625 | |
| Materialman | 6.00 | 0.75 | |
| Pipelayer | 6.00 | 0.75 | |
| Plumber | 10.00 | 1.25 | |
| Powderman | 6.00 | 0.75 | |
| Pumpman | 6.00 | 0.75 | |
| Reinforcing steel worker | 9.00 | 1.125 | |
| Road grader operator | 6.00 | 0.75 | |
| Roller operator | 10.00 | 1.25 | |
| Shovel operator, 1 yard and over | 10.00 | | |
| Shovel operator, less than 1 yard | 8.00 | 1.25 1.00 | |
| Shovel fireman and watchman | 7.00 | 0.875 | |
| Shovel oiler | | | |
| | 6.00 | 0.75 | |
| Teamster | ,5.00 | 0.625 | |
| Tractor operator, over 50 HP | 10.00 | 1.25 | |
| Tractor operator, 50 HP and under | 6.00 | 0.75 | |
| Timekeeper | 6.00 | 0.75 | |
| Trenching machine operator | 10.00 | 1.25 | |
| Truck driver, 15,500 lbs and under | 5.44 | 0.68 | |
| Track driver, over 15,500 lbs | 6.00 | 0.75 | |
| Watchman | • 5.00 | 0.625 | |
| Welder | 11.00 | 1.375 | |
| Skilled labor not above listed | 8 . 00 [.] | 1.00 | |
| Legal holidays, including | | | |
| and other overtime when permitted by | | | |
| | prevailing rates of per die | | |
| time and legal holidays, is based, u | | | |
| hours. In the event that laborers, | workmen and mechanics are e | mployed less than eight hours | |
| per day, or other basis specified, t | he per diem wages shall be | deemed to be that fraction of | |
| the foregoing rates that the number | of hours of employment bear | s to eight hours, or other | |
| basis specified. | | | |
| Passed and adopted by the | said Council of the said Ci | ty of San Diego, California. | |
| this 20th day of December, 1938, by | the following vote, to-wit: | | |
| YEAS-Councilmen: Crandall, Wansley, | Housh, Fish, Stannard, Sieb | ert and Mayor Benbough | |
| NAYS-Councilmen: None | | • | |
| ABSENT-Councilmen: None | • • | · · · | |
| | ATTEST: 2 | P.J.BENBOUGH | |
| | | fSan Diego, California. | |
| | J.M.ASHL | | |
| (SEAL) | | of San Diego, California | |
| | | M. FOOTE, JR | |
| | | Deputy. | |
| I HEREBY CERTIFY that the | above and foregoing resolut. | ion was passed by the Coun- | |
| cil of the said City of San Diego, a | t the time and by the vote. | above stated. | |
| | J.M.ASHL | | |
| (SEAL) | | of San Diego, California | |
| | | M. FOOTE, JR | |
| | Dy CLARK | Deputy. | |
| | | Deputy. | |
| | | | |
| BES | OLUTION NO. 68650 | | |
| | | Iministration Building on the | |
| | | | |
| Civic Center H.E. Moore has been employed jointly by The City of San Diego and the County of San Diego as Chief Inspector and Supervisor of Construction, and Superintendent of Landscap- | | | |
| ing of the grounds adjacent thereto; | | · Suberincendenc of Fauascab- | |
| | | ne landscaping of the grounds | |
| thereof will be substantially comple | ted during the month of Door | amber and the corriging of | |
| the said Moore will not be required | after December 31, 1938. NOI | THEREFORE | |
| | | | |

the said Moore will not be required after December 31, 1930; NOW, THEREFORE, BE IT RESOLVED by the Council of the City of San Diego, as follows:

That the services of H.E.Moore, as Chief Inspector and Supervisor of Construction of the Joint Administration Building on the Civic Center, and Superintendent of Landscaping of the grounds thereof, shall terminate on the 31st day of December, 1938. BE IT FURTHER RESOLVED that there be and is hereby conveyed to the said H.E.Moore the appreciation of the City Council and of the Board of Supervisors of the conscientious, able and efficient manner in which he has at all times discharged the duties and responsibilities of his said employment. BE IT FURTHER RESOLVED, that this resolution shall be null and void and of no force and effect unless and until the Board of Supervisors of the County of San Diego shall have passed and adopted a resolution identical in substance and effect. Approved as to form by: H.B.DANIEL Passed and adopted by the said Council of the said City of San Diego, California, this 20th day of December, 1938, by the following vote, to-wit: YEAS-Councilmen: Crandall, Wansley, Housh, Fish, Stannard, Siebert and Mayor Benbough NAYS-Councilmen: None ABSENT-Councilmen: None ATTEST: P.J.BENBOUGH Mayor of the City of San Diego, California J.M.ASHLEY (SEAL) City Clerk of the City of San Diego, California By CLARK M. FOOTE, JR Deputy. I HEREBY CERTIFY that the above and foregoing resolution was passed bynthe Council of the said City of San Diego, at the time and by the vote, above stated. J.M.ASHLEY City Clerk of the City of San Diego, California (SEAL) By CLARK M. FOOTE, JR Deputy.

RESOLUTION NO. 68651 BE IT RESOLVED by the Council of the City of San Diego, as follows: That the recommendation of the Building Committee of the joint Administration Building on the Civic Center that the sum of seventy-five dollars (\$75.00) be expended for the purpose of purchasing and installing stepping stones upon the grounds of said building be, and the same is hereby adopted. BE IT FURTHER RESOLVED, that the City shall pay one-half of said amount of seventy-five dollars (\$75.00), and the County of San Diego shall pay one-half thereof, out of the San Diego Civic Center Completion Construction Fund. BE IT FURTHER RESOLVED, that this resolution shall be null and void and of no force and effect unless and until the Board of Supervisors of the County of San Diego shall have passed and adopted a resolution identical indubstance and effect. Approved as to form by: H.B.DANIEL Passed and adopted by the said Council of the said City of San Diego, California, this 20th day of December, 1938, by the following vote, to wit: YEAS-Councilmen: Crandall, Wansley, Housh, Fish, Stannard, Siebert and Mayor Benbough NAYS-Councilmen: None ABSENT-Councilmen: None ATTEST: P.J, BENBOUGH Mayor of the City of San Diego, California J:M.ASHLEY (SEAL) City Clerk of the City of San Diego, California By CLARK M. FOOTE, JR Deputy. I HEREBY CERTIFY that the above and foregoing resolution was passed by the Council of the said City of San Diego, at the time and by the vote, above stated. J.M.ASHLEY City Clerk of the City of San Diego, California (SEAL) By CLARK M. FOOTE, JR Deputy. RESOLUTION NO. 68652 AUTHORIZING THE EXECUTION OF A LEASE OF CERTAIN LANDS UNDER LEASE-OPTION TO PURCHASE FROM THE SAN DIEGUITO WATER COMPANY. WHEREAS, C.H.Foster and R.E.Foster, of Ramona, California, are desirous of leasing certain lands controlled by The City of San Diego under lease-option to purchase from the San Dieguito Water Company; and WHEREAS, the lands proposed to be leased are described as follows: The West Half of Section 14; the northwest quarter, the north half of the southwest quarter, the southwest quarter of the southwest quarter, the south half of the northeast quarter and the northwest quarter of the southeast quarter of Section 23; the northwest quarter of the northwest quarter, the south half of the northwest quarter and the northwest quarter of the southwest quarter of Section 26; the northeast quarter, the south half of the northwest quarter and the north half of the southwest quarter of Section 27; all in Township 12 South, Range 1 East, S.B.B. & M., in the County of San Diego, State of California, according to United States Government Survey Map of record, being 1200 acres of land, more or less; subject to all easements, encumbrances and liens of record, and subject to any rights of the United States of America to maintain and operate a transient camp or CCC Camp, or other relief camp, as may now or hereafter be located upon a part of said lands; and WHEREAS, said lands are not at present being put to any productive use by the City, and the leasing of the same will provide some revenue not otherwise obtainable therefrom; and WHEREAS, the Auditor and Comptroller of said City has appraised the value of said lands (after deducting values for dam and reservoir purposes), at the sum of \$11,271.00; NOW, THEREFORE, BE IT RESOLVED by the Council of the City of San Diego, as follows: That the City Manager of said City be, and he is hereby authorized and empowered to execute a lease with C.H.Foster and R.E.Foster, of Ramona, California, for said abovedescribed lands for a period of three (3) years, commencing on the 1st day of January,1939, at the rental of Two Hundred Fifty-two Dollars (\$252.00) per year, payable semi-annually in advance during the term of said lease; the form of which lease is attached hereto, marked Exhibit "A", and made a part of this resolution. Presented by: R.W.FLACK Approved as to form by: J.H.McKINNEY

336

EXHIBIT "A" LEASE

day of January, 1939, by

THIS AGREEMENT OF LEASE, made and entered into this ______ day of January, 1939, and between THE CITY OF SAN DIEGO, a municipal corporation of the County of San Diego, State of California, hereinafter called the Lessor, and C.H.FOSTER and R.E.FOSTER, of Ramona, California, hereinafter called the Lessees, WITNESSETH:

That the Lessor, for and in consideration of the payment of the rents to be paid by the Lessees, as hereinafter set forth, and in consideration of the covenants of the Lessees hereinafter set out and their faithful performance by such Lessees, and upon and subject to the terms, conditions and reservations herein set forth, hereby sublets unto the Lessees that certain real property situated in the County of San Diego, State of California, and particularly described as follows, to-wit:

The West Half of Section 14; the northwest quarter, the north half of the southwest quarter, the southwest quarter of the southwest quarter, the south half of the northeast quarter and the northwest quarter of the southeast quarter of Section 23; the northwest quarter of the northwest quarter, the south half of the northwest quarter and the northwest quarter of the southwest quarter of Section 26; the northeast quarter, the south half of the northwest quarter and the north half of the southwest quarter of Section 27; all in Township 12 South, Range 1 East, S.B.B. & M., in the County of San Diego, State of California, according to United States Government Survey Map of record, being 1200 acres of land, more or less; subject to all easements, encumbrances and liens of record, and subject to any rights of the United States of America to maintain and operate a transient camp of CCC Camp, or other relief camp, as may now or hereafter be located upon a part of said lands;

TO HAVE AND TO HOLD the said premises and each and every parcel thereof unto the said Lessees, For a period of three (3) years, commencing on the 1st day of January, 1939, and ending on the 31st day of December, 1941, unless sooner terminated as herein provided, at the following rental:

Two Hundred Fifty-two Dollars (\$252.00) per year, payable semi-annually in advance during the term of this lease.

In consideration of the premises the Lessees agree with the Lessor as follows:

(1) That the Lessees will pay the said rental promptly, at the times the same becomes payable, as above provided;

(2) That the Lessees will use the land for stock grazing and/or agricultural purposes only;

(3) That the Lessees will construct such stock-proof fences, or other fences, as required, at their own expense, and upon the termination of this lease all exterior boundary line fences or fences intended to enclose the land leased from adjoining lands, and all fences along the side lines of any public road within the tract leased, shall be left in place and become the unencumbered property of the Lessor;

(4) That the Lessor shall have the right to enter said lands for inspection purposes, and for the purpose of water development;

(5) That no timber, sand or gravel shall be taken from the land except by The City of San Diego, or its authorized agents;

(6) The Lessor reserves and shall always have the right to enter said premises for the purpose of viewing and ascertaining the condition of the same and of the crops and improvements thereon, and for the purpose of water development;

(7) The Lessor reserves all gas, oil and mineral rights in and on said premises herein subleased, with the right to go upon said property and prospect or drill for oil, gas and minerals; and for the purpose of drilling, operating and maintaining wells and pipelines on the said demised premises;

(8) That this lease shall not be assigned or transferred, nor shall the said Lessees have the right to sublet the leased premises, or any part thereof, without the consent in writing of the Council of said City.

It is agreed that if any default shall be made by the Lessees in the payment of any rent promptly when the same shall become due, according to the terms hereof, or in respect to the performance or observance of any covenant, term or condition of this lease to be kept or observed by the Lessees, the Lessor shall have the right to terminate this lease and to enter upon said premises and take possession of the same, and of each and every part thereof, and the Lessees shall peaceably surrender full possession of said premises to the Lessor.

It is understood and agreed that a waiver by the Lessor of any default hereunder shall not be considered, nor held to be, a waiver of any subsequent or other default, and also that consent to the subletting of said premises or any part thereof, or to the assignment of this lease, shall not be construed or considered as a consent to any other or subsequent subletting or assignment.

It is further understood and agreed that if the Lessees shall make default in the performance of any of the terms, conditions or covenants of this lease by the Lessees to be kept, observed or performed, Lessees will in such case pay to the Lessor the expenses and costs incurred by the Lessor in any action which may be commenced by the Lessor based on, or arising out, of any such default.

IN WITNESS WHEREOF, The City of San Diego has caused this lease to be executed and its name to be hereunto affixed by the City Manager, pursuant to Resolution No. ______ of the City Council authorizing such execution, and the Lessees have hereunto subscribed their names, the day and year first hereinabove written.

THE CITY OF SAN DIEGO, Lessor By ______City Manager

Lessees Passed and adopted by the said Council of the said City of San Diego, California, this 20th day of December, 1938, by the following vote, to-wit: YEAS-Councilmen: Crandall, Wansley, Housh, Fish, Stannard, Siebert and Mayor Benbough NAYS-Councilmen: None ABSENT-Councilmen; None

ATTEST: P.J.BENBOUGH Mayor of the City of San Diego, California J.M.ASHLEY (SEAL) City Clerk of the City of San Diego, California By CLARK M. FOOTE, JR Deputy. I HEREBY CERTIFY that the above and foregoing resolution was passed by the Council of the said City of San Diego, at the time and by the vote, above stated. J.M.ASHLEY (SEAL) City Clerk of the City of San Diego, California By CLARK M. FOOTE, JR

Deputy.

337

RESOLUTION NO. 68653

BE IT RESOLVED by the Council of the City of San Diego, as follows:

That the recommendation of the Civic Center Building Committee for adding the City and County legal representatives' names and the name of the contractor completing the building, to the Civic Center Administration Building bronze plaque, be, and said recommendation is hereby adopted.

That there be added to said plaque or name plate the following names:

Thomas Whelan, Former District Attorney

James B. Abbey, District Attorney

Carroll H. Smith, Deputy District Attorney

Dayton L. Ault, City Attorney

H.B.DANIEL, Assistant City Attorney

Chas. L. Hoskins, Contractor.

(SEAL)

BE IT FURTHER RESOLVED, that this resolution shall be null and void and of no force and effect unless and until the Board of Supervisors of the County of San Diego shall have passed and adopted a resolution identical in substance and effect. Approved as to form by: H.B.DANIEL

Passed and adopted by the said Council of the said City of San Diego, California, this 20th day of December, 1938, by the following vote, to-wit: YEAS-Councilmen: Orandall, Wansley, Housh, Fish, Stannard, Siebert and Mayor Benbough NAYS-Councilmen: None ABSENT-Councilmen: None

> ATTEST: P.J.BENBOUGH Mayor of the City of San Diego, California J.M.ASHLEY City Clerk of the City of San Diego, California By CLARK M. FOOTE, JR

> > Deputy.

338

I HEREBY CERTIFY that the above and foregoing resolution was passed by the Council of the said City of San Diego, at the time and by the vote, above stated. J.M.ASHLEY

(SEAL)

338

City Clerk of the City of San Diego, California By CLARK M. FOOTE, JR.

Deputy.

RESOLUTION NO. 68654

WHEREAS, the crossing of the Santa Fe Railway Company's tracks at Rosecrans Street has been the scene in the past of much damage to personal property, injury and death to persons using the highway, and a number of deaths have occurred at said crossing in the last few preceding months; and

WHEREAS, ON OR ABOUT December 9, 1938, Councilmen Siebert, Stannard and Fish, in company with Mr. McKinney, District Engineer for the Santa Fe Railway Company, Glen Rick, Fred Rhodes and Walter Cooper, made an investigation of the condition of said crossing and determined that the attention and consideration of the Railroad Commission of the State of California be directed to the condition of said crossing; and

WHEREAS, Section 42, page 34, of the Public Utilities Act of the State of Califor nia provides:

"Sec. 42. The commission shall have power, after a hearing had upon its own motion or upon complaint, by general or special orders, rules or regulations, or otherwise, to require every public utility to construct, maintain and operate its line, plant, system, equipment, apparatus, tracks and premises in such manner as to promote and safeguard the health and safety of its employees, passengers, customers, and the public, and to this end, to pre scribe, among other things, the installation, use, maintenance and operation of appropriate safety or other devices or appliances, including interlocking and other protective devices at grade crossings or junctions and BLOCK or other systems of signalling, to establish uniform or other standards of construction and equipment, and to require the performance of any other act which the health or safety of its employees, passengers, customers or the pub lic may demand."

and that in accordance with the terms and conditions of said quoted section, it is the duty of the Railwoad Commission of theState of California to

"° ° ° ° ° prescribe, among other things, the installation, use, maintenance and operation of appropriate safety or other devices or appliances, including interlocking and other protective devices at grade crossings or junctions and block or other systems of signalling to establish uniform or other standards of construction and equipment; and to require the performance of any other act which the health or safety of its employees, passengers, customers or the public may demand;" and

ź WHEREAS, it is the concensus of the City Council that immediate attention of the said Railroad Commission be directed to the condition of said crossing, and that in accordance with the rules provided in said Public Utilities Act the said Railroad Commission take such action as is necessary to further protect the public using said highway from further injury and death; NOW, THEREFORE,

BE IT RESOLVED by the Council of the City of San Diego, as follows:

That the Railroad Commission of the State of California be; and it is hereby requested to make its order, in accordance with the terms and conditions provided by the Public Utilities Act of the State of California and constitutional provisions and other acts relating to public utilities now in force and effect, to further protect the public in the use of said crossing; and

BE IT FURTHER RESOLVED that in lieu of a complaint as contemplated by the above section, a certified copy of this resolution be, by the City Clerk of the City of San Diego forwarded to said Railroad Commission for its immediate attention. Presented by: R.W.FLACK

Approved as to form by: D.L.AULT

Passed and adopted by the said Council of the said City of San Diego, California, this 20th day of December, 1938, by the following vote, to-wit: YEAS-Councilmen: Crandall, Wansley, Housh, Fish, Stannard, Siebert and Mayor Benbough NAYS-Councilmen: None ABSENT-Councilmen: None

ATTEST: P.J.BENBOUGH

Mayor of the City of San Diego, California

J.M.ASHLEY City Clerk of the City of San Diego, California. By CLARK M. FOOTE, JR

(SEAL)

Deputy. I HEREBY CERTIFY that the above and foregoing resolution was passed by the Council of the said City of San Diego, at the time and by the vote, above stated.

(SEAL)

J.M.ASHLEY the City of San Diego, City Clerk of California

By CLARK M. FOOTE, JR

Deputy.

RESOLUTION NO. 68655

BE IT RESOLVED by the Council of the City of San Diego, as follows: That the deed of Sibyl Anderson, executed in favor of The City of San Diego, bearing date December 10, 1938, conveying to said City an easement and right of way for sewer purposes through, along and across the northwesterly half of Lot 8, in Block 1, of Sunset Grove, according to Map thereof No. 1842, filed in the office of the County Record-er of San Diego County, California, July 1, 1925, be, and the same is hereby accepted on the conditions therein expressed;

And the City Clerk of said City is hereby authorized and directed tonfile the said deed of record in the office of the County Recorder of San Diego County, California, together with a certified copy of this resolution.

RESOLUTION NO. 68656

BE IT RESOLVED by the Council of the City of San Diego, as follows:

That the City Manager be, and he is hereby authorized and directed, on or before January 31, 1939, to quit possession and deliver up to the owners thereof the premises now rented and occupied by the City of San Diego; and he is hereby authorized to execute and immediately service Notice of Termination of Tenancy as follows:

To: SECURITY TRUST & SAVINGS BANK OF SAN DIEGO:

For the second floor space in the Pacific Building, now occupied by the Water Development and Purchasing Departments;



To: J.D. and A.B. SPRECKELS SECURITIES COMPANY: For the space occupied by the City Auditor's Office and City Treasurer's Office in a portion of the Golden West Hotel; For space occupied by the Council Chamber in second floor south annex to To: MARY L. FLETCHER and EARL S. LOVETT: For space occupied by Civil Service Dept. in Fletcher-Lovett Building, (subject to option for use of said space for library purposes, in accordance with Document No. 304250 on file in the office of the City Clerk.) Approved as to form: JAMES J. BRECKENRIDGE RESOLUTION NO. 68657

339

BE IT RESOLVED by the Council of the City of San Diego, as follows: That the petition of Eva M. Coburn, 844 - 20th Street, contained in Document No. 311209, for a refund of \$18.00 paid for the installation of a water meter, is hereby denied.

To: GEO. W. HAZARD:

City Hall Building;

RESOLUTION NO. 68658

BE IT RESOLVED by the Council of the City of San Diego, as follows: That the petition of the San Diego Unified School District, contained in Document No. 311250, for closing Haines Street, between Emerald Street and Diamond Street, is hereby denied.

RESOLUTION NO. 68659

BE IT RESOLVED by the Council of the City of San Diego, as follows:

That permission be, and it is hereby granted to the Ocean Beach Co-ordinating Council, by Mrs. A. Dumont, to close temporarily Newport Avenue, between Bacon Street and Sunset Cliffs Boulevard; also, Cable Street, between Santa Monida Avenue and Niagara Street; or portions of said streets, on December 21st, 1938, from about 7:00 to 9:30 P.M. A Christ mas celebration will be held at the southwest corner of Cable Street and Newport Avenue at the time mentioned.

RESOLUTION NO. 68660

BE IT RESOLVED by the Council of the City of San Diego, as follows:

That permission be, and it is hereby granted to Hurlburt, Frank & Slaughter, by Ralph L. Frank, to erect a house and garage not closer to the property line on Juan Street than nineteen and one-half feet, on the northeasterly half of Lots E and F, arbitrary subdivision of Block 536, Old San Diego.

That the provisions of Setback Ordinance No. 12321, of the Ordinances of the City of San Diego, California, be and they are hereby suspended, in so far as they relate to the property mentioned above.

RESOLUTION NO. 68661

BE IT RESOLVED by the Council of the City of San Diego, as follows:

That permission be, and it is hereby granted to Samuel Rose, 3541 Sydney Place, to erect and operate a single family residence in Zone R-1, on the northeast fifty feet of the southeast sixty feet of Lot 3, Block 549, Old San Diego.

That a variance to the restrictions of Ordinance No. 12990, of the Ordinances of the City of San Diego, California, be and it is hereby granted, in so far as said restrictions relate to the property mentioned above.

RESOLUTION NO. 68662

BE IT RESOLVED by the Council of the City of San Diego, as follows:

That permission be, and it is hereby granted to Samuel Rose, 3541 Sydney Place, to erect a single family residence not closer to the property line on Witherby Street than five feet, on the Northeast fifty feet of the Southeast sixty feet of Lot 3, Block 549, Old San Diego.

That the provisions of Setback Ordinance No. 12321, of the Ordinances of the City of San Diego, California, be and they are hereby suspended, in so far as they relate to the property mentioned above.

RESOLUTION NO. 68663

BE IT RESOLVED by the Council of the City of San Diego, as follows: That permission be, and it is hereby granted to Frederick O. Ayres, 3872 Avenue, to erect a Clinic not closer to the property line on Fourth Avenue than ten feet on Lot E, Block 327, Hortones Addition.

That the provisions of Setback ordinance No. 12321, of the Ordinances of the City of San Diego, California, be and they are hereby suspended in so far as they relate to the property mentioned above.

RESOLUTION NOL 68664

BE IT RESOLVED by the Council of the City of San Diego, as follows:

• •

That the application for license to conduct public dance on premises where intoxicating liquor is sold at 3919 Fifth Avenue, filed by Jackson M. Reed, under the provisions of Ordinance No. 581, New Series, as amended, is hereby granted; with the understanding that the side entrance to this place of business will be closed. The alley way is to be closed to patrons, and the rear door to be used as a fire and service entrance and exit only.

RESOLUTION NO. 68665

BE IT RESOLVED by the Council of the City of San Diego, as follows: That a license is hereby granted Jackson M. Reed to conduct a floor show under the provisions of Ordinance No. 507, New Series, at 3919 Fifth Avenue, in connection with a dine and dance establishment. The alley way is to be closed to patrons. The rear door is to be used as fire and service entrance and exit, only.

RESOLUTION NO. 68666

BE IT RESOLVED by the Council of the City of San Diego, as follows: That the recommendation of the Building Committee of the joint Administration Building on the Civic Center that the sum of One Thousand Dollars (\$1000.00) be expended 340for the following purposes in connection with the completion of said building, to-wit: \$200.00 Lettering Corridor Doors, 560.00 Directory Boards, 240.00 Key Cabinet, be, and the same is hereby adopted. BE IT FURTHER RESOLVED, that the City shall pay one-half of said amount of one thousand dollars (\$1000.00), and the County of San Diego shall pay one-half thereof, out of the San Diego Civic Center Completion Construction Fund. BE IT FURTHER RESOLVED that this resolution shall be null and void and of no force and effect unless and until the Board of Supervisors of the County of San Diego shall have passed and adopted a resolution identical in substance and effect. Presented by: JOHN S. SIEBERT Approved as to form by: H.B.DANIEL Passed and adopted by the said Council of the said City of San Diego, California, this 20th day of December, 1938, by the following vote, to-wit: YEAS-Councilmen: Crandall, Wansley, Housh, Fish, Stannard, Siebert and Mayor Benbough NAYS-Councilmen: None ABSENT-Councilmen: None ATTEST: P.J.BENBOUGH Mayor of the City of San Diego, California J.M.ASHLEY (SEAL) City Clerk of the City of San Diego, California By CLARK M. FOOTE, JR Deputy. I HEREBY CERTIFY that the above and foregoing resolution was passed by the Council of the said City of San Diego, at the time and by the vote, above stated. J.M.ASHLEY City Clerk of the City of San Diego, California (SEAL) By CLARK M. FOOTE, JR . Deputy. RESOLUTION NO. 68667 BE IT RESOLVED by the Council of the City of San Diego, as follows: That the matter of controlling and regulating traffic on Pacific Highway, at the Civic Center Administration Building, is hereby referred to the Traffic Commission; their report to be returned next week. RESOLUTION NO. 68668 BE IT RESOLVED by the Council of the City of San Diego, as follows: That the San Diego Consolidated Gas and Electric Company is hereby authorized and directed to install three 400 c.p. overhead street lights, spaced uniformly along the 1400 foot Mission Bay Bridge. RESOLUTION NO. 68669 BE IT RESOLVED by the Council of the City of San Diego, as follows: That the Claim of Narcissa Montijo, filed on November 18th, 1938, against the City of San Diego, in the amount of \$6,166.85, alleged to be due on account of personal injuries and expenses incident thereto: claiment statistic that the statement of personal injuries and expenses incident thereto; claimant stating that she was struck by a motorcycle operated by a police officer; is hereby denied. RESOLUTION NO. 68670 BE IT RESOLVED by the Council of the City of San Diego, as follows: That the interested City Departments are hereby authorized and directed to proceed with grading, paving, sidewalking, curbing and the installation of two water services on the west half of Euclid Avenue, north of El Cajon Boulevard, at an estimated cost of \$2,650.00; all in accordance with communication from the City Engineer contained in Document No.311413. RESOLUTION NO. 68671 BE IT RESOLVED by the Council of the City of San Diego, as follows: That the City Manager is hereby authorized to make available the sum of \$25.00 to provide for Christmas decorations near the intersection of Van Dyke and University Avenues.

R E S O L U T I O N NO. 68672 BE IT RESOLVED by the Council of the City of San Diego, as follows: That the matter of unpaid taxes of approximately \$1400.00 against property in La

Binda Park purchased by the City for a recreation center is hereby referred to the City Attorney.

RESOLUTION NO. 68673

BE IT RESOLVED by the Council of the City of San Diego, as follows:

That the City Manager is hereby authorized to expend not to exceed \$4,000.00 to provide for moving expenses and incidental expenses, in transferring property of various City offices to the Civic Center Administration Building.

RESOLUTION NO. 68674

BE IT RESOLVED by the Council of the City of San Diego, as follows: That the City Attorney, the City Manager and such other persons as they may desig

nate, are hereby authorized to travel to San Francisco, at the City's expense, regarding an extension of time on the Police Headquarters and Jail construction contract.

RESOLUTION NO. 68675

BE IT RESOLVED by the Council of the City of San Diego, as follows:

• ,

It is the sense of the Council that, providing the pension rights and employment status of present City employees now engaged in City Hall maintenance are protected; and providing a proper legal contract can be agreed upon; the Council is agreeable to the proposition that the County should operate the joint facilities of the Civic Center Administration Building.

RESOLUTION NO. 68676

BE IT RESOLVED by the Council of the City of San Diego, as follows:

That Councilman John S. Siebert, City Manager R.W.Flack and City Attorney D.L. Ault are hereby appointed as a committee to negotiate with the County Board of Supervisors on the matter of maintenance of the Civic Center Administration Building.

I HEREBY CERTIFY that the above and foregoing is a full, true and correct copy of Resolutions Nos. 68644 to 68676 inclusive of the Resolutions of the City of San Diego, California, as passed and adopted by the Council of said City on the 20th day of December, 1938.

J.M.ASHLEY

City Clerk of the City of San Diego, California.

Melen M. Willig Deputy.

RESOLUTION OF INTENTION NO. 68677

TALMADGE PARK LIGHTING DISTRICT NO. 1.

By

RESOLVED that it is the intention of the Council of the City of San Diego, California, pursuant to the provisions of the "Lighting District Ordinance of 1938", to order the following work to be done and improvement to be made in said City, to-wit:

The furnishing of electric current for the lighting of the ornamental street lights located on:

VAN DYKE AVENUE between the southerly and northerly boundary lines of Talmadge Park;

TALMADGE DRIVE for its entire length;

VAN DYKE RLACE for its entire length; and

ADAMS AVENUE between the westerly line of Talmadge Park and the southerly prolongation of the easterly line of Lot 184, Talmadge Park.

Such furnishing of electric current shall be for a period of one year from and including April 1, 1939, to-wit, to and including March 31, 1940.

Said work of improvement shall be done in all respects according to, at the places shown by, and of the materials provided for, in the plans and specifications to be hereafter prepared by the City Engineer, of said City and furnished to this Councid, as hereinafter set forth.

That the exterior boundaries of the district in said City of San Diego to be benefited by said improvement, and to be assessed to pay the costs and expenses thereof, and to be known as the assessment district, are hereby specified as follows, to-wit:

Beginning at the southwesterly corner of Talmadge Park; thence northerly along the westerly line of Talmadge Park to the most northerly corner of Lot 28, Talmadge Park; thence southeasterly and easterly along the northeasterly and northerly lines of Talmadge Park to the most easterly corner of Lot 56, Talmadge Park; thence southwesterly and westerly along the southeasterly and southerly lines of Talmadge Park to the most southerly corner of Lot 64, Talmadge Park; thence southerly and southwesterly along the easterly and southeasterly lines of Talmadge Park to the most southerly corner of Lot 138, Talmadge Park; thence westerly along and southerly line of Talmadge Park to the point of beginning; excepting therefrom all public streets, roads, alleys, avenues and highways.

Said Council does hereby order that the entire amount of the costs and expenses of said improvement shall be assessed upon the district above described.

That the proposed improvement is hereby referred to the City Engineer of said City, and said City Engineer is hereby directed to make and file, with the Clerk of said Council, a report, in writing, presenting the following:

1. Plans and specifications for the work required in order to make said improvements;

2. An estimate of the cost of said improvement and of the incidental expenses in connection therewith;

37. A diagram showing the district referred to, and also the boundaries and dimensions of the respective subdivisions of the land within said district, each of which subdivisions shall be given a separate number in red ink upon said diagram.

4. A proposed assessment of the total amount of the costs and expenses of the proposed improvement upon the several subdivisions of land in said district in proportion to the estimated benefits to be received by such subdivisions, respectively, from said improvement. Said assessment shall refer to such subdivisions upon said diagram by the respective red ink numbers thereof, and shall show the names of the owners, if known, otherwise designating them as unknown. No mistake in the name of the owner of any parcel of land shall affect the validity of the assessment thereon.

5. BE IT FURTHER RESOLVED, that this Council by virtue of authority vested in it by provisions of "Lighting District Ordinance of 1938" does hereby determine to exercise the right, to the exclusion of all other bidders, to acquire in the name of the City of San Diego, California, at the sale for any delinquency arising from the non-payment of any assessment which shall be made and levied in these proceedings, any lien which shall accrue, or any property which is required to be sold, under the provisions of said ordinance appertaining to said proceedings, for the non-payment of any such assessment or any delinquency incurred by the non-payment thereof. 6. That the Auditor and Comptroller of the City of San Diego, California, be, and he is hereby designated for the purpose and is hereby directed to attend at any sale of property to be made for any delinquency of any assessment to be made and levied in this proceeding and at such sale he is hereby empowered to bid in and acquire, in the name of the 'City of San Diego, California, to the exclusion of other bidders, all liens and delinquent property at such delinquent sales.

341

This proceeding shall be designated as Talmadge Park Lighting District Number One. Passed and adopted by the said Council of the said City of San Diego, California, this 27th day of December, 1938, by the following vote, to-wit: YEAS-Councilmen: Orandall, Wansley, Housh, Fish, Stannard, Siebert and Mayor Benbough NAYS-Councilmen: None ABSENT-Councilmen: None

ATTEST: P.J.BENBOUGH Mayor of the City of San Diego, California J.M.ASHLEY (SEAL) I HEREBY CERTIFY that the above and foregoing resolution was passed by the Council of the said City of San Diego, at the time and by the vote, above stated. J.M.ASHLEY (SEAL) City Clerk of the City of San Diego!, California By CLARK M. FOOTE, JR Deputy. Deputy.

RESOLUTION OF INTENTION NO. 68678

TALMADGE PARK LIGHTING DISTRICT NUMBER TWO

RESOLVED, that it is the intention of the Council of the City of San Diego, California, pursuant to the provisions of the "Lighting District Ordinance of 1938" to order the following work to be done and improvement to be made in said City, to-wit:

The furnishing of electric current for the lighting of the ornamental street lights located on:

HART DRIVE for its entire length;

ARGOS DRIVE for its entire length;

ALDER PLACE for its entire length, and

JEFFERSON STREET between the westerly line of Talmadge Park Unit No. 2 and its termination in Alder Place.

Said furnishing of electric current shall be for a period of one year from and including April 1, 1939, to-wit, to and including March 31, 1940. Said work of improvement shall be done in all respects according to, at the

Said work of improvement shall be done in all respects according to, at the places shown by, and of the materials provided for, in the plans and specifications to be hereafter prepared by the City Engineer of said City and furnished to this Council, as here inafter set forth.

That the exterior boundaries of the district in said City of San Diego to be benefited by said improvement, and to be assessed to pay the costs and expenses thereof, and to be known as the assessment district, are hereby specified as follows:

Beginning at the southwesterly corner of Lot 268, Talmadge Park Unit No. 2; thence northerly along the westerly line of Talmadge Park Unit No. 2 to the northwesterly corner thereof; thence easterly and southeasterly along the northerly and northeasterly lines of Talmadge Park Unit No. 2 to the most easterly corner of Lot 306, Talmadge Park Unit 2; thence southerly and southwesterly along the easterly and southeasterly lines of Talmadge Park Unit 2 to the most southerly corner of Lot 291, Talmadge Park Unit 2; thence westerly along the southerly lines of Lots 290 to 268, inclusive, Talmadge Park Unit 2 to the point or place of beginning; excepting therefrom all public streets, roads, alleys, avenues and highways.

Said Council does hereby order that the entire amount of the costs and expenses of said improvement shall be assessed upon the district above described.

That the proposed improvement is hereby referred to the City Engineer of said City, and said City Engineer is hereby directed to make and file, with the Clerk of said Council, a report, in writing, presenting the following:

1. Plans and specifications for the work required in order to make said improvements;

2. An estimate of the cost of said improvement and of the incidental expenses in connection therewith;

3. A diagram showing the district referred to, and also the boundaries and dimensions of the respective subdivisions of the land within said district, each of which subdivisions shall be given a separate number in red ink upon said diagram.

4. A proposed assessment of the total amount of the costs and expenses of the proposed improvement upon the several subdivisions of land in said district in proportion to the estimated benefits to be received by such subdivisions, respectively, from said improvement. Said assessment shall refer to such subdivisions upon said diagram by the respective red ink numbers thereof, and shall show the names of the owners, if known, otherwise designating them as unknown. No mistake in the name of the owner of any parcel of land shall affect the validity of the assessment thereon.

5. BE IT FURTHER RESOLVED, that this Council by virtue of authority vested in it by provisions of "Lighting District Ordinance of 1938" does hereby determine to exercise the right, to the exclusion of all other bidders, to acquire in the name of the City of San Diego, California, at the sale for any delinquency arising from the non-payment of any assessment which shall be made and levied in these proceedings, any lien which shall accrue, or any property which is required to be sold, under the provisions of said ordinance appertaining to said proceedings, for the non-payment of any such assessment or any delinquency incurred by the non-payment thereof.

6. That the Auditor and Comptroller of the City of San Diego, California, be, and he is hereby designated for the purpose and is hereby directed to attend at any sale of property to be made for any delinquency of any assessment to be made and levied in this proceeding and at such sale he is hereby empowered to bid in and acquire, in the name of the City of San Diego, California, to the exclusion of other bidders, all liens and delinquent property at such delinquent sales.

This proceeding shall be designated as Talmadge Park Lighting District Number Two. Passed and adopted by the said Council of the said City of San Diego, California, this 27th day of December, 1938, by the following vote, to-wit:

YEAS-Councilmen: Crandall, Wansley, Housh, Fish, Stannard, Siebert and Mayor Benbough NAYS-Councilmen: None

ABSENT-Councilmen: None

ATTEST: P.J.BENBOUGH Mayor of the City of San Diego, California J.M.ASHLEY (SEAL) I HEREBY CERTIFY that the above and foregoing resolution wasepassedobyethecCouncil of the said City of San Diego, at the time and by the vote, above stated. J.M.ASHLEY (SEAL) City Clerk of the City of San Diego, California By CLARK M. FOOTE, JR City Clerk of the City of San Diego, California By CLARK M. FOOTE, JR Deputy. Deputy.

RESOLUTION NO. 68679

DIRECTING NOTICE OF FILING OF ASSESSMENT AND OF THE TIME AND PLACE OF HEARING THEREOF. ALLEY IN BLOCK 4, WIISHIRE PLACE.

REBOLVED, by the Council of the City of San Diego, California:

That the City Clerk of said City be, and he is hereby, authorized and directed to give notice of the filing by the City Engineer of said City of his assessment No. 1676, made to cover the costs and expenses of the work done upon The Alley in Block 4, Wilshire Place, in said City, under Resolution of Intention No. 68044, adopted August 16th, 1938, by said Council and also of the time and the place, to be therein fixed by said Clerk, when all persons interested in said work or assessment will be heard by said Council, by posting, mailing and publishing such notice in manner and form required by law, requiring all persons interested therein and feeling aggrieved thereby, to file in writing their appeals therefrom, prior to the day fixed for said hearing. Such notice shall be published twice in the San Diego Sun, a newspaper published and circulated daily in said City and hereby designated for that purpose. The first publication of such notice 'shall be not less than fifteen (15) days before the time fixed for such hearing.

RESOLUTION NO. 68680

WHEREAS, the Harbor Commission of the City of San Diego, pursuant to the powers vested in said Commission by Section 54 of the Charter of said City, is about to enter into a lease of certain portions of the tidelands with SHELL OIL COMPANY, a California corporation, for a period of five (5) years beginning on the 1st day of January, 1939, upon the terms and conditions contained in the form of lease, copy of which is hereto attached and made a part of this resolution; NOW, THEREFORE,

BE IT RESOLVED by the Council of the City of San Diego, as follows:

That said lease, copy of which is hereto attached, between the Harbor Commission and Shell Oil Company, a California Corporation, be, and the same is hereby in all respects ratified, confirmed and approved.

BE IT FURTHER RESOLVED, that the City Clerk be, and he is hereby directed to cause certified copies of this resolution to be attached to the original and duplicate original of said lease.

Approved as to form by: H.B.DANIEL

LEASE

THIS INDENTURE OF LEASE, made and entered into this _____ day of _____, 193___, by and between THE CITY OF SAN DIEGO, a municipal corporation in the County of San Diego, State of California, acting by and through the Harbor Commission of said City, as Lessor, hereinafter sometimes called the City, and SHELL OIL COMPANY, a California corporation, hereinafter designated as the Lessee, WITNESSETH:

That the City, Lessor as aforesaid, does by these presents demise and let unto the Lessee, upon the terms and conditions, and for the purposes and uses hereinafter recited, and the Lessee hereby hires and accepts from the City, upon the terms and conditions and for the uses and purposes hereinafter recited, all those lands bordering and extending into the Bay of San Diego Diego, and being a portion of those lands conveyed to the City of San Diego by the State of California under the provisions of that certain Act of the Legislature, entitled, "An Act conveying certain tidelands and lands lying under inland navigable waters situated in the B ay of San Diego to the City of San Diego, in furtherance of navigation and commerce and the fisheries, and providing for the government, management and control thereof," approved on the first day of May, 1911, and as subsequently amended, more particularly described as follows, to-wit:

Lots 14, 13 and the southerly 24.81 feet of Lot 12 in Block No. 4, Municipal Tidelands Subdivision, Tract No. 1, as shown on Map on file in the office of the City Clerk of the City of San Diego, under Document No. 100007, excepting therefrom a strip 8 feet in width along the easterly end of said lots for the widening of Pacific Highway, containing 11,275 feet of tideland area.

The lands hereinabove described being shown on the map or plat attached hereto, marked Exhibit "A", and made a part of this lease. TO HAVE AND TO HOLD the said premises and each and every parcel thereof unto the

TO HAVE AND TO HOLD the said premises and each and every parcel thereof unto the said Lessee, for the period of five (5) years, beginning on the _____ day of _____, 193____, and ending on the _____ day of _____, 194___, unless somer terminated as herein provided, at the following rentals:

A sum of money equal to one cent $(l \not c)$ per gallon upon all gasoline sold by the Lessee at the leased premises each month; provided, nevertheless, that in any event the Lessee shall pay monthly, as a minimum guaranteed rental, a sum not less than One Hundred Dollars (l0000).

In this connection the Lessee hereby covenants and agrees that it will at all times during the life of this lease keep true, accurate and complete records of all sales of gasoline made by it at the leased premises, and that not later than the tenth of each month during the life of this lease it will render a statement to the Lessor showing the exact number of gallons of gasoline sold by it during the preceding month, together with the amount, if any, payable to the Lessor as hereinabove provided, and will accompany the same with a remittance of the amount so shown to be due; provided, however, that the Lessor shall, through its duly authorized agents or representatives, have the right at any and all reasonable times to examine and audit said records for the purpose of determining the accur acy thereof, and of the monthly statements of gasoline sales hereinabove required to be made.

It is agreed and understood that portions of the leased premises are to be and may be used by sub-tenants without further consent of the Lessor; but it is further understood and agreed that neither the whole nor any part of this lease shall be assigned so as to relieve the Lessee herein mentioned, without the consent of the Harbor Commission, evidenced by resolution duly adopted; provided, further, that said Lessee will remain as fully obligated to the Lessor as if this consent to sublease did not exist.

The Council of said City and the Harbor Commission of said City and the people of said City hereby reserve the right and privilege to annul, change or modify this lease if and when the leased property shall become needed for public use, upon the payment to said Lessee of reasonable compensation for damages occasioned by said annulment, change or modification. The reasonable compensation herein provided to be paid to the Lessee shall be based upon and limited to compensation for the actual value of such buildings, structures and physical improvements placed upon the demised premises by the Lessee as are required, authorized or permitted under the terms of this lease, and shall not be held to include

343

authorized or permitted under the terms of this lease, and shall not be held to include compensation to said Lessee for any damage to, interference with, or loss of business or franchise occasioned by any such amendment, change or modification.

In addition to the foregoing provisions, it is hereby agreed by the parties to this lease that the same is granted and accepted upon the further terms and conditions hereinafter provided, to-wit:

(1) That the demised premises shall be used only for the purpose of erecting, constructing, conducting and maintaining thereon what is commonly known as a "service station," for the servicing and repair of automobiles, the sale of automobile parts and accessories, gasoline and oil, tires, batteries, and other goods, wares and merchandise ordinarily handled by or in connection with the service stations of the Lessee; together with the right to construct such building or buildings as may be necessary or convenient for conducting and carrying on such business or businesses.

(2) That all plans for buildings, structures and improvements to be erected or placed upon said leased premises shall comply with all the ordinances and regulations of The City of San Diego, and shall be subject to the approval of the Harbor Commission and the Planning Commission of said City.

(3) Prior to the expiration of the term of this lease the Lessee may remove, and within thirty (30) days from the termination or cancellation of this lease shall remove, any andmall structures and equipment, whether affixed to the soil or not, erected or placed by the Lessee upon said premises, at its own cost and expense, but if the same are not so removed they shall become the property of the Lessor without cost.

(4) At no time during the life of this lease shall The City of San Diego be required to make any improvement on or for the benefit of the said leased lands hereinabove described.

(5) In the event the Lessee shall fail to fulfill in any manner the uses and purposes for which the said premises are leased, as above stated, or shall fail or refuse to perform the obligations by it under this lease undertaken, and shall persist in any such failure or refusal for a period of thirty (30) days after receiving notice from the Lessor

requiring it to comply with the provisions of this lease in any and all respects wherein the Lessee may be in default, then and in that event this lease shall terminate, and said Lessee shall have no further rights hereunder, and the said Lessee shall thereupon forthwith remove from said premises, and shall have no further right or claim thereto, and that Юł. the said City shall immediately thereupon, without recourse to the courts, have the right to take possession of said premises, and said Lessee shall forfeit all rights and claims thereto and thereunder; and said Lessee, in accepting this lease, hereby acknowledges the right of said City to take possession of said premises immediately upon the neglect or refusal of said Lessee to comply with the terms and conditions hereinbefore mentioned.

(6) That the Lessee, upon the payment of the first installment of rent, as herein provided, and the execution of this lease, shall be placed in possession, and upon the faithful and timely performing and observing of all the covenants and conditions herein contained the Lessee may peaceably hold and enjoy the said premises during the said term without any interruption by the Lessor, subject to the terms of this lease.

(7) Reference is hereby made to all laws as now existing, and as hereafter amended or enacted, applicable to the leasing of tidelands by The City of San Diego, and by such reference all restrictions or conditions imposed or reservations made thereby are made a part of this lease, with like effect as though the same were expressly set forth herein.

It is further understood and agreed that at the expiration of the term of this lease, if the Lessee shall have faithfully perform all the terms, conditions and obligations of this lease, it shall be entitled to an extension of said term for an additional period of five (5) years, upon the same terms and conditions as are herein contained, save only that the amount of rental to be paid for such extended term of five (5) years shall be a sum of money equal to one cent $(l\phi)$ per gallon upon all gasoline sold by the Lessee at the leased premises each month; provided, nevertheless, that in any event the Lessee shall pay monthly during said extended term, as a minimum guaranteed rental, a sum not less than One hundred fifty dollars (\$150.00). If the Lessee shall desire and intend to avail itself of the right herein reserved to such extended term, it shall notify the City in writing thereof at least ninety (90) days prior to the expiration of the five-year term of this lease. The failure of the Lessee so to do shall relieve the City from any obligation to make such extension.

IN WITNESS WHEREOF, A majority of the members of the Harbor Commission of the City of San Diego, acting for and on behalf of said City, have hereunto subscribed their names as and for the act of said City, and the said Corporation, Lessee as aforesaid, has caused this instrument to be executed, and its corporate name and seal to be hereunto affix ed by its proper officers, the day and year first hereinabove written. This instrument is executed in duplicate, both of which shall be deemed originals.

THE CITY OF SAN DIEGO By

Members of the Harbor Commission of the City of San Diego.

SHELL OIL COMPANY Ву ___

ATTEST:

I hereby approve the form of the foregoing Lease, this 19 day of Dec., 1938. D.L.AULT, City Attorney

By H.B.DANIEL, Assistant City Attorney. Passed and adopted by the said Council of the said City of San Diego, California, this 27th day of December, 1938, by the following vote, to-wit: YEAS-Councilmen: Crandall, Wansley, Housh, Fish, Stannard, Siebert and Mayor Benbough NAYS-Councilmen: None ABSENT-Councilmen: None

ATTEST: P.J.BENBOUGH

Mayor of the City of San Diego, California. J.M.ASHLEY

(SEAL)

By CLARK M. FOOTE, JR Deputy. I HEREBY CERTIFY that the above and foregoing resolution was passed by the Council of the said City of San Diego, at the time and by the vote, above stated. J.M.ASHLEY

(SEAL)

City Clerk of the City of San Diego, California By CLARK M. FOOTE, JR

City Clerk of the City of San Diego, California

Deputy.

RESOLUTION NO. 68681

BE IT RESOLVED by the Council of the City of San Diego, as follows: In connection with the Civic Center Building lobby concession---it is the opinion of the Council that tobaccos, periodicals, candy and gum shall be sold. There shall be no food or drinks; no dice shaking, punch boards, or similar activities.

RESOLUTION NO. 68682

BE IT RESOLVED by the Council of the City of San Diego, as follows: That Resolution No. 68650, adopted December 20th, 1938; regarding the termination of services of H.E.Moore, as Chief Inspector and Supervisor of Construction of the Civic Center Administration Building, and Superintendent of Landscaping of the grounds adjacent thereto; be and it is hereby repealed.

RESOLUTION NO. 68683

BE IT RESOLVED by the Council of the City of San Diego, as follows: That the City Attorney is hereby requested to draft a resolution similar to No. 68650, now repealed; with the last paragraph eliminated. This resolution concerns the termination of services of H.E.Moore at the Civic Center Administration Building.

RESOLUTION NO. 68684

BE IT RESOLVED by the Council of the City of San Diego, as follows: That the matter of storing or rehabilitation of pictures of the Presidents of the United States is hereby referred to the City Manager.

RESOLUTION NO. 68685

BE IT RESOLVED by the Council of the City of San Diego, as follows:

That the matter of preservation of the flag raised at the Civic Center Building on December 24th, 1938, is hereby referred to the City Manager.

RESOLUTION NO. 68686

WHEREAS, as a result of a collision between a City-owned automobile and an automobile driven by Herbert W. McGuire, certain city property was damaged; and WHEREAS, the Pacific Indemnity Company has agreed to pay the sum of \$15.00 in full settlement of said damage; and WHEREAS, the Captain of the Traffic Division of the Police Department and the City Attorney have recommended the acceptance of said amount from the said Pacific Indemnity

City Attorney have recommended the acceptance of said amount from the said Pacific Indemnity Company; NOW, THEREFORE,

BE IT RESOLVED by the Council of the City of San Diego, as follows:

That the City Auditor and Comptroller of the City of San Diego be, and he is hereby authorized and empowered to accept the sum of \$15.00 in full payment and settlement of the damage to city property arising out of a collision between a City-owned automobile and an automobile driven by Herbert W. McGuire, which collision occurred on the 11th day of December, 1938, at Ebers and Green Streets, in the City of San Diego. Approved as to form by: D.L.Ault

Passed and adopted by the said Council of the said City of San Diego, California, this 27th day of December, 1938, by the following vote, to-wit: YEAS-Councilmen: Crandall, Wansley, Housh, Fish, Stannard, Siebert and Mayor Benbough NAYS-Councilmen: None ABSENT-Councilmen: None

ATTEST: P.J.BENBOUGH

Mayor of the City of San Diego, California J.M.ASHLEY

(SEAL) ·

City Clerk of the City of San Diego, California By CLARK M. FOOTE, JR

I HEREBY CERTIFY that the above and foregoing resolution was passed by the Council of the said City of San Diego, at the time and by the vote, above stated. J.M.ASHLEY

(SEAL)

City Clerk of the City of San Diego, California By CLARK M. FOOTE, JR

Deputy.

Deputy.

345

RESOLUTION NO. 68687

WHEREAS, as a result of a collision between a City-owned motorcycle and an automobile driven by H.L.Ferguson, of 1923 Central Avenue, Cheyenne, Wyoming, or 3055 Fourth Avenue, San Diego, certain city property was damaged; and

WHEREAS, H.L.Ferguson has agreed to pay the sum of \$26.00 in full settlement of said damage; and

WHEREAS, the Captain of the Traffic Division of the Police Department and the City Attorney have recommended the acceptance of said amount from the said H.L.Ferguson; NOW, THEREFORE,

BE IT RESOLVED by the Council of the City of San Diego, as follows:

That the City Auditor and Comptroller of the City of San Diego be, and he is here by authorized and empowered to accept the sum of \$26.00 in full payment and settlement of the damage to city property arising out of a collision between a City-owned motorcycle and an automobile driven by H.L.Ferguson, which collision occurred on the 9th day of December, 1938, at Sixth and Quince Streets, in the City of San Diego. Approved as to form by: D.L.AULT

Passed and adopted by the said Council of the said City of San Diego, California, this 27th day of December, 1938, by the following vote, to-wit: YEAS-Councilmen: Crandall, Wansley, Housh, Fish, Stannard, Siebert and Mayor Benbough NAYS-Councilmen: None ABSENT-Councilmen: None

ATTEST: P.J.BENBOUGH

Mayor of the City of San Diego, California J.M.ASHLEY

(SEAL)

By CLARK M. FOOTE, JR

Deputy. I HEREBY CERTIFY that the above and foregoing resolution was passed by the Council of the said City of San Diego, at the time and by the vote, above stated. J.M.ASHLEY

(SEAL)

City Clerk of the City of San Diego, California

City Clerk of the City of San Diego, California

By CLARK M. FOOTE, JR Deputy.

RESOLUTION NO. 68688

WHEREAS, during the construction of the City-County Administration Building on the Civic Center H.E.Moore has been employed jointly by the City of San Diego and the County of San Diego as Chief Inspector and Supervisor of Construction, and Superintendent of Landscaping of the grounds adjacent thereto; and

WHEREAS, the construction work on said building and the landscaping of the grounds thereof will be substantially completed during the month of December, and the services of the said Moore will not be required after December 31, 1938; NOW, THEREFORE,

BE IT RESOLVED by the Council of the City of San Diego, as follows:

That the services of H.E.Moore, as Chief Inspector and Supervisor of Construction of the Joint Administration Building on the Civic Center, and Superintendent of Landscaping of the grounds thereof, shall terminate on the 31st day of December, 1938, in so far as The City of San Diego is concerned.

BE IT FURTHER RESOLVED that there be and is hereby conveyed to the said H.E.Moore the appreciation of the City Council of the conscientious, able and efficient manner in which he has at all times discharged the duties and responsibilities of his said employment. Approved as to form by: H.B.DANIEL

Passed and adopted by the said Council of the said City of San Diego, California, this 27th day of December, 1938, by the following vote, to-wit: YEAS-Councilmen: Crandall, Wansley, Housh, Fish, Stannard, Siebert and Mayor Benbough NAYS-Councilmen: None ABSENT-Councilmen: None

ATTEST: P.J.BENBOUGH Mayor of the City of San Diego, California 346

(SEAL)

1938.

J.M.ASHLEY

City Clerk of the City of San Diego, California By CLARK M. FOOTE, JR

Deputy. I HEREBY CERTIFY that the above and foregoing Resolution wasepassed by the council of the said City of San Diego, at the time and by the vote, above stated. J.M.ASHLEY (SEAL) City Clerk of the City of San Diego, California

Deputy. I HEREB Y CERTIFY that the above and foregoing is a full, true and correct copy of Resolutions Nos. 68677 to 68688 inclusive of the Resolutions of the City of San Diego, California, as passed and adopted by the Council of said City on the 27th day of December,

> J.M&ASHLEY City Clerk of the City of San Diego, California

By CLARK M. FOOTE, JR

By_____ Nelen m. Willing Deputy.

RESOLUTION NO. 68689

BE IT RESOLVED by the Council of the City of San Diego, as follows:

That the appeal of E.M.Newlin, filed in the office of the City Clerk, January 3rd, 1939, under Document No. 311528, from the City Engineer's Assessment, made to cover the costs and expenses of paving Dwight Street, in said City, under Resolution of Intention No.68042, adopted by the Council on August 16th, 1938, be and the said appeal and all other appeals a hereby overruled and denied.

And the City Engineer's said assessment is hereby confirmed and approved, and the City Engineer of said City is hereby authorized and directed to attach his warrant thereto and record and issue the same in the manner and form provided by law. Said warrant shall bear date of this order.

RESOLUTION NO. 68690

BE IT RESOLVED by the Council of the City of San Diego, as follows:

That the appeal of J.A.Dennison, filed in the office of the City Clerk December 23rd, 1938, under Document No. 311459; and the appeal of A.H.Morrison, filed in the office of the City Clerk December 31st, 1938, under Document No. 311502, from the City Engineer's assessment for paving and otherwise improving Soria Drive, in said City, under Resolution of Intention No. 67896, adopted by the Council on July 19th, 1938, be and the said appeals and all other appeals are hereby overruled and denied.

And the City Engineer's said assessment is hereby confirmed and approved, and the City Engineer of said City is hereby authorized and directed to attach his warrant thereto and record and issue the same in the manner and form provided by law. Said warrant shall bear date of this order.

RESOLUTION NO. 68691

BE IT RESOLVED by the Council of the City of San Diego, as follows:

That the petition of Isadore Teacher, d.b.a. Pacific Jewelry & Naval Outfitting Co., contained in Document No. 311532, for permission to conduct an auction sale of jewelry at 939 - 4th Avenue, starting January 14th, 1939, and continuing for a period of thirty days, is hereby referred to the City Manager with power to act.

RESOLUTION NO. 68692

RESOLUTION DETERMINING THAT THE PROPOSED ASSESSMENT FOR THE IMPROVEMENT OF THE ALLEY IN BLOCK 146, UNIVER-SITY HEIGHTS, IN THE CITY OF SAN DIEGO, WILL NOT EXCEED THE LIMITATIONS OF THE SPECIAL ASSESSMENT INVESTIGATION, LIMITATION AND MAJORITY PROTEST ACT OF 1931 AND AMEND-MENTS THERETO.

WHEREAS, The City Engineer of the City of San Diego, California, did on the 10th day of November, 1938, file with the Clerk of the Council of said City a written report on the proposed improvement of the ALLEY IN BLOCK 146, UNIVERSITY HEIGHTS, within the limits and as particularly described in Resolution No. 68232, adopted by the Council of said City September 20, 1938, in conformity with the provisions of the Special Assessment Investigation, Limitation and Majority Protest Act of 1931 and amendments thereto; and

WHEREAS, all investigations and reports provided for by said Act in connection

with the said proposed improvement have been completed; NOW, THEREFORE BE IT RESOLVED by the Council of the City of San Diego, as follows: That the proposed assessment for the improvement of the ALLEY IN BLOCK 146, UNIVERSITY HEIGHTS, within the limits and as particularly described in said Resolution No. 68232, Will not exceed the limitations of the Special Assessment Investigation, Limitation and Majority Protest Act of 1931 and amendments thereto. BE IT FURTHER RESOLVED that the City Engineer is hereby authorized and directed to prepare the necessary plans and specifications for the grading, paving and otherwise improving of the Alley in Block 146, University Heights, in said City. Passed and adopted by the said Council of the said City of San Diego, California, this 3rd day of January, 1939, by the following vote, to-wit: YEAS-Councilmen: Wansley, Housh, Fish, Stannard, Siebert and Mayor Benbough NAYS-Councilmen: None ABSENT-Councilman: Crandall ATTEST: P.J.BENBOUGH Mayor of the City of San Diego, California J.M.ASHLEY City Clerk of the City of San Diego, California (SEAL) By CLARK M. FOOTE, JR Deputy. I HEREBY CERTIFY that the above and foregoing resolution was passed by the Council of the said City of San Diego, at the time and by the vote, above stated. J.M.ASHLEY City Clerk of the City of San Diego, California (SEAL) By CLARK M. FOOTE, JR Deputy.

RESOLUTION OF AWARD NO. 68693

GUY STREET RESOLVED that the Council of the City of San Diego, California, having in open session on the 20th day of December, 1938, opened, examined and publicly declared all sealed proposals or bids for the following work to be done and improvement to be made in said City, to-wit:

All the street work and improvement described in Resolution of Intention No. 68392, adopted by the Council on October 25, 1938, and on file in the office of the City Clerk of said City for the grading, surfacing and otherwise improving of GUY STREET, in the City of San Diego, California, within the limits and as particularly described in said Resolution of Intention.

For a particular description of the work reference is hereby made to said Resolution of Intention.

The costs and expenses of said work and improvement are to be assessed upon the district which is more particularly described in said Resolution of Intention.

The said Council determined that serial bonds extending over a period ending nine years from the second day of January next succeeding the fifteenth day of the next October following their date, bearing interest at the rate of six per cent. per annum, shall be issued to represent assessments of twenty-five dollars or more for the expenses of said work and improvement, as provided by the Improvement Act of 1911, and amendments thereto.

For further particulars, reference is hereby made to said Resolution of Intention. Said Council hereby rejects all of said proposals or bids, except the next herein mentioned, and hereby awards the contract for said work or improvement to the lowest, regular responsible bidder, to-wit: To GRIFFITH COMPANY at the prices named in its bid, for said work, on file in the office of the Clerk of said City of San Diego, to-wit:

| ÷+; | , on the mono office of the offic of baia offy of ban biogo, to |
|-----|--|
| | Excavation, per cubic yard, |
| | Embankment, per cubic yard, \$ 0.10 |
| | Sidewalk, per square foot, \$ 0.15 |
| | Standard curb, per lineal foot, \$ 0.60 |
| | Special curb, per lineal foot, \$ 0.35 |
| | Rock and oil surfacing, per square foot, \$ 0.08 |
| | Preparation of subgrade, per square foot, \$ 0.01 |
| | Corrugated iron pipe culvert, per lineal foot, \$ 1.40 |
| | Standard type E curb inlet, complete, |
| | Concrete for culvert outlet, per cubic yard, \$50.00 |
| | Standard wire link guard fence, per lineal foot, \$ 1.25 |
| | The City Clerk of said City is hereby directed to cause a notice |

The City Clerk of said City is hereby directed to cause a notice of this award to be published twice in the San Diego Sun, a daily newspaper published and circulated indsaid City, and hereby designated for that purpose by said Council.

Passed and adopted by the said Council of the said City of San Diego, California, this 3rd day of January, 1939, by the following vote, to-wit: YEAS-Councilmen: Wansley, Housh, Fish, Stannard, Siebert and Mayor Benbough NAYS-Councilmen: None

ABSENT-Councilman: Crandall

ATTEST: P.J.BENBOUGH

Mayor of the City of San Diego, California

(SEAL)

J.M.ASHLEY

City Clerk of the City of San Diego, California By CLARK M. FOOTE, JR

Deputy.

347

I HEREBY CERTIFY that the above and foregoing resolution was passed by the Council of the said City of San Diego, at the time and by the vote, above stated.

J.M.ASHLEY

(SEAL)`

City Clerk of the City of San Diego, California

By CLARK M. FOOTE, JR

Deputy.

RESOLUTION ORDERING WORK NO. 68694 ALLEY IN BLOCK 148, UNIVERSITY HEIGHTS.

RESOLVED, by the Council of the City of San Diego, California, that the public interest and convenience require the work hereinafter described to be done, and therefore the said Council hereby orders the following work to be done and improvement to be made in said City, to-wit:

All the street work and improvement described in Resolution of Intention No. 68519, adopted by the Council on November 22, 1938, and on file in the office of the City Clerk of said City for the grading, paving and otherwise improving of the ALLEY IN BLOCK 148, UNIVERSITY HEIGHTS, in the City of San Diego, California, within the limits and as particularly described in said Resolution of Intention.

For a particular description of the work reference is hereby made to said Resolution of Intention.

The costs and expenses of said work and improvement are to be assessed upon the district which is more particularly described in said Resolution of Intention. The said Council determined that serial bonds extending over a period ending nine years from the second day of January next succeeding the fifteenth day of the next October following their date, bearing interest at the rate of six per cent per annum, shall be issued to represent assessments of twenty-five dollars or more for the expenses of said work and improvement; as provided by the Improvement Act of 1911, and amendments thereto. For further particulars, reference is hereby made to said Resolution of Intention. The City Clerk of said City is hereby directed to post conspicuously for five (5) days, on or near the Council chamber door of the said Council, in the manner and form required by law, a notice, with specifications, together with a copy of the prevailing wage adopted by Resolution No. 68498, adopted on the 15th day of November, 1938, all of which is more particularly set forth in the Resolution of Intention, inviting sealed proposals or bids for doing the work ordered; and said Clerk is hereby directed to publish twice in the San Diego Sun a daily newspaper published and circulated in said City, and hereby designated for that purpose by said Council a notice inviting such proposals for doing the said work, and referring to the specifications and prevailing wage schedule posted or on file. Passed and adopted by the said Council of the said City of San Diego, California, this 3rd day of January, 1939, by the following vote, to-wit: YEAS-Councilmen: Wansley, Housh, Fish, Stannard, Siebert and Mayor Benbough NAYS-Councilmen: None ABSENT-Councilman: Crandall ATTEST: P.J.BENBOUGH

Mayor of the City of San Diego, California. J.M.ASHLEY City Clerk of the City of San Diego, California By CLARK M. FOOTE, JR Deputy.

(SEAL)

348I HEREBY CERTIFY that the above and foregoing resolution was passed by the Council of the said City of San Diego, at the time and by the vote, above stated. J.M.ASHLEY (SEAL) City Clerk of the City of San Diego, California By CLARK M. FOOTE, JR Deputy. RESOLUTION NO. 68695 RESOLUTION DIRECTING THE ASSESSMENT TO BE MADE AND SIGNED BY THE CITY ENGINEER - ALLEY IN BLOCK 148, UNIVERSITY HEIGHTS. WHEREAS, The Council of the City of San Diego, did on the 22nd day of November, 1938, pass Resolution of Intention No. 68519, ordering certain work and improvements to be made in pursuance of proceedings taken under the "Improvement Act of 1911", and which are described in said Resolution of Intention, reference to said Resolution being hereby expressly made for further particulars; and WHEREAS, said Council desires that the assessment hereafter to be made in the proceeding shall be made and signed by the City Engineer; NOW, THEREFORE, BE IT RESOLVED by the Council of the City of San Diego, as follows: That the assessment hereafter to be made, covering cost and expenses of the work to be done and improvement to be made, as described in said Resolution of Intention No. 68519, shall be made and signed by the City Engineer instead of by the Superintendent of Streets of said City. Passed and adopted by the said Council of the said City of San Diego, California, this 3rd day of January, 1939, by the following vote, to-wit: YEAS-Councilmen: Wansley, Housh, Fish, Stannard, Siebert and Mayor Benbough NAYS-Councilmen: None ABSENT-Councilman: Crandall ATTEST: P.J.BENBOUGH Mayor of the City of San Diego, California. J.M.ASHLEY (SEAL) City Clerk of the City of San Diego, California By **GLARK M. FOOTE**, JR Deputy. I HEREBY CERTIFY that the above and foregoing resolution was passed by the Council of the said City of San Diego, at the time and by the vote, above stated. J.M.ASHLEY (SEAL) City Clerk of the City of San Diego, California By CLARK M. FOOTE, JR Deputy. RESOLUTION NO. 68696 RESOLUTION DIRECTING THE WORK TO BE DONE UNDER THE DIR-ECTION OF THE CITY ENGINEER - ALLEY IN BLOCK 148, UNIVER-SITY HEIGHTS. WHEREAS, the Council of the City of San Diego did, on the 22nd day of November, 1938, pass its Resolution of Intention No. 68519 to order certain work to be done and im-provement to be made in the ALLEY IN BLOCK 148, UNIVERSITY HEIGHTS, which Resolution of Intention is hereby expressly referred to for further particulars, and said Council did there after on the 3rd day of January, 1939, duly pass its Resolution Ordering Work No. 68694, ordering said work to be done and said improvement to be made in said Alley in Block 148, University Heights, which said Resolution Ordering Work is also hereby referred to for further particulars; and WHEREAS, said Council desires that said work be done under the direction of the City Engineer of said City; NOW, THEREFORE, BE IT RESOLVED by the Council of the City of San Diego, as follows: That said Council does hereby direct that the aforesaid work shall be done under the direction of the City Engineer of said City, and the materials used shall comply with said specifications and be to the satisfaction of said City Engineer, instead of the Superintendent of Streets' of said City. Passed and adopted by the said Council of the said City of San Diego, California, this 3rd day of January, 1939, by the following vote, towwit: YEAS-Councilmen: Wansley, Housh, Fish, Stannard, Siebert and Mayor Benbough NAYS-Councilmen: None ABSENT-Councilman: Crandall ATTEST: P.J.BENBOUGH Mayor of the City of San Diego, California J.M.ASHLEY (SEAL) City Clerk of the City of San Diego, California

By CLARK M. FOOTE, JR Deputy. I HEREBY CERTIFY that the above and foregoing resolution was passed by the Council of the said City of San Diego, at the time and by the vote, above stated. J.M.ASHLEY (SEAL) City Clerk of the City of San Diego, California By CLARK M. FOOTE, JR Deputy.

RESOLUTION NO. 68697

APPOINTING TIME AND PLACE FOR HEARING PROTESTS, AND DIRECTING CLERK TO GIVE NOTICE OF SAID HEARING.

UNIVERSITY AVENUE LIGHTING DISTRICT NO. 2.

WHEREAS, the City Engineer of the City of San Diego, California, having made and filed on the 21st day of December, 1938, with the Clerk of the Council of said City of San Diego, a report, in writing, as required by Resolution of Intention No. 68565, adopted by said Council on the 29th day of November, 1938, and on file in the office of the City Clerk of said City, and said Clerk having presented the said report to said Council for consideration, and said report appearing in all particulars to be in the form and substance required by law, NOW, THEREFORE,

BE IT RESOLVED by the Council of the City of San Diego, as follows:

That Tuesday, the 31st day of January, 1939, at 10:00 o'clock in the fore noon of said day, and the Council Chamber on the third floor of the City Hall, in said City of San Diego, be, and the same hereby are, appointed as the time and place for hearing protests in relation to the following proposed improvement, to-wit:

The furnishing of electric current for the lighting of the ornamental street lights located on the curb lines of the following streets in the City of San Diego, Cali-

349fornia, to-wit: FOURTH AVENUE, between the south line of Washington Street and the north line of Robinson Avenue; FIFTH /AVENUE, between the south line of University Avenue and the north line of Robinson Avenue; UNIVERSITY AVENUE, between the easterly line of Third Avenue and the westerly line of Park Boulevard. Such furnishing of electric current shall be for a period of one year from and in cluding March 16, 1939, to-wit, to and including March 15, 1940. And said Clerk of said Council is hereby directed to cause to be conspicuously posted along all streets and parts of streets and other public places and rights of way own ed or held by said City where any work or improvement described in said Resolution of Inten tion is to be done or made, notices of the passage of said Resolution of Intention and of the filing of said report, in the manner and in the form required by law, and shall also cause a notice similar in substance to be published by two consecutive insertions in the San Diego Sun, a daily newspaper published and circulated in the City of San Diego, said newspaper being hereby designated by said Council for that purpose. And said Clerk is hereby further directed to post and publish the said notice, as above provided, at least ten days before the date set for the hearing of said protests. Passed and adopted by the said Council of the said City of San Diego, California, this 3rd day of January, 1939, by the following vote, to-wit: YEAS-Councilmen: Wansley, Housh, Fish, Stannard, Siebert and Mayor Benbough NAYS-Councilmen: None ABSENT-Councilman: Crandall ATTEST: P.J.BENBOUGH Mayor of the City of San Diego, California J.M.ASHLEY (SEAL) City Clerk of the City of San Diego, California By CLARK M. FOOTE, JR Deputy. I HEREBY CERTIFY that the above and foregoing resolution was passed by the Council of the said City of San Diego, at the time and by the vote, above stated. J.M.ASHLEY City Clerk of the City of San Diego, California (SEAL) By CLARK M. FOOTE, JR Deputy. RESOLUTION NO. 68698 AUTHORIZING THE TERMINATION OF A CERTAÍN TIDELAND LEASE BETWEEN THE CITY OF SAN DIEGO AND H.M.GOLDMAN, DATED JANUARY 15, 1931 ON FILE IN THE OFFICE OF THE CITY CLERK OF SAID CITY AS DOCUMENT NO. 267089. WHEREAS, The City of San Diego, acting by and through the Harbor Commission of said City, did heretofore on the 15th day of January, 1931, as lessor, enter into a lease with H.M.Goldman, as lessee, for a period of years ending on the 15th day of January, 1941, which said lease is on file in the office of the City Clerk of said City as Document No. 267089; and WHEREAS, the said H.M.Goldman desires to surrender said lease and all his right, title and interest thereunder to the City, and the City desires to accept such surrender and terminate said lease, in order to enter into a new lease for the same premises with the Sunset Oil Company; NOW, THEREFORE, BE IT RESOLVED by the Council of the City of San Diego, as follows: That the Harbor Commission of the City of San Diego be, and it is hereby authorized to accept a surrender from H.M.Goldman of all his right, title and interest in the lease hereinabove described, and to terminate and cancel said lease. Approved as to form by: H.B.DANIEL Passed and adopted by the said Council of the said City of San Diego, California, this 3rd day of January, 1939, by the following vote, to-wit: YEAS-Councilmen: Wansley, Housh, Fish, Stannard, Siebert and Mayor Benbough NAYS-Councilmen: None ABSENT-Councilman: Crandall ATTEST: P.J.BENBOUGH Mayor of the City of San Diego's California J.M.ASHLEY (SEAL) City Clerk of the City of San Diego, California By CLARK M. FOOTE, JR Deputy. I HEREBY CERTIFY that the above and foregoing resolution was passed by the Council of the said City of San Diego, at the time and by the vote, above stated. J.M.ASHLEY

(SEAL)

City Clerk of the City of San Diego, California By CLARK M. FOOTE, JR Deputy.

RESOLUTION NO. 68699

WHEREAS, the Harbor Commission of the City of San Diego, pursuant to the powers vested in said Commission by Section 54 of the Charter of said City, has entered into a lease of certain portions of the tidelands with SUNSET OIL COMPANY, a corporation, for a period of five (5) years beginning on the 1st day of January, 1939, upon the terms and con-ditions contained in the form of lease, copy of which is hereto attached and made a part of this resolution; NOW, THEREFORE, BE IT RESOLVED by the Council of the City of San Diego, as follows:

That said lease, copy of which is hereto attached, between the Harbor Commission of the City of San Diego and Sunset Oil Company, a corporation, be, and the same is hereby in all respects ratified, confirmed and approved.

BE IT FURTHER RESOLVED that the City Clerk be, and he is hereby directed to cause certified copies of this resolution to be attached to the original and duplicate original of said lease.

Approved as to form by: H.B.DANIEL

LEASE

THIS INDENTURE OF LEASE, made and entered into this _____ day of ____ _, 193___, by and between THE CITY OF SAN DIEGO, a municipal corporation in the County of San Diego, State of California, acting by and through the Harbor Commission of said City, as Lessor, hereinafter sometimes called the City, and SUNSET OIL COMPANY, a corporation, hereinafter designated as the Lessee, WITNESSETH:

That the City, Lessor as aforesaid, does by these presents demise and let unto the Lessee, upon the terms and conditions, and for the purposes and uses hereinafter recited,

and the Lessee hereby hires and accepts from the City, upon the terms and conditions and for the uses and purposes hereinafter recited, all those lands bordering and extending into the Bay of San Diego, and being a portion of those lands conveyed to The City of San Diego by the State of California under the provisions of that certain Act of the Legislature, entitled, "An Act conveying certain tidelands and lands lying under inland navigable waters situated in the Bay of San Diego to the City of San Diego, in furtherance of navigation and commerce and the fisheries, and providing for the government, management and control thereof," approved on the first day of May, 1911, and as subsequently amended, more particularly described as follows, to-wit:

particularly described as follows, to-wit: Beginning at the point of intersection of the southwesterly line of Atlantic Street with the southeasterly line of Juniper Street, said point being the most northerly corner of Block 4, Municipal Tideland Subdivision Tract No. 1, according to the map thereof filed in the office of the City Clerk of the City of San Diego and numbered Document No. 93116; thence southwesterly along the southeasterly line of Juniper Street a distance of 8 feet to the true point of beginning; thence southeasterly on a line parallel to and distant 8 feet southwesterly from the southwesterly line of Atlantic Street a distance of 100 feet to a point; thence southwesterly on a line parallel to and distant 100 feet southeasterly from the southeasterly line of Juniper Street a distance of 45 feet to a point; thence northwesterly on a line parallel to and distant 53 feet southwesterly from the southwesterly line of Atlantic Street a distance of 100 feet to a point on the southeasterly line of Juniper Street; thence northeasterly along the southeasterly line of Juniper Street a distance of 45 feet to the true point or place of beginning, containing 4500 square feet, or 0.1033 acres, of land.

The lands hereinabove described being shown on the map or plat attached hereto, marked Exhibit "A", and made a part of this lease.

TO HAVE AND TO HOLD the said premises and each and every parcel thereof unto the said Lessee, for the period of five (5) years, beginning on the _____ day of _____, 193_, and ending on the _____ day of _____, 194__, unless sooner terminated as herein provided, at the following rentals:

A sum of money equal to six cents (6φ) per square foot per year, payable in advance on the first day of each and every month during said term.

It is agreed and understood that portions of the leased premises may be used by subtenants, and that concessions may be granted by the Lessee, without further consent of the Lessor; but it is further understood and agreed that neither the whole nor any part of this lease shall be assigned so as to relieve the Lessee herein mentioned, without the consent of the Harbor Commission evidenced by resolution duly adopted; and provided, further, that said Lessee shall remain as fully obligated to the Lessor as if this consent to sublease or to grant concessions did not exist.

The Council of said City and the Harbor Commission of said City and the people of said City hereby reserve the right and privilege to annul, change or modify this lease if and when the leased property shall be needed for public use, upon the payment to said Lessee of reasonable compensation for damages occasioned by said annulment, change or modification. The reasonable compensation herein provided to be paid to the Lessee shall be based upon and limited to compensation for the actual value of such buildings, structures and physical improvements placed upon the demised premises by the lessee as are required, authorized or permitted under the terms of this lease, and shall not be held to include compensation to said Lessee for any damage to, interference with, or loss of business or franchise occasioned by any such amendment, change or modification.

In addition to the foregoing provisions, it is hereby agreed by the parties to this lease that the same is granted and accepted upon the further terms and conditions hereinafter provided, to-wit:

(1) That the demised premises shall be used only for the purpose of erecting, constructing, conducting and maintaining thereon a gasoline and oil service station, for the servicing and repair of automobiles, the sale of automobile parts and accessories, gasoline and oil, tires, batteries and other goods, wares and merchandise ordinarily handled by service stations; together with the right to construct such building or buildings as may be necessary or convenient for conducting and carrying on such business or businesses.

(2) That all plans for buildings, structures, and other improvements erected or placed upon said leased premises shall comply with all the ordinances and regulations of ω The City of San Diego, and shall be subject to the approval of the Harbor Commission and the Planning Commission of said City. That at no time during the life of this lease shall signs: or billboards be erected or maintained on said leased property except for the purpose of advertising such products, goods, wares or merchandise as are hereby permitted to be handled or sold on the leased premises.

(3) Prior to the expiration of the term of this lease the Lessee may remove, and within thirty (30) days from the termination or cancellation of this lease shall remove, any and all structures and equipment, whether affixed to the soil or not, erected or placed by the Lessee upon said premises, at its own cost and expense, but if the same are not so removed they shall become the property of the Lessor without cost.

(4) At no time during the life of this lease shall The City of San Diego be required to make any improvement on or for the benefit of the said leased lands hereinabove described.

(5) In the event the Lessee shall fail to fulfill in any manner the uses and purposes for which the said premises are leased, as above stated, or shall fail or refuse to perform the obligations by it under this lease undertaken, and shall persist in any such failure or refusal for a period of thirty (30) days after receiving notice from the Lessor requiring it to comply with the provisions of this lease in any and all respects wherein the Lessee may be in default, then and in that event this lease shall terminate, and said Lessee shall have no further rights hereunder, and the said Lessee shall thereupon forthwith remove from said premises, and shall have no further right or claim thereto, and that the said City shall immediately thereupon, without recourse to the courts, have the right to take possession of said premises, in accepting this lease, hereby acknowledges the right of said City to take possession of said premises immediately upon the neglect or refusal of said Lessee to comply with the terms and conditions hereinbefore mentioned.

(6) That the Lessee, upon the payment of the first installment of rent, as herein provided, and the execution of this lease, shall be placed in possession, and upon the faith ful and timely performing and observing of all the covenants and conditions herein contained the Lessee may peaceably hold and enjoy the said premises during the said term without any interruption by the Lessor, subject to the terms of this lease.

(7) Reference is hereby made to all laws as now existing, and as hereafter amended or enacted, applicable to the leasing of tidelands by the City of San Diego, and by such reference all restrictions or conditions imposed or reservations made thereby are made a part of this lease, with like effect as though the same were expressly set forth herein.

It is further understood and agreed that at the expiration of the term of this lease, if the Lessee shall have faithfully performed all the terms, conditions and obligations of this lease, it shall be entitled to an extension of said term for an additional period of five (5) years, upon the same terms and conditions as are herein contained, save only that the amount of rental to be paid for such extended term of five (5) years shall be a sum of money equal to eight cents (8ϕ) per square foot per year, plus one cent (1ϕ) per gallon upon all gasoline over and above 5000 gallons, sold by the Lessee at the leased premises each month. If the Lessee shall desire and intend to avail itself of the right herein reserved to such extended term, it shall notify the City in writing thereof at least ninety (90) days prior to the expiration of the five-year term of this lease. The failure of the Lessee so to do shall relieve the City from any obligation to make such extension.

IN WITNESS WHEREOF, a majority of the members of the Harbor Commission of the City of San Diego, acting for and on behalf of said City, have hereunto subscribed their names as and for the act of said City, and the said Sunset Oil Company, Lessee as aforesaid, has caused this instrument to be executed, and its corporate name and seal to be hereunto affixed by its proper officers, the day and year first hereinabove written.

This instrument is executed in duplicate, both of which shall be deemed originals. THE CITY OF SAN DIEGO Bv Members of the Harbor Commission of the City of San Diego. SUNSET OIL COMPANY ATTEST: By I hereby approve the form of the foregoing Lease, this 29th day of December,1938. D.L.AULT, City Attorney By H.B.Daniel, Assistant City Attorney. Passed and adopted by the said Council of the said City of San Diego, California, this 3rd day of January, 1939, by the following vote, to-wit: YEAS-Councilmen: Wansley, Housh, Fish, Stannard, Siebert and Mayor Benbough NAYS-Councilmen: None ABSENT-Councilman: Crandall ATTEST: P.J.BENBOUGH Mayor of the City of San Diego, California J.M.ASHLEY City Clerk of the City of San Diego, California (SEAL) By CLARK M. FOOTE, JR Deputy. I HEREBY CERTIFY that the above and foregoing resolution was passed by the Council of the said City of San Diego, at the time and by2the vote, above stated. J.M.ASHLEY City Clerk of the City of San Diego, California (SEAL) By CLARK M. FOOTE, JR Deputy. RESOLUTION NO. 68700 BE IT RESOLVED by the Council of the City of San Diego, as follows: That the Director of Public Works is hereby authorized to paint a red setback zone of three feet on the south end of a driveway at 629 - 8th Avenue. That a loading and unloading zone of nine feet is hereby established at 629 -8th Avenue, just south of the setback zone mentioned above. RESOLUTION NO. 68701 BE IT RESOLVED by the Council of the City of San Diego, as follows: That a loading and unloading zone of eighteen feet be, and it is hereby established on the south side of E Street, midway between 9th and 10th Avenues.

RESOLUTION NO. 68702

BE IT RESOLVED by the Council of the City of San Diego, as follows: That the Director of Public Works is hereby authorized to paint a red setback zone of five feet on the east side of Sixth Avenue, south of the first driveway north of B Street.

That a loading and unloading zone of nine feet is hereby established on the east side of Sixth Avenue, just south of the setback zone mentioned above.

R E S O L U T I O N NO. 68703 BE IT RESOLVED by the Council of the City of San Diego, as follows: That the loading and unloading zone formerly used by the American Railway Express Company, and others, at 1210 Third Avenue, is hereby abolished.

RESOLUTION NO. 68704

BE IT RESOLVED by the Council of the City of San Diego, as follows:

That the deed of V.R./Shelley and Sara Shelley, executed in favor of the City of San Diego, bearing date December 17, 1938, conveying to said City an easement and right of way for sewer purposes through, along and across Lot 17, in Block C of Sterlingworth, according to official map thereof No. 1526, filed in the office of the County Recorder of San Diego County, California, January 29, 1913, be, and the same is hereby accepted on the conditions therein expressed;

And the City Clerk of said City is hereby authorized and directed to file the said deed of record in the office of the County Recorder of San Diego County, California, together with a certified copy of this resolution.

RESOLUTION NO. 68705

REQUESTING THE FEDERAL EMERGENCY ADMINISTRATION OF PUBLIC WORKS TO GRANT AN EXTENSION OF TIME FOR THE COMPLETION OF FEDERAL WORKS PROJECT CALIF. 1596-F.

WHEREAS, heretofore, to-wit, on the 29th day of July, 1938, the City of San Diego entered into a contract with M.H.Golden, for the construction of Police Headquarters, City Jail and Court Rooms, together with facilities necessary or convenient in connection therewith, which said contract was approved by the Regional Director of the Public Works Administration on July 30, 1938; and construction work under said contract was begun August 1, 1938; and

WHEREAS, the time of completion stated in said contract is 180 calendar days from and after the date of commencement of the work; and

WHEREAS, the physical percentage of the work completed to the date of this resolution is Fifty-three (53) per cent; and WHEREAS, an extension of time as hereinafter requested will not in any wise affect any of the other contractors working on the project, nor will such extension affect the project as a whole; nor will such extension have any effect upon the items in the standard classification of the project costs; nor will such extension have any effect upon the sureties' obligation under the contractor's performance bond, which said bond specifically states:

"And the surety, for value received, hereby stipulates and agrees that no change, extension of time, alteration or addition to the terms of the contract or to the work to be performed thereunder, or the specifications accompanying the same, shall in any wise affect its obligations on this bond, and it does hereby waive notice of any such change, extension of time, alteration or addition to the terms of the contract or to the work or to the specifications."

and, WHEREAS, for the reasons hereinafter recited it is necessary to request that the revised completion date of the contract be Two Hundred & Seventy (270) calendar days from and after the date of commencement of construction, instead of 180 calendar days from and after the date of commencement of construction; and

WHEREAS, by the provisions of paragraph 11, page 56, of said contract documents it is provided as follows:

"11. Failure to Complete the Work Within the Time Agreed Upon. - Should the Contractor fail to complete the work, or any part thereof, within the time agreed upon in the Contract, or within such extra time as may have been allowed for delays by extensions granted as provided in the Contract, a deduction of One Hundred Dollars (\$100.00) per day will be made for each and every day, including Sundays and holidays, that the Contract remains uncompleted after the date required for completion. Said amounts are hereby agreed upon as liquidated damages for loss to the City of San Diego, California, on account of the expense due to the employment of architects, engineers, inspectors and other employees after the expiration of the time for completion, and on account of the value of the use and occupation of the structure dependent thereon, and will be deducted from any money due the Contractor under his contract, and the Contractor and his sureties shall be liable for any excess."

and,

WHEREAS, the extension of time hereby requested is unavoidably required for the following reasons, to-wit:

That during the course of the construction work it became necessary from time to time for the City of San Diego to make certain change orders affecting the work, each of which said change orders were duly approved by the Public Works Administration, and were promptly complied with by the contractor, and that each of said change orders necessarily imposed upon the contractor additional work and involved delay in the construction of the project.

That the specification for general wall construction in the contract documents required a patented concrete wall unit to be used, the manufacture and sale of which said patented article is rigidly controlled, and that there is but one authorized source in this district from which the same can be procured; and notwithstanding the fact that prior to entering into said contract the said M.H.Golden had received commitments for the furnishing of said patented concrete blocks in sufficient quantities to meet his schedule of construct ion requirements from the company authorized to manufacture and sell the same in this district, the fact developed after construction work had started that this company was unable to furnish said blocks in sufficient quantity or as rapidly as had been agreed by it to meet said Golden's construction requirements, and that as a result thereof and through no fault of said contractor he suffered unavoidable delay; and

WHEREAS, it is provided in paragraph 53, page 77, of said contract documents as follows:

"53. Delays. - If the Contractor be delayed in the completion of the work by any act or neglect of the Owner or the Architect, or of any employee of either, or by any other Contractor employed by the Owner, or by changes ordered in the work, or by strikes, lockouts, fire, unusual delay by common carriers, unavoidable casualties or any causes beyond the Contractor's control, or by delay authorized by the Architect, or by any cause which the Architect shall decide to justify the delay, then the time of completion shall be extended for such reasonable time as the Architect may decide.

No such extension shall be made for delay occurring more than seven days before claim therefor is made in writing to the Architect. In the case of continuing cause of delay, only one claim is necessary."

and,

WHEREAS, said contractor M.H.Golden has made due written claims for extension of time for delays occasioned by changes ordered in the work by the ^City, and the Architects have recommended the granting of extensions of time totalling the extension herein requested; NOW, THEREFORE,

BE IT RESOLVED by the Council of the City of San Diego, as follows:

352

That the Federal Emergency Administration of Public Works be, and it is hereby requested to authorize a revised completion date of Federal Works Project Calif. 1596-F of Two Hundred & Seventy (270) calendar days from and after the date of commencement of construction, instead of the present required completion date of 180 calendar days from and after the date of commencement of construction.

BE IT FURTHER RESOLVED that by reason of the circumstances set forth in the preamble to this resolution, The City of San Diego, in event the extension of time herein requested be granted, will waive the provision of said contract imposing upon the contractor as liquidated damages the sum of One hundred dollars (\$100.00) per day for failure to complete the contract within the original construction period of 180 dalendar days, and will not exact such penalty unless the contractor should fail to complete the work within such period of time as may be authorized by said Administration.

BE IT FURTHER RESOLVED that the City Manager of the City of San Diego be, and he is hereby authorized and directed to furnish to said Federal Emergency Administration of Public Works all detailed information, data and documents in support of this request for time extension that may be required by said Administration.

Presented by: R.W.FLACK

Approved as to form by: H.B.DANIEL

Passed and adopted by the said Council of the said wity of San Diego, California, this 3rd day of January, 1939, by the following vote, to wit: YEAS-Councilmen: Wansley, Housh, Fish, Stannard and Siebert

NAYS-Mayor: Benbough

ABSENT-Councilman: Crandall

ATTEST: P.J.BENBOUGH

Mayor of the City of San Diego, California J.M.ASHEEY City Clerk of the City of San Diego, California By CLARK M. FOOTE, JR

Deputy.

(SEAL)

I HEREBY CERTIFY that the above and foregoing resolution was passed by the Council of the said City of San Diego, at the time and by the vote, above stated. J.M.ASHLEY (SEAL) City Clerk of the City of San Diego, California By CLARK M. FOOTE, JR Deputy. RESOLUTION NO. 68706 BE IT RESOLVED by the Council of the City of San Diego, as follows: That permission be, and it is hereby granted to Layman Lightfoot, 7010 El Cajon Boulevard, to break the curbing and install driveways at intervals for a total of ninety feet, to accomodate a number of garages on the north side of Adams Avenue, near Arizona Street. RESOLUTION NO. 68707 BE IT RESOLVED by the Council of the City of San Diego, as follows: That the petition of Bertha Alexander, et al., contained in Document No. 311496, for fifteen minute parking limit on the south side of E Street, between 9th and 10th Avenues, is hereby denied. RESOLUTION NO. 68708 BE IT RESOLVED by the Council of the City of San Diego, as follows: That the letter from George Bennett, 444 G Street, regarding coin-operated musical instruments, is hereby referred to Councilman Bruce R. Stannard, to work with the City Manager and the City Attorney; to bring in an ordinance regulating and licensing musical instruments, for action at next Tuesday's Council meeting. RESOLUTION NO. 68709 BE IT RESOLVED by the Council of the City of San Diego, as follows: That the application of the San Diego Electric Railway Company, contained in Document No. 311461, for changing locations of Bus Loading Zones and removing a number of street car loading zone markers, is hereby granted in its entirety. The City Attorney is hereby authorized and directed to prepare the necessary papers to effect the changes requested. RESOLUTION NO. 68710 BE IT RESOLVED by the Council of the City of San Diego, as follows: That the City Manager is hereby requested to contact officials of the San Diego Electric Railway Company in an attempt to secure added transportation service to the Civic Center Building. RESOLUTION NO. 68711 BE IT RESOLVED by the Council of the City of San Diego, as follows: That Document No. 311520, a communication from the Municipal Traffic Commission recommending a "No Parking" zone on the south side of C Street, east of 16th Street, is hereby hereby referred to the City Attorney for preparation of the necessary resolution or ordinance. RESOLUTION NO. 68712 WHEREAS, it appears by a communication from Associated Architects and H.E.Moore, Chief Inspector for the City and County, dated December 30th, 1938, on file with the City Clerk, and filed with the Board of Supervisors on January 3rd, 1939, that the work to be

performed by Fielding Electric, under its contract for furnishing and installing complete the electrical fixtures in the City and County Administration Building, Civic Center, San Diego, California, which said contract is dated August 16, 1938, and is on file in the office of the City Clerk of said City as Document No. 309646, and is also on file in the office of the Board of Supervisors, has been performed and completed in accordance with the plans, drawings and specifications therefor to the satisfaction of the Associated Architects and said Chief Inspector in charge of and having supervision over the performance of said work, and the acceptance thereof by the City and County is recommended by them; NOW, THERE-FORE.

BE IT RESOLVED by the Council of the City of San Diego, as follows:

That the materials furnished and work performed in furnishing and installing com-

plete the electrical fixtures in the San Diego City and County Administration Building, Civic Center, San Diego, California, by Fielding Electric, the contractor under said con-tract, be, and the same are hereby accepted by the City of San Diego.

BE IT FURTHER RESOLVED that any and all moneys withheld from said contractor under the provisions of said contract shall be payable at the time, in the manner, upon the condi-tions, and subject to the provisions, all as set forth in Paragraph LXIII, Page A-21, of the General Conditions of said Contract Specifications.

BE IT FURTHER RESOLVED, that the City Clerk be, and he is hereby instructed, immediately upon the adoption by the Board of Supervisors of the County of San Diego of a resolution of acceptance similar to this resolution, to execute and file jointly with the County Clerk for record, or cause to be filed for record, on behalf of the City of San Diego and the County of San Diego, with the County Recorder of said County a notice of the comple-tion and acceptance of said contract work by said City and said County.

BE IT FURTHER RESOLVED that this resolution shall be null and void, and of no force and effect, unless and until the Board of Supervisors of the County of San Diego shall have passed and adopted a resolution identical in substance and effect. Presented by: JOHN S. SIEBERT

Approved as to form by: H.B.DANIEL

Passed and adopted by the said Council of the said City of San Diego, California, this 3rd day of January, 1939, by the following vote, to-wit: YEAS-Councilmen: Wansley, Housh, Fish, Stannard, Siebert and Mayor Benbough NAYS-Councilmen: None

,

ABSENT-Councilman: Crandall

ATTEST: P.J.BENBOUGH Mayor of the City of San Diego, California J.M.ASHLEY City Clerk of the City of San Diego, California By CLARK M. FOOTE, JR Deputy

(SEAL)

I HEREBY CERTIFY that the above and foregoing resolution was passed by the Council of the said City of San Diego, at the time and by the vote, above stated. J.M.ASHLEY (SEAL) City Clerk of the City of San Diego, California

By CLARK M. FOOTE, JR

Deputy.

RESOLUTION NO. 68713

WHEREAS, it appears by a communication from the Associated Architects and H.E. Moore, chief Inspector for the City and County, dated December 30, 1938, on file with the City Clerk, and filed with the Board of Supervisors on January 3rd, 1939, that the work to be performed by O.B.McClintock Company, a corporation, under its contract for furnishing and installing the burglar alarm systems in the San Diego City and County Administration Building, Civic Center, San Diego, California, which said contract is dated August 16,1938, and is on file in the office of the City Clerk of said City as Document No. 309645, and is also on file in the office of the Board of Supervisors, has been performed and completed in accordance with the plans, drawings and specifications therefor to the satisfaction of the Associated Architects and said Chief Inspector in charge of and having supervision over the performance of said work, save and except that portion of the burglar alarm equipment which is to be attached to the counters and fixtures in the County Treasurer's Office, the installation of which cannot be made until said fixtures and counters are installed and in place, which will be at some date in the near future; and

WHEREAS, the cost of said work will not exceed the sum of one hundred dollars (\$100.00), and the O.B.McClintock Company has in writing agreed to perform the same whenever required and permitted to do so; and

WHEREAS, said Associated Architects have recommended that said contract work be accepted, subject to said agreement, and that the sum of one hundred dollars (\$100.00) be withheld from the final payment due to the contractor until such time as said unfinished portion of the work in the County Treasurer's Office shall be performed; NOW, THEREFORE,

BE IT RESOLVED by the Council of the City of San Diego, as follows:

That the materials furnished and work performed in furnishing and installing the burglar alarm systems in the San Diego City and County Administration Building, Civic Center, San Diego, California, by O.B.McClintock Company, the contractor under said contract, be, and the same are hereby accepted by the City of San Diego, subject, however, to the performance by said contractor of the installation of that portion of the Burglar alarm equipment which is to be attached to the counters and fixtures in the County Treasureras Office, whenever said contractor is required and permitted so to do, and that the sum of one hundred dollars (\$100.00) be withheld from the final payment due to the contractor until said work is satisfactorily performed.

BE IT FURTHER RESOLVED that any and all moneys withheld from said contractor under the provisions of said contract shall be payable at the time, in the manner, upon the conditions and subject to the provisions, all as set forth in paragraph LXIII, page A-21, of the General Conditions of said contract specifications, save and except the sum of one hundred dollars (\$100.00), hereinabove provided to be withheld.

BE IT FURTHER RESOLVED, that the City Clerk be, and he is hereby instructed immediately upon the adoption by the Board of Supervisors of the County of San Diego of a resolution of acceptance similar to this resolution, to execute and file jointly with the County Clerk for record, or cause to be filed for record, on behalf of the City of San Diego and the County of San Diego, with the County Recorder of said County a notice of the completion and acceptance of said contract work by said City and said County.

BE IT FURTHER RESOLVED that this resolution shall be null and void, and of no force and effect, unless and until the Board of Supervisors of the County of San Diego shall have passed and adopted a resolution identical in substance and effect. Presented by: JOHN S. SIEBERT

Approved as to form by: H.B.DANIEL

Passed and adopted by the said Council of the said City of San Diego, California, this 3rd day of January, 1939, by the following vote, to-wit: YEAS-Councilmen: Wansley, Housh, Fish, Stannard, Siebert and Mayor Benbough NAYS-Councilmen: None ABSENT-Councilman: Crandall

ATTEST: P.J.BENBOUGH

By CLARK M. FOOTE, JR

Mayor of the City of San Diego, California. J.M.ASHLEY City Clerk of the City of San Diego, California

(SEAL)

Deputy. I HEREBY CERTIFY that the above and foregoing resolution was passed by the Council of the said City of San Diego, at the time and by the vote, above stated.

(SEAL)

City Clerk of the City of San Diego, California

J.M.ASHLEY

. By CLARK M. FOOTE, JR .

Deputy.

RESOLUTION NO. 68714

BE IT RESOLVED by the Council of the City of San Diego, as follows: That Document No. 311524, a communication from the Civic Center Building Committe recommending finishing the Ground Floor as far as the money in the Completion Construction Fund will permit, is hereby referred to the City Attorney. It is requested that he confer with the District Attorney and the Board of Supervisors and attempt to submit to arbitration (preferably with three judges as arbitrators) the matter of legal rights of the Civic Center Fund; the decision of the arbitrators to be accepted.

RESOLUTION NO. 68715

BE IT RESOLVED by the Council of the City of San Diego, as follows:

That the City Manager is hereby authorized to enter into contracts for water bill collection at Sixth and Broadway, with the Bank of America; at Fifth and Market, with the Bank of America; at 30th and University, with the First National Bank; and at Sampson and Logan, with the Bank of America.

RESOLUTION NO. 68716

BE IT RESOLVED by the Council of the City of San Diego, as follows:

That the matter of the County of San Diego and the City of San Diego participating in the expense of oiling streets adjoining the Civic Center Building is hereby referred to the City Manager.

RESOLUTION NO. 68717

BE IT RESOLVED by the Council of the City of San Diego, as follows: That Councilman Bruce R. Stannard is hereby authorized to go to Sacramento at the City's expense to attnd the Streets and Highways Committee of the League of California Municipalities meeting on January 7th; regarding the endorsement of a bill concerning the prima facie responsibility of registered owners of cars parked in 2 violation of local ordinances; and to attempt to secure the passage of said bill.

I HEREBY CERTIFY that the above and foregoing is a full, true and correct copy of Resolutions Nos. 68689, 68690, 68691, 68692, 68693, 68694, 68695, 68696, 68697, 68698, 68699, 68700, 68701, 68702, 68703, 68704, 68705, 68706, 68707, 68708, 68709, 68710, 68711, 68712, 68713, 68714, 68715, 68716 and 68717 of the Resolutions of the City of San Diego, California, as passed and adopted by the Council of said City on the 3rd day of January, 1939.

> J.M.ASHLEY City Clerk of the City of San Diego, California

By_____ Helen in Willig Deputy.

RESOLUTION OF INTENTION NO. 68718

TALMADGE PARK LIGHTING DISERICT NUMBER THREE RESOLVED, that it is the intention of the Council of the City of San Diego, California, pursuant to the provisions of the "Lighting District Ordinance of 1938", to order the following work to be done and improvement to be made in said City, to-wit: The furnishing of electric current for the lighting of the ornamental street lights located on:

44TH STREET between the southerly line of Talmadge Park Unit 3 and its termination in Highland Avenue;

HIGHLAND AVENUE between the southerly line of Talmadge Park Unit 3 and its termination in 44th Street;

45TH STREET between the northerly line of Monroe Avenue and the southerly line of Lot 464, Talmadge Park Unit 3;

MAX DRIVE for its entire length;

MONROE AVENUE, between Fairmount Avenue and 47th Street;

47TH STREET between Monroe Avenue and the northerly line of Talmadge Park Unit 3; NORMA DRIVE for its entire length; CONSTANCE DRIVE for its entire length;

NATALIE DRIVE for its entire length;

ADAMS AVENUE between Natalie Drive and the easterly line of Talmadge Park Unit No. 3, produced southerly.

Such furnishing of electric current shall be for a period of one year from and including April 1, 1939, to-wit, to and including March 31, 1940. Said work of improvement shall be done in all respects according to, at the

places shown by, and of the materials provided for, in the plans and specifications to be hereafter prepared by the City Engineer of said City and furnished to this Council. as hereinafter set forth.

That the exterior boundaries of the district in the City of San Diego to be benefited by said improvement, and to be assessed to pay the costs and expenses thereof, and to be known as the assessment district, are hereby specified as follows, to-wit:

Beginning at the intersection of the southeasterly line of Fairmount Avenue with the southerly line of Talmadge Park Unit 3; thence northeasterly along the southeasterly line of Fairmount Avenue to the most northerly corner of Lot 444, Talmadge Park Unit 3; thence southeasterly along the northeasterly lines of Lots 445, 446, 447, 448, 449, 450, 563 and 564, Talmadge Park Unit 3, to the most easterly corner of said Lot 564; thence east-erly along the northerly line of Lot 565, Talmadge Park Unit 3 to the most northerly corner thereof; thence southeasterly in a direct line to the most westerly corner of Lot 598, Talmadge Park Unit 3; thence northeasterly along the northwesterly line of said Lot 598 to the most southerly corner of Lot 599, Talmadge Park Unit 3; thence northwesterly, northerly and northeasterly along the southwesterly, westerly and northwesterly lines of Talmadge Park Unit 3 to the most northerly corner of Lot 641, Talmadge Park Unit 3; thence southeasterly, southerly and easterly along the northeasterly, easterly and northerly lines of Talmadge Park Unit 3 to the northeasterly corner of Lot 673, Talmadge Park Unit 3; thence southerly, westerly and southerly along the easterly, southerly and easterly lines of Talmadge Park Unit 3 to the southeasterly corner of Lot 788, Talmadge Park Unit 3; thence easterly along the northerly line of Talmadge Park Unit 3 to the northeasterly corner of Lot 791, Talmadge Park Unit 3: thence southerly and westerly along the easterly and southerly lines of Talmadge Park Unit 3: thence southerly and westerly along the easterly and southerly lines of Talmadge Park Unit 3: thence southerly and westerly along the easterly and southerly lines of Talmadge Park Unit 3; thence southerly and westerly along the easterly and southerly lines of Talmadge Park Unit 3 to the southeasterly corner of Lot 797, Talmadge Park Unit 3; thence westerly along the southerly line of Talmadge Park Unit 3 to the point or place of beginning; except-ing therefrom all public streets, roads, alleys, avenues and highways.

355

Said Council does hereby order that the entire amount of the costs and expenses of said improvement shall be assessed upon the district above described.

That the proposed improvement is hereby referred to the City Engineer of said City, and said City Engineer is hereby directed to make and file, with the Clerk of said Council, a report, in writing, presenting the following;

1. Plans and specifications for the work required in order to make said improvements;

2. An estimate of the cost of said improvement and of the incidental expenses in connection therewith:

3. A diagram showing the district referred to, and also the boundaries and dimensions of the respective subdivisions of the land within said district, each of which subdivisions shall be given a separate number in red ink upon said diagram.

4. A proposed assessment of the total amount of the costs and expenses of the proposed improvement upon the several subdivisions of land in said district in proportion to the estimated benefits to be received by such subdivisions, respectively, from said improvement. Said assessment shall refer to such subdivisions upon said diagram by the respective red ink numbers thereof, and shall show the names of the owners, if known, otherwise designating them as unknown. No mistake in the name of the owner of any parcel of land shall affect the validity of the assessment thereon.

5. BE IT FURTHER RESOLVED, that this Council by virtue of authority vested in it by provisions of "Lighting District Ordinance of 1938" does hereby determine to exercise the right, to the exclusion of all other bidders, to acquire in the name of the City of San Diego, California, at the sale for any delinquency arising from the non-payment of any assessment which shall be made and levied in these proceedings, any lien which shall accrue, or any property which is required to be sold, under the provisions of said ordinance appertaining to said proceedings, for the non-payment of any such assessment or any delinquency incurred by the non-payment thereof.

3566. That the Auditor and Comptroller of the City of San Diego, California, be, and he is hereby designated for the purpose and is hereby directed to attend at any sale of property to be made for any delinquency of any assessment to be made and levied in this proceeding and at such sale he is hereby empowered to bid in and acquire, in the name of the City of San Diego, California, to the exclusion of other bidders, all liens and delinquent property at such delinquent sales. This proceeding shall be designated as 'Talmadge Park Lighting District Number Three. Passed and adopted by the said Council of the said City of San Diego, California, this 10th day of January, 1939, by the following vote, to-wit: YEAS-Councilmen: Crandall, Wansley, Housh, Fish and Stannard NAYS-Councilmen: None ABSENT-Councilman: Siebert and Mayor Benbough ATTEST: P.J.BENBOUGH Mayor of the City of San Diego, California J.M.ASHLEY (SEAL) City Clerk of the City of San Diego, California By CLARK M. FOOTE, JR Deputy. I HEREBY CERTIFY that the above and foregoing resolution was passed by the Council of the said City of San Diego, at the time and by the vote, above stated. J.M.ASHLEY City Clerk of the City of San Diego, California (SEAL) By CLARK M. FOOTE, JR Deputy. RESOLUTION NO. 68719 ALLEY IN BLOCK "B", STERLINGWORTH. BE IT RESOLVED by the Council of the City of San Diego, as follows: That the plans, drawings, typical cross-sections, profiles and specifications for the grading and paying of the ALLEY IN BLOCK "B", STERLINGWORTH, in said City, between the north line of El Cajon Boulevard and the south line of Meade Avenue, as prepared by the City Engineer of the City of San Diego and filed in the office of the City Clerk of said City on December 16, 1938, under Document No. 311369, be, and the same are hereby approved and adopted as the official plans, drawings, typical cross-sections, profiles and specifications for said work and improvement. BE IT FURTHER RESOLVED, that that certain Plat No. 1733, showing the exterior boundaries of the district to be included in the assessment for the work and improvementtupon the said alley hereinabove mentioned, be, and the same is hereby approved; and the City Clerk of said City is hereby directed to file said plat in the office of the City Engineer of said City. RESOLUTION OF INTENTION NO. 68720 ALLEY IN BLOCK "B", STERLINGWORTH. RESOLVED, that it is the intention of the Council of the City of San Diego, California, to order the following work to be done and improvement to be made in said City, to-wit: That the ALLEY IN BLOCK "B", STERLINGWORTH, in said City, between the north line of El Cajon Boulevard and the south line of Meade Avenue, be graded, and the subgrade prepared and paved with a Portland cement concrete pavement. All of the said work hereinbefore generally described shall be constructed in the manner, at the locations, within the limits, of the materials, and of the dimensions as shown upon and in accordance with the plans, profiles, drawings, typical cross-sections and specifications therefor contained in Document No. 311369, on file in the office of the City Clerk of said City, and copies of which are on file in the office of the City Engineer of said City, and by this reference thereto all said plans, profiles, drawings, typical crosssections and specifications are made a part hereof. The said Council hereby determines and declares that serial bonds shall be issued to represent each assessment of twenty-five dollars or more remaining unpaid after the full expiration of thirty days from the date of the warrant, to represent the expenses of said work and improvement. Said serial bonds shall extend over a period ending nine years from the second day of January next succeeding the fifteenth day of the next October following their date, and an even annual proportion of the principal sum thereof shall be payable by coupon on the second day of January every year after the fifteenth day of the next October following their date until the whole is paid. Said bonds shall bear interest at the rate of six per cent per annum, interest payable semi-annually by coupon, on all sums unpaid until the whole of said principal and interest are paid. Said bonds shall be issued and the prin-cipal and interest thereof shall be paid under and in pursuance of the Improvement Act of

1911, and amendments thereto. That the contemplated work and improvement hereinbefore mentioned is in the opinion of said Council of more than local and ordinary public benefit, and the expenses of such work and improvement are made chargeable upon the district hereinafter described, and said Council does hereby declare said district to be the district benefited by said work and improvement, and to be assessed to pay the costs and expenses thereof. Said district is described as follows, to-wit: All that real property in the said City of San Diego included within the exterior boundary lines of said district, as shown upon that certain plat No. 1733, indicating the exterior boundary lines of such district, which plat, approved by the Council, is on file in the office of the City Engineer of said City; excepting therefrom all public streets, roads, alleys, avenue and highways. Reference is hereby made to said plat for a particular description of such district.

The Council in accordance with the provisions of Art. XII of the Charter of said City, have ascertained and declared by the adoption of Resolution No. 68649, adopted on the 20th day of December, 1938, that the prevailing rate of per diem wages paid by private employers in the said City of San Diego, for the same quality of service for a day of eight (8) hours for each craft, labor, type of workman or mechanic needed to execute said work, is as follows:

| | Per 8 hour day | Per hour |
|-------------------------------|----------------|----------|
| Asphalt raker | . \$ 5.00 | \$ 0.625 |
| Asphalt s preader | . 5.00 | 0.625 |
| Auto mechanic | 6.00 | 0.75 |
| Backfill machine operator | 6.00 | 0.75 |
| Blacksmith | 6.00 | 0.75 |
| Blademan | 6.00 | 0.75 |
| Bricklayer | 12.00 | 1,50 |
| Bricklayer tender | 7.00 | 0.875 |
| Bulldozer operator | 6.00 | 0.75 |
| Bulldozer operator over 50 HP | 10.00 | 1.25 |
| | | |

357

| Carpenter | - 8.00 | 1.00 | | | |
|---------------------------------------|-----------------|-------|--------|------|-----|
| Caulker | 6.00 | 0.75 | | | |
| Cement finisher | 10.00 | 1.25 | | | |
| Clerk | 6.00 | 0.75 | | | |
| Compressor operator | 10.00 | 1.25 | | | |
| Concrete mixerman | 10.00 | 1.25 | | | |
| Concrete spreader | 5.00 | 0.625 | | | |
| Concrete tamper | 5.00 | 0.625 | | | |
| Crane operator | 9.00 | 1.125 | • | | |
| Driller | 7.00 | 0.875 | | • | |
| Drill sharpener | 6.00- | 0.75 | | | |
| Electrician | 10.00 | ·1.25 | | | |
| Engineer, hoisting | 10.00 | 1.25 | | | |
| Engineer, asphalt plant | 10.00 | 1.25 | | | |
| Finish machine operator | 6.00 | 0.75 | | | |
| Form setter | 6.00 | 0.75 | | | |
| Jackhammer man | 7.00 | 0.875 | | | |
| Kettleman, asphalt or lead | 6.00 | 0.75 | | | |
| Laborer, common | 5.00 | 0.625 | | | |
| Materialman | 6.00 | 0.75 | | | |
| Pipelayer | 6.00 | 0.75 | | | |
| Plumber | 10:00 | 1.25 | | | |
| Powderman | 6.00 | 0.75 | | | |
| Pumpman | 6.00 | 0.75 | | | |
| Reinforcing steel worker | 9.00 | 1.125 | | | |
| Road grader operator | 6.00 | 0;75 | | | |
| Roller operator | 10.00 | 1.25 | | | |
| Shovel operator, 1 yard and over | 10.00 | 1.25 | | | |
| Shovel operator, less than 1 yard | 8.00 | 1.00 | | | |
| Shovel fireman and watchman | 7.00 | 0.875 | | | |
| Shovel oiler | 6.00 | 0.75 | | | |
| Teamster | 5.00 | 0.625 | | | |
| Tractor operator, over 50 HP | 10.00 | 1:25 | | | |
| Tractor operator, 50 HP and under | 6.00 | 0.75 | • | | |
| Timekeeper | 6.00 | 0.75 | | | |
| Trenching machine operator | 10.00 | 1.25 | | | |
| Truck driver, 15,500 lbs and under | 5.44 | 0.68 | | | |
| Truck driver, ovér 15,500 lbs | 6.00 | 0.75 | | | |
| Watchman | 5.00 | 0.625 | | | |
| Welder | 11.00 | 1.375 | | | |
| Skilled labor not above listed | 8.00 | 1.00 | | | |
| Legal holidays, including Sundays and | Saturdays where | | work a | five | dav |

Legal holidays, including Sundays and Saturdays where crafts work a five day week, and other overtime when permitted by law, to be paid for at the rate of time and one half.

NOTICE IS HEREBY GIVEN, that on Tuesday, the 7th day of February, 1939, at 10:00 o'clock A.M., in the Council Chamber of the City Hall of said The City of San Diego, any and all persons having any objections to the proposed work or improvement, to the grade at which said work is to be done, or to the extent of the district to be assessed to pay the costs and expenses of said proposed work or improvement, may appear before said Council and shown cause why said proposed improvement should not be carried out in accordance with this Resolution.

That the Clerk of said City be, and he is hereby directed to cause this Resolution of Intention to be published twice in the San Diego Sun, a daily newspaper published and circulated in said City, and hereby designated for that purpose by the Council.

That the City Engineer of said City shall, after the adoption of this Resolution of Intention, cause to be conspicuously posted along the line of said contemplated work or improvement, at not more than three hundred feet in distance apart, but not less than three in all, notices of the passage of this Resolution of Intention, and when the work to be done is only upon an entire crossing or intersection, or any part thereof, he shall cause such notices to be conspicuously posted in front of each quarter block or irregular block liable to be assessed, and when the work is chargeable upon a district, he shall cause such notices to be conspicuously posted upon all open streets within such district at not more than three hundred feet in distance apart on each street so posted; all in the time, form and manner required by law; and thereupon said City Engineer shall cause to be filed in the office of the City Clerk of said City, an affidavit showing the posting of said notices of improvement.

The Council does not deem it advisable that the Clerk mail copies of the notice of improvement to owners or reputed owners, and he is not required to mail the same.

All of the herein proposed work shall be done in pursuance of an Act of the Legislature of the State of California, designated as the "Improvement Act of 1911," approved April 7, 1911, and amendments thereto.

Passed and adopted by the said Council of the said City of San Diego, California, this 10th day of January, 1939, by the following vote, to-wit: YEAS-Councilmen: Crandall, Wansley, Housh, Fish and Stannard NAYS-Councilmen: None ABSENT-Councilman: Siebert and Mayor Benbough ATTEST: P.J.BENBOUGH Mayor of the City of San Diego, California J.M.ASHLEY (SEAL) City Clerk of the City of San Diego, California By CLARK M. FOOTE, JR Deputy. I HEREBY CERTIFY that the above and foregoing resolution was passed by the Council of the said City of San Diego, at the time and by the vote, above stated. J.M.ASHLEY (SEAL) City Clerk of the City of San Diego, California By CLARK M. FOOTE, JR Deputy. RESOLUTION NO. 68721 RELATING TO DEMAND OF PROPERTY OWNERS FOR REPORT UNDER THE SPECIAL ASSESSMENT INVESTIGATION, LIMITATION AND MAJORITY PROTEST ACT OF 1931 - NORTH AND SOUTH ALLEY IN BLOCK 113, UNIVERSITY HEIGHTS. It appearing to the Council that more than thirty (30) days have elapsed since the postcard notices have been served on the property owners in the proposed district to be assessed to pay the costs and expenses of grading, paving and otherwise improving of the north and south ALLEY IN BLOCK 113, UNIVERSITY HEIGHTS, between the south line of Meade Avenue and the north line of the east and west alley in said Block 113, in the City of San

358Diego, California; and that the return postcards of such property owners demanding an investigation and report under said Act have been by this Council fully considered and computed; NOW, THEREFORE. BE IT RESOLVED, that it is hereby ordered and determined that the owners of 15% of the area of the proposed district have not demanded such investigation and report. BE IT FURTHER RESOLVED, that the City Engineer is hereby authorized and directed to prepare the necessary plans and specifications for the grading, paving and otherwise improving of said north and south ALLEY IN BLOCK 113, UNIVERSITY HEIGHTS, within the above described limits. Passed and adopted by the said Council of the said City of San Diego, California, this 10th day of January, 1939, by the following vote, to-wit: YEAS-Councilmen: Crandall, Wansley, Housh, Fish and Stannard NAYS-Councilmen: None ABSENT-Councilman: Siebert and Mayor Benbough ATTEST: P.J.BENBOUGH Mayor of the City of San Diego, California J.M.ASHLEY (SEAL) City Clerk of the City of San Diego, California By CLARK M. FOOTE, JR Deputy I HEREBY CERTIFY that the above and foregoing resolution was passed by the Council of the said City of San Diego, at the time and by the vote, above stated. J.M.ASHLEY (SEAL) City Clerk of the City of San Diego, California By CLARK M.FOOTE, JR Deputy. RESOLUTION NO. 68722 SPECIAL ASSESSMENT PROCEEDINGS FOR THE IMPROVEMENT OF THE NORTH AND SOUTH ALLEY IN BLOCK 111, UNIVER-SITY HEIGHTS; AND THE EAST AND WEST ALLEY IN BLOCK 111, UNIVERSITY HEICHTS. WHEREAS, this Council did by its Resolution No. 68523, do and determine all the things required by Sections 2 and 13 of the "Special Assessment Investigation, Limitation and Majority Protest Act of 1931"; and WHEREAS, the owners of more than fifteen per cent of the area of the proposed assessment district, as described in said Resolution No. 68523, did by their return post cards demand the investigation provided for by said Act, NOW, THEREFORE, BE IT RESOLVED by this Council that it be, and it is hereby determined that the owners of more than fifteen per cent of the area of said assessment district by their return post cards did demand the making of the investigation as provided by said Act. BE IT FURTHER RESOLVED that the City Engineer of said City be, and he is hereby authorized and directed to prepare a written report upon the proposed improvement of the north and south ALLEY IN BLOCK 111, UNIVERSITY HEIGHTS, between the south line of Meade Avenue and the north line of the east and west alley in said Block 111; and the east and west ALLEY IN BLOCK 111, UNIVERSITY HEIGHTS, between the east line of 30th Street and the west line of Ohio Street, in the City of San Diego, California, which report shall contain, in addition to the matters mentioned in Section 2 of said Act, the following information, to-wit: A. Map, plat or diagram showing: 1. The nature, location and extent of the improvement. 2. Each separate lot or parcel of land to be assessed. B. The total estimated improvement cost: 1. Incidental expenses to be separately shown. 2. Cost of each class of construction must be separately shown. C. Assessed value as per latest equalized County Assessment Roll. 1. Of each parcel to be assessed. 2. The total assessed value of all lands to be assessed. D. The total assessed value of improvements within the district. E. Total true value of all lands to be assessed, determined as per Section 2 of said Act. F. The true value of each parcel of the lands to be assessed. G. The per parcel, and the total outstanding special assessments (exclusive of interest and penalties); showing: 1. Direct special assessments (as under 1911 Street Act). 2. Unpaid, levied advalorem special assessments. H. Unlevied advalorem special assessments which will be levied upon each parcel of land to be assessed to pay principal of bonds theretofore issued. 1. Estimated on each parcel of land to be assessed. 2. Total estimated amount of such special assessments upon all the lands to

be assessed. Said estimates to be proportioned according to the assessed value on said last equalized assessment roll, and also proportioned according to zones (if any) and the percentages of such zones.

I. Estimated direct and advalorem special assessments in all proceedings in which a resolution ordering work has been adopted, but assessment unlevied, showing:

1. Such estimates against each parcel of land to be assessed.

2. Total upon all the parcels of land to be assessed. The advalorem assessments to be computed in the manner provided in paragraph (i) of Section 3 of said Limitation Act.

J. Estimated assessments to be levied in this proceeding as follows:

1. Estimated assessments upon each parcel of land to be assessed.

2. Total assessment to be levied upon all the lands to be assessed.

K. Serial bonds to be issued to represent assessments of \$25.00 or over.

1. Number of years to run.

2. Actual rate of interest.

The full report to be made in conformity with the provisions of the "Special Assessment Investigation, Limitation and Majority Protest Act of 1931," and particularly with Section 3 thereof, and delivered to the Council.

Passed and adopted by the said Council of the said City of San Diego, California, this 10th day of January, 1939, by the following vote, to-wit: YEAS-Councilmen: Crandall, Wansley, Housh, Fish and Stannard

NAYS-Councilmen: None

(SEAL)

ABSENT-Councilman: Siebert and Mayor Benbough

ATTEST: P.J.BENBOUGH Mayor of the City of San Diego, California J.M.ASHLEY City Clerk of the City of San Diego, California By CLARK M. FOOTE, JR

Deputy.

I HEREBY CERTIFY that the above and foregoing resolution was passed by the Council of the said City of San Diego, at the time and by the vote, above stated. J.M.ASHLEY (SEAL) City Clerk of the City of San Diego, California By CLARK M.FOOTE, JR Deputy. RESOLUTION NO. 68723 SPECIAL ASSESSMENT PROCEEDINGS FOR THE IMPROVEMENT OF THE ALLEY IN BLOCK 143, UNIVERSITY HEIGHTS; FLORIDA STREET AND PUBLIC RIGHT OF WAY. WHEREAS, this Council did by its Resolution No. 68524, do and determine all the things2required by Sections 2 and 13 of the "Special Assessment Investigation, Limitation and Majority Protest Act of 1931"; and WHEREAS, the owners of more than fifteen per cent of the area of the proposed assessment district, as described in said Resolution No. 68524, did by their return post cards demand the investigation provided for by said Act, NOW, THEREFORE, BE IT RESOLVED by this Council that it be, and it is hereby determined that the owners of more than fifteen per cent of the area of said assessment district by their return post cards did demand the making of the investigation as provided by said Act. BE IT FURTHER RESOLVED that the City Engineer of said City be, and he is hereby authorized and directed to prepare a written report upon the proposed improvement of the ALLEY IN BLOCK 143, UNIVERSITY HEIGHTS, between the north line of Polk Avenue and the south line of Howard Avenue; the westerly 10 feet of FLORIDA STREET, between the north line of Polk Avenue and the south line of Howard Avenue; and PUBLIC RIGHT OF WAY, in the City of San Diego, California, which report shall contain, in addition to the matters mentioned in Section 2 of said Act, the following information, to-wit: A. Map, plat or diagram showing: 1. The nature, location and extent of the improvement. 2. Each separate lot or parcel of land to be assessed. B. The total estimated improvement cost: 1. Incidental expenses to be separately shown. 2. Cost of each class of construction must be separately shown. C. Assessed value as per latest equalized County Assessment Roll. 1. Of each parcel to be assessed. 2. The total assessed value of all lands to be assessed. D. The total assessed value of improvements within the district. E. Total true value of all lands to be assessed, determined as per Section 2 of said Act. F. The true value of each parcel of the lands to be assessed. G. The per parcel, and the total outstanding special assessments (exclusive of interest and penalties); showing: 1. Direct special assessments (as under 1911 Street Act). 2. Unpaid, levied advalorem special assessments. .H. Unlevied advalorem special assessments which will be levied upon each parcel of land to be assessed to pay principal of bonds theretofore issued. 1. Estimated on each parcel of land to be assessed. 2. Total estimated amount of such special assessments upon all the lands to be assessed. Said estimates to be proportioned according to the assessed value on said last equalized assessment roll, and also proportioned according to zones (if any), and the percentages of such zones. I. Estimated direct and advalorem special assessments in all proceedings in which a resolution ordering work has been adopted, but assessment unlevied, showing: 1. Such estimates against each parcel of land to be assessed. 2. Total upon all the parcels of land to be assessed. The advalorem assessments to be computed in the manner provided in paragraph (i) of Section 3 of said Limitation Act. J. Estimated assessments to be levied in this proceeding as follows: 1. Estimated assessments upon each parcel of land to be assessed. 2. Total assessment to be levied upon all the lands to be assessed. K. Serial bonds to be issued to represent assessments of \$25.00 or over. 1. Number of years to run. 2. Actual rate of interest. The full report to be made in conformity with the provisions of the "Special Assessment Investigation, Limitation and Majority Protest Act of 1931," and particularly with Section 3 thereof, and delivered to the Council. Passed and adopted by the said Council of the said City of San Diego, California, this 10th day of January, 1939, by the following vote, to-wit: YEAS-Councilmen: Crandall, Wansley, Housh, Fish and Stannard

ABSENT-Councilman: Siebert and Mayor Benbough

ATTEST: P.J.BENBOUGH Mayor of the City of San Diego, California J.M.ASHLEY City Clerk of the City of San Diego, California

By CLARK M. FOOTE, JR

Deputy.

359

I HEREBY CERTIFY that the above and foregoing resolution was passed by the Council of the said City of San Diego, at the time and by the vote, above stated.

(SEAL)

(SEAL)

NAYS-Councilmen: None

J.M.ASHLEY City Clerk of the City of San Diego, California By CLARK M. FOOTE, JR

Deputy.

RESOLUTION NO. 68724

WHEREAS, pursuant to Section 107 of the Charter of the City of San Diego, and Section 12.01 of Ordinance No. 258 (New Series) of the ordinances of said City, as amended, which said ordinance is commonly known and referred to as the Administrative Code, the City Council is required from time to time to determine the officers and employees of the City who shall give bonds for the faithful performance of their duties, and to fix the amount of such bonds; NOW, THEREFORE,

BE IT RESOLVED by the Council of the City of San Diego, as follows:

That in addition to the officers and employees mentioned in Resolution No. 67722, and until the further action of this Council, the following named officers and employees of The City of San Diego shall give bonds for the faithful performance of their duties in the penal sums set opposite the titles of said officers and employees, to-wit:

District Water Bill Collector, 6th Avenue and Broadway, District Water Bill Collector, 30th Street and University \$3,000.00 \$3,000.00 Avenue, District Water Bill Collector, 5th Avenue and E Street, District Water Bill Collector, Sampson Street and Logan \$3,000.00 Avenue. \$3,000.00 Presented by: R.W.FLACK Approved as to form by: H.B.DANIEL Passed and adopted by the said Council of the said City of San Diego, California, this 10th day of January, 1939, by the following vote, to-wit: YEAS-Councilmen: Crandall, Wansley, Housh, Fish and Stannard NAYS-Councilmen: None ABSENT-Councilman: Siebert and Mayor Benbough ATTEST: P.J.BENBOUGH Mayor of the City of San Diego, California J.M.ASHLEY City Clerk of the City of San Diego, California (SEAL) By CLARK M. FOOTE, JR Deputy. I HEREBY CERTIFY that the above and foregoing resolution was passed by the Council of the said City of San Diego, at the time and by the vote, above stated. J.M.ASHLEY City Clerk of the City of San Diego, California (SEAL) By CLARK M. FOOTE, JR Deputy. RESOLÚTION NO. 68725 BE IT RESOLVED by the Council of the City of San Diego, as follows: That the City Manager be, and he is hereby authorized and directed to execute and serve notice upon Mary L. Fletcher and Earl S. Lovett that The City of San Diego elects to exercise the option under that certain lease dated August 23, 1937, between Mary L. Fletcher and Earl S. Lovett, parties of the first part, and The City of San Diego, party of the second part, to take over the rooms and space formerly occupied by the Civil Service Department of said City in the Fletcher-Lovett Building. APPROVED JAN 9-1939 R.W.FLACK, City Manager. RESOLUTION NO. 68726 AUTHORIZING THE EXECUTION OF A LEASE OF CERTAIN LANDS OWNED BY THE CITY OF SAN DIEGO WITH G.T.DRINKWATER. WHEREAS, G.T.Drinkwater, of Lakeside, California, is desirous of leasing certain lands owned by the City of San Diego in the Riverview area, in the County of San Diego, hereinafter described, for grazing and/or agricultural purposes; and WHEREAS, the lands proposed to be leased are described as follows: That portion of Tract "B", Rancho El Cajon, in the County of San Diego. State of California, particularly described as follows, to-wit: Commencing at the northeasterly corner of that certain tract of land conveyed to the City of San Diego by Frank H. Rowley and wife, by deed dated April 26, 1932, and recorded in Book 122, at page 287, Official Records of the County Recorder of said San Diego County; thence westerly along the northerly line of said Rowley Tract and westerly along the northerly line of that certain tract of land conveyed to The City of San Diego by Emma Pearl Vance by deed dated April 14, 1931, recorded in Book 1891, at page 229, of Deeds, Records of said County Recorder, a distance of #620 feet, more or less, to the northwesterly corner of said tract of land so conveyed to the City by said Emma Pearl Vance; thence southerly along the westerly line of said Vance Tract, a distance of 1507.44 feet to the southwesterly corner thereof; thence south 72° 10' east along the southwesterly line of said Vance Tract in said Tract "B", a distance of 1659.82 feet, more or less, to the most southerly corner of said Vance Tract, said last described point being also the southwesterly corner of that certain tract of land conveyed to Annie M. Lane by deed recorded in Book 279, at page 8, of Deeds, Records ofsaid County Recorder; thence northerly along the westerly line of said Lane Tract and northerly along the westerly line of that certain tract of land conveyed to Louis Bothamley by deed recorded in Book 131, at page 374, of Deeds, Records of said County Recorder, a distance of 1075 feet to the northwesterly corner of said Bothamley Tract; thence easterly along the northerly line of said Bothamley Tract and the easterly prolongation thereof, a distance of 1060 feet to an intersection with the westerly line of that certain tract of land conveyed to the City of San Diego by deed of the Gilchrist Estate Company, a corporation, dated April 8, 1926, recorded in Book 1204, at page 354, of Deeds, said County Recorder's Records, said last described point also being on the north and south center line of Section 23, Township 15 South, Range 1 West, S.B.B.& M.r thence south along the center line of said Section 23, a distance of 2748 feet to the center of said Section 23, said last described point also being the southwesterly corner of said tract of land so conveyed to The City of San Diego by the Gilchrist Estate Company; thence east along the south line of said tract of land so conveyed to The City of San Diego by said Gilchrist Estate Company, a distance of 1323.4 feet to a point; thence due north 153 feet to a point; thence north 44° 16' east along the southeasterly line of said tract of land so conveyed to the City of San Diego by said Gilchrist Estate Company, a distance of 924.30 feet to the most easterly corner thereof; thence northerly along the easterly line of said tract of land so conveyed to the City by the Gilchrist Estate Company and along the easterly line of said tract of land so conveyed to the City by said Rowley and wife to the point of commencement; containing 245 acres of land, more or less; subject to all easements, liens and encumbrances of record;

and

360

WHEREAS, said lands are not at present being put to any productive use by the City, and the leasing of the same will provide some revenue not otherwise obtainable therefrom; and

WHEREAS, the Auditor and Comptroller of said City has appraised the value of said lands (for water development purposes, and not for the ordinary uses for which the land is suitable) at the sum of \$92,000.00; NOW, THEREFORE,

BE IT RESOLVED by the Council of the City of San Diego, as follows:

That the City Manager of said City be, and he is hereby authorized and empowered to execute a lease with G.T.Drinkwater, of Lakeside, California, for said above described lands forma period of three (3) years, commencing on the 12th day of January, 1939, and ending on the 11th day of January, 1942, at the rental of One Hundred Fifty Dollars (\$150.00) per year, payable semi-annually in advance during the term of said lease; the form of which lease being attached hereto, marked Exhibit "A" and made a part of this resolution. Presented by: R.W.FLACK

Approved as to form by: JAMES J. BRECKENRIDGE EXHIBIT "A"

LEASE

THIS AGREEMENT OF LEASE, made and entered into this _____ day of January, 1939, by and between THE CITY OF SAN DIEGO, a municipal corporation of the County of San Diego, State of California, hereinafter called the Lessor, and G.T.DRINKWATER, of Lakeside, California, hereinafter called the Lessee, WITNESSETH:

That the Lessor, for and in consideration of the payment of the rents to be paid by the Lessee, as hereinafter set forth, and in consideration of the covenants of the Lessee hereinafter set out and their faithful performance by such Lessee, and upon and subject to the terms, conditions and reservations herein set forth, hereby leases unto the Lessee that portion of Tract "B", Rancho El Cajon, in the County of San Diego, State of California, particularly described as follows, to-wit:

Commencing at the northeasterly corner of that certain tract of land conveyed to The City of San Diego by Frank H. Rowley and wife, by deed dated April 26, 1932, and record ed in Book 122, at page 287, Official Records of the County Recorder of said San Diego Coun ty; thence westerly along the northerly line of said Rowley Tract and westerly along the northerly line of that certain tract of land conveyed to the City of San Diego by Emma Pear Vance by deed dated April 14, 1931, recorded in Book 1891, at page 229, of Deeds, Records of said County Recorder, a distance of 4620 feet, more or less, to the northwesterly corner of said tract of land so conveyed to the City by said Emma Pearl Vance; thence southerly along the westerly line of said Vance Tract, a distance of 1507.44 feet to the southwesterly corner thereof; thence south 72° 10' east along the southwesterly line of said Vance Tract in said Tract "B", a distance of 1659.82 feet, more or less, to the most southerly corner of said Vance Tract, said last described point being also the southwesterly corner of that certain tract of land conveyed to Annie M. Lane by deed recorded in Book 279, at page 8, of Deeds, Records of said County Recorder; thence northerly along the westerly line of said Lane Tract and northerly along the westerly line of that certain tract of land conveyed to Louis Bothamley by deed recorded in Book 131, at page 374, of Deeds, Records of said County Recorder, a distance of 1075 feet to the northwesterly corner of said Bothamley Tract; thence easterly along the northerly line of said Bothamley Tract and the easterly prolongation the reof, a distance of 1060 feet to an intersection with the westerly line of that certain tract of land conveyed to the City of San Diego by deed of the Gilchrist Estate Company, a corporation, dated April 8, 1926, recorded in Book 1204, at page 354, of Deeds, said County Record er's Records, said last described point also being on the north and south center line of Section 23, Township 15 South, Range 1 West, S.B.B.& M.; thence south along the center line of said Section 23, a distance of 2748 feet to the center of said Section 23, said last described point also being the southwesterly corner of said tract of land so conveyed to The City of San Diego by the Gilchrist Estate Company; thence east along the south line of said tract of land so conveyed to the City of San Diego by said Gilchrist Estate Company, a distance of 1323.4 feet to a point; thence due north 153 feet to a point; thence north 44° 16' east along the southeasterly line of said tract of land so conveyed to the City of San Diego by said Gilchrist Estate Company, a distance of 924.30 feet to the most easterly corner thereof; thence northerly along the easterly line of said tract of land so conveyed to the City by the Gilchrist Estate Company and along the easterly line of said tract of land so conveyed to the City by said Rowley and wife, to the point of commencement; containing 245 acres of land, more or less.

Subject, however, to all easements, encumbrances and liens of every kind, nature and description whatsoever existing against or in respect to said property; for the term of three (3) years commencing on the 12th day of January, 1939, and ending on the 11th day of January, 1942, at a rental of One Hundred Fifty Dollars (\$150.00) per year, payable semiannually in advance during the term of this lease.

In consideration of the premises the Lessee agrees with the Lessor as follows: (1) That the Lessee will pay the said rental promptly at the times that same becomes payable, as above provided.

(2) That the Lessee will use the land for grazing and/or agricultural purposes only.

(3) That the Lessee will not pump whater from any of the wells located on the land.
 (4) That all expenses necessary to maintaining and keeping in repair all buildings and fences on the land shall be paid by the Lessee.

(5) That all improvements of any kind or nature placed upon the land during the term of this lease shall become the unencumbered property of the Lessor at the termination of the term of this lease.

(6) That the City shall have the right to enter upon said lands for the purpose of inspecting same for water development.

IT IS HEREBY EXPRESSLY UNDERSTOOD AND AGREED that, anything herein to the contrary notwithstanding, the Lessor shall have, and said Lessor hereby reserves, the right to terminate this lease at any time and take possession of the said demised premises and every part thereof; provided, however, that the Lessor shall, as a condition to the exercise of said right of termination, give to the Lessee at least thirty (30) days' notice of Lessor's intention so to do. Such notice may be served upon the Lessee personally, or it may be left with some person in charge of said demised premises, or may be posted on said demised premises; and said Lessor shall pay to the Lessee a sum which shall be sufficient to compensate the Lessee for the damage which the Lessee may suffer by reason of the termination of said lease by the Lessor, as above provided, prior to the expiration of the term as herein fixed. If the Lessor and the Lessee cannot agree upon the amount of such compensation, then it shall be determined by a board of arbitrators to consist of three members, one of whom shall be chosen by the Lessor and one by the Lessee, and the two so chosen shall select a third. A decision of a majority shall be binding upon the parties hereto. The Lessee shall not have the right to make, or suffer to be made, any alterations in said premises, or any buildings or improvements thereon, except as hereinbefore mentioned, without first obtaining, in each instance, the written consent thereto by the Lessor; nor shall the Lessee have the right to underlet said premises, or any part thereof, or to assign this lease, without first obtaining, in each instance, the written consent thereto by the Lessor. The Lessor reserves, and shall always have, the right to enter said premises for the purpose of viewing and ascertaining the condition of the same, and for the purpose of water development. The Lessor also reserves all gas, oil and mineral rights in and on said premises herein, and shall always have the right of ingress and egress at all times for the purpose of prospecting or drilling for oil, gas and minerals. It is agreed that if any default shall be made by the Lessee in the payment of any rent promptly when the same shall become due according to the terms hereof, or in respect to the performance or observance of any covenants, term or condition of this lease to be kept or observed by the Lessee, the Lessor shall have the right to terminate this lease and to enter upon said premises and take possession of the same, and of each and every part

361

۶.

thereof, and the Lessee shall peaceably surrender full possession of said premises to the Lessor. It is understood and agreed that a waiver by the Lessor of any default hereunder

shall not be considered, not held to be, a waiver of any subsequent or other default, and also that consent to the subletting of said premises or any part thereof, or to the assignment of this lease, shall not be construed or considered as a consent to any other or subsequent subletting or assignment.

It is further understood and agreed that if the Lessee shall make default in the performance of any of the terms, conditions or covenants of this lease by the Lessee to be kept, observed or performed, Lessee will in such case pay to the Lessor the expenses and costs incurred by the Lessor in any action which may be commenced by the Lessor based on, or arising out of, any such default, including a reasonable attorney's fee.

IN WITNESS WHEREOF, The City of San Diego has caused this lease to be executed and its name to be hereunto affixed by the City Manager, and attested by the City Clerk, thereunto duly authorized by Resolution No. _____, and the said Lessee has hereunto subscribed his name, the day and year first hereinabove written.

THE CITY OF SAN DIEGO. Lessor City Manager Ву

I HEREBY APPROVE the form of the foregoing Lease, this _____ day of January, 1939. D.L.AULT, City Attorney By . Deputy City Attorney.

Passed and adopted by the said Council of the said City of San Diego, California, this 10th day of January, 1939, by the following vote, to-wit: YEAS@Councilmen: Crandall, Wansley, Housh, Fish, Stannard and Siebert NAYS-Councilmen: None 2 ABSENT-Mayor Benbough

ATTEST: P.J.BENBOUGH

Mayor of the City of San Diego, California J.M.ASHLEY

By CLARK M. FOOTE, JR

Deputy.

City Clerk of the City of San Diego, California By CLARK M. FOOTE, JR

(SEAL)

:

362

Deputy. I HEREBY CERTIFY that the above and foregoing resolution was passed by the Council of the said City of San Diego, at the time and by the vote, above stated. J.M.ASHLEY (SEAL) City Clerk of the City of San Diego, California

RESOLUTION NO. 68727

BE IT RESOLVED by the Council of the City of San Diego, as follows: That the City Attorney is hereby authorized and directed to draft an Ordinance changing the name of Yell Street in Roseville Heights to VALEMONT STREET.

RESOLUTION NO. 68728

BE IT RESOLVED by the Council of the City of San Diego, as follows: That permission be, and it is hereby granted to Ingegard Leijonflycht, by E.T. Banning, 1057 Albion Street, Point Loma, to erect and operate a single family dwelling and garage in Zone R-1, with a rear yard of fourteen feet on Lot 40, Block 12, Roseville Heights. That a variance to the restrictions of Section 8a of Ordinance No. 8924, as amend

ed, of the ordinances of the City of San Diego, California, be and it is hereby granted, in so far as said restrictions relate to the property mentioned above.

RESOLUTION NO. 68729

BE IT RESOLVED by the Council of the City of San Diego, as follows:

That, upon the conditions that the owner grant an easement of ten feet to widen both Detroit Avenue and 61st Street through the property, and that the Planning Commission shall have architectural control of all buildings, permission is hereby granted to E.A. Sutton, 2690 Dove Street, to erect and operate four residences in Zone R-1 on the east half of Lot 11, Cave and McHatton subdivision; each of the lots to contain more than the minimum area required by ordinance, and to abut upon a paved street. These houses are to cost not less than \$1000.00 each.

That a variance to the restrictions of Ordinance No. 116, New Series, of the ordinances of the City of San Diego, California, be and it is hereby granted in so far as said restrictions relate to the property mentioned above.

RESOLUTION NO. 68730

BE IT RESOLVED by the Council of the City of San Diego, as follows:

That the City Manager is hereby requested to bring in a recommendation for temporary protection of property at Mission Beach, until such time as a permanent work can be done; also, an estimate of the cost involved.

RESOLUTION NO. 68731

BE IT RESOLVED by the Council of the City of San Diego, as follows: That the City Engineer is hereby directed to institute proceedings for debt limitation investigation, for construction of an additional Seawall at Mission Beach.

RESOLUTION NO. 68732

BE IT RESOLVED BY the Council of the City of San Diego, as follows: That the matter of closing Haines Street, as requested by the Board of Education is hereby referred to the Planning Commission for a recommendation; taking into considera-tion the possibility of retaining an easement for public utilities. The portion of the street requested to be closed lies between Diamond and Emerald Streets.

RESOLUTION NO. 68733

BE IT RESOLVED by the Council of the City of San Diego, as follows: That the City Auditor is hereby requested to keep a segregated account, to make possible a report on the cost to the City of recall proceedings.

BE IT RESOLVED by the Council of the City of San Diego, as follows: In connection with the recent discharge of about two hundred women from the W.P.A. Sewing and Renovation project at San Diego, the Council believes the method of reducing W?P.A. workers is drastic and not based on the needs of the people affected.

The Council protests the method used, and asks that these people be reinstated at once, pending a survey being made as a basis for proper action.

RESOLUTION NO. 68735

BE IT RESOLVED by the Council of the City of San Diego, as follows: That Documents No. 311592 and No. 311626 from the Citizens' School Committee, regarding a proposed Charter Amendment concerning the term of office for Members of the Board of Education, are hereby referred to the City Attorney to take all proper and necessary steps to expedite; so that a proposition may appear on the ballot at the March Primary Election. It is desired to hold a hearing on the matter at 10:00 A.M. on January 17th.

RESOLUTION NO. 68736

IN THE MATTER OF THE PROPOSED TAX REFUND LEGISLATION.

WHEREAS, numerous tax levying bodies throughout this State have heretofore levied taxes for County, City and County, City, School and District purposes and for the payment of principal and interest on bonds, which levies have been attacked or are threatened with attack by well organized and financed groups of tax experts operating for profit; and

WHEREAS, these attacks and threats of attacks and threats of attacks and threats of attacks are based mainly upon highly techindal errors alleged to have been committed by such budget making or rate fixing bodies in the preparation of their budgets and determination and fixing of their tax rates; and

WHEREAS, most, if not all, of these claims of illegality consist of alleged errors in computing, estimating and determining assessed valuations, surpluses, revenues and tax rates, and in those cases where such alleged errors may have occurred they are the result of following established administrative practice where the statutory rules of budget making and rate fixing were silent as to procedure, and furnished little guidance to the budget making and rate fixing bodies; and

WHEREAS, such claims and suits for refunds of taxes aggregating millions of dollars have already been filed in a number of the counties and cities, including San Diego County; and

WHEREAS, it has become apparent that such attacks will spread to the tax rolls of every county and city of this state; and

WHEREAS, in the event these suits and claims for refunds are sustained in the courts, the tax levying bodies involved will be obliged to make large levies in the future to raise funds with which to pay the judgments rendered, to the obvious profit of the tax experts and to the needless injury and extra expense of the taxpayers; and

WHEREAS, the sustaining of claims of such character is contrary to the best interests of this County and to the State of California, not only for the reasons above mentioned but for the further reason that such attacks upon the local tax rolls throughout the State may cast considerable doubt upon the validity of hundreds of thousands of tax deeds which have already been issued; and

WHEREAS, the District Attorney of San Diego County, in collaboration with the City Attorney of the City of San Diego, the County Counsel of Los Angeles County, and the City Attorney of the City of Los Angeles, has prepared three bills for introduction at the present session of the Legislature at Sacramento, copies of which said proposed bills have been submitted to this Council, and are now on file with the City Clerk; NOW, THEREFORE,

BE IT RESOLVED by the Council of the City of San Diego, as follows: That the proposed legislation as prepared and submitted by the District Attorney

of San Diego County and the City Attorney of the City of San Diego, respectively, to the Board of Supervisors and to this Council, which legislation seeks to validate, ratify and legalize immediately past tax levies in this state and to prohibit the use of Sections 3804 and 3804a of the Political Code of the State for tax refunds and cancellations based upon alleged errors in budget making and rate fixing, which affect tax levies in their entirety, be, and the same is hereby approved, sponsored and endorsed.

BE IT FURTHER RESOLVED, that the legislators of San Diego County, now in session in the State Legislature in Sacramento, be, and they are hereby requested to introduce said legislation immediately, and to exert their best efforts for the speedy passage and adoption of the same.

BE IT FURTHER RESOLVED, that the City Clerk is hereby directed to forward certified copies of this resolution to Senator Ed Fletcher, Assemblymen Charles W. Stream and Paul Richie, and Assemblywoman Jeanette Daley, in care of the State Legislature, Sacramento, California.

Approved as to form by: D.L.AULT

Passed and adopted by the said Council of the said City of San Diego, California,

this 10th day of January, 1939, by the following vote, to-wit: YEAS-Councilmen: Crandall, Wansley, Housh, Fish, Stannard, Siebert and Mayor Benbough NAYS-Councilmen: None ABSENT-Councilmen: None ATTEST: P.JBBENBOUGH Mayor of the City of San Diego, California J.M.ASHLEY (SEAL) City Clerk of the City of San Diego, California By CLARK M. FOOTE, JR Deputy. I HEREBY CERTIFY that the above and foregoing resolution was passed by the Council of the said City of San Diego, at the time and by the vote, above stated. J.M.ASHLEY (SEAL) City Clerk of the City of San Diego, California By CLARK M. FOOTE, JR Deputy. RESOLUTION NO. 68737 BE IT RESOLVED by the Council of the City of San Diego, as follows: That the matter of the auctioneer's license of Lewis S. Hart is hereby referred to the City Attorney to issue an Order to Show Cause as to why said license should not be revoked. RESOLUTION NO. 68738 BE IT RESOLVED by the Council of the City of San Diego, as follows: That the City Attorney is hereby authorized to prepare the necessary papers to sub4 mit to the electors a proposition to amend the City Charter, to clarify Section 110 regarding the time for bringing suits against the City in connection with claims, and to remove any uncertainty or ambiguity in the wording of said Section.
R ES O L U T I O N NO. 68739
BE IT RESOLVED by the Council of the City of San Diego, as follows:
That the interested City Departments are hereby authorized to allocate the sum of \$300.00 from the Advertising and Publicity Fund of San Diego for proper uses in connection with the Broadway of America Convention to be held in San Diego next June.
R E S O L U T I O N NO. 68740
BE IT RESOLVED by the Council of the City of San Diego, as follows:
That the bills submitted by the San Diego Convention and Tourist Bureau, in the sum of \$451.77 and being for the period from December 5th to January 6th, inc., 1939, be and they are hereby approved for payment; and

BE IT FURTHER RESOLVED, that a requisition be and it is hereby authorized to be drawn on the Advertising and Publicity Fund of the City of San Diego for said amount.

RESOLUTION NO. 68741

BE IT RESOLVED by the Council of the City of San Diego, as follows:

That a requisition is hereby authorized for \$25.00, to be drawn from the Advertising and Publicity Fund of the City of San Diego for expenses of the San Diego County Badminton Association, in connection with a tournament to be held in the Municipal Gymnasium on January 27th, 28th and 29th, 1939.

RESOLUTION NO. 68742

BE IT RESOLVED by the Council of the City of San Diego, as follows: That the expenditure of \$400.00 is hereby authorized for a pamphlet advertising La Jolla, sponsored by the La Jolla Associates.

Be it Further Resolved, that a requisition be and it is hereby authorized to be drawn on the Advertising and Publicity Fund of the City of San Diego for said amount.

RESOLUTION NO. 68743

BE IT RESOLVED by the Council of the City of San Diego, as follows: That the expenditure of \$90.00 is hereby authorized for advertisements in the San Diego Tourist and Greeters Guide over a period of three months, beginning with the March issue.

That requisitions be and they are hereby authorized to be drawn on the Advertising and Publicity Fund for the City of San Diego for said advertisements.

RESOLUTION NO. 68744

BE IT RESOLVED by the Council of the City of San Diego, as follows: That Document No. 311588, a Communication from the City Clerk relative to establishing an Archives Library, is hereby referred to the City Manager to make necessary arrangements with the Works Progress Administration, Historical Records Survey.

RESOLUTION NO. 68745

BE IT RESOLVED by the Council of the City of San Diego, as follows: That, subject to a satisfactory Supplementary Agreement with the Service Company, the installation of an overhead street light at the intersection of Sixth Avenue and Elm Street is hereby authorized.

RESOLUTION NO. 68746

BE IT RESOLVED by the Council of the City of San Diego, as follows:

That permission be, and it is hereby granted to O.A.GRIFFIN to construct an ice cream manufacturing plant at the southeast corner of Adams Avenue and 32nd Street, in Zone C.

The Council finds that this plant will not be more obnoxious or detrimental to the welfare of the particular community than uses enumerated under item 35 of Section 6, of Ordinance No. 8924.

RESOLUTION NO. 68747

BE IT RESOLVED by the Council of the City of San Diego, as follows: That the San Diego Consolidated Gas and Electric Company is hereby authorized and directed to install 400 c.p. overhead street lights at the following locations: Witherby Street at Aloha Place; East end of Bush Street east of Goldfinch Street; North end of 10th Avenue in Tract 1350, University Hts.; On Mission Bay Bridge at Pole 2430; On Mission Bay Bridge at Pole 2336; On Mission Bay Bridge at Pole 2386.

RESOLUTION NO. 68748

BE IT RESOLVED by the Council of the City of San Diego, as follows:

That the Burchasing Agent of the City of San Diego be, and he is hereby authorized and directed to advertise for sealed proposals or bids for furnishing the City of San Diego with 7650 feet of lead covered cable, in accordance with Notice to Bidders, Specifications, Bidding Instructions and Requirements, on file in the office of the City Clerk bearing Document No. 311623. Approved as to form: H.B.DANIEL

APPROVED JAN 10 1939 R.W.FLACK City Manager.

RESOLUTION NO. 68749

BE IT RESOLVED by the Council of the City of San Diego, as follows: That Resolution No. 68672, adopted December 20th, 1938, regarding the matter of unpaid taxes on property in La Binda Park, be and it is hereby repealed. I HEREBY CERTIFY that the above and foregoing is a full, true and correct copy of Resolutions Nos. 68718 to 68749 inclusive of the Resolutions of the City of San Diego, California, as passed and adopted by the Council of said City on the 10th day of January, 1939.

J.M.ASHLEY City Clerk of the City of San Diego, California.

By_____ Helen In Willig Deputy.

RESOLUTION NO. 68750

BE IT RESOLVED by the Council of the City of San Diego, as follows: That the City Attorney is hereby authorized to proceed with the preparation of the necessary papers to place on the ballot at the Primary Election a proposed Charter amendment regarding the term of members of the Board of Education; as requested in Document No. 311626.

RESOLUTION NO. 68751

BE IT RESOLVED by the Council of the City of San Diego, as follows: That the City Clerk is hereby authorized to send a copy of Resolution of Intention No. 68625, proposing to discontinue the use of certain land as a portion of Torrey Pines Park to the proper Government officials.

That the City Manager is hereby authorized, to send a letter, stating that the City will take no steps, pending the election, to dispossess the United States Agricultural Department experimental station.

RESOLUTION NO. 68752

BE IT RESOLVED by the Council of the City of San Diego, as follows:

That the appeal of Robert L. Beegle, et ux, filed in the office of the City Clerk January 17th, 1939, under Document No. 311707, from the City Engineer's assessment, made to cover the costs and expenses of paving the Alley in Block 4, Wilshire Place, in said City, under Resolution of Intention No. 68044, adopted by the Council August 16th, 1938, be, and the said appeal, and all other appeals, is hereby overruled and denied; And the City Engineer's said Assessment is hereby confirmed and approved, and the

City Engineer of said City is hereby authorized and directed to attach his warrant thereto and record and issue the same in the manner and form provided by law. Said warrant shall bear date of this order.

RESOLUTION NO. 68753

APPOINTING TIME AND PLACE FOR HEARING PROTESTS, AND DIRECTING CLERK TO GIVE NOTICE OF SAID HEARING.

TALMADGE PARK LIGHTING DISTRICT NO. 2.

WHEREAS, the City Engineer of the City of San Diego, California, having made and filed on the 13th day January, 1939, with the Clerk of the Council of said City of San Diego, a report, in writing, as required by Resolution of Intention No. 68678, adopted by said Council on the 27th day of December, 1938, and on file in the office of the City Clerk of said City, and said Clerk having presented the said report to said Council for consideration, and said report appearing in all particulars to be in the form and substance required by law, NOW THEREFORE,

BE IT RESOLVED by the Council of the City of San Diego, as follows:

That Tuesday, the 14th day of February, 1939, at 10:00 o'clock in the fore noon of said day, and the Council Chamber on the third floor of the City Hall, in said City of San Diego, be, and the same hereby are, appointed as the time and place for hearing protests in relation to the following proposed improvement, to-wit:

The furnishing of electric current for the lighting of the ornamental street lights located on:

HART DRIVE, for its entire length;

ARGOS DRIVE, for its entire length; ALDER PLACE, for its entire length; and

JEFFERSON STREET, between the westerly line of Talmadge Park Unit No. 2 and its termination in Alder Place.

Said furnishing of electric current shall be for a period of one year from and including April 1, 1939, to-wit, to and including March 31, 1940.

And said Clerk of said Council is hereby directed to cause to be conspicuously posted along all streets and parts of streets and other public places and rights of way owned or held by said City where any work or improvement described in said Resolution of Intention is to be done or made, notices of the passage of said Resolution of Intention and of the filing of said report, in the manner and in the form required by law, and shall also cause a notice similar in substance to be published by two consecutive insertions in The San Diego Sun, a daily newspaper published and circulated in the City of San Diego, said newspaper being hereby designated by said Council for that purpose. And said Clerk is hereby further directed to post and publish the said notice, as above provided, at least ten days before the date set for the hearing of said protests. Passed and adopted by the said Council of the said City of San Diego, California, this 17th day of January, 1939, by the following vote, to-wit: YEAS-Councilmen: Crandall, Housh, Fish, Stannard, Siebert and Mayor Benbough NAYS-Councilmen: None ABSENT-Councilman: Wansley ATTEST: P.J.BENBOUGH Mayor of the City of San Diego, California J.M.ASHLEY (SEAL) City Clerk of the City of San Diego, California By CLARK M. FOOTE, JR Deputy. I HEREBY CERTIFY that the above and foregoing resolution was passed by the Council of the said City of San Diego, at the time and by the vote, above stated. J.M.ASHLEY City Clerk of the City of San Diego, California (SEAL) By CLARK M. FOOTE, JR Deputy.

APPOINTING TIME AND PLACE FOR HEARING PROTESTS, AND

DIRECTING CLERK TO GIVE NOTICE OF SAID HEARING. TALMADGE PARK LIGHTING DISTRICT NO. 1.

WHEREAS, the City Engineer of the City of San Diego, California, having made and filed on the 12th day of January, 1939, with the Clerk of the Council of said City of San Diego, a report, in writing, as required by Resolution of Intention No. 68677, adopted by said Council on the 27th day of December, 1938, and on file in the office of the City Clerk of said City, and said Clerk having presented the said report to said Council for consideration, and said report appearing in all particulars to be in the form and substance required by law, NOW, THEREFORE,

BE IT RESOLVED by the Council of the City of San Diego, as follows:

That Tuesday, the 14th day of February, 1939, at 10:00 o'clock in the fore noon of said day, and the Council Chamber on the third floor of the City Hall, in said City of San Diego, be, and the same hereby are, appointed as the time and place for hearing protests in relation to the following proposed improvement, to-wit:

The furnishing of electric current for the lighting of the ornamental street lights located on:

VAN DYKE AVENUE, between the southerly and northerly boundary lines of Talmadge Park;

TALMADGE DRIVE, for its entire length;

VAN DYKE PLACE, for its entire length; and

ADAMS AVENUE, between the westerly line of Talmadge Park and the southerly prolongation of the easterly line of Lot 184, Talmadge Park.

Such furnishing of electric current shall be for a period of one year from and in cluding April 1, 1939, to-wit, to and including March 31, 1940.

And said Clerk of said Council is hereby directed to cause to be conspicuously posted along all streets and parts of streets and other public places and rights of way owned or held by said City where any work or improvement described in said Resolution of Intention is to be done or made, notices of the passage of said Resolution of Intention and of the filing of said report, in the manner and in the form required by law, and shall also cause a notice similar in substance to be published by two consecutive insertions in The San Diego Sun, a daily newspaper published and circulated in the City of San Diego, said newspaper being hereby designated by said Council for that purpose.

And said Clerk is hereby further directed to post and publish the said notice, as above provided, at least ten days before the date set for the hearing of said protests. Passed and adopted by the said Council of the said City of San Diego, California,

this 17th day of January, 1939, by the following vote, to-wit: YEAS-Councilmen: Crandall, Housh, Fish, Stannard, Siebert and Mayor Benbough NAYS-Councilmen: None ABSENT-Councilman: Wansley

ATTEST: P.J.BENBOUGH

Mayor of the City of San Diego, California J.M.ASHLEY

(SEAL)

(SEAL)

366

City Clerk of the City of San Diego, California By CLARK M. FOOTE, JR

Deputy.

I HEREBY CERTIFY that the above and foregoing resolution was passed by the Council of the said City of San Diego, at the time and by the vote, above stated.

J.M.ASHLEY

City Clerk of the City of San Diego, California By CLARK M. FOOTE, JR

Deputy.

RESOLUTION NO. 68755

WHEREAS, during the construction of the San Diego City and County Administration Building on the Civic Center Site Chas. Hays has been employed as an Inspector; and WHEREAS, the construction work on said building has been completed, and the services of the said Chas. Hays will not be required after January 31st, 1939; NOW, THEREFORE, BE IT RESOLVED by the Council of the City of San Diego, as follows:

That the services of Chas. Hays, as Inspector on the San Diego City and County Administration Building on the Civic Center site, in The City of San Diego, shall terminate on the 31st day of January, 1939. BE IT FURTHER RESOLVED, that this resolution shall be null and void and of no

BE IT FURTHER RESOLVED, that this resolution shall be null and void and of no force and effect unless and until the Board of Supervisors of the County of San Diego shall have passed and adopted a resolution identical in substance and effect. Approved as to form by: H.B.DANIEL

Passed and adopted by the said Council of the said City of San Diego, California, this 17th day of January, 1939, by the following vote, to-wit: YEAS-Councilmen: Crandall, Housh, Fish, Stannard, Siebert and Mayor Benbough

NAYS-Councilmen: None ABSENT-Councilman: Wansley ATTEST: P.J.BENBOUGH Mayor of the City of San Diego, California J.M.ASHLEY (SEAL) City Clerk of the City of San Diego, California By CLARK M. FOOTE, JR Deputy. I HEREBY CERTIFY that the above and foregoing resolution was passed by the Council of the said City of San Diego, at the time and by the vote, above stated. J.M.ASHLEY City Clerk of the City of San Diego, California (SEAL) By CLARK M. FOOTE, JR Deputy. RESOLUTION NO. 68756 BE IT RESOLVED by the Council of the City of San Diego, as follows: That the City Manager of said City be, and he is hereby authorized and directed to execute on behalf of the City of San Diego an Option to Purchase, between John T. Stewart, 3rd, and The City of San Diego, covering the following described property: Lots A to M, inclusive, in Block 2; and Lots A to Z, inclusive, in Blocks 4,6,8, 10 and 12, La Binda Park, in the City of San Diego, according to Map thereof No. 1538 filed in the office of the County Recorder of San Diego County, California. ۰.

BE IT RESOLVED by the Council of the City of San Diego, as follows:

That the petiton of the San Diego Unified School District, contained in Document No. 311250, for closing Haines Street, between Emerald and Diamond Streets, is hereby granted. The City Engineer is hereby authorized and directed to furnish a description of the lands to be closed, and a description of the district of lands to be assessed for said proposed closing.

RESOLUTION NO. 68758

BE IT RESOLVED by the Council of the City of San Diego, as follows: That the Civic Center Building Committee is hereby authorized to incur an expense item of not to exceed \$50.00 for the purpose of installing bulletin boards in the lobby of the Civic Center Administration Building.

BE IT FURTHER RESOLVED, that this resolution shall be null and void and of no force and effect unless and until the Board of Supervisors of the County of San Diego shall have passed and adopted a resolution identical in substance and effect.

RESOLUTION NO. 68759

BE IT RESOLVED by the Council of the City of San Diego, as follows: That permission be, and it is hereby granted to George C.M.Dickson, 3055 Ivy Street, to erect a single family residence in Zone R-1, on Lot 331, Talmadge Park #2, with a side yard of four feet on the northerly side of the lot only. That a variance to the restrictions of Section 8a of Ordinance No. 8924, as amend-

That a variance to the restrictions of Section &a of Ordinance No. 8924, as amended, of the Ordinances of the City of San Diego, California, be and it is hereby granted, in so far as said restrictions relate to the property mentioned above.

RESOLUTION NO. 68760

BE IT RESOLVED by the Council of the City of San Diego, as follows: That, providing a setback of ten feet is kept on Palm Street, and a five goot setback is maintained along Front and Albatross Streets, permission is hereby granted to Raffael Lorini and Louise C. Lorini, East Derry, N.H., to erect four residences on four lots in Zone R-1, on Lots E,F,G & H, Block 335, Horton's Addition.

That a variance to the restrictions of Ordinance No. 12987, of the ordinances of the City of San Diego, California, be and it is hereby granted, in so far as said restrictions relate to the property mentioned above.

RESOLUTION NO. 68761

BE IT RESOLVED by the Council of the City of San Diego, as follows: That permission be, and it is hereby granted to the Starkey Investment Company and to Mrs. J.M.Snell, 2359 - 4th Avenue, to convert a building at 4232 University Avenue into a hotel, with no side yard, with no rear yard, and with a lot coverage of 95 per cent, on the west 80 feet of Lots 25 and 26, Block 44, City Heights. That a variance to the restrictions of Section 8a of Ordinance No. 8924, as amend

That a variance to the restrictions of Section 8a of Ordinance No. 8924, as amend ed, of the Ordinances of the City of San Diego, California, be and it is hereby granted, in so far as said restrictions relate to the property mentioned above.

RESOLUTION NO. 68762

BE IT RESOLVED by the Council of the City of San Diego, as follows:

That the City Attorney is hereby authorized and directed to draft the necessary ordinance to change the property in Blocks 368 and 369, Horton's Addition, from Zone R-1 to Zone R-4 as requested in Document No. 311682.

RESOLUTION NO. 68763

BE IT RESOLVED by the Council of the City of San Diego, as follows:

That permission be, and it is hereby granted to Jack R. Graves, 3967 Centre Street, to erect a residence to the property line on Ibis Street, on Lots 4,5 and 6, Block 406, Subdivision of Pueblo Lot 1122.

The provisions of Setback Ordinance No. 12321, of the Ordinances of the City of San Diego, California, are hereby suspended, in so far as they relate to the property mentioned above.

RESOLUTION NO. 68764

BE IT RESOLVED by the Council of the City of San Diego, as follows: That the City Attorney is hereby requested to make a recommendation, to be submitted in time for next Tuesday's meeting, regarding the claim of Albert Lee and Richmond Jackson for legal fees in connection with suits regarding the construction of Police Headquarters, City Jail, etc. 367

RESOLUTION NO. 68765

BE IT RESOLVED by the Council of the City of San Diego, as follows: That the claim of Lucian Thorpe, 2226 Morena Blvd., Pacific Beach, filed on December 21st, 1938, against the City of San Diego, in the amount of \$39.30; alleged to be due on account of property damage caused by the bursting of a 16" water main; is hereby granted.

RESOLUTION NO. 68766

BE IT RESOLVED by the Council of the City of San Diego, as follows: That the claim of Mrs. O.B.Buckley, 3061 Walton Place, filed on January 6th, 1939, against the City of San Diego, in the amount of \$36.59; alleged to be due on account of dam age caused by a City trash truck; is hereby granted.

RESOLUTION NO. 68767

BE IT RESOLVED by the Council of the City of San Diego, as follows:

That the City Attorney is hereby authorized and directed to prepare an Ordinance appropriating \$1500.00 for protection of property at Mission Beach, as recommended verbally by the City Manager; also, for protecting City streets in Ocean Beach and Pacific Beach.

BE IT RESOLVED by the Council of the City of San Diego, as follows: That the City Attorney is hereby requested to secure waivers of damage from property owners in the area to be protected by the City from the ocean tides.

RESOLUTION NO. 68769

BE IT RESOLVED by the Council of the City of San Diego, as follows: That the City Engineer is hereby authorized to prepare plans for the improvement of Cedar Street, in the vicinity of the Civic Center, under an assessment plan.

RESOLUTION NO. 68770

BE IT RESOLVED by the Council of the City of San Diego, as follows:

That the City Engineer is hereby authorized to prepare information on the matter of flood damage at Mission Beach and vicinity; and to visit Sacramento while the Legislature is in session to present such data, if deemed necessary.

Reference is hereby made to Document No. 311708, relative to the possibility of securing State aid in repairing flood damage.

I HEREBY CERTIFY that the above and foregoing is a full, true and correct copy of Resolutions Nos. 68750, to 68770 inclusive of the Resolutions of the City of San Diego, California, as passed and adopted by the Council of said City on the 17th day of January, 1939.

J.M.ASHLEY CITY Clerk of the City of San Diego, California.

By Kelen M. Willig Deputy.

RESOLUTION NO. 68771

BE IT RESOLVED by the Council of the City of San Diego, as follows: That Mr. W.E. Hoberts is hereby requested to submit to the Council and City Manager at the earliest possible date, a set up of the organization contemplated under the proposed Ordinance, for maintenance of the Civic Center Building, and an estimated annual budget thereunder; showing one the basis of the Ordinance what it will cost the City.

The City Manager, upon receipt of such an estimated budget, is requested to submit to the Council the comparative cost to the City under such plan as he might suggest.

RESOLUTION NO. 68772 DECLARING AND DETERMINING THAT THE PUBLIC INTEREST AND NECESSITY OF THE CITY OF SAN DIEGO DEMAND THE ACQUISITION OF THE WATER SYSTEM AND WATER PROPERTIES OF THE SAN DIEGO WATER SUPPLY COMPANY ALONG THE SAN DIEGUITO RIVER, IN THE COUNTY OF SAN DIEGO, PURSUANT TO THE TERMS AND CONDITIONS CONTAINED IN THAT CERTAIN LEASE AND OPTION TO PURCHASE BETWEEN SAN DIEGUITO WATER COMPANY AND THE CITY OF SAN DIEGO, DATED OCTOBER 5, 1925, FILED IN THE OFFICE OF THE CITY CLERK UNDER DOCUMENT NO. 177947, AND RECORDED IN BOOK NO. 21, AT PAGE 369, ET SEQ., OF LEASES, RECORDS OF SAN DIEGO COUNTY, CALIFORNIA; AND THAT THE PURCHASE OF SAID WATER SYSTEM AND WATER PROPERTIES IS NECESSARY AND CONVENIENT TO CARRY OUT THE OBJECTS, PURPOSES AND POWERS OF THE MUNICIPALITY, AND THAT THE COST THERE-OF WILL BE TOO GREAT TO BE PAID OUT OF THE ORDINARY ANNUAL INCOME AND REVENUE OF THE MUNICIPALITY, AND RECITING THE ESTIMATED COST OF SAID PURCHASE.

WHEREAS, heretofore, to-wit, under date of ^October 5, 1925, The City of San Diego entered into a lease and option to purchase with the San Dieguito Water Company, which said lease and option to purchase is filed in the office of the City Clerk of said City as Document No. 177947, and is recorded in Book No. 21, at page 369, et seq., of Leases, Records of San Diego County, California, wherein and whereby said City leased for a period of thirty (30) years from the San Dieguito Water Company certain properties located upon and along the San Dieguito River, in the County of San Diego, State of California, consisting of dams, reservoirs, reservoir sites, water-bearing lands, water rights, pipes and aqueducts and rights of way therefor, and certain other properties suitable and proper for supplying said City and its inhabitants with water; all of said properties aforesaid constituting what is sometimes known and will be hereafter designated and referred to as "San Dieguito Water System," all as more particularly and in detail described in said lease and option to purchase; and

368

WHEREAS, said City ever since said October 5, 1925, has been and now is in continuous possession and operation of said water system under said lease and option to purchase; and

WHEREAS, said lease and option to purchase, among other things, provides by Article XVI thereof that

"At any time after the payment of said five hundred thousand dollars (\$500,000.00) and so long as lessee is in no way in default in respect to any of the covenants in this indenture contained, lessee shall, if it elects to exercise said option, give notice thereof in writing to the lessor, which notice shall state that lessee has elected to purchase said property, and the date on which lessee intends to consummate said purchase, which date must be one of the dates set forth in Column No. 1 of the table next following, provided, however, that said notice must be given at least one year, but not more than two years in advance of the date fixed in said notice as aforesaid for the consummation of said purchase;"

and

WHEREAS, under said lease and option contract the City is obligated to make certain yearly payments, including interest at the rate of six per cent per annum upon unpaid portions of the total purchase price thereof, and by exercising at this time said option to purchase and acquire said system, instead of paying therefor the stipulated yearly installments and interest until the termination of said contract, approximately sixteen years hence, the City will be enabled to save in interest charges more than \$850,000.00 over said period; and

WHEREAS, pursuant to the provisions of said Article XVI of said agreement the Council of the City of San Diego did by Resolution No. 68594, duly passed and adopted on the 6th day of December, 1938, elect to exercise the option to purchase said San Dieguito water system pursuant to and under the terms and conditions contained in said lease and option agreement; and WHEREAS, subsequent to the execution of said lease and option to purchase the name of said San Dieguito Water Company has been changed to San Diego Water Supply Company; NOW. THEREFORE IT IS HEREBY RESOLVED and DETERMINED by the Council of the City of San Diego that the public interest and necessity of The City of San Diego and the inhabitants thereof demand the acquisition and purchase by said The City of San Diego of said San Dieguito Water System, to the end that an additional water supply may be permanently acquired and furnished for said City and for the inhabitants thereof, and to the end that the immediate acquisition and purchase of said water system will result in a saving to said City of more than \$850,000.00 of the ultimate cost of acquiring said system if such acquisition and purchase were deferred to the final termination date of said lease and option agreement. IT IS FURTHER RESOLVED AND DETERMINED that the acquisition and purchase of said San Dieguito Water System, as aforesaid, is necessary and convenient to carry out the objects, purposes and powers of said City, and is a suitable and proper means for acquiring permanently and furnishing an additional and necessary supply of water for said City and its inhabitants, and to conserve and lessen the expenditure of the public funds. IT IS FURTHER RESOLVED AND DETERMINED that the estimated cost of purchasing and <acquiring said San Dieguito Water System, as aforesaid, is two million, six hundred thousand dollars (\$2,600,000.00), which said cost will be too great to be paid out of the ordinary annual income and revenue of said Cityl Approved as to form by: H.B.DANIEL Passed and adopted by the said Council of the said City of San Diego, California, this 23rd day of January, 1939, by the following vote, to-wit: YEAS-Councilmen: Crandall, Wansley, Housh, Fish, Stannard and Siebert NAYS-Councilmen: Nnne ABSENT-Mayor Benbough ATTEST: JOHN S. SIEBERT Vice Mayor of the City of San Diego, California J.M.ASHLEY (SEAL) City Clerk of the City of San Diego, California By CLARK M. FOOTE, JR Deputy. I HEREBY CERTIFY that the above and foregoing resolution was passed by the $Coun_F$ cil of the said City of San Diego, at the time and by the vote, above stated. J.M.ASHLEY (SEAL) City Clerk of the City of San Diego, California By CLARK M. FOOTE, JR Deputy. I HEREBY CERTIFY that the above and foregoing is a full, true and correct copy. of Resolutions Nos. 68771 and 68772 of the Resolutions of the City of San Diego, California, as passed and adopted by the Council of the City of San Diego, on the 23d day of January, 1939. J.M.ASHLEY City Clerk of the City of San Diego, California By_____ Kelen M. Willig Deputy. RESOLUTION NO. 68773 BE IT RESOLVED by the Council of the City of San Diego, as follows: That the protests against the proposed paving of the Alley in Block 1, North Highland Park, between the northeasterly line of Boundary Street and the southerly prolongation of the east line of Lot 20, said Block 1, be and they are hereby sustained; and the proceedings are hereby abandoned. The City Engineer's report shows that 61% of the frontage on the portion of the Alley sought to be improved have protested against the work. RESOLUTION NO. 68774

369

THAT WHEREAS, Messrs. Albert J. Lee and Richmond Jackson, Attorneys at Law, rendered valuable and efficient services in aiding the City Attorney in defense of those certain suits, entitled, "Burdick, et al., Plaintiffs, v. The City of San Diego, et al., Defendents, "Ato the end that both suits were determined favorably to the City; BE IT RESOLVED by the Council of the City of San Diego, as follows:

That the Council of the City of San Diego is extremely appreciative of the valuable services rendered by Albert J. Lee and Richmond Jackson in assisting the City Attorney in the defense of the above described suits, without cost to the City. BE IT FURTHER RESOLVED, that the City Clerk of the City of San Diego be, and he is hereby authorized and instructed to deliver to each a copy of this resolution. Passed and adopted by the said Council of the said City of San Diego, California, this 24th day of January, 1939, by the following vote, to-wit: YEAS-Councilmen: Crandall, Wansley, Housh, Fish, Stannard and Siebert NAYS-Councilmen: None ABSENT-Mayor Benbough ATTEST: JOHN S. SIEBERT Vice Mayor of the City of San Diego, California J.M.ASHLEY (SEAL) City Clerk of the City of San Diego, California By CLARK M. FOOTE, JR Deputy. I HEREBY CERTIFY that the above and foregoing resolution was passed by the Council of the said City of San Diego, at the time and by the vote, above stated. J.M.ASHLEY (SEAL) City Clerk of the City of San Diego, California By CLARK M. FOOTE, JR Deputy.

SPECIAL ASSESSMENT PROCEEDINGS FOR THE IMPROVEMENT OF

THE ALLEY IN BLOCK 9, WILSHIRE PLACE.

WHEREAS, this Council did by its Resolution No. 68624, do and determine all the things required by Sections 2 and 13 of the "Special Assessment Investigation, Limitation and Majority Protest Act of 1931"; and

WHEREAS, the owners of more than fifteen per cent of the area of the proposed assessment district, as described, in said Resolution No. 68624, did by their return post cards demand the investigation provided for by said Act, NOW, THEREFORE,

BE IT RESOLVED by this Council that it be, and it is hereby determined that the owners of more than fifteen per cent of the area of said assessment district by their return post cards did demand the making of the investigation as provided by said Act.

BE IT FURTHER RESOLVED, that the City Engineer of said City be, and he is hereby authorized and directed to prepare a written report upon the proposed improvement of the ALLEY IN BLOCK 9, WILSHIRE PLACE, between the south line of Monroe Avenue and the easterly production of the south line of Lot 12, said Block 9, in the City of San Diego, California, which report shall contain, in addition to the matters mentioned in Section 2 of said Act, the following information, to-wit:

A. Map, plat or diagram showing:

1. The nature, location and extent of the improvement.

2. Each separate lot or parcel of land to be assessed.

B. The total estimated improvement cost:

1. Incidental expenses to be separately shown.

2. Cost of each class of construction must be separately shown.

C. Assessed value as per latest equalized County Assessment Roll.

1. Of each parcel to be assessed.

2. The total assessed value of all lands to be assessed.

D. The total assessed value of improvements within the district.

E. Total true value of all lands to be assessed, determined as per Section 2 of said Act.

F. The true value of each parcel of the lands to be assessed.

G. The per parcel, and the total outstanding special assessments (exclusive of interest and penalties); showing:

1. Direct special assessments (as under 1911 Street Act).

2. Unpaid, levied advalorem special assessments.

H. Unlevied advalorem special assessments which will be levied upon each parcel of land to be assessed to pay principal of bonds theretofore issued.

1. Estimated on each parcel of land to be assessed.

2. Total estimated amount of such special assessments upon all the lands to be assessed. Said estimates to be proportioned according to the assessed value on said last equalized assessment roll, and also proportioned according to zones (if any), and the percentages of such zones.

I. Estimated direct and advalorem special assessments in all proceedings in which a resolution ordering work has been adopted, but assessment unlevied, showing:

1. Such estimates against each parcel of land to be assessed.

2. Total upon all the parcels of land to be assessed. The advalorem assessments to be computed in the manner provided in paragraph (i) of Section 3 of said Limitation Act.

J. Estimated assessments to be levied in this proceeding as follows:

1. Estimated assessments upon each parcel of land to be assessed.

2. Total assessment to be levied upon all the lands to be assessed.

K. Serial bonds to be issued to represent assessments of \$25.00 or over.

1. Number of years to run.

2. Actual rate of interest.

The full report to be made in conformity with the provisions of the "Special Assessment Investigation, Limitation and Majority Protest Act of 1931," and particularly with Section 3 thereof, and delivered to the Council.

with Section 3 thereof, and delivered to the Council. Passed and adopted by the saidCouncil of the said City of San Diego, California, this 24th day of January, 1939, by the following vote, to-wit: YEAS-Councilmen: Crandall, Housh, Fish, Stannard and Siebert NAYS-Councilmen: None

ABSENT Councilman: Wansley and Mayor Benbough

ATTEST: JOHN S. SIEBERT

Vice Mayor of the City of San Diego, California J.M.ASHLEY

• • • • • •

City Clerk of the City of San Diego, California By CLARK M. FOOTE, JR

Deputy. I HEREBY CERTIFY that the above and foregoing resolution was passed by the Council of the said City of San Diego, at the time and by the vote, above stated. J.M.ASHLEY

> City Clerk of the City of San Diego, California By CLARK M. FOOTE, JR

> > Deputy.

RESOLUTION NO. 68776

SPECIAL ASSESSMENT PROCEEDINGS FOR THE IMPROVEMENT OF

ALLEY IN BLOCK H, ALTADENA.

WHEREAS, this Council did by its Resolution No. 68599, do and determine all the things required by Sections 2 and 13 of the "Special AssessmentInvestigation, Limitation and Majority Protest Act of 1931"; and

WHEREAS, the owners of more than fifteen per cent of the area of the proposed assessment district, as described in said Resolution No. 68599, did by their return post cards demand the investigation provided for by said Act, NOW, THEREFORE,

BE IT RESOLVED by this Council that it be, and it is hereby determined that the owners of more than fifteen per cent of the area of said assessment district by their return post cards did demand the making of the investigation as provided by said Act.

BE IT FURTHER RESOLVED, that the City Engineer of said City be, and he is hereby authorized and directed to prepare a written report upon the proposed improvement of the ALLEY IN BLOCK H, ALTADENA, between the north line of Redwood Street and the westerly line of McKinley Street, in the City of San Diego, California, which report shall contain, in addition to the matters mentioned in Section 2 of said Act, the following information, to-wit:

A. Map, plat or diagram showing:

1. The nature, location and extent of the improvement.

2. Each separate lot or parcel of land to be assessed.

B. The total estimated improvement cost:

1. Incidental expenses to be separately shown.

2. Cost of each class of construction must be separately shown.

(SEAL)

(SEAL)

C. Assessed value as per latest equalized County Assessment Roll. 1. Of each parcel to be assessed. 2. The total assessed value of all lands to be assessed. 2. D. The total assessed value of improvements within the district. E. Total true value of all lands to be assessed, determined as per Section 2 of said Act. F. The true value of each parcel of the lands to be assessed. G. The per parcel, and the total outstanding special assessments (exclusive of interest and penalties); showing: 1. Direct special assessments (as under 1911 Street Act). 2. Unpaid, levied advalorem special assessments. H. Unlevied advalorem special assessments which will be levied upon each parcel of land to be assessed to pay principal of bonds theretofore issued. 1. Estimated on each parcel of land to be assessed. 2. Total estimated amount of such special assessments upon all the lands to be assessed. Said estimates to be proportioned according to the assessed value on said last equalized assessment roll, and also proportioned according to zones (if any), and the percentages of such zones. I. Estimated direct and advalorem special assessments in all proceedings in which a resolution ordering work has been adopted, but assessment unlevied, showing: 1. Such estimates against each parcel of land to be assessed. 2. Total upon all the parcels of land to be assessed. The advalorem assessments to be computed in the manner provided in paragraph (i) of Section 3 of said Limitation Act. J. Estimated assessments to be levied in this proceeding as follows: 1. Estimated assessments upon each parcel of land to be assessed. 2. Total assessment to be levied upon all the lands to be assessed. K. Serial bonds to be issued to represent assessments of \$25.00 or over. 1. Number of years to run. 2. Actual rate of interest. The full report to be made in conformity with the provisions of the "Special Assessment Investigation, Limitation and Majority Protest Act of 1931," and particularly with Section 3 thereof, and delivered to the Council. Passed and adopted by the said Council of the said City of San Diego, California, this 24th day of January, 1939, by the following vote, to-wit: YEAS-Councilmen: Crandall, Housh, Fish, Stannard and Siebert NAYS-Councilmen: None ABSENT-Councilman: Wansley and Mayor Benbough Vice-Mayor of the City of San Diego, California ATTEST: JOHN S. SIEBERT J.M.ASHLEY City Clerk of the City of San Diego, California (SEAL) · · . · · · · · · · · · · · · · By CLARK M. FOOTE, JR Deputy. I HEREBY CERTIFY that the above and foregoing resolution was passed by the Council of the said City of San Diego, at the time and by the vote, above stated. J.M.ASHLEY (SEAL) City Clerk of the City of San Diego, California By CLARK M. FOOTE, JR Deputy. RESOLUTION NO. 68777 NORTH AND SOUTH ALLEY IN BLOCK 113, UNIVERSITY HEIGHTS WHEREAS, the Council of the City of San Diego proposes to adopt a resolution of intention under the Improvement Act of 1911, Stat. 1911, p. 730, and amendments thereto, for the grading, paving and otherwise improving of the north and south ALLEY IN BLOCK 113, UNIVERSITY HEIGHTS, between the south line of Meade Avenue and the north line of the east and west Alley in said Block 113, in the City of San Diego, California; and WHEREAS, the Council of the City of San Diego, pursuant to the authority vested in them by the provisions of the Improvement Act of 1911, and amendments thereto, will invite sealed proposals or bids for doing all of the work hereinbefore described, within said above described limits; NOW, THEREFORE, BE IT RESOLVED by the Council of the City of San Diego, as follows: That in connection with said work and in accordance with the provisions of Art. XII of the Charter of the City of San Diego, this Council does hereby ascertain and declare that the prevailing rate of per diem wages paid by private employers in the City of San Diego for the same quality of service for a day of eight (8) hours for each craft, laborer, type of workman or mechanic needed to execute said work is as follows: Per 8 hour day Per hour Asphalt raker \$ 5.00 \$ 0.625

| | φ).00 | ψ ψ ψ ψ ψ ψ ψ ψ | |
|-------------------------------|--------|---|------------------|
| Asphalt spreader | 5.00 | 0.625 | • |
| Auto mechanic | 6.00 | 0.75 | |
| Backfill machine operator | 6.00 | 0.75 | |
| Blacksmith | 6.00 | 0.75 | |
| Blademan | 6.00 | 0.75 | |
| Bricklayer | 12.00 | 1.50 | |
| Bricklayer tender | 7.00 | 0.875 | |
| Bulldozer operator | 6.00 | 0.75 | |
| Bulldozer operator over 50 HP | 10.00 | 1.25 | |
| Carpenter | 8.00 | 1.00 | |
| Caulker | 6.00 | 0.75 | |
| Cement finisher | 10.00 | 1.25 | |
| Clerk | 6.00 | 0.75 | • |
| Compressor operator | 10.00 | 1.25 | • |
| Concrete mixerman | 10.00 | 1.25 | |
| Concrete spreader | 5.00 | 0.625 | • • • |
| Concrete tamper | 5.00 | 0.625 | с ¹ г |
| | 9.00 | 1.125 | |
| Driller | 7.00 | 0.875 | |
| Driller Drill sharpener | 6.00 | 0.75 | |
| Electrician | 10.00 | 1.25 | 2 6 |
| Engineer, hoisting | 10.00 | 1.25 | • |
| Engineer, asphalt plant | 10.00 | | |
| Finish machine operator | 6.00 | 1.25 | |
| Form setter | 6.00 | 0.75 | |
| Jackhammer man | 7.00 | 0.75 | |
| Kettleman, asphalt or lead | 6.00 | 0.875 | |
| Laborer, common | | 0.75 | |
| | 5.00 | 0.625 | |
| | | | |

0.75 6.00 Materialman Pipelaver 6.00 Plumber 10.00 1.25 6.00 0.75 Powderman 0.75 Pumpman 6.00 Reinforcing steel worker 9.00 1.125 6.00 Road grader operator 0.75 1.25 Roller operator 10.00 Shovel operator, 1 yard and over Shovel operator, less than 1 yard 10.00 1.25 8.00 1.00 Shovel fireman and watchman 7.00 0.875 6.00 Shovel oiler 0.75 0.625 Teamster 5.00 1.25 0.75 0.75 1.25 0.68 Tractor operator, over 50 HP 10.00 Tractor operator, 50 HP and under 6.00 Timekeeper 6.00 Trenching machine operator 10.00 5.44 6.00 Truck driver, 15,500 lbs and under Truck driver, over 15,500 lbs 0.75 0.625 Watchman 5.00 Welder 1.375 11.00 8.00 Skilled labor not above listed 1.00 Legal holidays, including Sundays and Saturdays where crafts work a five day week and other overtime when permitted by law, to be paid for at the rate of time and one half. The foregoing schedule of prevailing rates of per diem wages and rates for overtime and legal holidays, is based, unless otherwise specified, upon a working day of eight hours. In the event that laborers, workmen and mechanics are employed less than eight hours per day, or other basis specified, the per diem wages shall be deemed to be that fraction of the foregoing rates that the number of hours of employment bears to eight hours, or other basis specified. Passed and adopted by the said Council of the said City of San Diego, California. this 24th day of January, 1939, by the following vote, to-wit: YEAS-Councilmen: Crandall, Wansley, Housh, Fish, Stannard and Siebert NAYS-Councilmen: None ABSENT-Mayor Benbough ATTEST: JOHN S. SIEBERT Vice Mayor of the City of San Diego, California J.M.ASHLEY City Clerk of the City of San Diego, California (SEAL) By CLARK M. FOOTE, JR Deputy. I HEREBY CERTIFY that the above and foregoing was passed by the Council of the said City of San Diego, at the time and by the vote, above stated. J.M.ASHLEY (SEAL) City Clerk of the City of San Diego, California By CLARK M. FOOTE, JR Deputy. RESOLUTION NO. 68778 ALLEY IN BLOCK 146, UNIVERSITY HEIGHTS WHEREAS, the Council of the City of San Diego proposes to adopt a resolution of intention under the Improvement Act of 1911, Stat. 1911, p. 730, and amendments thereto, for the grading and paving of the ALLEY IN BLOCK 146, UNIVERSITY HEAGHTS, in the City of San Diego, California, between the north line of Polk Avenue and the south line of Howard Avenue; and WHEREAS, the Council of the City of San Diego, pursuant to the authority vested in them by the provisions of the Improvement Act of 1911, and amendments thereto, will invite sealed proposals or bids for doing all of the work hereinbefore described, within said above described limits; NOW, THEREFORE, BE IT RESOLVED, by the Council of the City of San Diego, as follows: That in connection with said work and in accordance with the provisions of Art. XII of the Charter of the City of San Diego, this Council does hereby ascertain and declare that the prevailing rate of per diem wages paid by private employers in the City of San Diego for the same quality of service for a day of eight (8) hours for each craft, laborer, type of workman or mechanic needed to execute said work is as follows: type o

| е | of | workman or mechanic needed to | execute | said | work is as follo | ows: | 1 | - |
|---|----|-------------------------------|---------|------|------------------|-------|--------------|---------|
| | | | | | Per 8 hour d | lay | Per hour | |
| | | Asphalt raker | | | \$ 5.00 | | \$ 0.625 | • |
| | | Asphalt spreader | | | 5.00 | | 0.625 | |
| | | Auto mêchanic | • | | 6.00 | | 0.75 | 'n |
| | | Backfillmmachine operator | | | 6.00 | | 0.75 | |
| | | Blacksmith | | | 6.00 | | 0.75 | |
| | | Blademan | - | | 6.00 | · · · | 0.75 | |
| | | Bricklayer | | | 12.00 | | 1.50 | |
| | | Bricklayer tender | | | | | 0.875 | · · · · |
| | | Bulldozer operator | | | 7.00 6.00 | · · · | | |
| | | Bulldozer operator over 50 H | IP, | | 10.00 | × . | 0.75 1.25 | |
| | | Carpenter | | | 8.00 | | 1.00 | 1. |
| | | Caulker | | | 6.00 | | 0.75 | |
| | | Cement finisher | | | 10.00 | | 1.25 | |
| | | Clerk | | | 6.00 | | 0.75 | |
| | | Compressor operator | | | 10.00 | | 1.25 | |
| | | Concrete mixerman | | | 10.00 | | 1.25 | • |
| | | Concrete spreader | | | 5.00 | | 0.625 | |
| | | Concrete tamper | | | 5.00 | | 0.625 | |
| | | Crane operator | | | 9.00 | | 1.125 | |
| | | Driller | - | | 7.00 | | 0.875 | |
| | | Drill sharpener | | | 6.00 | | 0.75 | |
| | | Electrician | | | 10.00 | | 1.25 | |
| | • | Engineer, hoisting | | | 10.00 | | 1.25 | |
| | | Engineer, asphalt plant | | | 10.00 | , | 1.25 | |
| | | Finish machine operator | | | 6.00 | | 0.75 | |
| | | Form setter | | | 6.00 | | 0.75 | |
| | | Jackhammer man | | | 7.00 | | 0.875 | |
| | | Kettleman, asphalt or lead | | | 6.00 | | 0.75 | |
| | | Laborer, common | | | 5.00 | | 0.625 | |
| | | Materialman | | | 6.00 | | 0.75 | |
| | | Pipelayer | | | 6.00 | | 0.75 | • |
| | | Plumber | | | 10.00 | | 1.25 | |
| | | | | | 20.00 | | 1.5 | |

0.75 Powderman 6.00 Pumpman 6.00 0.75 Reinforcing steel worker 9.00 1.125 0.75 Road grader operator 6.00 10.00 Roller operator 1.25 Shovel operator, 1 yard and over 10.00 1.25 8.00 Shovel operator, less than 1 yard ·1.00 Shovel fireman and watchman 7.00 0.875 Shovel oiler 6.00 0.7 Teamster 5.00/ 0.625 10.00 1.25 Tractor operator, over 50 HP Tractor operator, 50 HP and under 6.00 0.75 Timekeeper 6.00 0.75 10.00 1.25 Trenching machine operator 5.44 0.68 Truck driver, 15,500 lbs and under 6.00 Truck driver, over 15,500 lbs 0.75 Watchman 5.00 0.625 11.00 Welder 1.375 . 8.00 Skilled labor not above listed 1.00 Legal holidays, including Sundays and Saturdays where crafts work a five day week, and other overtime when permitted by law, to be paid for at the rate of time and one half. The foregoing schedule of prevailing rates of per diem wages and rates for overtime and legal holidays, is based, unless otherwise specified, upon a working day of eight hours. In the event that laborers, workmen and mechanics are employed less than eight hours per day, or other basis specified, the per diem wages shall be deemed to be that fraction of the foregoing rates that the number of hours of employment bears to eight hours, or other basis specified. Passed and adopted by the said Council of the said City of San Diego, California, this 24th day of January, 1939, by the following vote, to-wit: YEAS-Councilmen: Crandall, Wansley, Housh, Fish, Stannard and Siebert NAYS-Councilmen: None ABSENT-Mayor Benbough ATTEST: JOHN S. SIEBERT Vice-Mayor of the City of San Diego, California J.M.ASHLEY City Clerk of the City of San Diego, California (SEAL) By CLARK M. FOOTE, JR Deputy. I HEREBY CERTIFY that the above and foregoing resolution was passed by the Council of the said City of San Diego, at the time and by the vote, above stated. J.M.ASHLEY (SEAL) City Clerk of the City of San Diego, California By CLARK M. FOOTE, JR Deputy. RESOLUTION NO. 68779 BE IT RESOLVED by the Council of the City of San Diego, as follows: That pursuant to the provisions of Ordinance No. 709 (New Series), (Traffic Ordinance), adopted July 9, 1935, the following bus zones are hereby established: On the east side of FOURTH AVENUE, running south forth (40) feet from the south line of Broadway; On the south side of "C" STREET, running west fifty (50) feet from the west line of Fifth Avenue: On the north side of MARKET STREET, running east forty (40) feet from the east line of Fifth Avenue. The Traffic Commission is hereby authorized and directed to paint the adjacent. curbs in conformity to the regulations and requirements of the Vehicle Code of California. BE IT FURTHER RESOLVED that the following street car passenger loading zones be abandoned and discontinued: On MARKET STREET, east of Fifth Avenue; On MARKET STREET, west of Twelfth Avenue; On MARKET STREET, west of Sixteenth Street; On MARKET STREET, west of Twenty-second Street; On MARKET STREET, east of Twenty-second Street; On MARKET STREET, west of Twenty-fourth Street; On MARKET STREET, east of Twenty-fourth Street; On TWENTY-FIFTH STREET, south of Imperial Avenue; On OCEAN VIEW BOULEVARD, west of Twenty-eight Street;

On OCEAN VIEW BOULEVARD, east of Twenty-eighth Street.

373

The Traffic Commission is hereby authorized and directed to remove street markers and paint markings at above enumerated abandoned locations. Approved as to form by: HARRY S. CLARK Passed and adopted by the said Council of the said City of San Diego, California, this 24th day of January, 1939, by the following vote, to-wit: YEAS-Councilmen: Crandall, Wansley, Housh, Fish, Stannard and Siebert NAYS-Councilmen: None ABSENT-Mayor Benbough ATTEST: JOHN S. SIEBERT Vice Mayor of the City of San Diego, California J.M.ASHLEY (SEAL) City Clerk of the City of San Diego, California By ALM.WADSTROM Deputy. · · . I HEREBY CERTIFY that the above and foregoing resolution was passed by the Council of the said City of San Diego, at the time and by the vote, above stated. J.M.ASHLEY (SEAL) City Clerk of the City of San Diego, California By A.M.WADSTROM Deputy. RESOLUTION NO. 68780 . . . BE IT RESOLVED by the Council of the City of San Diego, as follows: That any liability under the bond of John G. Morley executed by the said John G. Morley and the National Surety Corporation to The City of San Diego, dated October 3, 1938, for any acts of said John G. Morley in the performance of his duty as Park Director, on and after January 1, 1939, be considered as not covered by the terms of saidbond; and that from and after said date of January 1, 1939, said National Surety Corporation as Surety, be released from future liability for any act committed by the said John G. Morley subsequent to said date.

Approved as to form by: J.H.McKINNEY

RESOLUTION NO. 68781

BE IT RESOLVED by the Council of the City of San Diego, as follows:

That the deed of Lilah C. Donaldson, executed in favor of The City of San Diego, bearing date December 29, 1938, conveying to said City an easement and right of way for sewer purposes through, along and across the rear 10 feet of all of Lot 26, and the south one-half of Lot 25, in Block E, excepting therefrom the east 50 feet of said lots, in Monticello Addition, according to Map thereof No. 1154 filed in the office of the County Recorder of San Diego County, California, December 2, 1908, be, and the same is hereby accepted on the conditions therein expressed;

And the City Clerk of said City is hereby authorized and directed to file the said deed of record in the office of the County Recorder of San Diego County, California, together with a certified copy of this resolution.

RESOLUTION NO. 68782

BE IT RESOLVED by the Council of the City of San Diego, as follows:

That the Purchasing Agent of the City of San Diego be and he is hereby authorized and directed to advertise for sealed proposals or bids for supplying The City of San Diego's requirements of gasoline for a period of five months, beginning February 15, 1939, with the option of extension at the same terms for a further period of twelve months from and after July 15, 1939, in accordance with Notice to Bidders, Specifications, Bidding Instructions and Requirements on file in the office of the City Clerk bearing Document No. 311765. Approved as to form: H.B.DANIEL

APPROVED JAN 19 1939 R.W.FLACK City Manager.

RESOLUTION NO. 68783

A RESOLUTION PROPOSING AN AMENDMENT TO SECTION 66,

ARTICLE VI, AND AN AMENDMENT TO SECTION 110, ARTICLE

VII, OF THÉ CHARTER OF THE CITY OF SAN DIEGÓ.

BE IT RESOLVED by the Council of the City of San Diego, as follows:

Pursuant to the provisions of Section Eight of Article Eleven of the Constitution of the State of California, the Council of the City of San Diego, being the legislative body of said City, hereby proposes to the qualified electors thereof the following amendments to the present Charter of said City:

PROPOSITION I.

Amend Section 66, Article VI, of the Charter of the City of San Diego, so as to read as follows:

"Section 66. BOARD OF EDUCATION. The government of the San Diego Unified School District shall be vested in a Board of Education, composed of five members who shall be elected at large by the electors of the School District at the same time as the members of the City Council. The candidates for the Board of Education shall have been qualified voters of the district at least three years prior to their nomination. The members shall serve for a term of six years, or until their successors are elected and qualified, except as herein provided. Thepresent members of the Board shall serve out their unexpired terms. Thereafter, there shall be elected three members in 1941 who shall so classify themselves by lot that the terms of two will expire at the end of four gears and the term of the third will expire at the end of six years. Commencing in 1943 and thereafter, all members shall be elected for six year terms. Any vacancy in the Body shall be filled by the Board of Education until the next general municipal election, when a member shall be elected to fill the unexpired term. Each member shall receive a compensation of six hundred dollars per annum payable in monthly installments."

PROPOSITION II.

Amend Section 110, Article VII, of the Charter of the City of San Diego, so as to read as follows:

"Section 110. TIME FOR BRINGING SUITS AGAINST THE CITY. No suit shall be brought on any claim for money or damages against The City of San Diego, or any officer or commission of the City, until a demand for the same has been presented to the Auditor and Comptroller and rejected in whole or in part by the Council. If rejected in part, suit may be brought to recover the whole. Except in those cases where a shorter period of time is provided by law, all claims for damages against the City must be presented within six months after the occurrence from which the damages arose, and all other claims or demands shall be presented within six months after the last item of the account or claim has accrued." Presented by: R.W.FLACK

Approved as to form by: H:B.DANIEL

Passed and adopted by the said Council of the said City of San Diego, California, this 24th day of January, 1939, by the following vote, to-wit: YEAS-Councilmen: Crandall, Wansley, Housh, Fish, Stannard and Siebert NAYS-Councilmen: None ABSENT-Mayor Benbough ATTEST: JOHN S. SIEBERT Vice Mayor of the City of San Diego, California J.M.ASHLEY City Clerk of the City of San Diego, California (SEAL) . By A.M.WADSTROM Deputy. I HEREBY CERTIFY that the above and foregoing resolution was passed by the Council of the said City of San Diego, at the time and by the vote, above stated. J.M.ASHLEY City Clerk of the City of San Diego, California By A.M.WADSTROM (SEAL) Deputy. RESOLUTION NO. 68784 BE IT RESOLVED by the Council of the City of San Diego, as follows: That the petition of Mrs. N.A.Garner, 8008 Girard Avenue, La Jolla, contained in Document No. 311666, for a refund of \$3.00 on Food Handling Permit, Receipt No. 25448, to operate a tea room at the address mentioned, is hereby granted.

The City Attorney is hereby authorized to draft an ordinance refunding the sum of \$3.00 to Mrs. N.A.Garner.

375

BE IT RESOLVED by the Council of the City of San Diego, as follows:

That permission be, and it is hereby granted to O.K.Bullard, c/o Frank Hope, to erect a doctor's office not closer to the property line on Fourth Avenue than ten feet, on Lot A, Block 304, Horton's Addition.

That the provisions of Setback Ordinance No. 12321, of the Ordinances of the City of San Diego, California, be and they are hereby suspended, in so far as they relate to the property mentioned above.

RESOLUTION NO. 68786

BE IT RESOLVED by the Council of the City of San Diego, as follows:

That permission be, and it is hereby granted to David C. Campbell, c/o Frank Hope to erect a residence and garage not closer to the property line on Udal Street than twelve feet six inches, on Lots 10, 11 & 12, Block 168, Roseville.

That the provisions of Setback Ordinance No. 12321, of the Ordinances of the City of San Diego, California, be and they are hereby suspended, in so far as they relate to the property mentioned above.

RESOLUTION NO. 68787

BE IT RESOLVED by the Council of the City of San Diego, as follows: That, providing a setback of fifteen feet is maintained on both Henry and

California Streets, permission is hereby granted to C.A.Baldwin, 8529 West 3rd Street, Los Angeles, to erect and operate five single family residences in Zone R-1 on Lot 6, Block 204, Middletown; all of Block 203, Middletown; and Lots 1 to 12, Block 8, Middletown Addition. It is understood each parcel will contain more than the minimum area required by City Ordinance.

That a variance to the restrictions of Ordinance No. 12990, of the Ordinances of the City of San Diego, California, be and it is hereby granted, in so far as said restrictions relate to the property mentioned above.

RESOLUTION NO. 68788

BE IT RESOLVED by the Council of the City of San Diego, as follows: That permission be, and it is hereby granted to A.D. Moore, $4328\frac{1}{2}$ - 46th Street, to conduct an auto court of ten units on Lots 45, 46 and 47, Block 44, Tract 1368, Fairmount, at 50th Street and El Cajon Boulevard; as petitioned for under Document No. 311787.

RESOLUTION NO. 68789

BE IT RESOLVED by the Council of the City of San Diego, as follows: That permission be, and it is hereby granted to Gilbert Spleen and Estello Spleen. to erect an eight-unit Apartment not closer to the property line on 22nd Street than five feet, on Lot 6, Block 45, Culverwell & Taggart's Addition, at the northeast corner of 22nd and E Streets.

That the provisions of Setback Ordinance No. 12321 of the ordinances of the City of San Diego, California, be and they are hereby suspended, in so far as they relate to the property mentioned above.

RESOLUTION NO. 68790

BE IT RESOLVED by the Council of the City of San Diego, as follows:

That the petition of residents, contained in Document No. 311777, for additional facilities at the East San Diego recreation center on Fairmount Avenue, is hereby referred to the Budget Box.

The City Manager is requested to have all these facilities possible installed at the present time.

RESOLUTION NO. 68791

BE IT RESOLVED by the Council of the City of San Diego, as follows: That the City Attorney is hereby authorized to request a reply from the District Attorney, relative to letter dated January 5, 1939, subject: Status of unused balance in the City and County Administration Building Construction Fund.

RESOLUTION NO. 68792

BE IT RESOLVED by the Council of the City of San Diego, as follows:

That the City Attorney is hereby instructed promptly to institute appropriate legal action to determine the right of the City of San Diego to the possession of the Mission Beach Amusement Center; irrespective of the attitude of the State Park Commission and the opinion of the Attorney General thereon.

RESOLUTION NO. 68793

BE IT RESOLVED by the Council of the City of San Diego, as follows: That, providing a setback of fifteen feet is maintained on both Draper Street and Bon Air Street, permission is hereby granted to John Morgan, 1332 Torrey Pines Road, to erect and operate four residences on Lots 5 and 6, Block F, Starkey's Prospect Park, in Zone R-2. That a variance to the restrictions of Ordinance No. 13294, of the ordinances of the City of San Diego, California, be and it is hereby granted, in so far as said restrictions relate to the property mentioned above.

RESOLUTION NO. 68794

BE IT RESOLVED by the Council of the City of San Diego, as follows: That the City Manager is hereby authorized to arrange for the collection of water bills at the San Diego Trust and Savings Bank, 6th Avenue and Broadway; also, by the First National Bank, 5th Avenue and Broadway.

I HEREBY CERTIFY that the above and foregoing is a full, true and correct copy of Resolutions Nos. 68773 to 68794 inclusive of the Resolutions of the City of San Diego, California, as passed and adopted by the Council of the City of San Diego, California on the 24th day of January, 1939.

> J.M.ASHLEY City Clerk of the City of San Diego, California

> > Deputy.

Helen m. Willlag

BE IT RESOLVED by the Council of the City of San Diego, as follows:

That the salary paid by the City to the Superintendent of Building and grounds at the Civic Center shall be left blank in the ordinance creating the position, until a salary schedule for said position is submitted by the Civil Service Commission; at which time the amount within such scale shall be determined by the Council and inserted in the Ordinance.

376

I HEREBY CERTIFY that the above and foregoing is a full, true and correct copy of Resolution No. 68795 of the Resolutions of the City of San Diego, California, as passed and adopted by the Council of said City on the 27th day of January, 1939.

J.M.ASHLEY

City Clerk of the City of San Diego, California

By Helen M. Willig Deputy.

RESOLUTION NO. 68796

University Avenue Lighting District No. 2 BE IT RESOLVED, by the Council of the City of San Diego, as follows:

That the proposed assessment of the total amount of the costs and expenses of the work or improvement of furnishing electric current for the lighting of FOURTH AVENUE, between the south line of Washington Street and the north line of Robinson Avenue; FIFTH AVENUE, between the south line of University Avenue and the north line of Robinson Avenue; and UNIVERSITY AVENUE, between the easterly line of Third Avenue and the westerly line of Park Boulevard, in the City of San Diego, California, made and filed with the Clerk of said Council by the City Engineer of said City of San Diego, and which said proposed assessment is contained in the document entitled, "Engineer's Report and Assessment for University Avenue Lighting District No. 2, filed in the office of said City Clerk December 21, 1938, be, and the same is hereby confirmed.

BE IT FURTHER RESOLVED, that the report of said City Engineer, heretofore made and filed with the Clerk of said Council, being contained in said document hereinabove referred to, be, and the same is hereby adopted as a whole.

I HEREBY CERTIFY that the above and foregoing is a full, true and correct copy of Resolution No. 68796 of the Resolutions of the City of San Diego, California, as passed and adopted by the Council of said City on the 31st day of January, 1939.

J.M.ASHLEY

City Clerk of the City of San Diego, California

By <u>Kelen M. Willig</u> Deputy.

RESOLUTION NO. 68797

BE IT RESOLVED by the Council of the City of San Diego, as follows: That the City Manager is hereby requested to survey the situation existing relative to the cultivation and farming of land at Pacific Beach; and to take such steps as are necessary to eliminate the cultivation of streets and alleys in this section.

I HEREBY CERTIFY that the above and foregoing is a full, true and correct copy of Resolution No. 68797 of the Resolutions of the City of San Diego, California, as passed and adopted by the Council of said City on the 31st day of January, 1939.

J.M.ASHLEY City Clerk of the City of San Diego, California By <u>Akley Willia</u> Deputy.

RESOLUTION NO. 68798

BE IT RESOLVED by the Council of the City of San Diego, as follows:

That the matter of a hearing on the auctioneer's license of Lewis S. Hart is hereby tabled for one week.

The City Manager is hereby authorized to withhold any permits on this license.

I HEREBY CERTIFY that the above and foregoing is a full, true and correct copy of Resolution No. 68798 of the Resolutions of the City of San Diego, California, as passed and adopted by the Council of said City on the 31st day of January, 1939. J.M.ASHLEY

City Clerk of the City of San Diego, California

(

By_____ Nelen h. Willig____ Deputy.

RESOLUTION NO. 68799

Alley in Block 146, University Heights.

BE IT RESOLVED, by the Council of the City of San Diego, as follows:

That the plans, drawings, typical cross-sections, profiles and specifications for the grading and paving of the ALLEY IN BLOCK 146, UNIVERSITY HEIGHTS, in said City, between the north line of Polk Avenue and the south line of Howard Avenue, as prepared by the City Engineer of The City of San Diego and filed in the office of the City Clerk of said City on January 19, 1939, under Document No. 311761, be, and the same are hereby approved and adopted as the official plans, drawings, typical cross-sections, profiles and specifications for said work and improvement.

BE IT FURTHER RESOLVED, that that certain Plat No. 1736, showing the exterior boundaries of the district to be included in the assessment for the work and improvement upon the said alley hereinabove mentioned, be, and the same is hereby approved; and the City Clerk of said City is hereby diffected to file said plat in the office of the City Engineer of said City.

I HEREBY CERTIFY that the above and foregoing is a full, true and correct copy of Resolution No. 68799 of the Resolutions of the City of San Diego, California, as passed and adopted by the Council of said City on the 31st day of January, 1939.

> J.M.ASHLEY City Clerk of the City of San Diego, California

By_____ Nelen In. Willing____ Deputy.

RESOLUTION OF

INTENTION NO. 68800

Alley in Block 146, University Heights. RESOLVED, that it is the intention of the Council of The City of San Diego, California, to order the following work to be done and improvement to be made in said City,

to-wit: That the ALLEY IN BLOCK 146, UNIVERSITY HEIGHTS, in said City, between the north line of Polk Avenue and the south line of Howard Avenue, be graded, and the subgrade prepared and paved with a Portland cement concrete pavement.

All of the said work hereinbefore generally described shall be constructed in the manner, at the locations, within the limits, of the materials, and of the dimensions as shown upon and in accordance with the plans, profiles, drawings, typical cross-sections and specifications therefor contained in Document No. 311761, on file in the office of the City Clerk of said City, and copies of which are on file in the office of the City Engineer of said City, and by this reference thereto all said plans, profiles, drawings, typical crosssections and specifications are made a part hereof.

The said Council hereby determines and declares that serial bonds shall be issued to represent each assessment of twenty-five dollars or more remaining unpaid after the full expiration of thirty days from the date of the warrant, to represent the expenses of said work and improvement. Said serial bonds shall extend over a period ending nine years from the second day of January next succeeding the fifteenth day of the next October following their date, and an even annual proportion of the principal sum thereof shall be payable by coupon on the second day of January every year after the fifteenth day of the next October following their date until the whole is paid. Said bonds shall bear interest at the rate of six per cent per annum, interest payable semi-annually by coupon, on all sums unpaid until the whole of said principal and interst- are paid. Said bonds shall be issued and the principal and interest thereof shall be paid under and in pursuance of the Improvement Act of 1911, and amendments thereto.

The Council in accordance with the provisions of Art. XII of the Charter of said City, have ascertained and declared by the adoption of Resolution No. 68778, adopted on the 24th day of January, 1939, that the prevailing rate of per diem wages paid by private employers in the said City of San Diego, for the same quality of service for a day of eight (8) hours for each craft, labor, type of workman or mechanic needed to execute said work, is as follows:

| WS: | | | |
|---|-----------------|----------------|------------------------|
| the surface 1 the surface su | , | Per 8 hour day | Per hour |
| Asphalt raker | | * \$ 5.00 | \$ 0.625 |
| Asphalt spreader | | 5.00 | 0.625 |
| Auto mechanic | | 6.00 | 0.75 |
| Backfill machine operator | | 6,00 | 0.75 |
| Blacksmith | | 6.00 | 0.75 |
| Blademan | | 6.00 | 0.75 |
| Bricklayer | | 12.00 | 1.50 |
| Bricklayer tender | | 7.00 | 0.875 |
| Bulldozer operator | | 6.00 | 0.75 |
| Bulldozer operator over 50 HP | | 10.00 | 1.25 |
| Carpenter | | 8.00 | \$ 2 2 0 0 |
| Caulker | | 6.00 | 0.75 |
| Cement finisher Clerk | | 10.00 | 1.25 |
| - | . · | 6.00 | 0.75 |
| Compressor operator Concrete mixerman | | 10.00 10.00 | 1.25 |
| | | | 1.25 |
| Concrete spreader Concrete tamper | | 5.00 | 0.625 |
| | | 5.00 9.00 | 0.625 |
| Crane operator Driller | | 7.00 | 1.125 |
| Drill sharpener | • | | 0.875 |
| Electrician | • | 6.00 10.00 | 0.75 |
| Engineer, hoisting | | 10.00 | 1.25 1.25 |
| Engineer, asphalt plant | | 10.00 | 1.25 |
| Finish machine operator | | 6.00 | 0.75 |
| Form setter | | 6.00 | 0.75 |
| Jackhammer man | | 7.00 | 0.875 |
| Kettleman, asphalt or lead | | 6.00 | 0.75 |
| Laborer, common | | 5.00 | 0.625 |
| Materialman | | 6.00 | 0.75 |
| Pipelayer | | 6.00 | 0.75 |
| Plumber | | 10.00 | 1.25 |
| Powderman | | 6.00 | 0.75 |
| Pumpman | | 6.00 | 0.75 |
| Reinforcing steel worker | | 9.00 | 1.125 |
| Road grader operator | | 6.00 | 0.75 |
| Roller operator | | 10.00 | 1.25 |
| Shovel operator, 1 yard and over | | 10.00 | 1.25 |
| Shovel operator, less than 1 yard | · | 8.00 | 1.00 |
| Shovel fireman and watchman | • | 7.00 | 0.875 |
| Shovel oiler | | 6.00 | 0.75 |
| Teamster | a 4 7 | 5.00 | 0.625 |
| Tractor operator, over 50 HP | | 10.00 | 1.25 |
| Tractor operator, 50 HP and under | | 6.00 | 0.75 |
| Timekeeper | | 6,00 | |
| Trenching machine operator | | 10.00 | 1.25 |
| Truck driver, 15,500 lbs and under | | 5.44 | 0.68 |
| Truck driver, over 15,500 lbs | | 6.00 | 0.75 |
| Watchman | | 5.00 | 0.625 |
| Welder | | 11.00 | 1.375 |
| Skilled labor not above listed | | 8.00 | 1.00 |
| | | | |

Legal holidays, including Sundays and Saturdays where crafts work a five day week, and other overtime when permitted by law, to be paid for at the rate of time and one half.

NOTICE IS HEREBY GIVEN, that on Tuesday, the 28th day of February, 1939, at 10:00 o'clock A.M., in the Council Chamber of the City Hall of said The City of San Diego, any and all persons having any objections to the proposed work or improvement, to the grade at which said work is to be done, or to the extent of the district to be assessed to pay the costs and expenses of said proposed work or improvement, may appear before said Council and show cause why said proposed improvement should not be carried out in accordance with this Resolution.

That the Clerk of said City be, and he is hereby directed to cause this Resolution of Intention to be published twice in the <u>San Diego Sun</u>, a daily newspaper published and circulated in said City, and hereby designated for that purpose by the Council.

That the City Engineer of said City shall, after the adoption of this Resolution of Intention, cause to be conspicuously posted along the line of said contemplated work or improvement, at not more than three hundred feet in distance apart, but not less than three in all, notices of the passage of this Resolution of Intention, and when the work to be done is only upon an entire crossing or intersection, or any part thereof, he shall cause such notices to be conspicuously posted in front of each quarter block or irregular block liable to be assessed, and when the work is chargeable upon a district, he shall cause such notices to be conspicuously posted upon all open streets within such district at not more than three hundred feet in distance apart on each street so posted; all in the time, form and manner required by law; and thereupon said City Engineer shall cause to be filted in the office of the City Clerk of said City, an affidavit showing the posting of said notices of improvement.

The Council does not deem it advisable that the Clerk mail copies of the notice of improvement to owners or reputed owners, and he is not required to mail the same. All of the herein proposed work shall be done in pursuance of an Act of the

Legislature of the State of California, designated as the "Improvement Act of 1911," approved April 7, 1911, and amendments thereto.

Passed and adopted by the said Council of the said City of San Diego, California, this 31st day of January, 1939, by the following vote, to-wit:

| | YEAS | Councilmen: | Crandall, | Wansley, | Housh, | Fish, | Stannard, | Siebert | and | Mayor |
|---|------|-------------|-----------|----------|--------|-------|-----------|---------|-----|-------|
| | ¢ | | Benbough. | | | | | | | |
| I | | ~ • • | | | | | | | | |

NAYS-- Councilmen: None. ABSENT-- Councilmen: None

(SEAL)

ATTEST:

(SEAL)

P.J.BENBOUGH Mayor of the City of San Diego, California

J.M.ASHLEY City Clerk of the City of San Diego, California

By _____ CLARKE M. FOOTE Jr. ____ Deputy

·I HEREBY CERTIFY that the above and for egoing resolution was passed by the Council of the said City of San Diego, at the time and by the vote, above stated.

J.M.ASHLEY

City Clerk of the City of San Diego, California

By Clark M. Foote, Jr. Deputy

RESOLUTION NO. 68801

North and South Alley in Block 113, University Heights.

BE IT RESOLVED, by the Council of the City of San Diego, as follows:

That the plans, drawings, typical cross-sections, profiles and specifications for the grading, paving and otherwise improving of the NORTH AND SOUTH ALLEY IN BLOCK 113, UNIVERSITY HEIGHTS, in said City, between the south line of Meade Avenue and the north line of the East and West Alley in said Block 113, as prepared by the City Engineer of The City of San Diego and filed in the office of the City Clerk of said City on January 19, 1939, under Document No. 311760, be, and the same are hereby approved and adopted as the official plans, drawings, typical cross-sections, profiles and specifications for said work and improvement.

BE IT FURTHER RESOLVED, that that certain Plat No. 1740, showing the exterior boundaries of the district to be included in the assessment for the work and improvement upon the said alley hereinabove mentioned, be, and the same is hereby approved; and the City Clerk of said City is hereby directed to file said plat in the office of the City Engineer of said City.

RESOLUTION OF INTENTION NO. 68802

North and South Alley in Block 113, University Heights. RESOLVED, that it is the intention of the Council of The City of San Diego, California, to order the following work to be done and improvement to be made in said City, to-wit:

That the North and South ALLEY IN BLOCK 113, UNIVERSITY HEIGHTS, in said City, between the south line of Meade Avenue and the north line of the East and West Alley in said Block 113, be graded, and the subgrade prepared and paved with a two-inch asphalt wearing surface laid upon a four-inch asphaltic base, and that cement concrete sewer laterals and appurtenances be constructed therein.

•All of the said work hereinbefore generally described shall be constructed in the manner, at the locations, within the limits, of the materials, and of the dimensions as shown upon and in accordance with the plans, profiles, drawings, typical cross-sections and specifications therefor contained in Document No. 311760, on file in the office of the City Clerk of said City, and copies of which are on file in the office of the City Engineer of said City, and by this reference thereto all said plans, profiles, drawings, typical cross-sections and specifications are made a part hereof.

The said Council hereby determines and declares that serial bonds shall be issued to represent each assessment of twenty-five dollars or more remaining unpaid after the full expiration of thirty days from the date of the warrant, to represent the expenses of said work and improvement. Said serial bonds shall extend over a period ending nine years from the second day of January next succeeding the fifteenth day of the next October following their date, and an even annual proportion of the principal sum thereof shall be payable by coupon on the second day of January every year after the fifteenth day of the next October following their date until the whole is paid. Said bonds shall bear interest at the rate of six per cent per annum, interest payable semi-annually by coupon, on all sums unpaid until the whole of said principal and interest are paid. Said bonds shall be issued and the principal and interest thereof shall be paid under and in pursuance of the Improvement Act of 1911, and amendments thereto.

That the contemplated work and improvement hereinbefore mentioned is in the opinion of said Council of more than local and ordinary public benefit, and the expenses of such work and improvement are made chargeable upon the district hereinafter described, and said Council does hereby declare said district to be the district benefited by said work and improvement, and to be assessed to pay the costs and expenses thereof. Said district is described as follows, to-wit: All that real property in the said City of San Diego included within the exterior boundary lines of said district, as shown upon that certain plat No. 1740, indicating the exterior boundary lines of such district, which plat, approved by the Council, is on file in the office of the City Engineer of said City, excepting therefrom all public streets, roads, alleys, avenue and highways. Reference is hereby made to said plat for a particular description of such district.

The Council in accordance with the provisons of Art. XII of the Charter of said City, have ascertained and declared by the adoption of Resolution No. 68777, adopted on the 24th day of January, 1939, that the prevailing rate of per diem wages paid by private employers in the said City of San Diego, for the same quality of service for a day of eight (8) hours for each craft, labor, type of workman or mechanic needed to execute said work, is as follows:

| OIIOWS: | | | |
|------------------------------------|----------|---------------------|--------------------|
| : | . | Per 8 hour day | Per hour |
| tenholt noison | | · [•] 5.00 | [₩] 0.625 |
| Asphalt raker | | 5.00 | 0.625 |
| Asphalt spreader | | | |
| 'Auto mechanic | | 6.00 | 0.75 |
| Backfill machine operator | | 6.00 | 0.75 |
| Blacksmith | | 6.00 | 0.75 |
| Blademan | | 6.00 | 0.75 |
| Bricklayer | | 12.00 | 1.50 |
| Bricklayer tender | | 7.00 | 0.875 |
| Bulldozer operator | | 6.00 | 0.75 |
| Bulldozer operator over 50 HP | | . 10.00 | 1.25 |
| Carpenter | | 8.00 | 1.00 |
| Caulker | | 6.00 | ð.75 |
| Cement finisher | | 10.00 | 1.25 |
| Clerk | | 6.00 | 0.75 |
| Compressor operator | | 10.00 | 1.25 |
| Concrete mixerman | | 10.00 | 1.25 |
| Concrete spreader | | 5.00 | 0.625 |
| Concrete tamper | | 5.00 | 0.625 |
| Crane operator | | 9.00 | 1.125 |
| Driller | | 7.00 | 0.875 |
| | | | |
| bitti bhaiponoz | | 6.00 | 0.75 |
| Electrician | | 10.00 | 1.25 |
| Engineer, hoisting | | 10.00 | 1.25 |
| Engineer, asphalt plant | | 10.00 | 1.25 |
| Finish machine operator | | 6.00 | 0.75 |
| Form setter | | 6.00 | 0.75 |
| Jackhammer man | | 7.00 | 0.875 |
| Kettleman, asphalt or lead | | 6:00 | 0.75 |
| Laborer, common | | 5.00 | 0.625 |
| Materialman | | 6.00 | 0.75 |
| Pipelayer | | 6.00 | 0.75 |
| Plumber | | 10.00 | 1.25 |
| Powderman | | 6.00 | 0.75 |
| Pumpman | | 6.00 | 0.75 |
| Reinforcing steel worker | | 9.00 | 1.125 |
| Road grader operator | | 6.00 | 0.75 |
| Roller operator | | 10.00 | 1.25 |
| Shovel operator, 1 yard and over | | 10.00 | 1.25 |
| Shovel operator, less than 1 yard | • | 8.00 | 1.00 |
| Shovel fireman and watchman | | 7.00 | 0.875 |
| Shovel oiler | | 6.00 | 0.75 |
| Teamster | | 5.00 | 0.625 |
| Tractor operator, over 50 HP | | 10.00 | 1.25 |
| Tractor operator, 50 HP and under | | 6.00 | |
| | | | 0.75 |
| Timekeeper | | 6.00 | 0.75 |
| Trenching machine operator | | 10.00 | 1.25 |
| Truck driver, 15,500 lbs and under | | 5.44 | 0.68 |

| Truck driver, over 15,500 lbs | | 6.00 | 0.75 |
|-----------------------------------|----------|---------------------------|--------|
| Watchman | | · 5.00 | 0.625 |
| Welder | | 11.00 | 1.375 |
| Skilled labor not above listed | • | 8.00 | 1.00 |
| Legal holidays, including Sunda | | | |
| day week, and other overtime when | permitte | ed by law, to be paid for | at the |

rate of time and one half.

NOTICE IS HEREBY GIVEN, that on Tuesday, the 28th day of February, 1939, at 10:00 o'clock A.M., in the Council Chamber of the City Hall of said The City of San Diego, any and all persons having any objections to the proposed work or improvement, to the grade at which said work is to be done, or to the extent of the district to be assessed to pay the costs and expenses of said proposed work or improvement, may appear before said Council and show cause why said proposed improvement should not be carried out in accordance with this Resolution.

That the Clerk of said City be, and he is hereby directed to cause this Resolution of Intention to be published twice in the SAN DIEGO SUN, a daily newspaper published and circulated in said City, and hereby designated for that purpose by the Council. That the City Engineer of said City shall, after the adoption of this Resolution of Intention, cause to be conspicuously posted along the line of said contemplated work or improvement, at not more than three hundred feet in distance apart, but not less than three in all, notices of the passage of this Resolution of Intention, and when the work to be done is only upon an entire crossing or intersection, or any part thereof, he shall cause such notices to be conspicuously posted in front of each quarter block or irregular block liable to be assessed, and when the work is chargeable upon a district, he shall cause such notices to be conspicuously posted upon all open streets within such district at not more than three hundred feet in distance apart on each street so posted; all in the time, form and manner required by law; and thereupon said City Engineer shall cause to be filed in

| $0 \mid$ | | |
|----------|---|--|
| | <pre>the office of the City Clerk of said City, an affidavit showing the posting of said notices of improvement. The Council does not deem it advisable that the Clerk mail copies of the notice of improvement to owners or reputed owners, and he is not required to mail the same. All of the herein proposed work shall be done in pursuance of an Act of the Legislature of the State of California, designated as the "Improvement Act of 1911," approved April 7, 1911, and amendments thereto. Passed and adopted by the said Council of the said City of San Diego, California this 31st day of January, 1939, by the following vote, to-wit: YEAS Councilmen: Crandall, Wansley, Housh, Fish, Stannard, Siebert and Mayor Benbough. NAYS Councilmen: None. ABSENT Councilmen: None.</pre> | |
| | (SEAL) | |
| | ATTEST: Mayor of the City of San Diego, California | |
| | J.M.ASHLEY City Clerk of the City of San Diego, California | |
| | By CLARK M. FOOTE JR. Deputy | |
| | I HEREBY CERTIFY that the above and foregoing resolution was passed by the Council of the said City of San Diego, at the time and by the vote, above stated. | |
| | (SEAL) City Clerk of the City of San Diego, California | |
| | By CLARK M. FOOTE JR. Deputy | |
| х | RESOLUTION OF INTENTION NO. 68803 Kensington Manor Lighting District Number One RESOLVED, that it is the intention of the Council of the City of San Diego, California, pursuant to the provisions of the "Lighting District Ordinance of 1938", to order the following work to be done and improvement to be made, in said City, to-wit: The furnishing of electric current for the lighting of the ornamental street lights located on: KENSINGTON DRIVE between Jefferson Avenue and Hilldale Road; CANTERBURY DRIVE for its entire length; SUSSEX DRIVE for its entire length; WESTMINFSTER TERRACE for its entire length; NORFOLK TERRACE between Kensington Drive and the easterly line of Kensington Manor Unit No. 1; ROCHESTER ROAD for its entire length; MARLBOROUGH DRIVE between Jefferson Avenue and Palisades Road; EDGEWARE ROAD between the westerly prolongation of the southerly line of Lot 10, Block 13; Kensington Park and Canterbury Drive, and between Middlesex Drive and Bedford Drive. | |
| | <pre>HEMPSTEAD CIRCLE for its entire length; HILLDALE ROAD for its entire length; MIDDLESEX DRIVE for its entire length; BEDFORD DRIVE for its entire length; HASTINGS ROAD for its entire length; BRISTOL ROAD for its entire length; ROXBURY ROAD for its entire length; BRAEBURN ROAD for its entire length; PALISADES ROAD for its entire length; Such furnishing of electric current shall be for a period of one year, from and including May 1, 1939, to-wit, to and including April 30, 1940. Said work of improvement shall be done in all respects according to, at the places shown by and of the materials provided for, in the plans and specifications to be hereafter prepared by the City Engineer of said City and furnished to this Council, as hereinafter set forth. That the exterior boundaries of the district in said City of San Diego to be benefited by said improvement, and to be assessed to pay the costs and expenses thereof,</pre> | |

benefited by said improvement, and to be assessed to pay the costs and expenses thereof,

380

and to be known as the assessment district, are hereby specified as follows, to-wit:

Beginning at a point on the north line of Jefferson Avenue distant 120 feet east of the east line of Marlborough Drive; thence west along the north line of Jefferson Avenue to the southwest corner of Lot 6, Resubdivision of Block 10, Kensington Park; thence north along the west line of said Lot 6 to the northwest corner thereof; thence west along the south line of Lot 7, Resubdivision of Block 10, Kensington Park, to the southwest corner thereof; thence north along the west line of said Lot 7 and its northerly prolongation to the southerlynline of Kensington Manor Unit No. 1; thence westerly along the southerly line of Kensington Manor Unit No. 1 to the southwesterly corner thereof; thence in a general northwesterly direction along the southwesterly line of Kensington Manor Unit No. 2 to the northwesterly corner of Lot 33, Block 16, Kensington Manor Unit No. 2; thence easterly along the northerly line of said Block 16, to the northwesterly line of Block 4, Kensington Heights Unit No. 1; thence northeasterly and northwesterly along the northwesterly and southwesterly lines of said Block 4, to the most westerly corner of Lot 2 in said Block 4; thence easterly along the northerly line of said Lot 2 to the most westerly corner of Lot 1, in said Block 4; thence northerly along the westerly line of said Lot 1 to the most northerly corner thereof; thence northeasterly along the northwesterly line of Dover Lane to the most westerly corner of Lot 16, Kensington Heights Unit No. 1; thence in a general easterly direction along the northerly line of said Block 10, to the most northerly corner of Lot 1, in said Block 10; thence in a general northerly direction along the west-erly lines of Kensington Heights Unit No. 2 and Kensington Heights Unit No. 3, to the most northerly line of Kensington Heights Unit No. 3; thence in a general easterly direction, along the northerly line of Kensington Heights Unit No. 3 to the most easterly corner of Lot 296; therein; thence in a general southwesterly direction along the southeasterly line of Kensington Heights Unit No. 3 to the southeasterly corner of Lot 322 therein; thence in a general easterly direction along the northerly line of Kensington Heights Unit No. 2 to the most northeasterly corner of Lot 92 therein; thence in a general southerly direction along the easterly line of Kensington Heights Unit No. 2 to the most easterly corner of Lot 115 therein; thence in a general westerly direction along the southerly line of

Kensington Heights Unit No. 2 to the northeasterly corner of Kensington Manor Unit No. 1; thence southerly along the easterly line of Kensington Manor Unit No. 1 to the southeasterly corner of Block 8 therein; thence southerly in a direct line to the southeasterly corner of Lot 2, Block 1, Kensington Manor Unit No. 1; thence southerly along the easterly lines of Block 1, Kensington Manor Unit No. 1 and Block 13, Kensington Park, to the southeasterly corner of Lot 10, in said Block 13; thence westerly along the southerly line of said Lot 10, and its westerly prolongation, to a point distant 120 feet east of the east line of Marlborough Drive; thence south along a line parallel to and distant 120 feet east of the east line of Marlborough Drive to the point of beginning; excepting therefrom all

public streets, roads, alleys, avenues and highways. Said Council does hereby order that the entire amount of the costs and expenses of said improvement shall be assessed upon the district above described.

That the proposed improvement is hereby referred to the City Engineer of said City, and said City Engineer is hereby directed to make and file, with the Clerk of said Council, a report, in writing, presenting the following:

1. Plans and specifications for the work required in order to make said improvements;

2. An estimate of the cost of said improvement and of the incidental expenses in connection therewith;

3. A diagram showing the district referred to, and also the boundaries and dimensions of the respective subdivisions of the land within said district, each of which subdivisions shall be given a separate number in red ink upon said diagram.

4. A proposed assessment of the total amount of the costs and expenses of the proposed improvement upon the several subdivisions of land in said district in proportion to the estimated benefits to be received by such subdivisions, respectively, from said improvement. Said assessment shall refer to such subdivisions upon said diagram by the respective red ink numbers thereof, and shall show the names of the owners, if known, other wise designating them as unknown. No mistake in the name of the owner of any parcel of land shall affect the validity of the assessment thereon.

5. BE IT FURTHER RESOLVED, that this Council by virtue of authority vested in it by provisions of "Lighting District Ordinance of 1938" does hereby determine to exercise the right, to the exclusion of all other bidders, to acquire in the name of the City of San Diego, California, at the sale for any delinquency arising from the non-payment of any assessment which shall be made and levied in these proceedings, any lien which shall accrue, or any property which is required to be sold, under the provisions of said ordinance appert aining to said proceedings, for the non-payment of any such assessment or any delinquency incurred by the non-payment thereof.

6. That the Auditor and Controller of the City of San Diego, California, be, and he is hereby designated for the purpose and is hereby directed to attend at any sale of property to be made for any delinquency of any assessment to be made and levied in this proceeding and at such sale he is hereby empowered to bid in and acquire, in the name of the City of San Diego, California, to the exclusion of other bidders, all liens and delinquent property at such delinquent sales.

This proceeding shall be designated as Kensington Manor Lighting District Number One.

Passed and adopted by the said Council of the said City of San Diego, California, this 31st day of January, 1939, by the following vote, to-wit:

Councilmen: Crandall, Wansley, Housh, Fish, Stannard, Siebert and Mayor Benbough.

NAYS--- Councilmen: None. ABSENT--- Councilmen: None.

(SEAL)

YEAS---

ATTEST:

P.J.BENBOUGH Mayor of the City of San Diego, California

J.M.ASHLEY

J.M.ASHLEY City Clerk of the City of San Diego, California

By CL

CLARK M. FOOTE JR. Deputy

Deputy

381

I HEREBY CERTIFY THAT THE ABOVE AND FOREGOING RESOLUTION was passed by the Council of the said City of San Diego, at the time and by the vote, above stated.

(SEAL)

City Clerk of the City of San Diego, California

CLARK: M. FOOTE JR.

. Ву

.

Alley in Block 148, University Heights

RESOLUTION OF AWARD NO. 68804

RESOLVED, that the Council of the City of San Diego, California, having in open session on the 24th day of January, 1939, opened, examined and publicly declared all sealed proposals or bids for the following work to be done and improvement to be made in said City, to-wit:

All the street work and improvement described in Resolution of Intention No. 58519, adopted by the Council on November 22, 1938, and on file in the office of the City Clerk of said City for the grading, paving and otherwise improving of the ALLEY IN BLOCK 148, UNIVERSITY HEIGHTS, in the City of San Diego, California, within the limits and as particularly described in said Resolution of Intention.

For a particular description of the work reference is hereby made to said Resolution of Intention.

The costs and expenses of said work and improvement are to be assessed upon the district which is more particularly described in said Resolution of Intention.

The said Council determined that—serial bonds extending over a period ending nine years from the second day of January next succeeding the fifteenth day of the next October following their date, bearing interest at the rate of six per cent. per annum, shall be issued to represent assessments of twenty-five dollars or more for the expenses of said work and improvement, as provided by the Improvement Act of 1911, and amendments thereto.

For further particulars, reference is hereby made to said Resolution of Intention.

The City Clerk of said City is hereby directed to cause a notice of this award to be published twice in the SAN DIEGO SUN, a daily newspaper published and circulated in said City, and hereby designated for that purpose by said Council. Passed and adopted by the said Council of the said City of San Diego, California, this 31st day of January, 1939, by the following vote, to-wit: YEAS---Councilmen: Crandall, Wansley, Housh, Fish, Stannard, Siebert and Mayor Benbough. NAYS---Councilmen: None. ABSENT: -- Councilmen: None. P.J.BENBOWGH (SEAL) ATTEST: Mayor of the City of San Diego, California J.M.ASHLEY City Clerk of the City of San Diego, California CLARK M. FOOTE JR. By Deputy I HEREBY CERTIFY that the above and foregoing resolution was passed by the Council of the said City of San Diego, at the time and by the vote, above stated. J.M.ASHLEY City Clerk of the City of San Diego, California : CLARK M. FOOTE JR. By Deputy (SEAL) RESOLUTION NO. 68805 ABANDONING PROCEEDINGS FOR IMPROVEMENT OF THE ALLEY IN BLOCK 143, UNIVERSITY HEIGHTS, FLORIDA STREET and PUBLIC RIGHT OF WAY. WHEREAS, The City Engineer of The City of San Diego, California, having made and filed on the 27th day of January, 1939, with the Clerk of the Council of said City of San Diego, a report, in writing, on the proposed improvement of the ALLEY IN BLOCK 143, UNIVERSITY HEIGHTS, between the north line of Polk Avenue and the south line of Howard Avenue; the westerly 10 feet of FLORIDA STREET, between the north line of Polk Avenue and the south line of Howard Avenue; and PUBLIC RIGHT OF WAY, in said City, in conformity with the provisions of the Special Assessment Investigation, Limitation and Majority Protest Act of 1931; and WHEREAS, said report shows that the estimated amount proposed to be assessed upon certain parcels of lands for said improvement will exceed one-half of the true value of such parcels; NOW, THEREFORE, BE IT RESOLVED, By the Council of The City of San Diego, as follows: That the proceedings for the improvement of the ALLEY IN BLOCK 143, UNIVERSITY HEIGHTS, FLORIDA STREET and PUBLIC RIGHT OF WAY, within the limits hereinabove mentioned, be, and the same are hereby abandoned. Passed and adopted by the said Council of the said City of San Diego, California, this 31st day of January, 1939, by the following vote, to-wit: YEAS--- Councilmen: Crandall, Wansley, Housh, Fish, Stannard, Siebert and Mayor Benbough NAYS---Councilmen: None. ABSENT--- Councilmen: None. (SEAL) ATTEST: P.J.BENBOUGH Mayor of the City of San Diego, California J.M.ASHLEY City Clerk of the City of San Diego, California By CLARK M. FOOTE, JR. Deputy I HEREBY CERTIFY that the above and foregoing resolution was passed by the Council of the said City of San Diego, at the time and by the vote, above stated. J.M.ASHIEY City Clerk of the City of San Diego, California (SEAL) CLARK M. FOOTE. JR. Bу Deputy RESOLUTION NO. 68806 ABANDONING PROCEEDINGS FOR IMPROVEMENT OF THE NORTH AND SOUTH ALLEY IN BLOCK 111, UNIVERSITY HEIGHTS; AND THE EAST AND WEST

WHEREAS, The City Engineer of The City of San Diego, California, having made and filed on the 27th day of January, 1939, with the Clerk of the Council of said City of San Diego, a report, in writing, on the proposed improvement of the NORTH AND SOUTH ALLEY IN BLOCK 111, UNIVERSITY HEIGHTS, between the south line of Meade Avenue and the north line of the east and west alley in said Block 111; and the EAST AND WEST ALLEY IN BLOCK 111, UNIVERSITY HEIGHTS, between the east line of 30th Street and the west line of Ohio Street, in said City, in conformity with the provisions of the Special Assessment Investigation, Limitation and Majority Protest Act of 1931; and

ALLEY IN BLOCK 111, UNIVERSITY HEIGHTS.

WHEREAS, said report shows that the estimated amount proposed to be assessed upon certain parcels of lands for said improvement will exceed one-half of the true value of such parcels; NOW, THEREFORE,

BE IT RESOLVED, By the Council of The City of San Diego, as follows:

That the proceedings for the improvement of the NORTH AND SOUTH ALLEY IN BLOCK 111, UNIVERSITY HEIGHTS, and the EAST AND WEST ALLEY IN BLOCK 111, UNIVERSITY HEIGHTS, between the limits hereinabove mentioned, be, and the same are hereby abandoned. Passed and adopted by the said Council of the said City of San Diego, California,

this 31st day of January, 1939, by the following vote, to-wit: YEAS-- Councilmen: Crandall, Wansley, Housh, Fish, Stannard, Siebert and Mayor Benbough. NAYS-- Councilmen: None.

ABSENT-- Councilmen: None.

(SEAL)

382

ATTEST: P.J.BENBOUGH May or of the City of San Diego, California J.M.ASHLEY City Clerk of the City of San Diego, California By CLARK M. FOOTE JR. Deputy

I HEREBY CERTIFY that the above and foregoing resolution was passed by the Council of the said City of San Diego, at the time and by the vote, above stated.

J.M.ASHLEY

City Clerk of the City of San Diego, California

(SEAL)

By

CLARK M. FOOTE JR.

Deputy

383

RESOLUTION NO. 68807 Appointing Time and Place for Hearing Protests, and Directing Clerk to Give Notice of Said Hearing. Talmadge Park Lighting District No. 3

WHEREAS, the City Engineer of the City of San Diego, California, having made and filed on the 23rd day of January, 1939, with the Clerk of the Council of said City of San Diego, a report, in writing, as required by Resolution of Intention No. 68718, adopted by said Council on the 10th day of January, 1939, and on file in the office of the City Clerk of said City, and said Clerk having presented the said report to said Council for consideration, and said report appearing in all particulars to be in the form and substance required by law, NOW, THEREFORE,

BE IT RESOLVED, by the Council of the City of San Diego as follows:

That Tuesday, the 28th day of February, 1939, at 10:00 o'clock in the forenoon of said day, and the Council Chamber on the third floor of the City Hall, in said City of San Diego, be, and same hereby are, appointed as the time and place for hearing protests in relation to the following proposed improvement, to-wit:

The furnishing of electric current for the lighting of the ornamental street lights located on:

44TH STREET, between the southerly line of Talmadge Park Unit 3 and its termination in Highland Avenue;

HIGHLAND AVENUE, between the southerly line of Talmadge Park Unit 3 and its termination in 44th Street;

45TH STREET, between the northerly line of Monroe Avenue and the southerly line of Lot 464, Talmadge Park Unit 3;

MAX DRIVE, for its entire length;

MONROE AVENUE, between Fairmount Avenue and 47th Street;

47TH STREET, between Monroe Avenue and the northerly line of Talmadge Park Unit 3; NORMA DRIVE, for its entire length;

CONSTANCE DRIVE, for its entire length;

NATALIE DRIVE, for its entire length;

ADAMS AVENUE, between Natalie Drive and the easterly line of Talmadge Park Unit No. 3, produced southerly.

Such furnishing of electric current shall be for a period of one year from and including April 1, 1939, to-wit, to and including March 31, 1940.

And said Clerk of said Council is hereby directed to cause to be conspicuously posted along all streets and parts of streets and other public places and rights of way owned or held by said City where any work or improvement described in said Resolution of Intention is to be done or made, notices of the passage of said Resolution of Intention and of the filing of said report, in the manner and in the form required by law, and shall also cause a notice similar in substance to be published by two consecutive insertions in The San Diego Sun, a daily newspaper published and circulated in the City of San Diego, said newspaper being hereby designated by said Council for that purpose.

And said Clerk is hereby further directed to post and publish the said notice, as above provided, at least ten days before the date set for the hearing of said protests. Passed and adopted by the said Council of the said City of San Diego, California,

this 31st day of January, 1939, by the following vote, to-wit: YEAS---Councilmen: Crandall, Wansley, Housh, Fish, Stannard, Siebert and Mayor Benbough.

NAYS---Councilmen: None. ABSENT---Councilmen: None.

> ATTEST: P.J.BENBOUGH Mayor of The City of San Diego, California J.M.ASHLEY

City Clerk of The City of San Diego, California

By

CLARK J. FOOTE JR. Deputy

I HEREBY CERTIFY that the above and for egoing resolution was passed by the Council of the said City of San Diego, at the time and by the vote, above stated.

J.M.ASHLEY

City Clerk of The City of San Diego, California CLARK M. FOOTE JR. Deputy

SEAL

(SEAL)

RESOLUTION NO. 68808

Approving Engineer's Report and Fixing Time and Place for

Hearing Thereon - Alley in Block H, Altadena.

WHEREAS, the City Engineer of The City of San Diego, California, having made and filed on the 28th day of January, 1939, with the Clerk of the Council of said City of San Diego, a report in writing, on the proposed improvement of the ALLEY IN BLOCK H, ALTADENA, between the north line of Redwood Street and the westerly line of McKinley Street, in the City of San Diego, California, in conformity with the provisions of the Special Assessment, Investigation, Limitation and Majority Protest Act of 1931; and

WHEREAS, this Council has duly considered said report; NOW, THEREFORE,

BE IT RESOLVED, By the Council of The City of San Diego, as follows:

That said report of the City Engineer be, and the same is hereby approved by this Council.

BE IT FURTHER RESOLVED, that Tuesday, the 7th day of March, 1939, at 10:00 o'clock in the forenoon of said day and the Council Chamber on the third floor of the City Hall, in said City of San Diego, be, and the same hereby are appointed as the time and place for hearing on said report; that it be, and it is hereby ordered that such hearing shall be held before the Council of said City; and that the City Clerk of said City be, and he is hereby authorized and directed to mail notice, with postage thereon prepaid, to each person to 2 whom land in the proposed assessment district is assessed on the last equalized assessment County assessment roll, at his address as shown on said roll, and to any person, whether owner in fee or having a lien upon or legal or equitable interest in any land within the proposed district, who has filed his name and address and a designation of the lands in which he is interested with said Clerk; said notice to be mailed at least thirty (30) days prior to the date of said hearing.

| Passed and adopted by the said Council of the said City of San Diego, California, this 31st day of January, 1939, by the following vote, to-wit: YEAS Councilmen: Crandall, Wansley, Housh, Fish, Stannard, Siebert and Mayor Benbough. NAYS Councilmen: None. ABSENT Councilmen: None. |
|---|
| (SEAL) ATTEST: P.J.BENBOUGH Mayor of the City of San Diego, California J.M.ASHLEY |
| City Clerk of the City of San Diego, California |
| By CLARK M. FOOTE JR. Deputy |
| I HEREBY CERTIFY that the above and foregoing resolution was passed by the Council of the said City of San Diego, at the time and by the vote, above stated. |
| J.M.ASHLEY City Clerk of the City of San Diego, California (SEAL) By CLARK M. FOOTE JR. Deputy |
| R E S O L U T I O N NO. 68809 Approving Engineer's Report and Fixing Time and Place for Hearing Thereon - Pacific Highway WHEREAS, the City Engineer of The City of San Diego, California, having made and filed on the 27th day of January, 1939, with the Clerk of the Council of said City of San Diego, a report in writing, on the proposed improvement of PACIFIC HIGHWAY, between the southeasterly line of Harasthy Street and the westerly prolongation of the center line of B Street, now closed, in the City of San Diego, California, in conformity with the provis- ions of the Special Assessment, Investigation, Limitation and Majority Protest Act of 1931; and WHEREAS, this Council has duly considered said report; NOW,THEREFORE, BE IT RESOLVED, By the Council of The City of San Diego, as follows: That said report of the City Engineer be, and the same is hereby approved by this Council. BE IT FURTHER RESOLVED, that Tuesday, the 7th day of March, 1939, at 10:00 o'clock in the forenoon of said Gay and the Same hereby are appointed as the time and place for hearing on said report; that it be, and it is hereby ordered that such hearing shall be held before the Council of said City; and that the City Clerk of said City be, and he is hereby authorized and directed to mail notice, with postage thereon prepaid, to each person to whom land in the proposed assessment districi is assessed on the last equalized assessment County assessment roll, at his address as shown on said roll, and to any person, whether owner in fee or having a lien upon or legal or equitable interest in any land within the proposed district, who has filed his name and address and a disignation of the lands in which he is interested with said Clerk; said notice to be mailed at least thirty (30) days prior to the date of said hearing. Passed and adopted by the said Council of the said City of San Diego, California, this 31st'day, of January, 1939, by the following vote, to-wit: YEASCound'HTEMENI, Wansley, Housh, Fish, Stannard, Siebe |
| (SEAL) ATTEST: P.J.BENBOUGH Mayor of the City of San Diego, California J.M.ASHLEY City Clerk of the City of San Diego, California By CLAPK M FOOTE TR Deputy |
| By CLARK M. FOOTE JR. Deputy I HEREBY CERTIFY that the above and foregoing resolution was passed by the Council of the said City of San Diego, at the time and by the vote, above stated. |
| J.M.ASHIEY City Clerk of the City of San Diego, California By CLARK M. FOOTE JR. Deputy |
| R E S O L U T I O N NO. 68810 Approving Engineer's Report and Fixing Time and Place for Hearing Thereon - Alley in Block 9, Wilshire Place. WHEREAS, the City Engineer of The City of San Diego, California, having made and filed on the 28th day of January, 1939, with the Clerk of the Council of said City of San |

384

Diego, a report in writing, on the proposed improvement of the ALLEY IN BLOCK 9, WILSHIRE PLACE, between the south line of Monroe Avenue and the easterly production of the south line of Lot 12, said Block 9, in the City of San Diego, California, in conformity with the provisions of the Special Assessment, Investigation, Limitation and Majority Protest Act of 1931; and

WHEREAS, this Council has duly considered said report; NOW, THEREFORE, BE IT RESOLVED, By the Council of The City of San Diego, as follows:

That said report of the City Engineer be, and the same is hereby approved by this Council.

BE IT FURTHER RESOLVED, that Tuesday, the 7th day of March, 1939, at 10:00 o'clock in the forenoon of said day and the Council Chamber on the third floor of the City Hall, in said City of San Diego, be, and the same hereby are appointed as the time and place for hearing on said report; that it be, and it is hereby ordered that such hearing shall be held before the Council of said City; and that the City Clerk of said City be, and he is hereby authorized and directed to mail notice, with postage thereon prepaid, to each person to whom land in the proposed assessment district is assessed on the last equalized assessment County assessment roll, at his address as shown on said roll, and to any person, whether owner in fee or having a lien upon or legal or equitable interest in any land within the proposed district, who has filed his name and address and a designation of the lands in which he is interested with said Clerk; said notice to be mailed at least thirty (30) days prior to the date of said hearing.

Passed and adopted by the said Council of the said City of San Diego, California, this 31st day of January, 1939, by the following vote, to-wit:

YEAS--- Councilmen: Crandall, Wansley, Housh, Fish, Stannard, Siebert and Mayor Benbough. NAYS--- Councilmen: None.

ABSENT--- Councilmen: None.

(SEAL)

P.J.BENBOUGH ATTEST: Mayor of the City of San Diego, California J.M.ASHLEY. City Clerk of the City of San Diego, California Bу CLARK M. FOOTE JR. Deputy I HEREBY CERTIFY that the above and foregoing resolution was passed by the Council of the said City of San Diego, at the time and by the vote, above stated. J.M.ASHLEY City Clerk of the City of San Diego, California CLARK M. FOOTE JR. (SEAL) Deputy RESOLUTION NO. 68811 Authorizing the execution of a lease of certain lands owned by the City of San Diego with G.T.Drinkwater, and repealing Resolution No. 68726, adopted January 10, 1939. WHEREAS, G.T.Drinkwater, of Lakeside, California, is desirous of leasing certain lands owned by The City of San Diego in the Riverview area, in the County of San Diego, hereinafter described, for grazing and/or agricultural purposes; and WHEREAS, the lands proposed to be leased are described as follows: - That portion of Tract "B", Rancho El Cajon, in the County of San Diego, State of California, particularly described as follows, to-wit: Commencing at the northeasterly corner of that certain tract of land conveyed to The City of San Diego by Frank H. Rowley and wife, by deed dated April 26, 1932, and recorded in Book 122, at page 287, Official Records of the County Recorder of said San Diego County; thence westerly along the northerly line of said Rowley Tract and westerly along the northerly line of that certain tract of land conveyed to The City of San Diego by Emma Pearl Vance by deed dated April 14, 1931, recorded in Book 1891, at page 229, of Deeds, Records of said County Recorder, a distance of 4620 feet, more or less, to the northwesterly corner of said tract of land so conveyed to the City by said Emma Pearl Vance; thence southerly along the westerly line of said Vance Tract, a distance of 1507.44 feet to the southwesterly corner thereof; thence south 72° 10' east along the southwesterly line of said Vance Tract in said Tract "B", a distance of 1659.82 feet, more or less, to the most southerly corner of said Vance Tract, said last described point being also the southwesterly corner of that certain tract of land conveyed to Annie M. Lane by deed recorded in Book 279, at page 8, of Deeds, Records of said County Recorder; thence northerly along the westerly line of said Lane Tract and northerly along the westerly line of that certain tract of land conveyed to Louis Bothamley by deed recorded in Book 131, at page 374, of Deeds, Records of said County Recorder, a distance of 1075 feet to the northwesterly corner of said Bothamley Tract; thence easterly along the northerly line of said Bothamley Tract and the easterly prolongation thereof, a distance of 1060 feet to an intersection with the westerly line of that certain tract of land conveyed to The City of San Diego by deed of the Gilchrist Estate Company, a corporation, dated April 8, 1926, recorded in Book 1204, at page 354, of Deeds, said County Recorder's Records, said last described point also being on the north and south center line of Section 23, Township 15 South, Range 1 West, S.B.B.&M.; thence south along the center line of said Section 23, a distance of 2748 feet to the center of said Section 23, said last described point also being the southwesterly corner of said tract of land so conveyed to The City of San Diego by the Gilchrist Estate Company; thence east along the south line of said tract of land so conveyed to The City of San Diego by said Gilchrist Estate Company, a distance of 1323.4 feet to a point; thence due north 153 feet to a point; thence north 44° 16' east along the southeasterly line of said tract of land so conveyed to The City of San Diego by said Gilchrist Estate Company, a distance of 924.30 feet to the most easterly corner thereof; thence northerly along the easterly line of said tract of land so conveyed to the City by the Gilchrist Estate Company and along the easterly line of said tract of land so conveyed to the City of said Rowley and wife to the point of commencement; containing 245 acres of land, more or less; subject to all easements, liens and encumbrances of record; and . WHEREAS, said lands are not at present being put to any productive use by the City, and the leasing of the same will provide some revenue not otherwise obtainable there-

385

)

from; and WHEREAS, the Auditor and Comptroller of said City has appraised the value of said lands (for water development purposes, and not for the ordinary uses for which the land is suitable) at the sum of \$92,000.00; NOW, THEREFORE,

BE IT RESOLVED, By the Council of The City of San Diego, as follows: That the City Manager of said City be, and he is hereby authorized and empowered to execute a lease with G.T.Drinkwater, of Lakeside, California, for said above described lands for a period of three (3) years, commencing on the 12th day of January, 1939, and ending on the 11th day of January, 1942, at the rental of One Hundred Fifty Dollars (\$150.00) per year, payable semi-annually in advance during the term of said lease; the form of which lease is attached hereto, marked Exhibit "A", and made a part of this resolution. BE IT FURTHER RESOLVED, that Resolution No. 68726, adopted by the Council of said City on January 10, 1939, be, and the same is hereby repealed. I HEREBY APPROVE the form of the foregoing Resolution this 26th day of January, 1939. . 11 *1,1 1*.1 D.L.AULT, City Attorney By J.H.McKINNEY, Deputy City Attorney EXHIBIT "A" LEASE : • • · . · THIS AGREEMENT OF LEASE, made and entered into this _____ day of February, 1939, by and between THE CITY OF SAN DIEGO, a municipal corporation of the County of San Diego. State of California, hereinafter called the Lessor, and G.T.DRINKWATER, of Lakeside, California, hereinafter called the Lessee, WITNESSETH: That the Lessor, for and in consideration of the payment of the rents to be paid by the Lessee, as hereinafter set forth, and in consideration of the covenants of the Lessee hereinafter set out and their faithful performance by such lessee, and upon and subject to the terms, conditions and reservations herein set forth, hereby leases unto the Lessee that portion of Tract "B", Rancho El Caljon, in the County of San Diego, State of California, particularly described as follows, to-wit: Commencing at the northeasterly corner of that certain tract of land conveyed to The City of San Diego by Frank H. Rowley and wife, by deed dated April 26, 1932, and recorded in Book 122, at page 287, Official Records of the County Recorder of said San Diego County; thence westerly along the northerly line of said Rowley Tract and westerly along the northerly line of that certain tract of land conveyed to The City of San Diego by Emma Pearl Vance by Deed dated April 14, 1931, recorded in Book 1891, at page 229, of Deeds, Records of said County Recorder, a distance of 4620 feet, more or less, to the northwesterly corner of said tract of land so conveyed to the City by said Emma Pearl Vance; thence southerly along

the westerly line of said Vance Tract, a distance of 1507.44 feet to the southwesterly corner thereof; thence south 72° 10' east along the southwesterly line of said Vance Tract in said Tract "B", a distance of 1659.82 feet, more or less, to the most southerly corner of said Vance Tract, said last described point being also the southwesterly corner of that certain tract of land conveyed to Annie M. Lane by deed recorded in Book 279, at page 8, of Deeds, Records of said County Recorder; thence northerly along the westerly line of said Lane Tract and northerly along the westerly line of that certain tract of land conveyed to Louis Bothamley by deed recorded in Book 131, at page 374, of Deeds, Records of said County Recorder, a distance of 1075 feet to the northwesterly corner of said Bothamley Tract; thence easterly along the northerly line of said Bothamley Tract and the easterly prolongation thereof, a distance of 1060 feet to an intersection with the westerly line of that certain tract of land conveyed to The City of San Diego by deed of the Gilchrist Estate Company, a corporation, dated April 8, 1926, recorded in Book 1204, at page 354, of Deeds, said County Recorder's Records, said last described point also being on the north and south center line of Section 23, Township 15 South, Range 1 West, S.B.B.&M.; thence south along the center line of said Section 23, a distance of 2748 feet to the center of said Section \$3, said last described point also being the southwesterly corner of said tract of land so conveyed to The City of San Diego by the Gilchrist Estate Company; thence east along the south line of said tract of land so conveyed to The City of San Diego by said Gilchrist Estate Company, a distance of 1323.4 feet to a point; thence due north 153 feet to a point; thence north 44° 16' east along the southeasterly line of said tract of land so conveyed to The City of San Diego Diego by said Gilchrist Estate Company, a distance of 924.30 feet to the most easterly corner thereof; thence northerly along the easterly line of said tract of land so conveyed to the City by the Gilchrist Estate Company and along the easterly line of said tract of land so conveyed to the City by said Rowley and wife, to the point of commencement; containing 245 acres of land, more or less.

Subject, however, to all easements, encumbrances and liens of every kind, nature and description whatsoever existing against or in respect to said property; for the term of three (3) years commencing on the 12th day of January, 1939, and ending on the 11th day of January, 1942, at a rental of One Hundred Fifty Dollars (\$150.00) per year, payable semiannually in advance during the term of this lease.

In consideration of the premises the Lessee agrees with the Lessor as follows: (1) That the Lessee will pay the said rental promptly at the times the same

becomes payable, as above provided. (2) That the Lessee will use the land for grazing and/or agricultural purposes

only.

(3) That the Lessee will not pump water from any of the wells located on the land.

(4) That all expenses necessary to maintaining and keeping in repair all buildings and fences on the land shall be paid by the Lessee.

(5) That all improvements of any kind or nature placed upon the land during the term of this lease shall become the unencumbered property of the Lessor at the termination of the term of this lease.

(6) That the City shall have the right to enter upon said lands for the purpose of inspecting same for water development.

of increati(7) situation understood and agreed by the said parties that the said City may terminate this lease at any time by giving sixty (60) days' notice of such termination to the lessee, and by tendering to said lessee a proportionate part of any rentals paid in advance by said lessee.

(8) The Lessee shall not have the right to make, or suffer to be made, any alterations in said premises, or any buildings or improvements thereon, except as hereinbefore mentioned, without first obtaining, in each instance, the written consent thereto by the Lessor; nor shall the Lessee have the right to underlet said premises, or any part thereof, or to assign this lease, without first obtaining, in each instance, the written consent thereto by the Lessor.

(9) The Lessor reserves all gas, oil and mineral rights in and on said premises herein, and shall always have the right of ingress and egress at all times for the purpose of prospecting or drilling for oil, gas and minerals.

It is agreed that if any default shall be made by the Lessee in the payment of any rent promptly when the same shall become due according to the terms hereof, or in respect to the performance or observance of any covenants, term or condition of this lease to be kept or observed by the Lessee, the Lessor shall have the right to terminate this lease and to enter upon said premises and take possession of the same, and of each and every part thereof, and the Lessee shall peaceably surrender full possession of said premises to the Lessor.

It is understood and agreed that a waiver by the Lessor of any default hereunder shall not be considered, nor held to be, a waiver of any subsequent or other default, and also that consent to the subletting of said premises or any part thereof, or to the assignment of this lease, shall not be construed or considered as a consent to any other or subsequent subletting or assignment.

It is further understood and agreed that if the Lessee shall make default in the performance of any of the terms, conditions or covenants of this lease by the Lessee to be kept, observed or performed, Lessee will in such case pay to the Lessor the expenses and costs incurred by the Lessor in any action which may be commenced by the Lessor based on, or arising out of, any such default, including a reasonable attorney's fee. IN WITNESS WHEREOF, The City of San Diego has caused this lease to be executed and its name to be hereunto affixed by the City Manager, and attested by the City Clerk, , and the said Lessee has hereunto thereunto duly authorized by Resolution No. subscribed his named, the day and year first hereinabove written. THE CITY OF SAN DIEGO, Lessor. City Manager By day of February, I HEREBY APPROVE the form of the foregoing Lease, this 1939. D.L.AULT, City Attorney, By Deputy City Attorney Passed and adopted by the said Council of the said City of San Diego, California, this 31st day of January, 1939, by the following vote, to-wit: Councilmen:Crandall, Wansley, Housh, Fish, Stannard, Siebert and Mayor Benbough. YEAS---NAYS---Councilmen:None. Councilmen:None. ABSENT-P.J.BENBOUGH (SEAL) ATTEST: Mayor of the City of San Diego, California J.M.ASHLEY City Clerk of the City of San Diego, California CLARK M. FOOTE JR. Вy Deputy I HEREBY CERTIFY that the above and foregoing resolution was passed by the Council of the said City of San Diego, at the time and by the vote, above stated. J.M.ASHLEY <u>City_Clerk_of_the_City_of_San_Diego, California</u> (SEAL) By CLARK M. FOOTE JR. Deputy

Resolution authorizing execution of a sublease of certain lands leased by the City of San Diego with Oliver Sexson.

WHEREAS, Oliver Sexson is desirous of leasing certain lands owned by The City of San Diego, hereinafter described, for stock grazing purposes; and WHEREAS, the lands proposed to be subleased are described as follows:

Commencing at a point designated as the northeast corner of the Sikes Tract, in the Rancho San Bernardo, County of San Diego, State of California; running thence in a westerly direction, following the northerly line of the Sikes Tract to an intersection of the northerly line of the Sikes Tract with the 395 foot contour elevation line according to the United States Geological Survey Datum; thence following said 395 foot contour elevation line in a southwesterly direction to its intersection with the west line of that certain parcel of land known as the "Fenton Tract"; thence following said westerly line of the Fenton Tract in a southerly direction to an intersection with the 315 foot contour elevation line of Lake Hodges according to said government survey; thence in an easterly direction following said 315 foot contour elevation line of Lake Hodges to its most easterly point; thence following a line extended in an easterly direction parallel with the southerly line of the Fenton Tract to an intersection with the easterly line of the Rancho San Bernardo; thence in a northeasterly direction following the easterly line of the Rancho San Bernardo to the point of beginning; and

WHEREAS, said lands are not at present being put to any productive use by the City, and the subleasing of the same will provide some revenue not otherwise obtainable therefrom; and

WHEREAS, the Auditor and Comptroller of said City has appraised the value of said lands at the sum of \$91,000 for water development purposes, and the sum of \$37,500 for ordinary uses and purposes; NOW, THEREFORE,

BE IT RESOLVED, By the Council of The City of San Diego.as follows:

That the City Manager of said City be, and he is hereby authorized and empowered to execute a sublease with Oliver Sexson for said above-described lands for a period of three years commencing on the 31st day of January, 1939, and ending on the 30th day of January, 1942, at a rental of Two Hundred Fifty Dollars (\$250.00) per year, payable annually in advance; the form of which said sublease is attached hereto, marked "Exhibit. A' and made a part of this resolution.

APPROVED Jan 30 1939 R.W.Flack City Manager

Approved as to form by DLL.AULT, City Attorney By J.H.McKinney, Deputy City Attorney

EXHIBIT "A"

LEASE

day of February, 1939, by and THIS AGREEMENT, made and entered into this between THE CITY OF SAN DIEGO, a municipal corporation of the County of San Diego, State of California, hereinafter designated as the City, and OLIVER SEXSON, hereinafter called the Lessee, WITNESSETH:

That the City, for and in consideration of the payment of the rent to be paid by the Lessee, as hereinafter set forth, and in consideration of the covenants of the Lessee hereinafter set out and their faithful performance by such Lessee, and upon and subject to the terms, conditions and reservations herein set forth, does by these presents sublease, demise and sublet unto the said Lessee the following described property, situate in the County of San Diego, State of California, to-wit:

Commencing at a point designated as the northeast corner of the Sikes Tract, in the Rancho San Bernardo, County of San Diego, State of California; running thence in a westerly direction, following the northerly line of the Sikes Tract to an intersection of the northerly line of the Sikes Tract with the 395 foot contour elevation line according to the United States Geological Survey Datum; thence following said 395 foot contour elevation line in a southwesterly direction to its intersection with the west line of that certain parcel of land known as the "Fenton Tract"; thence following said westerly line of the Fenton Tract in a southerly direction to an intersection with the 315 foot contour elevation line of Lake Hodges according to said government survey; thence in an easterly direction following said 315 foot contour elevation line of Lake Hodges to its most easterly point; thence following a line extended in an easterly direction parallel with the southerly line. of the Fenton Tract to an intersection with the easterly line of the Rancho San Bernardo; thence in a northeasterly direction following the easterly line of the Rancho San Bernardo to the point of beginning;

Subject to all easements, encumbrances and liens of every kind, nature and description whatsoever, existing against or in respect to said property.

For a term of three (3) years, beginning on the 31st day of January, 1939, and ending on the 30th day of January, 1940, at the following rentals: Two Hundred Fifty Dollars (\$250.00) per year payable in advance at the office of the Lessor annually during said term. In consideration of the covenants herein contained the parties hereto agree as follows: First. That the above described premises are subleased to said lessee for stock grazing purposes only, and for no other purpose or purposes, and Lessee agrees to care for same so that no waste or damage is committed thereon.

Second. That this sublease shall not be assigned or transferred, nor shall the said lessee have the right to sublet the leased premises, or any part thereof, without the consent in writing of the Council of said City.

Third. That the City reserves all gas, oil, timber, sand, gravel and mineral rights in and on said premises herein leased with the right to go upon said property and prospect or drill for oil, gas and minerals.

Fourth. That the lessee shall keep and maintain said premises in as good repair and condition as he may receive them at his own expense (ordinary wear and tear and the acts of God excepted) and the said City shall not be called upon to make any expenditures or repairs on said premises.

Fifth. The City reserves and shall always have the right to enter said premises for the purpose of viewing and ascertaining the condition of same, and/or for the purpose of drilling, operating and maintaining wells and pipelines on said premises, and for the purpose of making repairs to or developing the water system of said City; but the City shall not be required to furnish any water on said premises, except for domestic purposes, where mains and connections are installed, and then only according to the terms of Ordinances No'd 8410, 817 (New Series), 861 (New Series) and amendments thereto.

Sixth. That the said lessee, paying the said rent and performing the covenants and agreements aforesaid, shall and may at all times during the said term, peaceably and quietly have, hold and enjoy the said premises for the term aforesaid.

Seventh. Said lessee agrees that on the last day of said term, or other sooner . termination of this lease, the said lessee shall and will peaceably and quietly leave, surrender and yield up unto said City the said premises, in as good state and condition as the same are now in or may be put into, reasonable use and wear thereof and damage by the elements excepted.

Eighth. It is understood and agreed by the said parties that the said City may terminate this lease at any time by giving sixty (60) days' notice of such termination to the lessee, and by tendering to said lessee a proportionate part of any rentals paid in advance by said lessee.

Ninth. It is further agreed by and between the parties hereto that in case of the violation by the lessee of any of the terms and conditions of this lease, the City may either terminate this lease upon notice and take possession of the premises, or may enter and possess the same as the agent of the lessee and for its account.

Tenth. The City reserves the right to cancel this lease in the event the City deems the use of the land necessary for water development, either by raising the height of the present Lake Hodges Dam, or by erecting a new dam in the Lake Hodges Reservoir basin.

It is understood and agreed that a waiver by the City of any default hereunder shall not be considered, nor held to be, a waiver of any subsequent or other default, and also that consent to the subletting of said premises or any part thereof, or to the assignment of this sublease, shall not be construed or considered as a consent to any other or subsequent subletting or assignment.

It is further understood and agreed that if the Lessee shall make default in the performance of any of the terms, conditions or covenants of this sublease by the Lessee to be kept, observed or performed, Lessee will in such case pay to the City the expenses and costs incurred by the City in any action which may be commenced by the City based on, or arising out of, any such default, including a reasonable attorney's fee.

IN WITNESS WHEREOF, this agreement is executed by the City of San Diego, acting by and through the City Manager of said City, under and pursuant to Resolution No.______ of the Council, authorizing such execution, and said Lessee has hereunto subscribed his name, the day and year first hereinabove written.

> THE CITY OF SAN DIEGO, Lessor By City Manager Lessee

Passed and adopted by the said Council of the said City of San Diego, California, this 31st day of January, 1939, by the following vote, to-wit: YEAS--- Councilmen: Crandall, Wansley, Housh, Fish, Stennard, Siebert and Mayor Benbough. NAYS--- Councilmen: None. ABSENT- Councilmen: None.

(SEAL)

i ...

ATTEST:

P.J.BENBOUGH

Mayor of the City of San Diego, California J.M.ASHLEY City Clerk of the City of San Diego, California By CLARK M. FOOTE JR. Deputy

I HEREBY CERTIFY that the above and foregoing resolution was passed by the Council of the said City of San Diego, at the time and by the vote, above stated.

J.M.ASHLEY City Clerk of the City of San Diego, California By CLARK M. FOOTE JR. Deputy

RESOLUTION NO. 68813

BE IT RESOLVED by the Council of the City of San Diego, as foollows: That the City Engineer is hereby directed to furnish the Council with a diagram of the property affected and benefited by the work and improvement on GUY STREET, between the northwesterly line of Pringle Street and the northwesterly line of Mission Hills Boulevard, as particularly described in Resolution of Intention No. 68392 and to be assessed to pay the expenses thereof.

RESOLUTION NO. 68814

BE IT RESOLVED by the Council of the City of San Diego, as follows: That any liability under the bond of James S.W.Barber executed by the said James S.W.Barber and the New York Casualty Company to The City of San Diego, dated December 30, 1937, for any acts of said James S.W.Barber in the performance of his duty as Chief Deputy City Auditor, on and after January 27, 1939, be considered as not covered by the terms of said bond; and that from and after said date of January 27, 1939, said New York Casualty Company as surety, be released from future liability for any act committed by the said James S.W.Barber subsequent to said date.

Approved as to form by J.H.McKinney, Deputy City Attorney.

R E S O L U T I O N NO. 68815 BE IT RESOLVED by the Council of the City of San Diego, as follows: That the City Auditor and Comptroller be and he hereby is authorized to make the following transfer of funds in the accounts of the Health Department: \$60.00 from Maintenance & Support (Medical Supplies) \$60.00 to Outlay APPROVED Jan 28 1939 R.W.Flack, City Manager Jan 30, 1939 Approved as to funds available G.F.WATERBURY City Auditor and Comptroller

RESOLUTION NO. 68816

By J.S.Barber

BE IT RESOLVED by the Council of the City of San Diego, as follows: That two loading and unloading zones, each nine feet in length, are hereby established on the easterly and westerly sides of the driveway at 425 G Street.

REESOLUTION NO. 68817

BE IT RESOLVED by the Council of the City of San Diego, as follows:

That the bid of the Electric Supplies Distributing Company to furnish The City of San Diego with 7650 feet of lead covered cable for the sum of \$3060.13 be, and the same is hereby accepted; and the contract for furnishing same is hereby awarded to said Electric Supplies Distributing Company.

BE IT FURTHER RESOLVED that the City Manager of The City of San Diego is hereby authorized and instructed to enter into and execute on behalf of The City of San Diego, a contract with said Electric Supplies Distributing Company for furnishing of said cable, pursuant to the plans and specifications therefor on file in the office of the City Clerk. APPROVED H.B.Daniel Asst.City Attorney

CERTIFICATE OF CITY AUDITOR AND COMPTROLLER I HEREBY CERTIFY that the indebtedness and obligation to be incurred by the contract or agreement authorized by the hereto attached resolution, can be incurred without the violation of any of the provisons of the Charter of The City of San Diego; and I do hereby further certify, in conformity with the requirements of Section 80 of the Charter of The City of San Diego, that sufficient moneys to meet the obligations of said contract are actually in the Treasury, or are anticipated to come into the Treasury, to the credit of the appropriation from which the same are to be drawn, and that the said moneys now actually in the Treasury, together with the moneys anticipated to come into the Treasury, to the credit of said appropriation, are otherwise unencumbered. LIMITED TO \$3,060.13 G.F. WATERBURY Dated January 31, 1939 Auditor and Comptroller of the City of San Diego, California To be paid out of Series E.B.Police Dept. Acct 5563 RESOLUTION NO. 68818 BE IT RESOLVED by the Council of the City of San Diego, as follows: That the petition, contained in Document No. 311265, for paving the Alley in Block 174, University Heights, is hereby granted. The City Engineer is hereby authorized and directed to furnish a description of the district of lands to be assessed for this proposed improvement. RESOLUTION NO. 68819 BE IT RESOLVED by the Council of the City of San Diego, as follows: That the petition, contained in Document No. 311691, for closing fifteen feet on each side of Palm Street, between India Street and State Street, is hereby denied. RESOLUTION NO. 68820 BE IT RESOLVED by the Council of the City of San Diego, as follows: That, provided the owner grants an easement to extend Scott Street through the property when requested to do so by the City, Resolution No. 66644 is hereby amended to permit him to construct four residences on Lot 2, Block 1, Bay Shore Addition, according to plat submitted by H.E.Wyllie under Document No. 311894. RESOLUTION NO. 68821 BE IT RESOLVED by the Council of the City of San Diego, as follows: That permission be, and it is hereby granted to Ruby Jo Taylor, 3939 Kansas Street, to remodel and operate a residence as a three unit apartment in Zone R-4, on the south half of Lot 10, Block 12, Bayview Homestead, with no side yard and with a lot coverage of 49 per cent. That a variance to the restrictions of Section 8a of Ordinance No. 8924, as amended, of the Ordinances of the City of San Diego, California, be and it is hereby granted, in so far as said restrictions relate to the property mentioned above.

RESOLUTION NO. 68822

BE IT RESOLVED by the Council of the City of San Diego, as follows: That permission be, and it is hereby granted for a period of one year, subject to renewal, to H.F.Schnell, 945 C Street, to conduct an auto trailer camp of seven units at 510 - 13th Street, on Lot I and the east 40 feet of Lot D, Block 103, Horton's Addition; as petitioned for under Document No. 311896.

R E S O L U T I O N NO. 68823 BE IT RESOLVED by the Council of the City of San Diego, as follows: That the petition of L.L.Taylor, contained in Document No. 311897, for permission to erect and operate a single family residence in Zone R-1, on Lot 704, Talmadge Park #3, with a rear yard of sixteen feet, is hereby denied.

RESOLUTION NO. 68824

BE IT RESOLVED by the Council of the City of San Diego, as follows: That the petition of the San Diego Newspaper Guild, contained in Document No. 311948, for a page advertisement in the ninth edition of the "Gridiron", at a cost to the City of \$160.00, is hereby referred to the City Manager with power to act.

RESOLUTION NO. 68825

389

BE IT RESOLVED by the Council of the City of San Diego, as follows: That the City Manager is hereby requested to arrange a conference with Senator Ed Fletcher regarding Meat Inspection, and other City-State matters.

RESOLUTION NO. 68826

BE IT RESOLVED by the Council of the City of San Diego, as follows: That the San Diego Consolidated Gas and Electric Company is hereby authorized and directed to install 400 c.p. overhead street lamps at the following locations: Wallace Street at Calhoun Street; Poinsettia Drive at Voltaire Street; Poinsettia Drive at Udal Street; Poinsettia Drive at Chatsworth Boulevard.

RESOLUTION NO. 68827

BE IT RESOLVED by the Council of the City of San Diego, as follows: That Document No. 311874, a Communication from the Harbor Commission relative to granting Blocks 15 and 17 of the Tidelands to the United States of America, is hereby referred to the Planning Commission for a recommendation on a long term Naval development program; taking into consideration cooperation with the City in connection with requests it may have to make upon the Government.

RESOLUTION NO. 68828

BE IT RESOLVED by the Council of the City of San Diego, as follows: That Councilman John S. Siebert is hereby appointed as the Council's representative on the Civic Center Building maintenance committee.

BE IT RESOLVED by the Council of the City of San Diego, as follows: That the Council does not oppose the application of the Atchison, Topeka and Santa Fe Railway Company for a sidetrack across certain streets designated by the Railroad Commission in Application No. 22482. The proposed sidetrack lies northeasterly of the Company's main line track between Front Street and Fifth Avenue; crossing Front Street, J Street, 1st Avenue, 4th Avenue and L Street at grade.

I HEREBY CERTIFY that the above and foregoing is a full, true and correct copy of Resolutions Nos. 68796 to 68829 inclusive of the Resolutions of the City of San Diego, California, as passed and adopted by the Council of the City of San Diego, California on the 31st day of January, 1939.

J.M.ASHLEY

City Clerk of the City of San Diego, California

Helen M. Willig Deputy. By

RESOLUTION NO. 68830

BE IT RESOLVED by the Council of the City of San Diego, as follows: That the existing passenger loading and unloading zone at 120 West Broadway is hereby increased from 18 feet to 27 feet in length; the extra 9 feet to be added at the west end of the present zone.

RESOLUTION NO. 68831

BE IT RESOLVED by the Council of the City of San Diego, as follows:

That the bills submitted by the San Diego Convention and Tourist Bureau, in the sum of \$134.45 and being for the period from January 6th to February 1st, 1939, be and they are hereby approved for payment, as recommended by the City Manager under date of February 6th, 1939; and

BE IT FURTHER RESOLVED that a requisition be and it is hereby authorized to be drawn on the Advertising and Publicity Fund of the City of San Diego for said amount.

RESOLUTION NO. 68832

BE IT RESOLVED by the Council of the City of San Diego, as follows:

That the deed of E.A.Sutton and Helen E. Sutton, executed in favor of the City of San Diego, bearing date January 24, 1939, conveying to said City an easement and right of way for street purposes through, along and across portions of the East half of Lot 10, and the East Half of Lot 11, Cave and McHatton Subdivision, according to Map thereof No. 159, filed in the office of the County Recorder of San Diego County, California, be, and the same is hereby accepted on the conditions therein expressed; and the lands therein conveyed are hereby set aside and dedicated to the public use as and for public streets; and the northerly 10 feet of the east half of said Lot 11, Cave and McHatton Subdivision, is hereby named DETROIT STREET; and the westerly 10 feet of the easterly 35 feet of said Lots 10 and 11, Cave and McHatton Subdivision, is hereby named 61ST STREET;

And the City Clerk of said City is hereby authorized and directed to file the said deed of record in the office of the County Recorder of San Diego County, California, together with a certified copy of this resolution.

RESOLUTION NO. 68833

BE IT RESOLVED by the Council of the City of San Diego, as follows:

That the deed of Geo. M. Hawley Investment Company, executed in favor of the City of San Diego, bearing date December 21, 1938, conveying to said City an easement and right of way for sewer purposes through, along and across a portion of the south 25 acres of the southwest 1/4 of the northeast 1/4 of Section 33, Township 16 south, Range 2 West, S.B.B.M., according to Government Survey Map thereof of record, lying within the exterior boundaries of that certain parcel of land described in the deed of W.H.Nichols and Geneva M. Nichols, husband and wife, to Geo. M. Hawley Investment, a corporation, dated September 27, 1932, filed for record in Book 171, pages 74 and 75, official records, in the office of the Recorder of San Diego County, lying southerly from the southerly line of Euclid Avenue as now located and established, be, and the same is hereby accepted on the conditions therein expressed; and the City Clerk of said City is hereby authorized and directed to file the said deed of record in the office of the County Recorder of San Diego County, California, together with a certified copy of this resolution.

390

RESOLUTION NO. 68834

BE IT RESOLVED by the Council of the City of San Diego, as follows:

That the deed of W.H.Nichols and Geneva M. Nichols, executed in favor of the City of San Diego, bearing date January 4, 1939, conveying to said City an easement and right of way for sewer purposes through, along and across a portion of the south 25 acres of the southwest 1/4 of the northeast 1/4 of Section 33, Township 16 South, Range 2 West, S.B.B.M. according to Government Survey Map thereof of record, lying southerly from the southerly line of Euclid Avenue as not located and established, be, and the same is hereby accepted on the conditions therein expressed;

And the City Clerk of said City is hereby authorized and directed to file the said deed of record in the office of the County Recorder of San Diego County, California, together with a certified copy of this resolution.

RESOLUTION NO. 68835

BE IT RESOLVED by the Council of the City of San Diego, as follows:

That the agreement signed by Kate C. Aichele, dated December 5, 1938, granting The City of San Diego permission to enter that certain property bordering upon the channel or waterway of Chollas Creek, in the City of San Diego, County of San Diego, State of California, particularly described as follows:

Lots 19, 20 and 21, in Block 2, J.H.Orcutt's Subdivision, according to the Map thereof No. 426, filed in the office of the County Recorder of San Diego County, California; and waiving all damages arising by reason of work performed on said waterway and channel, be, and the said agreement is hereby accepted on the conditions therein expressed;

And the City Clerk of said City is hereby authorized and directed to file the said agreement of record in the office of the County Recorder of San Diego County, California, together with a certified copy of this resolution.

BE IT RESOLVED by the Council of the City of San Diego, as follows:

That the agreement signed by Samuel Allary, dated December 5, 1938, granting The City of San Diego permission to enter that certain property bordering upon the channel or waterway of Chollas Creek in the City of San Diego, County of San Diego, State of California, particularly described as follows:

Lots 37, 38 and 39, in W.T.Lemon's Subdivision, according to Map thereof No. 392, filed in the office of the County Recorder of San Diego County, California; and waiving all damages arising by reason of work performed on said waterway and channel, be, and the said agreement is hereby accepted on the conditions therein expressed;

And the City Clerk of said City is hereby authorized and directed to file the said agreement of record in the office of the County Recorder of San Diego County, California, together with a certified copy of this resolution.

RESOLUTION NO. 68837

BE IT RESOLVED by the Council of the City of San Diego, as follows:

That the agreement signed by L.J.Buechner and Edith B. Buechner, dated December 2, 1938, granting the City of San Diego permission to enter that certain property bordering upon the channel or waterway of Chollas Creek in the City of San Diego, County of San Diego, State of California, particularly described as follows: Lots 33, 34, 35 and 36, in W.T.Lemon's Subdivision, according to Map thereof No.

Lots 33, 34, 35 and 36, in W.T.Lemon's Subdivision, according to Map thereof No. 392, filed in the office of the County Recorder of San Diego County, California; and waiving all damages arising by reason of work performed on said waterway and channel, be, and the said agreement is hereby accepted on the conditions therein expressed;

And the City Clerk of said City is hereby authorized and directed to file the said agreement of record in the office of the County Recorder of San Diego County, California, together with a certified copy of this resolution.

RESOLUTION NO. 68838

BE IT RESOLVED by the Council of the City of San Diego, as follows: That the agreement signed by Rufus Choate, Trustee, dated December 6, 1938, grant-

ing The City of San Diego permission to enter that certain property bordering upon the channel or waterway of Chollas Creek in the City of San Diego, County of San Diego, State of California, particularly described as follows:

Lots 39, 40 and 41, in Block 291-1/2, Seaman & Choate's Addition, according to Map thereof No. 223, filed in the office of the County Recorder of San Diego County, California; and waiving all damages arising by reason of work performed on said waterway and channel, be, and the same is hereby accepted on the conditions therein expressed;

And the City Clerk of said City is hereby authorized and directed to file the said agreement of record in the office of the County Recorder of San Diego County, California, together with a certified copy of this resolution.

RESOLUTION NO. 68839

BE IT RESOLVED by the Council of the City of San Diego, as follows:

That the agreement signed by Artemio Esquerra and Josefa Esquerra, dated December 5, 1938, granting the City of San Diego permission to enter that certain property bordering upon the channel or waterway of Chollas Creek in the City of San Diego, County of San Diego, State of California, particularly described as follows:

State of California, particularly described as follows: Lots 4, 5 and 6, and the west one-half of Lots 7, 8, 9, in Block 9, Wetmore & Sanborn's Addition, according to Map thereof No. 276, filed in the office of the County Recorder of San Diego County, California; and waiving all damages arising by reason of work performed on said waterway and channel, be, and the same is hereby accepted on the conditions therein expressed; And the City Clerk of said City is hereby authorized and directed to file the said

And the City Clerk of said City is hereby authorized and directed to file the said agreement of record in the office of the County Recorder of San Diego County, California, together with a certified copy of this resolution.

RESOLUTION NO. 68840

BE IT RESOLVED by the Council of the City of San Diego, as follows:

That the agreement signed by Emma V. Favro, dated December 6, 1938, granting the City of San Diego permission to enter that certain property bordering upon the channel or waterway of Chollas Creek in the City of San Diego, County of San Diego, State of California particularly described as follows:

Lots 50 and 51, in Block 2, J.R.Spencer's Addition, according to Map thereof No. 618, filed in the office of the County Recorder of San Diego County, California; and waiving all damages arising by reason of work performed on said waterway and channel, be, and the same is hereby accepted on the conditions therein expressed;

391

And the City Clerk of said City is hereby authorized and directed to file the said agreement of record in the office of the County Recorder of San Diego County, California, to gether with a certified copy of this resolution.

RESOLUTION NO. 68841

BE IT RESOLVED by the Council of the City of San Diego, as follows:

That the agreement signed by Charles Jurman, dated December 2, 1938, granting the City of San Diego permission to enter that certain property bordering upon the channel or waterway of Chollas Creek in the City of San Diego, County of San Diego, State of California, particularly described as follows:

West 95 feet of Lot H, in Block 7, Central Homestead, according to map thereof No. 358, filed in the office of the County Recorder of San Diego County, California; and waiving all damages arising by reason of work performed on said waterway and channel, be, and the same is hereby accepted on the conditions therein expressed;

And the City Clerk of said City is hereby authorized and directed to file the said agreement of record in the office of the County Recorder of San Diego County, California, to gether with a certified copy of this resolution.

RESOLUTION NO. 68842

BE IT RESOLVED by the Council of the City of San Diego, as follows:

That the agreement signed by Carrie Nelson, dated December 2, 1938, granting the City of San Diego permission to enter that certain property bordering upon the channel or waterway of Chollas Creek in the City of San Diego, County of San Diego, State of California particularly described as follows: Lot G, in Block 7, Central Homestead, according to Map thereof No. 358, filed in the office of the County Recorder of San Diego County, California; and waiving all damages arising by reason of work performed on said waterway and channel, be, and the same is hereby accepted on the conditions therein expressed;

And the City Clerk of said City is hereby authorized and directed to file the said agreement of record in the office of the County Recorder of San Diego County, California, together with a certified copy of this resolution.

RESOLUTION NO. 68843

BE IT RESOLVED by the Council of the City of San Diego, as follows:

That the agreement signed by Marguerite A. Nery, dated December 7, 1938, granting the City of San Diego permission to enter that certain property bordering upon the channel or waterway of Chollas Creek in the City of San Diego, County of San Diego, State of California, particularly described as follows:

East 80 feet of the west 175 feet of Lot H, in Block 7, Central Homestead, according to Map thereof No. 358, filed in the office of the County Recorder of San Diego County, California; and waiving all damages arising by reason of work performed on said waterway and channel, be, and the same is hereby accepted on the conditions therein expressed:

And the City Clerk of said City is hereby authorized and directed to file the said agreement of record in the office of the County Recorder of San Diego County, California, together with a certified copy of this resolution.

RESOLUTION NO. 68844

BE IT RESOLVED by the Council of the City of San Diego, as follows:

That the agreement signed by Geo. O. Roberts and Myrtle C. Roberts, dated December 5, 1938, granting The City of San Diego permission to enter that certain property bordering upon the channel or waterway of Chollas Creek in the City of San Diego, County of San Diego, State of California, particularly described as follows:

State of California, particularly described as follows: Lots 2, 3, 4, 5, 6, 7, in Block 2, J.R.Spencer's Addition, according to Map thereof No. 618, filed in the office of the County Recorder of San Diego County, California; and waiving all damages arising by reason of work performed on said waterway and channel, be, and the said agreement is hereby accepted on the conditions therein expressed;

And the City Clerk of said City is hereby authorized and directed to file the said agreement of record in the office of the County Recorder of San Diego County, California. together with a certified copy of this resolution.

RESOLUTION NO. 68845

BE IT RESOLVED by the Council of the City of San Diego, as follows:

That the agreement signed by Geo. O. Roberts and Myrtle C. Roberts, dated December 5, 1938, granting the City of SanDiego permission to enter that certain property bordering upon the channel or waterway of Chollas Creek in the City of San Diego, County of San Diego, State of California, particularly described as follows:

Lots 8 to 24 both inclusive, in Block 2, J.R. Spencer's Addition, according to Map thereof No. 618, filed in the office of the County Recorder of San Diego County, California; and waiving all damages arising by reason of work performed on said waterway and channel, be, and the said agreement is hereby accepted on the conditions therein expressed;

And the City Clerk of said City is hereby authorized and directed to file the said agreement of record in the office of the County Recorder of San Diego County, California, together with a certified copy of this resolution.

RESOLUTION NO. 68846

BE IT RESOLVED by the Council of the City of San Diego, as follows:

That the agreement signed by Adeline B. Thomas, dated December 12, 1938, granting The City of San Diego permission to enter that certain property bordering upon the channel or waterway of Chollas Creek in the City of San Diego, County of San Diego, State of California, particularly described as follows:

Lots O, P, Q, R, S, T, U and V, in Block 1, Logan Park, according to Map thereof No. 1498, filed in the office of the County Recorder of San Diego County, California; and waiving all damages arising by reason of work performed on said waterway and channel, be, and the same is hereby accepted on the conditions therein expressed;

And the City Clerk of said City is hereby authorized and directed to file the said agreement of record in the office of the County Recorder of San Diego County, California, together with a certified copy of this resolution.

RESOLUTION NO. 68847

BE IT RESOLVED by the Council of the City of San Diego, as follows:

That any liability under the bond of James A. O'Connell executed by the said James A. O'Connell and the United States Fidelity & Guaranty Company to the City of San Diego, dated February 11, 1938, for any acts of said James A. O'Connell in the performance of his duty as Assistant Cashier (Water Bills Collection) Water Department, on and after February 6, 1939; be considered as not covered by the terms of said bond; and that from and after said date of February 6, 1939, said United States Fidelity & Guaranty Company as surety, be released from future liability for any act committed by the said James A. O'Connell subsequent to said date.

Approved as to form by: J.H.McKINNEY

392

RESOLUTION NO. 68848

BE IT RESOLVED by the Council of the City of San Diego, as follows: That the Purchasing Agent of the City of San Diego be, and he is hereby authorized and directed to advertise for sealed proposals or bids for furnishing the City of San Diego with 95,000 board feet of Douglas Fir, rough lumber, in accordance with Notice to Bidders, Specifications, Bidding Instructions and Requirements, on file in the office of the City Clerk bearing Document No. 312062. APPROVED AS TO FROM: D.L.AULT

APPROVED FEB 6 1939 R.W.FLACK, City Manager.

RESOLUTION NO. 68849

WHEREAS, the City of San Diego in the immediate future will invite sealed proposals by advertising in a newspaper of general circulation in the City of San Diego, for the grading, paving and otherwise improving of the west side of EUCLID AVENUE, in front of Lots 29 and 30, Granada Tract, in accordance with the plans, specifications, proposal and bidding instructions therefor on file in the office of the City Clerk of saidCity under Document No. 311928; NOW, THEREFORE,

BE IT RESOLVED by the Council of the City of San Diego, as follows: TEat in accordance with Section 193 of the Charter of The City of San Diego, the City Council has ascertained the general prevailing rate of per diem wages and rates for legal holidays and overtime work in the locality in which this work is to be performed, for each classification or type of workman or mechanic needed to execute the contract which will The prevailing rates so determined are as follows: be awarded the successful bidder.

| be awarded the successful bidder. The prevailing | rates so determined are | as follows: | | | | |
|--|---------------------------|---------------------|--|--|--|--|
| Classification | <u>Per 8 hour day</u> | Per hour | | | | |
| Asphalt raker | \$ 5.00 | \$0.625 | | | | |
| Asphalt spreader | 5.00 | 0.625 | | | | |
| Auto mechanic | 6.00 | 0.75 | | | | |
| Backfull machine operator | 6.00 | 0.75 | | | | |
| Blacksmith | 6.00 | | | | | |
| Blademan | | 0.75 | | | | |
| Bricklayer | 6.00 | 0.75 | | | | |
| | 12400 | 1.50 | | | | |
| Bricklayer tender | 7.00 | 0.875 | | | | |
| Bulldozer operator | 6.00 | 0.75 | | | | |
| Bulldozer operator over 50 HP | 10.00 | 1.25 | | | | |
| Carpenter | 8.00 | 1.00 | | | | |
| Caulker , | 6.00 | 0.75 | | | | |
| Cement finisher | 10.00 | 1,25 | | | | |
| Clerk | 6.00 | 0.75 | | | | |
| Compressor operator | 10.00 | 1.25 | | | | |
| Concrete mixerman | 10.00 | 1.25 | | | | |
| Concrete spreader | 5.00 | 0.625 | | | | |
| Concrete tamper | 5.00 | 0.625 | | | | |
| Crane operator | 9.00 | 1.125 | | | | |
| Driller | | | | | | |
| Drill sharpener | 7.00 | 0.875 | | | | |
| | 6.00 | -0.75 | | | | |
| Electrician | 10.00 | 1.25 | | | | |
| Engineer, hoisting | 10.00 | 1.25 | | | | |
| Engineer, asphalt plant | 10.00 | 1.25 | | | | |
| Finish machine operator | 6.00 | 0.75 | | | | |
| Form setter | 6.00 | 0.75 | | | | |
| Jackhammer man | 7.00 | 0.875 | | | | |
| Kettleman, asphalt or lead | 6.00 | 0.75 | | | | |
| Laborer, common | 5.00 | 0.625 | | | | |
| Materialman | 6.00 | 0.75 | | | | |
| Pipelayer | 6.00 | | | | | |
| Plumber | 10.00 | 0.75 | | | | |
| Powderman | | 1.25 | | | | |
| Pumpman | 6.00 | 0.75 | | | | |
| | 6.00 | 0.75 | | | | |
| Reinforcing steel worker | 9.00 | 1.125 | | | | |
| Road grader operator | 6.00 | °•75 | | | | |
| Roller operator | 10.00 | 1.25 | | | | |
| Shovel operator, 1 yard and over | 10.00 | 1.25 | | | | |
| Shovel operator, less than 1 yard | 8.00 | 1.00 | | | | |
| Shovel fireman and watchman | 7.00 | 0.875 | | | | |
| Shovel oiler | 6.00 | 0.75 | | | | |
| Teamster | 5.00 | 0.625 | | | | |
| Tractor operator, over 50 HP | 10.00 | 1.25 | | | | |
| Tractor operator, 50 HP and under. | 6.00 | 0.75 | | | | |
| Timekeeper | 6.00 | 0.75 | | | | |
| Trenching machine operator | 10.00 | 1.25 | | | | |
| Truck driver, 15,500 lbs and under | 5.44 | 0,68 | | | | |
| Truck driver, over 15,500 lbs | 6.00 | 0.75 | | | | |
| Watchman | 5.00 | 0.625 | | | | |
| Welder | 11.00 | - | | | | |
| Skilled lavor not above listed | | 1.375 | | | | |
| | 8.00 | 1.00 | | | | |
| Legal holidays, including Sundays and Sa | turuays where craits wo | rk a rive day week, | | | | |
| and other overtime when permitted by law, to be paid for at the rate of time and one half. Approved as to form by: H.B.DANIEL | | | | | | |
| Passed and adopted by the said Council o | of the said City of San I | Diego, California. | | | | |

Passed and adopted by the said Council of the said City of San Diego, Calife this 7th day of February, 1939, by the following vote, to-wit: YEAS-Councilmen: Crandall, Wansley, Housh, Fish, Stannard, Siebert and Mayor Benbough the said Council of the said City of San Diego, California, NAYS-Councilmen: None ABSENT-Councilmen: None

.,'

ATTEST: P.J.BENBOUGH

Mayor of the City of San Diego, California J: M.ASHLEY

(SEAL) City Clerk of the City of San Diego, California By CLARK M. FOOTE, JR Deputy. I HEREBY CERTIFY that the above and foregoing resolution was passed by the Council of the said City of San Diego, at the time and by the vote, above stated. J.M.ASHLEY (SEAL) City Clerk of the City of San Diego, California By CLARK M. FOOTE, JR Deputy.

RESOLUTION NO. 68850

BE IT RESOLVED by the Council of the City of San Diego, as follows: That the Purchasing Agent of the City of San Diego be, and he is hereby authorized and directed to proceed to publish in accordance with the law notice to contractors calling for bids for the grading, paving and otherwise improving of the west side of EUCLIC AVENUE, in front of Lots 29 and 30, Granada Tract, in the City of San Diego, California, in accord-ance with the plans, specifications, proposal and bidding instructions contained in Document No. 311928 on file in the office of the City Clerk, containing the prevailing wage adopted by Resolution No. 68849, adopted on February 7, 1939. Approved as to form by: H.B.DANIEL

R = S O L U T I O N NO. 68851

BE IT RESOLVED by the Council of the City of San Diego, as follows: That the request of the San Diego Junior Chamber of Commerce, by Donald B. Smith, for the expenditure by the City of San Diego of \$350.00 for the entertainment of the officers of the Navy, Army and Marine Corps, with a dance, buffet supper, etc. at the U.S.Grant Hotel, Plata Real, on February 24, 1939, is hereby granted.

BE IT FURTHER RESOLVED that a requisition is hereby authorized to be drawn on the Advertising and Publicity Fund of the City of San Diego for said amount of \$350.00.

RESOLUTION NO. 68852

BE IT RESOLVED by the Council of the City of San Diego, as follows:

That the expenses incurred in connection with the entertainment of K.A.Godwin, P.W.A. Regional Director, at a dinner held at the El Cortez Hotel on February 6th, 1939, are hereby authorized and approved.

BE IT FURTHER RESOLVED that a requisition is hereby authorized to be drawn on the Advertising and Publicity Fund of the City of San Diego for the amount involved.

, RESOLUTION, NO. 68853

BE IT RESOLVED by the Council of the City of San Diego, as follows: That the City Manager is hereby authorized to secure additional copies of the Manager's Annual Report, and to expend not to exceed \$1,000.00 for such additional copies.

RESOLUTION NO. 68854

BE IT RESOLVED by the Council of the City of San Diego, as follows:

That the City Manager is hereby authorized, at his discretion, to curtail the service week of City employees within the so-called Managerial Departments, to not less than five days, except in cases where such reduction would conflict with some legal require ment. It is the intention that said hours may be arranged, at the discretion of the Manager, to be most conducive to the efficiency of the public service.

That the departments whose services may be so affected must keep within their appropriations, so that the total expenditures of said departments will not exceed existing appropriations.

That the authority herein granted may be rescinded after a reasonable time period, if arrangements are for any reason determined to be not in the best public interest.

RESOLUTION NO. 68855

BE IT RESOLVED by the Council of the City of San Diego, as follows:

That the present Council desires to express the following as a policy of that body, to-wit:

That a sum of money equal to all revenues received from the San Dieguito Water System will be used to pay water bonds and/or interest on the same.

RESOLUTION NO. 68856

BE IT RESOLVED by the Council of the City of San Diego, as follows: That the claim of Lewis E. Shaver, 702 West Market Street, filed under Document No. 311398, for a refund of license fee as a Second Hand Automobile Dealer at the address mentioned, is hereby denied.

RESOLUTION NO. 68857

BE IT RESOLVED by the Council of the City of San Diego, as follows: That the petition, contained in Document No. 311654, for paving the Alley in

Block 53, University Heights, is hereby granted.

The City Engineer is hereby authorized and directed to furnish a description of the district of lands to be assessed for this proposed improvement.

RESOLUTION NO. 68858

BE IT RESOLVED by the Council of the City of San Diego, as follows: That the petition of R.H.Beck, contained in Document No. 311862, for permission to install an outside stairway from the basement of the building at the northeast corner of Kansas Street and Unitersity Avenue to the sidewalk level, is hereby denied.

R = S O, L U T I O N NO. 68859

BE IT RESOLVED by the Council of the City of San Diego, as follows: That a loading and unloading zone of eighteen feet is hereby established in front of 1539 Fifth Avenue, to serve business establishments in this block.

> NO. 68860 RESOLUTION

BE IT RESOLVED by the Council of the City of San Diego, as follows: That a passenger loading zone of eighteen feet be, and it is hereby established in front of the Park Hotel, 3359 Fifth Avenue.

RESOLUTION NO. 68861

BE IT RESOLVED by the Council of the City of San Diego, as follows: That the petition of the Smileage Co. Ltd., by Burr Prentice, 1728 Madison Avenue contained in Document No. 312037, for permission to operate an Oil Transfer Plant in Zone R-4, on the easterly 40 feet of Lots 21 to 24, Block 25, University Heights, street address 1720 Madison Avenue, is hereby denied.

RESOLUTION NO. 68862

BE IT RESOLVED by the Council of the City of San Diego, as follows: That permission be, and it is hereby granted to Liggett & Stelzer, 642 F Street, to operate a grocery store and market in Zone R-4, at the southeast corner of 26th Street and Broadway, on the west 80 feet of Lot 34, Block 35, Parish & Loomis Subdivision. That a variance to the restrictions of Ordinance No. 12942 of the ordinances of the City of San Diego, California, be and it is hereby granted, in so far as said restrictions relate to the property mentioned above.

$R \equiv SO_L U T I O N NO. 68863$

BE IT RESOLVED by the Council of the City of San Diego, as follows:

That, providing the existing garage now located near the front of the lot is moved to the rear of the new residence, and that the two dwellings existing on the premises are painted and improved, permission is hereby granted to Harry C. Lane, c/o A.P. Schnell, 2930

-33rd Street, to erect and operate a third residential unit in Zone R-2, on theN.W. 81 feet of the S.E. 91 feet of Villa Lot 38, Normal Heights.

That a variance to the restrictions of Ordinance No. 13594, of the ordinances of the City of San Diego, California, be and it is hereby granted, in so far as said restrictions relate to the property mentioned above.

RESOLUTION NO. 68864

BE IT RESOLVED by the Council of the City of San Diego, as follows:

That permission be, and it is hereby granted to Quentin K. McKillop, 203 Bank of America Building, to erect a residence not closer to the property line on 33rd Street than thirteen feet on Lot 6, Block 38, Eastern Addition.

That the provisions of Setback Ordinance No. 12321, of the ordinances of the City of San Diego, California, be and they are hereby suspended, in so far as they relate to the property mentioned above.

RESOLUTION NO. 68865

BE IT RESOLVED by the Council of the City of San Diego, as follows:

That the petition contained inDocument No. 312051, for the repeal of Ordinance No. 1508, regulating Mechanical Musical Instruments, is hereby referred to the City Attorney for revision of the Ordinance; so as to issue license to the person using the machine at a nominal fee; and for revocation of the machine license if operated as a nuisance.

RESOLUTION NO. 68866

BE IT RESOLVED by the Council of the City of San Diego, as follows: That the City Attorney is hereby authorized and directed to prepare an ordinance repealing Ordinance No. 1508, regulating Mechanical Musical Instruments, and providing for the licensing thereof.

RESOLUTION NO. 68867

BE IT RESOLVED by the Council of the City of San Diego, as follows: That the City Attorney is hereby authorized and directed to prepare a resolution relieving the Associated Architects from their present contract on the Civic Center Adminis tration Building.

RESOLUTION NO. 68868

BE IT RESOLVED by the Council of the City of San Diego, as follows: That the City Attorney is hereby authorized and directed to prepare a resolution authorizing the employment of the Associated Architects to prepare plans and specifications, looking to an application to the Federal Government for funds for further work on the Civic Center Administration Building.

RESOLUTION NO. 68869

BE IT RESOLVED by the Council of the City of San Diego, as follows: That a Committee is hereby appointed to investigate the advisability of the City taking over control of Mission Bay State Park, and to consider plans for its development. This Committee is to consist of: Councilman W.C.Crandall, the City Attorney, the Chairman of the Park Board, Chairman of the Harbor Commission, one member of the Planning Commission, and three interested citizens to be appointed by Councilman Crandall.

RESOLUTION NO. 68870

BE IT RESOLVED by the Council of the City of San Diego, as follows: That it is the sentiment of the Council that the bill now pending before the State Legislature, giving free meat inspection, should be passed.

RESOLUTION NO. 68871

BE IT RESOLVED by the Council of the City of San Diego, as follows: That the report of the Building Committee, verbally recommending that the concession in the **Civic** Center Building lobby be awarded to Chris Winther, (with no sandwiches or drinks), is hereby approved.

The City Attorney is hereby authorized and directed to prepare a contract with Chris Winther for this concession.

RESOLUTION NO. 68872

BE IT RESOLVED by the Council of the City of San Diego, as follows:

That the Department Heads, not under the City Manager, are hereby authorized, at their discretion, to curtail the service week of City employees within their Departments, to not less than five days, except in cases where such reduction would conflict with some legal requirement. It is the intention that said hours may be arranged, at the discretion of the Department Heads, to be most conducive to the efficiency of the public service.

That said departments must keep within their appropriations, so that the total expenditures of said departments will not exceed existing appropriations.

That the authority herein granted may be rescinded after a reasomable time period, if arrangements are for any reason determined to be not in the best public interest.

RESO, LUTION NO. 68873

in and

RESOLUTION ACCEPTING THE WORK AND SERVICES PERFORMED AND RENDERED BY ASSOCIATED ARCHITECTS UNDER THEIR CONTRACT FOR THE DRAWING OF PLANS AND SPECIFICATIONS AND ARCHITECTURAL SUPERVISION FOR THE SAN DIEGO CITY AND COUNTY ADMINISTRA® TION BUILDING.

WHEREAS, it appears that the work and services to be performed by Associated Architects, under their contract for the preparation of plans, drawings and specifications and architectural supervision for the joint City and County Administration Building on the Civic Center Site, in the City of San Diego, which said contract is dated November 22, 1935, and is on file in the office of the City Clerk of said City as Document No. 295371, have been performed and completed in accordance with the terms and conditions thereof; NOW, THERE-FORE,

BE IT RESOLVED by the Council of the City of San Diego, as follows:

That the plans, drawings and specifications furnished, and the work and architectural services performed and rendered by said Associated Architects in and about the construction of the joint City and County Administration Building on the Civic Center site, in the City of San Diego, be, and the same are hereby approved and accepted by the City of San Diego; provided, however, anything to the contrary in this resolution notwithstanding, that this resolution shall not become effective unless and until a resolution of similar purport is adopted by the Board of Supervisors of the County of San Diego. BE IT FURTHER RESOLVED that any and all moneys withheld from said Associated Architects under the provisions of said contract shall be payable at the time, in the manner, upon the conditions and subject to the provisions set forth in said contract. Approved as to form by: H.B.DANIEL Passed and adopted by the said Council of the said City of San Diego, California, this 7th day of February, 1939, by the following vote, to-wit: YEAS-Councilmen: Crandall, Wansley, Housh, Fish, Stannard and Siebert NAYS-Councilmen: None ABSENT-Mayor Benbough ATTEST: JOHN S. SIEBERT Vice Mayor of the City of San Diego, California J.M.ASHLEY City Clerk of the City of San Diego, California (SEAL) . By CLARK M. FOOTE, JR Deputy. I HEREBY CERTIFY that the above and foregoing resolution was passed by the Council of the said City of San Diego, at the time and by the vote, above stated. J.M.ASHLEY City Clerk of the City of San Diego, California (SEAL) By CLARK M. FOOTE, JR Deputy. RESOLUTION NO. 68874 BE IT RESOLVED by the Council of the City of San Diego, as follows: That a majority of the members of this Council, together with a majority of the members of the Board of Supervisors of the County of San Diego be, and they are hereby authorized to enter into a contract with Associated Architects, a co-partnership consisting of Louis J. Gill, William Templeton Johnson, Richard S. Requa and Sam W. Hamill, for the preparation by said architects of all necessary plans, working drawings and specifications, together with cost estimates, for certain construction work desired by the Board of Supervisors to be done on the ground floor of the joint City and County Administration Building on the Civic Center Site, to the end that the City and County may sponsor a Federal project for said construction work, and make application for additional Federal funds therefor. That the compensation to be paid to said Associated Architects shall be in accordance with their written proposal on file with the Civic Center Building Committee and with the City Clerk, and that such compensation shall be paid out of the balance remaining in the Civic Center Completion Construction Fund. BE IT FURTHER RESOLVED, that this resolution shall be null and void, and of no force and effect, unless and until the Board of Supervisors of the County of San Diego shall pass a resolution identical in substance and effect. Approved as to form by: H.B.DANIEL Passed and adopted by the said Council of the saidCity of San Diego, California, this 7th day of February, 1939, by the following vote, to-wit: YEAS-Councilmen: Crandall, Wansley, Housh, Fish, Stannard and Siebert NAYS-Councilmen: None ABSENT-Mayor Benbough ATTEST: JOHN S. SIEBERT ViceMMayor of the City of San Diego, California J.M.ASHLEY (SEAL) City Glerk of the City of San Diego, California By CLARK M. FOOTE, JR Deputy. I HEREBY CERTIFY that the above and foregoing resolution was passed by the Council of the said City of San Diego, at the time and by the vote, above stated. J.M.ASHLEY (SEAL) City Clerk of the City of San Diego, California By CLARK M. FOOTE, JR Deputy. RESOLUTION NO. 68875 AUTHORIZING PAYMENT OF CERTAIN AMOUNTS OUT OF SMALL CLAIMS PAYMENT FUND IN FULL SETTLEMENT OF RESPECTIVE

CLAIMS OF D.R.SYLVESTER, E. SWIFT TORRANCE AND E.E.OTT.

BE IT RESOLVED by the Council of the City of San Diego, as follows:

That the claim of D.R.Sylvester, 1020 Edgemont Street, filed with the City Auditor of said City January 6, 1939, against the City of San Diego, in the amount of \$6.00, alleged to be due for property damage caused by the wrecking of a tricycle by a City rubbish truck on December 27, 1938; and the claim of E.Swift Torrance, 1650 Torrence Street, filed with the City Auditor of said City January 23, 1939, against The City of San Diego, in the amoun of \$15.75, alleged to be due for property damage to his automobile caused by a City-owned truck backing into claimant's auto as same was parked in front of his residence on January 12, 1939; and the claim of E.E.Ott, 1417 Sutter Street, filed with the City Auditor of said City January 27, 1939, against the City of San Diego, in the amount of \$9.00, alleged to be due for property damage to his automobile caused when the City Police horse, tied to a bench in Balboa Park on January 6, 1939, became frightened and dragged the bench against claimant's automobile, be, and the same are, and each of them is, hereby granted. BE IT FURTHER RESOLVED, that the City Auditor and Comptroller of said City be, and

BE IT FURTHER RESOLVED, that the City Auditor and Comptroller of said City be, and he is hereby authorized and directed to make payments from the Small Claims Payment Fund, in full settlement of the claims hereinabove mentioned, upon the delivery to said City Auditor and Comptroller of a duly executed release, the form of which shall be approved by the City Attorney, as follows:

To D.R.Sylvester, the sum of \$6.00;

To E.Swift Torrence, the sum of \$15.95; and

To E.E.Ott, the sum of \$9.00.

Presented by: G.F.WATERBURY Approved as to form by: J.H.McKINNEY

Passed and adopted by the said Council of the said City of San Diego, California this 7th day of February, 1939, by the following vote, to-wit: YEAS-Councilmen: Crandall, Wansley, Housh, Fish, Stannard and Siebert NAYS-Councilmen: None ABSENT_Mayor Benbough

(SEAL)

ATTEST: JOHN S. SIEBERT Vice Mayor of the City of San Diego, California J.M.ASHLEY City Clerk of the City of San Diego, California By CLARK M. FOOTE, JR

- City Clerk of the City of San Diego, California

By CLARK M. FOOTE, JR

Deputy.

Deputy. I HEREBY CERTIFY that the above and foregoing resolution was passed by the Council of the said City of San Diego, at the time and by the vote, above stated. J.M.ASHLEY

(SEAL)

ł

RESOLUTION NO. 68876

BE IT RESOLVED by the Council of the City of San Diego, as follows: That the claim of Mrs. Frances Foote Riley, 3749 Fourth Avenue, filed on January 25th, 1939, against the City of San Diego, in the amount of \$5.00; alleged to be due on account of personal injuries caused when she fell on the sidewalk on Fourth Avenue; be and said claim is hereby denied.

RESOLUTION NO. 68877

BE IT RESOLVED by the Council of the City of San Diego, as follows: That the San Diego Consolidated Gas and Electric Company is hereby authorized and directed to install six additional lights on Sixth Avenue, between Date Street and Upas Street; the specific locations to be furnished by the City Engineer.

RESOLUTION NO. 68878

BE IT RESOLVED by the Council of the City of San Diego, as follows: That Resolution No. 68784, requesting the City Attorney to prepare an ordinance refunding the sum of Three Dollars to Mrs. N.A.Garner, of 8008 Girard Avenue, La Jolla, be and it is hereby repealed.

In view of the ruling of the City Attorney, contained in Document No. 312047, that such a refund cannot be made, the claim of Mrs. N.A.Garner is hereby denied.

 $R \in \mathbf{B} O L U T I O N NO. 68879$

BE IT RESOLVED by the Council of the City of San Diego, as follows: That the request of the San Diego Chapter of the Medical Bureau to Aid Spanish Democracy, by Mrs. Hermina Hillkowitz, 136 Redwood Street, for permission to put on a Tag Day in San Diego to collect funds, is hereby denied; as recommended by the Social Welfare Director under Document No. 312057.

RESOLUTION NO. 68880

BE IT RESOLVED by the Council of the City of San Diego, as follows: That the Civil Service Commission is hereby requested to fix a salary range for the Superintendent of the Civic Center Building; taking into consideration the fact that the incumbent of such a position would automatically receive the same salary from the County that is paid him by the City.

RESOLUTION.NO. 68881

BE IT RESOLVED by the Council of the City of San Diego, as follows: That the City Attorney is hereby requested to furnish a written opinion as to whether or not the Council can pay any figure within the salary range that may be submitted for the Superintendent of the Civic Center Building.

RESOLUTION NO. 68882

BE IT RESOLVED by the Council of the City of San Diego, as follows: That the matter of the Auctioneer's license of Lewis S. Hart is continued until 10:00 A.M., February 21st, 1939.

City Attorney Dayton L. Ault is hereby authorized to send a notice to the attorney

397

representing Mr. Hart of the time and place of the continued hearing.

I HEREBY CERTIFY that the above and foregoing is a full, true and correct copy of Resolutions Nos. 68830 to 68882 inclusive of the Resolutions of the City of San Diego, California, as passed and adopted by the Council of said City on the 7th day of February, 1939.

J.M.ASHLEY City Clerk of the City of San Diego, California.

By Kelen M. Willig Deputy.

RESOLUTION NO. 68883

BE IT RESOLVED by the Council of the City of San Diego, as follows:

WHEREAS, Mr. Thomas F. Hurley, member of the San Diego County Board of Supervisors, departed this life on the 13th day of February, 1939; and

WHEREAS, Mr. Hurley's long public services have been of the highest value to the promotion of the welfare of San Diego County and its citizens; and

WHEREAS, his personality and character have endeared him to all who knew him; and WHEREAS, his demise is not only an irreparable loss to his friends and loved ones but to the citizens of San Diego County; Now, Therefore,

BE IT RESOLVED that the Mayor and City Council of the City of San Diego hereby extend their deep sympathy and condolence to the family of Supervisor Hurley, and further extend to the San Diego County Board of Supervisors their sympathy for the loss of a lovable colleague and for the loss of his distinguished public services on that body; and

BE IT FURTHER RESOLVED that the City Clerk is hereby directed to incorporate in full in the minutes of the Council this resolution and to send a copy to the family.

RESOLUTION NO. 68884

TALMADGE PARK LIGHTING DISTRICT NO. 2.

BE IT RESOLVED by the Council of the City of San Diego, as follows:

That the proposed assessment of the total amount of the costs and expenses of the work or improvement of furnishing electric current for the lighting of HART DRIVE, for its entire length; ARGOS DRIVE, for its entire hength; ALDER PLACE, for its entire length; and JEEFERSON STREET, between the westerly line of Talmadge Park Unit No. 2 and its termination in Alder Place, in the City of San Diego, California, made and filed with the Clerk of said Council by the City Engineer of said City of San Diego, and which said proposed assessment is contained in the document entitled, "Engineer's Report and Assessment for Talmadge Park Lighting District No. 2," filed in the office of said City Clerk January 13, 1939, be, and the same is hereby confirmed.

BE IT FURTHER RESOLVED, that the report of said City Engineer, heretofore made and filed with the Clerk of said Council, being contained in said document hereinabove referred to, be, and the same is hereby adopted as a whole.

> R E S O L U T I O N NO. 68885 TALMADGE PARK LIGHTING DISTRICT NO. 1.

BE IT RESOLVED by the Council of the City of San Diego, as follows:

That the proposed assessment of the total amount of the costs and expenses of the work or improvement of furnishing electric current for the lighting of VAN DYKE AVENUE, between the southerly and northerly boundary lines of Talmadge Park; TALMADGE DRIVE, for its entire length; VAN DYKE PLACE, for its entire length; and ADAMS AVENUE, between the westerly line of Talmadge Park and the southerly prolongation of the easterly line of Lot 184, Tal= madge Park, in the City of San Diego, California, made and filed with the Clerk of said Council by the City Engineer of said City of San Diego, and which said proposed assessment is contained in the contained-in-the-document entitled, "Engineer's Report and Assessment for Talmadge Park Lighting District No. 1," filed in the office of said City Clerk January 12, 1939, be, and the same is hereby confirmed. BE IT FURTHER RESOLVED that the report of said City Engineer benetations made

BE IT FURTHER RESOLVED that the report of said City Engineer, heretofore made and filed with the Clerk of said Council, being contained in said document hereinabove referred to, be, and the same is hereby adopted as a whole.

RESOLUTION NO. 68886

BE IT RESOLVED by the Council of the City of San Diego, as follows:

That the deed of Carl A. Nelson and May Hannah Nelson, executed in favor of the City of San Diego, bearing date February 2, 1939, conveying to said City an easement and right of way for sewer purposes through, along and across Lots 1 and 2, in Block 14 of Ocean Beach Park, according to Map thereof No. 1167, filed in the office of the County Recorder of San Diego County, California, February 10, 1909, be, and the same is hereby accepted on the conditions therein expressed;

And the City Clerk of said City is hereby authorized and directed to file the said deed of record in the office of the County Recorder of San Diego County, California, together with a certified copy of this resolution.

RESOLUTION NO. 68887

BE IT RESOLVED by the Council of the City of San Diego, as follows:

That the deed of Vincent Olmedo Ponce and Mary Ponce, executed in favor of the City of San Diego, bearing date January 18, 1939, conveying to said City an easement and right of way for drainage purposes through, along and across portions of Lots 9 and 10, in Block 24 of Breed & Chase's Subdivision of the Southwest Quarter of Pueblo Lot 1149 in the City of San Diego, County of San Diego, State of California, according to Map thereof filed for record August 11, 1871, in Book 14 of Deeds at page 641, Records of said San Diego County, be, and the same is hereby accepted on the conditions therein expressed;

And the City Clerk of said City is hereby authorized and directed to file the said deed of record in the office of the County Recorder of San Diego County, California, together with a certified copy of this resolution.

RESOLUTION NO. 68888

BE IT RESOLVED by the Council of the City of San Diego, as follows: That the bid of the Hercules Oil Company of San Diego to furnish The City of San Diego with its requirements of gasoline for a period of five months beginning February 15, 1939, with option of extension for a further period of twelve months from July 15, 1939, for the price of \$0.142 per gallon for Ethyl; \$0.122 per gallon for Second Structure; and \$0.117 per gallon for Third Structure be, and the same is hereby accepted; and the contract for fur nishing same is hereby awarded to said Hercules Oil Company of San Diego. BE IT FURTHER RESOLVED that the City Manager of the City of San Diego is hereby

authorized and instructed to enter into and execute on behalf of The City of San Diego, a contract with said Hercules Oil Company of San Diego, for furnishing of said gasoline, pursuant to the plans and specifications therefor on file in the office of the City Clerk. APPROVED AS TO FORM: H.B.DANIEL

APPROVED FEB 10 1939 R.W.FLACK City Manager

CERTIFICATE OF CITY AUDITOR AND COMPTROLLER. I HEREBY CERTIFY that the indebtedness and obligation to be incurred by the contract or agreement authorized by the hereto attached resolution, can be incurred without the violation of any of the provisions of the Charter of the City of San Diego; and I do hereby further certify, in conformity with the requirements of Section 80 of the Charter of the City of San Diego, that sufficient moneys to meet the obligations of said contract are actually in the Treasury, or are anticipated to come into the Treasury, to the credit of the appropriation from which the same are to be drawn, and that the said moneys now actually in the Treasury, together with the moneys anticipated to come into the Treasury, to the credit of said appropriation, are otherwise unencumbered.

Dated February 14, 1939.

G.F.WATERBURY

Auditor and Comptroller of the City of San Diego, California Gasoline @ .122 per gal. Est. max. gallonage 50,000 per month - \$30,500. To be paid out of Acct. 311 ln Shops, Harbor, Water, Fire and Police Depts.

RESOLUTION NO. 68889

BE IT RESOLVED by the Council of the City of San Diego, as follows:

That the Diagram of the property affected or benefited by the work of improvement to be done on Guy Street, between the northwesterly line of Pringle Street and the northwesterly line of Mission Hills Boulevard, in said City of San Diego, as described in Resolution of Intention No. 68392, and to be assessed to pay the expenses thereof, which said diagram has been made by the City Engineer of the City of San Diego, California, pursuant to directions

from this Council, and which said diagram is dated February 10th, 1939, be, and the same is hereby approved.

And the Clerk of said City is directed at the same time of this approval, to certify the fact and date thereof, and to immediately deliver said diagram so certified to the City Engineer of said City.

RESOLUTION OF INTENTION NO. 68890 HAINES STREET

BE IT RESOLVED by the Council of the City of San Diego, that the public interest and convenience of said City require the closing up of a portion of the street hereinafter mentioned; and

BE IT FURTHER RESOLVED that it is the intention of said Council to order the clos ing of HAINES STREET, in the City of San Diego, California, between the southerly line of Diamond Street and the northerly line of Emerald Street.

That it is not deemed necessary that any land be taken therefor.

That the exterior boundaries of the district of lands in said City to be affected by said work and improvement, and to be assessed to pay the damages, costs and expenses thereof, are described as follows:

Beginning at a point on the southerly line of Diamond Street distant 50 feet easterly from the easterly line of Haines Street; thence southerly parallel to the east line of Haines Street to the northerly line of Emerald Street; thence westerly along the north line of Emerald Street to a point distant 50 feet westerly from the west line of Haines Street; thence northerly, parallel to the west line of Haines Street to the southerly line of Diamond Street; thence easterly along the southerly line of Diamond Street to the point of beginning; excepting therefrom all public streets, roads, alleys, avenues and highways.

That THE SAN DIEGO SUN, a daily newspaper published and circulated, and of general circulation, in the said Gity of San Diego, be, and it is hereby designated as the newspape in which the Directior of Public Works of said City shall cause to be published, in the manner and form required by law, notice of the passage of this Resolution of Intention, and the said Director of Public Works is hereby directed to cause notices of the passage of . this resolution to be posted in the manner and form required by law, and to cause a notice similar in substance to be published in said newspaper for a period of ten days in the manner required by law.

Passed and adopted by the said Council of the said City of San Diego, California, this 14th day of February, 1939, by the following vote, to-wit: YEAS-Councilmen: Crandall, Wansley, Housh, Fish, Stannard, Siebert and Mayor Benbough NAYS-Councilmen: None ABSENT-Councilmen: None

ATTEST: P.J.BENBOUGH

Mayor of the City of San Diego, California J.M.ASHLEY City Clerk of the City of San Diego, California

(SEAL)

By CLARK M. FOOTE, JR Deputy.

I HEREBY CERTIFY that the above and foregoing resolution was passed by the Council of the said City of San Diego, at the time and by the vote, above stated. J.M.ASHLEY

(SEAL)

City Clerk of the City of San Diego, California By CLARK M. FOOTE, JR

Deputy

RESOLUTION OF INTENTION NO. 68891

ROSECRANS STREET, CANON STREET, ADDISON STREET, BYRON STREET, CARLETON STREET, DICKENS STREET, EMERSON STREET, FENELON STREET, GARRISON STREET, HUGO STREET, INGELOW STREET, JARVIS STREET, KEATS STREET, LOWELL STREET, Mo MACAULAY STREET, OLIPHANT STREET, QUIMBY STREET, RUSSELL STREET, STERNE STREET, WHITTIER STREET AND YONGE STREET.

RESOLVED that it is the intention of the Council of the City of San Diego, California, to change the grade of the following named streets in said City, as follows, to-wit 1. ROSECRANS STREET, BETWEEN the southwesterly line of Canon Street and the south westerly line of Lytton Street. 2. CANON STREET, between the southwesterly prolongation of the northwesterly line of Locust Street and the southeasterly hine of Scott Street.

3. ADDISON STREET, between the northwesterly line of Locust Street and a line parallel to and distant 25.00 feet southeasterly from the southeasterly line of Shafter Street.

4. BYRON STREET, between the northwesterly line of Locust Street and the northwesterly line of Shafter Street.

5. CARLETON STREET, between a line parallel to and distant 25.00 feet northwesterly from the northwesterly line of Locust Street and a line parallel to and distant 25.00 feet southeasterly from the southeasterly line of Scott Street.

6. DICKENS STREET, between a line parallel to and distant 120.00 feet northwester ly from the northwesterly line of Rosecrans Street and a line parallel to and distant 27.00 feet southeasterly from the southeasterly line of Rosecrans Street.

7. EMERSON STREET, between the southeasterly line of Locust Street and the southeasterly line of Scott Street.

8. FENELON STREET, between a line parallel to and distant 70.00 feet northwesterly from the northwesterly line of Rosecrans Street and the northwesterly line of Scott Street.

9. GARRISON STREET, between a line parallel to and distant 80.00 feet northwesterly from the northwesterly line of Rosecrans Street and the southeasterly line of Rosecrans Street.

10. HUGO STREET, between a line parallel to and distant 275.00 feet northwesterly from the northwesterly line of Rosecrans Street and the southeasterly line of Rosecrans Street.

11. INGELOW STREET, between a line parallel to and distant 275.00 feet northwesterly from the northwesterly line of Rosecrans Street and the southeasterly line of Rosecrans Street.

12. JARVIS STREET, between a line parallel to and distant 27.00 feet northwesterly from the northwesterly line of Rosecrans Street and the southeasterly line of Rosecrans Street.

13. KEATS STREET, between a line parallel to and distant 275.00 feet northwesterly from the northwesterly line of Rosecrans Street and a line parallel to and distant 275.00 feet southeasterly from the southeasterly line of Rosecrans Street.

400

14. LOWELL STREET, between a line parallel to and distant 50.00 feet northwesterly from the northwesterly line of Rosecrans Street and a line parallel to and distant 275.00 feet southeasterly from the northeasterly prolongation of the southeasterly line of Rosecrans Street.

15. MACAULAY STREET, between the southeasterly line of Locust Street and the northwesterly line of Rosecrans Street.

16. OLIPHANT STREET, between the northwesterly line of Rosecrans Street and a line parallel to and distant 275.00 feet northwesterly from the northwesterly line of Rosecrans Street.

17. QUIMBY STREET, between the northwesterly line of Rosecrans Street and a line parallel to and distant 25.00 feet northwesterly from the northwesterly line of Rosecrans Street.

18. RUSSELL STREET, between the northwesterly line of Rosecrans Street and a line parallel to and distant 25.00 feet northwesterly from the northwesterly line of Rosecrans Street.

19. STERNE STREET, between the northwesterly line of Rosecrans Street and a line parallel to and distant 25.00 feet northwesterly from the northwesterly line of Rosecrans Street.

20. WHITTIER STREET, between the northwesterly line of Rosecrans Street and a line parallel to and distant 150.00 feet northwesterly from the northwesterly line of Rosecrans Street.

21. YONGE STREET, between the northwesterly line of Rosecrans Street and a line parallel to and distant 190.00 feet northwesterly from the northwesterly line of Rosecrans Street.

1. ROSECRANS STREET

At the intersection of the southeasterly line of Rosecrans Street with the southwesterly line of Canon Street, the grade elevation to remain at 19.50 feet; at the intersection of the northwesterly line of Rosecrans Street with the southwesterly line of Canon Street, the grade elevation to remain at 21.50 feet; at the intersection of the northwesterly line of Rosecrans Street with the northeasterly line of Canon Street, the grade elevation to remain at 20.50 feet; at a point on the northwesterly line of Rosecrans Street distant 20.00 feet northeasterly from the intersection of the northwesterly line of Rosecrans Street with the northeasterly line of Canon Street, change the grade elevation from 20.36 feet to 20.32 feet; at a point on the northwesterly line of Rosecrans Street distant 96.28 feet northeasterly from the last named point, change the grade elevation from 19.68 feet to 19.72 feet; at a point on the northwesterly line of Rosecrans Street distant 12.50 feet northeasterly from the last named point, change the grade elevation from 19.68 feet to 19.72 feet; at a point on the northwesterly line of Rosecrans Street distant 12.50 feet

At the intersection of the southeasterly line of Rosecrans Street with the northeasterly line of Canon Street, change the grade elevation from 19.00 feet to 19.38 feet; at a point on the southeasterly line of Rosecrans Street distant 20.00 feet northeasterly from the intersection of the southeasterly line of Rosecrans Street with the northeasterly line of Canon Street, change the grade elevation from 18.93 feet to 19.69 feet; at a point on the southeasterly line of Rosecrans Street distant 95.74 feet northeasterly from the last named point, change the grade elevation from 18.59 feet to 19.50 feet; at a point on the southeasterly line of Rosecrans Street distant 12.50 feet northeasterly from the last named point, change the grade elevation from 18.54 feet to 19.48 feet.

At the intersection of the southeasterly line of Rosecrans Street with the southwesterly line of Addison Street, change the grade elevation from 18.50 feet to 19.31 feet; at the intersection of the northwesterly line of Rosecrans Street with the southwesterly line of Addison Street, change the grade elevation from 19.50 feet to 19.92 feet.

At the intersection of the northwesterly line of Rosecrans Street with the northeasterly line of Addison Street, change the grade elevation from 19.50 feet to 19.68 feet; at a point on the northwesterly line of Rosecrans Street distant 12.50 feet northeasterly from the intersection of the northwesterly line of Rosecrans Street with the northeasterly line of Addison Street, change the grade elevation from 19.44 feet to 19.56 feet; at a point on the northwesterly line of Rosecrans Street distant 12.50 feet northeasterly from the last named point, change the grade elevation from 19.38 feet to 19.49 feet; at a point on the northwesterly line of Rosecrans Street distant 150.00 feet northeasterly from the last named point, change the grade elevation from 18.62 feet to 18.74 feet; at a point on the northwest erly line of Rosecrans Street distant 12.50 feet northeasterly from the last named point, change the grade elevation from 18.62 feet to 18.74 feet; at a point on the northwest erly line of Rosecrans Street distant 12.50 feet northeasterly from the last named point, change the grade elevation from 18.62 feet to 18.74 feet; at a point on the northwest erly line of Rosecrans Street distant 12.50 feet northeasterly from the last named point, change the grade elevation from 18.56 feet to 18.67 feet.

easterly line of Addison Street, change the grade elevation from 18.50 feet to 18181 feet; at a point on the southeasterly line of Rosecrans Street distant 12.50 feet northeasterly from the intersection of the southeasterly line of Rosecrans Street with the northeasterly line of Addison Street, change the grade elevation from 18.44 feet to 18.82 feet; at a point on the southeasterly line of Rosecrans Street distant 12.50 feet northeasterly from the last named point, change the grade elevation from 18.38 feet to 18.80 feet; at a point on the southeasterly line of Rosecrans Street distant 150.00 feet northeasterly from the last named point, change the grade elevation from 17.62 feet to 18.20 feet; at a point on the southeast erly fine of Rosecrans Street distant 12.50 feet northeasterly from the last named point, change the grade elevation from 17.56 feet to 18.15 feet. At the intersection of the southeasterly line of Rosecrans Street with the southwesterly line of Byron Street, change the grade elevation from 17.50 feet to 17.99 feet; at the intersection of the northwesterly line of Rosecrans Street with the southwesterly line of Byron Street, change the grade elevation from 18.50 feet to 18.67 feet. At the intersection of the northwesterly line of Rosecrans Street with the northeasterly line of Byron Street, change the grade elevation from 17.50 feet to 17.80 feet; at a point on the northwesterly line of Rosecrans Street distant 12.50 feet northeasterly from the intersection of the northwesterly line of Rosecrans Street with the northeasterly line of Byron Street, change the grade elevation from 17.31 feet to 17.50 feet; at a point on the northwesterly line of Rosecrans Street distant 12.50 feet northeasterly from the last named point, change the grade elevation from 17.12 feet to 17.23 feet; at a point on the northwesterly line of Rosecrans Street distant 150.00 feet northeasterly from the last named point, change the grade elevation from 14.88 feet to 14.99 feet; at a point on the northwesterly line of Rosecrans Street distant 12.50 feet northeasterly from the last named point, change the grade elevation from 14.69 feet to 14.80 feet. At the intersection of the southeasterly line of Rosecrans Street with the northeasterly line of Bryon Street, change the grade elevation from 16.50 feet to 16.84 feet; at a point on the southeasterly line of Rosecrans Street distant 12.50 feet northeasterly from the intersection of the southeasterly line of Rosecrans Street with the northeasterly line of Byron Street, change the grade elevation from 16.31 feet to 15.74 feet; at a point on the southeasterly line of Rosecrans Street distant 12.50 feet northeasterly from the last named point, change the grade elevation from 16.12 feet to 16.57 feet; at a point on the southeasterly line of Rosecrans Street distant 150.00 feet northeasterly from the last named point, change the grade elevation from 13.88 feet to 14.32 feet; at a point on the southeasterly line of Rosecrans Street distant 12.50 feet northeasterly from the last named point, change the grade elevation from 13.69 feet to 14.10 feet.

At the intersection of the southeasterly line of Rosecrans Street with the southwesterly line of Carleton Street, change the grade elevation from 13.50 feet to 13.80 feet; at the intersection of the northwesterly line of Rosecrans Street with the southwesterly line of Carleton Street, change the grade elevation from 14.50 feet to 14.72 feet.

At the intersection of the northwesterly line of Rosecrans Street with the northeasterly line of Carleton Street, change the grade elevation from 13.50 feet to 13.35 feet; at a point on the northwesterly line of Rosecrans Street distant 12.50 feet northeasterly from the intersection of the northwesterly line of Rosecrans Street with the northeasterly line of Rosecrans Street with the northeasterly line of Carleton Street, change the grade elevation from 13.28 feet to 13.25 feet; at a point on the northwesterly line of Rosecrans Street distant 12.50 feet northeasterly from the last named point, change the grade elevation from 13.06 feet to 13.20 feet; at a point on the northwesterly line of Rosecrans Street distant 150.00 feet northeasterly from the last named point, change the grade elevation from 13.06 feet to 13.20 feet; at a point on the northwesterly line of Rosecrans Street distant 150.00 feet northeasterly from the last named point, change the grade elevation from 10.44 feet to 11.09 feet; at a point on the northwesterly line of Rosecrans Street distant 12.50 feet northeasterly from the last named point, change the grade elevation from 10.22 feet to 10.95 feet.

At the intersection of the southeasterly line of Rosecrans Street with the northeasterly line of Carleton Street, change the grade elevation from 12.50 feet to 12.60 feet; at a point on the southeasterly line of Rosecrans Street distant 12.50 feet northeasterly from the intersection of the southeasterly line of Rosecrans Street with the northeasterly line of Carleton Street, change the grade elevation from 12.28 feet to 12.60 feet; at a point on the southeasterly line of Rosecrans Street distant 12.50 feet northeasterly from the last named point, change the grade elevation from 12.06 feet to 12.47 feet; at a point on the southeasterly line of Rosecrans Street distant 150.00 feet northeasterly from the last named point, change the grade elevation from 9.44 feet to 10.12 feet; at a point on the southeasterly line of Rosecrans Street distant 12.50 feet northeasterly from the last named point, change the grade elevation from 9.44 feet to 10.12 feet; at a point on the southeasterly line of Rosecrans Street distant 12.50 feet northeasterly from the last named point, change the grade elevation from 9.44 feet to 10.12 feet; at a point on the southeasterly line of Rosecrans Street distant 12.50 feet northeasterly from the last named point, change the grade elevation from 9.89 feet.

At the intersection of the southeasterly line of Rosecrans Street with the southwesterly line of Dickens Street, change the grade elevation from 9.00 feet to 9.57 feet; at the intersection of the northwesterly line of Rosecrans Street with the southwesterly line of Dickens Street, change the grade elevation from 10.00 feet to 10.75 feet.

At the intersection of the northwesterly line of Rosecrans Street with the northeasterly line of Dickens Street, change the grade elevation from 8.50 feet to 9.72 feet; at a point on the northwesterly line of Rosecrans Street distant 12.50 feet northeasterly from the intersection of the northwesterlŷ line of Rosecrans Street with the northeasterly line of Dickens Street, change the grade elevation from 8.31 feet to 9.57 feet; at a point on the northwesterly line of Rosecrans Street distant 12.50 feet northeasterly from the last named point, change the grade elevation from 8.12 feet to 9.41 feet; at a point on the northwesterly line of Rosecrans Street distant 150.00 feet northeasterly from the last named point, change the grade elevation from 5.88 feet to 7.33 feet; at a point on the northwesterly line of Rosecrans Street distant 12.50 feet northeasterly from the last named point, change the grade elevation from 5.88 feet to 7.33 feet; at a point on the northwesterly line of Rosecrans Street distant 12.50 feet northeasterly from the last named point, change the grade elevation from 5.88 feet to 7.33 feet; at a point on the northwesterly line of Rosecrans Street distant 12.50 feet northeasterly from the last named point, change the grade elevation from 5.69 feet to 7.15 feet.

At the intersection of the southeasterly line of Rosecrans Street with the northeasterly line of Dickens Street, change the grade elevation from 7.50 feet to 8.47 feet; at a point on the southeasterly line of Rosecrans Street distant 12.50 feet northeasterly from the intersection of the southeasterly line of Rosecrans Street with the northeasterly line of Dickens Street, change the grade elevation from 7.31 feet to 8.44 feet; at a point on the southeasterly line of Rosecrans Street distant 12.50 feet northeasterly from the last named point, change the grade elevation from 7.12 feet to 8.33 feet; at a point on the southeasterly line of Rosecrans Street distant 150.00 feet northeasterly from the last named point, change the grade elevation from 4.88 feet to 6.23 feet; at a point on the southeasterly line of Rosecrans Street distant 12.50 feet northeasterly from the last named point, change the grade elevation from 4.69 feet to 6.06 feet.

At the intersection of the southeasterly line of Rosecrans Street with the southwesterly line of Emerson Street, change the grade elevation from 4.50 feet to 5.80 feet; at the intersection of the northwesterly line of Rosecrans Street with the southwesterly line of Emerson Street, change the grade elevation from 5.50 feet to 6.97 feet.

At the intersection of the northwesterly line of Rosecrans Street with the northeasterly line of Emerson Street, change the grade elevation from 4.00 feet to 5.75 feet; at a point on the northwesterly line of Rosecrans Street distant 12.50 feet northeasterly from the intersection of the northwesterly line of Rosecrans Street with the northeasterly line of Emerson Street, change the grade elevation from 3.88 feet to 5.70 feet; at a point on the northwesterly line of Rosecrans Street distant 12.50 feet northeasterly from the last named point, change the grade elevation from 3.75 feet to 5.65 feet; at a point on the northwesterly line of Rosecrans Street distant 150.00 feet northeasterly from the last named point, change the grade elevation from 2.25 feet to 3.85 feet; at a point on the northwesterly line of Rosecrans Street distant 150.00 feet northeasterly from the last named point, change the grade elevation from 2.25 feet to 3.85 feet; at a point on the northwesterly line of Rosecrans Street distant 12.50 feet northeasterly from the last named point, change the grade elevation from 2.25 feet to 3.85 feet; at a point on the northwesterly line of Rosecrans Street distant 12.50 feet northeasterly from the last named point, change the grade elevation from 2.12 feet to 3.74 feet.

At the intersection of the southeasterly line of Rosecrans Street with the northeasterly line of Emerson Street, change the grade elevation from 3.00 feet to 4.66 feet; at a point on the southeasterly line of Rosecrans Street distant 12.50 feet northeasterly line of Emerson Street, change the grade elevation from 2.88 feet to 4.65 feet; at a point on the southeasterly line of Rosecrans Street distant 12.50 feet northeasterly from the last named point, change the grade elevation from 2.75 feet to 4.55 feet; at a point on the southeasterly line of Rosecrans Street distant 12.50 feet northeasterly from the last named point, change the grade elevation from 1.25 feet to 3.05 feet; at a point on the southeasterly line of Rosecrans Street distant 12.50 feet northeasterly from the last named point, change the grade elevation from 1.12 feet to 2.92 feet. At the intersection of the southeasterly line of Rosecrans with the southwesterly line of Fenelon Street, change the grade elevation from 1.00 feet to 2.80 feet; at the intersection of the northwesterly line of Rosecrans Street with the northeasterly line of Fenelon Street, change the grade elevation from 2.00 feet. At the intersection of the northwesterly line of Rosecrans Street with the northeasterly line of Fenelon Street, change the grade elevation from 2.00 feet to 3.05 feet; at a point on the northwesterly line of Rosecrans Street with the northeasterly line of Fenelon Street, change the grade elevation from 2.00 feet to 3.05 feet; at a point on the northwesterly line of Rosecrans Street with the northeasterly line of Fenelon Street, change the grade elevation from 1.95 feet to 3.04 feet; at a point on the northwesterly line of Rosecrans Street distant 12.50 feet northeasterly line of Rosecrans Street distant 12.50 feet northeasterly from the last named point, change the grade elevation from 1.88 feet to 3.04 feet; at a point on the northwesterly line of Rosecrans Street distant 12.50 feet northeasterly from the last named point, change the grade elev

At the intersection of the southeasterly line of Rosecrans Street with the northeasterly line of Fenelon Street, change the grade elevation from 0.50 feet to 2.93 feet; at a point on the southeasterly line of Rosecrans Street distant 12.50 feet northeasterly from the intersection of the southeasterly line of Rosecrans Street with the northeasterly line of Fenelon Street, change the grade elevation from 0.47 feet to 2.93 feet; at a point on the 402

southeasterly line of Rosecrans Street distant 12.50 feet northeasterly from the last named point, change the grade elevation from 0.44 feet to 2.91 feet; at a point on the southeasterly line of Rosecrans Street distant 150.00 feet northeasterly from the last named point, change the grade elevation from 0.06 feet to 2.73 feet; at a point on the southeasterly line of Rosecrans Street distant 12.50 feet northeasterly from the last named point, change the grade elevation from 0.03 feet to 2.69 feet.

At the intersection of the southeasterly line of Rosecrans Street with the southwesterly line of Garrison Street, change the grade elevation from 0.00 feet to 2.64 feet; at the intersection of the northwesterly line of Rosecrans Street with the southwesterly line of Garrison Street, change the grade elevation from 1.00 feet to 2.70 feet.

At the intersection of the northwesterly line of Rosecrans Street with the northeasterly line of Garrison Street, change the grade elevation from 1.00 feet to 2.97 feet; at a point on the northwesterly line of Rosecrans Street distant 12.50 feet northeasterly from the intersection of the northwesterly line of Rosecrans Street with the northeasterly line of Garrison Street, change the grade elevation from 1.03 feet to 3.01 feet; at a point on the northwesterly line of Rosecrans Street distant 12.50 feet northeasterly from the last named point, change the grade elevation from 1.06 feet to 3.04 feet; at a point on the northwesterly line of Rosecrans Street distant 150.00 feet northeasterly from the last named point, change the grade elevation from 1.44 feet to 3.29 feet; at a point on the northwesterly line of Rosecrans Street distant 12.50 feet northeasterly from the last named point, change the grade elevation from 1.44 feet.

At the intersection of the southeasterly line of Rosecrans Street with the northeasterly line of Garrison Street, change the grade elevation from 0.00 feet to 2.89 feet; at a point on the southeasterly line of Rosecrans Street distant 12.50 feet northeasterly from the intersection of the southeasterly line of Rosecrans Street with the northeasterly line of Garrison Street, change the grade elevation from 0.03 feet to 2.97 feet; at a point on the southeasterly line of Rosecrans Street distant 12.50 feet northeasterly from the last named point, change the grade elevation from 0.06 feet to 3.04 feet; at a point on the south easterly line of Rosecrans Street distant 150.00 feet northeasterly from the last named point, change the grade elevation from 0.44 feet to 3.29 feet; at a point on the south easterly line of Rosecrans Street distant 150 feet northeasterly from the last named point, change the grade elevation from 0.44 feet to 3.29 feet; at a point on the southeasterly line of Rosecrans Street distant 12.50 feet northeasterly from the last named point, grade elevation from 0.47 feet to 3.25 feet.

At the intersection of the southeasterly line of Rosecrans Street with the southwesterly line of Hugo Street, change the grade elevation from 0.50 feet to 3.18 feet; at the intersection of the northwesterly line of Rosecrans Street with the southwesterly line of Hugo Street, change the grade elevation from 1.50 feet to 3.33 feet.

At the intersection of the northwesterly line of Rosecrans Street with the northeasterly line of Hugo Street, change the grade elevation from 1.50 feet to 3.46 feet; at a point on the northwesterly line of Rosecrans Street distant 12.50 feet northeasterly from the intersection of the northwesterly line of Rosecrans Street with the northeasterly line of Hugo Street, change the grade elevation from 1.53 feet to 3.48 feet; at a point on the northwesterly line of Rosecrans Street distant 12.50 feet northeasterly from the last named point, change the grade elevation from 1.56 feet to 3.50 feet; at a point on the northwesterly line of Rosecrans Street distant 14.52 feet northeasterly from the last named point, change the grade elevation from 1.85 feet to 3.68 feet; at a point on the northwesterly line of Rosecrans Street distant 25.00 feet northeasterly from the last named point, change the grade elevation from 1.91 feet to 3.74 feet; at a point on the northwesterly line of Rosecrans Street distant 10.48 feet northeasterly from the last named point, change the grade elevation from 1.94 feet to 3.77 feet; at a point on the northwesterly line of Rosecrans Street distant 10.49 feet; at a point on the northwesterly line of Rosecrans street distant 10.49 feet; at a point on the northwesterly line of Rosecrans street distant 10.49 feet; at a point on the northwesterly line of Rosecrans from 1.94 feet to 3.77 feet; at a point on the northwesterly line of Rosecrans street distant 0.49 feet; at a point on the northwesterly line of Rosecrans street distant 10.49 feet; at a point on the northwesterly line of Rosecrans street distant 10.49 feet; at a point on the northwesterly line of Rosecrans street distant 10.49 feet; at a point on the northwesterly line of Rosecrans street distant 12.50 feet northeasterly from the last named point, change the grade elevation from 1.97 feet to 3.80 feet.

At the intersection of the southeasterly line of Rosecrans Street with the northeasterly line of Hugo Street, change the grade elevation from 0.50 feet to 3.32 feet; at a point on the southeasterly line of Rosecrans Street distant 12.50 feet northeasterly from the intersection of the southeasterly line of Rosecrans Street with the northeasterly line of Hugo Street, change the grade elevation from 0.53 feet to 3.42 feet; at a point on the south easterly line of Rosecrans Street distant 12.50 feet northeasterly from the last named point, change the grade elevation from 0.56 feet to 3.50 feet; at a point on the southeasterly line of Rosecrans Street distant 14.52 feet northeasterly from the last named point, change the grade elevation from 0.85 feet to 3.69 feet; at a point on the southeasterly line of Rosecrans Street distant 25.00 feet northeasterly from the last named point, change the grade elevation from 0.85 feet; at a point on the southeasterly line of Rosecrans Street distant 25.00 feet northeasterly from the last named point, change the grade elevation from 0.91 feet to 3.74 feet; at a point on the southeasterly line of Rosecrans Street distant 10.48 feet northeasterly from the last named point, change the grade elevation from 0.94 feet to 3.77 feet; at a point on the southeasterly line of Rosecrans Street distant 12.50 feet northeasterly from the last named point, change the grade elevation from 0.97 feet to 3.77 feet.

At the intersection of the southeasterly line of Rosecrans Street with the southwesterly line of Ingelow Street, change the grade elevation from 1.00 feet to 3.72 feet; at the intersection of the northwesterly line of Rosecrans Street with the southwesterly line of Ingelow Street, change the grade elevation from 2.00 feet to 3.84 feet. At the intersection of the northwesterly line of Rosecrans Street with the northeasterly line of Ingelow Street, change the grade elevation from 2.50 feet to 4.08 feet; at a point on the northwesterly line of Rosecrans Street distant 12.50 feet northeasterly from the intersection of the northwesterly line of Rosecrans Street with the northeasterly line of Ingelow Street, change the grade elevation from 2.62 feet to 4.18 feet; at a point on the northwesterly line of Rosecrans Street distant 12.50 feet northeasterly from the last named point, change the grade elevation from 2.75 feet to 4.27 feet; at a point on the northwester line of Rosecrans Street distant 19.52 feet northeasterly from the last named point, change the grade elevation from 2.94 feet to 4.38 feet; at a point on the northwesterly line of Rosecrans Street distant 25.00 feet northeasterly from the last named point, change the grade elevation from 3.20 feet to 4.54 feet; at a point on the northwesterly line of Rosecrans Street distant 105.48 feet northeasterly from the last named point, change the grade elevation from 4.25 feet to 5.26 feet; at a point on the northwesterly line of Rosecrans Street distant 12.50 feet northeasterly from the last named point, change the grade elevation from 4.38 feet to 5.27 feet. At the intersection of the southeasterly line of Rosecrans Street with the northeasterly line of Ingelow Street, change the grade elevation from 1.50 feet to 4.01 feet; at a point on the southeasterly line of Rosecrans Street distant 12.50 feet northeasterly from the intersection of the southeasterly line of Rosecrans Street with the northeasterly line of Ingelow Street, change the grade elevation from 1.59 feet to 4.18 feet; at a point on the southeasterly line of Rosecrans Street distant 12.50 feet northeasterly from the last named point, change the grade elevation from 1.69 feet to 4.27 feet; at a point on the southeasterly line of Rosecrans Street distant 19.52 feet northeasterly from the last named point, change the grade elevation from 1.83 feet to 4.38 feet; at a point on the southeasterly line of Rosecrans Street distant 25.00 feet northeasterly from the last named point, change the grade elevation from 2.02 feet to 4.54 feet; at a point on the southeasterly line of Rosecrans Street distant 105.48 feet northeasterly from the last named point, change the grade elevation from 2.81 feet to 5.26 feet; at a point on the southeasterly line of Rosecrans Street distant

At the intersection of the southeasterly line of Rosecrans Street with the southwesterly line of Jarvis Street, change the grade elevation from 3.00 feet to 5.23 feet; at the intersection of the northwesterly line of Rosecrans Street with the southwesterly line of Jarvis Street, change the grade elevation from 4.50 feet to 5.16 feet.

At the intersection of the northwesterly line of Rosecrans Street with the northeasterly line of Jarvis Street, change the grade elevation from 5.00 feet to 5.69 feet; at a point on the northwesterly line of Rosecrans Street distant 12.50 feet northeasterly from the intersection of the northwesterly line of Rosecrans Street with the northeasterly line of Jarvis Street, change the grade elevation from 5.09 feet to 5.92 feet; at a point on the northwesterly line of Rosecrans Street distant 12.50 feet northeasterly from the last named point, change the grade elevation from 5.19 feet to 6.07 feet; at a point on the northwesterly line of Rosecrans Street distant 150.00 feet northeasterly from the last named point, change the grade elevation from 6.31 feet to 7.09 feet; at a point on the northwesterly line of Rosecrans Street distant 12.50 feet northeasterly from the last named point, change the grade elevation from 6.31 feet to 7.09 feet; at a point on the northwesterly line of Rosecrans Street distant 12.50 feet northeasterly from the last named point, change the grade elevation from 6.41 feet to 7.13 feet.

At the intersection of the southeasterly line of Rosecrans Street with the northeasterly line of Jarvis Street, change the grade elevation from 4.00 feet to 5.73 feet; at a point on the southeasterly line of Rosecrans Street distant 12.50 feet northeasterly from the intersection of the southeasterly line of Rosecrans Street with the northeasterly line of Jarvis Street, change the grade elevation from 4.06 feet to 5.94 feet; at a point on the southeasterly line of Rosecrans Street distant 12.50 feet northeasterly from the last named point, change the grade elevation from 4.12 feet to 6.07 feet; at a point on the southeasterly line of Rosecrans Street distant 150.00 feet northeasterly from the last named point, change the grade elevation from 4.88 feet to 7.09 feet; at a point on the southeasterly line of Rosecrans Street distant 12.50 feet northeasterly from the last named point, change the grade elevation from 4.88 feet to 7.09 feet; at a point on the southeasterly line of Rosecrans Street distant 12.50 feet northeasterly from the last named point, change the grade elevation from 4.94 feet to 7.15 feet.

At the intersection of the southeasterly line of Rosecrans Street with the southwesterly line of Keats Street, change the grade elevation from 5.00 feet to 7.06 feet; at the intersection of the northwesterly line of Rosecrans Street with the southwesterly line of Keats Street, change the grade elevation from 6.50 feet to 7.12 feet. At the intersection of the northwesterly line of Rosecrans Street with the north-

At the intersection of the northwesterly line of Rosecrans Street with the northeasterly line of Keats Street, change the grade elevation from 7.00 feet to 7.74 feet; at a point on the northwesterly line of Rosecrans Street distant 12.50 feet northeasterly from the intersection of the northwesterly line of Rosecrans Street with the northeasterly line of Keats Street, change the grade elevation from 7.06 feet to 7.83 feet; at a point on the northwesterly line of Rosecrans Street distant 12.50 feet northeasterly from the last named point, change the grade elevation from 7.12 feet to 7.91 feet; at a point on the northwesterly line of Rosecrans Street distant 150.00 feet northeasterly from the last named point, change the grade elevation from 7.88 feet to 8.93 feet; at a point on the northwesterly line of Rosecrans Street distant 12.50 feet northeasterly from the last named point, change the grade elevation from 7.88 feet to 8.93 feet; at a point on the northwesterly line of Rosecrans Street distant 12.50 feet northeasterly from the last named point, change the grade elevation from 7.94 feet to 9.00 feet.

At the intersection of the southeasterly line of Rosecrans Street with the northeasterly line of Keats Street, change the grade elevation from 6.00 feet to 7.58 feet; at a point on the southeasterly line of Rosecrans Street distant 12.50 feet northeasterly from the intersection of the southeasterly line of Rosecrans Street with the northeasterly line of Keats Street, change the grade elevation from 6.06 feet to 7.80 feet; at a point on the southeasterly line of Rosecrans Street distant 12.50 feet northeasterly from the last named point, change the grade elevation from 6.12 feet to 7.91 feet; at a point on the southeasterly line of Rosecrans Street distant 150.00 feet northeasterly from the last named point, change the grade elevation from 6.88 feet to 8.93 feet; at a point on the southeasterly line of Rosecrans Street distant 12.50 feet northeasterly from the last named point, change the grade elevation from 6.88 feet to 8.93 feet; at a point on the southeasterly line of Rosecrans Street distant 12.50 feet northeasterly from the last named point, change the grade elevation from 6.94 feet to 8.97 feet. At the intersection of the southeasterly line of Rosecrans Street with the south-

At the intersection of the southeasterly line of Rosecrans Street with the southwesterly line of Lowell Street, change the grade elevation from 7.00 feet to 8.83 feet; at the intersection of the northwesterly line of Rosecrans Street with the southwesterly line of Lowell Street, change the grade elevation from 8.00 feet to 9.00 feet.

At the intersection of the northwesterly line of Rosecrans Street with the northeasterly line of Lowell Street, change the grade elevation from 9.00 feet to 9.53 feet; at a point on the northwesterly line of Rosecrans Street distant 12.50 feet northeasterly from the intersection of the northwesterly line of Rosecrans Street with the northeasterly line of Lowell Street, change the grade elevation from 9.06 feet to 9.56 feet; at a point on the northwesterly line of Rosecrans Street distant 12.50 feet northeasterly from the last named point, change the grade elevation from 9.12 feet to 9.58 feet; at a point on the northwesterly line of Rosecrans Street distant 74.55 feet northeasterly from the last named point, change the grade elevation from 9.50 feet to 9.73 feet; at a point on the northwesterly line of Rosecrans Street distant 20.00 feet northeasterly from the last named point, change the grade elevation from 9.60 feet to 9.79 feet; at a point on the northwesterly line of Rosecrans Street distant 20.00 feet northeasterly from the last named point, change the grade elevation from 9.70 feet to 9.89 feet; at a point on the northwesterly line of Rosecrans Street distant 35.45 feet northeasterly from the last named point, change the grade elevation from 9.88 feet to 10.18 feet; at a point on the northwesterly line of Rosecrans Street distant 12.50 feet northeasterly from the last named point, change the grade elevation from 9.94 feet to 10.28 feet. At the intersection of the southeasterly line of Rosecrans Street with the northeasterly line of Lowell Street, change the grade elevation from 7.50 feet to 9.37 feet; at a point on the southeasterly line of Rosecrans Street distant 12.50 feet northeasterly from the intersection of the southeasterly line of Rosecrans Street with the northeasterly line of Lowell Street, change the grade elevation from 7.53 feet to 9.60 feet; at a point on the southeasterly line of Rosecrans Street distant 12.50 feet northeasterly from the last named point, change the grade elevation from 7.56 feet to 9.74 feet; at a point on the southeasterly line of Rosecrans Street distant 59.45 feet northeasterly from the last named point, change the grade elevation from 7.71 feet to 10.15 feet; at a point on the southeasterly line of Rosecrans Street distant 25.00 feet northeasterly from the last named point, change the grade elevation from 7.77 feet to 10.30 feet; at a point on the southeasterly line of Rosecrans Street distant 25.00 feet northeasterly from the last named point, change the grade elevation from 7.84 feet to 10.42 feet; at a point on the southeasterly line of Rosecrans Street distant 25.00 feet northeasterly from the last named point, change the grade elevation from 7.90 feet to 10.51 feet; at a point on the southeasterly line of Rosecrans Street distant 25.00 feet northeasterly from the last named point, change the grade elevation from 7.96 feet to 10.57 feet. At the intersection of the southeasterly line of Rosecrans Street with the southeasterly prolongation of the southwesterly line of Macaulay Street, change the grade elevation from 8.00 feet to 10.59 feet; at a point on the southeasterly line of Rosecrans Street distant 34.45 feet northeasterly from the intersection of the southeasterly line of Rosecrans Street with the southeasterly prolongation of the southwesterly line of Macaulay Street, change the grade elevation from 8.00 feet to 10.58 feet; at a point on the southeasterly line of Rosecrans Street distant 25.00 feet northeasterly from the last named point, change the grade elevation

from 8.00 feet to 10.54 feet. At the intersection of the northwesterly line of Rosecrans Street with the southwesterly line of Macaulay Street, change the grade elevation from 10.00 feet to 10.40 feet.

At the intersection of the northwesterly line of Rosecrans Street with the northeasterly line of Macaulay Street, change the grade elevation from 10.00 feet to 10.51 feet; at a point on the northwesterly line of Rosecrans Street distant 12.50 feet northeasterly from the intersection of the northwesterly line of Rosecrans Street with the northeasterly line of Macaulay Street, change the grade elevation from 9.94 feet to 10.46 feet; at a point on the northwesterly line of Rosecrans Street distant 12.50 feet northeasterly from the last named point, change the grade elevation from 9.88 feet to 10.41 feet; at a point on the north-westerly line of Rosecrans Street distant 14.45 feet northeasterly from the last named point, change the grade elevation from 9.80 feet to 10.35 feet; at a point on the northwesterly line of Rosecrans Street distant 25.00 feet northeasterly from the last named point, change the grade elevation from 9.68 feet to 10.20 feet; at a point on the northwesterly line of Rosecrans Street distant 25.00 feet northeasterly from the last named point, change the grade elevation from 9.55 feet to 10.03 feet; at a point on the northwesterly line of Rosecrans Street distant 25.00 feet northeasterly from the last named point, change the grade elevation from 9.43 feet to 9.82 feet; at a point on the northwesterly line of Rosecrans Street distant 60.55 feet northeasterly from the last named point, change the grade elevation from 9.12 feet to 9.28 feet.

At the intersection of the southeasterly line of Rosecrans Street with the southeasterly prolongation of the northeasterly line of Macaulay Street, change the grade elevation from 8.00 feet to 10.51 feet; at a point on the southeasterly line of Rosecrans Street distant 14.45 feet northeasterly from the intersection of the southeasterly line of Rosecrans Street with the southeasterly prolongation of the northeasterly line of Macaulay Street, change the grade elevation from 7.93 feet to 10.46 feet; at a point on the southeasterly line of Rosecrans Street distant 25.00 feet northeasterly from the last named point, change the grade elevation from 7.80 feet to 10.35 feet; at a point on the southeasterly line of Rosecrans Street distant 25.00 feet northeasterly from the last named point, change the grade elevation from 7.80 feet to 10.35 feet; at a point on the southeasterly line of Rosecrans Street distant 25.00 feet northeasterly from the last named point, change the distant 25.00 feet northeasterly from the last named point, change the grade elevation from 7.68 feet to 10.20 feet; at a point on the southeasterly line of Rosecrans Street distant 25.00 feet northeasterly from the last named point, change the grade elevation from 7.55 feet to 10.03 feet; at a point on the southeasterly line of Rosecrans Street distant 25.00 feet northeasterly from the last named point, change the grade elevation from 7.43 feet to 9.82 feet.

At the intersection of the southeasterly line of Rosecrans Street with the southeasterly prolongation of the southwesterly line of Newell Street, change the grade elevation from 7.00 feet to 9.05 feet; at the intersection of the northwesterly line of Rosecrans Street with the southwesterly line of Newell Street, change the grade elevation from 9.00 feet to 9.20 feet.

At the intersection of the northwesterly line of Rosecrans Street with the northeasterly line of Newell Street, change the grade elevation from 8.00 feet to 8.30 feet; at a point on the northwesterly line of Rosecrans Street distant 25.00 feet northeasterly from the intersection of the northwesterly line of Rosecrans Street with the northeasterly line of Newell Street, change the grade elevation from 7.81 feet to 8.22 feet; at a point on the northwesterly line of Rosecrans Street distant 19.45 feet northeasterly from the last named point, change the grade elevation from 7.67 feet to 8.06 feet; at a point on the northwesterly line of Rosecrans Street distant 25.00 feet northeasterly from the last named point, change the grade elevation from 7.48 feet to 7.90 feet; at a point on the northwesterly line of Rosecrans Street distant 25.00 feet northeasterly from the last named point, change the grade elevation from 7.48 feet; at a point on the northwesterly line of Rosecrans Street distant 25.00 feet northeasterly from the last named point, change the grade elevation from 7.29 feet to 7.74 feet; at a point on the northwesterly line of Rosecrans Street distant 25.00 feet northeasterly from the last named point, change the grade elevation from 7.10 feet to 7.62 feet; at a point on the northwesterly line of Rosecrans Street distant 25.00 feet northeasterly from the last named point, change the grade elevation from 6.92 feet to 7.50 feet; at a point on the northeasterly line of Rosecrans Street distant 25.00 feet northeasterly from the last named point, change the grade elevation from 6.69 feet to 7.40 feet; at a point on the northwesterly line of Rosecrans Street distant 20.55 feet northeasterly from the last named point, change the grade elevation from 6.59 feet to 7.36 feet.

erly from the last named point, change the grade elevation from 6.59 feet to 7.36 feet. At the intersection of the southeasterly line of Rosecrans Street with the south-easterly prolongation of the northeasterly line of Newell Street, change the grade elevation from 6.00 feet to 8.43 feet; at a point on the southeasterly line of Rosecrans Street distant 19.45 feet northeasterly from the intersection of the southeasterly line of Rosecrans Street with the southeasterly prolongation of the northeasterly line of Newell Street, change the grade elevation from 5.85 feet to 8.26 feet; at a point on the southeasterly line of Rosecrans Street distant 25.00 feet northeasterly from the last named point, change the grade elevation from 5.67 feet to 8.06 feet; at a point on the southeasterly line of Rosecrans Street distant 25.00 feet northeasterly from the last named point, change the grade elevation from 5.48 feet to 7.90 feet; at a point on the southeasterly line of Rosecrans Street distant 25.00 feet northeasterly from the last named point, change the grade elevation from 5.29 feet to 7.74 feet; at a point on the southeasterly line of Rosecrans Street distant 25.00 feet northeasterly from the last named point, change the grade elevation from 5.10 feet to 7.62 feet; at a point on the southeasterly line of Rosecrans Street distant 25.00 feet northeasterly from the last named point, change the grade elevation from 4.92 feet to 7.50 feet; at a point on the southeasterly line of Rosecrans Street distant 25.00 feet northeasterly from the last named point, change the grade elevation from 4.73 feet to 7.41 feet. At the intersection of the southeasterly line of Rosecrans Street with the southeasterly prolongation of the southwesterly line of Oliphant Street, change the grade elevation from 4.50 feet to 7.33 feet; at the intersection of the northwesterly line of Rosecrans Street with the southwesterly line of Oliphant Street, change the grade elevation from 6.50 feet to 7.37 feet. At the intersection of the northwesterly line of Rosecrans Street with the northeasterly line of Oliphant Street, change the grade elevation from 6.00 feet to 7.19 feet; at a point on the northwesterly line of Rosecrans Street distant 12.50 feet northeasterly from the intersection of the northwesterly line of Rosecrans Street with the northeasterly line of Oliphant Street, change the grade elevation from 5.97 feet to 7.15 feet; at a point on the northwesterly line of Rosecrans Street distant 12.50 feet northeasterly from the last named point, change the grade elevation from 5.94 feet to 7.11 feet; at a point on the northwest-erly line of Rosecrans Street distant 150.00 feet northeasterly from the last named point, change the grade elevation from 5.56 feet to 6.77 feet; at a point on the northwesterly line of Rosecrans Street distant 12.50 feet northeasterly from the last named point, change the grade elevation from 5.53 feet to 6.74 feet. At the intersection of the southeasterly line of Rosecrans Street with the southeasterly prolongation of the northeasterly line of Oliphant Street, change the grade elevation from 4.50 feet to 7.17 feet; at the intersection of the southeasterly line of Rosecrans Street with the southeasterly prolongation of the southwesterly line of Poe Street change the grade elevation from 3.50 feet to 6.71 feet; at the intersection of the northwesterly line of Rosecrans Street with the southwesterly line of Poe Street, change the grade elevation from 5.50 feet to 6.70 feet.

404

At the intersection of the northwesterly line of Rosecrans Street with the northeasterly line of Poe Street, change the grade elevation from 5.00 feet to 6.47 feet; at a point on the northwesterly line of Rosecrans Street distant 12.50 feet northeasterly from the intersection of the northwesterly line of Rosecrans Street with the northeasterly line of Poe Street, change the grade elevation from 5.03 feet to 6.49 feet; at a point on the northwesterly line of Rosecrans Street distant 12.50 feet northeasterly from the last named point, change the grade elevation from 5.06 feet to 6.49 feet; at a point on the northwesterly line of Rosecrans Street, distant 150.00 feet northeasterly from the last named point, change the grade elevation from 5.44 feet to 6.15 feet; at a point on the northwesterly line of Rosecrans Street distant 12.50 feet northeasterly from the last named point, change the grade elevation from 5.44 feet to 6.15 feet; at a point on the northwesterly line of Rosecrans Street distant 12.50 feet northeasterly from the last named point, change the grade elevation from 5.47 feet to 6.12 feet.

405

At the intersection of the southeasterly line of Rosecrans Street with the southeasterly prolongation of the northeasterly line of Poe Street, change the grade elevation from 3.00 feet to 6.55 feet; at the intersection of the southeasterly line of Rosecrans Street with the southeasterly prolongation of the southwesterly line of Quimby Street, change the grade elevation from 3.50 feet to 6.09 feet; at the intersection of the northwesterly line of Rosecrans Street with the southwesterly line of Quimby Street, change the grade elevation from 5.50 feet to 6.09 feet.

At the intersection of the northwesterly line of Rosecrans Street with the northeasterly line of Quimby Street, change the grade elevation from 5.50 feet to 5.94 feet; at a point on the northwesterly line of Rosecrans Street distant 12.50 feet northeasterly from the intersection of the northwesterly line of Rosecrans Street with the northeasterly line of Quimby Street, change the grade elevation from 5.47 feet to 5.90 feet; at a point on the northwesterly line of Rosecrans Street distant 12.50 feet northeasterly from the last named point, change the grade elevation from 5.44 feet to 5.87 feet; at a point on the northwesterly line of Rosecrans Street distant 150.00 feet northeasterly from the last named point, change the grade elevation from 5.06 feet to 5.53 feet; at a point on the northwesterly line of Rosecrans Street distant 12.50 feet northeasterly from the last named point, change the grade elevation from 5.06 feet to 5.53 feet; at a point on the northwesterly line of Rosecrans Street distant 12.50 feet northeasterly from the last named point, change the grade elevation from 5.06 feet to 5.53 feet; at a point on the northwesterly line of Rosecrans Street distant 12.50 feet northeasterly from the last named point, change the grade elevation from 5.03 feet to 5.50 feet.

At the intersection of the southeasterly line of Rosecrans Street with the southeasterly prolongation of the northeasterly line of Quimby Street, change the grade elevation from 4.00 feet to 5.93 feet; at the intersection of the southeasterly line of Rosecrans Street with the southeasterly prolongation of the southwesterly line of Russell Street, change the grade elevation from 3.50 feet to 5.47 feet; at the intersection of the northwesterly line of Rosecrans Street with the southwesterly line of Russell Street, change the grade elevation from 5.00 feet to 5.67 feet.

At the intersection of the northwesterly line of Rosecrans Street with the northeasterly line of Russell Street, change the grade elevation from 5.00 feet to 5.55 feet; at a point on the northwesterly line of Rosecrans Street distant 12.50 feet northéasterly from the intersection of the northwesterly line of Rosecrans Street with the northeasterly line of Russell Street, change the grade elevation from 4.88 feet to 5.28 feet; at a point on the northwesterly line of Rosecrans Street distant 12.50 feet northeasterly from the last named point, change the grade elevation from 4.75 feet to 5.25 feet; at a point on the northwest-erly line of Rosecrans Street distant 89.39 feet northeasterly from the last named point, change the grade elevation from 3.86 feet to 5.05 feet; at a point on the northwesterly line of Rosecrans Street distant 25.00 feet northeasterly from the last named point, change the grade elevation from 3.61 feet to 5.00 feet; at a point on the northwesterly line of Rosecrans Street distant 25.00 feet northeasterly from the last named point, change the grade elevation from 3.36 feet to 5.00 feet; at a point on the northwesterly line of Rosecrans Street distant 10.61 feet northeasterly from the last named point, change the grade elevation from 3.25 feet to 5.00 feet; at a point on the northwesterly line of Rosecrans Street distant 12.50 feet northeasterly from the last named point, change the grade elevation from 3.13 feet to 5.00 feet.

At the intersection of the southeasterly line of Rosecrans Street with the southeasterly prolongation of the northeasterly line of Russell Street, change the grade elevation from 3.00 feet to 5.31 feet; at a point on the southeasterly line of Rosecrans Street distant 114.39 feet northeasterly from the intersection of the southeasterly line of Rosecrans Street with the southeasterly prolongation of the northeasterly line of Russell Street, change the grade elevation from 1.86 feet to 5.05 feet; at a point on the southeasterly line of Rosecrans Street distant 25.00 feet northeasterly from the last named point, change the grade elevation from 1.61 feet to 5.00 feet; at a point on the southeasterly line of Rosecrans Street distant 25.00 feet northeasterly from the last named point, change the grade elevation from 1.61 feet to 5.00 feet; at a point on the southeasterly line of Rosecrans Street distant 25.00 feet northeasterly from the last named point, change the grade elevation from 1.36 feet to 4.99 feet; at a point on the southeasterly line of Rosecrans Street distant 25.00 feet northeasterly from the last named point, change the grade elevation from 1.36 feet to 4.99 feet; at a point on the southeasterly line of Rosecrans Street distant 25.00 feet northeasterly from the last named point, change the grade elevation from 1.11 feet to 5.00 feet.

At the intersection of the southeasterly line of Rosecrans Street with the southeasterly prolongation of the southwesterly line of Sterne Street, change the grade elevation from 1.00 feet to 5.02 feet; at a point on the southeasterly line of Rosecrans Street distant 14.39 feet northeasterly from the intersection of the southeasterly line of Rosecrans Street with the southeasterly prolongation of the southwesterly line of Sterne Street, change the grade elevation from 0.80 feet to 5.05 feet; at a point on the southeasterly line of Rosecrans Street distant 25.00 feet northeasterly from the last named point, change the grade elevation from 0.44 feet to 5.12 feet. At the intersection of the northwesterly line of Rosecrans Street with the southwesterly line of Storne Street, change the grade elevation from 3.00 feet to 5.00 feet. At the intersection of the northwesterly line of Rosecrans Street with the northeasterly line of Sterne Street, change the grade elevation from 2.00 feet to 5.24 feet; at a point on the northwesterly line of Rosecrans Street distant 12.50 feet northeasterly from the intersection of the northwesterly line of Rosecrans Street with the northeasterly line of Sterne Street, change the grade elevation from 2.06 feet to 5.31 feet; at a point on the northwesterly line of Rosecrans Street distant 12.50 feet northeasterly from the last named point, change the grade elevation from 2.12 feet to 5.39 feet; at a point on the northwest-erly line of Rosecrans Street distant 19.41 feet northeasterly from the last named point, change the grade elevation from 2.22 feet to 5.51 feet; at a point on the northwesterly line of Rosecrans Street distant 25.00 feet northeasterly from the last named point, change the grade elevation from 2.35 feet to 5.69 feet; at a point on the northwesterly line of Rosecrans Street distant 25.00 feet northeasterly from the last named point, change the grade elevation from 2.47 feet to 5.92 feet; at a point on the northwesterly line of Rosecrans Street distant 25.00 feet northeasterly from the last named point, change the grade elevation from 2.60 feet to 6.16 feet; at a point on the northwesterly line of Rosecrans Street distant 25.00 feet northeasterly from the last named point, change the grade elevation from 2.72 feet to 6.44 feet; at a point on the northwesterly line of Rosecrans Street distant 30.59 feet northeasterly from the last named point, change the grade elevation from 2.88 feet to 6.81 feet; at a point on the northwesterly line of Rosecrans Street distant 12.50 feet northeasterly from the last named point, change the grade elevation from 2.94 feet to 7.00 feet. At the intersection of the southeasterly line of Rosecrans Street with the southeasterly prolongation of the northeasterly line of Sterne Street, change the grade elevation from 0.00 feet to 5.25 feet; at a point on the southeasterly line of Rosecrans Street distant 19.41 feet northeasterly from the intersection of the southeasterly line of Rosecrans Street with the southeasterly prolongation of the northeasterly line of Sterne Street

406

change the grade elevation from 0.08 feet to 5.35 feet; at a point on the southeasterly line of Rosecrans Street distant 25.00 feet northeasterly from the last named point, change the grade elevation from 0.21 feet to 5.51 feet; at a point on the southeasterly line of Rosecrans Street distant 25.00 feet northeasterly from the last named point, change the grade elevation from 0.33 feet to 5.69 feet; at a point on the southeasterly line of Rosecrans Street distant 25.00 feet northeasterly from the last named point, change the grade elevation from 0.46 feet to 5.92 feet; at a point on the southeasterly line of Rosestreet distant 25.00 feet northeasterly from the last named point, change the grade elevation from 0.58 feet to 6.16 feet; at a point on the southeasterly line of Rosecrans Street distant 25.00 feet northeasterly from the last named point, change the grade elevation from 0.58 feet to 6.16 feet; at a point on the southeasterly line of Rosecrans Street distant 25.00 feet northeasterly from the last named point, change the grade elevation from 0.71 feet to 6.44 feet; at a point on the southeasterly line of Rosecrans Street distant 25.00 feet northeasterly from the last named point, change the grade elevation from 0.83 feet to 6.74 feet.

At the intersection of the southeasterly line of Rosecrans Street with the southeasterly prolongation of the southwesterly line of Tennyson Street, change the grade elevation from 1.00 feet to 7.16 feet; at a point on the southeasterly line of Rosecrans Street distant 19.41 feet northeasterly from the intersection of the southeasterly line of Rosecrans Street with the southeasterly prolongation of the southwesterly line of Tennyson Street, change the grade elevation from 1.27 feet to 7.44 feet; at a point on the southeasterly line of Rosecrans Street distant 25.00 feet northeasterly from the last named point, change the grade elevation from 1.63 feet to 7.84 feet; at the intersection of the northwesterly line of Rosecrans Street with the southwesterly line of Tennyson Street, change the grade elevation from 1.63 feet.

At the intersection of the northwesterly line of Rosecrans Street with the northeasterly line of Tennyson Street, change the grade elevation from 4.00 feet to 8.21 feet; at a point on the northwesterly line of Rosecrans Street distant 12.50 feet northeasterly from the intersection of the northwesterly line of Rosecrans Street with the northeasterly line of Tennyson Street, change the grade elevation from 4.50 feet to 8.50 feet; at a point on the northwesterly line of Rosecrans Street distant 12.50 feet northeasterly from the last named point, change the grade elevation from 5.00 feet to 8.72 feet; at a point on the northwesterly line of Rosecrans Street distant 24.51 feet northeasterly from the last named point, change the grade elevation from 5.98 feet to 9.18 feet; at a point on the northwesterly line of Rosecrans Street distant 25.00 feet northeasterly from the last named point, change the grade elevation from 6.98 feet to 9.69 feet; at a point on the northwesterly line of Rosecrans Street distant 25.00 feet northeasterly from the last named point, change the grade elevation from 7.98 feet to 10.19 feet; at a point on the northwesterly line of Rosecrans Street distant 25.00 feet northeasterly from the last named point, change the grade elevation from 8.98 feet to 10.66 feet; at a point on the northwesterly line of Rosecrans Street distant 25.00 feet northeasterly from the last named point, change the grade elevation from 9.98 feet to 11.08 feet; at a point on the northwesterly line of Rosecrans Street distant 25.49 feet northeasterly from the last named point, change the grade elevation from 11.00 feet to 11.48 feet; at a point on the northwesterly line of Rosecrans Street distant 12.50 feet northeasterly from the last named point change the grade elevation from 11.50 feet to 11.64 feet.

At the intersection of the southeasterly line of Rosecrans Street with the southeasterly prolongation of the northeasterly line of Tennyson Street, change the grade elevation from 2.00 feet to 8.26 feet; at a point on the southeasterly line of Rosecrans Street distant 24.51 feet northeasterly from the intersection of the southeasterly line of Rosecrans Street with the southeasterly prolongation of the northeasterly line of Tennyson Street, change the grade elevation from 2.86 feet to 8.71 feet; at a point on the southeasterly line of Rosecrans Street distant 25.00 feet northeasterly from the last named point, change the grade elevation from 3.73 feet to 9.18 feet; at a point on the southeasterly line of Rosecrans Street distant 25.00 feet northeasterly from the last named point, change the grade elevation from 4.61 feet to 9.69 feet; at a point on the southeasterly line of Rosecrans Street distant 25.00 feet northeasterly from the last named point, change the grade elevation from 5.48 feet to 10.19 feet; at a point on the southeastchange the grade elevation from 5.48 feet to 10.19 feet; at a point on the southeasterly line of Rosecrans Street distant 25.00 feet northeasterly from the last named point, change the grade elevation from 5.48 feet to 10.19 feet; at a point on the southeasterly line of Rosecrans Street distant 25.00 feet northeasterly from the last named point, change the grade elevation from 6.36 feet to 10.66 feet; at a point on the southeasterly line of Rosecrans Street distant 25.00 feet northeasterly from the last named point, change the grade elevation from 7.23 feet to 11.08 feet; at a point on the southeasterly line of Rosecrans Street distant 25.00 feet northeasterly from the last named point, change the grade elevation from 7.11 feet to 11.46 feet.

At the intersection of the southeasterly line of Rosecrans Street with the southeasterly prolongation of the southwesterly line of Udall Street, change the grade elevation from 9.00 feet to 11.82 feet; at a point on the southeasterly line of Rosecrans Street distant 24.51 feet northeasterly from the intersection of the southeasterly line of Rosecrans Street with the southeasterly prolongation of the southwesterly line of Udall Street, change the grade elevation from 9.52 feet to 12.11 feet; at a point on the southeasterly line of Rosecrans Street distant 25.00 feet northeasterly from the last named point, change the grade elevation from 10.06 feet to 12.37 feet; at the intersection of the northwesterly line of Rosecrans Street with the southwesterly line of Udall Street, change the grade elevation from 12.00 feet to 12.04 feet. At the intersection of the northwesterly line of Rosecrans Street with the northeasterly line of Udall Street, change the grade elevation from 13.50 feet to 12.77 feet; at a point on the northwesterly line of Rosecrans Street distant 12.50 feet northeasterly from the intersection of the northwesterly line of Rosecrans Street with the northeasterly line of Udall Street, change the grade elevation from 13.68 feet to 12.66 feet; at a point on the northwesterly line of Rosecrans Street distant 12.50 feet northeasterly from the last named point, change the grade elevation from 13.85 feet to 12.74 feet; at a point on the northwesterly line of Rosecrans Street distant 25.00 feet northeasterly from the last named point, change the grade elevation from 14.20 feet to 12.88 feet; at a point on the northwesterly line of Rosecrans Street distant 29.56 feet northeasterly from the last named point, change the grade elevation from 14.50 feet to 13.01 feet; at a point on the northwesterly line of Rosecrans Street distant 20.44 feet northeasterly from the last named point, change the grade elevation from 14.70 feet to 13.05 feet; at a point on the northwesterly line of Rosecrans Street distant 25.00 feet northeasterly from the last named point, change the grade elevation from 14.80 feet to 13.10 feet; at a point on the northwesterly line of Rosecrans Street distant 25.00 feet northeasterly from the last named point, change the grade elevation from 14.70 feet to 13.14 feet; at a point on the north-westerly line of Rosecrans Street distant 25.00 feet northeasterly from the last named point, change the grade elevation from 14.35 feet to 13.18 feet; at a point on the northwesterly line of Rosecrans Street distant 12.50 feet northeasterly from the last named point, change the grade elevation from 14.18 feet to 13.20 feet. At the intersection of the southeasterly line of Rosecrans Street with the southeasterly prolongation of the northeasterly line of Udall Street, change the grade elevation from 10.50 feet to 12.55 feet; at a point on the southeasterly line of Rosecrans Street distant 29.56 feet northeasterly from the intersection of the southeasterly line of Rosecrans Street with the southeasterly prolongation of the northeasterly line of Udall Street, change the grade elevation from 11.09 feet to 12.77 feet; at a point on the southeasterly

:

line of Rosecrans Street distant 20.44 feet northeasterly from the last named point, change the grade elevation from 11.50 feet to 12.88 feet; at a point on the southeasterly line of Rosecrans Street distant 29.56 feet northeasterly from the last named point, change the grade elevation from 11.80 feet to 13.01 feet; at a point on the southeasterly line of Rosecrans Street distant 20.44 feet northeasterly from the last named point, change the grade elevation from 12.00 feet to 13.05 feet; at a point on the southeasterly line of Rosecrans Street distant 25.00 feet northeasterly from the last named point, change the grade elevation from 12.30 feet to 13.10 feet; at a point on the southeasterly line of Rosecrans Street distant 25.00 feet northeasterly from the last named point, change the grade elevation from 12.30 feet to 13.10 feet; at a point on the southeasterly line of Rose crans Street distant 25.00 feet northeasterly from the last named point, change the grade elevation from 12.30 feet to 13.10 feet; at a point on the southeasterly line of Rose crans Street distant 25.00 feet northeasterly from the last named point, change the grade elevation from 12.00 feet to 13.14 feet.

At the intersection of the southeasterly line of Rosecrans Street with the southeasterly prolongation of the southwesterly line of Voltaire Street, change the grade elevation from 11.50 feet to 13.22 feet; at the intersection of the northwesterly line of Rosecrans Street with the southwesterly line of Voltaire Street, change the grade elevation from 14.00 feet to 13.44 feet.

At the intersection of the northwesterly line of Rosecrans Street with the northeasterly line of Voltaire Street, change the grade elevation from 13.00 feet to 13.44 feet; at a point on the northwesterly line of Rosecrans Street distant 12.50 feet northeasterly from the intersection of the northwesterly line of Rosecrans Street with the northeasterly line of Voltaire Street, change the grade elevation from 12.94 feet to 13.33 feet; at a point on the northwesterly line of Rosecrans Street distant 12.50 feet northeasterly from the last named point, change the grade elevation from 12.88 feet to 13.37 feet; at a point on the northwesterly line of Rosecrans Street distant 134.58 feet northeasterly from the last named point, change the grade elevation from 12.20 feet to 13.59 feet; at a point on the northwesterly line of Rosecrans Street distant 1542 feet northeasterly from the last named point, change the grade elevation from 12.12 feet to 13.59 feet; at a point on the northwesterly line of Rosecrans Street distant 15.42 feet northeasterly from the last named point, change the grade elevation from 12.12 feet to 13.62 feet; at a point on the northwesterly line of Rosecrans Street distant 12.50 feet northeasterly from the last named point, change the grade elevation from 12.12 feet to 13.62 feet; at a point on the northwesterly line of Rosecrans Street distant 12.50 feet northeasterly from the last named point, change the grade elevation from 12.10 feet to 13.67 feet. At the intersection of the southeasterly line of Rosecrans Street with the south-

At the intersection of the southeasterly line of Rosecrans Street with the southeasterly prolongation of the northeasterly line of Voltaire Street, change the grade elevation from 10.00 feet to 13.33 feet; at a point on the southeasterly line of Rosecrans Street distant 150.00 feet northeasterly from the intersection of the southeasterly line of Rosecrans Street with the southeasterly prolongation of the northeasterly line of Voltaire Street, change the grade elevation from 9.20 feet to 13.59 feet; at a point on the southeasterly line of Rosecrans Street distant 25.00 feet northeasterly from the last named point, change the grade elevation from 9.08 feet to 13.66 feet.

At the intersection of the southeasterly line of Rosecrans Street with the southeasterly prolongation of the southwesterly line of Whittier Street, change the grade elevation from 9.00 feet to 13.73 feet; at a point on the southeasterly line of Rosecrans Street distant 9.58 feet northeasterly from the intersection of the southeasterly line of Rosecrans Street with the southeasterly prolongation of the southwesterly line of Whittier Street, change the grade elevation from 9.00 feet to 13.79 feet; at a point on the southeasterly line of Rosecrans Street distant 25.00 feet northeasterly from the last named point, change the grade elevation from 9.00 feet to 13.98 feet; at a point on the southeasterly line of Rosecrans Street distant 25.00 feet northeasterly from the last named point, change the grade elevation from 9.00 feet to 13.98 feet; at a point on the southeasterly line of Rosecrans Street distant 25.00 feet northeasterly from the last named point, change the grade elevation from 9.00 feet to 14.23 feet; at the intersection of the northeasterly line of Rosecrans Street with the southwesterly line of Whittier Street, change the grade elevation from 12.00 feet to 13.72 feet.

At the intersection of the northwesterly line of Rosecrans Street with the northeasterly line of Whittier Street, change the grade elevation from 12.00 feet to 14.27 feet; at a point on the northwesterly line of Rosecrans Street distant 12.50 feet northeasterly from the intersection of the northwesterly line of Rosecrans Street with the northeasterly line of Whittier Street, change the grade elevation from 12.38 feet to 14.47 feet; at a point on the northwesterly line of Rosecrans Street distant 12.50 feet northeasterly from the last named point, change the grade elevation from 12.75 feet to 14.68 feet; at a point on the northwesterly line of Rosecrans Street distant 14.58 feet northeasterly from the last named point, change the grade elevation from 13.19 feet to 14.90 feet; at a point on the northwesterly line of Rosecrans Street distant 25.00 feet northeasterly from the last named point, change the grade elevation from 13.94 feet to 15.33 feet; at a point on the northwesterly line of Rosecrans Street distant 25.00 feet northeasterly from the last named point, change the grade elevation from 13.94 feet to 15.33 feet; at a point on the northwesterly line of Rosecrans Street distant 25.00 feet northeasterly from the last named point, change the grade elevation from 13.94 feet to 15.33 feet; at a point on the northwesterly line of Rosecrans Street distant 25.00 feet northeasterly from the last named point, change the grade elevation from 14.69 feet to 15.82 feet.

At the intersection of the southeasterly line of Rosecrans Street with the southeasterly prolongation of the northeasterly line of Whittier Street, change the grade elevation from 9.00 feet to 14.36 feet; at a point on the southeasterly line of Rosecrans Street distant 14.58 feet northeasterly from the intersection of the southeasterly line of Rosecrans Street with the southeasterly prolongation of the northeasterly line of Whittier Street, change the grade elevation from 9.44 feet to 14.52 feet; at a point on the southeasterly line of Rosecrans Street distant 25.00 feet northeasterly from the last named point, change the grade elevation from 10.19 feet to 14.90 feet; at a point on the southeasterly line of Rosecrans Street distant 25.00 feet northeasterly from the last named point, change the grade elevation from 10.94 feet to 15.31 feet; at a point on the southeasterly line of Rosecrans Street distant 25.00 feet northeasterly from the last named point, change the grade elevation from 11.69 feet to 15.70 feet. At the intersection of the southeasterly line of Rosecrans Street with the southeasterly prolongation of the southwesterly line of Xenophon Street, change the grade elevation from 15.00 feet to 17.48 feet; at a point on the southeasterly line of Rosecrans Street distant 51.50 feet northeasterly from the intersection of the southeasterly line of Rosecrans Street with the southeasterly prolongation of the southwesterly line of Xenophon Street, change the grade elevation from 16.47 feet to 18.30 feet. At the intersection of the northwesterly line of Rosecrans Street with the southwesterly line of Xenophon Street. change the grade elevation from 18.00 feet to 18.10 feet. At the intersection of the northwesterly line of Rosecrans Street with the northeasterly line of Xenophon Street, change the grade elevation from 20.00 feet to 19.55 feet; at a point on the northwesterly line of Rosecrans Street distant 149.55 feet northeasterly from the intersection of the northwesterly line of Rosecrans Street with the northeasterly line of Xenophon Street, change the grade elevation from 22.99 feet to 22.65 feet; at a point on the northwesterly line of Rosecrans Street distant 25.45 feet northeasterly from the last named point, change the grade elevation from 23.50 feet to 23.14 feet; at a point on the northwesterly line of Rosecrans Street distant 12.50 feet northeasterly from the last named point, change the grade elevation from 23.75 feet to 23.36 feet. At the intersection of the southeasterly line of Rosecrans Street with the southeasterly prolongation of the northeasterly line of Xenophon Street, change the grade elevation from 17.00 feet to 18.67 feet; at a point on the southeasterly line of Rosecrans Street distant 184.70 feet northeasterly from the intersection of the southeasterly line of Rosecrans Street with the southeasterly prolongation of the northeasterly line of Xenophon Street, change the grade elevation from 20.69 feet to 22.40 feet. At the intersection of the southeasterly line of Rosecrans Street with the southeasterly prolongation of the southwesterly line of Yonge Street, change the grade elevation from 21.00 feet to 22.65 feet; at a point on the southeasterly line of Rosecran's Street

distant 14.60 feet northeasterly from the intersection of the southeasterly line of Rosecrans Street with the southeasterly prolongation of the southwesterly line of Yonge Street, change the grade elevation from 21.00 feet to 22.82 feet; at the intersection of the northwesterly line of Rosecrans Street with the southwesterly line of Yonge Street, change the grade elevation from 24.00 feet to 23.69 feet.

At the intersection of the northwesterly line of Rosecrans Street with the northeasterly line of Yonge Street, change the grade elevation from 24.00 feet to 24.33 feet; at a point on the northwesterly line of Rosecrans Street distant 12.50 feet northeasterly from the intersection of the northwesterly line of Rosecrans Street with the northeasterly line of Yonge Street, change the grade elevation from 24.12 feet to 24.22 feet; at a point on the northwesterly line of Rosecrans Street distant 12.50 feet northeasterly from the last named point, change the grade elevation from 24.25 feet to 24.37 feet; at a point on the northwesterly line of Rosecrans Street distant 74.00 feet northeasterly from the last named point, change the grade elevation from 24.99 feet to 25.22 feet; at a point on the northwesterly line of Rosecrans Street distant 76.00 feet northeasterly from the last named point, change the grade elevation from 24.99 feet to 25.22 feet; at a point on the northwesterly line of Rosecrans Street distant 76.00 feet northeasterly from the last named point, change the grade elevation from 24.99 feet to 25.22 feet; at a point on the northwesterly line of Rosecrans Street distant 76.00 feet northeasterly from the last named point, change the grade elevation from 25.75 feet to 25.86 feet.

At the intersection of the southeasterly line of Rosecrans Street with the southeasterly prolongation of the northeasterly line of Yonge Street, change the grade elevation from 21.00 feet to 23.27 feet; at a point on the southeasterly line of Rosecrans Street distant 174.60 feet northeasterly from the intersection of the southeasterly line of Rosecrans Street with the southeasterly prolongation of the northeasterly line of Yonge Street, change the grade elevation from 23.62 feet to 24.68 feet.

At the intersection of the southeasterly line of Rosecrans Street with the southeasterly prolongation of the southwesterly line of Zola Street, change the grade elevation from 24.00 feet to 24.84 feet; at a point on the southeasterly line of Rosecrans Street distant 24.60 feet northeasterly from the intersection of the southeasterly line of Rosecrans Street with the southeasterly prolongation of the southwesterly line of Zola Street, change the grade elevation from 24.00 feet to 24.94 feet; at a point on the southeasterly line of Rosecrans Street distant 30.00 feet northeasterly from the last named point, change the grade elevation from 24.00 feet to 25.02 feet; at the intersection of the northwesterly line of Rosecrans Street with the southwesterly line of Zola Street, the grade elevation to remain at 26.00 feet; at the intersection of the northwesterly line of Rosecrans Street with the northeasterly line of Zola Street, the grade elevation to remain at 26.00 feet; at the intersection of the northwesterly line of Rosecrans Street with the

At the intersection of the southeasterly line of Rosecrans Street with the southeasterly prolongation of the northeasterly line of Zola Street, change the grade elevation from 24.00 feet to 25.09 feet; at a point on the southeasterly line of Rosecrans Street distant 9.60 feet northeasterly from the intersection of the southeasterly line of Rosecrans Street with the southeasterly prolongation of the northeasterly line of Zola Street, change the grade elevation from 24.14 feet to 25.17 feet; at a point on the southeasterly line of Rosecrans Street distant 25.00 feet northeasterly from the last named point, change the grade elevation from 24.52 feet to 25.49 feet.

At the intersection of the southeasterly line of Rosecrans Street with the southeasterly prolongation of the southwesterly line of Alcott Street, change the grade elevation from 27.00 feet to 28.21 feet; at the intersection of the northewesterly line of Rosecrans Street with the southwesterly line of Alcott Street, the grade elevation to remain at 29.50 feet; at the intersection of the northwesterly line of Rosecrans Street with the northeasterly line of Alcott Street, the grade elevation to remain at 31.00 feet; at the intersection of the southeasterly line of Rosecrans Street with the southeasterly prolongation of the northeasterly line of Alcott Street, change the grade elevation from 29.00 feet to 29.76 feet.

At the intersection of the southeasterly line of Rosecrans Street with the southeasterly prolongation of the southwesterly line of Browning Street, change the grade elevation from 33.50 feet to 33.81 feet, at apoint on the southeasterly line of Rosecrans Street distant 19.70 feet northeasterly from the intersection of the southeasterly line of Rosecrans Street with the southeasterly prolongation of the southwesterly line of Browning Street, change the grade elevation from 33.92 feet to 34.39 feet; at the intersection of the northwesterly line of Rosecrans Street with the southwesterly line of Browning Street, the grade elevation to remain at 35.00 feet; at the intersection of the northwesterly line of Rosecrans Street with the northeasterly line of Browning Street, the grade elevation to remain at 37.00 feet; at the intersection of the southeasterly line of Rosecrans Street with the northeasterly line of Browning Street, the grade elevation to remain at 37.00 feet; at the intersection of the southeasterly line of Rosecrans Street tion from 35.00 feet to 35.87 feet; at a point on the southeasterly line of Rosecrans Street distant 179.70 feet northeasterly from the intersection of the northeasterly line of Rosecrans Street with the southeasterly prolongation of the southeasterly line of Rosecrans Street with the southeasterly from the intersection of the southeasterly line of Rosecrans Street with the southeasterly prolongation of the northeasterly line of Rosecrans Street with the southeasterly prolongation of the northeasterly line of Browning Street, change the grade elevation from 39.49 feet to 40.444 feet.

At the intersection of the southeasterly line of Rosecrans Street with the south-easterly prolongation of the southwesterly line of Curtis Street, change the grade elevation from 40.00 feet to 40.90 feet; at a point on the southeasterly line of Rosecrans Street distant 19.70 feet northeasterly from the intersection of the southeasterly line of Rosecrans Street with the southeasterly prolongation of the southwesterly line of Curtis Street, change the grade elevation from 40.29 feet to 41.29 feet; at a point on the southeasterly line of Rosecrans Street distant 20.00 feet northeasterly from the last named point, change the grade Reservants Street distant 20.00 feet northeasterly from the last named point, change the grade elevation from 40.57 feet to 41.57 feet; at the intersection of the northwesterly line of Rosecrans Street with the southwesterly line of Curtis Street, the grade elevation to remain at 42.00 feet; at the intersection of the northwesterly line of Rosecrans Street with the northeasterly line of Curtis Street, the grade elevation to remain at 43.00 feet; at the intersection of the southeasterly line of Rosecrans Street with the southeasterly prolonga-tion of the northeasterly line of Curtis Street, change the grade elevation from 41.00 feet to 41.93 feet. At the intersection of the southeasterly line of Rosecrans Street with the south-easterly prolongation of the southwesterly line of Dumas Street, change the grade elevation from 45.00 feet to 45.85 feet; at the intersection of the northwesterly line of Rosecrans Street with the southwesterly line of Dumas Street, the grade elevation to remain at 47.00 feet; at the intersection of the northwesterly line of Rosecrans Street with the northeasterly line of Dumas Street, the grade elevation to remain at 48.00 feet; at the intersection of the southeasterly line of Rosecrans Street with the southeasterly prolongation of the north-easterly line of Dumas Street, change the grade elevation from 46.00 feet to 47.22 feet; at a point on the southeasterly line of Rosecrans Street distant 144.60 feet northeasterly from a point on the southeasterly line of Rosecrans Street distant 144.60 feet northeasterly from the intersection of the southeasterly line of Rosecrans Street with the southeasterly prolongation of the northeasterly line of Dumas Street, change the grade elevation from 48.16 feet the 49.55 feet; at a point on the southeasterly line of Rosecrans Street distant 35.00 feet northeasterly from the last named point, change the grade elevation from 48.69 feet to 50.03 feet. At the intersection of the southeasterly line of Rosecrans Street with the southeasterly prolongation of the southwesterly line of Elliott Street, change the grade elevation from 49.00 feet to 50.21 feet; at a point on the southeasterly line of Rosecrans Street distant 14.60 feet northeasterly from the intersection of the southeasterly line of Rosecrans Street with the southeasterly prolongation of the southwesterly line of Elliott Street, change the grade elevation from 49.00 feet to 50.32 feet; at a point on the southeasterly line of Rosecrans Street distant 35.00 feet northeasterly from the last named point, change

the grade elevation from 49.00 feet to 50.44 feet; at the intersection of the northwesterly line of Rosecrans Street with the southwesterly line of Elliott Street, the grade elevation to remain at 51.00 feet; at the intersection of the northwesterly line of Rosecrans Street with the northeasterly line of Elliott Street, the grade elevation to remain at 51.00 feet. At the intersection of the southeasterly line of Rosecrans Street with the southeasterly prolongation of the northeasterly line of Elliott Street, change the grade elevation from 49.00 feet to 50.42 feet; at a point on the southeasterly line of Rosecrans Street

409

At the intersection of the southeasterly line of Rosecrans Street with the southeasterly prolongation of the northeasterly line of Elliott Street, change the grade elevation from 49.00 feet to 50.42 feet; at a point on the southeasterly line of Rosecrans Street distant 14.60 feet northeasterly from the intersection of the southeasterly line of Rosecrans Street with the southeasterly prolongation of the northeasterly line of Elliott Street, changes the grade elevation from 48.83 feet to 50.37 feet; at a point on the southeasterly line of Rosecrans Street distant 60.00 feet northeasterly from the last named point, change the grade elevation from 48.63 feet to 50.11 feet; at a point on the southeasterly line of Rosecrans Street distant 30.00 feet northeasterly from the last named point, change the grade elevation from 48.48 feet to 49.94 feet; at a point on the southeasterly line of Rosecrans Street distant 30.00 feet northeasterly from the last named point, change the grade elevation from 48.48 feet to 49.94 feet; at a point on the southeasterly line of Rosecrans Street distant 30.00 feet northeasterly from the last named point, change the grade elevation 48.53 feet to 49.70 feet.

At the intersection of the southeasterly line of Rosecrans Street with the southeasterly prolongation of the southwesterly line of Freeman Street, change the grade elevation from 48.00 feet to 49.09 feet; at the intersection of the northwesterly line of Rosecrans Street with the southwesterly line of Freeman Street, the grade elevation to remain at 50.00 feet; at the intersection of the northwesterly line of Rosecrans Street with the northeasterly line of Freeman Street, the grade elevation to remain at 49.00 feet. At the intersection of the southeasterly line of Rosecrans Street with the south-

At the intersection of the southeasterly line of Rosecrans Street with the southeasterly prolongation of the northeasterly line of Freeman Street, change the grade elevation from 47.00 feet to 48.28 feet; at a point on the southeasterly line of Rosecrans Street distant 69.60 feet northeasterly from the intersection of the southeasterly line of Rosecrans Street with the southeasterly prolongation of the northeasterly line of Freeman Street, change the grade elevation from 46.30 feet to 47.46 feet; at a point on the southeasterly line of Rosecrans Street distant 30.00 feet northeasterly from the last named point, change the grade elevation from 46.00 feet to 47.18 feet; at a point on the southeasterly line of Rosecrans Street distant 30.00 feet northeasterly from the last named point, change the grade elevation from 46.00 feet to 47.18 feet; at a point on the southeasterly line of Rosecrans Street distant 30.00 feet northeasterly from the last named point, change the grade elevation from 45.70 feet to 47.08 feet.

At the intersection of the southeasterly line of Rosecrans Street with the southeasterly prolongation of the southwesterly line of Goldsmith Street, change the grade elevation from 45.00 feet to 47.03 feet; at the intersection of the northwesterly line of Rosecrans Street with the southwesterly line of Goldsmith Street, the grade elevation to remain at 47.00 feet; at the intersection of the northwesterly line of Rosecrans Street with the northeasterly line of Goldsmith Street, the grade elevation to remain at 47.00 feet.

At the intersection of the southeasterly line of Rosecrans Street with the southeasterly prolongation of the northeasterly line of Goldsmith Street, change the grade elevation from 45.00 feet to 46.98 feet; at a point on the southeasterly line of Rosecrans Street distant 59.60 feet northeasterly from the intersection of the southeasterly line of Rosecrans Street with the southeasterly prolongation of the northeasterly line of Goldsmith Street, change the grade elevation from 45.89 feet to 46.94 feet.

At the intersection of the southeasterly line of Rosecrans Street with the southeasterly prolongation of the southwesterly line of Homer Street, change the grade elevation from 48.00 feet to 49.55 feet; at a point on the southeasterly line of Rosecrans Street distant 39.60 feet northeasterly from the intersection of the southeasterly line of Rosecrans Street with the southeasterly prolongation of the southwesterly line of Homer Street, change the grade elevation from 48.57 feet to 50.28 feet; at the intersection of the northwesterly line of Rosecrans Street with the southwesterly line of Homer Street, the grade elevation to remain at 50.00 feet; at the intersection of the northwesterly line of Rosecrans Street with the northeasterly line of Homer Street, the grade elevation to remain at 51.00 feet; at the intersection of the southeasterly line of Rosecrans Street with the southeasterly line of the northeasterly prolongation of the northeasterly line of Homer Street, change the grade elevation from 49.00 feet to 50.79 feet.

At the intersection of the southeasterly line of Rosecrans Street with the southeasterly prolongation of the southwesterly line of Ibsen Street, change the grade elevation from 53.00 feet to 54.12 feet; at a point on the southeasterly line of Rosecrans Street distant 14.90 feet northeasterly from the intersection of the southeasterly line of Rosecrans Street with the southeasterly prolongation of the southwesterly line of Ibsen Street, change the grade elevation from 53.00 feet to 54.37 feet; at a point on the southeasterly line of Rosecrans Street distant 20.00 feet northeasterly from the last named point, change the grade elevation from 53.00 feet to 54.54 feet; at a point on the southeasterly line of Rosecrans Street distant 20.00 feet northeasterly from the last named point, change the grade elevation from 53.00 feet to 54.39 feet; at the intersection of the northwesterly line of Rosecrans Street with the southwesterly line of Ibsen Street, the grade elevation to remain at 55.00 feet; at the intersection of the northwesterly line of Rosecrans street with the southwesterly line of Rosecrans Street with the northeasterly line of Ibsen Street, the grade elevation to remain at 55.00 feet; at the intersection of the northwesterly line of Rosecrans section of the southeasterly line of Rosecrans Street with the northeasterly line of Ibsen Street, the grade elevation to remain at 55.00 the northeasterly line of Rosecrans Street with the southeasterly prolongation of the northeasterly line of Ibsen Street, change the grade elevation from 53.00 feet to 54.15

feet.

At a point on the southeasterly line of Rosecrans Street distant 124.80 feet northeasterly from the intersection of the southeasterly line of Rosecrans Street with the southeasterly prolongation of the northeasterly line of Ibsen Street, change the grade elevation from 50.50 feet to 52.18 feet; at a point on the southeasterly line of Rosecrans Street distant 20.00 feet northeasterly from the last named point, change the grade elevation from 50.10 feet to 51.82 feet; at a point on the southeasterly line of Rosecrans Street distant 20.00 feet northeasterly from the last named point, change the grade elevation from 50.10 feet to 51.82 feet; at a point on the southeasterly line of Rosecrans Street distant 20.00 feet northeasterly from the last named point, change the grade elevation from 49.70 feet to 51.38 feet.

At the intersection of the southeasterly line of Rosecrans Street with the southeasterly prolongation of the southwesterly line of James Street, change the grade elevation from 49.00 feet to 50.53 feet; at the intersection of the northwesterly line of Rosecrans Street with the southwesterly line of James Street, the grade elevation to remain at 51.00 feet; at the intersection of the northwesterly line of Rosecrans Street with the northeasterly line of James Street, the grade elevation to remain at 49.00 feet.

At the intersection of the southeasterly line of Rosecrans Street with the southeasterly prolongation of the northeasterly line of James Street, change the grade elevation from 47.00 feet to 48.84 feet; at a point on the southeasterly line of Rosecrans Street distant 79.80 feet northeasterly from the intersection of the southeasterly line of Rosecrans Street with the southeasterly prolongation of the northeasterly line of James Street, change the grade elevation from 45.80 feet to 46.92 feet.

At the intersection of the southeasterly line of Rosecrans Street with the southeasterly prolongation of the southwesterly line of Kingsley Street, change the grade elevation from 44.00 feet to 44.48 feet; at the intersection of the northwesterly line of Rosecrans Street with the southwesterly line of Kingsley Street, the grade elevation to remain at 46.00 feet; at the intersection of the northwesterly line of Rosecrans Street with the northeasterly line of Kingsley Street, the grade elevation to remain at 45.00 feet; at the intersection of the southeasterly line of Rosecrans Street with the southeasterly prolongation of the northeasterly line of Kingsley Street, change the grade elevation from 43.00 feet to 43.06 feet.

At the intersection of the southeasterly line of Rosecrans Street with the southwesterly line of Lytton Street, the grade elevation to remain at 39.00 feet; at the intersection of the northwesterly line of Rosecrans Street with the southwesterly line of Lytton Street, the grade elevation to remain at 41.00 feet.

2. CANON STREET

At the intersection of the northeasterly line of Canon Street with the northwesterly line of Locust Street, the grade elevation to remain at 30.50 feet; at the intersection of the southwesterly line of Canon Street with the southwesterly prolongation of the northwesterly line of Locust Street, the grade elevation to remain at 31.00 feet; at the intersection of the southwesterly line of Canon Street with the southwesterly prolongation of the southeasterly line of Locust Street, change the grade elevation from 29.50 feet to 29.25 feet; at the intersection of the northeasterly line of Canon Street with the southeasterly line of Locust Street, change the grade elevation from 28.50 feet to 29.00 feet.

line of Locust Street, change the grade elevation from 28.50 feet to 29.00 feet. At the intersection of the northeasterly line of Canon Street with the westerly line of New Roseville, according to the map thereof No. 476 on file in the office of the County Recorder of San Diego County, California, change the grade elevation from 26.00 feet to 26.77 feet; at a point on the northeasterly line of Canon Street distant 14.00 feet northwesterly from the intersection of the northeasterly line of Canon Street with the northwesterly line of Rosecrans Street, change the grade elevation from 20.38 feet to 20.90 feet.

At the intersection of the southwesterly line of Canon Street with the westerly line of said New Roseville, change the grade elevation from 26.00 feet to 26.48 feet; at the intersection of the southwesterly line of Canon Street with the southwesterly prolongation of the northwesterly line of Rosecrans Street, change the grade elevation from 20.80 feet to 21.30 feet.

At the intersection of the southwesterly line of Canon Street with the northwesterly line of Rosecrans Street, change the grade elevation from 20.00 feet to 20.65 feet at the intersection of the northeasterly line of Canon Street with the northwesterly line of Rosecrans Street, change the grade elevation from 20.00 feet to 20.59 feet; at the intersection of the northeasterly line of Canon Street with the southeasterly line of Rosecrans Street, change the grade elevation from 19.00 feet to 19.06 feet; at a point on the northeasterly line of Canon Street distant 14.00 feet southeasterly from the intersection of the northeasterly line of Canon Street with the southeasterly from the intersection of the northeasterly line of Canon Street with the southeasterly line of Rosecrans Street, change the grade elevation from 18.63 feet to 18.72 feet.

At the intersection of the southwesterly line of Canon Street with the southeasterly line of Rosecrans Street, change the grade elevation from 19.00 feet to 19.50 feet.

At a point on the southwesterly line of Canon Street distant 150.00 feet southeasterly from the intersection of the southwesterly line of Canon Street with the southeasterly line of Rosecrans Street, change the grade elevation from 15.00 feet to 15.20 feet.

At the intersection of the southwesterly line of Canon Street with the northwesterly line of Scott Street, change the grade elevation from 11.00 feet to 11.20 feet; at the intersection of the southwesterly line of Canon Street with the southeasterly line of Scott Street, the grade elevation to remain at 10.50 feet; at the intersection of the northeasterly line of Canon Street with the northwesterly line of Scott Street, the grade elevation to remain at 11.00 feet; at the intersection of the northeasterly line of Canon Street with the southeasterly line of Scott Street, the grade elevation to remain at 10.50 feet.

3. ADDISON STREET

At the intersection of the southwesterly line of Addison Street with the northwesterly line of Locust Street, the grade elevation to remain at 30.50 feet; at the intersection of the northeasterly line of Addison Street with the northwesterly line of Locust Street, the grade elevation to remain at 30.50 feet.

At the intersection of the northeasterly line of Addison Street with the southeasterly line of Locust Street, change the grade elevation from 29.50 feet to 28.40 feet; at a point on the northeasterly line of Addison Street distant 12.50 feet southeasterly from the intersection of the northeasterly line of Addison Street with the southeasterly line of Locust Street, change the grade elevation from 29.07 feet to 28.10 feet; at a point on the northeasterly line of Addison Street distant 12.50 feet southeasterly from the last named point, change the grade elevation from 28.66 feet to 27.80 feet; at a point on the northeasterly line of Addison Street distant 248.00 feet southeasterly from the last named point, change the grade elevation from 20.40 feet to 20.60 feet; at a point on the northeasterly line of Addison Street distant 13.50 feet southeasterly from the last named point, change the grade elevation from 20.40 feet to 20.60 feet; at a point on the northeasterly line of Addison Street distant 13.50 feet southeasterly from the last named point, change the grade elevation from 20.40 feet southeasterly from the last named point, easterly line of Addison Street distant 13.50 feet southeasterly from the last named point, change the grade elevation from 19.95 feet to 20.22 feet.

At the intersection of the southwesterly line of Addison Street with the southeasterly line of Locust Street, change the grade elevation from 29.50 feet to 28.70 feet; at a point on the southwesterly line of Addison Street distant 12.50 feet southeasterly from the intersection of the southwesterly line of Addison Street with the southeasterly line of Locust Street, change the grade elevation from 29.07 feet to 28.40 feet; at a point on the southwesterly line of Addison Street distant 12.50 feet southeasterly from the last named point, change the grade elevation from 28.66 feet to 28.00 feet; at a point on the southwesterly line of Addison Street distant 248.00 feet southeasterly from the last named point change the grade elevation from 20.40 feet to 20.60 feet; at a point on the southwesterly line of Addison Street distant 13.50 feet southeasterly from the last named point, change the grade elevation from 19.95 feet to 20.27 feet. At the intersection of the southwesterly line of Addison Street with the northwesterly line of Rosecrans Street, change the grade elevation from 19.50 feet to 19.97 feet at the intersection of the northeasterly line of Addison Street with the northwesterly line of Rosecrans Street, change the grade elevation from 19.50 feet to 19.86 feet. At the intersection of the northeasterly line of Addison Street with the southeasterly line of Rosecrans Street, change the grade elevation from 18.50 feet to 18.72 feet at a point on the northeasterly line of Addison Street distant 13.50 feet southeasterly from the intersection of the northeasterly line of Addison Street with the southeasterly line of Rosecrans Street, change the grade elevation from 18.10 feet to 18.43 feet; at a point on the northeasterly line of Addison Street distant 13.50 feet southeasterly from the last named point, change the grade elevation from 17.69 feet to 18.10 feet; at a point on the northeasterly line of Addison Street distant 248.00 feet southeasterly from the last named point, change the grade elevation from 10.25 feet to 11.00 feet; at a point on the north-easterly line of Addison Street distant 12.50 feet southeasterly from the last named point, change the grade elevation from 9.88 feet to 10.60 feet. At the intersection of the southwesterly line of Addison Street with the southeasterly line of Rosecrans Street, change the grade elevation from 18.50 feet to 19.06 feet at a point on the southwesterly line of Addison Street distant 13,50 feet southeasterly from the intersection of the southwesterly line of Rosecrans Street, "change the grade elevation from 18.14 feet to 18.50 feet; at a point on the southwesterly line of Addison Street distant 13.50 feet southeasterly from the last named point, change the grade elevation from 17.78 feet to 18.20 feet; at a point on the southwesterly line of Addison Street distant 248.00 feet southeasterly from the last named point, change the grade elevation from 11.17

feet to 11.64 feet; at a point on the southwesterly line of Addison Street distant 12.50 feet southeasterly from the last named point, change the grade elevation from 10.83 feet to 11.27 feet.

411

At the intersection of the southwesterly line of Addison Street with the northwesterly line of Scott Street, change the grade elevation from 10.50 feet to 10.90 feet; at the intersection of the northeasterly line of Addison Street with the northwesterly line of Scott Street, change the grade elevation from 9.50 feet to 10.25 feet.

At the intersection of the northeasterly line of Addison Street with the southeasterly line of Scott Street, change the grade elevation from 8.50 feet to 8.85 feet; at a point on the northeasterly line of Addison Street distant 12.50 feet southeasterly from the intersection of the northeasterly line of Addison Street with the southeasterly line of Scott Street, change the grade elevation from 8.23 feet to 8.70 feet; at a point on the northeasterly line of Addison Street distant 12.50 feet southeasterly from the last named point, change the grade elevation from 7.96 feet to 8.40 feet; at a point on the northeasterly line of Addison Street distant 250.00 feet southeasterly from the last named point, change the grade elevation from 2.54 feet to 2.70 feet; at a point on the northeasterly line of Addison Street distant 12.50 feet southeasterly from the last named point, change the grade elevation from 2.54 feet to 2.70 feet; at a point on the northeasterly line of Addison Street distant 12.50 feet southeasterly from the last named point, change the grade elevation from 2.54 feet to 2.70 feet; at a point on the northeasterly line of Addison Street distant 12.50 feet southeasterly from the last named point, change the grade elevation from 2.27 feet to 2.45 feet.

At the intersection of the southwesterly line of Addison Street with the southeasterly line of Scott Street, change the grade elevation from 9.50 feet to 9.60 feet; at a point on the southwesterly line of Addison Street distant 12.50 feet southeasterly from the intersection of the southwesterly line of Addison Street with the southeasterly line of Scott Street, change the grade elevation from 9.19 feet to 9.24 feet; at a point on the southwesterly line of Addison Street distant 12.50 feet southeasterly from the last named point, the grade elevation to remain at 8.88 feet; at a point on the southwesterly line of Addison Street distant 250.00 feet southeasterly from the last named point, change the grade elevation from 2.62 feet to 2.72 feet; at a point on the southwesterly line of Addison Street distant 12.50 feet southeasterly from the last named point, change the grade elevation from 2.62 feet to 2.72 feet; at a point on the southwesterly line of Addison Street distant 12.50 feet southeasterly from the last named point, change the grade elevation from 2.31 feet to 2.41 feet.

At the intersection of the southwesterly line of Addison Street with the northwesterly line of Shafter Street, change the grade elevation from 2.00 feet to 2.20 feet; at the intersection of the northeasterly line of Addison Street with the northwesterly line of Shafter Street, change the grade elevation from 2.00 feet to 2.25 feet.

At the intersection of the northeasterly line of Addison Street with the southeasterly line of Shafter Street, change the grade elevation from 1.50 feet to 1.40 feet; at a point on the northeasterly line of Addison Street distant 12.50 feet southeasterly from the intersection of the northeasterly line of Addison Street with the southeasterly line of Shafter Street, change the grade elevation from 1.38 feet to 1.30 feet; at a point on the northeasterly line of Addison Street distant 12.50 feet southeasterly from the last named point, the grade elevation to remain at 1.25 feet.

At the intersection of the southwesterly line of Addison Street with the southeasterly line of Shafter Street, the grade elevation to remain at 1.50 feet; at a point on the southwesterly line of Addison Street distant 12.50 feet southeasterly from the intersection of the southwesterly line of Addison Street with the southeasterly line of Shafter Street, change the grade elevation from 1.38 feet to 1.35 feet; at a point on the southwesterly line of Addison Street distant 12.50 feet southeasterly from the last named point, the grade elevation to remain at 1.25 feet.

4. BYRON STREET

At the intersection of the southwesterly line of Byron Street with the northwesterly line of Locust Street, the grade elevation to remain at 28.00 feet; at the intersection of the northeasterly line of Byron Street with the northwesterly line of Locust Street, the grade elevation to remain at 27.00 feet.

At the intersection of the northeasterly line of Byron Street with the southeasterly line of Locust Street, change the grade elevation from 26.00 feet to 26.20 feet; at a point on the northeasterly line of Byron Street distant 12.50 feet southeasterly from the intersection of the northeasterly line of Byron Street with the southeasterly line of Locust Street, change the grade elevation from 25.69 feet to 26.05 feet; at a point on the northeasterly line of Byron Street distant 12.50 feet southeasterly from the last named point, change the grade elevation from 25.38 feet to 25.80 feet; at a point on the northeasterly line of Byron Street distant 248.00 feet southeasterly from the last named point, change the grade elevation from 19.18 feet to 18.80 feet; at a point on the northeasterly line of Byron Street distant 13.50 feet southeasterly from the last named point, change the grade elevation from 19.18 feet to 18.80 feet; at a point on the northeasterly line of Byron Street distant 13.50 feet southeasterly from the last named point, change the grade elevation from 18.84 feet to 18.40 feet.

At the intersection of the southwesterly line of Byron Street with the southeasterly line of Locust Street, change the grade elevation from 27.00 feet to 26.85 feet; at a point on the southwesterly line of Byron Street distant 12.50 feet southeesterly from the intersection of the southwesterly line of Byron Street with the southeasterly line of Locust Street, change the grade elevation from 26.61 feet to 26655 feet; at a point on the southwesterly line of Byron Street distant 12.50 feet southeasterly from the last named point change the grade elevation from 26.21 feet to 26.20 feet; at a point on the southwesterly line of Byron Street distant 248.00 feet southeasterly from the last named point, change the grade elevation from 18.36 feet to 19.30 feet; at a point on the southwesterly line of Byron Street distant 13.50 feet southeasterly from the last named point, change the grade elevation from 17.93 feet to 19.00 feet. At the intersection of the southwesterly line of Byron Street with the northwesterly line of Rosecrans Street, change the grade elevation from 17.50 feet to 18.69 feet at the intersection of the northeasterly line of Byron Street with the northwesterly line of Rosecrans Street, change the grade elevation from 18.50 feet to 18.05 feet. At the intersection of the northeasterly line of Byron Street with the southeasterly line of Rosecrans Street, change the grade elevation from 17.50 feet to 16.80 feet at a point on the northeasterly line of Byron Street distant 13.50 feet southeasterly from the the intersection of the northeasterly line of Byron Street with the southeasterly line of Rosecrans Street, change the grade elevation from 17.04 feet to 16.60 feet; at a point on the northeasterly line of Byron Street distant 13.50 feet southeasterly from the last named point, change the grade elevation from 16.59 feet to 16.30 feet; at a point on the northeasterly line of Byron Street distant 248.00 feet southeasterly from the last named point, change the grade elevation from 8.33 feet to 8.50 feet; at a point on the northeasterly line of Byron Street distant 12.50 feet southeasterly from the last named point, change the grade elevation from 7.92 feet to 8.10 feet. At the intersection of the southwesterly line of Byron Street with the southeasterly line of Rosecrans Street, change the grade elevation from 16.50 feet to 17.60 feet; at a point on the southwesterly line of Byron Street distant 13.50 feet southeasterly from the intersection of the southwesterly line of Byron Street with the southeasterly line of Rosecrans Street, change the grade elevation from 16.10 feet to 17.08 feet; at a point on the southwesterly line of Byron Street distant 13.50 feet southeasterly from the last named point, change the grade elevation from 15.69 feet to 16.60 feet; at a point on the southwesterly line of Byron Street distant 248.00 feet southeasterly from the last named point, change the grade elevation from 8.25 feet to 8.60 feet; at a point on the south-westerly line of Byron Street distant 12.50 feet southeasterly from the last named point,

(

change the grade elevation from 7.88 feet to 8.25 feet.

At the intersection of the southwesterly line of Byron Street with the northwesterly line of Scott Street, change the grade elevation from 7.50 feet to 8.00 feet; at the intersection of the northeasterly line of Byron Street with the northwesterly line of Scott Street, change the grade elevation from 7.50 feet to 7.80 feet.

At the intersection of the northeasterly line of Byron Street with the southeasterly line of Scott Street, the grade elevation to remain at 6.50 feet; at a point on the northeasterly line of Byron Street distant 12.50 feet southeasterly from the intersection of the northeasterly line of Byron Street with the southeasterly line of Scott Street, change the grade elevation from 6.29 feet to 6.35 feet; at a point on the northeasterly line of Byron Street distant 12.50 feet southeasterly from the last named point, change the grade elevation from 6.08 feet to 6.20 feet.

At the intersection of the southwesterly line of Byron Street with the southeasterly line of Scott Street, change the grade elevation from 6.50 feet to 6.55 feet; at a point on the southwesterly line of Byron Street distant 12.50 feet southeasterly from the intersection of the southwesterly line of Byron Street with the southeasterly line of Scott Street, change the grade elevation from 6.29 feet to 6.39 feet; at a point on the southwesterly line of Byron Street distant 12.50 feet southeasterly from the last named point, change the grade elevation from 6.08 feet to 6.20 feet.

At the intersection of the southwesterly line of Byron Street with the northwesterly line of Shafter Street, the grade elevation to remain at 1.50 feet; at the intersection of the northeasterly line of Byron Street with the northwesterly line of Shafter Street, the grade elevation to remain at 1.50 feet.

5. CARLETON STREET

At a point on the northeasterly line of Carleton Street distant 25.00 feet northwesterly from the intersection of the northeasterly line of Carleton Street with the northwesterly line of Locust Street, the grade elevation to remain at 21.22 feet; at a point on the northeasterly line of Carleton Street distant 12.50 feet southeasterly from the last named point, change the grade elevation from 21.12 feet to 21.00 feet.

At a point on the southwesterly line of Carleton Street distant 25.00 feet northwesterly from the intersection of the southwesterly line of Carleton Street with the northwesterly line of Locust Street, the grade elevation to remain at 22.27 feet; at a point on the southwesterly line of Carleton Street distant 12.50 feet southeasterly from the last named point, change the grade elevation from 22.12 feet to 22.13 feet.

At the intersection of the southwesterly line of Carleton Street with the northwesterly line of Locust Street, the grade elevation to remain at 22.00 feet; at the intersection of the northeasterly line of Carleton Street with the northwesterly line of Locust Street, change the grade elevation from 21.00 feet to 20.70 feet.

At the intersection of the northeasterly line of Carleton Street with the southeasterly line of Locust Street, change the grade elevation from 20.00 feet to 19.70 feet; at a point on the northeasterly line of Carleton Street distant 12.50 feet southeasterly from the intersection of the northeasterly line of Carleton Street with the southeasterly line of Locust Street, change the grade elevation from 19.73 feet to 19.60 feet; at a point on the northeasterly line of Carleton Street distant 12.50 feet southeasterly from the last named point, the grade elevation to remain at 19.46 feet; at a point on the northeasterly line of Carleton Street distant 248.00 feet southeasterly from the last named point, change the grade elevation from 14.08 feet to 14.18 feet; at a point on the northeasterly line of Carleton Street distant 13.50 feet southeasterly from the last named point, change the grade elevation from 13.79 feet to 13.90 feet.

At the intersection of the southwesterly line of Carleton Street with the southeasterly line of Locust Street, the grade elevation to remain at 21.00 feet; at a point on the southwesterly line of Carleton Street distant 12.50 feet southeasterly from the intersection of the southwesterly line of Carleton Street with the southeasterly line of Locust Street, change the grade elevation from 20.73 feet to 20.70 feet; at a point on the southwesterly line of Carleton Street distant 12.50 feet southeasterly from the last named point, change the grade elevation from 20.46 feet to 20.50 feet; at a point on the southwesterly line of Carleton Street distant 248.00 feet southeasterly from the last named point, the grade elevation to remain at 15.08 feet; at a point on the southwesterly line of Carleton Street distant 13.50 feet southeasterly from the last named point, change the grade elevation from 14.79 feet to 14.87 feet.

At the intersection of the southwesterly line of Carleton Street with the northwesterly line of Rosecrans Street, change the grade elevation from 14.50 feet to 14.77 feet; at the intersection of the northeasterly line of Carleton Street with the northwesterly line of Rosecrans Street, change the grade elevation from 13.50 feet to 13.58 feet.

At the intersection of the northeasterly line of Carleton Street with the southeasterly line of Rosecrans Street, the grade elevation to remain at 12.50 feet; at a point on the mortheasterly line of Carleton Street distant 27.00 feet southeasterly from the intersection of the northeasterly line of Carleton Street with the southeasterly line of Rosecrans Street, change the grade elevation from 11.92 feet to 12.11 feet; at a point on the northeasterly line of Carleton Street distant 248.00 feet southeasterly from the last named point, change the grade elevation from 6.54 feet to 6.56 feet; at a point on the northeasterly line of Carleton Street distant 12.50 feet southeasterly from the last named point, change the grade elevation from 6.27 feet to 6.42 feet. At the intersection of the southwesterly line of Carleton Street with the southeasterly line of Rosecrans Street, change the grade elevation from 13.50 feet to 13.60 feet at a point on the southwesterly line of Carleton Street distant 13.50 feet southeasterly from the intersection of the southwesterly line of Carleton Street with the southeasterly line of Rosecrans Street, change the grade elevation from 13.18 feet to 13.23 feet; at a point on the southwesterly line of Carleton Street distant 13.50 feet southeasterly from the last named point, change the grade elevation from 12.87 feet to 12.89 feet; at a point on the southwesterly line of Carleton Street distant 248.00 feet southeasterly from the last named point, change the grade elevation from 7.08 feet to 7.12 feet; at a point on the southwesterly line of Carleton Street distant 12.50 feet southeasterly from the last named point, change the grade elevation from 6.79 feet to 6.97 feet. At the intersection of the southwesterly line of Carleton Street with the northwesterly line of Scott Street, change the grade elevation from 6.50 feet to 6.82 feet; at the intersection of the northeasterly line of Carleton Street with the northwesterly line of Scott Street, change the grade elevation from 6.00 feet to 6.34 feet. At the intersection of the northeasterly line of Carleton Street with the southeasterly line of Scott Street, change the grade elevation from 5.00 feet to 4.96 feet; at a point on the northeasterly line of Carleton Street distant 12.50 feet southeasterly from the intersection of the northeasterly line of Carleton Street with the southeasterly line of Scott Street, change the grade elevation from 4.83 feet to 4.87 feet; at a point on the northeasterly line of Carleton Street distant 12.50 feet southeasterly from the last named point, the grade elevation to remain at 4.68 feet.

At the intersection of the southwesterly line of Carleton Street with the southeasterly line of Scott Street, change the grade elevation from 5.50 feet to 5.73 feet; at a point on the southwesterly line of Carleton Street distant 12.50 feet southeasterly from the intersection of the southwesterly line of Carleton Street with the southeasterly line of Scott Street, change the grade elevation from 5.31 feet to 5.55 feet; at a point on the southwesterly line of Carleton Street distant 12.50 feet southeasterly from the last named point, the grade elevation to remain at 5.22 feet.

6. DICKENS STREET

At a point on the northeasterly line of Dickens Street distant 120.00 feet northwesterly from the intersection of the northeasterly line of Dickens Street with the northwesterly line of Rosecrans Street, the grade elevation to remain at 11.27 feet; at a point on the northeasterly line of Dickens Street distant 20.00 feet southeasterly from the last named point, change the grade elevation from 10.87 feet to 10.92 feet; at a point on the northeasterly line of Dickens Street distant 20.00 feet southeasterly from the last named point, change the grade elevation from 10.47 feet to 10.67 feet; at a point on the northeasterly line of Dickens Street distant 53.00 feet southeasterly from the last named point, change the grade elevation from 9.40 feet to 10.14 feet; at a point on the northeasterly line of Dickens Street distant 13.50 feet southeasterly from the last named point, change the grade elevation from 9.40 feet to 10.14 feet; at a point on the northeasterly line of Dickens Street distant 13.50 feet southeasterly from the last named point, change the grade elevation from 9.14 feet to 10.00 feet.

At a point on the southwesterly line of Dickens Street distant 120.00 feet northwesterly from the intersection of the southwesterly line of Dickens Street with the northwesterly line of Rosecrans Street, the grade elevation to remain at 11.77 feet; at a point on the southwesterly line of Dickens Street distant 20.00 feet southeasterly from the last named point, change the grade elevation from 11.37 feet to 11.42 feet; at a point on the southwesterly line of Dickens Street distant 20.00 feet southeasterly from the last named point, change the grade elevation from 10.97 feet to 11.17 feet; at a point on the southwesterly line of Dickens Street distant 53.00 feet southeasterly from the last named point, change the grade elevation from 10.97 feet to 10.64 feet; at a point on the southwesterly line of Dickens Street distant 53.00 feet southeasterly from the last named point, change the grade elevation from 9.90 feet to 10.64 feet; at a point on the southwesterly line of Dickens Street distant 13.50 feet southeasterly from the last named point, change the grade elevation from 9.80 feet to 10.57 feet.

At the intersection of the southwesterly line of Dickens Street with the northwesterly line of Rosecrans Street, change the grade elevation from 9.85 feet to 10.60 feet; at the intersection of the northeasterly line of Dickens Street with the northwesterly line of Rosecrans Street, change the grade elevation from 8.87 feet to 9.85 feet.

of Rosecrans Street, change the grade elevation from 8.87 feet to 9.85 feet. At the intersection of the northeasterly line of Dickens Street with the southeasterly line of Rosecrans Street, change the grade elevation from 8.08 feet to 8.38 feet; at a point on the northeasterly line of Dickens Street distant 13.50 feet southeasterly from the intersection of the northeasterly line of Dickens Street with the southeasterly line of Rosecrans Street, change the grade elevation from 8.05 feet to 8.14 feet; at a point on the northeasterly line of Dickens Street distant 13.50 feet southeasterly from the point, the grade elevation to remain at 7.90 feet.

At the intersection of the southwesterly line of Dickens Street with the southeasterly line of Rosecrans Street, change the grade elevation from 9.01 feet to 9.15 feet; at a point on the southwesterly line of Dickens Street distant 13.50 feet southeasterly from the intersection of the southwesterly line of Dickens Street with the southeasterly line of Rosecrans Street, the grade elevation to remain at 8.70 feet; at a point on the southwesterly line of Dickens Street distant 13.50 feet southeasterly from the last named point, the grade elevation to remain at 8.40 feet.

7. EMERSON STREET

At the intersection of the northeasterly line of Emerson Street with the southeasterly line of Locust Street, the grade elevation to remain at 10.00 feet; at a point on the northeasterly line of Emerson Street distant 273.00 feet southeasterly from the intersection of the northeasterly line of Emerson Street with the southeasterly line of Locust Street, change the grade elevation from 4.54 feet to 5.96 feet; at a point on the northeasterly line of Emerson Street distant 13.50 feet southeasterly from the last named point, change the grade elevation from 4.27 feet to 5.80 feet.

At the intersection of the southwesterly line of Emerson Street with the southeasterly line of Locust Street, the grade elevation to remain at 11.00 feet; at a point on the southwesterly line of Emerson Street distant 273.00 feet southeasterly from the intersection of the southwesterly line of Emerson Street with the southeasterly line of Locust Street, change the grade elevation from 5.54 feet to 6.96 feet; at a point on the southwesterly line of Emerson Street distant 13.50 feet southeasterly from the last named point, change the grade elevation from 5.27 feet to 6.84 feet.

change the grade elevation from 5.27 feet to 6.84 feet. At the intersection of the southwesterly line of Emerson Street with the northwesterly line of Rosecrans Street, change the grade elevation from 5.00 feet to 6.84 feet; at the intersection of the northeasterly line of Emerson Street with the northwesterly line of Rosecrans Street, change the grade elevation from 4.00 feet to 5.75 feet.

At the intersection of the northeasterly line of Emerson Street with the southeasterly line of Rosecrans Street, change the grade elevation from 3.00 feet to 4.57 feet; at a point on the northeasterly line of Emerson Street distant 13.50 feet southeasterly from the intersection of the northeasterly line of Emerson Street with the southeasterly line of Rosecrans Street, change the grade elevation from 2.91 feet to 4.37 feet; at a point on the northeasterly line of Emerson Street distant 13.50 feet southeasterly from the last named point, change the grade elevation from 2.82 feet to 4.10 feet; at a point on the northeasterly line of Emerson Street distant 73.00 feet southeasterly from the last named point, change the grade elevation from 2.33 feet to 2.61 feet; at a point on the northeasterly line of Emerson Street distant 20.00 feet southeasterly from the last named point, change the grade elevation from 2.20 feet to 2.29 feet; at a point on the northeasterly line of Emerson Street distant 20.00 feet southeasterly from the last named point, change the grade elevation from 2.07 feet to 2.12 feet. At the intersection of the southwesterly line of Emerson Street with the southeasterly line of Rosecrans Street, change the grade elevation from 4.00 feet to 5.54 feet; at a point on the southwesterly line of Emerson Street distant 13.50 feet southeasterly from the intersection of the southwesterly line of Emerson Street with the southeasterly line of Rosecrans Street, change the grade elevation from 3.86 feet to 5.20 feet; at a point on the southwesterly line of Emerson Street distant 13.50 feet southeasterly from the last named point, change the grade elevation from 3.73 feet to 4.89 feet; at a point on the southwesterly line of Emerson Street distant 73.00 feet southeasterly from the last named point, change the grade elevation from 3.00 feet to 3.25 feet; at a point on the southwesterly line of Emerson Street distant 20.00 feet southeasterly from the last named point, change the grade elevation from 2.80 feet to 2.88 feet; at a point on the southwesterly line of Emerson Street distant 20.00 feet southeasterly from the last named point, change the grade elevation from 2.60 feet to 2.66 feet. At the intersection of the southwesterly line of Emerson Street with the northwesterly line of Scott Street, change the grade elevation from 1.00 feet to 1.50 feet; at the intersection of the northeasterly line of Emerson Street with the northwesterly line of Scott Street, change the grade elevation from 1.00 feet to 1.50 feet; at the intersection of the northeasterly line of Emerson Street with the southeasterly line of Scott Street,

change the grade elevation from 0.50 feet to 1.00 feet; at the intersection of the southwesterly line of Emerson Street with the southeasterly line of Scott Street, change the grade elevation from 0.50 feet to 1.00 feet.

8. FENELON STREET

At a point on the northeasterly line of Fenelon Street distant 70.00 feet northwesterly from the intersection of the northeasterly line of Fenelon Street with the northwesterly line of Rosecrans Street, the grade elevation to remain at 3.71 feet; at a point on the northeasterly line of Fenelon Street distant 20.00 feet southeasterly from the last named point, change the grade elevation from 3.08 feet to 3.13 feet; at a point on the northeasterly line of Fenelon Street distant 23.00 feet southeasterly from the last named point, change the grade elevation from 2.35 feet to 3.08 feet; at a point on the northeasterly line of Fenelon Street distant 13.50 feet southeasterly from the last named point, change the grade elevation from 1.93 feet to 3.08 feet.

At a point on the southwesterly line of Fenelon Street distant 70.00 feet northwesterly from the intersection of the southwesterly line of Fenelon Street with the northwesterly line of Rosecrans Street, the grade elevation to remain at 4.10 feet; at a point on the southwesterly line of Fenelon Street distant 20.00 feet southeasterly from the last named point, change the grade elevation from 3.50 feet to 3.55 feet; at a point on the southwesterly line of Fenelon Street distant 23.00 feet southeasterly from the last named point, change the grade elevation from 2.81 feet to 3.32 feet; at a point on the southwesterly line of Fenelon Street distant 13.50 feet southeasterly from the last named point, change the grade elevation from 2.41 feet to 3.41 feet.

At the intersection of the southwesterly line of Fenelon Street with the northwesterly line of Rosecrans Street, change the grade elevation from 2.00 feet to 3.53 feet; at the intersection of the northeasterly line of Fenelon Street with the northwesterly line of Rosecrans Street, change the grade elevation from 1.50 feet to 3.08 feet.

At the intersection of the northeasterly line of Fenelon Street with the southeasterly line of Rosecrans Street, change the grade elevation from 0.50 feet to 2.88 feet; at a point on the northeasterly line of Fenelon Street distant 13.50 feet southeasterly from the intersection of the northeasterly line of Fenelon Street with the southeasterly line of Rosecrans Street, change the grade elevation from 0.48 feet to 2.74 feet; at a point on the northeasterly line of Fenelon Street distant 13.50 feet southeasterly from the last named point, change the grade elevation from 0.46 feet to 2.61 feet.

At the intersection of the southwesterly line of Fenelon Street with the southeasterly line of Rosecrans Street, change the grade elevation from 0.50 feet to 2.70 feet; at a point on the southwesterly line of Fenelon Street distant 13.50 feet southeasterly from the intersection of the southwesterly line of Fenelon Street with the southeasterly line of Rosecrans Street, change the grade elevation from 0.48 feet to 2.56 feet; at a point on the southwesterly line of Fenelon Street distant 13.50 feet southeasterly from the last named point, change the grade elevation from 0.46 feet to 2.43 feet.

At the intersection of the southwesterly line of Fenelon Street with the northwesterly line of Scott Street, the grade elevation to remain at 0.00 feet; at the intersection of the northeasterly line of Fenelon Street with the northwesterly line of Scott Street, the grade elevation to remain at 0.00 feet.

9. GARRISON STREET

At a point on the northeasterly line of Garrison Street distant 80.00 feet northwesterly from the intersection of the northeasterly line of Garrison Street with the northwesterly line of Rosecrans Street, the grade elevation to remain at 3.40 feet; at a point on the northeasterly line of Garrison Street distant 20.00 feet southeasterly from the last named point, change the grade elevation from 2.80 feet to 2.95 feet; at a point on the northeasterly line of Garrison Street distant 20.00 feet southeasterly from the last named point, change the grade elevation from 2.20 feet to 2.83 feet; at a point on the northeasterly line of Garrison Street distant 13.00 feet southeasterly from the last named point, change the grade elevation from 1.81 feet to 2.87 feet; at a point on the northeasterly line of Garrison Street distant 13.50 feet southeasterly from the last named point, change the grade elevation from 1.40 feet to 2.89 feet.

At a point on the southwesterly line of Garrison Street distant 80.00 feet northwesterly from the intersection of the southwesterly line of Garrison Street with the northwesterly line of Rosecrans Street, the grade elevation to remain at 3.40 feet; at a point on the southwesterly line of Garrison Street distant 20.00 feet southeasterly from the last named point, change the grade elevation from 2.80 feet to 2.90 feet; at a point on the southwesterly line of Garrison Street distant 20.00 feet southeasterly from the last named point change the grade elevation from 2.20 feet to 2.70 feet; at a point on the southwesterly line of Garrison Street distant 13.00 feet southeasterly from the last named point, change the grade elevation from 1.81 feet to 2.65 feet; at a point on the southwesterly line of Garrison Street distant 13.50 feet southeasterly from the last named point, change the grade elevation from 1.40 feet to 2.67 feet. At the intersection of the southwesterly line of Garrison Street with the northwesterly line of Rosecrans Street, change the grade elevation from 1.00 feet to 2.68 feet; at the intersection of the northeasterly line of Garrison Street with the northwesterly line of Rosecrans Street, change the grade elevation from 1.00 feet to 2.93 feet; at the intersection of the northeasterly line of Garrison Street with the southeasterly line of Rosecrans Street, change the grade elevation from 0.00 feet to 2.78 feet; at the intersection of the southwesterly line of Garrison Street with the southeasterly line of Rosecrans Street, change the grade elevation from 0.00 feet to 2.56 feet.

10. HUGO STREET

At a point on the northeasterly line of Hugo Street distant 275.00 feet northwesterly from the intersection of the northeasterly line of Hugo Street with the northwesterly line of Rosecrans Street, the grade elevation to remain at 9.80 feet; at a point on the northeasterly line of Hugo Street distant 248.00 feet southeasterly from the last named point, change the grade elevation from 2.40 feet to 3.79 feet; at a point on the northeasterly line of Hugo Street distant 13.50 feet southeasterly from the last named point, change the grade elevation from 2.05 feet to 3.53 feet.

At a point on the southwesterly line of Hugo Street distant 275.00 feet northwesterly from the intersection of the southwesterly line of Hugo Street with the northwesterly line of Rosecrans Street, the grade elevation to remain at 9.80 feet; at a point on the southwesterly line of Hugo Street distant 248.00 feet southeasterly from the last named point, change the grade elevation from 2.40 feet to 3.75 feet; at a point on the southwesterly line of Hugo Street distant 13.50 feet southeasterly from the last named point, change the grade elevation from 2.48 feet.

At the intersection of the southwesterly line of Hugo Street with the northwesterly line of Rosecrans Street, change the grade elevation from 1.73 feet to 3.35 feet; at the intersection of the northeasterly line of Hugo Street with the northwesterly line of Rosecrans Street, change the grade elevation from 1.75 feet to 3.44 feet; at the intersection of the northeasterly line of Hugo Street with the southeasterly line of Rosecrans Street change the grade elevation from 0.79 feet to 3.21 feet; at the intersection of the southwesterly line of Hugo Street with the southeasterly line of Rosecrans Street, change the grade elevation from 0.75 feet to 3.09 feet.

11. INGELOW STREET

At a point on the northeasterly line of Ingelow Street distant 275.00 feet northwesterly from the intersection of the northeasterly line of Ingelow Street with the northwesterly line of Rosecrans Street, the grade elevation to remain at 8.70 feet; at a point on the northeasterly line of Ingelow Street distant 248.00 feet southeasterly from the last named point, change the grade elevation from 3.00 feet to 4.19 feet; at a point on the northeasterly line of Ingelow Street distant 13.50 feet southeasterly from the last named point, change the grade elevation from 2.73 feet to 4.00 feet.

At a point on the southwesterly line of Ingelow Street distant 275.00 feet northwesterly from the intersection of the southwesterly line of Ingelow Street with the northwesterly line of Rosecrans Street, the grade elevation to remain at 9.00 feet; at a point on the southwesterly line of Ingelow Street distant 248.00 feet southeasterly from the last named point, change the grade elevation from 3.00 feet to 4.21 feet; at a point on the southwesterly line of Ingelow Street distant 13.50 feet southeasterly from the last named point, change the grade elevation from 2.70 feet to 4.00 feet.

At the intersection of the southwesterly line of Ingelow Street with the northwesterly line of Rosecrans Street, change the grade elevation from 2.35 feet to 3.87 feet; at the intersection of the northeasterly line of Ingelow Street with the northwesterly line of Rosecrans Street, change the grade elevation from 2.60 feet to 4.00 feet; at the intersection of the northeasterly line of Ingelow Street with the southeasterly line of Rosecrans Street, change the grade elevation from 1.81 feet to 3.80 feet; at the intersection of the southwesterly line of Ingelow Street with the southeasterly line of Rosecrans Street, change the grade elevation from 1.43 feet to 3.53 feet.

12. JARVIS STREET

At a point on the northeasterly line of Jarvis Street distant 27.00 feet northwesterly from the intersection of the northeasterly line of Jarvis Street with the northwesterly line of Rosecrans Street, the grade elevation to remain at 5.30 feet; at a point on the northeasterly line of Jarvis Street distant 13.50 feet southeasterly from the last named point, change the grade elevation from 5.10 feet to 5.28 feet.

At a point on the southwesterly line of Jarvis Street distant 27.00 feet northwesterly from the intersection of the southwesterly line of Jarvis Street with the northwesterly line of Rosecrans Street, the grade elevation to remain at 5.00 feet; at a point on the southwesterly line of Jarvis Street distant 13.50 feet southeasterly from the last named point, change the grade elevation from 4.82 feet to 4.94 feet.

At the intersection of the southwesterly line of Jarvis Street with the northwesterly line of Rosecrans Street, change the grade elevation from 4.65 feet to 5.04 feet; at the intersection of the northeasterly line of Jarvis Street with the northwesterly line of Rosecrans Street, change the grade elevation from 5.00 feet to 5.47 feet; at the intersection of the northeasterly line of Jarvis Street with the southeasterly line of Rosecrans Street, change the grade elevation from 4.30 feet to 5.52 feet; at the intersection of the southwesterly line of Jarvis Street with the southeasterly line of Rosecrans Street, change the grade elevation from 3.75 feet to 5.10 feet.

13. KEATS STREET

At a point on the northeasterly line of Keats Street distant 275.00 feet northwesterly from the intersection of the northeasterly line of Keats Street with the northwesterly line of Rosecrans Street, the grade elevation to remain at 10.80 feet; at a point on the northeasterly line of Keats Street distant 248.00 feet southeasterly from the last named point, change the grade elevation from 7.50 feet to 7.77 feet; at a point on the northeasterly line of Keats Street distant 13.50 feet southeasterly from the last named point, change the grade elevation from 7.33 feet to 7.65 feet.

At a point on the southwesterly line of Keats Street distant 275.00 feet northwesterly from the intersection of the southwesterly line of Keats Street with the northwesterly line of Rosecrans Street, the grade elevation to remain at 10.30 feet; at a point on the southwesterly line of Keats Street distant 248.00 feet southeasterly from the last named point, change the grade elevation from 7.00 feet to 7.27 feet; at a point on the southwesterly line of Keats Street distant 13.50 feet southeasterly from the last named point, change the grade elevation from 6.80 feet to 7.11 feet.

At the intersection of the southwesterly line of Keats Street with the northwesterly line of Rosecrans Street, change the grade elevation from 6.60 feet to 7.10 feet; at the intersection of the northeasterly line of Keats Street with the northwesterly line of Rosecrans Street, change the grade elevation from 7.20 feet to 7.68 feet. At the intersection of the northeasterly line of Keats Street with the southeasterly line of Rosecrans Street, change the grade elevation from 6.30 feet to 7.33 feet; at a point on the northeasterly line of Keats Street distant 13:50 feet southeasterly from the intersection of the northeasterly line of Keats Street with the southeasterly line of Rosecrans Street, change the grade elevation from 6.22 feet to 7.00 feet; at a point on the northeasterly line of Keats Street distant 13.50 feet southeasterly from the last named point, change the grade elevation from 6115 feet to 6.69 feet; at a point on the northeasterly line of Keats Street distant 248.00 feet southeasterly from the last named point, the grade elevation to remain at 1.30 feet. At the intersection of the southwesterly line of Keats Street with the southeasterly line of Rosecrans Street, change the grade elevation from 5.70 feet to 6.82 feet; at a point on the southwesterly line of Keats Street distant 13.50 feet southeasterly from the intersection of the southwesterly line of Keats Street with the southeasterly line of Rosecrans Street, change the grade elevation from 5.70 feet to 6.52 feet; at a point on the southwesterly line of Keats Street distant 13.50 feet southeasterly from the last named point, change the grade elevation from 5.65 feet to 6.26 feet; at a point on the southwesterly line of Keats Street distant 248.00 feet southeasterly from the last named point, the grade elevation to remain at 1.30 feet.

415

14. LOWELL STREET

At a point on the northeasterly line of Lowell Street distant 50.00 feet northwesterly from the intersection of the northeasterly line of Lowell Street with the northwesterly line of Rosecrans Street, the grade elevation to remain at 10.16 feet; at a point on the northeasterly line of Lowell Street distant 23.00 feet southeasterly from the last named point, change the grade elevation from 9.62 feet to 9.71 feet; at a point on the northeasterly line of Lowell Street distant 13.50 feet southeasterly from the last named point, change the grade elevation from 9.31 feet to 9.52 feet. At a point on the southwesterly line of Lowell Street distant 50.00 feet northwesterly from the intersection of the southwesterly line of Lowell Street with the northwesterly line of Rosecrans Street, the grade elevation to remain at 9.25 feet; at a point on the southwesterly line of Lowell Street distant 10.00 feet southeasterly from the last named point, change the grade elevation from 9.00 feet to 9.06 feet; at a point on the southwesterly line of Lowell Street distant 10.00 feet southeasterly from the last named point, change the grade elevation from 9.00 feet to 9.06 feet; at a point on the southwesterly line of Lowell Street distant 10.00 feet southeasterly from the last named point, change the grade elevation from 8.75 feet to 9.00 feet.

At the intersection of the southwesterly line of Lowell Street with the northwesterly line of Rosecrans Street, change the grade elevation from 8.00 feet to 9.00 feet; at the intersection of the northeasterly line of Lowell Street with the northwesterly line of Rosecrans Street, change the grade elevation from 9.00 feet to 9.51 feet.

At the intersection of the northeasterly line of Lowell Street with the southeasterly line of Rosecrans Street, change the grade elevation from 8.20 feet to 9.11 feet; at the intersection of the northeasterly line of Lowell Street with the northeasterly prolongation of the southeasterly line of Rosecrans Street, change the grade elevation from 7.88 feet to 9.11 feet; at a point on the northeasterly line of Lowell Street distant 13.50 feet southeasterly prolongation of the southeasterly line of Lowell Street distant 13.50 feet southeasterly prolongation of the southeasterly line of Rosecrans Street, change the grade elevation from 7.59 feet to 8.75 feet; at a point on the northeasterly line of Lowell Street distant 13.50 feet southeasterly from the last named point, change the grade elevation from 7.30 feet to 8.40 feet; at a point on the northeasterly line of Lowell Street distant 248.00 feet southeasterly from the last named point, the grade elevation to remain at 2.00 feet.

At the intersection of the southwesterly line of Lowell Street with the southeasterly line of Rosecrans Street, change the grade elevation from 7.00 feet to 8.63 feet; at a point on the southwesterly line of Lowell Street distant 13.50 feet southeasterly from the intersection of the southwesterly line of Lowell Street with the southeasterly line of Rosecrans Street, change the grade elevation from 6.73 feet to 8.25 feet; at a point on the southwesterly line of Lowell Street distant 13.50 feet southeasterly from the last named point, change the grade elevation from 6.46 feet to 7.90 feet; at a point on the southwesterly line of Lowell Street distant 248.00 feet southeasterly from the last named point, the grade elevation to remain at 1.50 feet.

15. MACAULAY STREET

At the intersection of the northeasterly line of Macaulay Street with the southeasterly line of Locust Street, the grade elevation to remain at 17.00 feet; at a point on the northeasterly line of Macaulay Street distant 273.00 feet southeasterly from the intersection of the northeasterly line of Macauley Street with the southeasterly line of Locust Street, change the grade elevation from 10.63 feet to 11.02 feet; at a point on the northeasterly line of Macaulay Street distant 13.50 feet southeasterly from the last named point, change the grade elevation from 10.32 feet to 10.74 feet; at the intersection of the northeasterly line of Macauley Street with the northwesterly line of Rosecrans Street, change the grade elevation from 10.00 feet to 10.57 feet.

At the intersection of the southwesterly line of Macaulay Street with the southeasterly line of Locust Street, the grade elevation to remain at 17.00 feet; at a point on the southwesterly line of Macaulay Street distant 273.00 feet southeasterly from the intersection of the southwesterly line of Macaulay Street with the southeasterly line of Locust Street, change the grade elevation from 10.63 feet to 11.02 feet; at a point on the southwesterly line of Macaulay Street distant 13.50 feet southeasterly from the last named point, change the grade elevation from 10.32 feet to 10.75 feet; at the intersection of the southwesterly line of Macaulay Street with the northwesterly line of Rosecrans Street, change the grade elevation from 10.53 feet.

16. OLIPHANT STREET

At a point on the northeasterly line of Oliphant Street distant 275.00 feet northwesterly from the intersection of the northeasterly line of Oliphant Street with the northwesterly line of Rosecrans Street, the grade elevation to remain at 12.20 feet; at a point on the northeasterly line of Oliphant Street distant 248.00 feet southeasterly from the last named point, change the grade elevation from 6.50 feet to 7.67 feet; at a point on the northeasterly line of Oliphant Street distant 13.50 feet southeasterly from the last named point, change the grade elevation from 6.20 feet to 7.42 feet; at the intersection of the northeasterly line of Oliphant Street with the northwesterly line of Rosecrans Street, change the grade elevation from 5.90 feet to 7.27 feet.

At a point on the southwesterly line of Oliphant Street distant 275.00 feet northwesterly from the intersection of the southwesterly line of Oliphant Street with the northwesterly line of Rosecrans Street, the grade elevation to remain at 12.70 feet; at a point on the southwesterly line of Oliphant Street distant 248.00 feet southeasterly from the last named point, change the grade elevation from 7.00 feet to 7.80 feet; at a point on the southwesterly line of Oliphant Street distant 13.50 feet southeasterly from the last named point, change the grade elevation from 6.75 feet to 7.60 feet; at the intersection of the southwesterly line of Oliphant Street with the northwesterly line of Rosecrans Street, change the grade elevation from 6.50 feet to 7.41 feet.

17. QUIMBY STREET

At a point on the northeasterly line of Quimby Street distant 25.00 feet northwesterly from the intersection of the northeasterly line of Quimby Street with the northwesterly line of Rosecrans Street, the grade elevation to remain at 7.25 feet; at a point on the northeasterly line of Quimby Street distant 12.50 feet southeasterly from the last named point, change the grade elevation from 6.52 feet to 6.48 feet; at the intersection of the northeasterly line of Quimby Street with the northwesterly line of Rosecrans Street, change the grade elevation from 5.90 feet to 6.00 feet.

At a point on the southwesterly line of Quimby Street distant 25.00 feet northwesterly from the intersection of the southwesterly line of Quimby Street with the northwesterly line of Rosecrans Street, the grade elevation to remain at 6.75 feet; at a point on the southwesterly line of Quimby Street distant 12.50 feet southeasterly from the last named point, change the grade elevation from 6.10 feet to 6.11 feet; at the intersection of the southwesterly line of Quimby Street with the northwesterly line of Rosecrans Street, change the grade elevation from 5.59 feet to 6.05 feet.

18. RUSSELL STREET

At a point on the northeasterly line of Russell Street distant 25.00 feet northwesterly from the intersection of the northeasterly line of Russell Street with the northwesterly line of Rosecrans Street, the grade elevation to remain at 8.50 feet; at a point on the northeasterly line of Russell Street distant 12.50 feet southeasterly from the last named point, change the grade elevation from 7.22 feet to 7.24 feet; at the intersection of the northeasterly line of Russell Street with the northwesterly line of Rosecrans Street, change the grade elevation from 6.02 feet to 6.10 feet.

At a point on the southwesterly line of Russell Street distant 25.00 feet northwesterly from the intersection of the southwesterly line of Russell Street with the northwesterly line of Rosecrans Street, the grade elevation to remain at 8.00 feet; at a point on the southwesterly line of Russell Street distant 12.50 feet southeasterly from the last named point, change the grade elevation from 6.75 feet to 6.97 feet; at the intersection of the southwesterly line of Russell Street with the northwesterly line of Rosecrans Street, change the grade elevation from 5.80 feet to 6.08 feet.

19. STERNE STREET

417

At a point on the northeasterly line of Sterne Street distant 25.00 feet northwesterly from the intersection of the northeasterly line of Sterne Street with the northwesterly line of Rosecrans Street, the grade elevation to remain at 6.00 feet; at a point on the northeasterly line of Sterne Street distant 12.50 feet southeasterly from the last named point, change the grade elevation from 4.90 feet to 5.29 feet; at the intersection of the northeasterly line of Sterne Street with the northwesterly line of Rosecrans Street, change the grade elevation from 4.00 feet to 5.19 feet.

At a point on the southwesterly line of Sterne Street distant 25.00 feet northwesterly from the intersection of the southwesterly line of Sterne Street with the northwesterly line of Rosecrans Street, the grade elevation to remain at 6.00 feet; at a point on the southwesterly line of Sterne Street distant 12.50 feet southeasterly from the last named point, change the grade elevation from 5.05 feet to 5.21 feet; at the intersection of the southwesterly line of Sterne Street with the northwesterly line of Rosecrans Street, change the grade elevation from 4.15 feet to 5.00 feet.

20. WHITTIER STREET

At a point on the northeasterly line of Whittier Street distant 150.00 feet north westerly from the intersection of the northeasterly line of Whittier Street with the northwesterly line of Rosecrans Street, the grade elevation to remain at 32.00 feet; at a point on the northeasterly line of Whittier Street distant 123.00 feet southeasterly from the last named point, change the grade elevation from 15.60 feet to 15.77 feet; at a point on the northeasterly line of Whittier Street distant 13.50 feet southeasterly from the last named point, change the grade elevation from 13.80 feet to 14.45 feet; at the intersection of the northeasterly line of Whittier Street with the northwesterly line of Rosecrans Street, change the grade elevation from 12.00 feet to 14.09 feet.

At a point on the southwesterly line of Whittier Street distant 150.00 feet northwesterly from the intersection of the southwesterly line of Whittier Street with the northwesterly line of Rosecrans Street, the grade elevation to remain at 32.00 feet; at a point on the southwesterly line of Whittier Street distant 123.00 feet southeasterly from the last named point, change the grade elevation from 15.60 feet to 15.73 feet; at a point on the southwesterly line of Whittier Street distant 13.50 feet southeasterly from the last named point, change the grade elevation from 13.80 feet to 14.38 feet; at the intersection of the southwesterly line of Whittier Street with the northwesterly line of Rosecrans Street, change the grade elevation from 13.74 feet.

21. YONGE STREET

At a point on the northeasterly line of Yonge Street distant 190.00 feet northwesterly from the intersection of the northeasterly line of Yonge Street with the northon the northeasterly line of Yonge Street distant 20.00 feet southeasterly from the last named point, change the grade elevation from 43.20 feet to 43.18 feet; at a point on the northeasterly line of Yonge Street distant 20.00 feet southeasterly from the last named point, change the grade elevation from 40.19 feet to 40.11 feet; at a point on the northeasterly line of Yonge Street distant 20.00 feet southeasterly from the last named point, change the grade elevation from 40.19 feet to 40.11 feet; at a point on the northeasterly line of Yonge Street distant 20.00 feet southeasterly from the last named point, change the grade elevation from 37.50 feet to 37.33 feet; at a point on the northeasterly line of Yonge Street distant 20.00 feet southeasterly from the last named point, change the grade elevation from 35.15 feet to 34.86 feet; at a point on the northeasterly line of Yonge Street distant 20.00 feet southeasterly from the last named point, change the grade elevation from 33.13 feet to 32.69 feet; at a point on the northeasterly line of Yonge Street distant 45.00 feet southeasterly from the last named point, change the grade elevation from 31.44 feet to 30.81 feet; at a point on the northeasterly line of Yonge Street distant 45.00 feet southeasterly from the last named point, change the grade elevation from 26.92 feet; at a point on the northeasterly line of Yonge Street distant 12.50 feet southeasterly from the last named point, change the grade elevation from 27.05 feet to 25.84 feet; at the intersection of the northeasterly line of Yonge Street with the northwesterly line of Rosecrans Street, change the grade elevation from 26.00 feet to 24.77 feet.

At a point on the southwesterly line of Yonge Street distant 190.00 feet northwesterly from the intersection of the southwesterly line of Yonge Street with the northwesterly line of Rosecrans Street, the grade elevation to remain at 46.97 feet; at a point on the southwesterly line of Yonge Street distant 20.00 feet southeasterly from the last named point, change the grade elevation from 43.48 feet to 43.47 feet; at a point on the southwesterly line of Yonge Street distant 20.00 feet southeasterly from the last named point, change the grade elevation from 40.34 feet to 40.27 feet; at a point on the southwesterly line of Yonge Street distant 20.00 feet southeasterly from the last named point, change the grade elevation from 37.54 feet to 37.38 feet; at a point on the southwesterly line of Yonge Street distant 20.00 feet southeasterly from the last named point, change the grade elevation from 37.54 feet; at a point on the southwesterly line of Yonge Street distant 20.00 feet southeasterly from the last named point, change the grade elevation from 35.09 feet to 34.80 feet; at a point on the southwesterly line of Yonge Street distant 20.00 feet southeasterly from the last named point, change the grade elevation from 32.97 feet to 32.52 feet; at a point on the southwesterly line of Yonge Street distant 20.00 feet southeasterly from the last named point, change the grade elevation from 31.20 feet to 30.54 feet; at a point on the southwesterly line of Yonge Street distant 45.00 feet southeasterly from the last named point, change the grade elevation from 27.60 feet to 26.44 feet; at a point on the southwesterly line of Yonge Street distant 12.50 feet southeasterly from the last named point, change the grade elevation from 26.65 feet to 25.28 feet; at the intersection of the southwesterly line of Yonge Street with the northwesterly line of Rosecrans Street, change the grade elevation from 25.50 feet to 24.23 feet. And the grades of the foregoing named streets within the limits hereinbefore described and betw

descent; all of said grade elevation to be above the datum line of levels as fixed by Ordinance No. 3950 of the ordinances of said City.

And said Council hereby elects to proceed, in making said change of grade, under the provisions of the "Change of Grade Act of 1909."

That THE SAN DIEGO SUN, a daily newspaper published and circulated, and of general circulation, in the said City of San Diego, be, and it is hereby designated as the newspaper in which this Resolution of Intention shall be published for two days, and the notice of the passage thereof shall be published for six days in the manner and by the persons 418

required by law.

That the Clerk of the said City of San Diego be, and he is hereby directed to post this Resolution of Intention conspicuously for two days on or near the chamber door of the said Council, and to cause the same to be published by two insertions in said daily newspaper in the manner required by law.

That the Director of Public Works of The City of San Diego shall thereupon cause to be conspicuously posted along the streets designated in this Resolution of Intention where said change or modification of grade is proposed to be made, at not more than one hundred feet in distance apart, but not less than three in all, notices of the passage of this Resolution of Intention, in the manner and in the form required by law, and shall also cause a notice similar in substance to be published for six days in said daily newspaper in the manner required by law.

Passed and adopted by the said Council of the said City of San Diego, California, this 14th day of February, 1939, by the following vote, to-wit:

Councilmen: Crandall, Wansley, Housh, Fish, Stannard, Siebert and Mayor Benbough. YEAS -Councilmen: None. NAYS _ Councilmen: None. ABSENT-

(SEAL) ATTEST: P.J.BENBOUGH

Mayor of the City of San Diego, California J.M.ASHLEY City Clerk of the City of San Diego, California

By Clark M. Foote Jr Deputy

I HEREBY CERTIFY that the above and foregoing resolution was passed by the Council of the said City of San Diego, at the time and by the vote, above stated.

J.M.ASHLEY City Clerk of the City of San Diego, California (SEAL) By Clark M. Foote Jr. Deputy

> RESOLUTION ORDERING IMPROVEMENT NO. 68892 UNIVERSITY AVENUE LIGHTING DISTRICT NO. 2.

RESOLVED by the Council of the City of San Diego, California, that the public interest and convenience of said City require that the following improvement be made within said City, and therefore the said Council hereby orders the said following improvement to be made, to-wit:

The furnishing of electric current for the lighting of the ornamental street lights located on the curb lines of the following streets in the City of San Diego, California, to-wit:

FOURTH AVENUE, between the south line of Washington Street and the north line of Robinson Avenue;

FIFTH AVENUE, between the south line of University Avenue and the north line of Robinson Avenue;

UNIVERSITY AVENUE, between the easterly line of Third Avenue and the westerly line of Park Boulevard.

Such furnishing of electric current shall be for a period of one year from and

including March 16, 1939, to-wit, to and including March 15, 1940; All of said work shall be done strictly in accordance with the plans and specifications contained in the report of the City Engineer of said City, being document entitled, "Engineer's Report and Assessment for University Avenue Lighting District No. 2," filed December 21, 1938, in the office of the City Clerk of said City.

AND BE IT FURTHER RESOLVED that said Council declares, and said Council does hereby declare, that on the 31st day of January, 1939, said Council did by Resolution No. 68796 confirm the proposed assessment of the total amount of the costs and expenses of said proposed improvement, heretofore made and filed with the Clerk of said Council by the City Engineer of said City, and which said proposed assessment is contained in document entitled, "Engineer's Report and Assessment for University Avenue Lighting District No. 2," on file in the office of said City Clerk; and adopted as a whole the report of said City Engineer, as contained in said document.

AND BE IT FURTHER RESOLVED that the said assessment is hereby levied upon the respective subdivisions of land in the assessment district, more particularly described in said assessment and report, and the diagram attached thereto, and made a part thereof.

That the Clerk of said City of San Diego is hereby directed to transmit to the Treasurer of the said City of San Diego, the diagram and assessment contained in said report of said City Engineer.

Passed and adopted by the said Council of the said City of San Diego, California, this 14th day of February, 1939, by the following vote, to-wit: YEAS-Councilmen: Crandall, Wansley, Housh, Fish, Stannard, Siebert and Mayor Benbough NAYS-Councilmen: None ABSENT-Councilmen: None ATTEST: P.J.BENBOUGH Mayor of the City of San Diego, California J.M.ASHLEY City Clerk of the City of San Diego, California (SEAL) By CLARK M. FOOTE, JR Deputy. I HEREBY CERTIFY that the above and foregoing resolution was passed by the Council of the said City of San Diego, at the time and by the vote above stated. J.M.ASHLEY (SEAL) City Clerk of the City of San Diego, California By CLARK M. FOOTE, JR Deputy. RESOLUTION NO. 68893 BE IT RESOLVED by the Council of the City of San Diego, as follows: That the Destroyer Base matter is hereby referred to the Planning Commission, -the Harbor Commission and the City Attorney for recommendation. ·1·. RESOLUTION NO. 68894 BE IT RESOLVED by the Council of the City of San Diego, as follows: That the offer of Russell Segel, contained in Document No. 311919, to deed certain land to the City for the extension of Dawson Atenue, and a twenty foot strip on the

south side of El Cajon Boulevard, east of 52nd Street, for the entire length of his property, be and said offer is hereby accepted.

RESOLUTION NO. 68895

BE IT RESOLVED by the Council of the City of San Diego, as follows:

That the claim of G.Bruce Newby, filed against the City of San Diego, on January 19th, 1939, in the amount of \$25.13; alleged to be due on account of property damage result ing from an automobile accident, caused when claimant's Dodge coupe was struck by a City owned truck; is hereby denied.

Inquiry into this matter developed the fact that this truck was driven by a W.P.A. worker.

RESOLUTION NO. 68896

BE IT RESOLVED by the Council of the City of San Diego, as follows:

That the City Attorney be, and he is hereby requested to ascertain from the Commandant of the Eleventh Naval District whether or not the Eleventh Naval District would be aggreeable to providing, as one of the conditions for granting by the City to the Government of certain tidelands desired for Naval purposes, that the Government open and maintain a street upon the present projected course and extension of Lytton Street across Government property, which said street would be open to the general public during a reasonable number of hours daily, subject to proper and usual military regulations, in lieu of the City's request that a right of way be granted by the Government to the City for the construction and maintenance by the City of such extension of Lytton Street, and to report the result to the City Council in time to prepare contemplated transfers of property and rights at the General April election.

Approved as to form by: H.B.DANIEL

(

RESOLUTION NO. 68897

BE IT RESOLVED by the Council of the City of San Diego, as follows:

That, providing the owner signs an agreement to remove the garage when requested to do so by the City Council, permission is hereby granted to Ellen Jewett Wood, 1210 Hendricks Avenue, to erect a garage at 4033 Dove Street, not closer to the property line as it now exists than two feet, on Lots 3 and 4, Block 51, Arnold & Choates Addition, and a portion of Dove Street closed.

That the provisions of Setback Ordinance No. 12321, of the ordinances of the City of San Diego, California, be and they are hereby suspended, in so far as they relate to the property mentioned above.

RESOLUTION NO. 68898

BE IT RESOLVED by the Council of the City of San Diego, as follows:

That permission be, and it is hereby granted for a period of five years from the date of this resolution, to Olive B. Frevert to operate a Golf Driving Course in Zone R-4. near the intersection of 34th and F Streets, on the following property: Lots 1 to 23, Block 2; Lots 9 to 24, Block 1; Lots 1 & 2, Block 3; and Lots 22 & 23, Block 5, In Haffenden's Sunnydale Addition; and Lots M & B in Pueblo Lot 1151.

That a variance to the restrictions of Ordinance No. 12795 of the Ordinances of the City of San Diego, California, be and it is hereby granted, in so far as said restrictions relate to the property mentioned above.

RESOLUTION NO. 68899

BE IT RESOLVED by the Council of the City of San Diego, as follows: That a license to conduct Public Dance on premises where intoxicating liquor is sold at 666 - 9th Avenue, is hereby granted to Heinz Wellpott and Ludwig O. Niermann. This is to be a Class C Dine and Dance License.

RESOLUTION NO. 68900

BE IT RESOLVED by the Council of the City of San Diego, as follows:

That a majority of the members of the Council of said City be, and they are hereby authorized and directed to execute a Concession Agreement between The City of San Diego and Chris Winther and Lillian C.H.Winther, granting permission to operate a concession stand, in the lobby of the Administration Building, Civic Center, in said City, for a period of one year, at an annual rental of \$900.00, payable monthly in equal installments in advance.

$R \in S \cap L \cup T I \cap N$ NO. 68901

BE IT RESOLVED by the Council of the City of San Diego, as follows:

That proceedings shall be started for extending the Mission Beach Seawall souther ly from its present termination in Balboa Court, to connect with the Mission Bay Bridge; as petitioned for under Document No. 312001.

The City Engineer is hereby authorized and directed to furnish a description of the district of lands to be assessed, and a plat of the proposed assessment district.

I HEREBY CERTIFY that the above and foregoing is a full, true and correct copy of Resolutions Nos. 68883 to 68901 inclusive of the Resolutions of the City of San Diego, Cali fornia, as passed and adopted by the Council of said City on the 14th day of February, 1939. J.M.ASHLEY

City Clerk of the City of San Diego, California.

By_ Helen M. Willig ____ Beputy.

RESOLUTION NO. 68902 BE IT RESOLVED by the & MANNA Council of the City of San Diego, as follows: That the matter of the proposed exchange of tideland properties by the City and the Federal Government, as outlined orally this date by Commander Matthews, is hereby authorized to be placed on the ballot at the next General Election.

> RESOLUTION ORDERING IMPROVEMENT No. 68903 Talmadge Park Lighting District No. 1

RESOLVED, by the Council of the City of San Diego, California, that the public interest and convenience of said City require that the following improvement be made within 420said City, and therefore the said Council hereby orders the said following improvement to be made, to-wit: The furnishing of electric current for the lighting of the ornamental street lights located on: VAN DYKE AVENUE, between the southerly and northerly boundary lines of Talmadge Park; TALMADGE DRIVE, for its entire length; VAN DYKE PLACE, for its entire length; and ADAMS AVENUE, between the westerly line of Talmadge Park and the southerly prolongation of the easterly line of Lot 184, Talmadge Park. Such furnishing of electric current shall be for a period of one year from and including April 1, 1939, to-wit, to and including March 31, 1940. All of said work shall be done strictly in accordance with the plans and specifi cations contained in the report of the City Engineer of said City, being document entitled, "Engineer's Report and Assessment for Talmadge Park Lighting District No. 1," filed January 12, 1939, in the office of the City Clerk of said City. AND BE IT FURTHER RESOLVED that said Council declares, and said Council does hereby declare, that on the 14th day of February, 1939, said Council did by Resolution No. 68885 confirm the proposed assessment of the total amount of the costs and expenses of said proposed improvement, heretofore made and filed with the Clerk of said Council by the City Engineer of said City, and which said proposed assessment is contained in document entitled, "Engineer's Report and Assessment for Talmadge Park Lighting District No. 1," on file in the office of said City Clerk; and adopted as a whole the report of said City Engineer, as contained in said document. AND BE IT FURTHER RESOLVED that the said assessment is hereby levied upon the respective subdivisions of land in the assessment district, more particularly described in said assessment and report, and the diagram attached thereto, and made a part thereof. That the Clerk of said City of San Diego is hereby directed to transmit to the Treasurer of the said City of San Diego, the diagram and assessment contained in said report of said City Engineer. Passed and adopted by the said Council of the said City of San Diego, California, this 21st day of February, 1939, by the following vote, to-wit: Councilmen: Wansley, Housh, Fish, Stannard, and Siebert. YEAS -NAYS -Councilmen: None. Councilman: Crandall and Mayor Benbough. ABSENT JOHN'S. SIEBERT (SEAL) ATTEST: Vice-Mayor of The City of San Diego, California. J.M.ASHLEY City Clerk of The City of San Diego, California. By Clark M. Foote Jr. Deputy. I HEREBY CERTIFY that the above and foregoing resolution was passed by the Council of the said City of San Diego, at the time and by the vote above stated. J.M.ASHLEY City Clerk of The City of San Diego, California. (SEAL) By Clark M. Foote Jr. Deputy

> RESOLUTION ORDERING IMPROVEMENT NO. 68904 Talmadge Park Lighting District No. 2

RESOLVED, by the Council of the City of San Diego, California, that the public interest and convenience of said City require that the following improvement be made within said City, and therefore the said Council hereby orders the said following improvement to be made, to-wit:

The furnishing of electric current for the lighting of the ornamental street lights located on:

HART DRIVE, for its entire length;

ARGOS DRIVE, for its entire length;

ALDER PLACE, for its entire length; and

JEFFERSON STREET, between the westerly line of Talmadge Park Unit No. 2 and its termination in Alder Place.

Said furnishing of electric current shall be for a period of one year from and including April 1, 1939, to-wit, to and including March 31, 1940.

All of said work shall be done strictly in accordance with the plans and specifications contained in the report of the City Engineer of said City, being document entitled, "Engineer's Report and Assessment for Talmadge Park Lighting District No. 2," filed January 13, 1939, in the office of the City Clerk of said City.

AND BE IT FURTHER RESOLVED that said Council declares, and said Council does hereby declare, that on the 14th day of February, 1939, said Council did by Resolution No. 68884 confirm the proposed assessment of the total amount of the costs and expenses of said proposed improvement, heretofore made and filed with the Clerk of said Council by the City Engineer of said City, and which said proposed assessment is contained in document entitled, "Engineer's Report and Assessment for Talmadge Park Lighting District No. 2," on file in the office of said City Clerk; and adopted as a whole the report of said City Engineer, as contained in said document. AND BE IT FURTHER RESOLVED that the said assessment is hereby levied upon the respective subdivisions of land in the assessment district, more particularly described in said assessment and report, and the diagram attached thereto, and made a part thereof. That the Clerk of said City of San Diego is hereby directed to transmit to the Treasurer of the said City of San Diego, the diagram and assessment contained in said report of said City Engineer. Passed and adopted by the said Council of the said City of San Diego, California, this 21st day of February, 1939, by the following vote, to-wit: Councilmen: Wansley, Housh, Fish, Stannard and Siebert. YEAS -NAYS -Councilmen: None. Councilman: Crandall and Mayor Benbough. ABSENT JOHN S. SIEBERT (SEAL) ATTEST: Vice-Mayor of The City of San Diego, California. J.M.ASHLEY City Clerk of The City of San Diego, California. By Clark M. Foote Jr. Deputy I HEREBY CERTIFY that the above and foregoing resolution was passed by the Council of the said City of San Diego, at the time and by the vote above stated. J.M.ASHLEY City Clerk of The City of San Diego, California. By Clark M. Foote Jr. Deputy (SEAL)

RESOLUTION NO. 68905

Directing Notice Inviting Sealed Proposals

University Avenue Lighting District

No. 2 BE IT RESOLVED By the Council of the City of San Diego, California, as follows: That the City Clerk of the City of San Diego, California, be, and he hereby is, directed to publish for two days, in the newspaper hereinafter designated, in the manner and form required by law, notice inviting sealed proposals for bids for doing all of the following work, to-wit: The furnishing of electric current for the lighting of the ornamental street lights located on the curb lines of the following streets in the City of San Diego, California, to-wit: FOURTH AVENUE, between the south line of Washington Street and the north line of Robinson Avenue; FIFTH AVENUE, between the south line of University Avenue and the north line of Robinson Avenue; UNIVERSITY AVENUE, between the easterly line of Third Avenue and the westerly line of Park Boulevard. Such furnishing of electric current shall be for a period of one year from and including March 16, 1939, to-wit, to and including March 15, 1940. All of said work shall be done strictly in accordance with the plans and specifications contained in the report of the City Engineer of said City, being document entitled, "Engineer's Report and Assessment for University Avenue Lighting District No. 2," filed December 21, 1938, in the office of the City Clerk of said City. That The SAN DIEGO SUN, addily newspaper, published and circulated and of general circulation in said City of San Diego, is hereby designated as the newspaper in which said notice inviting sealed proposals for doing the said work, shall be published, in the manner and form, and by the persons required by law. Passed and adopted by the said Council of the said City of San Diego, California, this 21st day of February, 1939, by the following vote, to-wit: Councilmen: Wansley, Housh, Fish, Stannard and Siebert. YEAS -Councilmen: None. NAYS -ABSENT Councilman: Crandall and Mayor Benbough. JOHN S. SIEBERT (SEAL) ATTEST: Vice-Mayor of The City of San Diego, California. J.M.ASHLEY City Clerk of The City of San Diego, California. By Clark M. Foote Jr. Deputy. I HEREBY CERTIFY that the above and foregoing resolution was passed by the Council of the said City of San Diego, at the time and by the vote above stated. J.M.ASHLEY City Clerk of The City of San Diego, California. (SEAL) By Clark M. Foote Jr. Deputy. RESOLUTION NO. 68906 Appointing Time and Place for Hearing Protests, and Directing Clerk to Give Notice of Said Hearing. Kensington Manor Lighting District No. 1 WHEREAS, the City Engineer of the City of San Diego, California, having made and filed on the 9th day of February, 1939, with the Clerk of the Council of said City of San Diego, a report, in writing, as required by Resolution of Intention No. 68803, adopted by said Council on the 31st day of January, 1939, and on file in the office of the City Clerk of said City, and said Clerk having presented the said report to said Council for consideration, and said report appearing in all particulars to be in the form and substance required by law, NOW THEREFORE, BE IT RESOLVED, by the Council of the City of San Diego as follows: That Tuesday, the 21st day of March, 1939, at 10:00 o'clock in the forenoon of said day, and the Council Chamber on the third floor of the City Hall, in said City of San Diego, be, and the same hereby are, appointed as the time and place for hearing protests in relation to the following proposed improvement, to-wit: The furnishing of electric current for the lighting of the ornamental street lights located on: KENSINGTON DRIVE, between Jefferson Avenue and Hilldale Road; CANTERBURY DRIVE, for its entire length; SUSSEX DRIVE, for its entire length; WESTMINSTER TERRACE, for its entire length; NORFOLK TERRACE, between Kensington Drive and the easterly line of Kensington Manor Unit No. 1: ROCHESTER ROAD, for its entire length; LYMER DRIVE, for its entire length;

421

westerly prolongation of the southerly line of Lot 10, Block 13, Kensington Park, and Canterbury Drive, and between Middlesex Drive and Bedford Drive; HEMPSTEAD CIRCLE, for its entire length; HILLDALE ROAD, for its entire length; MIDDLESEX DRIVE, for its entire length; BEDFORD DRIVE, for its entire length; HASTINGS ROAD, for its entire length; BRISTOL ROAD, for its entire length; ROXBURY ROAD, for its entire length; BRAEBURN ROAD, for its entire length; PALISADES ROAD, for its entire length; and RIDGEWAY, for its entire length. Such furnishing of electric current shall be for a period of one year, from and

MARLBOROUGH DRIVE, between Jefferson Avenue and Palisades Road; EDGEWARE ROAD, between the

including May 1, 1939, to-wit, to and including April 30, 1940. And said Clerk of said Council is hereby directed to cause to be conspicuously posted along all streets and parts of streets and other public places and rights of way owned or held by said City where any work or improvement described in said Resolution of Intention is to be done or made, notices of the passage of said Resolution of Intention and of the filing of said report, in the manner and in the form required by law, and shall also cause a notice similar in substance to be published by two consecutive insertions in The San Diego Sun, a daily newspaper published and circulated in the City of San Diego, said newspaper being hereby designated by said Council for that purpose.

And said Clerk is hereby further directed to post and publish the said notice, as above provided, at least ten days before the date set for the hearing of said protests. Passed and adopted by the said Council of the said City of San Diego, California, this 21st day of February, 1939, by the following vote, to-wit: YEAS - Councilmen: Wansley, Housh, Fish, Stannard and Siebert.

Councilmen: None. NAYS -

Councilman: Crandall and Mayor Benbough. ABSENT

(SEAL) ATTEST:

• 4

JOHN S. SIEBERT Vice-Mayor of The City of San Diego, California. J.M.ASHLEY City Clerk of The City of San Diego, California. By Clark M. Foote Jr. Deputy.

422I HEREBY CERTIFY that the above and foregoing resolution was passed by the Council of the said City of San Diego, at the time and by the vote, above stated. J.M.ASHLEY (SEAL) City Clerk of The City of San Diego, California. By Clark M. Foote Jr. Deputy. RESOLUTION NO. 68907 BE IT RESOLVED By the Council of The City of San Diego, as follows: That the City Manager be, and he is hereby authorized to execute on behalf of The City of San Diego an assignment to The Continental Insurance Company of New York, a corporation, of all its right of action against Pacific Greyhound Lines, a corporation, and all its right of action against any and all persons, firms and corporations for loss and damage sustained by The City of San Diego by reason of damage to that certain Elgin Sweeper. No. 330, owned by said City, caused by collision of the same with a certain bus or stage owned and/or operated by said Pacific Greyhound Lines, which said collision occurred on the 9th day of November, 1938, on the state highway in San Diego County between Barnett Avenue and Miramar Road, upon the payment by said The Continental Insurance Company of New York, a corporation, of the sum of One Thousand Ninety-five and 96/100 Dollars (\$1,095.96). Passed and adopted by the said Council of the said City of San Diego, California, this 21st day of February, 1939, by the following vote, to-wit: Councilmen: Wansley, Housh, Fish, Stannard and Siebert. YEAS -NAYS -Councilmen: None. ABSENT: Councilman: Crandall and Mayor Benbough. (SEAL) ATTEST: JOHN S. SIEBERT. Vice-Mayor of the City of San Diego, California J.M. ASHLEY City Clerk of the City of San Diego, California By Clark M. Foote Jr. Deputy I HEREBY CERTIFY that the above and foregoing resolution was passed by the Council of the said City of San Diego, at the time and by the vote, above stated. J.M.ASHLEY City Clerk of the City of San Diego, California By Clark M. Foote Jr. Deputy (SEAL) RESOLUTION NO. 68908 BE IT RESOLVED by the Council of the City of San Diego, as follows: That the Purchasing Agent of The City of San Diego be, and he is hereby authorized and instructed to advertise for sealed proposals or bids for the furnishing to The 50' of 18" Centrifugal reinforced concrete culvert pipe City of San Diego of 1008' " 24" ** 11 ** 338 ' " 11 ** ** ** 30" 11 52' " 42" As per specifications, etc. on file in office of the City Clerk of The City of San Diego and bearing Document No. 312250; for use in construction of Mission Valley Road. APPROVED FEB 17 1939 APPROVED AS TO FORM H.B.Daniel Asst. City Attorney R.W.Flack City Manager RESOLVED by the Council of the City of San Diego, as follows: That the San Diego Consolidated Gas and Electric Company is hereby authorized and directed to install 400 c.p. street lights at the following locations: Polk Avenue at Chamoune Avenue; Orange Avenue at 44th Street; Redlands Drive at curve near north end; Reynard Way at Arroyo Drive; Landis Street at Roselawn Avenue; Pearl Street at Herschel Avenue; 48th Street at Franklin Avenue; University Avenue at Bancfoft Street. RESOLUTION NO. 68910 BE IT RESOLVED by the Council of the City of San Diego, as follows: That the deed of The M. Hall Company, executed in favor of The City of San Diego, bearing date February 10, 1939, conveying to said City an easement and right of way for sewer purposes through, along and across a portion of Lot 3, Block 519, Old San Diego, according to Map thereof made by James Bascoe in the year 1870, a copy of which map is filed as Miscellaneous Map No. 40, filed in the office of the County Recorder of San Diego County,

and the same is hereby accepted on the conditions therein expressed; a, be, And the City Clerk of said City is hereby authorized and directed to file the said deed of record in the office of the County Recorder of San Diego County, California, together with a certified copy of this resolution.

RESOLUTION NO. 68911

BE IT RESOLVED by the Council of the City of San Diego, as follows: That the deed of Alberta L. Cary, executed in favor of The City of San Diego, bearing date February 9, 1939, conveying to said City an easement and right of way for street purposes through, along and across the north 10.00 feet of ten-acre Lot C, as shown on Map of Encanto No. 749, filed in the office of the County Recorder of San Diego County, California, be, and the same is hereby accepted on the conditions therein expressed; and the land therein conveyed is hereby set aside and dedicated to the public use as and for a public street, and the same is hereby named DETROIT AVENUE:

And the City Clerk of said City is hereby authorized and directed to file the said deed of record in the office of the County Recorder of San Diego County, California, together with a certified copy of this resolution.

RESOLUTION NO. 68912

BE IT RESOLVED by the Council of the City of San Diego, as follows: That the deed of Capital Incomes Corporation, bearing date December 29, 1938, conveying to said City an easement and right of way for street purposes through, along and across the north 10.00 feet of Ten-acre Lot C, as shown on Map of Encanto No. 749, fided in the office of the County Recorder of San Diego County, California, be, and the same is hereby accepted on the conditions therein expressed; and the lands therein conveyed are hereby set aside and dedicated to the public use as and for a public street, and the same are hereby named DETROIT AVENUE:

And the City Clerk of said City is hereby authorized and directed to file the said deed of record in the office of the County Recorder of San Diego County, California, together with a certified copy of this resolution.

RESOLUTION NO. 68913

BE IT RESOLVED by the Council of the City of San Diego, as follows:

That revocable permission, conditioned that no signs be displayed on the property, is hereby granted to Mrs. Roy A. Casper, 3830 Swift Avenue, to operate a Hand Laundry in Zone R-4, on Lots 29 & 30, Block 192, City Heights, street address 3830 Swift Avenue. That a variance to the restrictions of Ordinance No. 13057, of the ordinances of the City of San Diego, California, be and it is hereby granted, subject to the above provisions, in so far as said restrictions relate to the property mentioned above.

RESOLUTION NO. 68914

BE IT RESOLVED by the Common Council of the City of San Diego, as follows: That the committee now studying flood control, and matters affecting the Mission Bay State Park and amusement center, is hereby authorized to expand its own membership at will.

I HEREBY CERTIFY that the above and foregoing is a full, true and correct copy of Resolutions Nos. 68902 to 68914 inclusive of the Resolutions of the City of San Diego, California, as passed and adopted by the Council of said City on the 21st day of February, 1939. J.M.ASHLEY

City Clerk of the City of San Diego, California.

By <u>Helen m. Willig</u> Deputy.

RESOLUTION NO. 68915

RESOLUTION PROPOSING THE RATIFICATION AND APPROVAL OF A CONTRACT BETWEEN THE UNITED STATES OF AMERICA AND THE CITY OF SAN DIEGO RELATIVE TO THE CONSTRUCTION AND OPERATION OF THE ALL-AMERICAN CANAL, AND PAYMENT THEREFOR.

BE IT RESOLVED By the Council of The City of San Diego, as follows: Pursuant to the provisions of Section 99 of Article VII of the Charter of The City of San Diego, the Council of The City of San Diego, being the legislative body thereof, hereby proposes to the qualified electors of said City that the contract heretofore entered into by and between the United States of America and The City of San Diego, executed by the Mayor of said City, a full, true and correct copy of which is on file in the office of the City Clerk bearing Document No. 289436, be ratified and approved.

The proposition proposed is as follows:

"Shall the contract between the United States of America and The City of San Diego, executed by the Mayor of said City on the 2nd day of October, 1934, a full, true and correct copy of which is on file in the office of the City Clerk of said City, bearing Document No. 289436, to which attention is directed for the full terms, specifications and provisions thereof, and which contract in general provides that the United States will construct a canal from a dam in the Colorado River to Imperial Valley, so as to provide a designed capacity of one hundred fifty-five (155) cubic feet of water per second to be used by The City of San Diego, and that payment by said City for such work will be that proportion of the total original construction cost, and operation and maintenance cost that the capacity provided in said canal for said City bears to the total capacity of said canal; said payments to be made in not to exceed thirty-eight (38) annual installments, and which involves the payment of money out of the appropriations of thirty-eight (38) fiscal years, commencing with the calendar year next succeeding the year when notice of completion of all work provided for in said contract is given to the City, be approved, ratified and made effective by the electors of said City?"

Passed and adopted by the said Council of the said City of San Diego, California, this 21st day of February, 1939, by the following vote, to-wit: YEAS --- Councilmen: Wansley, Housh, Fish, Stannard and Siebert. NAYS --- Councilmen: None.

ABSENT222 Councilman: Crandall and Mayor Benbough

(SEAL)

ATTEST:

JOHN S. SIEBERT Vice-Mayor of the City of San Diego, California J.M.ASHLEY City Clerk of the City of San Diego, California By A.M.Wadstrom Deputy

I HEREBY CERTIFY that the above and foregoing resolution was passed by the Council of the said City of San Diego, at the time and by the vote, above stated.

J.M.ASHLEY City Clerk of the City of San Diego, California

(SEAL)

RESOLUTION.NO. 68916

A RESOLUTION SUBMITTING FOR APPROVAL AND RATIFICATION A CERTAIN PROPOSED CONTRACT BETWEEN THE UNITED STATES OF AMERICA AND THE CITY OF SAN DIEGO TO THE ELECTORS OF THE CITY OF SAN DIEGO.

By A.M.Wadstrom Deputy

BE IT RESOLVED By the Council of The City of San Diego, as follows:

In accordance with the provisions of Resolution No. 68915, passed and adopted in pursuance of the provisions of Section 99 of Article VII of the Charter of The City of San Diego, proposing the ratification and approval of a certain contract between the United States of America and The City of San Diego, relative to the construction and operation of a canal from a dam on the Colorado River to Imperial Valley:

THERE IS HEREBY SUBMITTED to the qualified electors of said City, to be voted upon at the regular municipal electiontto be held in said City on the 25th day of April, 1939, the following proposition, to-wit:

PROPOSITION.

Shall the contract between the United States of America and The City of San Diego, executed by the Mayor of said City on the 2nd day of October, 1934, a full, true and correct copy of which is on file in the office of the City Clerk of said City, bearing Document No. 289436, to which attention is directed for the full terms, specifications and provisions thereof, and which contract in general provides that the United States will construct a 424

canal from a dam in the Colorado River to Imperial Valley, so as to provide a designed capacity of one hundred fifty-five (155) cubic feet of water per second to be used by The City of San Diego, and that payment by said City for such work will be that proportion of the total original construction cost, and operation and maintenance cost that the capacity provided in said canal for said City bears to the total capacity of said canal; said payments to be made in not to exceed thirty-eight (38) annual installments, and which involves the payment of money out of the appropriations of thirty-eight (38) fiscal years, commencing with the calendar year next succeeding the year when notice of completion of all work provided for in said contract is given to the City, be approved, ratified and made effective by the electors of said City?

This proposition shall be presented and printed upon the ballot, and submitted to the voters, in the manner and form hereinafter set out.

The ballot provided at said election to be held on April 25th, 1939, shall be so printed as to state the proposition hereinabove set forth in the manner and form following:

. Shall the contract between the United States of : PROPOSITION (America and The City of San Diego, executed by the Mayor of said City on : (the 2nd day of October, 1934, a full, true and correct copy of which is on: (file in the office of the City Clerk of said City, bearing Document No. (289436, to which attention is directed for the full terms, specifications : YES (and provisions thereof, and which contract in general provides that the (United States will construct a canal from a dam in the Colorado River to Imperial Valley, so as to provide a designed capacity of one hundred fifty: (five (155) cubic feet of water per second to be used by The City of San (Diego, and that payment by said City for such work will be that proportion: (of the total original construction cost, and operation and maintenance (cost that the capacity provided in said canal for said City bears to the : (total capacity of said canal; said payments to be made in not to exceed (thirty-eight (38) annual installments, and which involves the payment of (money out of the appropriations of thirty-eight (38) fiscal years, com-1.0 (mencing with the calendar year next succeeding the year when notice of (completion of all work provided for in said contract is given to the City, : (be approved, ratified and made effective by the electors of said City?

In addition to the directions which the General Law of the State requires to be printed on the ballot, the ballot at said regular Municipal Election to be held on April 25th, 1939, shall contain the following directions to the voters:

"To vote on any question or proposition, stamp a cross (X) in the voting square after the word 'Yes,' or after the word 'No.'"

Electors voting at said regular Municipal Election shall indicate their choice on the proposition above set out by stamping a cross (X) in the voting square at the right of the word "Yes," or in the voting square at the right of the word "No." If an elector shall stamp a cross (X) in the voting square after the printed word "Yes," his vote shall be counted in favor of the adoption of the proposition; if he shall stamp a cross (X) after the printed word "No", his vote shall be counted against the adoption of the same.

In all particulars not recited in this resolution, the ballot to be used at said election, as to its form, shall conform to the provisions of the General Laws of the State touching municipal elections in such municipalities as is The City of San Diego.

BE IT FURTHER RESOLVED, that the City Clerk of said The City of San Diego is hereby directed to procure and have printed the requisite number of ballots and sample ballots and other printed matter, and to procure whatever supplies may be necessary for use in said election.

BE IT FURTHER RESOLVED, that the City Clerk of said City be, and he is hereby directed to cause this resolution to be published once in The San Diego Sun, being the official newspaper of said City, and in each edition thereof, during the day of publication.

Approved as to form by D.L.AULT, City Attorney. By H. B. Daniel Assistant City Attorney.

Passed and adopted by the said Council of the said City of San Diego, California, this 21st day of February, 1939, by the following vote, to-wit: YEAS --- Councilmen: Wansley, Housh, Fish, Stannard and Siebert. NAYS --- Councilmen: None. ABSENT--- Councilman Crandall and Mayor Benbough

(SEAL) ATTEST:

JOHN S. SIEBERT

Vice-Mayor of the City of San Diego, California J.M.ASHLEY

City Clerk of the City of San Diego, California By A.M.Wadstrom Deputy

I HEREBY CERTIFY that the above and foregoing resolution was passed by the Council of the said City of San Diego, at the time and by the vote, above stated. J.M.ASHLEY City Clerk of the City of San Diego, California (SEAL) By A.M.Wadstrom Deputy RESOLUTION NO. 68917 A RESOLUTION DECLARING AND DETERMINING THAT THE PUBLIC INTEREST AND NECESSITY OF THE CITY OF SAN DIEGO DEMAND THE ACQUISITION, CONSTRUCTION AND COMPLETION OF CERTAIN MUNICIPAL IMPROVEMENTS NECESSARY AND CONVENIENT TO CARRY OUT THE OBJECTS, PURPOSES AND POWERS OF THE MUNICIPALITY, THE COST OF WHICH WILL BE TOO GREAT TO BE PAID OUT OF THE ORDINARY ANNUAL INCOME AND REVENUE OF THE MUNICIPALITY, AND RECITING THE ESTIMATED COST OF THE PROPOSED PUBLIC IMPROVEMENTS. IT IS RESOLVED, DECLARED AND DETERMINED By the Council of The City of San Diego, that the public interest and necessity of said City, and of the inhabitants thereof, demand the acquisition, construction and completion by said City of the following municipal improvements to the water system of The City of San Diego, namely: I. The acquisition, construction and completion of improvements, extensions and additions to the water distribution system located in The City of San Diego, as follows: The purchase and installation of cast iron water transmission mains in various districts and locations within The City of Dan Diego, among which are: UPAS STREET, from Ray Street to Fifth Avenue; UPAS STREET, from Fifth Avenue to

Albatross Street; UPAS STREET, from Albatross Street to Pacific Highway; From the Ford Building, Balboa Park, to Eleventh Avenue and A Street; LA JOLLA SHORES DRIVE, from Plata Street to the Biological Institute; ROSECRANS STREET, from Quimby Street to Canyon Road; ELEVENTH STREET CANYON from Upas Street to Eleventh Avenue and A Street; ELM STREET, from Front Street to Fifth Avenue; and Under the 30TH STREET BRIDGE; all as more particularly set forth in that certain communication from the Director of Public Works of The City of San Diego, on file in the office of the City Clerk of said City, marked Document No. 312247, and endorsed: "Communication from Director of Public Works recommending extensions and additions to the water distribution system of The City of San Diego." That the total cost of said improvements, extensions and additions to the water distribution system of The City of San Diego is estimated at two hundred fifty thousand dollars (\$250,000.00). IT IS FURTHER RESOLVED, DECLARED AND DETERMINED that the above described municipal improvements are, and each of them is, necessary and convenient to carry out the objects, purposes and powers of the municipality, and that the cost of said improvements will be too great to be paid out of the ordinary annual income and revenue of the municipality. Approved as to form by C.L.AULT, City Attorney. By H.B.Daniel, Assistant City Attorney. Passed and adopted by the said Council of the said City of San Diego, California, this 21st day of February, 1939, by the following vote, to-wit: Councilmen: Wansley, Housh, Fish, Stannard and Siebert. YEAS Councilmen: None. NAYS ___ ABSENT---Councilman: Crandall and Mayor Benbough. JOHN S. SIEBERT (SEAL) ATTEST: Vice-Mayor of the City of San Diego, California J.M.ASHLEY City Clerk of the City of San Diego, California By A.M. Wadstrom Deputy I HEREBY CERTIFY that the above and foregoing resolution was passed by the Council of the said City of San Diego, at the time and by the vote, above stated. J.M.ASHLEY City Clerk of the City of San Diego, California (SEAL) By A.M.Wadstrom Deputy RESOLUTION NO. 68918 A RESOLUTION DECLARING AND DETERMING THAT THE PUBLIC INTEREST AND NECESSITY OF THE CITY OF SAN DIEGO DEMAND THE ACQUISITION, CONSTRUCTION AND COMPLETION OF CERTAIN MUNICIPAL IMPROVEMENTS NECESSARY AND CONVENIENT TO CARRY OUT THE OBJECTS, PURPOSES AND POWERS OF THE MUNICIPALITY, THE COST OF WHICH WILL BE TOO GREAT TO PAID OUT OF THE ORDINARY ANNUAL INCOME AND REVENUE OF THE MUNICIPALITY, AND RECITING THE ESTIMATED COST OF THE PROPOSED PUBLIC IMPROVEMENTS. IT IS RESOLVED, DECLARED AND DETERMINED By the Council of The City of San Diego that the public interest and necessity of said City, and of the inhabitants thereof, demand the acquisition, construction and completion by said City of the following municipal improvements, namely: Ι. The acquisition, construction and completion of a gravity section concrete dam, at a point known as the San Vicente Damsite on the San Vicente Creek, a tributary of the San Diego River, in the County of San Diego, State of California, and the acquisition, construction and completion of a pipeline to connect the reservoir to be created by said dam to the existing El Capitan pipeline in the vicinity of Lakeside, in said County and State; and the relocation and construction of such roads or highways as may become necessary by reason of the construction of said dam and reservoir; and the clearing of said reservoir basin; together, also, with the acquisition of lands and rights of way necessary or convenient in connection with said project; for the purpose of developing, impounding, conserving, storing and distributing an additional water supply for the use of the inhabitants of The City of San Diego; all as more particularly set forth in that certain communication and recommendation of the City Hydraulic Engineer to the City Manager, on file in the office of the City Clerk of said City, marked Document No. 312223, and endorsed: "Communication from Hydraulic

425

Engineer re San Vicente Dam, Reservoir and Pipeline." That the total cost of said improvement is estimated at three million five hundred thousand dollars (\$3,500,000.00); one million nine hundred seventy-five thousand dollars (\$1,975,000.00) of which said estimated total cost is necessary to be provided by The City of San Diego. The balance of the total cost of said project is to be made available to The City of San Diego by way of a grant in aid of financing the construction of said project by the Federal Emergency Administration of Public Works. IT IS FURTHER RESOLVED, DECLARED AND DETERMINED that the above described municipal improvements are, and each of them is, necessary and convenient to carry out the objects, purposes and powers of the municipality, and that the cost of said improvements will be too great to be paid out of the ordinary annual income and revenue of the municipality. Approved as to form by D.L.AULT, City Attorney. By H.B.Daniel, Assistant City Attorney. Passed and adopted by the said Council of the said City of San Diego, California, this 21st day of February, 1939, by the following vote, to-wit: Councilmen: Wansley, Housh, Fish, Stannard, and Siebert YEAS ---Councilmen: None. NAYS ---ABSENT---Councilman: Crandall and Mayor Benbough. JOHN S. SIEBERT. (SEAL) ATTEST: Vice-Mayor of the City of San Diego, California J.M.ASHLEY City Clerk of the City of San Diego, California By Clark M. Foote Jr. Deputy I HEREBY CERTIFY that the above and foregoing resolution was passed by the Council of the said City of San Diego, at the time and by the vote, above stated. J.M.ASHLEY City Clerk of the City of San Diego, California By Clark M. Foote Jr. Deputy (SEAL)

426

RESOLUTION NO. 68919

BE IT RESOLVED by the Council of the City of San Diego, as follows: That the Purchasing Agent of The City of San Diego be, and he is hereby authorized and directed to advertise for sealed proposals or bids for furnishing The City of San Diego with Twenty (20) Police Prowl Cars, Two (2) Fire Department Sedans, and One (1) and not more than Two (2) Executives' cars, in accordance with Notice to Bidders, Specifications, Bidding Instructions and Requirements, on file in the office of the City Clerk bearing Document No. 312276.

APPROVED AS TO FORM H.B.Daniel Asst.-City Attorney.

RESOLUTION NO. 68920

BE IT RESOLVED by the Council of the City of San Diego, as follows: That the petition of A. Grindl, 2905 India Street, for permission to maintain two garages outside the property lines at the address mentioned, until such time as the City may close or vacate the street, or improve it; as contained in Document No. 311947; be and said petition is hereby denied.

RESOLUTION NO. 68921

BE IT RESOLVED by the Council of the City of San Diego, as follows: That the City Attorney is hereby authorized and directed to draft an ordinance establishing building setback lines in Talmadge Park Estates, in accordance with map contained in Document No. 311774.

R E S O L U T I O N NO. 68922 BE IT RESOLVED by the Council of the City of San Diego, as follows: That the City Attorney is hereby authorized and directed to draft an ordinance changing the zoning regulations for Talmadge Park Estates; as petitioned for under Document No. 312170.

RESOLUTION NO. 68923 BE IT RESOLVED by the Council of the City of San Diego, as follows: That, providing an easement is given the City for widening Rosecrans Street ten feet along the property, permission is hereby granted to Mildred R. Conard, 1104 - 24th Street; Harold S. Conard, 721 Santa Clara Place; and Fidela Conard Hanna, c/o Harold S. Conard; to erect and operate five single-family residences in Zone R-1, on the southerly 300 feet of Pueblo Lot 177, lying between Rosecrans Street and the Mean High Tide Line of San Diego Bay.

That a variance to the restrictions of Ordinance No. 32, New Series, of the ordinances of the City of San Diego, California, be and it is hereby granted, in so far as said restrictions relate to the property mentioned above.

RESOLUTION NO. 68924 BE IT RESOLVED by the Council of the City of San Diego, as follows: That permission be, and it is hereby granted to Dorothy D. Burkart to erect a

bungalow court not closer to the property line on Marlborough Avenue than eighteen feet on Lots 42 and 43, Block 7, Wilshire Place.

That the provisions of Setback Ordinance No. 12321, of the ordinances of the City of San Diego, California, be and they are hereby suspended, in so far as they relate to the property mentioned above.

RESOLUTION NO. 68925

BE IT RESOLVED by the Council of the City of San Diego, as follows: That, subject to revocation by the City Council, permission is hereby granted to Lillian M. Shelton, 1026 - 43rd Street, to operate a rest home, with no mental cases, in Zone R-2, on Lot 52, Broadway Acres, street address 1040 - 43rd Street.

That a variance to the restrictions of Ordinance No. 35, New Series, of the ordinances of the City of San Diego, California, be and it is hereby granted, in so far as said restrictions relate to the property mentioned above.

RESOLUTION NO. 68926

BE IT RESOLVED by the Council of the City of San Diego, as follows: That the petition contained in Document No. 312122, for paving the Alley in Block 6, Frary Heights, is hereby granted.

The City Engineer is hereby authorized to furnish a description of the assessment district, and a plat of the district of lands to be assessed for this proposed improvement.

RESOLUTION NO. 68927

BE IT RESOLVED by the Council of the City of San Diego, as follows:

That the petition contained in Document No. 312207, for paving the Alley in Block 20. University Heights, is hereby granted.

The City Engineer is hereby authorized to furnish a description of the assessment district, and a plat of the district of lands to be assessed for this proposed improvement.

RESOLUTION NO. 68928

BE IT RESOLVED by the Council of the City of San Diego, as follows: That the request of Torrey Pine Troop #46, Girl Scouts of America, by Mrs. Alice G. Campbell, 1268 Prospect Street, La Jolla, for permission to use a small tract of land near the southern extremity of the City Farm for erecting a Girl Scout Camp, is hereby tentatively granted; subject to recommendations of the Director of Public Works under date of February 14th, 1939.

RESOLUTION NO. 68929

BE IT RESOLVED by the Council of the City of San Diego, as follows: That Document No. 312231, a report on preliminary investigation of the cost of paving and otherwise improving Cedar Street, between California Street and Pacific Highway, is hereby referred to the City Attorney for preparation of an appropriate resolution to advance the proceedings.

RESOLUTION NO. 68930

BE IT RESOLVED by the Council of the City of San Diego, as follows: That the request of John Zweck, contained in Document No. 311998, for removal of an ornamental light post near Lot 9, in Block 195 of Roseville, is hereby referred to the City Manager with power to act; with the understanding that Mr. Zweck will pay any expense incurred.

RESOLUTION NO. 68931

BE IT RESOLVED by the Council of the City of San Diego, as follows: That the salary range of the Superintendent of the Civic Center Building of \$86.50 to \$108.00 per month; being one-half of Standard Rate No. 16; is hereby adopted, as recommended by the Civil Service Commission.

RESOLUTION NO. 68932

WHEREAS, the Civil Service of The City of San Diego has recommended that the scale of compensation for the position of Superintendent of the San Diego City and County Administration Building and Grounds, created by Ordinance No. 1525 of the Ordinances of The City of San Diego, entitled, "An Ordinance establishing a plan and system for jointly maintaining and operating the San Diego City and County Administration Building on the Civic Center site," be from \$86.50 to \$108.00 per month; NOW, THEREFORE, BE IT RESOLVED, By the Council of The City of San Diego, as follows:

That the compensation attached to the position of Superintendent of the San Diego City and County Administration Building and Grounds payable by the City of San Diego be, and the same is hereby fixed at the sum of One Hundred Eight and no/100 Dollars (\$108.00) per month.

BE IT FURTHER RESOLVED, that the City Clerk be, and he is hereby authorized to insert in Section 6, page 6 of said Ordinance No. 1525, following the words "The salary attached to said position shall be", the sum hereinabove determined to be the salary attached to said position.

Approved as to form by D.L.AULT, City Attorney. By H.B.Daniel Assistant City Attorney. Passed and adopted by the said Council of the said City of San Diego, California, this 21st day of February, 1939, by the following vote, to-wit:

---Councilmen: Wansley, Housh, Fish, Stannard and Siebert. YEAS

Councilmen: None. NAYS ---ABSENT---Councilman: Crandall and Mayor Benbough. (SEAL) ATTEST:

JOHN S. SIEBERT.

Vice-Mayor of the City of San Diego, California J.M.ASHLEY

City Clerk of the City of San Diego, California By Clark M. Foote Jr. Deputy...

City Clerk of the City of San Diego, California

By Clark M. Foote Jr. Deputy

I HEREBY CERTIFY that the above and foregoing resolution was passed by the Council of the said City of San Diego, at the time and by the vote, above stated. J.M.ASHLEY

(SEAL)

RESOLUTION NO. 68933

WHEREAS, by Ordinance No. 1525 of the Ordinances of The City of San Diego, entitled, "An Ordinance establishing a plan and system for jointly maintaining and operating the San Diego City and County Administration Building on the Civic Center site," there was created in the Classified Civil Service of The City of San Diego the position of Superintendent of the San Diego City and County Administration Building and Grounds; and

WHEREAS, it was provided by said ordinance that the Council shall by resolution appoint to said position the person qualified under the rules of the Civil Service of The City of San Diego, and it appears that at the present time there is no eligible list in said Civil Service for said position and it is necessary immediately to fill the same temporarily until an eligible list shall be created; NOW, THEREFORE,

BE IT RESOLVED, By the Council of The City of San Diego, as follows:

That W.E.Roberts be, and he is hereby temporarily appointed to the position of Superintendent of the San Diego City and County Administration Building and Grounds, to serve until there shall have been created in the City Civil Service an eligible list for such position from which a permanent appointment can be made; provided, however, that this appointment shall not be for a longer period than sixty days from the date of the adoption of this resolution.

Approved as to form by D.L.AULT, City Attorney By H.B.Daniel Assistant City Attorney. Passed and adopted by the said Council of the said City of San Diego, California, this 21st day of February, 1939, by the following vote, to-wit:

| YEAS Councilmen: Wansley, Housh, Fi | sh, Stannard, and Siebert. | | | |
|---|--|--|--|--|
| NAYS Councilmen: None. ABSENT Councilman: Crandall and Mayor Benbough. | | | | |
| (SEAL) ATTEST: | JOHN S. SIEBERT. | | | |
| | Vice-Mayor of the City of San Diego, California J.M.ASHLEY | | | |
| | City Clerk of the City of San Diego, California By Clark M. Foote Jr. Deputy | | | |
| I HEREBY CERTIFY that the above | ve and foregoing resolution was passed by the Council | | | |
| of the said City of San Diego, at the time and by the vote, above stated. J.M.ASHLEY | | | | |
| | City Clerk of the City of San Diego, California | | | |
| (SEAL) | By Clark M. Foote Jr. Deputy | | | |
| | | | | |
| | UTION NO. 68934 of the City of San Diego, as follows: | | | |
| That Document No. 312281, a Communication from Councilman John S. Siebert recom- | | | | |
| mending certain transfers of funds and arrangements for paying City personnel working on | | | | |
| the Civic Center Building and grounds, is hereby referred to the City Manager and to the City Attorney for preparation of the necessary ordinance. | | | | |
| | | | | |
| R E S O L | UTION NO. 68935 | | | |
| BE IT RESOLVED by the Council | of the City of San Diego, as follows: | | | |
| That the City Attorney is here | by requested to send a copy of his opinion regarding Sivic Center Building to the Civil Service Commission. | | | |
| the satary of the Superincendent of the C | vivie center building to the start beivice commission. | | | |
| | | | | |
| | | | | |

RESOLUTION NO. 68936

BE IT RESOLVED by the Council of the City of San Diego, as follows: That the ^City Attorney is hereby authorized to prepare a resolution authorizing the Building Committee to expend from the Building Completion Fund money to build a magazine stand and make alterations in the concession stand; not to exceed \$100.00 for caps on vent pipes; not to exceed \$500.00 for cleaning brick steps.

RESOLUTION NO. 68937

BE IT RESOLVED by the Council of the ^City of San Diego, as follows: That the claim of Laurence K. Gompertz, 3405 Xenophon Street, filed on January 12th, 1939, against the ^City of ^San Diego, in the amount of \$51.23; alleged to be due for property damage caused when claimant drove his car into a hole which had been excavated by ^City employees in the paved alley between Fairmount and 44th Streets; be and said claim is hereby denied.

RESOLUTION NO. 68938

BE IT RESOLVED by the Council of the City of San Diego, as follows: That the claim of Hubert W. McQuire and Georgia McQuire, filed on February 7th, 1939, against the City of San Diego, in the amount of \$1,000.00; alleged to be due on account of property damage and personal injuries caused through a collision between claimant's automobile and a City owned automobile driven by a Police Officer; said collision occurring on or about December 11th, 1938, at the intersection of Green and Ebers Street; be and said claim is hereby denied.

RESOLUTION NO. 68939

BE IT RESOLVED by the Council of the City of San Diego, as follows:

That the claim of Mary G. Medine, 760 Armada Terrace, Point Loma, filed on February 4th, 1939, against the City of San Diego, in the amount of \$40.80; alleged to be due on account of property damage caused by the over-flow of water in claimant's bathroom; be and said claim is hereby denied.

RESOLUTION NO. 68940

BE IT RESOLVED, by the Council of the City of San Diego, as follows: That Change Order No. 5 in connection with the contract for the construction of Police Headquarters, Jail and Courts, as recommended by the Architects, be, and the same is hereby approved.

| - | This Change Order is as follow | ws: | AD | DITIONS | |
|---|----------------------------------|----------------------------------|-----|---------|--|
| | ITEM #1 - Install two hose rac | | \$ | 157.16 | |
| | | three phase to single phase, | | 149.85 | |
| | | conduit from pole to transformer | | 149.20 | |
| | #4 - Raising recreation of | court wall to greater height | | 167.70 | |
| | #5 - Install 5 toilets - | 3 basins - 1 urinal on mezzanine | | | |
| | | floor | | 352.82 | |
| | #6 - Install radiators or | | | 214.54 | |
| | #7 - Install wood fixture | es in three Court rooms | 1 | ,015.00 | |
| | #8 - Install wood beams i | in Court rooms #2 & #3 | 1 | ,705.40 | |
| | | laster in Court rooms on second | | | |
| | floor and in Court | t rooms #2 & #3 | | 395.00 | |
| | #10- Boring beams for el | lectrical conduit | | 16.81 | |
| · | | | \$4 | .323.48 | |

Presented by R W Flack. Approved as to form by D.L.AULT, City Attorney By H.B.Daniel Assistant City Attorney.

RESOLUTION NO. 68941

AUTHORIZING PAYMENT OF \$8.25 OUT OF THE SMALL CLAIMS PAYMENT FUND IN FULL SETTLEMENT OF CLAIM OF HARRIET VINSON ALLEN.

BE IT RESOLVED, By the Council of The City of San Diego, as follows:

That the claim of Harriet Vinson Allen, 2536 B Street, San Diego, California, filed with the City Auditor of said City a claim for damages on February 6, 1939, in the amount of \$8.25, alleged to be due for automobile damages caused by a Fire Department automobile pulling away from the curb into claimant's car near 9th Avenue and E Street, on January 19, 1939, be, and the same is hereby granted.

BE IT FURTHER RESOLVED, that the City Auditor and Comptroller of said City be, and he is hereby authorized and directed to make payment from the Small Claims Payment Fund to Harriet Vinson Allen of the sum of \$8.25, in full settlement of the claim hereinabove mentioned, upon the delivery to said City Auditor and Comptroller of a duly executed release, the form of which shall be approved by the City Attorney. Approved as to form by D.L.Ault, City Attorney by J.H.McKinney Deputy City Attorney. Passed and adopted by the said Council of the said City of San Diego, California, this 21st day of February, 1939, by the following vote, to-wit: --- Councilmen: Wansley, Housh, Fish, Stannard and Siebert. YEAS NAYS --- Councilmen: None. ABSENT--- Councilman: Crandall and Mayor Benbough. JOHN S. SIEBERT (SEAL) ATTEST: Vice-Mayor of the City of San Diego, California J.M.ASHLEY City Clerk of the City of San Diego, California By Clark M. Foote Jr. Deputy I HEREBY CERTIFY that the above and foregoing resolution was passed by the Council of the said City of San Diego, at the time and by the vote, above stated. J.M.ASHLEY City Clerk of the City of San Diego, California By Clark M. Foote Jr. Deputy (SEAL) RESOLUTION NO. 68942 AUTHORIZING PAYMENT OF THE SUM OF \$8.00 OUT OF THE SMALL CLAIMS PAYMENT FUND IN FULL SETTLEMENT OF THE CLAIM OF ALBERT C. RODRIGUEZ. WHEREAS, Albert C. Rodriguez, 1259 Tamarind Ave., Hollywood, California, filed with the City Auditor of The City of San Diego on February 14, 1939, a claim against said City in the amount of \$21.35 for damages to claimant's automobile incurred when a City-owned car collided with claimant's automobile on December 26, 1938, near Dulzura Summit; and WHEREAS, V.A.Parker of the Public Works Department has investigated said claim

and recommended that the City is liable for repairs in the amount of \$8.00; and WHEREAS, said Albert C. Rodriguez is willing to settle said claim for \$8.00; NOW THEREFORE, BE IT RESOLVED, By the Council of The City of San Diego, as follows: That the claim of Albert C. Rodriguez, filed with the City Auditor of said City February 14, 1939, for damages to his automobile incurred in a collision with a City-owned automobile on December 26, 1938, mear Dulzura Summit, be, and the same is hereby granted in the amount of \$8.00. BE IT FURTHER RESOLVED, that the City Auditor and Comptroller of said City be, and he is hereby authorized and directed to pay the sum of \$8.00 from the Small Claims Payment Fund, in full settlement of the claim hereinabove mentioned, upon delivery to said City Auditor and Comptroller of a duly executed release, the form of which shall be approved by the City Attorney. Approved as to form by D.L.AULT, City Attorney by J.H.McKinney Deputy City Attorney. Passed and adopted by the said Council of the said City of San Diego, California, this 21st day of February, 1939, by the following vote, to-wit: Councilmen: Wansley, Housh, Fish, Stannard and Siebert. YEAS NAYS ---Councilmen: None. ABSENT---Councilman: Crandall and Mayor Benbough. (SEAL) ATTEST: JOHN S. SIEBERT Vice-Mayor of the City of San Diego, California J.M.ASHLEY City Clerk of the City of San Diego, California By Clark M. Foote Jr. Deputy I HEREBY CERTIFY that the above and foregoing resolution was passed by the Council of the said City of San Diego, at the time and by the vote, above stated. J.M.ASHLEY City Clerk of the City of San Diego, California (SEAL) By Clark M. Foote Jr. Deputy RESOLUTION NO. 68943 BE IT RESOLVED by the Council of the City of San Diego, as follows: That the City Manager is hereby authorized to sign project application on behalf of the City for proposed improvement of paths in Torrey Pines Park, in accordance with recommendation from the Director of Public Works contained in Document No. 312282. RESOLUTION NO. 68944 BE IT RESOLVED by the Council of the City of San Diego, as follows: That the letter from the City Attorney under date of February 21st, 1939, relative to the problems in connection with jurisdiction of the Mission Beach Amusement Center, is hereby referred to a committee consisting of the City Manager, the City Attorney and Councilman Wesley C. Crandall. RESOLUTION NO. 68945 THAT WHEREAS, on January 7, 1939, T.B.Cosgrove, in a communication to the City Manager and City Attorney, wrote in part as follows: "There appears no justification for further retention of my services in this matter, and accordingly I am desirous of having my services terminated as of December 31,1939," all in connection with his formal employment as Special Water Counsel of The City of San Diego; NOW, THEREFORE BE IT RESOLVED By the Council of The City of San Diego, as follows: That this Council is appreciative of the valuable and efficient services rendered by Mr. Cosgrove during the entire period of his employment as such counsel; and BE IT FURTHER RESOLVED that the services of Mr. Cosgrove, as such Special Water Counsel, as contemplated by Resolution No. 64203, adopted March 31, 1936, be, and they are hereby terminated as of December 31, 1938, in accordance with the terms and conditions of his letter under date of January 7, 1939. BE IT FURTHER RESOLVED that the City Clerk be, and he is hereby authorized and directed to mail a certified copy of this resolution to Mr. Cosgrove. Presented by R W Flack. Approved as to form by D.L.Ault City Attorney. Passed and adopted by the said Council of the said City of San Diego, California, this 21st day of February, 1939, by the following vote, to-wit: --- Councilmen: Wansley, Housh, Fish, Stannard and Siebert. YEAS --- Councilmen: None. NAYS ABSENT--- Councilman: Crandall and Mayor Benbough

| (SEAL) A'I'I'ES'I': | JOHN S. SIEBERT | | |
|---|---|--|--|
| | Vice-Mayor of the City of San Diego, California J.M.ASHLEY | | |
| | City Clerk of the City of San Diego, California By Clark M. Foote Jr. Deputy | | |
| | by oldik M. Foote SI. Deputy | | |
| I HEREBY CERTIFY that the above of the said City of San Diego, at the time f | ve and foregoing resolution was passed by the Council ne and by the vote, above stated. | | |
| | J.M.ASHLEY | | |
| (SEAL) | City Clerk of the City of San Diego, California By Clark M. Foote Jr. Deputy | | |
| | | | |
| R E S O L U T I O N NO. 68946 BE IT RESOLVED by the Council of the City of San Diego, as follows: That permission be, and it is hereby granted to ^R .B.Walker, 3604 Gilmore Street, to re-use soil pipe and fittings that were a part of the phumbing of a building on Ocean Front Walk; said pipe and fittings to be installed at 733 Balboa Court; as petitioned for under Document No. 312283. | | | |
| BE IT RESOLVED By the Council That The City of San Diego doe expense to the County of San Diego, to pr for officers, clerks and attaches, judges departments of the Municipal Court of The and Court Room Building now in course of | UTION NO. 68947 of The City of San Diego, as follows: es hereby undertake and agree, without cost or rovide and make available the necessary office space s' chambers, jury rooms and court rooms for the five city of San Diego in the Police Headquarters, Jail construction by said City at the foot of Market s understood and agreed that the County of San Diego | | |

430will locate and maintain said Courts in the space so provided and made available. BE IT FURTHER RESOLVED that The City of San Diego will, and it does hereby undertake and agree to join with the County of San Diego in an application to the Federal Works Progress Administration, an agency of the Government of the United States, for an allotment of additional federal funds wherewith to complete the construction and finishing of the ground floor of the San Diego City and County Administration Building, Civic Center, San Diego, California, to provide for certain county departments and certain joint City and County functions, and that the unencumbered balance remaining in the joint completion fund heretofore created shall be used as and for the sponsors' contribution for such project, upon the express condition, however, that The City of San Diego shall not be called upon to contribute any money in addition to its proportion of said unencumbered balance, either by way of Sponsors' contribution to said project or otherwise, in connection with the construct ion and finishing of said ground floor. BE IT FURTHER RESOLVED, that this resolution shall be null and void, and of no force and effect unless and until the Board of Supervisors of the County of San Diego shall have passed and adopted a resolution identical in substance and effect. Presented by JOHN S. SIEBERT Approved as to form by H.B.DANIEL Passed and adopted by the said Council of the said City of San Diego, California, this 21st day of February, 1939, by the following vote, to-wit: YEAS - Councilmen: Wansley, Housh, Fish, Stannard and Siebert NAYS - Councilmen: None ABSENT-Councilman: Crandall and Mayor Benbough. (SEAL) ATTEST: JOHN S. SIEBERT Vice-Mayor of the City of San Diego, California J.M.ASHLEY City Clerk of the City of San Diego, California By CLARK M. FOOTE JR. Deputy I HEREBY CERTIFY that the above and foregoing resolution was passed by the Council of the said City of San Diego, at the time and by the vote, above stated. J.M.ASHLEY City Clerk of the City of San Diego, California (SEAL) By CLARK M. FOOTE JR. Deputy I HEREBY CERTIFY that the above and foregoing is a full, true and correct copy of Resolutions Nos. 68902 to 68947 inclusive of the Resolutions of the City of San Diego, California, as passed and adopted by the Council of said City on the 21st day of February, 1939. J.M.ASHLEY City Clerk of the City of San Diego, California Helen M. Willig Deputy By___ RESOLUTION NO. 68948 BE IT RESOLVED, By the Council of The City of San Diego, as follows: That the recommendation of the Building Committee of the joint Administration Building on the Civic Center that the sum of not to exceed Six Hundred Dollars (\$600.00) be expended for the following purposes in connection with the completion of said building, to-wit: Installation of caps on vent pipes, not to exceed the sum of \$100.00 \$500.00 Cleaning brick steps, not to exceed the sum of be, and the same is hereby adopted. BE IT FURTHER RESOLVED, that the City shall pay one-half of said amount expended, not to exceed Six Hundred Dollars (\$600.00), and the County of San Diego shall pay one-half thereof, out of the San Diego Civic Center Completion Construction Fund. BE IT FURTHER RESOLVED, that this resolution shall be null and void and of no force and effect unless and until the Board of Supervisors of the County of San Diego shall have passed and adopted a resolution identical in substance and effect. Presented by JOHN S. SIEBERT Approved as to form by H.B.DANIEL Passed and adopted by the said Council of the said City of San Diego, California, this 23rd day of February, 1939, by the following vote, to-wit: YEAS - Councilmen: Wansley, Housh, Fish, Stannard, Siebert and Mayor Benbough. NAYS - Councilmen: None. ABSENT-Councilman: Crandall. ATTEST: P.J.BENBOUGH (SEAL) Mayor of the City of San Diego, California J.M.ASHLEY City Clerk of the City of San Diego, California By CLARK M. FOOTE JR. Deputy I HEREBY CERTIFY that the above and foregoing resolution was passed by the Council of the said City of San Diego, at the time and by the vote, above stated. J.M.ASHLEY City Clerk of the City of San Diego, California By CLARK M. FOOTE JR. (SEAL) Deputy RESOLUTION NO. 68949 BE IT RESOLVED by the Council of the City of San Diego, as follows: That the City Manager is hereby authorized to procure 100,000 Heaven on Earth million dollar bonds, at a cost of not to exceed \$1000.00; also, 100,000 other pamphlets for not to exceed \$1000.00; for distribution at the Golden Gate Exposition. Requisitions are hereby authorized upon the Advertising and Publicity Fund to pay for this literature. RESOLUTION NO. 68950 BE IT RESOLVED by the Council of the City of San Diego, as follows: That the Manager's verbal recommendation to expend \$400.00 from the Advertising and Publicity Fund for a pamphlet advertising Old San Diego (Old Town) is hereby adopted. Requisitions are hereby authorized upon the Advertising and Publicity Fund to pay for this literature.

I HEREBY CERTIFY that the above and foregoing is a full, true and correct copy of Resolutions Nos. 68948 to 68950 inclusive of the Resolutions of the City of San Diego, California, as passed and adopted by the Council of said City on the 23rd day of February, 1939. J.M.ASHLEY

City Clerk of the City of San Diego, California

431

By______ Kelen In Willia _____ Deputy

R E S O L U T I O N NO. 68951 TALMADGE PARK LIGHTING DISTRICT NO. 3.

BE IT RESOLVED by the Council of the City of San Diego, as follows: That the proposed assessment of the total amount of the costs and expenses of the work or improvement of furnishing electric current for the lighting of 44TH STREET, between the southerly line of Talmadge Park Unit 3 and its termination in Highland Avenue; HIGHLAND AVENUE, between the southerly line of Talmadge Park Unit 3 and its termination in 44th Street; 45TH STREET, between the northerly line of Monroe Avenue and the southerly line of Lot 464, Talmadge Park Unit 3; MAX DRIVE, for its entire length; MONROE AVENUE, between Fairmount Avenue and 47th Street; 47th STREET, between Monroe Avenue and the northerly line of Talmadge Park Unit 3; NORMA DRIVE, for its entire length; CONSTANCE DRIVE, for its entire length; NATALIE DRIVE, for its entire length; and ADAMS AVENUE, between Natalie Drive and the easterly line of Talmadge Park Unit No. 3, produced southerly, in the City of San Diego, California, made and filed with the Clerk of said Council by the City Engineer of said City of San Diego, and which said proposed assessment is contained in the document entitled, "Engineer's Report and Assessment for Talmadge Park Lighting District No. 3," filed in the office of said City Clerk January 23, 1939, be, and the same is hereby confirmed.

BE IT FURTHER RESOLVED, that the report of said City Engineer, heretofore made and filed with the Clerk of said Council, being contained in said document hereinabove referred to, be, and the same is hereby adopted as a whole.

RESOLUTION NO. 68952

DIRECTING NOTICE INVITING SEALED PROPOSALS. TALMADGE

PARK LIGHTING DISTRICT NO. 2.

BE IT RESOLVED by the Council of the City of San Diego, California, as follows: That the City Clerk of the City of San Diego, California, be, and he hereby is,

directed to publish for two days, in the newspaper hereinafter designated, in the manner and form required by law, notice inviting sealed proposals or bids for doing all of the following work, to-wit:

The furnishing of electric current for the lighting of the ornamental street lights located on:

HART DRIVE, for its entire length;

ARGOS DRIVE, for its entire length;

ALDER PLACE, for its entire length; and

JEFFERSON STREET, between the westerly line of Talmadge Park Unit No. 2 and its termination in Alder Place.

Said furnishing of electric current shall be for a period of one year from and including April 1, 1939, to-wit, to and including March 31, 1940.

All of said work shall be done strictly in accordance with the plans and specifications contained in the report of the City Engineer of said City, being document entitled, "Engineer's Report and Assessment for Talmadge Park Lighting District No. 2," filed January 13, 1939, in the office of the City Clerk of said City.

That The SAN DIEGO SUN, a daily newspaper, published and circulated and of general circulation in said City of San Diego, is hereby designated as the newspaper in which said notice inviting sealed proposals for doing the said work, shall be published, in the manner and form, and by the persons required by law.

Passed and adopted by the said Council of the said City of San Diego, California, this 28th day of February, 1939, by the following vote, to-wit: YEAS-Councilmen: Crandall, Wansley, Housh, Fish, Stannard and Mayor Benbough NAYS-Councilmen: None

ABSENT-Councilman: Siebert

ATTEST: P.J.BENBOUGH Mayor of the City of San Diego, California J.MASHLEY (SEAL) (SEAL) City Clerk of the City of San Diego, California By CLARK M. FOOTE, JR Deputy.

I HEREBY CERTIFY that the above and foregoing resolution was passed by the Council of the said City of San Diego, at the time and by the vote above stated. J.M.ASHLEY City Clerk of the City of San Diego, California (SEAL) By CLARK M. FOOTE, JR Deputy. RESOLUTION NO. 68953 DIRECTING NOTICE INVITING SEALED PROPOSALS. TALMADGE PARK LIGHTING DISTRICT NO. 1. BE IT RESOLVED by the Council of the City of San Diego, California, as follows: That the City Clerk of the City of San Diego, California, be, and he hereby is, directed to publish for two days, in the newspaper hereinafter designated, in the manner and form required by law, notice inviting sealed proposals or bids for doing all of the following work, to-wit: The furnishing of electric current for the lighting of the ornamental street lights located on: VAN DYKE AVENUE, between the southerly and northerly boundary lines of Talmadge Park; TALMADGE DRIVE, for its entire length; VAN DYKE PLACE, for its entire length; and ADAMS AVENUE, between the westerly line of Talmadge Park and the southerly prolongation of the easterly line of Lot 184, Talmadge Park. Such furnishing of electric current shall be for a period of one year from and including April 1, 1939, to-wit, to and including March 31, 1940. All of said work shall be done strictly in accordance with the plans and specifications contained in the report of the City Engineer of said City, being document entitled, "Engineer's Report and Assessment for Talmadge Park Lighting District No. 1," filed January 12, 1939, in the office of the City Clerk of said City.

That The SAN DIEGO SUN, a daily newspaper, published and circulated and of general circulation in said City of San Diego, is hereby designated as the newspaper in which said notice inviting sealed proposals for doing the said work, shall be published, in the manner and form, and by the persons required by law. Passed and adopted by the said Council of the said City of San Diego, California, this 28th day of February, 1939, by the following vote, to-wit: YEAS-Councilmen: Crandall, Wansley, Housh, Fish, Stannard and Mayor Benbough NAYS-Councilmen: None ABSENT-Councilman: Siebert ATTEST: P.J.BENBOUGH

Mayor of the City of San Diego, California J.M.ASHLEY City Clerk of the City of San Diego, California By CLARK M. FOOTE, JR

(SEAL)

432

Deputy.

Deputy.

I HEREBY CERTIFY that the above and foregoing resolution was passed by the Council of the said City of San Diego, at the time and by the vote above stated. J.M.ASHLEY

City Clerk of the City of San Diego, California

By CLARK M. FOOTE, JR

(SEAL)

RESOLUTION ORDERING WORK NO. 68954 ALLEY IN BLOCK "B" STERLINGWORTH.

RESOLVED, by the Council of the City of San Diego, California, that the public interest and convenience require the work hereinafter described to be done, and therefore the said Council hereby orders the following work to be done and improvement to be made in said City, to-wit:

All the street work described in Resolution of Intention No. 68720, adopted by the Council on January 10, 1939, and on file in the office of the City Clerk of said City for the grading and paving of the ALLEY IN BLOCK "B", STERLINGWORTH, in the City of San Diego, California, within the limits and as particularly described in said Resolution of Intention.

For a particular description of the work reference is hereby made to said Resolution of Intention.

The costs and expenses of said work and improvement are to be assessed upon the district which is more particularly described in said Resolution of Intention.

The said Council determined that serial bonds extending over a period ending nine years from the second day of January next succeeding the fifteenth day of the next October following their date, bearing interest at the rate of six per cent per annum, shall be issued to represent assessments of twenty-five dollars or more for the expenses of said work and improvement, as provided by the Improvement Act of 1911, and amendments thereto.

For further particulars, reference is hereby made to said Resolution of Intention. The City Clerk of said City is hereby directed to post conspicuously for five (5) days, on or near the Council chamber door of the said Council, in the manner and form required by law, a notice, with specifications, together with a copy of the prevailing wage adopted by Resolution No. 68649, adopted on the 20th day of December, 1938, all of which is more particularly set forth in the Resolution of Intention, inviting sealed proposals or bids for doing the work ordered; and said Clerk is hereby directed to fublish twice in the San Diego Sun a daily newspaper published and circulated in said City, and hereby designated for the purpose by said Council a notice inviting such proposals for doing the said work, and referring to the specifications and prevailing wage schedule posted or on file.

Passed and adopted by the said Council of the said City of San Diego, California, this 28th day of February, 1939, by the following vote, to-wit: YEAS-Councilmen: Crandall, Wansley, Housh, Fish, Stannard and Mayor Benbough NAYS-Councilmen: None

ABSENT-Councilman: Siebert

/

ATTEST: P.J.BENBOUGH

Mayor of the City of San Diego, California J.M.ASHLEY

City Clerk of the City of San Diego, California

(SEAL)

By CLARK M. FOOTE, JR Deputy.

I HEREBY CERTIFY that the above and foregoing resolution was passed by the Council of the said City of San Diego, at the time and by the vote, above stated. J.M.ASHLEY

(SEAL)

City Clerk of the City of San Diego, California By CLARK M. FOOTE, JR

Deputy.

RESOLUTION NO. 68955

RESOLUTION DIRECTING THE ASSESSMENT TO BE MADE AND SIGNED BY THE CITY ENGINEER - ALLEY IN BLOCK "B" STERLINGWORTH.

WHEREAS, The Council of the City of San Diego, did on the 10th day of January, 1939, pass Resolution of Intention No. 68720, ordering certain work and improvements to be made in pursuance of proceedings taken under the "Improvement Act of 1911" and which are described in said Resolution of Intention, reference to said Resolution being hereby expressly made for further particulars; and

WHEREAS, said Council desires that the assessment hereafter to be made in the pro-

ceeding shall be made and signed by the City Engineer; NOW, THEREFORE, BE IT RESOLVED by the Council of the City of San Diego, as follows: That the assessment hereafter to be made, covering cost and expenses of the work to be done and improvement to be made, as described in said Resolution of Intention No. 68720, shall be made and signed by the City Engineer instead of by the Superintendent of Streets of said City.

Passed and adopted by the said Council of the said City of San Diego, California, this 28th day of February, 1939, by the following vote, to-wit: YEAS-Councilmen: Crandall, Wansley, Housh, Fish, Stannard and Mayor Benbough NAYS-Councilmen: None ABSENT-Councilman: Siebert

> ATTEST: P.J.BENBOUGH Mayor of the City of San Diego, California J.M.ASHLEY City Clerk of the City of San Diego, California By CLARK M. FOOTE, JR Deputy.

(SEAL)

I HEREBY CERTIFY that the above and foregoing resilution was passed by the Council of the said City of San Diego, at the time and by the vote, above stated. J.M.ASHLEY (SEAL) City Clerk of the City of San Diego, California By CLARK M. FOOTE, JR Deputy. RESOLUTION NO. 68956 RESOLUTION DIRECTING THE WORK TO BE DONE UNDER THE DIRECTION OF THE CITY ENGINEER - ALLEY IN BLOCK "B" STERLINGWORTH. WHEREAS, the Council of the City of San Diego did, on the 10th day of January, 1939, pass its Resolution of Intention No. 68720 to order certain work to be done and im-provement to be made in the Alley in Block "B" Sterlingworth, which Resolution of Intention is hereby expressly referred to for further particulars, and said Council did thereafter on the 28th day of February, 1939, duly pass its Resolution Ordering Work No. 68954, ordering said work to be done and said improvement to be made in said Alley in Block "B" Sterlingworth, which said Resolution Ordering Work is also hereby referred to for further particulars; and WHEREAS, said Council desires that said work be done under the direction of the City Engineer of said City; NOW, THEREFORE, BE IT RESOLVED, by the Council of the City of San Diego, as follows: That said Council does hereby direct that the aforesaid work shall be done under the direction of the City Engineer of said City, and the materials used shall comply with said specifications and be to the satisfaction of said City Engineer, instead of the Superintendent of Streets of said City. Passed and adopted by the said Council of the said City of San Diego, California, this 28th day of February, 1939, by the following vote, to-wit: YEAS-Councilmen: Crandall, Wansley, Housh, Fish, Stannard and Mayor Benbough NAYS-Councilmen: None ABSENT-Councilman: Siebert ATTEST: P.J.BENBOUGH Mayor of the City of San Diego, California J.M.ASHLEY City Clerk of the City of San Diego, California (SEAL) By CLARK M. FOOTE, JR Deputy. I HEREBY CERTIFY that the above and foregoing resolution was passed by the Council of the said City of San Diego, at the time and by the vote, above stated. J.M.ASHLEY City Clerk of the City of San Diego, California (SEAL) By CLARK M. FOOTE, JR Deputy. RESOLUTION NO. 68957 RELATING TO PROPOSED ASSESSMENT FOR IMPROVEMENTS IN ALLEY IN BLOCK 174, UNIVERSITY HEIGHTS, AND A PORTION OF LINCOLN AVENUE. BE IT RESOLVED by the Council of the City of San Diego, California, that it contemplates the passage of a resolution of intention to make certain improvements for which an assessment will be levied, and that it is hereby determined as follows: 1. That the proposed improvement consists of the grading, paving and otherwise improving of the ALLEY IN BLOCK 174, UNIVERSITY HEIGHTS, between the south line of Polk Avenue and the north line of Lincoln Avenue, and the northerly half of LINCOLN AVENUE, between the east line of Alabama Street and the west line of Mississippi Street, in the City of San Diego, California. 2. That the boundary of the proposed district of lands to be assessed to pay the costs and expenses of said contemplated, improvement is shown upon that certain plat on file in the office of the City Clerk of saidCity under Document No. 312279. Reference is hereby made to said plat for a particular description of such district. 3. That said proposed improvement and said proposed assessment is to be done and made under the provisions of that certain act of the legislature of California commonly known and designated as the "Improvement Act of 1911" (Statutes of 1911, p. 730), and amendments thereto. 4. That, after considering the preliminary report of the City Engineer thereon and having determined the above matters, the initial view of this Council is that the said

Act of 1931."

contemplated improvement is one in which the probable assessments will not exceed the limitations set up by the "Special Assessment, Investigation, Limitation and Majority Protest

433

BE IT FURTHER RESOLVED, that the City Clerk of said City of San Diego be, and he is hereby authorized and directed to mail, prepaid, post cards, each with an addressed reply post card attached thereto, with the return postage thereon guaranteed, giving notice of said contemplated action, by addressing and mailing said cards to each person to whom land in the proposed assessment district is assessed on the last equalized County Assessment Roll, at his address as shown upon such roll, and to any person, whether owner in fee or having a lien upon, or legal or equitable interest in any land within said proposed district, who has filed his name and address and the designation of the land in which he is interested with the said City Clerk. Said return post card as sent out shall be addressed to the City Clerk of San Diego; said Clerk shall file his affidavit of mailing such notices and must include therein a list of the names and addresses tomwhom such notices were sent, all in manner and form as provided by law. Passed and adopted by the said Council of the said City of San Diego, California, this 28th day of February, 1939, by the following vote, to-wit: YEAS-Councilmen: Crandall, Wansley, Housh, Fish, Stannard and Mayor Benbough NAYS-Councilmen: None ABSENT-Councilman: Siebert ATTEST: P.J.BENBOUGH Mayor of the City of San Diego, California J.M.ASHLEY City Clerk of the City of San Diego, California (SEAL) By A.M.WADSTROM DEPUTY. I HEREBY CERTIFY that the above and foregoing resolution was passed by the Council of the said City of San Diego, at the time and by the vote, above stated. J.M.ASHLEY City Clerk of the City of San Diego, California (SEAL) By A.M.WADSTROM Deputy.

RESOLUTION OF INTENTION NO. 68958

MISSION BEACH LIGHTING DISTRICT NUMBER ONE.

RESOLVED, that it is the intention of the Council of the City of San Diego, California, pursuant to the provisions of the "Lighting District Ordinance of 1938" to order the following work to be done and improvement to be made in said City, to-wit:

The furnishing of electric current for the lighting of the street lamps on bracket arms attached to the poles between the street railway tracks on MISSION BOULEVARD between the southerly line of Ventura Place and the southerly line of Pacific Beach Drive, in the City of San Diego, California; together with the maintenance of said bracket arms, wires and lamps on said Mission Boulevard, within the limits above mentioned; Such furnishing of electric current and such maintenance of appliances shall be for a period of one year from and including May 15, 1939, to-wit, to and including May 14, 1940.

Said work of improvement shall be done in all respects according to, at the places shown by, and of the materials provided for in the plans and specifications therefor to be hereafter prepared by the City Engineer of said City, and furnished to this Council, as hereinafter set forth.

That the exterior boundaries of the district in said City of San Diego to be benefited by said improvement, and to be assessed to pay the costs and expenses thereof, and to be known as the assessment district, are hereby specified as follows, to-wit:

Beginning at the point of intersection of the southerly production of the easterly line of Ocean Front Walk with the southerly line of Ventura Place; thence northerly along the easterly line of Ocean Front Walk and its southerly production to the northwesterly cor ner of Block 247, Mission Beach; thence northwesterly in a direct line to the southwesterly corner of Block 389, Pacific Beach; thence northerly along the westerly line of Block 389 and its northerly production, to the northerly line of Pueblo Lot 1803; thence easterly along the northerly line of Pueblo Lot 1803 to an intersection with the northerly production of the easterly line of Block 249, Mission Beach; thence southerly along the easterly line of said Block 249 and its northerly and southerly productions, to the easterly line of Bayside Walk; thence southerly and easterly along the easterly and northerly lines of Bayside Walk to an intersection with the northerly production of the westerly line of Block 91, Mission Beach, as it now exists; thence southerly along the northerly production of the westerly line of said Block 91 to an intersection with the center line of Bayside Walk as it formerly existed, said point of intersection being the northwesterly corner of said Block 91, as it now exists; thence northeasterly, easterly and southeasterly along the center line of Bayside Walk as it formerly existed, to an intersection with the easterly production of the southerly line of Ventura Place; thence westerly along the southerly line of Ventura Place and its easterly production, to the point of beginning; excepting therefrom all public streets, roads, alleys, avenues and highways.

Said Council does hereby order that four-fifths of the costs and expenses of said improvement shall be assessed upon the district above described, and one-fifth of the costs and expenses of said improvement shall be paid out of the Treasury of said City, from the Street Light Fund of said City.

That the proposed improvement is hereby referred to the City Engineer of said City, and said City Engineer is hereby directed to make and file, with the Clerk of said Council, a report, in writing, presenting the following:

1. Plans and specifications for the work required in order to make said improvements;

2. An estimate of the cost of said improvement and of the incidental expenses in connection therewith;

3. A diagram showing the district referred to, and also the boundaries and dimensions of the respective subdivisions of the land within said district, each of which subdivisions shall be given a separate number in red ink upon said diagram.

4. A proposed assessment of the total amount of the costs and expenses of the proposed improvement upon the several subdivisions of land in said district in proportion to the estimated benefits to be received by such subdivisions, respectively, from said improvement, Said assessment shall refer to such subdivisions upon said diagram by the respective red ink numbers thereof, and shall show the names of the owners, if known, otherwise designating them as unknown. No mistake in the name of the owner of any parcel of land shall affect the validity of the assessment thereon.

5. BE IT FURTHER RESOLVED, that this Council by virtue of authority vested in it by provisions of "Lighting District Ordinance of 1938" does hereby determine to exercise the right, to the exclusion of all other bidders, to acquire in the name of the City of San Diego, California, at the sale for any delinquency arising from the non-payment of any assessment which shall be made and levied in these proceedings, any lien which shall accrue, or any property which is required to be sold, under the provisions of said ordinance appertaining to said proceedings, for the non-payment of any such assessment or any delinquency incurred by the non-payment thereof.

6. That the Auditor and Controller of the City of San Diego, California, be, and he is hereby designated for the purpose and is hereby directed to attend at any sale of property to be made for any delinquency of any assessment to be made and levied in this proceeding and at such sale he is hereby empowered to bid in and acquire, in the name of the City of San Diego, California, to the exclusion of other bidders, all liens and delinquent property at such delinquent sales. This proceeding shall be designated as Mission Beach Lighting District Number One. Passed and adopted by the said Council of the said City of San Diego, California this 28th day of February, 1939, by the following vote, to-wit: YEAS-Councilmen: Crandall, Wansley, Housh, Fish, Stannard and Mayor Benbough NAYS-Councilmen: None ABSENT-Councilman: Siebert ATTEST: P.J.BENBOUGH Mayor of the City of San Diego, California J.M.ASHLEY City Clerk of the City of San Diego, California (SEAL) By A.M.WADSTROM Deputy. I HEREBY CERTIFY that the above and foregoing resolution was passed by the Council of the said City of San Diego, at the time and by the vote, above stated. J.M.ASHLEY City Clerk of the City of San Diego, California (SEAL) By A.M.WADSTROM Deputy.

RESOLUTION NO. 68959

BE IT RESOLVED by the Council of the City of San Diego, as follows: That the City Engineer is hereby directed to prepare a plat showing the exterior boundaries of the district or lands in said City to be affected and benefited by and to be assessed to pay the costs, damages and expenses of the grading, paving and otherwise improving of CEDAR STREET, between California Street and Pacific Highway, in the City of San Diego, California.

RESOLUTION NO. 68960

BE IT RESOLVED by the Council of the City of San Diego, as follows: That a loading and unloading zone of eighteen (18) feet is hereby established, to extend north from the north side of the driveway at 542 - 15th Street.

RESOLUTION NO. 68961

BE IT RESOLVED by the Council of the City of San Diego, as follows: That any liability under the bond of James Fielding Vaughan executed by the said James Fielding Vaughan and the Glens Falls Indemnity Company to the City of San Diego, dated January 27, 1938, for any acts of said James Fielding Vaughan in the performance of his duty as Accountant City Treasurer's Department, on and after February 15, 1939, be considered as not covered by the terms of said bond; and that from and after said date of February 15, 1939, said Glens Falls Indemnity Company as surety, be released from future liability for any act committed by the said James Fielding Vaughan subsequent to said date. Approved as to form by: J.H.McKINNEY

RESOLUTION NO. 68962

BE IT RESOLVED by the Council of the City of San Diego, as follows:

That the Purchasing Agent of the City of San Diego be, and he is hereby authorized and instructed to advertise for sealed proposals or bids for the furnishing to the City of San Diego of

426 Lin. Ft. of 36" Centrifugal Reinforced Concrete Pipe " 30" 56 ** ** 11

756 11 ** " 24" ** **

As per specifications, etc. on file in the office of the City Clerk of the City of San Diego and bearing Document no. 312403; for use in the construction of Cedar Street storm drain, a W.P.A. Project. #9776.

Approved as to form: H.B.DANIEL

APPROVED FEB 28 1939 R.W.FLACK, City Manager.

RESOLUTION NO. 68963

BE IT RESOLVED by the Council of the City of San Diego, as follows:

That the deed of Union Title Insurance and Trust Company, executed in favor of The City of San Diego, bearing date February 20, 1939, conveying to said City an easement and right of way for street purposes through, along and across a portion of Pueblo Lot 186 of the Pueblo Lands of San Diego, according to the map thereof made by James Pascoe in the year 1870, a copy of which map is filed as Miscellaneous Map No. 36 in the office of the County Recorder of San Diego County, California, be, and the same is hereby accepted on the conditions therein expressed; and the land therein conveyed is hereby set aside and dedicat ed to the public use as and for a public street, and the same is hereby named SCOTT STREET;

And the City Clerk of said City is hereby authorized and directed to file the said deed of record in the office of the County Recorder of San Diego County, California, together with a certified copy of this resolution.

RESOLUTION NO. 68964

BE IT RESOLVED by the Council of the City of San Diego, as follows:

That the bid of the Daley Corporation on the improving of the west side of Euclid Avenue in front of Lots 29 and 30, Granada Tract, for the sum of \$2786.80 be, and the same is hereby accepted; and the contract for furnishing same is hereby awarded to said Daley Corporation.

BE IT FURTHER RESOLVED that the City Manager of the City of San Diego is hereby authorized and instructed to enter into and execute on behalf of The City of San Diego a contract with said Daley Corporation for furnishing of said improvement, pursuant to the plans and specifications therefor on file in the office of the City Clerk. Approved as to form: H.B.DANIEL

APPROVED FEB 27 1939 R.W.FALCK City Manager

CERTIFICATE OF CITY AUDITOR AND COMPTROLLER. I HEREBY CERTIFY that the indebtedness and obligation to be incurred by the contract or agreement authorized by the hereto

attached resolution, can be incurred without the violation of any of the provisions of the Charter of the City of San Diego; and I do hereby further certify, in conformity with the requirements of Section 80 of the Charter of the City of San Diego, that sufficient moneys to meet the obligations of said contract are actually in the Treasury, or are anticipated to come into the Treasury, to the credit of the appropriation from which the same are to be drawn, and that the said moneys now actually in the Treasury, together with the moneys anticipated to come into the Treasury, to the credit of said appropriation, are otherwise unencumbered.

Dated February 28, 1939. G.F.WATERBURY Auditor and Comptroller of the City of San Diego, California. To be paid out of Ordinance 1515-JB. Limited to \$2,786.80.

RESOLUTION NO. 68965

BE IT RESOLVED by the Council of the City of San Diego, as follows: That the bid of the Patten Blinn Lumber Company to furnish The City of San Diego with 95,000 board feet of Douglas Fir rough lumber for the sum of \$3520.15 be, and the same is hereby accepted; and the contract for furnishing same is hereby awarded to said Patten Blinn Lumber Company. BE IT FURTHER RESOLVED that the City Manager of the City of San Diego is hereby

authorized and instructed to enter into and execute on behalf of the City of San Diego, a contract with said Patten Blinn Lumber Company, for furnishing of said lumber, pursuant to the plans and specifications therefor on file in the office of the City Clerk. APPROVED as to form: H.B.DANIEL APPROVED FEB 27, 1939 R.W.FLACK, City Manager.

436

CERTIFICATE OF CITY AUDIMOR AND COMPEROLLER. I HEREBY CERTIFY that the indebtedness and obligation to be incurred by the contract or agreement authorized by the hereto attached resolution, can be incurred without the violation of any of the provisions of the Charter of the City of San Diego; and I do hereby further certify, in conformity with the requirements of Section 80 of the Charter of the City of San Diego, that sufficient moneys to meet the obligations of said contract are actually in the Treasury, or are anticipated to come into the Treasury, to the credit of the appropriation from which the same are to be drawn, and that the said moneys now actually in the Treasury, together with the moneys anticipated to come into the Treasury, to the credit of said appropriation, are otherwise unencumbered.

Dated February 28, 1939.

G.F.WATERBURY

Auditor and Comptroller of the City of San Diego, California. To be paid out of Ordinance 1533-ON. Limited to \$3,520.15.

RESOLUTION NO. 68966

BE IT RESOLVED by the Council of the City of San Diego, as follows: That Resolution No. 68947 of the Council of said City, adopted February 21, 1939, be, and the same is hereby repealed.

RESOLUTION NO. 68967

EE IT RESOLVED by the Council of the City of San Diego, as follows: That the City of San Diego will and it does hereby undertake and agree to join with the County of San Diego in an application to the Federal Works Progress Administration, or the Federal Emergency Administration of Public Works, being agencies of the Government of the United States, for an allotment of additional Federal funds wherewith to complete the construction and the finishing of the ground floor of the San Diego City and County Administration Building, Civic Center, San Diego, California, to provide for certain County departments and certain joint City and County functions, and that the unencumbered balance remaining in the joint Completion Construction Fund heretofore created shall be used as and for the sponsors' contribution for said project, upon the express condition, however, that The City of San Diego shall not be called upon to contribute any money in addition to its proportion of said unencumbered balance, by way of sponsors' contribution to said project in connection with the construction and finishing of said ground floor. Provided, further, that nothing herein contained shall be construed as changing, amending, modifying or abrogating in any manner the terms and conditions of any existing contract or agreement between said City and said County relating to the construction, completion, maintenance or operation of said Administration Building.

BE IT FURTHER RESOLVED, that the Board of Supervisors of said County shall have the right and authority to employ an inspector for said project at a salary of not to exceed \$275 per month, payable from said joint Completion Construction Fund; said employment to be effective March 1, 1939 and to continue at the pleasure of the said Board of Supervisors, but in no event beyond the date of rejection of said project by the said Federal agencies, or the completion of the same, whichever date occurs earlier.

BE IT FURTHER RESOLVED, that The City of San Diego hereby undertake and agree, without cost or expense to the County of San Diego, to provide and make available the necessary office space for officers, clerks and attaches, judges' chambers, jury rooms and court rooms for the five departments of the Municipal Court of the City of San Diego in the Police Headquarters, Jail and Courtroom building now in course of construction by said City at the foot of Market Street, in the City of San Diego, it being understood and agreed that the County of San Diego will locate and maintain the five departments of said Municipal Court in said building in the space so provided and made available therein by the City of San Diego.

BE IT FURTHER RESOLVED, that this resolution shall be null and void and of no force and effect unless and until the Board of Supervisors of the County of San Diego shall have passed and adopted a resolution identical in substance and effect. Approved as to form by: H.B.DANIEL

Passed and adopted by the said Council of the said City of San Diego, California, this 28th day of February, 1939, by the following vote, to-wit: YEAS-Councilmen: Crandall, Wansley, Housh, Fish, Stannard and Mayor Benbough NAYS-Councilmen: None ABSENT-Councilman: Siebert

> ATTEST: P.J.BENBOUGH Mayor of the City of San Diego, California J.M.ASHLEY City Clerk of the City of San Diego, California By A.M.WADSTROM Deputy.

(SEAL)

(SEAL)

I HEREBY CERTIFY that the above and foregoing resolution was passed by the Council of the said City of San Diego, at the time and by the vote, above stated.

J.M.ASHLEY

City Clerk of the City of San Diego, California

By A.M.WADSTROM

Deputy.

$R \in SOLUTION NO. 68968$

BE IT RESOLVED by the Council of the City of San Diego, as follows: That the petition of the Oneira Club, 4649 Hawley Boulevard, contained in Document No. 312259, for permission to arrange for a fence outside their property lines to enclose a portion of Hawley Boulevard, seven feet wide by 130 feet long, is hereby denied.

RESOLUTION NO. 68969

BE IT RESOLVED by the Council of the City of San Diego, as follows:

That permission is hereby granted to Alfred C. Buck, 4735 Morena Boulevard, to place an ornamental sign on Garnet Street and Lamont Street, at the southwest corner, directing people to the Full Gospel Temple at Pacific Beach.

That permission is also granted to Alfred C. Buck to hold street meetings at the Crystal Pier on Sunday evenings, as petitioned for under Document No. 312284.

Both these permits are granted on condition that any complaint of a community disturbance shall be found a reason for immediate discontinuance; that no collections or solicitations for funds shall be made; and that the outdoor service shall not be claimed as grounds for community solicitation of funds.

RESOLUTION NO. 68970

BE IT RESOLVED by the Council of the City of San Diego, as follows: That the petition of E.G.Brown, 3036 Ivy Street, contained in Document No.312386 for permission to operate a refreshment stand on Broadway, near the San Diego Consolidated Gas and Electric Company building, is hereby referred to the City Manager.

RESOLUTION NO. 68971

BE IT RESOLVED by the Council of the City of San Diego, as follows: That the petition of Karl A. Hammond, 3680 - Fourth Avenue, for permission to have open air street meetings by an organization known as the Brethren, at 3rd Avenue and Market Street, at 4th Avenue and Market Street and at 5th Avenue and G Street, is hereby referred to the Municipal Traffic Commission, via the Traffic Division of the Police Department.

RESOLUTION NO. 68972

BE IT RESOLVED by the Council of the City of San Diego, as follows: That the proposed ordinance contained in Document No.311687, providing for the registration of Solicitors, Peddlers, Hawkers and Salesmen, etc., is hereby referred to Councilmen Bruce R; Stannard, John S. Siebert and Addison E. Houshfor consideration and study.

RESOLUTION NO. 68973

BE IT RESOLVED by the Council of the City of San Diego, as follows: That the claim of David W. Nelson, 3617 West 61st Street, Los Angeles, filed on February 14th, 1939, against the City of San Diego, in the amount of \$180.00; alleged to be due on account of over-payment of a Used Truck Dealer's License fee; be and said claim is hereby denied.

RESOLUTION NO. 68974

BE IT RESOLVED BY THE Council of the City of San Diego, as follows: That the claim of Harold H. Turtoy, 2315 El Cajon Boulevard, filed on February 9th, 1939, against the City of San Diego, in the amount of \$160.00; said amount alleged to be due on account of property damage caused to his car and two typewriters which were in the car, and also a doctor's bill in attending to cut on claimant's head, when a Harbor Department truck ran into the side of his car; is hereby granted.

It is hereby directed that the sum of \$160.00 shall be paid Harold H. Turtoy, in full settlement of his claim, from the "Harbor Operation and Maintenance Fund".

RESOLUTION NO. 68975

BE IT RESOLVED by the Council of the City of San Diego, as follows: That the request of the San Diego Junior Chamber of Commerce for permission to install banners at various locations, contained in Document No. 312321, is hereby denied. The City Manager is hereby delegated power to grant permission to place posters on light poles, if desired.

RESOLUTION NO. 68976

BE IT RESOLVED by the Council of the City of San Diego, as follows:

That temporary allocation of the Government Reference Library space on the fourth floor of the Civic Center Building to the Historical Records Survey is hereby authorized, for use in their research of City and County records; as recommended by the Building Committee, Civic Center.

Be It Further Resolved, that this resolution shall be null and void and of no force and effect unless and until the Board of Supervisors of the County of San Diego shall have passed and adopted a resolution identical in substance and effect.

RESOLUTION NO. 68977

BE IT RESOLVED by the Council of the City of San Diego, as follows: That the City Manager is hereby authorized to proceed with the program of rehibil itation of office furniture, and requested to bring in an appropriation ordinance for next Tuesday's meeting to cover the expense involved.

RESOLUTION NO. 68978 RELATING TO PROPOSED ASSESSMENT FOR IMPROVEMENTS IN ALLEY IN BLOCK 53, UNIVERSITY HEIGHTS. BE IT RESOLVED by the Council of the City of San Diego, California, that it contemplates the passage of a resolution of intention to make certain improvements for which an assessment will be levied, and that it is hereby determined as follows: 1. That the proposed improvement consists of the grading and paving of the ALLEY IN BLOCK 53, UNIVERSITY HEIGHTS, in said City, between the north line of Monroe Avenue and the south line of Madison Avenue. 2. That the boundary of the proposed district of lands to be assessed to pay the costs and expenses of said contemplated improvement is shown upon that certain plat on file in the office of the City Clerk of said City under Document No. 312264. Reference is hereby made to said plat for a particular description of such district. 3. That said proposed improvement and said proposed assessment is to be done and made under the provisions of that certain act of the legislature of California commonly known and designated as the "Improvement Act of 1911" (Statutes of 1911, p. 730), and amend ments thereto. 4. That, after considering the preliminary report of the City Engineer thereon and having determined the above matters, the initial view of this Council is that the said contemplated improvement is one in which the probable assessments will not exceed the limitations set up by the "Special Assessment, Investigation, Limitation and Majority Protest Act of 1931." BE IT FURTHER RESOLVED, that the City Clerk of said City of San Diego be, and he is hereby authorized and directed to mail, prepaid, post cards, each with an addressed reply post card attached thereto, with the return postage thereon guaranteed, giving notice of said contemplated action, by addressing and mailing said cards to each person to whom land in the proposed assessment district is assessed on the last equalized County Assessment Roll, at his address as shown upon such roll, and to any person, whether owner in fee or having a lien upon, or legal or equitable interest in any land within said proposed district, who has filed his name and address and the designation of the land in which he is interested with the said City Clerk. Said return post card as sent out shall be addressed to the City

1

Clerk of San Diego; said Clerk shall file his affidavit of mailing such notices and must include therein a list of the names and addresses to whom such notices were sent, all in manner and form as provided by law. Passed and adopted by the said Council of the said City of San Diego, California, this 28th day of February, 1939, by the following vote, to-wit: YEAS-Councilmen: Crandall, Wansley, Housh, Fish, Stannard and Siebert NAYS-Councilmen: None ABSENT-Mayor Benbough ATTEST: JOHN S. SIEBERT ViceLMayor of the City of San Diego, California J.M.ASHLEY (SEAL) City Clerk of the City of San Diego, California . By CLARK M. FOOTE, JR Deputy. I HEREBY CERTIFY that the above and foregoing resolution was passed by the Council of the said City of San Diego, at the time and by the vote, above stated. J.M.ASHLEY (SEAL) City Clerk of the City of San Diego, California . By CLARK M. FOOTE, JR Deputy. I HEREBY CERTIFY that the above and foregoing is a full, true and correct copy of Resolutions Nos. 68951 to 68978 inclusive of the Resolutions of the City of San Diego, California, as passed and adopted by the Council of said City on the 28th day of February, 1939. J.M.ASHLEY City Clerk of the City of San Diego, California By_____ Helen m. Willig_____ Deputy. RESOLUTION NO. 68979 BE IT RESOLVED by the Council of the City of San Diego, as follows: That the protest of Mathilda Meyers, filed in the office of the City Clerk under date of February 23, 1939 and bearing Document Nol 312350, against the Engineer's estimate of the cost of the proposed paving of the Alley in Block 9, Wilshire Place, be and the protest is hereby overruled. RESOLUTION NO. 68980 BE IT RESOLVED by the Council of the City of San Diego, as follows: That the matter of a mosquito nuisance in Mission Hills; which supervisor Walter Bellon requests be abated; is hereby referred to the City Manager. R E S O L U T I O N NO. 68981 BE IT RESOLVED by the Council of the City of San Diego, as follows: That the City Manager is hereby authorized to expend \$450.00 from the Advertising and Publicity Fund for sending the San Diego State College basketball team to Kansas City, Missouri; and to make arrangements with the team so that publicity is given to San Diego and environs. RESOLUTION NO. 68982 BE IT RESOLVED by the Council of the City of San Diego, as follows: That the Mission Beach Amusement Center matter is hereby referred to the City Attorney and the City Manager with instructions to expedite the following items: Determining the status of the Pickering lease. Obtaining from the State Park Commission a ruling on what buildings can be kept up or torn down. The acceptance of the offer of the Pickering Estate. RESOLUTION NO. 68983 BE IT RESOLVED by the Council of the City of San Diego, as follows: WHEREAS, the Council has had presented to it a letter from Senator Ed Fletcher as follows: "California Legislature

SENATE Fifty-Third Session March 2, 1939.

Mr. Edward A. Kickham, Pres. Mission Beach Chamber of Commerce 833 Island Court, Mission Beach

Mission Beach Booster Club Mission Beach, California.

Gentlemen:

438

Now that the City of San Diego has petered out on us, at least for two or three years in any effort to financially assist Mission Beach in its protection on the Bayshore, I will agree to take care of all expense in excess of \$150.00 for a preliminary report by Mr. Norman Glover as to estimate of cost for building an earth dyke along the bayside of Mission Beach, make soundings, etc.

Mr. Glover's preliminary work re: development of Pacific Beach and the sail boat area received favorable comment from the State Harbor Commission and the Federal Government Engineer. His report will be invaluable in trying to work out a plan.

Will you and the Mission Beach Booster Club work together and raise within ten days from date \$150.00.mand pay same to Mr. Glover and get some quick action as we will only have a short session of the Legislature, and if we can get that report out in the next six weeks, we may be able to get some assistance here in addition to the \$30,000 that I have every reason to believe we will get for the acquisition of the dredger and some dredging work done. Our whole fight here is to keep the Governor from transferring the oil revenues which the State Park Commission now has in its possession from going into the General Fund. May I have your bearly attention to the above.

Sincerely yours, ED FLETCHER" NOW, THEREFORE, The Council appropriates \$150.00 for the employment of Mr. Norman make the necessary survey plans and estimates relative to the protection of the

Glover to make the necessary survey plans and estimates relative to the protection of the east side of Mission Beach from erosion; said plans and estimates to be such as are referred to in Senator Fletcher's letter, and copies of said plans and estimates to be furnished to the Council for its information in protecting public property and City property on the east side of Mission Beach, and Further

BE IT RESOLVED, that it is the purpose of the Council to accept the offer of Senator Fletcher, as contained in his letter as quoted above, in the hope that Senator Fletcher will see that the State of California takes the necessary steps to protect the lives and property of the people of Mission Beach now threatened by conditions existing in the State-owned Mission Bay Park; further

BE IT RESOLVED, that a copy of this resolution be sent to Senator Ed Fletcher and presidents of all improvement clubs etc., in the Mission Bay Area.

RESOLUTION NO. 68984

BE IT RESOLVED by the Council of the City of San Diego, as follows: That, with the exception of paragraph "G", the Sub-Committee Recommendations from Joint City Officials-Citizens' Advisory Committee--Mission Bay; subject, Mission Bay State Park--Advancement of Development; is hereby adopted.

RESOLUTION NO. 68985

BE IT RESOLVED by the Council of the City of San Diego, as follows: That the Council requests the City Clerk and the City Attorney to render every assistance in the arrangement for the Board of Education election on the same day as the City General election; using the same polling places and the same personnel. It is understood that the measure to be submitted by the Board of Education is to authorize the settingup of a local employees' retirement plan as authorized under Sections 5.1100--5.1111 inclusive of the School Code.

RESOLUTION NO. 68986

WHEREAS, pursuant to Section 107 of the Charter of the City of San Diego, and Section 12.01 of Ordinance No. 258 (New Series) of the ordinances of said City, as amended, which said ordinance is commonly known and referred to as the Administrative Code, the City Council is required from time to time to determine the officers and employees of the City who shall give bonds for the faithful performance of their duties, and to fix the amount of such bonds; NOW, THEREFORE,

BE IT RESOLVED by the Council of the City of San Diego, as follows:

That in addition to the officers and employees mentioned in Resolution No. 67722, and until the further action of this Council, the following named officers and employees of the City of San Diego shall give bonds for the faithful performance of their duties in the penal sums set opposite the titles of said officers and employees, to-wit:

District Water Bill Collector, 6th Avenue and Broadway- - - - - - \$3,000.00 District Water Bill Collector, 5th Avenue and Broadway- - - - - \$3,000.00

Presented by: R.W.FLACK

Approved as to form by: H.B.DANIEL

Passed and adopted by the said Council of the said City of San Diego, California, this 7th day of March, 1939, by the following vote, to-wit: YEAS-Councilmen: Crandall, Wansley, Housh, Fish, Stannard, Siebert and Mayor Benbough NAYS-Councilmen: None ABSENT-Councilmen: None

ATTEST: P.J.BENBOUGH

Mayor of the City of San Diego, California

J.M.ASHLEY City Clerk of the City of San Diego, California By CLARK M. FOOTE, JR

Deputy.

I HEREBY CERTIFY that the above and foregoing resolution was passed by the Council of the said City of San Diego, at the time and by the vote, above stated.

J.M.ASHLEY Clark of the City of San Diego California

(SEAL)

(SEAL)

(SEAL)

City Clerk of the City of San Diego, California By CLARK M. FOOTE, JR

Deputy.

RESOLUTION NO. 68987

WHEREAS, pursuant to Section 107 of the Charter of the City of San Diego, and Section 12.01 of Ordinance No. 258 (New Series) of the ordinances of said City, as amended, which said ordinance is commonly known and referred to as the Administrative Code, the City Council is required from time to time to determine the officers and employees of the City who shall give bonds for the faithful performance of their duties, and to fix the amount of such bonds; NOW, THEREFORE,

BE IT RESOLVED by the Council of the City of San Diego, as follows:

That in addition to the officers and employees mentioned in Resolution No. 67722, and until the further action of this Council, the following named officers and employees of The City of San Diego shall give bonds for the faithful performance of their duties in the penal sums set opposite the titles of said officers and employees, to-wit:

District Water Bill Collector, 2602 National Avenue- - - \$1,000.00 District Water Bill Collector, SampsonSt.and Logan Avenue- - \$1,000.00

District water Bill Collector, SampsonSt.and Logan Avenue- - \$1,000.00 Presented by: R.W.FLACK

Approved as to form by: H.B.DANIEL

Passed and adopted by the said Council of the said City of San Diego, California, this 7th day of March, 1939, by the following vote, to-wit: YEAS-Councilmen: Crandall, Wansley, Housh, Fish, Stannard, Siebert and Mayor Benbough NAYS-Councilmen: None ABSENT-Councilmen: None

ATTEST: P.J.BENBOUGH

Mayor of the City of San Diego, California

J.M.ASHLEY

City Clerk of the City of San Diego, California By CLARK M. FOOTE, JR

Deputy. I HEREBY CERTIFY that the above and foregoing resolution was passed by the Council of the said City of San Diego, at the time and by the vote, above stated. J.M.ASHLEY (SEAL) City Clerk of the City of San Diego, California By CLARK M. FOOTE, JR

____Deputy._

RESOLUTION NO. 68988 DIRECTING NOTICE OF FILING OF ASSESSMENT AND OF THE TIME AND PLACE OF HEARING THEREOF.

RESOLVED, by the Council of the City of San Diego, California:

That the City Clerk of said City be, and he is hereby, authorized and directed to give notice of the filing by the City Engineer of said City of his assessment No. 1677 made to cover the costs and expenses of the work done upon GUY STREET in said City, under Resolution of Intention No. 68392, adopted October 25th, 1938, by said Council and also of the time and the place, to be therein fixed by said Clerk, when all persons interested in said work or assessment will be heardby said Council, by posting, mailing and publishing such notice in manner and form required by law, requiring all persons interested therein and feeling aggrieved thereby, to file in writing their appeals therefrom, prior to the day fixed for said hearing. Such notice shall be published twice in the San Diego Sun, a newspaper published and circulated daily in said City and hereby designated for that purpose. The first publication of such notice shall be not less than fifteen (15) days before the time fixed for such hearing.

RESOLUTION ORDERING WORK NO. 68989

NORTH AND SOUTH ALLEY IN BLOCK 113, UNIVERSITY HEIGHTS.

RESOLVED, by the Council of the City of San Diego, California, that the public interest and convenience require the work hereinafter described to be done, and therefore the said Council hereby orders the following work to be done and improvement to be made in said City, to-wit:

All the street work and improvement described in Resolution of Intention No. 68802, adopted by the Council on January 31, 1939, and on file in the office of the City Clerk of said City for the grading, paving and otherwise improving of the NORTH AND SOUTH ALLEY IN BLOCK 113, UNIVERSITY HEIGHTS, in the City of San Diego, California, within the limits and as particularly described in said Resolution of Intention.

For a particular description of the work reference is hereby made to said Resolution of Intention.

The costs and expenses of said work and improvement are to be assessed upon the district which is more particularly described in said Resolution of Intention.

The said Council determined that serial bonds extending over a period ending nine years from the second day of January next succeeding the fifteenth day of the next October following their date, bearing interested at the rate of six per cent per annum, shall be issued to represent assessments of twenty-five dollars or more for the expenses of said work and improvement, as provided by the Improvement Act of 1911, and amendments thereto,

For further particulars, reference is hereby made to said Resolution of Intention. The City Clerk of said City is hereby directed to post conspicuously for five (5)

days, on or near the Council chamber door of the said Council, in the manner and form requir ed by law, a notice, with specifications, together with a copy of the prevailing wage adopted by Resolution No. 68777, adopted on the 24th day of January, 1939, all of which is more particularly set forth in the Resolution of Intention, inviting sealed proposals or bids for doing the work ordered; and said Clerk is hereby directed to publish twice in the San Diego Sun, a daily newspaper published and circulated in said City, and hereby designated for that purpose by said Council a notice inviting such proposals for doing the said work, and referr# ing to the specifications and prevailing wage schedule posted or on file.

Passed and adopted by the said Council of the said City of San Diego, California, this 7th day of March, 1939, by the following vote, to-wit: YEAS-Councilmen: Crandall, Wansley, Housh, Fish, Stannard, Siebert and Mayor Benbough NAYS-Councilmen: None ABSENT-Councilmen: None

ATTEST: P.J.BENBOUGH

Mayor of the City of San Diego, California.

J.M.ASHLEY

(SEAL)

44()

City Clerk of the City of San Diego, California By CLARK M. FOOTE, JR

Deputy I HEREBY CERTIFY that the above and foregoing resolution was passed by the Council of the said City of San Diego, at the time and by the vote, above stated. J.M.ASHLEY

(SEAL)

City Clerk of the City of San Diego, California By CLARK M. FOOTE, JR

Deputy.

RESOLUTION NO. 68990

ALLEY IN BLOCK 113, UNIVERSITY HEIGHTS.

RESOLUTION DIRECTING THE WORK TO BE DONE UNDER THE DIRECTION OF THE CITY ENGINEER - NORTH AND SOUTH

WHEREAS, the Council of the City of San Diego did, on the 31st day of January, 1939, pass its Resolution of Intention No. 68802 to order certain work to be done and improvement to be made in the NORTH AND SOUTH ALLEY IN BLOCK 113, UNIVERSITY HEEGHTS, which Resolution of Intention is hereby expressly referred to for further particulars, and said Council did thereafter on the 7th day of March, 1939, duly pass its Resolution Ordering Work No. 68989, ordering said work to be done and said improvement to be made in said North and South Alley in Block 113, University Heights, which said Resolution Ordering Work is also hereby referred to for further particulars; and

WHEREAS, said Council desires that said work be done under the direction of the City Engineer of said City; NOW, THEREFORE,

BE IT RESOLVED, by the Council of the City of San Diego, as follows:

That said Council does hereby direct that the aforesaid work shall be done under the direction of the City Engineer of said City, and the materials used shall comply with said specifications and be to the satisfaction of said City Engineer, instead of the Superintendent of Streets of said City.

Passed and adopted by the said Council of the said City of San Diego, California, this 7th day of March, 1939, by the following vote, to-wit:

YEAS-Councilmen: Crandall, Wansley, Housh, Fish, Stannard, Siebert and Mayor Benbough NAYS-Councilmen: None

ABSENT-Councilmen: None

ATTEST: P.J.BENBOUGH Mayor of the City of San Diego, California J.M.ASHLEY City Clerk of the City of San Diego, California By CLARK M. FOOTE, JR

Deputy.

(SEAL)

I HEREBY CERTIFY that the above and foregoing resolution...was passed by the Council of the said City of San Diego, at the time and by the vote, above stated. J.M.ASHLEY (SEAL) City Clerk of the City of San Diego, California By CLARK M. FOOTE, JR Deputy. RESOLUTION NO. 68991 RESOLUTION DIRECTING THE ASSESSMENT TO BE MADE AND SIGNED BY THE CITY ENGINEER - NORTH AND SOUTH ALLEY IN BLOCK 113, UNIVERSITY HEIGHTS. WHEREAS, the Council of the City of San Diego, did on the 31st day of January, 1939, pass Resolution of Intention No. 68802, ordering certain work and improvements to be made in pursuance of proceedings taken under the "Improvement Act of 1911" and which are described in said Resolution of Intention, reference to said Resolution being hereby expressly made for further particulars; and WHEREAS, said Council desires that the assessment hereafter to be made in the proceeding shall be made and signed by the City Engineer; NOW, THEREFORE, BE ET RESOLVED by the Council of the City of San Diego, as follows: That the assessment hereafter to be made, covering cost and expenses of the work to be done and improvement to be made, as described in said Resolution of Intention No. 68802, shall be made and signed by the City Engineer instead of by the Superintendent of Streets of said City. Passed and adopted by the said Council of the said City of San Diego, California, this 7th day of March, 1939, by the following vote, to-wit: YEAS-Councilmen: Crandall, Wansley, Housh, Fish, Stannard, Siebert and Mayor Benbough NAYS-Councilmen: None ABSENT-Councilmen: None ATTEST: P.J.BENBOUGH Mayor of the City of San Diego, California J.M.ASHLEY (SEAL) City Clerk of the City of San Diego, California By CLARK M. FOOTE, JR DEPUTY I HEREBY CERTIFY that the above and foregoing resolution was passed by Council of the said City of San Diego, at the time and by the vote, above stated. J.M.ASHLEY (SEAL) City Clerk of the City of San Diego, California By CLARK M. FOOTE, JR Deputy. RESOLUTION ORDERING WORK NO. 68992 ALLEY IN BLOCK 146, UNIVERSITY HEIGHTS. RESOLVED by the Council of the City of San Diego, California, that the public interest and convenience require the work hereinafter described to be done, and therefore the said Council hereby orders the following work to be done and improvement to be made in said City, to-wit: All the street work described in Resolution of Intention No. 68800, adopted by the Council on January 31, 1939, and on file in the office of the City Clerk of said City for the grading and paving of the ALLEY IN BLOCK 146, UNIVERSITY HEIGHTS, in the City of San Diego, California, within the limits and as particularly described in said Resolution of Intention. For a particular description of the work reference is hereby made to said Resolution of Intention. The costs and expenses of said work and improvement are to be assessed upon the district which is more particularly described in said Resolution of Intention. The said Council determined that serial bonds extending over a period ending nine years from the second day of January next succeeding the fifteenth day of the next October following their date, bearing interest at the rate of six per cent per annum, shall be issued to represent assessments of twenty-five dollars or more for the expenses of said work and improvement, as provided by the Improvement Act of 1911, and amendments thereto. For further particulars, reference is hereby made to said Resolution of Intention The City Clerk of said City is hereby directed to post conspicuously for five (5) days, on or near the Council chamber door of the said Council, in the manner and form re-

441

quired by law, a notice, with specifications, together with a copy of the prevailing wage adopted by Resolution No. 68778, adopted on the 24th day of January, 1939, all of which is more particularly set forth in the Resolution of Intention, inviting sealed proposals or bids for doing the work ordered; and said Clerk is hereby directed to publish twice in the San Diego Sun a daily newspaper published and circulated in said City, and hereby designated for that purpose by said Council a notice inviting such proposals for doing the said work. and referring to the specifications and prevailing wage schedule posted or on file. Passed and adopted by the said Council of the said City of San Diego, California, this 7th day of March, 1939, by the following vote, to-wit: YEAS-Councilmen: Crandall, Wansley, Housh, Fish, Stannard, Siebert and Mayor Benbough NAYS-Councilmen: None ABSENT-Councilmen: None ATTEST: P.J.BENBOUGH Mayor of the City of San Diego, California J.M.ASHLEY (SEAL) City Clerk of the City of San Diego, California By CLARK M. FOOTE, JR Deputy. I HEREBY CERTIFY that the above and foregoing resolution was passed by the Council of the said City of San Diego, at the time and by the vote, above stated. J.M.ASHLEY (SEAL) City Clerk of the City of San Diego, California By CLARK M. FOOTE, JR Deputy. RESOLUTION NO. 68993 RESOLUTION DIRECTING THE WORK TO BE DONE UNDER THE DIRECTION OF THE CITY ENGINEER - ALLEY IN BLOCK 146. UNIVERSITY HEIGHTS. WHEREAS, the Council of the City of San Diego did, on the 31st day of January, 1939, pass its Resolution of Intention No. 68800 to order certain work to be done and improvement to be made in the ALLEY IN BLOCK 146, UNIVERSITY HEIGHTS, which Resolution of Intention is hereby expressly referred to for further particulars, and said Council did there442after on the 7th day of March, 1939, duly pass its Resolution Ordering Work No. 68992, or-dering said work to be done and said improvement to be made in said Alley in Block 146, University Heights, which said Resolution Ordering Work is also hereby referred to for further particulars; and WHEREAS, said Council desires that said work be done under the direction of the City Engineer of said City; NOW, THEREFORE, BE IT RESOLVED by the Council of the City of San Diego, as follows: That said Council does hereby direct that the aforesaid work shall be done under the direction of the City Engineer of said City, and the materials used shall comply with said specifications and be to the satisfaction of said City Engineer, instead of the Superintendent of Streets of said City. Passed and adopted by the said Council of the said City of San Diego, California, this 7th day of March, 1939, by the following vote, to-wit: YEAS-Councilmen: Crandall, Wansley, Housh, Fish, Stannard, Siebert and Mayor Benbough NAYS-Councilmen: None ABSENT-Councilmen: None ATTEST: P.J.BENBOUGH Mayor of the City of San Diego, California J.M.ASHLEY City Clerk of the City of San Diego, California (SEAL) By CLARK M. FOOTE, JR Deputy. I HEREBY CERTIFY that the above and foregoing resolution was passed by the Council of the said City of San Diego, at the time and by the vote, above stated. J.M.ASHLEY (SEAL) City Clerk of the City of San Diego, California By CLARK M. FOOTE, JR Deputy. RESOLUTION NO. 68994 RESOLUTION DIRECTING THE ASSESSMENT TO BE MADE AND SIGNED BY THE CITY ENGINEER - ALLEY IN BLOCK 146, UNIVERSITY HEIGHTS. WHEREAS, the Council of the City of San Diego, did on the 31st day of January, 1939, pass Resolution of Intention No. 68800 ordering certain work and improvements to be made in pursuance of proceedings taken under the "Improvement Act of 1911" and which are described in said Resolution of Intention, reference to said Resolution being hereby expressly made for further particulars; and WHEREAS, said Council desires that the assessment hereafter to be made in the proceeding shall be made and signed by the City Engineer; NOW, THEREFORE, BE IT RESOLVED by the Council of the City of San Diego, as follows: That the assessment hereafter to be made, covering cost and expenses of the work to be done and improvement to be made, as described in said Resolution of Intention No. 68800, shall be made and signed by the City Engineer instead of by the Superintendent of Streets of said City. Passed and adopted by the said Council of the said City of San Diego, California, this 7th day of March, 1939, by the following vote, to-wit: YEAS-Councilmen: Crandall, Wansley, Housh, Fish, Stannard, Siebert and Mayor Benbough NAYS-Councilmen: None ABSENT-Councilmen: None ATTEST: P.J.BENBOUGH Mayor of the City of San Diego, California J.M.ASHLEY City Clerk of the City of San Diego, California (SEAL) By CLARK M. FOOTE, JR Deputy. I HEREBY CERTIFY that the above and foregoing resolution was passed by the Council of the said City of San Diego, at the time and by the vote, above stated. J.M.ASHLEY (SEAL) City Clerk of the City of San Diego, California By CLARK M. FOOTE, JR Deputy. RESOLUTION ORDERING IMPROVEMENT NO. 68995 TALMADGE PARK LIGHTING DISTRICT NO. 3. RESOLVED by the Council of the City of San Diego, California, that the public interest and convenience of said City require that the following improvement be made within said City, and therefore the said Council hereby orders the said following improvement to be made, to-wit:

The furnishing of electric current for the lighting of the ornamental street lights located on:

44TH STREET, between the southerly line of Talmadge Park Unit 3 and its termination in Highland Avenue;

HIGHLAND AVENUE, between the southerly line of Talmadge Park Unit 3 and its termination in 44th Street;

45TH STREET, between the northerly line of Monroe Avenue and the southerly line of Lot 464, Talmadge Park Unit 3;

MAX DRIVE, for its entire length;

MONROE AVENUE, between Fairmount Avenue and 47th Street;

47TH STREET, between Monroe Avenue and the northerly line of Talmadge Park Unit 3; NORMA DRIVE, for its entire length;

CONSTANCE DRIVE, for its entire length;

NATALIE DRIVE, for its entire length;

ADAMS AVENUE, between Natalie Drive and the easterly line of Talmadge Park Unit No. 3, produced southerly.

Such furnishing of electric current shall be for a period of one year from and in cluding April 1, 1939, to-wit, to and including March 31, 1940.

All of said work shall be done strictly in accordance with the plans and specifications contained in the report of the City Engineer of said City, being document entitled, "Engineer's Report and Assessment fornfor Talmadge Park Lighting District No. 3," filed January 23, 1939, in the office of the City Clerk of said City.

AND BE IT FURTHER RESOLVED that said Council declares, and said Council does hereby declare, that on the 28th day of February, 1939, said Council did by Resolution No. 68951 confirm the proposed assessment of the total amount of the costs and expenses of said proposed improvement, heretofore made and filed with the Clerk of said Council by the City Engineer of said City, and which said proposed assessment is contained in document entitled, "Engineer's Report and Assessment for Talmadge Park Lighting District No. 3", on file in the office of said City Clerk; and adopted as a whole the report of said City Engineer, as con-

tained in said document. AND BE IT FURTHER RESOLVED that the said assessment is hereby levied upon the respective subdivisions of land in the assessment district, more particularly described in said assessment and report, and the diagram attached thereto, and made a part thereof. That the Clerk of said City of San Diego is hereby directed to transmit to the Treasurer of the said City of San Diego, the diagram and assessment contained in said report of said City Engineer. Passed and adopted by the said Council of the said City of San Diego, California, this 7th day of March, 1939, by the following vote, to-wit: YEAS-Councilmen: Crandall, Wansley, Housh, Fish, Stannard, Siebert and Mayor Benbough NAYS-Councilmen: None ABSENT-Councilmen: None ATTEST: P.J.BENBOUGH Mayor of the City of San Diego, California J.M.ASHLEY (SEAL) City Clerk of the City of San Diego, California By CLARK M. FOOTE, JR Deputy. I HEREBY CERTIFY that the above and foregoing resolution was passed by the Count cil of the said City of San Diego, at the time and by the vote above stated. J.M.ASHLEY City Clerk of the City of San Diego, California (SEAL) By CLARK M. FOOTE, JR Deputy. R E S O L U T I O NI. NO. 68996BE IT RESOLVED by the Council of the City of San Diego, as follows: That the deed of the National Iron Works, executed in favor of the City of San Diego, bearing date May 2, 1938, conveying to said City an easement and right of way for street purposes through, along and across the easterly 36.00 feet of Lots 29 and 30, Granada Tract, according to Map thereof No. 1191, filed in the office of the County Recorder of San Diego County, California, be, and the same is hereby accepted on the con-ditions therein expressed; and the land therein conveyed is hereby set aside and dedicated to the public use as and for a public street, and the same is hereby named EUCLID AVENUE; And the City Clerk of said City is hereby authorized and directed to file the said deed of record in the office of the County Recorder of San Diego County, California, together with a certified copy of this resolution. RESOLUTION NO. 68997 BE IT RESOLVED by the Council of the City of San Diego, as follows: That the subordination agreement executed by the United States Holding Company,

bearing date December 13, 1938, wherein said United States Holding Company subordinates all its right, title and interest under a certain deed of trust executed by Harold G. Smith and Isobel B. Smith under date of December 20, 1937, recorded in Book 737, at page 32 of Official Records in the office of the County Recorder of San Diego County, California, to the right of way and easement for street purposes heretofore conveyed to the City of San Diego through, along and across the easterly 36.00 feet of Lot 29, Granada Tract, according to Map thereof No. 1191 filed in the office of said County Recorder, be, and the same is hereby accepted on the conditions therein expressed;

And the City Clerk of said City is hereby authorized and directed to file the said subordination agreement of record in the office of the County Recorder of San Diego County, California, together with a certified copy of this resolution.

RESOLUTION NO. 68998

BE IT RESOLVED by the Council of the City of San Diego, as follows:

That the subordination agreement executed by the United States Holding Company, bearing date December 13, 1938, wherein said United States Holding Company subordinates all its right, title and interest under a certain deed of trust executed by the National Iron Works under date of October 13, 1937, recorded in Book 715, at page 94 of Official Records in the office of the County Recorder of San Diego County, California, to the right of way and easement for street purposes heretofore conveyed to The City of San Diego through, along and across the easterly 36.00 feet of Lot 30, Granada Tract, according to Map thereof No. 1191 filed in the office of said County Recorder, be, and the same is hereby accepted on the conditions therein expressed;

And the City Clerk of said City is hereby authorized and directed to file the said subordination agreement of record in the office of the County Recorder of San Diego County, California, together with a certified copy of this resolution.

RESOLUTION NO. 68999

BE IT RESOLVED by the Council of the City of San Diego, as follows:

That the City Auditor and Comptroller be and he hereby is authorized to make the following transfer of funds in the accounts of the Public Works Department:

\$860.00 from Outlay, Account #551, Division of Shops

\$860.00 to Maintenance & Support, Account #121, Div. of Public Buildings. APPROVED MAR 6-1939 R.W.FLACK, City Manager

March 7, 1939 Approved as to funds available G.F.WATERBURY, City Auditor and Comptroller.

RESOLUTION NO. 69000

BE IT RESOLVED by the Council of the City of San Diego, as follows:

That any liability under the bond of Imle L. Eno executed by the said Imle L. Eno and the Fidelity & Casualty Company of New York to the City of San Diego, dated March 1,1938, for any acts of said Imle L. Eno in the performance of his duties as District Water Bill Collector-Pacific Beach, on and after March 1, 1939, be considered as not covered by the terms of said bond; and that from and after said date of March 1, 1939, said Fidelity & Casualty Company of New York as surety, be released from future liability for any act committed by the said Imle L. Eno subsequent to said date. Approved as to form by: J.H.McKINNEY.

RESOLUTION NO. 69001

BE IT RESOLVED by the Council of the City of San Diego, as follows:

That any liability under the bond of Samuel W. Dunaway executed by the said Samuel W. Dunaway and the Fidelity & Casualty Company of New York to the City of San Diego, dated February 28, 1938, for any acts of said Samuel W. Dunaway in the performance of his duties as District Water Bill Collector-Pacific Beach, on and after March 1, 1939, be con-

sidered as not covered by the terms of said bond; and that from and after said date of March 1, 1939, said Fidelity & Casualty Company of New York as surety, be released from future liability for any act committed by the said Samuel W. Dunaway subsequent to said date.

Approved as to form by: J.H.McKINNEY.

444

RESOLUTION NO. 69002

BE IT RESOLVED by the Council of the City of San Diego, as follows: That permission be, and it is hereby granted to L.H.Peirce, 4571 Rhode Island Street, to erect a single family residence and garage not closer to the property line on Hoffman Street than two (2) feet on Villa Lot 146, University Heights.

That the provisions of Setback Ordinance No. 12321, of the Ordinances of the City of San Diego, California, be and they are hereby suspended, in so far as they relate to the property mentioned above.

RESOLUTION NO. 69003

BE IT RESOLVED by the Council of the City of San Diego, as follows:

That permission be, and it is hereby granted to Clarice E.R.Smith, 1246 Virginia Way, to erect an addition to the rear of the present house on Lots 31 and 32, Block 26, La Jolla Park, in Zone R-1, with a side yard of three (3) feet.

That a variance to the restrictions of Section 8a of Ordinance No. 8924, as amend ed, of the Ordinances of the City of San Diego, California, be and it is hereby granted, in so far as said restrictions relate to the property mentioned above.

RESOLUTION NO. 69004

BE IT RESOLVED by the Council of the City of San Diego, as follows: That permission be, and it is hereby granted to J.J.Funk, Post Office Box 104, North San Diego, to conduct an auto court of 14 units on a portion of Lots 1 and 2, Block 430, Old San Diego, in the 4500 Block on Pacific Highway.

RESOLUTION NO. 69005 BE IT RESOLVED by the Council of the City of San Diego, as follows:

That permission be, and it is hereby granted to The Whitson Company, by Frank R. Meyer, Jr., 3935 Fifth Avenue, to move and operate a Cabinet Shop - 10 H.P. - in Zone C, on a portion of Sixth Street closed, north of Washington Street, as petitioned for under Document No. 312484.

That a variance to the restrictions of Ordinance No. 190, New Series, of the ordinances of the City of San Diego, California, be and it is hereby granted, in so far as said restrictions relate to the property mentioned above.

RESOLUTION NO. 69006 BE IT RESOLVED by the Council of the City of San Diego, as follows:

That the City Attorney is hereby authorized to draft an ordinance establishing a two-foot setback line on the south side of Hoffman Street, between Rhode Island Street and Massachusetts Street; as petitioned for under Document No. 312480.

RESOLUTION NO. 69007

BE IT RESOLVED by the Council of the City of San Diego, as follows:

That permission be, and it is hereby granted to Chester E. Berg, 3583 - 41st Street, to erect and operate two single-family dwellings in Zone R-1, on Villa Lot 110, Normal Heights.

That a variance to the restrictions of Ordinance No. 13594, of the Ordinances of the City of San Diego, be and it is hereby granted, in so far as said restrictions relate to the property mentioned above.

RESOLUTION NO. 69008

BE IT RESOLVED by the Council of the City of San Diego, as follows:

That the resignation of Mr. T. B. Cosgrove, as special water counsel for the City of San Diego, effective as of December 31, 1938, be, and the same is hereby accepted, effective as of that date.

BE IT FURTHER RESOLVED that this Council is appreciative of the valuable and effi cient services rendered by Mr. Cosgrove during the entire period of his employment as such counsel; and

BE IT FURTHER RESOLVED that the City Clerk be, and he is hereby authorized and directed to mail a certified copy of this resolution to Mr. Cosgrove. Passed and adopted by the said Council of the said City of San Diego, California, this 7th day of March, 1939, by the following vote, to-wit: YEAS - Councilmen: Crandall, Wansley, Housh, Fish, Stannard, Siebert and Mayor Benbough. NAYS - Councilmen: None. ABSENT Councilmen: None. ATTEST: P.J.BENBOUGH Mayor of the City of San Diego, California. J.M.ASHLEY (ŜEAL) City Clerk of the City of San Diego, California. By CLARK M. FOOTE JR. Deputy I HEREBY CERTIFY that the above and foregoing resolution was passed by the Council of the said City of San Diego, at the time and by the vote, above stated. J.M.ASHLEY City Clerk of the City of San Diego. California (SEAL) By CLARK M. FOOTE JR. Deputy

RESOLUTION NO. 69009

WHEREAS, a vacancy now exists in the position of Special Water Counsel as provided for in the City Charter, and there is immediate need for the services of such Special Water Counsel who is familiar with all phases of the water problems of the City, its water legislation and pending water litigation, and one who will aid and assist the City Attorney and the office of Hydraulic Engineer in all legal problems concerning the conservation and distribution of waters of the City; and

WHEREAS, the City Attorney has recommended the appointment of Mr. Albert J. Lee to fill such position for the balance of the fiscal year, i.e., to and including June 30th, 1939, at the rate of Five Thousand Dollars (\$5000.00) per year, to be paid out of the balance remaining in the Special Water Counsel Fundavailable for the balance of the present fiscal year; NOW, THEREFORE, BE IT RESOLVED, By the Council of The City of San Diego, as follows: That Albert J. Lee be, and he is hereby retained and employed by The City of San Diego for the balance of the current fiscal year to do and perform all things required of him as such special water counsel, as provided for in the City Charter, and that he be paid for such services for the balance of the current fiscal year at the rate of Five Thousand Dollars (\$5000.00) per year, plus expenses necessarily incurred in the performance of the services required of him outside the County of San Diego. BE IT FURTHER RESOLVED, that the City Manager be, and he is hereby authorized and empowered to enter into an agreement with said Albert J. Lee pursuant to this resolution. Passed and adopted by the said Council of the said City of San Diego, California, this 7th day of March, 1939, by the following vite, to-wit: YEAS - Councilmen: Crandall, Wansley, Housh, Fish, Stannard, Siebert and Mayor Benbough. NAYS - Councilmen: None. ABSENT Councilmen: None. • ATTEST: P.J.BENBOUGH Mayor of the City of San Diego, California (SEAL) J.M.ASHLEY City Clerk of the City of San Diego, California By CLARK M. FOOTE JR. Deputy I HEREBY CERTIFY that the above and foregoing resolution was passed by the Council of the said City of San Diego, at the time and by the vote, above stated. J.M.ASHLEY (SEAL) City Clerk of the City of San Diego, California By CLARK M. FOOTE JR. Deputy RESOLUTION NO. 69010 BE IT RESOLVED by the Council of the City of San Diego, as follows: That Thursday, April 27th, is hereby set as the official date for opening the fishing season at the City's reservoirs for 1939; as recommended by the Water Development Department under Document No. 312467. RESOLUTION NO. 69011 BE IT RESOLVED by the Council of the City of San Diego, as follows: That the claim of Pete Manos, Route 1, Box 238-C, Chula Vista, California, filed on February 25th, 1939, against the City of San Diego, in the amount of \$6.00; alleged to be due on account of property damage caused by collision of claimant's automobile with that of a City-owned truck; be and said claim is hereby denied. RESOLUTION NO. 69012 AUTHORIZING PAYMENT OF THE SUM OF \$7.50 OUT OF THE SMALL CLAIMS PAYMENT FUND IN FULL SETTLEMENT OF THE CLAIM OF C.R.LOVELACE. WHEREAS, C.R.Lovelare, 4904 Canterbury Drive, San Diego, California, filed with the City Auditor of The City of San Diego on February 17, 1939, a claim against said City in the amount of \$7.50 for damages to claimant's automobile incurred when a City-owned car collided with claimant's parked automobile near Second Avenue and "B" Street, in said City, on February 10, 1939; and WHEREAS, R.G.Noble of the Traffic Department has recommended that said claim should be paid; NOW, THEREFORE, . BE IT RESOLVED, By the Council of The City of San Diego, as follows: That the claim of C.R.Lovelace, filed with the City Auditor of said City February 17, 1939, for damages to his automobile incurred when a City-owned car collided with his parked automobile near Second Avenue and "B" Street, in said City, on February 10, 1939, be, and the same is hereby granted. BE IT FURTHER RESOLVED, that the City Auditor and Comptroller of said City be, and he is hereby authorized and directed to pay the sum of \$7.50 from the Small Claims Payment Fund, in full settlement of the claim hereinabove mentioned, upon delivery to said City Auditor and Comptroller of a duly executed release, the form of which shall be approved by the City Attorney. Presented by G.F.WATERBURY Approved as to form by J.H.McKINNEY. Passed and adopted by the said Council of the said City of San Diego, California, this 7th day of March, 1939, by the following vote, to-wit: YEAS - Councilmen: Crandall, Wansley, Housh, Fish, Stannard, Siebert and Mayor Benbough. NAYS - Councilmen: None. ABSENT Councilmen: None. ATTEST: P.J.BENBOUGH (SEAL) Mayor of the City of San Diego, California J.M.ASHLEY City Clerk of the City of San Diego, California By CLARK M. FOOTE JR. Deputy I HEREBY CERTIFY that the above and foregoing resolution was passed by the Council of the said City of San Diego, at the time and by the vote, above stated. J.M.ASHLEY (SEAL) City Clerk of the City of San Diego, California By CLARK M. FOOTE JR. Deputy

445

RESOLUTION NO. 69013

BE IT RESOLVED by the Council of the City of San Diego, as follows: That the claim of J.C.Wood, 4680 Harvey Road, filed on February 27th, 1939, against the City of San Diego, in the amount of \$6.00; alleged to be due on account of property damage caused when a City-owned Garbage truck backed into and destroyed a palm tree on claimant's property; is hereby granted.

The City Auditor is hereby authorized and directed to pay Mr. J.C.Wood the sum of \$6.00 in full settlement of this claim, from the "Small Claims Payment Fund".

446

RESOLUTION NO. 69014

BE IT RESOLVED by the Council of the City of San Diego, as follows:

That the claim of Harry R. Stevenson, 3447 Goldfinch Street, filed on February 20th, 1939, against the City of San Diego, in the amount of \$24.00; alleged to be due on account of property damage caused when a police horse kicked claimant's automobile; is hereby granted.

The City Auditor is hereby authorized and directed to pay the sum of \$24.00 to Harry R. Stevenson, in full settlement of this claim. Payment is to be made from the "Small Claims' Payment Fund".

RESOLUTION NO. 69015

BE IT RESOLVED by the Council of the City of San Diego, as follows:

That the City Auditor and the City Treasurer are hereby authorized to arrange for the sale of bonds for the Mt. Hope Cemetery Fund as follows:

Bond 1, Series 994, against a portion of Lot 1, Resubdivision of Inspiration

Heights, to James L. Hogan, for \$20.89. Bonds 37 and 38, Series 1224, against a portion of Ludington Heights, to Fred R. Dorr, for \$213.42. It is understood Fred R. Dorr is acting as agent for Miss Gertrude Cornell.

RESOLUTION NO. 69016

WHEREAS, the State Highway Commission and The City of San Diego have entered into a Memorandum of Agreement, a copy of which is filed in the office of the City Clerk of said City under Document No. 304478 under date of September 7, 1937, and supplemented by Document No. 311269 under date of December 8, 1938, covering the work to be done on streets of major importance within the City limits, in accordance with the provisions of Chapter 767, Statutes of 1933; and

WHEREAS, Project 5b of the above mentioned agreements provides for the acquisition of certain lands for the extension of Washington Street, in the City of San Diego, from Fifth Avenue to Lincoln Avenue; and

WHEREAS, the City Manager has recommended the purchase of the following parcels of real property for the following prices, to-wit:

PARCEL 1: Portions of Washington Street closed to public use by Resolution No. 54572 of the Common Council of The City of San Diego, California, adopted August 25th,1930, lying contiguous to and adjoining Lots F and 13, Block 1, Amended Plat of Hillcrest, according to the Map thereof No. 1069, filed in the office of the County Recorder of the County of San Diego, State of California; also, portions of said Washington Street closed to public use by said Resolution No. 54572, lying contiguous to and adjoining Lots 12, 14, 15 and 16, Block 1, Hillcrest, according to the Map thereof No. 1024, filed in the office of said County Recorder; also, a portion of Lot 12, Block 1, said Hillcrest; said parcels of Land being particularly described as follows to avait: of land being particularly described as follows, to-wit:

Commencing at the point of intersection of the easterly line of Pueblo Lot C. according to the Map of the Pueblo Lands of San Diego made by James Pascoe in the year 1870, a copy of which map is filed as Miscellaneous Map No. 36, in the office of said County Recorder, with the easterly prolongation of the northerly line of Washington Street as located and established at this date, viz: January, 1939; thence South 89° 57' 00" West along the easterly prolongation of the northerly line of said Washington Street and along the northerly line of said Washington Street, a distance of 304.15 feet to the point of intersection of the southerly line of Lot 12, Block 1, said Hillcrest, with the northerly prolongation of the west line of 5th Avenue, formerly 5th Street; thence westerly along the southerly line of said Lot 12, being also along the arc of a curve concaved northerly whose center bears North 88.07 feet from said last described point, a distance of 22.37 feet to a point; thence North 87° 00' 00" East, a distance of 326.77 feet to a point on the easterly line of said Pueblo Lot C distant therealong 19.56 feet northerly from the point of commencement; thence southerly along the easterly line of said Pueblo Lot C, a distance

of 19.56 feet to the point of commencement; at the price of \$2,500.00. PARCEL 2: Portions of Lots 1, 2, 23 and 24, Block 1, Northside Addition, according to the Map thereof No. 666, filed in the office of the County Recorder of the County of San Diego, State of California, particularly described as follows, to-wit:

Commencing at the point of intersection of the west line of said Lot 1 with the southerly line of Washington Street as located and established at this date, viz: January, 1939; thence North 89° 57' 00" East along the southerly line of said Washington Street, a distance of 190.04 feet (Record: 190.00 feet) to the point of a tangent curve concayed southwesterly having a radius of 10.00 feet; thence easterly, southeasterly and southerly along the arc of said curve, being also along the southerly, southwesterly and westerly line of said Washington Street, a distance of 15.69 feet to a point of tangency; thence South 0° 00' 30" West tangent to said curve and along the easterly line of said Lots 24 and 23, a distance of 11.83 feet to a point; thence South 87° 00' 00" West, a distance of 200.26 feet to a point on the west line of said Lot 2 distant therealong 32.13 feet south from the point of commencement; thence North along the west line of said Lots 2 and 1, a distance of 32.13 feet to the point of commencement; at a price of \$4,590.00. PARCEL 3: Portions of Lots 1, 2 and 3, G.A. Bush Addition, according to the Map thereof No. 1915, filed in the office of the County Recorder of the County of San Diego, State of California; also, portions of Washington Street closed to public usedby Resolution No. 54572 of the Common Council of the City of San Diego, California, adopted August 25th, 1930, lying contiguous to and adjoining said Lot 1 and Lot 1, Fleischer's Addition, according to the map thereof No. 811, filed in the office of said County Recorder, said parcels of land being particularly described as follows, to-wit: Commencing at a point on the westerly line of Lot 3, said G.A.Bush Addition, which bears South 0° 17' 30" East (Record: South 0° 16' East) 24.22 feet from the northwesterly corner of said Lot 3; thence North 0° 17' 30" West along the westerly line of Lots 3, 2 and 1, said G.A.Bush Addition and along the northerly prolongation of the westerly line of Lot 1, said G.A.Bush Addition, a distance of 78.83 feet to a point on the easterly prolongation of the northerly line of Washington Street as located and established at this date, viz: January, 1939; thence South 89° 57' 00" West along the easterly prolongation of said northerly line of Washington Street, a distance of 33.56 feet to a point on the easterly line of Pueblo Lot C, of the Pueblo Lands of San Diego, according to the Map thereof made by James Pascoe in the year 1870, a copy of which map is filed as Miscellaneous Map No. 36, in the office of said County Recorder; thence northerly along the easterly line of said Pueblo Lot C, a distance of 19.56 feet to a point; thence North 87° 00' 00" East, a distance of 158.91 feet to a point on the northwesterly line of 6th Street Extension as located and established at this date, viz: January, 1939; thence South 34° 29' 40" West along the north-westerly line of said 6th Street Extension, a distance of 38.68 feet to a point on the northerly line of Lot 1, said G.A.Bush Addition; thence South 26° 01' 30" West along the northwesterly line of said 6th Street Extension, a distance of 79.27 feet to a point; thence South 87° 00' 00" West, a distance of 68.16 feet to the point of commencement; at a price <u>of \$2,910.00:</u>

NOW, THEREFORE, BE IT RESOLVED. By the Council of The City of San Diego, as follows: That the City Manager be, and he is hereby authorized to purchase the real property hereinabove described, at and for the prices hereinabove set forth, all for the purpose of extending Washington Street, in the City of San Diego, from Fifth Avenue to Lincoln Avenue, in accordance with the provisions of Project 5b of the Agreement hereinabove mentioned; and said City Manager is hereby authorized to draw requisitions on the Rights of Way Trust and Revolving Fund, in the amounts hereinabove set forth. That the City Manager be, and he is hereby further authorized to expend the sum of Twenty-five Dollars (\$25.00), or any portion thereof, necessary for the payment of any escrow charges or incidental expenses in connection with the acquisition of the real property hereinabove described, said funds to be withdrawn, by requisition of the Manager, from said Rights of Way Trust and Revolving Fund. Presented by R.W.Flack Approved as to form by H.B.Daniel Passed and adopted by the said Council of the said City of San Diego, California, this 7th day of March, 1939, by the following vite, to-wit: YEAS - Councilmen: Crandall, Wansley, Housh, Fish, Stannard, Siebert and Mayor Benbough. NAYS - Councilmen: None. ABSENT Councilmen: None. ATTEST: P.J.BENBOUGH (SEAL) Mayor of the City of San Diego, California J.M.ASHLEY City Clerk of the City of San Diego, California By CLARK M. FOOTE JR. Deputy I HEREBY CERTIFY that the above and foregoing resolution was passed by the

Council of the said City of San Diego, at the time and by the vote, above stated. J.M.ASHLEY

(SEAL)

City Clerk of the City of San Diego, California

By CLARK M. FOOTE JR.

Deputy

Deputy :

RESOLUTION NO. 69017

BE IT RESOLVED by the Council of the City of San Diego, as follows: That the Councilmen, City Manager, and anyone else who wishes, is hereby authorized to attend at City expense a dinner sponsored by the Boys' Club of America, for underprivileged boys, on March 15th, 1939.

RESOLUTION NO. 69018

BE IT RESOLVED by the Council of the City of San Diego, as follows:

The Council does hereby find and declare that the participation of the San Diego State College basketball team, which has won the Southern California College Conference title, as well as the California State College championship, at the National Intercollegiate Basketball Tournament to be held March 13th to 20th, inclusive, in Kansas City, Missouri, is an activity which will be instrumental in bringing visitors and new residents for the City of San Diego; and will be of value in publicizing the advantages of San Diego as a residence and business city.

Be it further resolved that the sum of \$450.00 be, and the same is hereby allocated from the Advertising and Publicity fund of the City to aid in defraying expenses of sending said basketball team to said national interbollegiate tournament.

RESOLUTION NO. 69019

BE IT RESOLVED by the Council of the City of San Diego, as follows: It is generally agreed by the Harbor Commission and the Council that a lease should be granted to Claude Ryan on Lindbergh Field; the lease to run for fifty years at the rentals named in the communication to the Council from the Harbor Commission under date of March 7th, 1939. The option as referred to in the communication is to be based on Mr. Ryan's furnishing the Commission with evidence that the additional ground taken under option will be required by his plant for immediate beneficial use before the option can be exercised; beneficial use to be determined by the Harbor Commission.

I HEREBY CERTIFY that the above and foregoing is a full, true and correct copy of Resolutions Nos. 68979 to 69019 inclusive of the Resolutions of the City of San Diego, California, as passed and adopted by the Council of said City on the 7th day of March, 1939. J.M.ASHLEY

City Clerk of the City of San Diego, California.

Helen m. Willig

RESOLUTION NO. 69020

BE IT RESOLVED by the Council of the City of San Diego, as follows:

That, within the limitations of the agreement as regards this matter between the Council and the Board of Supervisors, the Council is agreeable to making an application for further work on the Civic Center Building to such agency as the Supervisors may determine; and the Council is willing to approve such plans as the Board of Supervisors desire.

RESOLUTION NO. 69021

BE IT RESOLVED by the Council of the City of San Diego, as follows:

That the petition contained in Document No. 311946, for paving the Alley in Block 336, Choate's Addition, is hereby denied; for the reasons enumerated by the City Engineer in his letter dated March 9th, 1939.

RESOLUTION NO. 69022

BE IT RESOLVED by the Council of the City of San Diego, as follows: That permission be, and it is hereby granted to Gilbert E. Love, 4940 Lamont Street, to erect and operate a second single family residence in Zone R-1 on the south half of Lot 7, C.M. Doty's Addition.

That a variance to the restrictions of Ordinance No. 119, New Series, of the Ordinances of the City of San Diego, California, be and it is hereby granted, in so far as said restrictions relate to the property mentioned above. RESOLUTION NO. 69023

BE IT RESOLVED by the Council of the City of San Diego, as follows: That permission be, and it is hereby granted to Jos. D. Hayward, 3659 Alabama Street, to to construct an addition to a residence in Zone R-4, on Lots 39 & 40, Block 12. Pauley's Addition, with a rear yard of five feet.

That a variance to the restrictions of Ordinance No. 12889, of the ordinances of the City of San Diego, California, be and it is hereby granted, in so far as said restrictions relate to the property mentioned above.

RESOLUTION NO. 69024

BE IT RESOLVED by the Council of the City of San Diego, as follows: That permission be, and it is hereby granted to Mr. Clifford McCullough, 229 Ivy Street, to erect a garage to the property line on Union Street, on Lot 6, Block 82, Middletown.

That the provisions of Setback Ordinance No. 12321, of the Ordinances of the City of San Diego, California, be and they are hereby suspended in so far as they relate to the property mentioned above.

RESOLUTION NO. 69025

BE IT RESOLVED by the Council of the City of San Diego, as follows:

That, subject to the owner's signing an agreement to move the sign at no cost to the City when requested to do so, permission is hereby granted to Whitney & Company to erect a sign six feet high, twenty feet long and ten feet off the ground, on Lots 53 and 54, G.A. Bush's Addition, to the property line on University Avenue.

That the provisions of Setback Ordinance No. 1212, New Series, of the Ordinances of the City of San Diego, California, be and they are hereby suspended, in so far as they relate to the property mentioned above.

RESOLUTION NO. 69026

BE IT RESOLVED by the Council of the City of San Diego, as follows:

That permission is hereby granted to Waldene Carrie Mullis, Del Mar, California, to erect a residence and garage not closer to the property line on Frontera Street than five (5) feet on Lot 70, Southern Guaranty Subdivision.

That the provisions of Setback Ordinance No. 12321, of the ordinances of the City of San Diego, California, be and they are hereby suspended in so far as they relate to the property mentioned above.

RESOLUTION NO. 69027

BE IT RESOLVED by the Council of the City of San Diego, as follows:

That permission be, and it is hereby granted to C.P. Sisson and Elmer J. McInerney, 4330 - 30th Street, to erect and operate a store building with existing residential units in Zone "C" on Lots 31 and 32, Block 110, University Heights, with a lot coverage of seventy (70) per cent.

That a variance to the restrictions of Section 8a of Ordinance No. 8924, as amended, of the Ordinances of the City of San Diego, be and it is hereby granted, in so far as said restrictions relate to the property mentioned above.

RESOLUTION NO. 69028

BE IT RESOLVED by the Council of the City of San Diego, as follows:

That the recommendation of the City Auditor, contained in Document No. 312619, concerning the claim of Hubert W. McGuire and Georgia McGuire, is hereby adopted.

The interested City Departments are hereby authorized and directed to arrange a compromise settlement of this claim for the amount of \$300.00.

RESOLUTION NO. 69029

BE IT RESOLVED by the Council of the City of San Diego, as follows: That the City Attorney is hereby authorized and directed to prepare an ordinance, in conjunction with the City Planning Commission, covering the building or remodeling of residences on lots having no street frontage.

RESOLUTION NO. 69030

BE IT RESOLVED by the Council of the City of San Diego, as follows: That the Purchasing Agent of the City of San Diego be, and he is hereby authorized and directed to advertise for sealed proposals or bids for furnishing The City of San Diego with one new centrifugal pump or pumps and motor for the Point Loma Pumping Station in San Diego, California, in accordance with Notice to Bidders, Specifications, Bidding Instructions and Requirements, on file in the office of the City Clerk bearing Document No. 312606.

RESOLUTION NO. 69031

BE IT RESOLVED by the Council of the City of San Diego, as follows: That the bid of the American Concrete & Steel Pipe Company to furnish The City of San Diego with 1448 feet of centrifugally reinforced concrete culvert pipe for the sum of \$3400.44 be, and the same is hereby accepted; and the contract for furnishing same is hereby awarded to said American Concrete & Steel Pipe Company.

BE IT FURTHER RESOLVED that the City Manager of the City of San Diego is hereby authorized and instructed to enter into and execute on behalf of the City of San Diego, a contract with said American Concrete & Steel Pipe Company for furhishing of said pipe, pursuant to the plans and specifications therefor on file in the office of the City Clerk. CERTIFICATE OF CITY AUDITOR AND COMPTROLLER. I HEREBY CERTIFY that the indebtedness and obligation to be incurred by the contract or agreement authorized by the hereto attached resolution, can be incurred without the violation of any of the provisions of the Charter of the City of San Diego; and I do hereby further certify, in conformity with the requirements of Section 80 of the Charter of the City of San Diego, that sufficient moneys to meet the obligations of said contract are actually in the Treasury, or are anticipated to come into the Treasury, to the credit of the appropriation from which the same are to be

drawn, and that the said moneys now actually in the Treasury, together with the moneys anticipated to come into the Treasury, to the credit of said appropriation, are otherwise unencumbered.

G.F.WATERBURY Dated March 14, 1939. Auditor and Comptroller of the City of San Diego, California. To be paid out of DrCinOrdinance 1437 rest Exprovement Find. Limited to \$3,400.44.

RESOLUTION NO. 69032

BE IT RESOLVED by the Council of the City of San Diego, as follows:

That the bid of the Brown Motor Company to furnish The City of San Diego with twenty (20) Police cars, and two (2) Fire Department cars, for the sum of \$15,912.99 be, and the same is hereby accepted; and the contract for furnishing same is hereby awarded to said Brown Motor Company.

BE IT FURTHER RESOLVED that the City Manager of the City of San Diego is hereby authorized and instructed to enter into and execute on behalf of the City of San Diego, a contract with said Brown Motor Company for furnishing of said cars, pursuant to the plans and specifications therefor on file in the office of the City Clerk. Approved as to form: H.B.DANIEL.

CERTIFICATE OF CITY AUDITOR AND COMPTROLLER. I HEREBY CERTIFY that the indebtedness and obligation to be incurred by the contract or agreement authorized by the hereto attached resolution, can be incurred without the violation of any of the provisions of the Charter of the City of San Diego; and I do hereby further certify, in conformity with the requirements of Section 80 of the Charter of the City of San Diego, that sufficient moneys to meet the obligations of said contract are actually in the Treasury, or are anticipated to come into the Treasury, to the credit of the appropriation from which the same are to be drawn, and that the said moneys now actually in the Treasury, together with the moneys anticipated to come into the Treasury, to the credit of said appropriation, are otherwise unencumbered.

Dated March 14, 1939.

G.F.WATERBURY

Auditor and Comptroller of the City of San Diego, California To be paid out of Series EA-Fire Dept. Item 558-3. Limited to \$1,502.54.

CERTIFICATE OF CITY AUDITOR AND COMPTROLLER. I HEREBY CERTIFY that the indebtedness and obligation to be incurred by the contract or agreement authorized by the hereto attached resolution, can be incurred without the violation of any of the provisions of the Charter of the City of San Diego; and I do hereby further certify, in conformity with the requirements of Section 80 of the Charter of the City of San Diego, that sufficient moneys to meet the obligations of said contract are actually in the Treasury, or are anticipated to come into the Treasury, to the credit of the appropriation from which the same are to be drawn, and that the said moneys now actually in the Treasury, together with the moneys anticipated to come into the Treasury, to the credit of said appropriation, are otherwise unencumbered.

Dated March 14, 1939.

G.F.WATERBURY

Auditor and Comptroller of the City of San Diego, California. To be paid out of Series EB-Police Dept. Item 552-2. Limited to \$14,410.45.

RESOLUTION NO. 69033

BE IT RESOLVED by the Council of the City of San Diego, as follows: That the bid of the J.R.Townsend Company, Inc., to furnish the City of San Diego with two (2) Executives' cars, for the sum of \$1869.78 be, and the same is hereby accepted; and the contract for furnishing same is hereby awarded to said J.R.Townsend Company, Inc.

BE IT FURTHER RESOLVED that the City Manager of the City of San Diego is hereby authorized and instructed to enter into and execute on behalf of the City of San Diego, a contract with said J.R.Townsend Company, Inc. for furnishing of said cars, pursuant to the plans and specifications therefor on file in the office of the City Clerk. Approved as to form: H.B.DANIEL

CERTIFICATE OF CITY AUDITOR AND COMPTROLLER. I HEREBY CERTIFY that the indebtedness and obligation to be incurred by the contract or agreement authorized by the hereto attached resolution, can be incurred without the violation of any of the provisions of the Charter of the City of San Diego; and I do hereby further certify, in conformity with the requirements of Section 80 of the Charter of the City of San Diego, that sufficient moneys to meet the obligations of said contract are actually in the Treasury, or are anticipated to come into the Treasury, to the credit of the appropriation from which the same are to be drawn, and that the said moneys now actually in the Treasury, together with the moneys anticipated to come into the Treasury, to the credit of said appropriation, are otherwise unencumbered.

Dated March 14, 1939.

G.F.WATERBURY

Auditor and Comptroller of the City of San Diego, California. To be paid out of Series GE-Public Works, Shops, Item 5. Limited to \$1,869.78.

RESOLUTION NO. 69034

BE IT RESOLVED by the Council of the City of San Diego, as follows: That the recommendation of the City Attorney, contained in Document No. 312643, concerning the case of Fraters v. City, #2419 Municipal Court, is hereby adopted. The recommendation is that this case be settled by paying plaintiff the sum of Sixty-five Dollars (\$65.00) and accepting a full release in the matter.

RESOLUTION NO. 69035

DIRECTING NOTICE INVITING SEALED PROPOSALS. TALMADGE

PARK LIGHTING DISTRICT NO. 3.

BE IT RESOLVED by the Council of the City of San Diego, California, as follows:

That the City Clerk of the City of San Diego, California, be, and he hereby is,

directed to publish for two days, in the newspaper hereinafter designated, in the manner and form required by law, notice inviting sealed proposals or bids for doing all of the following work, to-wit:

The furnishing of electric current for the lighting of the ornamental street lights located on:

44TH STREET, between the southerly line of Talmadge Park Unit 3 and its termination in Highland Avenue;

HIGHLAND AVENUE, between the southerly line of Talmadge Park Unit 3 and its termination in 44th Street;

45TH STREET, between the northerly line of Monroe Avenue and the southerly line of Lot 464, Talmadge Park Unit 3;

MAX DRIVE, for its entire length;

MONROE AVENUE, between Fairmount Avenue and 47th Street;

47TH STREET, between Monroe Avenue and the northerly line of Talmadge Park Unit 3; NORMA DRIVE, for its entire length;

CONSTANCE DRIVE, for its entire length;

NATALIE DRIVE, for its entire length;

ADAMS AVENUE, between Natalie Drive and the easterly line of Talmadge Park Unit No. 3, produced southerly.

Such furnishing of electric current shall be for a period of one year from and including April 1, 1939, to-wit, to and including March 31, 1940.

All of said work shall be done strictly in accordance with the plans and specifications contained in the report of the City Engineer of said City, being document entitled, "Engineer's Report and Assessment for Talmadge Park Lighting District No. 3," filed January 23, 1939, in the office of the City Clerk of said City. That The SAN DIEGO SUN, a daily newspaper, published and circulated and of general circulation in said City of San Diego, is hereby designated as the newspaper in which said notice inviting sealed proposals for doing the said work, shall be published, in the manner and form, and by the persons required by law. Passed and adopted by the said Council of the said City of San Diego, California, this 14th day of March, 1939, by the following vote, to-wit: YEAS-Councilmen: Crandall, Wansley, Housh, Fish, Stannard, Siebert and Mayor Benbough NAYS-Councilmen: None ABSENT-Councilmen: None ATTEST: P.J.BENBOUGH Mayor of the City of San Diego, California J.M.ASHLEY City Clerk of the City of San Diego, California (SEAL) By CLARK M. FOOTE, JR Deputy. I HEREBY CERTIFY that the above and foregoing resolution was passed by the Council of the said City of San Diego, at the time and by the vote above stated. J.M.ASHLEY City Clerk of the City of San Diego, California (SEAL) By CLARK M. FOOTE, JR Deputy. RESOLUTION NO. 69036 RELATING TO PROPOSED ASSESSMENT FOR IMPROVEMENTS IN PORTIONS OF CEDAR STREET AND PACIFIC HIGHWAY. BE IT RESOLVED by the Council of the City of San Diego, that it contemplates the passage of a resolution of intention to make certain improvements for which an assessment will be levied, and that it is herebybdetermined as follows: 1. That the proposed improvement consists of the grading, paving, sidewalking and curbing of CEDAR STREET, between the easterly line of Pacific Highway and a line parallel to and distant 44.08 feet easterly of the west line of California Street; and PACIFIC HIGHWAY, between the westerly prolongation of the southerly line of Lot 1, Block 288, Middletown, and the westerly prolongation of the northerly line of Lot 8, Block 287, Middletown, in the City of San Diego, California. 2. That the boundary of the proposed district of lands to be assessed to pay the costs and expenses of said contemplated improvement is shown upon that certain plat on file in the office of the City Clerk of said City under Document No. 312513. Reference is hereby made to said plat for a particular description of such district. 3. That said proposed improvement and said proposed assessment is to be done and made under the provisions of that certain act of the legislature of California commonly known and designated as the "Improvement Act of 1911" (Statutes of 1911, p. 730), and amendments thereto. 4. That, after considering the preliminary report of the City Engineer thereon and having determined the above matters, the initial view of this Council is that the said contemplated improvement is one in which the probable assessments will not exceed the limitations set up by the "Special Assessment, Investigation, Limitation and Majority Protest Act of 1931."

450

BE IT FURTHER RESOLVED, that the City Clerk of said City of San Diego be, and he is hereby authorized and directed to mail, prepaid, post cards, each with an addressed reply post card attached thereto, with the return postage thereon guaranteed, giving notice of said contemplated action, by addressing and mailing said cards to each person to whom land in the proposed assessment district is assessed on the last equalized County Assessment Roll, at his address as shown upon such roll, and to any person, whether owner in fee or having a lien upon, or legal or equitable interest in any land within said proposed district; who has filed his name and address and the designation of the land in which he is interested with the said City Clerk. Said return post card as sent out shall be addressed to the City Clerk of San Diego; said Clerk shall file his affidavit of mailing such notices and must include therein a list of the names and addresses to whom such notices were sent, all in manner and form as provided by law.

Passed and adopted by the said Council of the said City of San Diego, California, this 14th day of March, 1939, by the following vote, to-wit: YEAS-Councilmen: Crandall, Wansley, Housh, Fish, Stannard, Siebert and Mayor Benbough NAYS-Councilmen: None ABSENT-Councilmen: None

ATTEST: P.J.BENBOUGH Mayor of the City of San Diego, California

| l | | J.M.ASHLEY |
|---|--------|--|
| | (SEAL) | City Clerk of the City of San Diego, California |
| | | By CLARK M. FOOTE, JR |
| | | Deputy. |
| | | I HEREBY CERTIFY that the above and foregoing resolution was passed by the Coun- |
| | cil of | the said City of San Diego, at the time and by the vote, above stated. |
| | | J.M.ASHLEY |
| | (SEAL) | City Clerk of the City of San Diego, California |
| ł | | By CLARK M. FOOTE, JR |
| | | Deputy. |
| 1 | | |

RESOLUTION NO. 69037

RELATING TO PROPOSED ASSESSMENT FOR IMPROVEMENTS IN

ALLEY IN BLOCK 20, UNIVERSITY HEIGHTS.

BE IT RESOLVED, by the Council of the City of San Diego, California, that it contemplates the passage of a resolution of intention to make certain improvements for which an assessment will be levied, and that it is hereby determined as follows:

1. That the proposed improvement consists of the grading, paving and otherwise improving of the ALLEY IN BLOCK 20, UNIVERSITY HEIGHTS, between the north line of Madison Avenue and the south line of Adams Avenue, in the City of San Diego, California.

2. That the boundary of the proposed district of lands to be assessed to pay the costs and expenses of said contemplated improvement is shown upon that certain plat on file in the office of the City Clerk of said City under Document No. 312583. Reference is hereby made to said plat for a particular description of such district.

3. That said proposed improgement and said proposed assessment is to be done and made under the provisions of that certain act of the legislature of California commonly known and designated as the "Improvement Act of 1911" (Statutes of 1911, p. 730), and amendments thereto.

4. That, after considering the preliminary report of the City Engineer thereon and having determined the above matters, the initial view of this Council is that the said contemplated improvement is one in which the probable assessments will not exceed the limit ations set up by the "Special Assessment, Investigation, Limitation and Majority Protest Act of 1931." BE IT FURTHER RESOLVED, that the City Clerk of said City of San Diego be, and he is hereby authorized and directed to mail, prepaid, post cards, each with an addressed reply post card attached thereto, with the return postage thereon guaranteed, giving notice of said contemplated action, by addressing and mailing said cards to each person to whom land in the proposed assessment district is assessed on the last equalized County Assessment Roll, at his address as shown upon such roll, and to any person, whether owner in fee or having a lien upon, or legal or equitable interest in any land within said proposed district, who has filed his name and address and the designation of the land in which he is interested with the said City Clerk. Said return post card as sent out shall be addressed to the City Clerk of San Diego; said Clerk shall file his affidavit of mailing such notices and must in clude therein a list of the names and addresses to whom such notices were sent, all in manner and form as provided by law. Passed and adopted by the said Council of the said City of San Diego, California, this 14th day of March, 1939, by the following vote, to-wit: YEAS-Councilmen: Crandall, Wansley, Housh, Fish, Stannard, Siebert and Mayor Benbough NAYS-Councilmen: None ABSENT-Councilmen: None ATTEST: P.J.BENBOUGH Mayor of the City of San Diego, California J.M.ASHLEY (SEAL) City Clerk of the City of San Diego, California By CLARK M. FOOTE, JR Deputy. I HEREBY CERTIFY that the above and foregoing resolution was passed by the Council of the said City of San Diego, at the time and by the vote, above stated. J.M.ASHLEY (SEAL) City Clerk of the City of San Diego, California By CLARK M. FOOTE. JR Deputy. RESOLUTION NO. 69038 RESOLUTION DETERMINING THAT THE PROPOSED ASSESSMENT FOR THE IMPROVEMENT OF THE ALLEY IN BLOCK 9. WILSHIRE PLACE, WILL NOT EXCEED THE LIMITATIONS OF THE SEECIAL ASSESSMENT INVESTIGATION, LIMITATION AND MAJORITY PRO-TEST ACT OF 1931 AND AMENDMENTS THERETO. WHEREAS, The City Engineer of the City of San Diego, California, did on the 28th day of January, 1939, file with the Clerk of the Council of said City a written report on the proposed improvement of the ALLEY IN BLOCK 9, WIISHIRE PLACE, within the limits and as particularly described in Resolution No. 68624, adopted by the Council of said City December 13, 1938, in conformity with the provisions of the Special Assessment Investigation, Limita# tion and Majority Protest Act of 1931 and amendments thereto; and WHEREAS, all investigations and reports provided for by said Act in connection with the said proposed improvement have been completed; NOW, THEREFORE, BE IT RESOLVED by the Council of the City of San Diego, as follows: That the proposed assessment for the improvement of the Alley in Block 9, Wilshire Place, within the limits and as particularly described in said Resolution No. 68624 will not exceed the limitations of the Special Assessment Investigation, Limitation and Majority Pro# test Act of 1931 and amendments thereto. BE IT FURTHER RESOLVED, that the City Engineer is hereby authorized and directed to prepare the necessary plans and specifications for the grading, paving and otherwise improving of the ALLEY IN BLOCK 9, WILSHIRE PLACE, between the south line of Monroe Avenue and the easterly production of the south line of Lot 12, said Block 9, in the City of San Diego California. Passed and adopted by the said Council of the said City of San Diego, California, this 14th day of March, 1939, by the following vote, to-wit: YEAS-Councilmen: Crandall, Wansley, Housh, Fish, Stannard, Siebert and Mayor Benbough NAYS-Councilmen: None ABSENT-Councilmen: None ATTEST: P.J.BENBOUGH Mayor of the City of San Diego, California

(SEAL)

City Clerk of the City of San Diego, California By CLARK M. FOOTE, JR

J.M.ASHLEY

Deputy.

451

I HEREBY CERTIFY that the above and foregoing resolution was passed by the Council of the said City of San Diego, at the time and by the vote, above stated. J.M.ASHLEY (SEAL) City Clerk of the City of San Diego, California By CLARK M. FOOTE, JR

Deputy.

RESOLUTION NO. 69039

RESOLUTION DETERMINING THAT THE PROPOSED ASSESSMENT FOR THE IMPROVEMENT OF THE ALLEY IN BLOCK H, ALTADENA, WILL NOT EXCEED THE LIMITATIONS OF THE SPECIAL ASSESSMENT IN-VESTIGATION, LIMITATION AND MAJORITY PROTEST ACT OF 1931 AND AMENDMENTS THERETO.

WHEREAS, The City Engineer of the City of San Diego, California, did on the 28th day of January, 1939, file with the Clerk of the Council of said City a written report on the proposed improvement of the ALLEY IN BLOCK H, ALTADENA, within the limits and as particularly described in Resolution No. 68599, adopted by the Council of said City December 6, 1938, in conformity with the provisions of the Special Assessment Investigation, Limitation and Majority Protest Act of 1931 and amendments thereto; and

WHEREAS, all investigations and reports provided for by said Act in connection with the said proposed improvement have been completed; NOW, THEREFORE,

BE IT RESOLVED by the Council of the City of San Diego, as follows:

That the proposed assessment for the improvement of the ALLEY IN BLOCK H, ALTADENA, within the limits and as particularly described in said Resolution No. 68599 will not exceed the limitations of the Special Assessment Investigation, Limitation and Majority Protest Act of 1931 and amendments thereto.

BE IT FURTHER RESOLVED, that the City ?Engineer is hereby authorized and directed to prepare the necessary plans and specifications for the grading, and paving of the ALLEY IN BLOCK H, ALTADENA, between the north line of Redwood Street and the westerly line of Mc-Kinley Street, in the City of San Diego, California. Passed and adopted by the said Council of the said City of San Diego, California, this 14th day of March, 1939, by the following vote, to-wit: YEAS-Councilmen: Crandall, Wansley, Housh, Fish, Stannard, Siebert and Mayor Benbough NAYS-Councilmen: None ABSENT-Councilmen: None ATTEST: P.J.BENBOUGH Mayor of the City of San Diego, California J.M.ASHLEY (SEAL) City Clerk of the City of San Diego, California By CLARK M. FOOTE, JR Deputy. I HEREBY CERTIFY that the above and foregoing resolution was passed by the Council of the said City of San Diego, at the time and by the vote, above stated. J.M:ASHLEY (SEAL) City Clerk of the City of San Diego, California By CLARK M. FOOTE, JR Deputy. RESOLUTION NO. 69040 RESOLUTION DETERMINING THAT THE PROPOSED ASSESSMENT FOR THE IMPROVEMENT OF PORTION OF PACIFIC HIGHWAY WILL NOT EXCEED THE LIMITATIONS OF THE SPECIAL ASSESSMENT INVESTI-GATION, LIMITATION AND MAJORITY PROTEST ACT OF 1931 AND AMENDMENTS THERETO. WHEREAS, The City Engineer of the City of San Diego, California, did on the 27th day of January, 1939, file with the Clerk of the Council of said City a written report on the proposed improvement of PACIRIC HIGHWAY, within the limits and as particularly described in Resolution No. 68267, adopted by the Council of said City September 27, 1938, in conformity with the provisions of the Special Assessment Investigation, Limitation and Majority Protest Act of 1931 and amendments thereto; and WHEREAS, all investigations and reports provided for by said Act in connection with the said proposed improvement have been completed; NOW, THEREFORE, BE IT RESOLVED by the Council of the City of San Diego, as follows: That the proposed assessment for the improvement of PACIFIC HIGHWAY, within the limits and as particularly described in said Resolution No. 68267 will not exceed the limitations of the Special Assessment Investigation, Limitation and Majority Protest Act of 1931 and amendments thereto. BE IT FURTHER RESOLVED, that the City Engineer is hereby authorized and directed to prepare the necessary plans and specifications for the constructing of sidewalks and curbs and grading for such construction on PACIFIC HIGHWAY, between the southeasterly line of Harasthy Street and the westerly prolongation of the center line of B Street, now closed, in the City of San Diego, California. Passed and adopted by the said Council of the said City of San Diego, California, this 14th day of March, 1939, by the following vote, to-wit: YEAS-Councilmen: Crandall, Wansley, Housh, Fish, Stannard, Siebert and Mayor Benbough NAYS-Councilmen: None ABSENT-Councilmen: None ATTEST: P.J. BENBOUGH Mayor of the City of San Diego, California J.M.ASHLEY City Clerk of the City of San Diego, California (SEAL) By CLARK M. FOOTE, JR Deputy. I HEREBY CERTIFY that the above and foregoing resolution was passed by the Council of the said City of San Diego, at the time and by the vote, above stated. J.M.ASHLEY (SEAL) City Clerk of the City of San Diego, California By CLARK M. FOOTE, JR Deputy. RESOLUTION NO. 69041 BE IT RESOLVED by the Council of the City of San Diego, as follows: That any liability under the bond of George Russell executed by the said George

12, 1938, for any acts of said George Russell in the performance of his duty as Cashier, Water Bills Collection, on and after March 1, 1939, be considered as not covered by the terms of said bond; and that from and after said date of March 1, 1939, said Fidelity & Casualty Company as surety, be released from future liability for any act committed by the said George Russell subsequent to said date. Approved as to form by: J.H.McKINNEY.

Russell and the Fidelity & Casualty Company of New York to the City of San Diego, dated May

RESOLUTION NO. 69042

BE IT RESOLVED by the Council of the City of San Diego, as follows: That the Purchasing Agent of the City of San Diego be, and he is hereby instructed to advertise for bids for furnishing the lighting fixtures for the Police Headquarters, City Jail and Court Rooms; Market Street Jail site, San Diego, California, in accordance with Notice to Bidders, Specifications, Bidding Instructions and Requirements, on file in the office of the City Clerk bearing Document No. 312645. Approved as to form: H.B.DANIEL

APPROVED: MAR 13 1939 R.W.FLACK, City Managerk

452

RESOLUTION NO. 69043

BE IT RESOLVED by the Council of the City of San Diego, as follows:

That the matter of supplying water to property owners outside of the City in the vininity of 50th Street; as discussed by Councilman Bruce R. Stannard at to-day's meeting; is hereby referred to the City Manager and the City Attorney.

I HEREBY CERTIFY that the above and foregoing is a full, true and correct copy of Resolutions Nos. 69020 to 69043 inclusive of the Resolutions of the City of San Diego, California, as passed and adopted by the Council of said City on the 14th day of March,1939. J.M.ASHLEY

City Clerk of the City of San Diego, California

453

Kelen M. Willig Deputy. \mathbf{By}

R E S O L U T I O N NO. 69044 Kensington Manor Lighting District No. 1

BE IT RESOLVED, by the Council of the City of San Diego, as follows:

That the proposed assessment of the total amount of the costs and expenses of the work or improvement of furnishing electric current for the furnishing of electric current for the lighting of Kensington Drive, Canterbury Drive, Sussex Drive, Westminster Terrace, Norfolk Terrace, Rochester Road, Lymer Drive, Marlborough Drive, Edgeware Road, Hempstead Circle, Hilldale Road, Middlesex Drive, Bedford Drive, Hastings Road, Bristol Road, Roxbury Road, Braeburn Road, Palisades Road and Ridgeway, within the limits particularly described in Resolution of Intention No. 68803, adopted by the City Council on January 31, 1939, made and filed with the Clerk of said Council by the City Engineer of said City of San Diego, and which said proposed assessment is contained in the document entitled, "Engineer's Report and Assessment for Kensington Manor Lighting District No. 1," filed in the office of said City Clerk February 9, 1939, be, and the same is hereby confirmed. BE IT FURTHER RESOLVED, that the report of said City Engineer, heretofore made and

BE IT FURTHER RESOLVED, that the report of said City Engineer, heretofore made and filed with the Clerk of said Council, being contained in said document hereinabove referred to, be, and the same is hereby adopted as a whole.

RESOLUTION NO. 69045

BE IT RESOLVED by the Council of the City of San Diego, as follows: That, providing the construction conforms to the Building Code regulations and requirements, permission is hereby granted to Joe Stubbs Jr., incorporated, to erect a portable building located on the property lying at the southwest corner of First Avenue and Broadway without installing a toilet as required by Ordinance No. 11648.

RESOLUTION NO. 69046

BE IT RESOLVED by the Council of the City of San Diego, as follows: That permission be, and it is hereby granted to Mead-Haskell Company, 841 Bank of America Building, to erect three houses on the northerly 150 feet of the easterly 150 feet of the south half of Lot 9, Lemon Villas, in Zone R-2, on the westerly side of 56th Street, opposite Meade Avenue.

That a variance to the restrictions of Ordinance No. 13559, of the ordinances of the City of San Diego, California, be and it is hereby granted in so far as said restrictions relate to the property mentioned above.

RESOLUTION NO. 69047

BE IT RESOLVED by the Council of the City of San Diego, as follows: That permission be, and it is hereby granted to Arthur W. Molsdale, 1635 Neale Street, to erect and operate an addition to a garage on Lots 15, 16 and 17, Block 69, Middletown Addition, in Zone R-1, with a side yard of six inches.

That a variance to the restrictions of Section 8a of Ordinance No. 8924, as amended, of the Ordinances of the City of San Diego, California, be and it is hereby granted, in so far as said restrictions relate to the property mentioned above.

RESOLUTION NO. 69048

BE IT RESOLVED by the Council of the City of San Diego, as follows:

That permission be, and it is hereby granted to Elizabeth A. Zehner and Herman O. Zehner to erect a garage not closer to the property line on Linwood Street than seven and one half feet, on Lots 19 and 20, Block 25, Middletown Addition; street address 1919 Linwood. That the provisions of Setback Ordinance No. 12321,of the ordinances of the City of San Diego, California, be and they are hereby suspended, in so far as they relate to the property mentioned above.

RESOLUTION NO. 69049

BE IT RESOLVED by the Council of the City of San Diego, as follows: That permission be, and it is hereby granted to Lee S. Wilcox, 4773 Newport Avenue.

to erect and operate an apartment attached to garage; 5th unit on lots; in Zone R-2 on Lots 43 and 44, Block 33, Ocean Beach.

That a variance to the restrictions of Ordinance No. 12793, of the ordinances of the City of San Diego, California, be and it is hereby granted, in so far as said restrictions relate to the property mentioned above.

$R E S O L U T I O N \cdot NO. 69050$

BE IT RESOLVED by the Council of the City of San Diego, as follows: That the petition, contained in Document No. 312430, for closing Emory Street full width, between the northeasterly line of Pacific Highway and the southwesterly line of the Atchison, Topeka and Santa Fe Railway right-of-way, is hereby denied.

RESOLUTION NO. 69051

BE IT RESOLVED by the Council of the City of San Diego, as follows: That the claim of Kent R. Parker, represented by Charles C. Loosli, 521 B Street, filed on March 9th, 1939, against the City of San Diego, in the amount of \$847.00; alleged to be due on account of personal injuries and expenses incurred incident thereto, when struck on the head with a baseball bat while on the premises of the Golden Hill Playground; be and said claim is hereby denied.

RESOLUTION NO. 69052

A RESOLUTION AUTHORIZING PAYMENT OF THE SUM OF \$25.00 OUT OF

THE SMALL CLAIMS PAYMENT FUND IN FULL SETTLEMENT OF THE CLAIM

OF MANUEL C. SOTELO.

WHEREAS, Manuel C. Sotelo, 1739 Julian Street, San Diego, California, filed with

454 the City Auditor of The City of San Diego on March 14, 1939, a claim against said City in the amount of \$25.00 for repairs to claimant's house caused by a City-owned truck skidding on muddy highway and running to claimant's house at 1028 South 29th Street, on January 31, 1939, damaging siding, studding, plastering and cement work on said house; and WHEREAS, V.A.Parker of the Public Works Department has investigated said claim and recommends that the City is liable for said damages; and WHEREAS, the City Auditor of said City has recommended the payment of said claim; NOW. THEREFORE, BE IT RESOLVED, By the Council of The City of San Diego, as follows: That the claim of Manuel C. Sotelo, filed with the City Auditor of said City March 14, 1939, for damages to his house by reason of a City-owned truck running into same, as hereinabove mentioned, on January 31, 1939, be, and the same is hereby granted. BE IT FURTHER RESOLVED, that the City Auditor and Comptroller of said City be, and he is hereby authorized and directed to pay the sum of \$25.00 from the Small Claims Payment Fund, in full settlement of the claim hereinabove mentioned, upon delivery to said City Auditor and Comptroller of a duly executed release, the form of which shall be approved by the City Attorney. Approved as to form by J.H.McKINNEY Passed and adopted by the said Council of the said City of San Diego, California, this 21st day of March, 1939, by the following vote, to-wit: YEAS - Councilmen: Crandall, Wansley, Housh, Fish, Stannard, Siebert and Mayor Benbough. NAYS - Councilmen: None. ABSENT Councilmen: None. ATTEST: P.J.BENBOUGH Mayor of the City of San Diego, California J.M.ASHLEY City Clerk of the City of San Diego, California By CLARK M. FOOTE JR. (SEAL) Deputy I HEREBY CERTIFY that the above and foregoing resolution was passed by the Council of the said City of San Diego, at the time and by the vote, above stated. J.M.ASHLEY City Clerk of the City of San Diego, California CLARK M. FOOTE JR. By (SEAL) Deputy RESOLUTION NO. 69053 BE IT RESOLVED by the Council of the City of San Diego, as follows: That the City Manager is hereby authorized to negotiate for the purchase of three lots for Lowell Street extension; paying down not more than \$100.00; the balance to be paid in six months. The price of the property purchased shall be based on twice the assessed valuation. RESOLUTION NO. 69054 BE IT RESOLVED by the Council of the City of San Diego, as follows: That the Council re-affirms its intention to acquire property as previously agreed to with the Navy officials. That Document No. 312639, endorsed, "Report of City Planning Commission relative to proposed realignment of Harbor Drive in vicinity of The Destroyer Base" is hereby referred to the Budget Box. RESOLUTION NO. 69055 BE IT RESOLVED, by the Council of the City of San Diego, as follows: WHEREAS, the San Diego State College Basketball Team has most ably represented the said State College in the National Intercollegiate Tournament recently held at Kansas City, Missouri, and WHEREAS, the fine sportsmanship and excellent performance of the team reflects great credit on the City of San Diego; THEREFORE, Be It Resolved by the Council of the City of San Diego that its congratulations and appreciation are hereby extended to the members of the San Diego State College Basketball Team, and to its coach, Mr. Morris Gross. RESOLUTION NO. 69056

BE IT RESOLVED by the Council of the City of San Diego, as follows: That Senate Bill No. 19; a proposed amendment to the Vehicle Code regarding the overtime parking of motor vehicles; is hereby referred to the City Manager and the City Attorney to review said bill and make such recommendations to the Assemblymen as they feel

are in the interest of the City of San Diego.

RESOLUTION NO. 69057

BE IT RESOLVED by the Council of the City of San Diego, as follows: That that certain agreement executed by The Whitson Company, bearing date March 16, 1939, wherein The Whitson Company agrees to remove buildings, structures and improvement located on the lands particularly described in Resolution No. 69016, dated March 7, 1939, at its own expense; agrees that the purchase price of the lands described in said Resolution No. 69016 does not include said buildings, structures and improvements but does include payment in full for all damages sustained by or on account of the severance of said lands, damages caused by building of a bridge over or upon said lands, and damages to buildings, structures or improvements now located on said lands, be, and the same is hereby accepted on the conditions therein expressed.

RESOLUTION NO. 69058

BE IT RESOLVED by the Council of the City of San Diego, as follows: That the deed of The Whitson Company, executed in favor of The City of San Diego, bearing date March 16, 1939, conveying to said City an easement and right of way for street purposes through, along and across portions of Lots 1 and 24, Block 1, Northside Addition, according to the Map thereof No. 666, filed in the office of the County Recorder of San Diego County, California, be, and the same is hereby accepted on the conditions therein expressed; and the lands therein conveyed are hereby set aside and dedicated to the Public use as and for a public street, and the same are hereby named WASHINGTON STREET; And the City Clerk of said City is hereby authorized and directed to file the said

And the City Clerk of said City is hereby authorized and directed to file the said deed of record in the office of the County Recorder of San Diego County, California, together with a certified copy of this resolution.

RESOLUTION NO. 69059

BE IT RESOLVED by the Council of the City of San Diego, as follows: That the deed of The Whitson Company, executed in favor of The City of San Diego, bearing date March 16, 1939, conveying to said City portions of Washington Street closed to public use by Resolution No. 54572 of the Common Council of the City of San Diego, California, adopted August 25th, 1930, lying contiguous and adjoining Lots F, 12, 13, 14, 15 and 16, Block 1, Amended Plat of Hillcrest, according to the Map thereof No. 1069, filed in the office of the County Recorder of said County of San Diego; also, a portion of Lot 12, said Block 1; also, portions of Lots 1, 2, 23 and 24, Block 1, Northside Addition, according to the Map thereof No. 666, filed in the office of said County Recorder; also, portions of Lots 1, 2 and 3, G.A.Bush Addition, according to the Map thereof No. 1915, filed in the office of said County Recorder; also, portions of Washington Street closed to public use by Resolution No. 54572 of the Common Council of the City of San Diego, California, adopted August 25,1930, lying contiguous and adjoining said Lot 1 and Lot 1, Fleischer's Addition, according to the Map thereof No. 811, filed in the office of said County Recorder, be, and the same are hereby accepted on the conditions therein expressed; and the lands therein conveyed are hereby set aside and dedicated to the public use as and for a public street, and the same are hereby Named WASHINGTON STREET;

And the City Clerk of said City is hereby authorized and directed to file the said deed of record in the office of the County Recorder of San Diego County, California, together with a certified copy of this resolution.

RESOLUTION NO. 69060

WHEREAS, during the construction of the San Diego City and County Administration Building on the Civic Center site, W.E.Roberts has been employed as an inspector, and paid a salary from the Completion Construction Fund of said San Diego City and County Civic Center Administration Building; and

WHEREAS, the services of W.E.Roberts will not be required as inspector after the 18th day of March, 1939; NOW, THEREFORE,

BE IT RESOLVED by the Council of The City of San Diego, as follows:

That the services of W.E.Roberts as inspector of the San Diego City and County Administration Building on the Civic Center site, in The City of San Diego shall terminate on the 18th day of March, 1939.

BE IT FURTHER RESOLVED that this resolution shall be null and void and of no force and effect unless and until the Board of Supervisors of the County of San Diego shall have passed and adopted a resolution identical in substance and effect. Presented by JOHN S. SIEBERT

Approved as to form by H.B.DANIEL

Passed and adopted by the said Council of the said City of San Diego, California, this 21st day of March, 1939, by the following vote, to-wit: YEAS - Councilmen: Crandall, Wansley, Housh, Fish, Stannard, Siebert and Mayor Benbough. NAYS - Councilmen: None. ABSENT Councilmen: None. (SEAL)

Mayor of the City of San Diego, California J.M.ASHLEY City Clerk of the City of San Diego, California By CLARK M. FOOTE JR. Deputy

I HEREBY CERTIFY that the above and foregoing resolution was passed by the Council of the said City of San Diego, at the time and by the vote, above stated. J.M.ASHLEY

City Clerk of the City of San Diego, California By CLARK M. FOOTE JR. Deputy

(SEAL)

RESOLUTION NO. 69061

WHEREAS, during the construction of the San Diego City and County Administration Building on the Civic Center Site, Charlotte Brown has been employed as Clerical Assistant to the Chief Inspector for the San Diego City and County Administration Building on the Civic Center Site, in The City of San Diego; and

WHEREAS, the services of Charlotte Brown will not be required as Clerical Assistant to the Chief Inspector for the City and County Administration Building after the 18th day of March, 1939; NOW, THEREFORE,

BE IT RESOLVED By the Council of The City of San Diego, as follows:

That the services of Charlotte Brown as Clerical Assistant to the Chief Inspector for The City and County Administration Building on the Civic Center Site, in The City of San Diego, shall terminate on the 18th day of March, 1939.

BE IT FURTHER RESOLVED, that this resolution shall be null and void and of no force and effect unless and until the Board of Supervisors of the County of San Diego shall have passed and adopted a resolution identical in substance and effect. Presented by JOHN S. SIEBERT Approved as to form by HEB.DANIEL Passed and adopted by the said Council of the said City of San Diego, California, this 21st day of March, 1939, by the following vote, to-wit: YEAS - Councilmen: Crandall, Wansley, Housh, Fish, Stannard, Siebert and Mayor Benbough NAYS - Councilmen: None. ABSENT Councilmen: None. ATTEST: P.J.BENBOUGH Mayor of the City of San Diego, California (SEAL) J.M.ASHLEY City Clerk of the City of San Diego, California By CLARK M. FOOTE JR. Deputy I HEREBY CERTIFY that the above and foregoing resolution was passed by the Council of the said City of San Diego, at the time and by the vote, above stated. J.M.ASHLEY City Clerk of the City of San Diego, California By CLARK M. FOOTE JR. Deputy (SEAL) RESOLUTION NO. 69062 WHEREAS, Ordinance No. 1525 (New Series) of the ordinances of The City of San Diego, entitled, "An Ordinance establishing a plan and system for jointly maintaining and operating the San Diego City and County Administration Building on the Civic Center Site," provides, among other things, that the Superintendent of said Administration Building and

Grounds shall recommend to the Administration Building Control Committee the appointment of such assistants, clerks and other employees as he may determine to be necessary for the proper maintenance and operation of said building and grounds, and that said committee shall thereupon make its recommendation in each instance, respectively, to the City Council and to the Board of Supervisors as to the necessity of such employment; and

WHEREAS, said Superintendent has recommended to said Committee the immediate employment of certain city employees in and about the maintenance and operation of said building and grounds, and said Committee has approved said recommendations, and has recommended to this Council that the employment of the following city employees to work under the direction of said Superintendent of Administration Building and Grounds be authorized by the 1 Supervising Janitor Council, to-wit:

- Institution Engineer 1
- -1 Elevator Operator
- 1 Janitress
- Gardener-Laborers 2
- 8 Janitors

NOW, THEREFORE,

BE IT RESOLVED By the Council of The City of San Diego, as follows: That the following city employees be, and the same are hereby appointed to work under the direction, control and supervision of the Superintendent of the San Diego City and County Administration Building and Grounds:

1 Supervising Janitor

- Institution Engineer 1
- 1 · Elevator Operator
- l Janitress
- 2 Gardener-Laborers
- 8 Janitors

in and about the maintenance, care and operation thereof.

BE IT FURTHER RESOLVED, that such employees shall be secured from the eligible lists of the Civil Service of the City, or be transferred from other city employments, as the case may be, and that their compensation shall be payable out of the Administration Building Salary, Operation and Maintenance Fund created by Ordinance No. 1525 (New Series), at the rates of compensation attached to said positions.

BE IT FURTHER RESOLVED that said Superintendent of the San Diego City and County Administration Building and Grounds be, and he is hereby authorized to require the Civil Service Commission forthwith to furnish a list of eligible persons for said employment. Presented by JOHN S. SIEBERT

Approved as to form by H.B.DANIEL

Passed and adopted by the said Council of the said City of San Diego, California, this 21st day of March, 1939, by the following vote, to-wit: YEAS - Councilmen: Crandall, Wansley, Housh, Fish, Stannard, Siebert and Mayor Benbough. NAYS - Councilmen: None. ABSENT Councilmen: None.

(SEAL)

ATTEST: P.J.BENBOUGH

Mayor of the City of San Diego, California

J.M.ASHLEY City Clerk of the City of San Diego, California By CLARK M. FOOTE JR.

Deputy

Deputy

I HEREBY CERTIFY that the above and foregoing resolution was passed by the Council of the said City of San Diego, at the time and by the vote, above stated.

J.M.ASHLEY

City Clerk of the City of San Diego, California By CLARK M. FOOTE JR.

(SEAL)

RESOLUTION NO. 69063

BE IT RESOLVED by the Council of the City of San Diego, as follows: That Councilman Addison E. Housh is hereby authorized to write a letter to Col. Ed Fletcher, expressing the Council's view on the priority use of money on the Mission Beach improvement project.

RESOLUTION NO. 69064

BE IT RESOLVED by the Council of the City of San Diego, as follows: That the bid of the American Concrete and Steel Pipe Company to furnish The City of San Diego with 1238 feet of centrifugally spun reinforced concrete pipe for the sum of \$3402.71 be, and the same is hereby accepted; and the contract for furnishing same is hereby awarded to said American Concrete and Steel Pipe Company. BE IT FURTHER RESOLVED that the City Manager of The City of San Diego is hereby authorized and instructed to enter into and execute on behalf of The City of San Diego, a contract with said American Concrete and Steel Pipe Company for furnishing of said concrete pipe, pursuant to the plans and specifications therefor on file in the office of the City Clerk.

Approved as to form D.L.AULT

CERTIFICATE OF CITY AUDITOR AND COMPTROLLER

I HEREBY CERTIFY that the indebtedness and obligation to be incurred by the contract or agreement authorized by the hereto attached resolution, can be incurred without the violation of any of the provisions of the Charter of The City of San Diego; and I do hereby further certify, in conformity with the requirements of Section 80 of the Charter of The City of San Diego, that sufficient moneys to meet the obligations of said contract are actually in the Treasury, or are anticipated to come into the Treasury, to the credit of the appropriation from which the same are to be drawn, and that the said moneys now actually in the Treasury, together with the moneys anticipated to come into the Treasury, to the credit of said appropriation, are otherwise unencumbered. Limited to \$3,402.71 G.F.WATERBURY Dated March 21, 1939 To be paid out of Ordinance 1543- Auditor and Comptroller of the City of San Diego, Califorhia. Street Improvement Fund.

RESOLUTION OF AWARD NO. 69065

University Avenue Lighting District

No. 2

RESOLVED, that the Council of the City of San Diego, California, having in open session on the 14th day of March, 1939, opened, examined and publicly declared all sealed proposals or bids offered for doing the following work, to-wit: The furnishing of electric current for the lighting of the ornamental street

lights located on the curb lines of the following streets in the City of San Diego, Califorhia,

to-wit: FOURTH AVENUE, between the south line of Washington Street and the north line of Robinson Avenue; FIFTH AVENUE, between the south line of University Avenue and the north line of Robinson Avenue; UNIVERSITY AVENUE, between the easterly line of Third Avenue and the westerly line of Park Boulevard. Such furnishing of electric current shall be for a period of one year from and including March 16, 1939, to-wit, to and including March 15, 1940. All of said work shall be done strictly in accordance with the plans and specifical tions contained in the report of the City Engineer of said City, being document entitled, "Engineer's Report and Assessment for University Avenue Lighting District No. 2," filed December 21, 1938, in the office of the City Clerk of said City. Said Council hereby rejects all of said proposals or bids, except the next herein mentioned, and hereby awards the contract for said work to the lowest responsible bidder, to-wit: To: SAN DIEGO CONSOLIDATED GAS & ELECTRIC COMPANY, at the prices specified in its bid for said work, on file in the office of the Clerk of said City of San Diego, to-wit: ONE THOUSAND SIX HUNDRED THIRTY-FIVE DOLLARS (\$1635.00) And said Council does hereby require and fix the sum of FOUR HUNDRED NINE DOLLARS (\$409.00) as the penal sum of the undertaking to be given for the faithful performance of the contract for the doing of said work. The Clerk of said City of San Diego is hereby directed to serve written notice upon the said SAN DIEGO CONSOLIDATED GAS & ELECTRIC COMPANY, the bidder depositing the said lowest responsible bid, that the contract has been awarded to said bidder, for the doing of said work. AND BE IT FURTHER RESOLVED, that a majority of the members of the Council of said City of San Diego be, and they are, authorized and directed to enter into said contract with said SAN DIEGO CONSOLIDATED GAS & ELECTRIC COMPANY on behalf of said City of San Diego. Passed and adopted by the said Council of the said City of San Diego, California, this 21st day of March, 1939, by the following vote, to-wit: YEAS - Councilmen Crandall, Wansley, Housh, Fish, Stannard, Siebert and Mayor Benbough. NAYS - Councilmen None. ABSENT Councilmen None. ATTEST: P.J.BENBOUGH Mayor of the City of San Diego, California (SEAL) J.M.ASHLEY City Clerk of the City of San Diego, California By CLARK M. FOOTE JR. Deputy I HEREBY CERTIFY that the above and foregoing resolution was passed by the Council of the said City of San Diego, at the time and by the vote, above stated. J.M.ASHLEY City Clerk of the City of San Diego, California BY CLARK M. FOOTE JR. (SEAL) Deputy RESOLUTION OF INTENTION NO. 69066 LOMA PORTAL LIGHTING DISTRICT NUMBER ONE. RESOLVED that it is the intention of the Council of the City of San Diego, California, pursuant to the provisions of the "Lighting District Ordinance of 1938", to order the following work to be done and improvement to be made in said City, to-wit: The furnishing of electric current for the lighting of the ornamental street lights located on the following streets, in the City of San Diego, California, to-wit: At the intersection of LOCUST STREET with Curtis Street, Dumas Street, Elliott Street, Freeman Street, Goldsmith Street, Homer Street, Ibsen Street, James Street and Kingsley Street. At the intersection of EVERGREEN STREET with Curtis Street, Dumas Street, Elliott Street, Freeman Street, Goldsmith Street, Homer Street, Ibsen Street, James Street and Kingsley Street. At the intersection of WILLOW STREET with Curtis Street, Dumas Street, Elliott Street and Freeman Street. At the intersection of PLUM STREET with Curtis Street. At the intersection of CLOVE STREET with Curtis Street, Dumas Street and Elliott Street. On DUMAS STREET between Clove Street and Willow Street. On ELLIOTT STREET between Willow Street and the northwesterly line of Plumosa Park. On FREEMAN STREET between Chatsworth Boulevard and Willow Street.

457

On GOLDSMITH STREET between Chatsworth Boulevard and Evergreen Street.

On CHATSWORTH BOULEVARD between the southwesterly line of Curtis Street produced northwesterly and its termination in Lytton Street.

On LYTTON STREET between its termination in Chatsworth Boulevard and Rosecrans Street (excepting the northeasterly side of said Lytton Street between Evergreen Street and Rosecrans Street.

On the northwesterly side of ROSECRANS STREET between the northeasterly line of Curtis Street produced southeasterly and Lytton Street.

On POINSETTIA DRIVE between Elliott Street and Amaryllis Drive.

On JONQUIL DRIVE between Elliott Street and Lotus Drive.

On NARCISSUS DRIVE between Elliott Street and Lotus Drive.

On HYACINTH DRIVE between the northerly line of Wing Street produced westerly and the northeasterly line of Plumosa Park.

On AZALEA DRIVE between Hyacinth Drive and the northeasterly line of Plumosa Park. On WISTERIA DRIVE between Azalea Drive and the northeasterly line of Plumosa Park. On LOTUS DRIVE between Poinsettia Drive and Hyacinth Drive.

On PLUMOSA DRIVE between Hyacinth Drive and Chatsworth Boulevard;

and

On AMARYLLIS DRIVE between Poinsettia Drive and Lotus Drive.

Such furnishing of electric current shall be for a period of one year from and including June 28, 1939, to-wit, to and including June 27, 1940.

Said work of improvement shall be done in all respects according to, at the places shown by, and of the materials provided for in the plans and specifications therefor to be hereafter prepared by the City Engineer of said City, and furnished to this Council, as hereinafter set forth.

That the exterior boundaries of the district in said City of San Diego to be benefited by said improvement, and to be assessed to pay the costs and expenses thereof, and to be known as the assessment district, are hereby specified as follows, to-wit: 458

Beginning at the most northerly corner of Plumosa Park; thence southeasterly along the northeasterly line of Plumosa Park to the most easterly corner of Lot 12, Block C Plumosa Park; thence southerly in a direct line to the most northerly corner of Lot 15, Block C, Plumosa Park; thence southeasterly along the northeasterly line of said Lot 15, to the most easterly corner thereof; thence easterly in a direct line to the most northerly corner of Lot 1, Block A, Plumosa Park; thence southeasterly along the northeasterly line of Plumosa Park to a point distant 20 feet southeasterly from the southerly line of Wisteria Drive; thence southerly along the easterly line of Lot 16, Block B, Plumosa Park, to the southeasterly corner thereof; thence southerly in a direct line to the northeasterly corner of Villa Lot 58, Chatsworth Terrace; thence easterly and northeasterly along the southerly and southeasterly lines of Wing Street to the most westerly corner of Villa Lot 68, Chatsworth Terrace; thence northeasterly in a direct line to the southwesterly corner of Lot 23, Country Club Terrace; thence northerly along the westerly line of said Lot 23, to the north westerly corner thereof; thence northeasterly along the northwesterly lines of Lots 23, 22, 21 and 20, Country Club Terrace, to the northeasterly corner of said Lot 20; thence southerly in a direct line to the most northerly corner of Lot 19, Country Club Terrace; thence southeasterly along the northeasterly line of said Lot 19, to the most easterly corner thereof; thence southeasterly in a direct line to the point of intersection of the northeasterly line of Lytton Street with the easterly line of Evergreen Street; thence southeasterly, along the northeasterly line of Lytton Street to the northwesterly line of Rosecrans Street; thence southeasterly in a direct line to the point of intersection of the southwesterly line of Lytton Street with the southeasterly line of Rosecrans Street; thence southwesterly along the southeasterly line of Rosecrans Street to its intersection with the southeasterly prolongation of the southwesterly line of Curtis Street; thence northwesterly in a direct line to the most easterly corner of Lot 10, Block 236, Roseville; thence southwesterly along the southeasterly line of said Lot 10 to the most southerly corner thereof; thence northwesterly along a line parallel to and distant 100 feet southwesterly from the southwesterly line of Curtis Street and its northwesterly prolongation to a point distant 100 feet northwesterly from the northwesterly line of Chatsworth Boulevard; thence northeasterly along a line parallel to and distant 100 feet northwesterly from the northwesterly line of Chatsworth Boulevard to the southerly line of Curtis Street; thence northeasterly in a direct line to the most southwesterly corner of Lot 77, Point Loma Villas; thence northerly along the westerly line of said Lot 77 to the most southerly corner of Lot 75, Point Loma Villas; thence northwesterly along the southwesterly line of Lots 75 to 67, inclusive to the easterly line of Villa Drive; thence northerly in a direct line to a point on the easterly line of Lot D, Point Loma Villas, distant 91.48 feet southeasterly from the most northerly corner of said Lot D; thence northwesterly in a direct line to a point on the southeasterly line of Lot 3, Block J. Plumosa Park, distant 95 feet southwesterly from the most easterly corner of said Lot 3; thence southwesterly along the southeasterly line of said Lot 3, a distance of 4.97 feet to a point; thence northwesterly in a direct line to a point on the northwesterly line of said Lot 3, distant 100 feet southwesterly from the most northerly corner thereof; thence southwesterly along the northwesterly line of said Lot 3 to the most westerly corner thereof; thence northwesterly along the southwesterly line of Block J, Plumosa Park and along the northwesterly prolongation of the southwesterly line of said Block J, to the northwesterly line of Plumosa Park; thence northeasterly along the northwesterly line of Plumosa Park to the point or place of beginning; excepting therefrom all public streets, roads, alleys, avenues and highways.

Said Council does hereby order that the entire amount of the costs and expenses of said improvement shall be assessed upon the district above described.

That the proposed improvement is hereby referred to the City Engineer of said City, and said City Engineer is hereby directed to make and file, with the Clerk of said Council, a report, in writing, presenting the following:

1. Plans and specifications for the work required in order to make said improve-

ments;

2. An estimate of the cost of said improvement and of the incidental expenses in connection therewith;

3. A diagram showing the district referred to, and also the boundaries and dimensions of the respective subdivisions of the land within said district, each of which subdivisions shall be given a separate number in red ink upon said diagram.

4. A proposed assessment of the total amount of the costs and expenses of the proposed improvement upon the several subdivisions of land in said district in proportion to the estimated benefits to be received by such dubdivisions, respectively, from said improvement. Said assessment shall refer to such subdivisions upon said diagram by the respective red ink numbers thereof, and shall show the names of the owners, if known, other wise designating them as unknown. No mistake in the name of the owner of any parcel of land shall affect the validity of the assessment thereon.

5. BE IT FURTHER RESOLVED, that this Council by virtue of authority vested in it by provisions of "Lighting District Ordinance of 1938" does hereby determine to exercise the right, to the exclusion of all other bidders, to acquire in the name of the City of San Diego, California, at the sale for any delinquency arising from the non-payment of any assessment which shall be made and levied in these proceedings, any lien which shall accrue or any property which is required to be sold, under the provisions of said ordinance appertaining to said proceedings, for the non-payment of any such assessment or any delinquency incurred by the non-payment thereof. 6. That the Auditor and Controller of the City of San Diego, California, be, and he is hereby designated for the purpose and is hereby directed to attend at any sale of property to be made for any delinquency of any assessment to be made and levied in this proceeding and at such sale he is hereby empowered to bid in and acquire, in the name of the City of San Diego, California, to the exclusion of other bidders, all liens and delinquent property at such delinquent sales. This proceeding shall be designated as Loma Portal Lighting District Number One. Passed and adopted by the said Council of the said City of San Diego, California, this 21st day of March, 1939, by the following vote, to-wit: YEAS - Councilmen: Crandall, Wansley, Housh, Fish, Stannard, Siebert and Mayor Benbough. NAYS - Councilmen: None. ABSENT Councilmen: None. ATTEST: P.J.BENBOUGH Mayor of the City of San Diego, California. (SEAL) J.M.ASHLEY City Clerk of the City of San Diego, California. By CLARK M. FOOTE JR. Deputy I HEREBY CERTIFY that the above and foregoing resolution was passed by the Council of the said City of San Diego, at the time and by the vote, above stated. J.M.ASHLEY (SEAL) City Clerk of the City of San Diego, California By CLARK M. FOOTE JR. Deputy.

RESOLUTION NO. 69067

WHEREAS, it appears that the work and services to be performed by Associated Architects pursuant to Resolution No. 68874 of the Council of The City of San Diego, passed and adopted February 7, 1939, and a resolution of the Board of Supervisors of the County of San Diego, passed and adopted February 8, 1939, authorizing the preparation of plans, drawings and specifications for the finishing of the ground floor of the joint City and County Administration Building on the Civic Center site, in The City of San Diego, have been performed and completed in accordance with the terms and conditions thereof; NOW, THEREFORE, BE IT RESOLVED By the Council of The City of San Diego, as follows:

That the plans, drawings and specifications for the finishing of the ground floor of the joint City and County Administration Building on the Civic Center site, in The City of San Diego, filed by said Associated Architects in the office of the City Clerk March 14, 1939, bearing Document No. 312636, be, and the same are hereby approved and accepted.

BE IT FURTHER RESOLVED that any and all moneys payable to said Associated Architects for the performance of said work and services shall be payable at the time, in the manner, upon the conditions and subject to the provisions set forth in that certain contract authorized to be entered into by said resolutions.

BE IT FURTHER RESOLVED, that anything to the contrary in this resolution notwithstanding the same shall not become effective unless and until a resolution of similar purport is adopted by the Board of Supervisors of the County of San Diego. Approved as to form by H.B.DANIEL

Passed and adopted by the said Council of the said City of San Diego, California, this 21st day of March, 1939, by the following vote, to-wit: YEAS - Councilmen: Crandall, Wansley, Housh, Fish, Stannard, Siebert and Mayor Benbough. NAYS - Councilmen: None. ABSENT Councilmen: None.

(SEAL)

ATTEST: P.J.BENBOUGH Mayor of the City of San Diego, California J.M.ASHLEY

City Clerk of the City of San Diego, California By CLARK M. FOOTE JR.

I HEREBY CERTIFY that the above and foregoing resolution was passed by the Council of the said City of San Diego, at the time and by the vote, above stated. J.M.ASHLEY

(SEAL)

City Clerk of the City of San Diego, California By CLARK M. FOOTE JR.

Deputy

Deputy

459

RESOLUTION NO. 69068

WHEREAS, plans, specifications and drawings for completing and finishing the ground floor of the joint City and County Administration Building on the Civic Center Site, in The City of San Diego, have been approved and accepted by the Council of The City of San Diego; and

WHEREAS, it is understood, pursuant to resolution adopted by the Board of Supervisors of the County of San Diego on the 27th day of February, 1939, and Resolution No. 68967, adopted by the Council of The City of San Diego on the 28th day of February, 1939, that said City shall not be called upon to contribute any money in addition to its proportion of the unencumbered balance in the joint City and County Completion Construction Fund by way of sponsors' contribution to a Federal project for the completion and finishing of said ground floor of said building; and

WHEREAS, the Board of Supervisors of the County of San Diego has determined that, with the unencumbered balance of said Completion Construction Fund, to-wit, \$48,000.00 available as the total sponsors' contribution, application for Federal funds to aid in the completion of said project should be made to the Works Progress Administration; and

WHEREAS, Resolution No. 68967, passed and adopted by the City Council of The City of San Diego February 28, 1939, gives to the Board of Supervisors of the County of San Diego the right and authority to employ an inspector for said project at a salary of not to exceed \$275.00 per month, payable from said joint Completion Construction Fund, said employment to be effective March 1, 1939, and to continue at the pleasure of said Board of Supervisors, but in no event beyond the date of rejection of said project by the stated Federal agencies, or the completion of the same, which ever date occurs earlier; and

WHEREAS, heretofore by resolution passed and adopted March 1, 1939, by the Board of Supervisors of the County of San Diego the said board employed Herbert E. Moore as inspector for said project at a salary of \$275.00 per month, payable from said joint Completion Construction Fund, said employment to be effective March 1, 1939, and to continue at the pleasure of said board, but in no event beyond the date of rejection of said project by the stated Federal agencies, or the completion of the same, which ever date occurs earlier; NOW, THEREFORE,

BE IT RESOLVED By the Council of The City of San Diego, as follows: That Herbert E. Moore be, and he is hereby authorized, as agent of the County of San Diego and The City of San Diego to proceed to make application for Federal funds from the Works Progress Administration, and to prepare a project proposal for the completion and finishing of the ground floor of the said City and County Administration Building on the Civic Center Site, in The City of San Diego with the sponsors' contribution of the joint sponsors, to-wit, the County of San Diego and The City of San Diego, fixed at the sum of \$48,000.00. BE IT FURTHER RESOLVED that this resolution shall be null and void and of no force and effect unless and until the Board of Supervisors of the County of San Diego shall have passed and adopted a resolution identical in substance and effect. Approved as to form by H.B.DANIEL Passed and adopted by the said Council of the said City of San Diego, California, this 21st day of March, 1939, by the following vote, to-wit: YEAS - Councilmen: Crandall, Wansley, Housh, Fish, Stannard, and Mayor Benbough. NAYS - Councilman: Siebert ABSENT Councilmen: None. ATTEST: P.J.BENBOUGH Mayor of the City of San Diego, California (SEAL) J.M.ASHLEY City Clerk of the City of San Diego, California By A.M.WADSTROM Deputy I HEREBY CERTIFY that the above and foregoing resolution was passed by the Council of the said City of San Diego, at the time and by the vote, above stated. J.M.ASHLEY City Clerk of the City of San Diego, California By A.M.WADSTROM (SEAL) Deputy

460

RESOLUTION NO. 69069

BE IT RESOLVED by the Council of the City of San Diego, as follows: That the bills submitted by the San Diego Convention and Tourist Bureau, in the sum of \$55.49, be and they are hereby approved for payment, as recommended by the City Manager under date of March 16th, 1939; and

Be it further resolved, that a requisition be and it is hereby authorized to be drawn on the Advertising and Publicity Fund of the City of San Diego for said amount.

RESOLUTION NO. 69070

BE IT RESOLVED by the Council of the City of San Diego, as follows:

That the deed of Fred A. Barchus and Ludie H. Barchus, executed in favor of The City of San Diego, bearing date March 8, 1939, conveying to said City an easement and right of way for sewer purposes through, along and across the rear 4 feet of Lot 22, Block 407 of Helphingstine's Addition, according to map thereof No. 450, filed in the office of the County Recorder of San Diego County, California, be, and the same is hereby accepted on the conditions therein expressed;

And the City Clerk of said City is hereby authorized and directed to file the said deed of record in the office of the County Recorder of San Diego County, California, together with a certified copy of this resolution.

RESOLUTION NO. 69071

BE IT RESOLVED by the Council of the City of San Diego, as follows: That the Purchasing Agent of The City of San Diego be, and he is hereby authorize and directed to advertise for sealed proposals or bids for the rental of a truck crane for The City of San Diego, Harbor Department, in accordance with Notice to Bidders, Specification Bidding Instructions and Requirements on file in the office of the City Clerk bearing Document No. 312741. Approved as to form H.B.DANIEL

RESOLUTION NO. 69072

BE IT RESOLVED by the Council of the City of San Diego, as follows:

That any liability under the bond of W. Allen Perry executed by the said W. Allen Perry and the Glens Falls Indemnity Company to The City of San Diego, dated March 31, 1938, for any acts of said W. Allen Perry in the performance of his duty as Assistant Park Director, on and after March 4, 1939, be considered as not covered by the terms of said bond; and that from and after said date of March 4, 1939, said Glens Falls Indemnity Company as surety, be released from future liability for any act committed by the said W. Allen Perry subsequent to said date.

Approved as to form by J.H.McKINNEY.

RESOLUTION NO. 69073

BE IT RESOLVED by the Council of the City of San Diego, as follows: That the City Auditor and Comptroller be and he hereby is authorized to make the following transfer of funds in the accounts of the Public Works Department: \$2,000 from Maintenance & Support, Account #362, Electrical Sub. \$2,000 to Maintenance & Support, Account #373, Div. of Public Bldgs. MAR 20 1939 R.W.FLACK APPROVED AS TO FUNDS AVAILABLE APPROVED MAR 20 1939 R.W.FLACK March 21 1939 City Manager G.F.WATERBURY City Auditor and Comptroller RESOLUTION NO. 69074 BE IT RESOLVED by the Council of the City of San Diego, as follows: That the City Auditor and Comptroller be and he hereby is authorized to make the following transfer of funds in the accounts of the Public Works Department: \$1,200.00 from Outlay, Account #551, Division of Shops \$1,200.00 to Maintenance & Support, Account #372, (Sewer Maintenance) Division of Sewers. APPROVED MAR 20 1939 R.W.Flack, City Manager March 21, 1939 Approved as to funds available G.F.Waterbury, City Auditor and Comptroller RESOLUTION NO. 69075 BE IT RESOLVED by the Council of the City of San Diego, as follows: That the City Auditor and Comptroller be and he hereby is authorized to make the following transfer of funds in the accounts of the Public Works Department: \$1,310 from Account #227, Maintenance & Support, Electrical Subdivision \$1,310 to Account #394, Maintenance & Support, Division of Public Bldgs. APPROVED MAR 20 1939 R.W.Flack, City Manager March 21, 1939 Approved as to funds available G.F.Waterbury, City Auditor and Comptroller RESOLUTION NO. 69076 BE IT RESOLVED by by the Council of the City of San Diego, as follows: That the City Auditor and Comptroller be and he hereby is authorized to make the following transfer of funds in the accounts of the Public Works and Inspection Departments: \$500.00 from Account #551, Outlay, Division of Shops, Public Works Department \$500.00 to Account #111, Maintenance & Support, Inspection Department. APPROVED MAR 20 1939 R.W.Flack, City Manager March 21, 1939 Approved as to funds available G.F.Waterbury, City Auditor and Comptroller. RESOLUTION NO. 69077 BE IT RESOLVED By the Council of The City of San Diego, as follows: That Change Order No. 6, in connection with the contract for the construction of Police Headquarters, City Jail and Court Rooms (Federal Works Project No. 1596-FO, as recommended by the Supervising Architects and the City Manager, be, and the same is hereby approved; said change order being as follows: ITEM #1 - Change in Thermax partition - No charge #2 - Transfer tile work from dormitory to Matron's room - No charge #3 - Installation of glazed block wainscoting - No charge #4 - Change storm drain - No charge #5 - Refrigeration construction changed to cork - No charge

6 - Install 3-way switch Addition \$ 11.73 # 7 - Change toilet room floor from wood to tile 279.02 Addition 268.36 # 8 - Omit one skylight and add four skylights # 9 - Raise manhole over existing storm drain Addition 38.42 Addition #10 - Install concrete slab over transformer room Addition 89.88 ł. #11 - Install tile vents and scuttle in roof 17.79 Addition #12 - Add one partition and two doors Addition 156.04 61.53 #13 - Furr ceilings in Judges! Rooms #1 and #2 Addition TOTAL 922.77 12.20 Credit #14 - Change urinal in men's toilet room . Net Addition \$ 910.57 Presented by R.W.Flack Approved as to form by H.B.DANIEL Passed and adopted by the said Council of the said City of San Diego, California, this 21st day of March, 1939, by the following vote, to-wit: YEAS - Councilmen: Crandall, Wansley, Housh, Fish, Stannard and Siebert NAYS - Mayor Benbough ATTEST: P.J.BENBOUGH ABSENT None Mayor of the City of San Diego, California (SEAL) J.M.ASHLEY City Clerk of the City of San Diego, California By CLARK M. FOOTE JR. Deputy I HEREBY CERTIFY that the above and foregoing resolution was passed by the Council of the said City of San Diego, at the time and by the vote, above stated. J.M.ASHLEY City Clerk of the City of San Diego, California By CLARK M. FOOTE JR. (SEAL) Deputy RESOLUTION NO. 69078 BE IT RESOLVED by the Council of the City of San Diego, as follows: That the following persons are hereby appointed on the Veterans' Advisory Commission: George W. Fisher, American Legion; Henry W. Grebbien, Disabled American Veterans; Paul A. Henderson, Fleet Reserve; Herbert Collins, Veterans of Foreign Wars; Vice Mayor of the Council. It is understood that additional appointments will be made at a later date. RESOLUTION NO. 69079 BE IT RESOLVED by the Council of the City of San Diego, as follows: That the Building Committee is hereby authorized to revise the Civic Center Lobby concession contract to include the sale of wrapped sandwiches and bottled drinks; providing they are not consumed at the counter; the contract to be on a month-to-month basis. RESOLUTION NO. 69080 RESOLUTION AUTHORIZING EXECUTION OF A LEASE OF CERTAIN PREMISES OWNED BY THE CITY OF SAN DIEGO WITH A. E. WILLIAMS. WHEREAS, A.E.Williams is desirous of leasing certain premises owned by The City of San Diego, hereinafter described, for residential purposes; and WHEREAS, the premises proposed to be leased consist of that certain dwelling house known as 1769 Front Street, located on Lot A, Block 220, Horton's Addition, in the City of San Diego, County of San Diego, State of California; and WHEREAS, said premises are not at present being put to any productive use by the City, and the leasing of the same will provide some revenue not otherwise obtainable there from; and WHEREAS, the Auditor and Comptroller of said City has appraised the value of said lands at the sum of \$7812.00; NOW, THEREFORE, BE IT RESOLVED, By the Council of The City of San Diego, as follows: That the City Manager of said City be, and he is hereby authorized and empowered to execute a lease with A.E.Williams for said above-described premises for a period of two (2) years, commencing on the 1st day of April, 1939, and ending on the 31st day of March, 1941, at a rental of Thirty-five Dollars (\$35.00) per month, payable monthly in advance; the form of which said lease is attached hereto, marked "Exhibit A", and made a part of this resolution. Presented by R.W.FLACK

461

Approved as to form by J.H.McKINNEY

EXHIBIT "A" LEASE

THIS AGREEMENT, made and entered into this day of March, 1939, by and between THE CITY OF SAN DIEGO, a municipal corporation in the County of San Diego, State of California, acting by and through the City Manager, as Lessor, and A.E.Williams, as Lessee, WITNESSETH:

That the City, Lessor as aforesaid, does by these presents lease, demise and let unto the said Lessee, upon the terms and conditions hereinafter recited, that certain dwelling house located on Lot A, Block 220, Horton's Addition, in the City of San Diego, County of San Diego, State of California, known as 1769 Front Street, for a term of two (2) years, beginning on the 1st day of April, 1939, and ending on the 31st day of March, 1941, at the following rentals: Thirty-five Dollars (\$35.00) payable on the 1st day of April, 1939, and Thirty-five Dollars (\$35.00) per month thereafter, payable in advance on the 1st day of each month during said term.

It is expressly understood and agreed by and between the parties hereto that this lease is upon the following conditions and covenants, all of which the Lessee hereby covenants and agrees to and with the Lessor fully to observe, keep and perform.

(1) That the above described premises are leased to said Lessee for residential purposes only, and for no other purpose or purposes.

(2) That this lease shall not be assigned or transferred, nor shall the said Lessee have the right to sublet the leased premises without the consent in writing of the Council of said City.

(3) That the Lessee accepts the premises in the condition that the same now are, and that the Lessor shall not be required to make any repairs, alterations or improvements of any character whatsoever thereto or thereupon.

(4) The City reserves and shall always have the right to enter said premises for the purpose of viewing and ascertaining the condition of same; but the City shall not be required to furnish any water on said premises, except for domestic purposes, where mains and connections are installed, and then only according to the terms of Ordinance No. 8210

and amendments thereto.

462

(5) That the Lessee shall maintain the leased premises in good repair and tenantable condition during the continuance of this lease, and shall at the expiration of this lease surrender the same to the Lessor in as good condition as reasonable and proper use thereof will permit, damage by the elements alone excepted.

(6) That in case of a violation by the Lessee of any of the terms and conditions of this lease, the Lessor may either terminate this lease upon notice and take possession of the premises, or may enter and possess the same as the agent of the Lessee and for its account.

IN WITNESS WHEREOF, said City Manager has hereunto subscribed his name as and for the act of said City, and the Lessee has hereunto subscribed his name, the day and year first hereinabove written.

THE CITY OF SAN DIEGO By_____City Manager Lessor

Lessee I hereby approve the form of the foregoing Lease this 20th day of March, 1939. D.L.AULT, City Attorney By J.H.McKINNEY

Deputy City Attorney Passed and adopted by the said Council of the said City of San Diego, California, this 21st day of March, 1939, by the following vote, to-wit: YEAS - Councilmen: Crandall, Wansley, Housh, Fish, Stannard, Siebert and Mayor Benbough. NAYS - Councilmen: None. ABSENT-Councilmen: None.

ATTEST: P.J.BENBOUGH

(SEAL)

Mayor of the City of San Diego, California J.M.ASHLEY City Clerk of the City of San Diego, California By CLARK M. FOOTE JR.

Deputy

I HEREBY CERTIFY that the above and foregoing resolution was passed by the Council of the said City of San Diego, at the time and by the vote, above stated. J.M.ASHLEY

City Clerk of the City of San Diego, California By CLARK M. FOOTE JR.

Deputy

(SEAL)

I HEREBY CERTIFY that the above and foregoing is a full, true and correct copy of Resolutions Nos. 69044 to 69080 inclusive of the Resolutions of the City of San Diego, California, as passed and adopted by the Council of said City on the 21st day of March, 1939 J.M.ASHLEY

City Clerk of the City of San Diego, California

By_____ Kelen M. Wilka _____ Deputy

RESOLUTION NO. 69081

BE IT RESOLVED by the Council of the City of San Diego, as follows: That the appeal of Mrs. Bernice Stallboris, filed in the office of the City Clerk March 22, 1939, under Document No. 312775, from the work for the paying and otherwise improv-ing of Guy Street, in said City, under Resolution of Intention No. 68392, adopted October 25th, 1938, be and the said appeal, and all other appeals, is hereby overruled and denied;

And the City Engineer's assessment No. 1677 is hereby confirmed and approved, and the City Engineer of said City is hereby authorized and directed to attach his warrant thereto and record and issue the same in the manner and form provided by law. Said warrant shall bear date of this order.

RESOLUTION NO. 69082

BE IT RESOLVED by the Council of the City of San Diego, as follows: In connection with the petition of Residents, filed under Document No. 312224, for construction of a seawall at Ocean Beach, it is the sense of the Council that the plans for protection are favored; and that the City Attorney and City Engineer, together with the City Manager, should proceed with steps to provide for the safety of citizens and property.

RESOLUTION NO. 69083

BE IT RESOLVED by the Council of the City of San Diego, as follows: That Councilman Wesley C. Crandall and City Engineer Hans W. Jorgensen are hereby authorized to go to Los Angeles, at City expense, to contact Major Wyman at the earliest convenient date, in connection with the proper protection of Ocean Beach property.

RESOLUTION NO. 69084

BE IT RESOLVED by the Council of the City of San Diego, as follows: That the Council endorses in principle the Glover Plan for Mission Beach Improvement Project, as contained in Document No. 312719.

RESOLUTION NO. 69085

BE IT RESOLVED by the Council of the City of San Diego, as follows: That copies of petitions contained in Documents 312738 and 312800, protesting against shipping of scrap iron to Japan, shall be sent to Representative Izac and Senators Johnson and Downey, with the endorsement of the Council.

RESOLUTION NO. 69086

BE IT RESOLVED by the Council of the City of San Diego, as follows: That the petition of Karl A. Hammond, contained in Document No. 312400, for a group known as the Brethren to hold open air meetings at 3rd and Market Street, 4th and Market Street, and at 5th and G Street, be and it is hereby denied.

RESOLUTION NO. 69087

BE IT RESOLVED by the Council of the City of San Diego, as follows: That, provided all amusement devices, seats, rides, etc., are safe, suitable for the purpose and subject to approval by the inspection department at the carnival site, a free electrical permit and free inspection is hereby granted to San Diego Post #6, American Legion, by John H. Briel, 2234 - 30th Street, to use and install open type temporary electric wiring and lighting equipment in connection with Crafts' 20 Big Shows, at the foot of Market Street, from April 1st to 9th, 1939, inclusive.

RESOLUTION NO. 69088

BE IT RESOLVED by the Council of the City of San Diego, as follows: That Resolution No. 65928 be and it is hereby amended to permit the construction and operation of an additional 16' x 40' chicken house on a portion of Lot 50, Ex-Mission Lands, at 4460 Ocean View Boulevard; as petitioned for under Document No. 312812.

RESOLUTION NO. 69089

BE IT RESOLVED by the Council of the City of San Diego, as follows: That permission be, and it is hereby granted to Monty Garfield, 3860 Pringle Street, to erect and operate an addition to a residence on the easterly seventy feet of Lot 5, Block 17, Mission Hills, street address 3860 Pringle Street, in Zone R-1, with a rear yard of two feet four inches and with a lot coverage of 46 per cent.

That a variance to the restrictions of Section 8a of Ordinance No. 8924, as amended, of the Ordinances of the City of San Diego, California, be and it is hereby granted in so far as said restrictions relate to the property mentioned above.

RESOLUTION NO. 69090

BE IT RESOLVED by the Council of the City of San Diego, as follows: That permission be, and it is hereby granted to Lucy M. McDermott, 5174 - 34th Street, to remodel a room above a garage into an apartment in Zone R-1, on Villa Lot 70, Normal Heights, at the address mentioned.

That a variance to the restrictions of Ordinance No. 13594, of the ordinances of the City of San Diego, California, be and it is hereby granted, in so far as said restrictions relate to the property mentioned above.

RESOLUTION NO. 69091

BE IT RESOLVED by the Council of the City of San Diego, as follows:

That permission be, and it is hereby granted to Nicholas Specht, 1055 - 20th Street, to erect a four car garage to the property line on 20th Street, on Lot 2, Block 30, Culverwell & Taggart's Subdivision, with no sideyard on the north lot line.

That the provisions of Setback Ordinance No. 12321, of the ordinances of the City of San Diego, California, be and they are hereby suspended in so far as they relate to the property mentioned above.

RESOLUTION NO. 69092

BE IT RESOLVED by the Council of the City of San Diego, as follows:

That the petition of the San Diego Branch Broadway of America Highway Ass'n, by Ed Fletcher; for permission to use the city lighting standards for the display of cardboard placards announcing the holding of the "Spring Festival" in the City Stadium, on April 29th, 1939; is hereby denied.

RESOLUTION NO. 69093

BE IT RESOLVED by the Council of the City of San Diego, as follows: That the request of residents for stop sign at intersection of Canon and Talbot Streets, contained in Document No. 312584, is hereby granted. The City Attorney is hereby requested to draft an ordinance making the boulevard stop effective.

RESOLUTION NO. 69094

BE IT RESOLVED by the Council of the City of San Diego, as follows: That the City Auditor and Comptroller be, and he is hereby authorized and directed to transfer the sum of \$35.00 from Item 111, Maintenance & Support to Outlay, Civil Service Department Fund.

March 28, 1939 Approved as to funds available.

G.F.WATERBURY

City Auditor and Comptroller

RESOLUTION NO. 69095

BE IT RESOLVED by the Council of the City of San Diego, as follows: That the Civil Service Commission be, and it is hereby requested forthwith to submit to the City Council a list of three names for its recently established elegible list for the position of Superintendent of the San Diego City and County Administration Building and grounds, in order to enable the Council to make a permanent appointment to said position.

RESOLUTION NO. 69096

BE IT RESOLVED by the Council of the City of San Diego, as follows: That the salary scale for the position of Institution Engineer is hereby set at \$106-\$132 per month. This is one of the necessary positions for the operation and maintenance of the Administration Building and Grounds.

RESOLUTION NO. 69097

BE IT RESOLVED, by the Council of the City of San Diego, as follows: WHEREAS, the State Division of Highways has under construction a realignment and

improvement of the Mountain Springs Grade, sometimes known as the Incopah Pass; and WHEREAS, there are insufficient funds in the present allocation for the purpose

of completing the construction of said improvement; and

WHEREAS, said Mountain Springs Grade is an important link in the highway between Imperial County and the County of San Diego, and the improvement of said grade is the most important highway construction project now under way in San Diego County; and 464

WHEREAS, the funds allocated by the California Highway Commission for the improve ment of said Mountain Springs Grade are insufficient to complete said improvement;

NOW, THEREFORE, the Council of the City of San Diego hereby respectfully requests the State Highway Commission to include in its budget for the coming biennium a sufficient amount to insure the completion of the improvement of said Mountain Springs Grade. BE IT FURTHER RESOLVED that a copy of this resolution be forwarded to the California State Highway Commission.

RESOLUTION NO. 69098

BE IT RESOLVED by the Council of the City of San Diego, as follows:

That Councilman Herbert E: Fish is hereby authorized to attend, at the City's expense, a meeting in Sacramento on March 31st, 1939, with the California Highway Commission, to insure proper attention to the City's interests in the matter of constructing the Washington Street bridge; the widening of Rosecrans Street; and other projects of major importance.

RESOLUTION OF AWARD NO. 69099

Alley in Block "B", Sterlingworth. RESOLVED, that the Council of the City of San Diego, California, having in open session on the 21st day of March, 1939, opened, examined and publicly declared all sealed proposals or bids for the following work to be done and improvement to be made in said City, to-wit:

All the street work described in Resolution of Intention No. 68720, adopted by the Council on January 10, 1939, and on file in the office of the City Clerk of said City for the grading and paving of the ALLEY IN BLOCK "B", STERLINGWORTH, in the City of San Diego, California, within the limits and as particularly described in said Resolution of Intention.

For a particular description of the work reference is hereby made to said Resolue tion of Intention.

The costs and expenses of said work and improvement are to be assessed upon the district which is more particularly described in said Resolution of Intention.

The said Council determined that serial bonds extending over a period ending nine years from the second day of January next succeeding the fifteenth day of the next October following their date, bearing interest at the rate of six per cent. per annum, shall be issued to represent assessments of twenty-five dollars or more for the expenses of said work

and improvement, as provided by the Improvement Act of 1911, and amendments thereto. For further particulars, reference is hereby made to said Resolution of Intention. Said Council hereby rejects all of said proposals or bids, except the next herein mentioned, and hereby awards the contract for said work or improvement to the lowest, regular responsible bidder, to-wit: To GRIFFITH COMPANY at the prices named in its bid, for

said work, on file in the office of the Clerk of said City of San Diego, to-wit:

Excavation, per cubic yard.....\$0.25 Preparation of subgrade, per square foot \$0.01

Pavement, per square foot.....\$0.16 The City Clerk of said City is hereby directed to cause a notice of this award to be published twice in the The San Diego Sun, a daily newspaper published and circulated in said City, and hereby designated for that purpose by said Council. Passed and adopted by the said Council of the said City of San Diego, California,

this 28th day of March, 1939, by the following vote, to-wit: YEAS - Councilmen: Crandall, Wansley, Housh, Fish, Stannard, Siebert and Mayor Benbough. NAYS - Councilmen: None.

ABSENT Councilmen: None.

ATTEST: P.J.BENBOUGH

Mayor of the City of San Diego, California

J.M.ASHLEY City Clerk of the City of San Diego, California

By CLARK M. FOOTE JR. Deputy I HEREBY CERTIFY that the above and foregoing resolution was passed by the

Council of the said City of San Diego, at the time and by the vote, above stated. J.M.ASHLEY

(SEAL)

(SEAL)

City Clerk of the City of San Diego, California By CLARK M. FOOTE JR.

Deputy

RESOLUTION OF AWARD NO. 69100

Talmädge Park Lighting District No. 2 RESOLVED, that the Council of the City of San Diego, California, having in open

session on the 21st day of March, 1939, opened, examined and publicly declared all sealed proposals or bids offered for doing the following work, to-wit:

The furnishing of electric current for the lighting of the ornamental street lights located on:

HART DRIVE, for its entire length;

ARGOS DRIVE, for its entire length;

ALDER PLACE, for its entire length; and

JEFFERSON STREET, between the westerly line of Talmadge Park Unit No. 2 and its termination in Alder Place.

Said furnishing of electric current shall be for a period of one year from and including April 1, 1939, to-wit, to and including March 31, 1940.

All of said work shall be done strictly in accordance with the plans and specifications contained in the report of the City Engineer of said City, being document entitled, "Engineer's Report and Assessment for Talmadge Park Lighting District No. 2," filed January 13, 1939, in the office of the City Clerk of said City.

Said Council hereby rejects all of said proposals or bids, except the next herein mentioned, and hereby awards the contract for said work to the lowest responsible bidder, to-wit:

To: SAN DIEGO CONSOLIDATED GAS & ELECTRIC COMPANY, at the prices specified in its bid for said work, on file in the office of the Clerk of said City of San Diego, to-wit: THREE HUNDRED NINETY and 60/100 DOLLARS (\$390.60)

And said Council does hereby require and fix the sum of NINETY-EIGHT DOLLARS (\$98.00) as the penal sum of the undertaking to be given for the faithful performance of the contract for the doing of said work.

The Clerk of said City of San Diego is hereby directed to serve written notice upon the said SAN DIEGO CONSOLIDATED GAS & ELECTRIC COMPANY, the bidder depositing the said lowest responsible bid, that the contract has been awarded to said bidder, for the doing of said work.

AND BE IT FURTHER RESOLVED, that a majority of the members of the Council of said City of San Diego be, and they are, authorized and directed to enter into said contract with said SAN DIEGO CONSOLIDATED GAS & ELECTRIC COMPANY on behalf of said City of San Diego Passed and adopted by the said Council of the said City of San Diego, California, this 28th day of March, 1939, by the following vote, to-wit: YEAS - Councilmen Crandall, Wansley, Housh, Fish, Stannard, Siebert and Mayor Benbough. NAYS - Councilmen None. ABSENT Councilmen None. ATTEST: P.J.BENBOUGH Mayor of the City of San Diego, California (SEAL) J.M.ASHLEY City Clerk of the City of San Diego, California By CLARK M. FOOTE JR. Deputy I HEREBY CERTIFY that the above and foregoing resolution was passed by the Council of the said City of San Diego, at the time and by the vote, above stated. J.M.ASHLEY City Clerk of the City of San Diego, California By CLARK M. FOOTE JR. (SEAL) Deputy RESOLUTION OF AWARD NO. 69101 Talmadge Park Lighting District No. 1 RESOLVED, that the Council of the City of San Diego, California, having in open session on the 21st day of March, 1939, opened, examined and publicly declared all sealed proposals or bids offered for doing the following work, to-wit: The furnishing of electric current for the lighting of the ornamental street lights located on: VAN DYKE AVENUE, between the southerly and northerly boundary lines of Talmadge Park; TALMADGE DRIVE, for its entier length; VAN DYKE PLACE, for its entire length; and ADAMS AVENUE, between the westerly line of Talmadge Park and the southerly prolongation of the easterly line of Lot 184, Talmadge Park. Such furnishing of electric current shall be for a period of one year from and including April 1, 1939, to-wit, to and including March 31, 1940. All of said work shall be done strictly in accordance with the plans and specifications contained in the report of the City Engineer of said City, being document entitled, "Engineer's Report and Assessment for Talmadge Park Lighting District No. 1," filed January 12, 1939, in the office of the City Clerk of said City. Said Council hereby rejects all of said proposals or bids, except the next herein mentioned, and hereby awards the contract for said work to the lowest responsible bidder, to-wit: To: SAN DIEGO CONSOLIDATED GAS & ELECTRIC COMPANY, at the prices specified in its bid for said work, on file in the office of the Clerk of said City of San Diego, to-wit: SIX HUNDRED FIFTY-FIVE and 20/100 DOLLARS (\$655.20) And said Council does hereby require and fix the sum of ONE HUNDRED SIXTY-FOUR DOLLARS (\$164.00) as the penal sum of the undertaking to be given for the faithful performance of the contract for the doing of said work. The Clerk of said City of San Diego is hereby directed to serve written notice upon the said SAN DIEGO CONSOLIDATED GAS & ELECTRIC COMPANY, the bidder depositing the said lowest responsible bid, that the contract has been awarded to said bidder, for the doing of said work. AND BE IT FURTHER RESOLVED, that a majority of the members of the Council of said City of San Diego be, and they are, authorized and directed to enter into said contract with said SAN DIEGO CONSOLIDATED GAS & ELECTRIC COMPANY on behalf of said City of San Diego. Passed and adopted by the said Council of the said City of San Diego, California, this 28th day of March, 1939, by the following vote, to-wit: YEAS - Councilmen Crandall, Wansley, Housh, Fish, Stannard, Siebert and Mayor Benbough. NAYS - Councilmen None. ABSENT Councilman None. ATTEST: P.J.BENBOUGH (SEAL) Mayor of the City of San Diego, California J.M.ASHLEY, City Clerk of the City of San Diego, California By CLARK M. FOOTE, JR. Deputy I HEREBY CERTIFY that the above and foregoing resolution was passed by the Council of the said City of San Diego, at the time and by the vote, above stated. J.M.ASHLEY City Clerk of the City of San Diego, California (SEAL)

465

RESOLUTION OF INTENTION NO. 69102 San Diego Lighting District Number One RESOLVED, that it is the intention of the Council of the City of San Diego, Calif ornia, pursuant to the provisions of the "Lighting District Ordinance of 1938", to order the following work to be done and improvement to be made, in said City, to-wit: The furnishing of electric current for the lighting of the ornamental street lights located on the following streets, in the City of San Diego, California, to-wit: INDIA STREET between Ivy Street and Broadway; COLUMBIA STREET between Beech Street and Broadway; STATE STREET between Elm Street and Broadway; UNION STREET between B Street and Broadway; FRONT STREET between B Street and Broadway; FIRST AVENUE between Beech Street and Broadway; SECOND AVENUE between B Street and Broadway; THIRD AVENUE between A Street and Market Street; FOURTH AVENUE between Ivy Street and Market Street; FIFTH AVENUE between Laurel Street and K Street; SIXTH AVENUE between A Street and Island Avenue; SEVENTH AVENUE between Beech Street and F Street; EIGHTH AVENUE between Beech Street and Market Street; NINTH AVENUE between B Street and Market Street; TENTH AVENUE between B Street and Market Street; ELEVENTH AVENUE between B Street and Market Street; TWELFTH AVENUE between Russ Boulevard and Imperial Avenue;

By CLARK M. FOOTE JR.

Deputy

466

SIXTEENTH STREET between C Street and the south line of Sherman's Addition. ASH STREET between Seventh Avenue and Eighth Avenue;

A STREET between India Street and Eighth Avenue;

B STREET between Kettner Boulevard and Twelfth Avenue;

C STREET between Kettner Boulevard and Twelfth Avenue;

BROADWAY between Pacific Highway and Sixteenth Street;

E STREET between India Street and Sixteenth Street;

F STREET between Columbia Street and Sixteenth Street;

MARKET STREET between the east line of State Street produced south and Sixteenth

Street.

IMPERIAL AVENUE between National Avenue and Thirteenth Street; and NATIONAL AVENUE between Twelfth Avenue and Sixteenth Street.

Such furnishing of electric current shall be for the period of one year from and including July 1, 1939, to-wit, to and including June 30, 1940.

Said work of improvement shall be done in all respects according to, at the places shown by, and of the materials provided for, in the plans and specifications therefor to be hereafter prepared by the City Engineer of said City and furnished to this Council, as here inafter set forth.

That the exterior boundaries of the district in said City of San Diego to be benefited by said improvement, and to be assessed to pay the costs and expenses thereof, and to be known as the assessment district, are hereby specified as follows, to-wit:

Beginning at a point on the south line of Beech Street distant 100 feet east of the east line of 8th Avenue; thence west along the south line of Beech Street to a point distant 100 feet west of the west line of Seventh Avenue; thence south along a line parallel to and distant 100 feet west of the west line of Seventh Avenue to a point distant 50 feet north of the north line of A Street; thence west along a line parallel to and distant 50 feet north of the north line of A Street to a point distant 100 feet east of the east line of Fifth Avenue; thence north along a line parallel to and distant 100 feet east of the east line of Fifth Avenue to the south line of Laurel Street; thence west along the south line of Laurel Street to a point distant 100 feet west of the west line of Fifth Avenue; thence south along a line parallel to and distant 100 feet west of the west line of Fifth Avenue to the south line of Ivy Street; thence west along the south line of Ivy Street to a point distant 100 feet west of the west line of Fourth Avenue; thence south along a line parallel to and distant 100 feet west of the west line of Fourth Avenue to a point distant 50 feet north of the north line of A Street; thence west along a line parallel to and distant 50 feet north of the north line of A Street to the east line of Second Avenue; thence south along the east line of Second Avenue to a point distant 50 feet south of the south line of A Street; thence east along a line parallel to and distant 50 feet south of the south line of A Street to a point distant 100 feet east of the east line of Second Avenue; thence south along a line parallel to and distant 100 feet east of the east line of Second Avenue to a point distant 50 feet north of the north line of B Street; thence west along a line parallel to and distant 50 feet north of the north line of B Street to a point distant 100 feet west of the west line of Second Avenue; thence north along a line parallel to and distant 100 feet west from the west line of Second Avenue to a point distant 50 feet south of the south line of A Street; thence east along a line parallel to and distant 50 feet south of the south line of A Street to the west line of Second Avenue; thence north along the west line of Second Avenue to a point distant 50 feet north of the north line of A Street; thence west along a line parallel to and distant 50 feet north of the north line of A Street to a point distant 100 feet east of the east line of First Avenue; thence north along a line parallel to and distant 100 feet east of the east line of First Avenue to the south line of Beech Street; thence west along the south line of Beech Street to a point distant 100 feet west of the west line of First Avenue; thence south along a line parallel to and distant 100 feet west of the west line of First Avenue to a point distant 50 feet north of the north line of A Street; thence west along a line parallel to and distant 50 feet north of the north line of A Street to the east line of Front Street; thence south along the east line of Front Street to a point distant 50 feet south of the south line of A Street; thence east along a line parallel to and distant 50 feet south of the south line of A Street to a point distant 100 feet east of the east line of Front Street; thence south along a line parallel to and distant 100 feet east of the east line of Front Street to a point distant 50 feet north of the north line of B Street; thence west along a line parallel to and distant 50 feet north of the north line of B Street to a point distant 100 feet east of the east line of State Street; thence north along a line parallel to and distant 100 feet east of the east line of State Street to a point distant 50 feet south of the south line of A Street; thence east along a line parallel to and distant 50 feet south of the south line of A Street to the west line of Front Street; thence north along the west line of Front Street to a point distant 50 feet north of the north line of A Street; thence west along a line parallel to and distant 50 feet north of the north line of A Street to a point distant 100 feet east of the east line of of State Street; thence north along a line parallel to and distant 100 feet east of the east line of State Street to the south line of Date Street; thence northerly in a direct line to a point on the north line of Date Street distant 99.64 feet easterly from the easterly line of Date Street; thence northerly on a line parallel to and distant 97.80 feet easterly from the easterly line of State Street and its southerly production to the southerly line of Elm Street; thence westerly along the southerly line of Elm Street to a point distant 97.80 feet westerly from the westerly line of State Street; thence southerly along a line parallel to and distant 97.80 feet westerly from the westerly line of State Street to the north line of Date Street; thence southerly in a direct line to a point on the south line of Date Street distant 100 feet west of the west line of State Street; thence south along a line parallel to and distant 100 feet west of the west line of State Street to the south line of Beech Street; thence west along the south line of Beech Street to a point distant 100 feet east of the east line of India Street; thence north along a line parallel to and distant 100 feet east of the east line of India Street to the south line of Date Street; thence northerly in a direct line to a point on the north line of Date Street distant 99.17 feet easterly from the easterly line of India Street; thence northerly along a line parallel to and distant 97.80 feet easterly from the easterly line of India Street and its southerly and northerly productions, to the southeasterly line of Fir Street; thence northwesterly in a direct line to a point on the northwesterly line of Fir Street distant 100 feet northeasterly from the northeasterly line of India Street; thence northwesterly along a line parallel to and distant 100 feet northeasterly from the northeasterly line of India Street to the southeasterly line of Ivy Street; thence southwesterly along the southeasterly line of Ivy Street to a point distant 100 feet southwesterly from the southwesterly line of India Street; thence southeasterly along a line parallel to and distant 100 feet southwesterly from the southwesterly line of India Street to the northwesterly line of Fir Street; thence southeasterly in a direct line to a point on the southeasterly line of Fir Street distant 99.48 feet southwesterly from the westerly line of India Street; thence southerly along a line parallel to and distant 97.80 feet westerly from the westerly line of India Street to the north line of Date Street; thence southerly in a direct line to a point on the south line of Date Street distant 100 feet west of the west line of India Street; thence south along a line parallel to and distant 100 feet west of the west line of India Street to a point distant 50 feet north of the north line of C Street; thence west along a line parallel to and distant 50 feet north of the north

line of C Street and its westerly prolongation, to the west line of Kettner Boulevard; thence south along the westerly line of Kettner Boulevard a distance of 180 feet to a point; thence east along a line parallel to and distant 50 feet south of the south line of C Street and its westerly prolongation, to a point distant 100 feet west of the west line of India Street thence south along a line parallel to and distant 100 feet west of the west line of India Street to a point distant 50 feet north of the north line of Broadway; thence west along a line parallel to and distant 50 feet north of the north line of Broadway to a point distant 510 feet west of the east line of Kettner Boulevard; thence south along a line parallel to and distant 510 feet west of the east line of Kettner Boulevard to a point distant 50 feet south of the south line of Broadway; thence east along a line parallel to and distant 50 feet south of the south line of Broadway to the west line of Front Street; thence easterly in a direct line to a point on the east line of Front Street distant 35 feet south of the south line of Broadway; thence east along a line parallel to and distant 35 feet south of the south line of Broadway to a point distant 100 feet west of the west line of Third Avenue thence south along a line parallel to and distant 100 feet west of the west line of Third Avenue to a point distant 50 feet north of the north line of E Street; thence west along a line parallel to and distant 50 feet north of the north line of E Street to the east line of India Street; thence south along the east line of India Street to a point distant 50 feet south of the south line of E Street; thence east along a line parallel to and distant 50 feet south of the south line of E Street to a point distant 100 feet west of the west line of Third Avenue; thence south along a line parallel to and distant 100 feet west of the west line of Third Avenue to a point distant 50 feet north of the north line of F Street; thence west along a line parallel to and distant 50 feet north of the north line of F Street to the east line of Columbia Street; thence south along the east line of Columbia Street to a point distant 50 feet south of the south line of F Street; thence east along a line parallel to and distant 50 feet south of the south line of F Street to the east line of State Street; thence north along the east line of State Street to the south line of F Street; thence east along the south line of F Street to the west line of Union Street; thence south along the west line of Union Street a distance of 50 feet to a point; thence west along a line paralle to and distant 50 feet south of the south line of F Street to a point distant 100 feet west of the west line of 3rd Avenue; thence south along a line parallel to and distant 100 feet west of the west line of Third Avenue to a point distant 50 feet north of the north line of Market Street; thence west along a line parallel to and distant 50 feet north of the north line of Market Street to the east line of State Street; thence south along the east line of State Street and its southerly production, to a point distant 50 feet south of the south line of Market Street; thence east along a line parallel to and distant 50 feet south of the south line of Market Street to a point distant 100 feet west of the west line of Fifth Avenue; thence south along a line parallel to and distant 100 feet west of the west line of Fifth Avenue to the north line of K Street; thence east along the north line of K Street to a point distant 100 feet east of the east line of Fifth Avenue; thence north along a line parallel to and distant 100 feet east of the east line of Fifth Avenue to the north line of Island Avenue; thence east along the north line of Island Avenue to a point distant 100 feet east of the east line of Sixth Avenue; thence north along a line parallel to and distant 100 feet east of the east line of Sixth Avenue to a point distant 50 feet south of the south line of Market Street; thence east along a line parallel to and distant 50 feet south of the south line of Market Street to the west line of Seventh Avenue; thence north along the west line of Seventh Avenue to a point distant 50 feet north of the north line of Market Street; thence west along a line parallel to and distant 50 feet north of the north line of Market Street a distance of 100 feet to a point; thence north along a line parallel to and distant 100 feet west of the west line of Seventh Avenue to a point distant 50 feet south of the south line of F Street; thence east along a line parallel to and distant 50 feet south of the south line of F Street to a point distant 100 feet east of the east line of Seventh Avenuer, thence south along a line parallel to and distant 100 feet east of the east line of Seventh Avenue to a point distant 50 feet north of the north line of Market Street; thence west along a line parallel to and distant 50 feet north of the north line of Market Street to the east line of Seventh Avenue; thence south along the east line of Seventh Avenue to a point distant 50 feet south of the south line of Market Street; thence east along a line parallel to and distant 50 feet south of the south line of Market Street to a point distant 100 feet west of the west line of Twelfth Avenue, thence south along a line parallel to and distant 100 feet west of the west line of Twelfth Avenue to the north line of Imperial Avenue; thence southeasterly in a direct line to the northwest corner of Lot L, Block 154, Horton's Addition; thence south along the west line of Lots L and K, Block 154, Horton's Addition to the southwest corner of said Lot K; thence east along the south line of said Lot K to the southeast corner thereof; thence southeasterly in a direct line to the southwest corner of Lot E, Block 153, Horton's Addition; thence east along the south line of said Lot E, to the southeast corner thereof; thence south along the west line of Lot G, Block 153, Horton's Addition to the southwest corner thereof; thence southeasterly in a direct line to the point of intersection of the original center line of Fourteenth Street with the south line of Commercial Avenue; thence south along said center line of Fourteenth Street a distance of 100 feet to a point; thence east in a direct line to the northwest corner of Lot J, Block 168, Horton's Addition; thence south along the west line of said Lot J to the southwest corner thereof; thence southeasterly in a direct line to the point of intersection of the west line of Pueblo Lot 1157 with a line parallel to and distant 150 feet southwesterly from the south westerly line of National Avenue; thence southeasterly along said parallel line to the north westerly line of Sixteenth Street; thence northeasterly along the northwesterly line of Six-teenth Street to a point distant 140 feet northeasterly from the northeasterly line of National Avenue; thence northwesterly along a line parallel to and distant 140 feet northeasterly from the northeasterly line of National Avenue to the south line of Sherman's Addition; thence west along the south line of Sherman's Addition to the original center line of Fifteenth Street; thence north along the said center line of Fifteenth Street a distance of 33.30 feet to a point; thence west in a direct line to the southeast corner of Lot 2, Block 72, Sherman's Addition; thence north along the east lines of Lots 2 and 1, Block 72, Sherman's Addition to the northeast corner of said Lot 1; thence northwesterly in a direct line to the southeast corner of Lot F, Block 169, Horton's Addition; thence north along the east line of said Lot F to the northeast corner thereof; thence west along the north line of said Lot F to the northwest corner thereof; thence northwesterly in a direct line to the northeast corner of Lot J, Block 153, Horton's Addition; thence west along the north line of said Lot J to the northwest corner thereof; thence north in a direct line to the northeast corner of Lot A, Block 153, Horton's Addition; thence northwesterly in a direct line to the northeast corner of Lot G, Block 151 Horton's Addition; thence west along the north line of said Lot G, to the northwest corner thereof; thence north along a line parallel to and distant 100 feet east of the east line of Twelfth Avenue to a point distant 50 feet south of the south line of Market Street; thence east along a line parallel to and distant 50 feet south of the south line of Market Street to the west line of Sherman's Addition; thence south along the west line of Sherman's Addition to the southwest corner of Lot 1, Block 18, Sherman's Addition; thence east along the south lines of Lots 1, 2, 3 and 4, Block 18, Sherman's Addition to the southeast corner of said Lot 4; thence northeasterly in a direct line to the southwest corner of Lot 1, Block 17, Sherman's Addition; thence east along the south line of said Lot 1 to the southeast corner thereof; thence south along a line parallel to and distant 100 feet west of

467

468

the west line of Sixteenth Street to the south line of Sherman's Addition; thence east along the south line of Sherman's Addition to the northwesterly corner of Lot 25, Block 137, Mannasse and Schiller's Subdivision of Pueblo Lot 1157; thence southwesterly along the northwesterly line of said Lot 25 to the most westerly corner thereof; thence southeasterly along the southwesterly line of said Lot 25 to the most southerly corner thereof; thence northeasterly in a direct line to the point of intersection of the southerly line of Sherman's Addition with the southeasterly line of Sixteenth Street; thence northerly in a direct line to the point of intersection of the east line of Sixteenth Street with the south line of Commercial Avenue; thence northeasterly in a direct line to the southeast corner of Lot 6, Block 57, Sherman's Addition; thence north along a line parallel to and distant 100 feet east of the east line of Sixteenth Street to the south line of C Street; thence west along the south line of C Street to a point distant 100 feet west of the west line of Sixteenth Street; thence south along a line parallel to and distant 100 feet west of the west line of Sixteenth Street to a point distant 33.33 feet north of the north line of Broadway; thence west along a line parallel to and distant 33.33 feet north of the north line of Broadway to the east line of Fifteenth Street; thence south along the east line of Fifteenth Street to a point distant 50 feet south of the south line of Broadway; thence east along a line parallel to and distant 50 feet south of the south line of Broadway toaa point distant 100 feet west of the west line of Sixteenth Street; thence south along a line parallel to and distant 100 feet west of the west line of Sixteenth Street to a point distant 50 feet north of the north line of E Street; thence west along a line parallel to and distant 50 feet north of the north line of E Street to the west line of Fifteenth Street; thence north along the west line of Fifteenth Street to a point distant 100.30 feet north of the north line of Broadway; thence west along a line parallel to and distant 100.30 feet north of the north line of Broadway a distance of 125 feet to a point; thence north along a line parallel to and distant 125 feet west of the west line of Fifteenth Street a distance of 40.20 feet to a point; thence west along a line parallel to and distant 140.50 feet north of the north line of Broadway to the east line of Horton's Addition; thence south along the east line of Horton's Addition a distance of 40.50 feet to a point; thence west along a line parallel to and distant 100 feet north of the north line of Broadway to the east line of Fourteenth Street; thence westerly in a direct line to a point on the west line of Fourteenth Street distant 90 feet north of the north line of Broadway; thence west along a line parallel to and distant 90 feet north of the north line of Broadway to the east line of Thirteenth Street; thence south along the east line of Thirteenth Street to a point distant 50 feet south of the south line of Broadway; thence east along a line parallel to and distant 50 feet south of the south line of Broadway to the east line of Horton's Addition: thence south along the east line of Horton's Addition a distance of 200 feet to a point; thence west along a line parallel to and distant 50 feet north of the north line of E Street to the east line of Thirteenth Street; thence south along the east line of Thirteenth Street to a point distant 50 feet south of the south line of E Street; thence east along a line parallel to and distant 50 feet south of the south line of E Street to the west line of Fourteenth Street; thence easterly in a direct line to a point on the east line of Fourteenth Street distant 46.67 feet south of the south line of E Street; thence east along a line parallel to and distant 46.67 feet south of the south line of E Street a distance of 104.25 feet to a point; thence south along a line parallel to and distant 104.25 feet east of the east line of Fourteenth Street to a point distant 140 feet north of the north line of F Street; thence west along a line parallel to and distant 140 feet north of the north line of F Street to the east line of Fourteenth Street; thence southwesterly in a direct line to a point on the west line of Fourteenth Street distant 50 feet north of the north line of F Street; thence west along a line parallel to and distant 50 feet north of the north line of F Street to the east line of Thirteenth Street; thence south along the east line of Thirteenth Street to a point distant 50 feet south of the south line of F Street; thence east along a line parallel to and distant 50 feet south of the south line of F Street to the west line of Sherman's Addition; thence south along the west line of Sherman's Addition a distance of 90 feet to a point; thence east along a line parallel to and distant 140 feet south of the south line of F Street to the west line of Fifteenth Street; thence northeasterly in a direct line to the southwest corner of Lot 12, Block 14, Sherman's Addition; thence east along the south line of said Lot 12 to the southeast corner thereof: thence south along a line parallel to and distant 100 feet west of the west line of Sixteenth Street to a point distant 50 feet north of the north line of Market Street; thence west along a line parallel to and distant 50 feet north of the north line of Market Street to the west line of Sherman's Addition; thence north along the west line of Sherman's Addition to a point distant 50 feet north of the north line of Market Street in Horton's Addition; thence west along a line parallel to and distant 50 feet north of the north line of Market Street to a point distant 100 feet east of the east line of Twelfth Avenue; thence north along a line parallel to and distant 100 feet east of the east line of Twelfth Avenue to a point distant 50 feet south of the south line of F Street; thence east along a line parallel to and distant 50 feet south of the south line of F Street to the west line of Thirteenth Street; thence north along the west line of Thirteenth Street to a point distant 50 feet north of the north line of F Street; thence west along a line parallel to ant 50 feet north of the north line of F Street a distance of 100 feet to a point: and dist thence north along a line parallel to and distant 100 feet east of the east line of Twelfth Avenue a distance of 200 feet to a point; thence east along a line parallel to and distant 50 feet south of the south line of E Street to the west line of Thirteenth Street; thence north along the west line of Thirteenth Street to a point distant 50 feet north of the north line of E Street; thence west along a line parallel to and distant 50 feet north of the north line of E Street a distance of 100 feet to a point; thence north along a line parallel to and distant 100 feet east of the east line of Twelfth Avenue a distance of 200 feet to a point; thence east along a line parallel to and distant 50 feet south of the south line of Broadway to the west line of Thirteenth Street; thence north along the west line of Thirteenth Street to a point distant 50 feet north of the north line of Broadway; thence west along a line parallel to and distant 50 feet north of the north line of Broadway a distance of 100 feet to a point; thence north along a line parallel to and distant 100 feet east of the east line of Twelfth Avenue to the south line of Russ Boulevard; thence west along the south line of Russ Boulevard to a point distant 100 feet west of the west line of Twelfth Avenue; thence south along a line parallel to and distant 100 feet west of the west line of Twelfth Avenue to a point distant 50 feet north of the north line of B Street; thence west along a line parallel to and distant 50 feet north of the north line of B Street to a point distant 100 feet east of the east line of Eighth Avenue; thence north along a line parallel to and distant 100 feet east of the east line of Eighth Avenue to the south line of Beech Street; which is the point of beginning; excepting therefrom all public streets, roads, alleys, avenues and highways.

Said Council does hereby order that the entire amount of the costs and expenses of said improvement shall be assessed upon the district above described.

That the proposed improvement is hereby referred to the City Engineer of said City, and said City Engineer is hereby directed to make and file, with the Clerk of said Council, a report, in writing, presenting the following:

1. Plans and specifications for the work required in order to make said improvements; 2. An estimate of the cost of said improvement and of the incidental expenses in connection therewith;

3. A diagram showing the district referred to, and also the boundaries and dimensions of the respective subdivisions of the land within said district, each of which subdivisions shall be given a separate number in red ink upon said diagram.

4. A proposed assessment of the total amount of the costs and expenses of the proposed improvement upon the several subdivisions of land in said district in proportion to the estimated benefits to be received by such subdivisions, respectively, from said improvement. Said assessment shall refer to such subdivisions upon said diagram by the respective red ink numbers thereof, and shall show the names of the owners, if known, otherwise designating them as unknown. No mistake in the name of the owner of any parcel of land shall affect the validity of the assessment thereon.

5. BE IT FURTHER RESOLVED, that this Council by virtue of authority vested in it by provisions of "Lighting District Ordinance of 1938" does hereby determine to exercise the right, to the exclusion of all other bidders, to acquire in the name of the City of San Diego, California, at the sale for any delinquency arising from the non-payment of any assessment which shall be made and levied in these proceedings, any lien which shall accrue, or any property which is required to be sold, under the provisions of said ordinance appertaining to said proceedings, for the non-payment of any such assessment or any delinquency incurred by the non-payment thereof.

6. That the Auditor and Controller of the City of San Diego, California, be, and he is hereby designated for the purpose and is hereby directed to attend at any sale of property to be made for any delinquency of any assessment to be made and levied in this proceeding and at such sale he is hereby empowered to bid in and acquire, in the name of the City of San Diego, California, to the exclusion of other bidders, all liens and delinquent property at such delinquent sales.

This proceeding shall be designated as San Diego Lighting District Number One. Passed and adopted by the said Council of the said City of San Diego, California, this 28th day of March, 1939, by the following vote, to-wit: YEAS - Councilmen: Crandall, Wansley, Housh, Fish, Stannard, Siebert and Mayor Benbough. NAYS - Councilmen: None. ABSENT Councilmen: None.

(SEAL)

ATTEST: P.J.BENBOUGH Mayor of the City of San Diego, California J.M.ASHLEY City Clerk of the City of San Diego, California By CLARK M. FOOTE JR.

Deputy.

Deputy.

469

I HEREBY CERTIFY that the above and foregoing resolution was passed by the Council of the said City of San Diego, at the time and by the vote, above stated.

J.M.ASHLEY

City Clerk of the City of San Diego, California By CLARK M. FOOTE JR.

(SEAL)

RESOLUTION NO. 69103

BE IT RESOLVED by the Council of the City of San Diego, as follows: That any liability under the bond of Maude Wiltse executed by the said Maude Wiltse and the Fidelity & Casualty Company of New York to The City of San Diego, dated March 17, 1938, for any acts of said Maude Wiltse in the performance of her duty as District Water Bill Collector, Mission Beach, on and after March 21, 1939, be considered as not covered by the terms of said bond; and that from and after said date of March 21, 1939, said Fidelity & Casualty Company of New York as surety, be released from future liability for any act committed by the said Maude Wiltse subsequent to said date. Approved as to form by J.H.McKINNEY

RESOLUTION NO. 69104

BE IT RESOLVED by the Council of the City of San Diego, as follows:

That Mr. S. R. Freeman is hereby appointed as a member of the Veterans' Advisory Commission.

This appointment is to secure representation by the Regular Veterans' Association.

I HEREBY CERTIFY that the above and foregoing is a full, true and correct copy of Resolutions Nos. 69081 to 69104 inclusive of the Resolutions of the City of San Diego, California, as passed and adopted by the Council of said City on the 28th day of March,1939. J.M.ASHLEY

City Clerk of the City of San Diego, California

By Kelen m. Willig Deputy

RESOLUTION NO. 69105

DECLARING THE RESULT OF THE MUNICIPAL PRIMARY ELECTION HELD IN THE CITY OF SAN DIEGO, CALIFORNIA, ON TUESDAY, THE 28TH DAY OF MARCH, A.D. 1939.

WHEREAS, a Municipal Primary Election was held in The City of San Diego, California, on Tuesday, the 28th day of March, A.D. 1939, in pursuance of the provisions of Section 10, Article II of the Charter of the City of San Diego, California, and of the provisions of Ordinance No. 1511 (New Series) of the ordinances of said City, entitled, "An Ordinance proclaiming a Municipal Primary Election in the City of San Diego, California," passed and adopted by the Council of said City January 17, 1939; and

WHEREAS, said election was held for the nomination of candidates for the following named municipal offices to be filled in said City, to-wit:

FOR MAYOR:

Two to be nominated;

FOR MEMBER OF THE COUNCIL FROM DISTRICT NO. 2:

Two to be nominated;

FOR MEMBER OF THE COUNCIL FROM DISTRICT NO. 5:

Two to be nominated;

FOR MEMBER OF THE COUNCIL FROM DISTRICT NO. 6:

Two to be nominated;

FOR JUDGE OF THE MUNICIPAL COURT, DEPARTMENT NO. 1: Two to be nominated;

FOR JUDGE OF THE MUNICIPAL COURT, DEPARTMENT NO. 2: Two to be nominated;

FOR JUDGE OF THE MUNICIPAL COURT, DEPARTMENT NO. 3: Two to be nominated;

FOR JUDGE OF THE MUNICIPAL COURT, DEPARTMENT NO. 4: Two to be nominated; FOR JUDGE OF THE MUNICIPAL COURT, DEPARTMENT NO. 5: Two to be nominated; FOR MEMBERS OF THE BOARD OF EDUCATION: Four to be nominated; and WHEREAS, all the various election boards appointed in said Ordinance No. 1511 (New Series) have made returns of the said election to the City Clerk and to the Council, all as required by law; and WHEREAS, said Council did on the second day next succeeding the date of said election then and there proceed to canvass the said returns, and said canvass having been postponed from day to day until all absent voter ballots have been received and canvassed, and the result thereof determined; NOW, THEREFORE, BE IT RESOLVED by the Council of the City of San Diego, as follows: That the result of said Municipal Primary Election be, and it is hereby declared to be, as follows: The whole number of votes cast in said City at said Municipal Primary Election is Forty thousand four hundred and thirty-five, (40,435). The total vote received by each candidate at said Municipal Primary Election is as follows: FOR MAYOR: 22,652 votes PERCY J. BENBOUGH received 3,241 votes CLAUDE CHANDLER received 9,707 votes JACOB WEINBERGER received 4,236 votes MAGNER WHITE received FOR MEMBER OF THE COUNCIL FROM DISTRICT NO.2: BYRON GILCHRIST received 1,952 votes 2,367 votes WILBUR A. THOMAS received 2,010 votes LOUIS F. WEGGENMAN received FOR MEMBER OF THE COUNCIL FROM DISTRICT NO.5: HARLEY E. KNOX received 5,091 votes FOR MEMBER OF THE COUNCIL FROM DISTRICT NO.6: ALBERT E. FLOWERS 2,525 votes 2,378 votes received JOHN S. SIEBERT received DAN F. TAYLOR 1,254 votes received FOR JUDGE OF THE MUNICIPAL COURT, DEPARTMENT NO. JOE L. SHELL 34,460 votes received FOR JUDGE OF THE MUNICIPAL COURT, DEPARTMENT NO. EUGENE DANEY, JR. 33,810 votes received FOR JUDGE OF THE MUNICIPAL COURT. DEPARTMENT NO FRANK M. DOWNER, JR. 8,756 votes received 27,014 votes PHILIP SMITH received FOR JUDGE OF THE MUNICIPAL COURT, DEPARTMENT NO.4: 7,612 votes 24,117 votes FRED NOON received DEAN SHERRY received BENJAMIN F. TYLER received 5,777 votes FOR JUDGE OF THE MUNICIPAL COURT, DEPARTMENT NO. 5: CLAUDE L. CHAMBERS 5,280 votes received 29,397 votes CLARENCE F. TERRY received FOR MEMBERS OF THE BOARD OF EDUCATION: ORTON E. DARNALL received 23,613 wotes 22,060 votes MARY L. FAY received . DAN F. HARMER 18,188 votes received The City Clerk of said City is hereby directed to cause this resolution to be published at least once in two newspapers of general circulation in said City. Passed and adopted by the said Council of the said City of San Diego, California, this 4th day of April, 1939, by the following vote, to-wit: YEAS-Councilmen: Crandall, Wansley, Housh, Stannard, Siebert and Mayor Benbough NAYS-Councilmen: None ABSENT-Councilman: Fish ATTEST: P.J.BENBOUGH Mayor of the City of San Diego, California J.M.ASHLEY (SEAL) City Clerk of the City of San Diego, California By CLARK M. FOOTE JR. Deputy. I HEREBY CERTIFY that the above and foregoing resolution was passed by the Council of the said City of San Diego, at the time and by the vote, above stated. J.M.ASHLEY (SEAL) City Clerk of the City of San Diego, California By CLARK M. FOOTE JR.

470

Deputy.

RESOLUTION NO. 69106

DECLARING THE RESULT OF THE MUNICIPAL PRIMARY ELECTION HELD IN THAT PORTION OF THE SAN DIEGO UNIFIED SCHOOL DISTRICT LYING OUTSIDE THE CORPORATE LIMITS OF THE CITY OF SAN DIEGO, FOR THE PURPOSE OF VOTING ON THE NOMINATION OF CANDIDATES FOR MEMBERS OF THE BOARD OF EDUCATION TO BE NOMINATED AT THE MUNICIPAL PRIMARY ELECTION TO BE HELD IN THE CITY OF SAN DIEGO ON THE 28TH DAY OF MARCH, A.D.1939.

WHEREAS, a Municipal Primary Election was held in that portion of the San Diego Unified School District lying outside the corporate limits of the City of San Diego, California, on Tuesday, the 20th day of March, 1939, in pursuance of the provisions of Section 10, Article II, and Section 66, Article VI, of the Gharter of the City of San Diego, and of the provisions of Ordinance No. 1512 (New Series) of the ordinances of said City, entitled, "An Ordinance proclaiming a Municipal Primary Election in that portion of the San Diego Unified School District lying outside the corporate limits of the City of San Diego, for the purpose of voting on the nomination of candidates for members of the Board of Education to be nominated at the Municipal Primary Election to be held in the City of San Diego on the 28th day of March, 1939," passed and adopted by the Council of said City January 17, 1939; and WHEREAS, said election was held for the purpose of voting on the nomination of candidates for members of the Board of Education to be nominated at the Municipal Primary Election held in the City of San Diego, Calffornia, on Tuesday, the 28th day of March, A.D.1939, to-wit:

> FOR MEMBERS OF THE BOARD OF E DUCATION: Four to be nominated; and

WHEREAS, all the various election boards appointed in said Ordinance No. 1512 (New Series) have made returns of the said election to the City Clerk and to the Council, all as required by law; and WHEREAS, said Council did on the second day next succeeding the date of said election then and there proceed to canvass the said returns, and said canvass having been postponed from day to day until all absent voter ballots have been received and canvassed, and the result thereof determined; NOW, THEREFORE, BE IT RESOLVED by the Council of the City of San Diego, as follows: That the result of said Municipal Primary Election in said portion of the San Diego Unified School District lying outside of the corporate limits of the City of San Diego, be, and it is hereby declared to be, as follows: The whole number of votes cast in said portion of the San Diego Unified School District lying outside of the corporate limits of the City of San Diego, is One Hundred thirty-six (136). The total vote received by each candidate for Member of the Board of Education at said Municipal Primary Election in said portionsof the San Diego Unified School District lying outside of the corporate limits of the City of San Diego, is as follows: FOR MEMBERS OF. THE BOARD OF EDUCATION: ORTON E. DARNALL received 89 votes MARY L. FAY received 77 votes DAN P. HARMER 83 votes received The City Clerk of said City is hereby directed to cause this resolution to be pub lished at least once in two newspapers of general circulation in said City. Passed and adopted by the said Council of the said City of San Diego, California, this 4th day of April, 1939, by the following vote, to-wit: YEAS-Councilmen: Crandall, Wansley, Housh, Stannard, Siebert and Mayor Benbough NAYS-Councilmen: None ABSENT-Councilman: Fish ATTEST: P.J.BENBOUGH Mayor of the City of San Diego, California. J.M.ASHLEY (SEAL) City Clerk of the City of San Diego, California By CLARK M. FOOTE, JR. Deputy. I HEREBY CERTIFY that the above and foregoing resolution was passed by the Council of the said City of San Diego, at the time and by the vote, above stated. J.M.ASHLEY (SEAL) City Clerk of the City of San Diego, California By CLARK M. FOOTE, JR. Deputy. RESOLUTION NO. 69107 A RESOLUTION DECLARING THE RESULT OF THE SPECIAL MUNICIPAL ELECTION HELD IN THE CITY OF SAN DIEGO, CALIFORNIA, ON TUESDAY, MARCH 28TH, 1939, UPON A PROPOSITION FOR THE INCURRING OF A BONDED INDEBT-EDNESS. WHEREAS, a Special Municipal Election was held in The City of San Diego, California, on the 28th day of March, 1939, in pursuance of the provisions of Ordinance No. 1518 (New Series) of the Ordinances of the said City, entitled, "An Ordinance calling a Special Election in the City of San Diego, California, and submitting to the voters thereof a proposition for the incurring of a bonded indebtedness," passed and adopted on the 24th day of January, 1939; and WHEREAS, at said special municipal election there was submitted to the qualified voters of said City, in pursuance of the provisions of said ordinance No. 1518 (New Series)

471

the following proposition, namely: PROPOSITION.

Shall The City of San Diego incur a bonded indebtedness of two million six hundred thousand dollars (\$2,600,000.00) for the purchase and acquisition of certain properties belonging to the San Diego Water Supply Company, formerly the San Dieguito Water Company, a corporation, which properties are located upon and along the San Dieguito River, in the County of San Diego, State of California, consisting of dams, reservoirs, reservoir sites, water-bearing lands, water rights, pipes and aqueducts and rights of way therefor, and certain other properties suitable and proper for supplying said City and its inhabitants with water; all of said properties aforesaid constituting what is sometimes known and is herein called the "San Dieguito Water System," all as more particularly described in the lease and option to purchase herein referred to; according to the terms and provisions of that certain contract of lease and option to purchase between said City and San Dieguito Water Company, being Document No. 177947, on file in the office of the City Clerk of said City, and recorded in Book No. 21, at page 369, et seq., of Leases, Records of San Diego County, California, as a means of permanently acquiring and furnishing an additional and necessary supply of water for the use of said City and its inhabitants, and to conserve and lessen the expenditure of the public funds therefor? AND WHEREAS, all the various election boards appointed in said Ordinance No. 1518 (New Series) have made returns of the said election to the City Clerk and to the Council, all as required by law; and WHEREAS, said Council did on the second day next succeeding the date of said election then and there proceed to publicly open and canvass the said returns, and said canvass having been postponed from day to day until all absent voter ballots have been received and canvassed, and the result thereof determined; NOW, THEREFORE, BE IT RESOLVED, by the Council of the City of San Diego, as follows: That the result of said special municipal election be, and it is hereby declared

to be, as follows:

That the whole number of ballots cast in said City at said special municipal election is Thirty-eighte Thousand Seven hundred thirty four (38,754).

That on the proposition, hereinbefore set out in full, and which appeared on the ballot as follows:

"Pursuant to the terms and provisions of that certain contract of lease and option to purchase between The City of San Diego and the San Dieguito Water Company, now the San Diego Water Supply Company, being Document No. 177947, on file in the office of the City Clerk of said City, and recorded in Book No. 21, page 369, et seq., of Leases, Records of San Diego County, California, shall The City of San Diego incur a bonded indebtedness of \$2,600,000.00 for the purchase and acquisition of the San Dieguito Water System, located in the County of San Diego, State of California, as a means of permanently acquiring and furnishing an additional and necessary supply of water for the use of said City and its inhabitants, and to conserve and lessen the expenditure of the public funds therefor?" the vote was:

For said proposition, 28,681 votes Against said proposition, 9,292 votes Void ballots, .,781 That the total number of votes given in said City in favor of said proposition is Twenty-eight thousand seven hundred and forty-five (28,745) and the total number of votes given against said proposition is Nine thousand four hundred and fifteen (9,415), and the total number of void ballots is Two thousand four hundred and two (2,402), and said proposi tion has received the vote of two-thirds of all the voters voting thereon at said election. Passed and adopted by the said Council of the said City of San Diego, California, this 4th day of April, 1939 by the following vote, to-wit: YEAS-Councilmen: Crandall, Wansley, Housh, Stannard, Siebert and Mayor Benbough NAYS-Councilmen: None ABSENT-Councilman: Fish ATTEST: P.J.BENBOUGH Mayor of the City of San Diego, California. J.M.ASHLEY (SEAL) City Clerk of the City of San Diego, California By CLARK M. FOOTE, JR Deputy I HEREBY CERTIFY that the above and foregoing resolution was passed by the Council of the said City of San Diego, at the time and by the vote, above stated. J.M.ASHLEY (SEAL) City Clerk of the City of San Diego, California By CLARK M. FOOTE, JR Deputy. RESOLUTION NO. 69108 A RESOLUTION DECLARING THE RESULT OF THE SPECIAL MUNICIPAL ELECTION HELD IN THE CITY OF SAN DIEGO, CALIFORNIA, ON TUESDAY, MARCH 28, 1939, UPON CERTAIN PROPOSED AMENDMENTS TO THE CHARTER OF THE CITY OF SAN DIEGO. WHEREAS, A Special Municipal Election was held in the City of San Diego, California, on the 28th day of March, 1939, in pursuance of the provisions of Ordinance No. 1521 (New Series) of the ordinances of the said City, entitled, "An Ordinance calling a Special Municipal Election in the City of San Diego, California, and submitting to the voters thereof certain charter amendments," passed and adopted on the 24th day of January, 1939; and WHEREAS, at said special municipal election there was submitted to the qualified voters of said City, in pursuance of the provisions of said Ordinance No. 1521 (New Series) the following propositions to amend the Charter of said The City of San Diego, to-wit: PROPOSITION I. Amend Section 66, Article VI, of the Charter of the City of San Diego, so as to read as follows: "Section 66. BOARD OF EDUCATION. The government of the San Diego Unified School District shall be vested in a Board of Education, composed of five members who shall be elected at large by the electors of the School District at the same time as members of the City Council. The candidates for the Board of Education shall have been qualified voters of the district at least three years prior to their momination. The members shall serve for a term of six years, or until their successors are elected and qualified, except as herein provided. The present members of the Board shall serve out their unexpired terms. Thereafter, there shall be elected three members in 1941 who shall so classify themselves by lot that the terms of two will expire at the end of four years and the term of the third will expire at the end of six years. Commencing in 1943 and thereafter, all members shall be elected for six year terms. Any vacancy in the Body shall be filled by the Board of Education until the next general municipal election, when a member shall be elected to fill the unexpired term. Each member shall receive a compensation of six hundred dollars per annum payable in monthly installments." PROPOSITION II. Amend Section 110, Article VII, of the Charter of the City of San Diego, so as to read as follows:

"Section 110. TIME FOR BRINGING SUITS AGAINST THE CITY. No suit shall be brought on any claim for money or damages against The City of San Diego, or any officer or commission of the City, until a demand for the same has been presented to the Auditor and Comptroller and rejected in whole or in part by the Council. If rejected in part, suit may be brought to recover the whole. Except in those cases where a shorter period of time is provided by law, all claims for damages against the City must be presented within six months after the occurrence from which the damages arose, and all other claims or demands shall be

472

· · ·

presented within six months after the last item of the account or claim has accrued."

AND WHEREAS, all the various election boards designated in said Ordinance No. 1521 (New Series) have made returns of the said election to the City Clerk and to the Council, all as required by law; and

WHEREAS, said Council did on the second day next succeeding the date of said election then and there proceed to canvass the said returns, and said canvass has been postponed from day to day until all absent voter ballots have been received and canvassed, and the result thereof determined; NOW, THEREFORE,

BE IT RESOLVED by the Council of the City of San Diego, as follows:

That the result of said special municipal election be, and it is hereby declared to be, as follows:

That the whole number of ballots cast in said City at said special municipal election on the proposition of amending Section 66, Article VI, of the Charter of the City of San Diego, hereinbefore set out in full, and which appeared on the ballot as follows: "PROPOSITION I. Amend Section 66, Article VI, of the Charter of the City of San Diego. This amendment changes the terms of office of members of the Board of Education of the San Diego Unified School District; provides that three members thereof shall be elected in 1941, who shall classify themselves by lot that the terms of two will expire at the end of four years and the term of the third will expire at the end of six years, and that commencing in 1943, and thereafter, all members shall be elected for six-year terms; and provides that the present members shall serve out their unexpired terms." is Thirty-three thousand one hundred ninety (33,190), as follows, to-wit: 17,840 votes; For said proposition, 15,093 Against said proposition, 257 Void ballots,

and said proposition has received the vote of a majority of the qualified voters voting thereon_at_said_election.

That the whole number of ballots cast in said City at said special municipal election on the propostion of amending Section 110, Article VII of the Charter of the City of San Diego, hereinbefore set out in full, and which appeared on the ballot as follows: "PROPOSITION II. Amend Section 110, Article VII of the Charter of the City of San Diego. This amendment prescribes the time for bringing suits against The City of San Diego, or any officer or commission thereof, on any claim for money or damages, and is submitted for the purpose of correcting an error in the wording of said section." is Thirty-one thousand one hundred forty-four (31,144), as follows, to-wit: For said proposition, 22,637 votes; Against said proposition, 8,250 votes; 257 Void vallots, and said proposition has received the vote of a majority of the qualified voters voting thereon at said election. Passed and adopted by the said Council of the said City of San Diego, California, this 4th day of April, 1939, by the following vote, to-wit: YEAS-Councilmen: Crandall, Wansley, Housh, Stannard, Siebert and Mayor Benbough NAYS-Councilmen: None ABSENT-Councilman: Fish ATTEST: P.J.BENBOUGH Mayor of the City of San Diego, California J.M.ASHLEY (SEAL) City Clerk of the City of San Diego, California By CLARK M. FOOTE, JR Deputy. I HEREBY CERTIFY that the above and foregoing resolution was passed by the Council of the said City of San Diego, at the time and by 2the vote, above stated. J.M.ASHLEY City Clerk of the City of San Diegok California (SEAL) By CLARK M. FOOTE, JR Deputy. RESOLUTION NO. 69109 DECLARING THE RESULT OF THE SPECIAL MUNICIPAL ELECTION HELD IN THE CITY OF SAN DIEGO, CALIFORNIA, ON TUESDAY, MARCH 28TH, 1939, UPON THE PROPOSITION OF THE DISCON-TINUANCE OF THE USE AS A PUBLIC PARK OF A CERTAIN POR-TION OF BALBOA PARK LOCATED IN PUEBLO LOTS 1136 AND 1143 OF THE PUEBLO LANDS OF THE CITY OF SAN DIEGO, AND UPON THE PROPOSITION OF THE DISCONTINUANCE OF THE USE AS A PUBLIC PARK OF CERTAIN PORTIONS OF TORREY PINES PARK LOCATED IN PUEBLO LOTS 1326, 1330 AND 1333 OF THE PUEBLO LANDS OF SAID CITY. WHEREAS, a Special Municipal Election was held in The City of San Diego, California, on Tuesday, the 28th day of March, A.D. 1939, in pursuance of the provisions of Ordinance No. 1519 (New Series) of the ordinances of the said City, entitled, "An Ordinance calling a Special Municipal Election in The City of San Diego, California, and submitting to the (voters thereof the proposition of the discontinuance of the use as a public park of a certain portion of Balboa Park located in Pueblo Lots 1136 and 1143 of the Pueblo Lands of The City of San Diego, and upon the discontinuance of the use of said reaf property as a public park to convey the same to the United States Government for another public purpose, to-wit, use by the United States Government in connection with and as a part of the Naval Hospital now being operated and maintained by said United States Government; and the proposition of the digcontinuance of the use as a public park of certain portions of Torrey Pines Park located in Pueblo Lots 1326, 1330 and 1333 of the Pueblo Lands of said City, and upon the discontinuance of the use of said real property as a public park to permit the same to be used for other public purposes, to-wit: use by the United States Government for agricultural and horticultural experimental purposes, and for public road purposes," passed and adopted on the 24th day of January, 1939; and WHEREAS, at said special municipal election there were submitted to the qualified voters of said City, in pursuance of the provisions of said Ordinance No. 1519 (New Series),

473

the following propositions, to-wit: PROPOSITION

Shall the use as a public park of a portion of the lands owned by the City of San Diego, known as Balboa Park, be discontinued, and upon the discontinuance of the use of said real property as a public park, shall the same be conveyed to the United States Government for another public purposes, to-wit: For use by the United States Government in connection with and as a part of the Naval Hospital now being operated and maintained by said United States Government; said lands to be abandoned and discontinued in use as a public park being more particularly described as follows:

All that portion of Balboa Park, in the City of San Diego, County of San Diego, State of California, located in Pueblo Lots 1136 and 1143 of the Pueblo Lands of the City of San Diego, particularly bounded and described as follows:

Commencing at the corner common to Pueblo LOTS 1143, 1144, 1147 and 1148 of the Pueblo Lands of San Diego, according to the map thereof made by James Pascoe in 1870, a certified copy of which is on file as Miscellaneous Map No. 36, in the office of the County Recorder of San Diego County, California; thence north o° 01' 40" east along the west line of Pueblo Lot 1143 a distance of 1500.00 feet to a point; thence south 89° 58' 20" east, a distance of 1377.50 feet to the southeast corner of that certain tract of land conveyed to the United States of America by the City of San Diego by deed dated September 3rd, 1919, and recorded in Book 867 of Deeds, at page 302, Records of said County Recorder, the TRUE POINT OF COMMENCEMENT, said point being also the northeast corner of that certain tract of land conveyed to the United States of America by the City of San Diego by deed dated February 27th, 1926, and recorded in Book 1332 of Deeds, at page 323, et seq., Records of said County Recorder; thence north 0° 01' 40" east along the east line of said tract of land conveyed to the United States of America by deed dated September 3rd, 1919, a distance of 478.23 feet to a point thereon distant 911.96 feet south 0° 01' 40" west from the northeasterly corner of said tract of land conveyed to the United States of America by deed dated September 3rd, 1919; thence south 63° 41' 33" east a distance of 897.87 feet to the point of a tangent curve consaid curve a distance of 259.84 feet to the point of a compound curve having a radius of 180.00 feet; thence south 29° 17' 40" west, tangent to said compound curve a distance of 101.00 feet to a point; thence south 29° 17' 40" west, tangent to said compound curve a distance of 180.00 feet; thence south 40° 20' 40" west, tangent to the last described curve a distance of 96.43 feet to a point; thence south 40° 20' 40" west, tangent to the last described curve a distance of 96.43 feet to a point; thence south 40° 20' 40" west, tangent to the last described curve a distance of 986.9

a point; thence north 65° 53' 02" west, tangent to the last described curve, a distance of 229.38 feet to the point of a tangent curve concaved northeasterly having a radius of 200.00 feet; thence northwesterly along the arc of the last described curve a distance of 111.63 feet to a point; thence north 33° 54' 19" west, tangent to the last described curve a distance of 708.53 feet to the point of a tangent curve concaved northeasterly having a radius of 500.00 feet; thence northwesterly along the arc of the last described curve a distance of 87.34 feet to a point; thence north 23° 53' 50" west tangent to the last described curve a distance of 211.99 feet to the southwesterly corner of that certain tract of land leased to the United States of America by the City of San Diego by lease dated August 24th, 1937, and recorded in Book 10 of Leases, at page 38, Records of the City Clerk of the City of San Diego; thence south 62° 58' 10" east along the southwesterly line of said tract of land leased to the United States of America a distance of 391.00 feet to the southeasterly corner thereof; said corner being also the southwesterly corner of that certain tract of land heretofore mentioned and conveyed to the United States of America by said deed dated February 27th, 1926; thence southeasterly, easterly, northeasterly, and northerly along the boundary line of the last mentioned tract of land deeded to the United States of America to the northeast corner thereof by the following described courses and distances; South 50° 51' 12" east, a distance of 284.80 feet to the point of a tangent curve, concaved northwesterly having a radius of 90.00 feet; thence southeasterly, easterly, and northeasterly along the arc of the last described curve a distance of 191.27 feet to a point; thence north 7° 22' 46" east, tangent to the last described curve a distance of 122.56 feet to a point; thence north 19° 57' 27" east a distance of 190.44 feet to a point; thence north 39° 25' 13" east a distance of 169.23 feet to a point; thence north 0° 01' 40" east a distance of 90.00 feet to the true point of commencement, containing 32.93 acres, more or less.

PROPOSITION.

Shall the use as a public park of portions of the lands owned by the City of San Diego, known as Torrey Pines Park, be discontinued, and upon the discontinuance of the use of said real property as a public park, shall the same be permitted to be used for other public purposes, to-wit: Parcels No. 1 and No. 2, hereinafter described, to be used by the United States of America for agricultural and horticultural experimental purposes, and for public road purposes; Parcels No. 3 and No. 4, hereinafter described, to be used for public road purposes; said lands to be abandoned and discontinued in use as a public park being more particularly described as follows:

PARCEL NO. 1:

474

All that portion of Torrey Pines Park in Pueblo Lot 1326 of the Pueblo Lands of San Diego, according to the map thereof made by James Pascoe, being Miscellaneous Map No. 36, on file in the Office of the County Recorder of San Diego County, California, bounded and described as follows:

Beginning at the northeast corner of Pueblo Lot 1326; thence southerly along the east line of Pueblo Lot 1326 a distance of 331.08 feet to a point; thence south 69° 11' 20" west, 2100.72 feet to a point; thence north 10° 00' 40" west to an intersection with the north line of Pueblo Lot 1326; thence easterly along the north line of Pueblo Lot 1326 to the point of place of beginning.

PARCEL NO. 2:

All that portion of Torrey Pines Park in Pueblo Lot 1330 of the Pueblo Lands of San Diego, according to the map thereof made by James Pascoe, being Miscellaneous Map No. 36, on file in the Office of the County Recorder of San Diego County, California, bounded and described as follows:

Beginning at a point on the north line of Pueblo Lot 1330 distant 50.00 feet east from the northwest corner of Pueblo Lot 1330; thence south 0° 22' 50" west 223.10 feet to a point; thence south 10° 00' 40" east to an intersection with the south line of Pueblo Lot 1330; thence easterly along the south line of Pueblo Lot 1330 to the southeast corner of said Lot; thence northerly along the east line of Pueblo Lot 1330 to the northeast corner of said Lot; thence westerly along the north line of Pueblo Lot 1330 to the point or place of beginning.

PARCEL NO. 3:

All that portion of Torrey Pines Park in Pueblo Lot 1333 of the Pueblo Lands of San Diego, according to the map thereof made by James Pascoe, being Miscellaneous Map No. 36, on file in the Office of the County Recorder of San Diego County, California, bounded and described as follows:

Beginning at a point on the northerly line of said Pueblo Lot 1333, distant 897.33 feet westerly from the northeast corner of said Pueblo Lot 1333, said point being also the point of intersection of the northerly line of said Pueblo Lot 1333 with the easterly boundary line of that portion of said Torrey Pines Park in said Pueblo Lot lying westerly of Pacific Highway (formerly known as Torrey Pines Road); thence south 35° 11' 17" east along the easterly boundary line of said portion of Torrey Pines Park, a distance of 297.78 feet to the true point of beginning; thence south 21° 10' 42" east a distance of 510.81 feet to a point; thence north 79° 58' 43" east a distance of 80.00 feet to a point in said easterly boundary line of said portion of Torrey Pines Park; thence northwesterly along said easterly boundary line of said portion of Torrey Pines Park

to the true point of beginning.

PARCEL NO. 4:

All that portion of Torrey Pines Park in Pueblo Lot 1333 of the Pueblo Lands of San Diego, according to the map thereof made by James Pascoe, being Miscellaneous Map No. 36, on file in the Office of the County Recorder of San Diego County, California, lying between the northeasterly line of Pacific Highway (formerly known as Torrey Pines Road) and the following described line:

known as Torrey Pines Road) and the following described line: Beginning at the northeasterly corner of said Pueblo Lot 1333; thence southerly along the easterly line of said Pueblo Lot 1333 a distance of 273.63 feet to the southeasterly line of Torrey Pines Park; thence southwesterly along the southeasterly line of Torrey Pines Park, said line making an angle of 138° 03' 46" with the easterly line of said Pueblo Lot 1333, a distance of 419.98 feet to the true point of beginning; thence northwesterly in a direct line a distance of 710.45 feet to a point on the northerly line of said Pueblo Lot 1333 distant thereon b82.57 feet westerly from the northeasterly corner of said Pueblo Lot 1333.

AND WHEREAS, all the various election boards designated in said Ordinance No. 1519 (New Series) have made returns of the said special municipal election to the City Clerk and to the Council, all as required by law; and

WHEREAS, said Council did on2 the second day next succeeding the date of said election then and there proceed to canvass the said returns, and said canvass having been postponed from day to day until all absent voter ballots have been received and canvassed, and the result thereof determined; NOW, THEREFORE,

BE IT RESOLVED by the Council of the City of San Diego, as follows:

That the result of said special municipal election is, and it is hereby declared to be, as follows:

. • .

That the whole number of ballots cast in said City at said special municipal election on the proposition of discontinuing in use as a public park a portion of Balboa Park, hereinbefore set out in full, and which appeared on the ballot as follows: "PROPOSITION III. Shall the use as a public park of a portion of the lands owned by the City of San Diego, known as Balboa Park, be discontinued, and upon the discontinuance of the use of said real property as a public park shall the same be conveyed to the United States Government for another public purpose, to-wit: For use by the United States Government in connection with and as a part of the Naval Hospital now being operated and maintained by said United States Government; said lands to be abandoned and discontinued in use as a public park being more particularly described in Ordinance No. 1519 (New Series) of the ordinances of said City?" is Thirty-five thousandsseven hundred sixty-one (35,761), as follows, to-wit: 27,393 votes 8,111 votes For said proposition, Against said proposition, 257 Void ballots. and said proposition has received the vote of two-thirds of all the voters voting thereon at said election. That the whole number of ballots cast in said City at said special municipal election on the proposition of discontinuing in use as a public park of portions of Torrey Pines Park, hereinbefore set out in full, and which appeared on the ballot as follows: "PROPOSITION IV. Shall the use as a public park of portions of the lands owned by the City of San Diego, known as Torrey Pines Park, be discontinued, and upon the discontinuance of the use of said real property as a public park. shall the same be permitted to be used for other public purposes, to-wit: Parcels No. 1 and No. 2 to be used by the United States of America for agricultural and horticultural experimental purposes, and for public road purposes; Parcels No. 3 and No. 4 to be used for public road purposes; said lands to be abandoned and discontinued in use as a public park being more particularly described in Ordinance No. 1519 (New Series) of the Ordinances of said City?" is Thirty-five thousand one hundred eighty-eight (35,188), as follows, to-wit: 26,919 votes Tor For said proposition, 7,912 fotes Against said proposition, 257 Void ballots, and said proposition has received the vote of two-thirds of all the voters voting thereon at said election. Passed and adopted by the said Council of the said City of San Diego, California, this 4th day of April, 1939, by the following vote, to-wit. YEAS-Councilmen: Crandall, Wansley, Housh, Stannard, Siebert and Mayor Benbough NAYS-Councilmen: None ABSENT-Councilman: Fish ATTEST: P.J.BENBOUGH Mayor of the City of San Diego, California J.M.ASHLEY (SEAL) City Clerk of the City of San Diego, California By CLARK M. FOOTE, JR Deputy. I HEREBY CERTIFY that the above and foregoing resolution was passed by the Council of the said City of San Diego, at the time and by the vote, above stated. J.M.ASHLEY (SEAL) City Clerk of the City of San Diego, California By CLARK M. FOOTE, JR Deputy. RESOLUTION NO. 69110 DECLARING THE RESULT OF THE SPECIAL MUNICIPAL ELECTION HELD IN THE CITY OF SAN DIEGO, CALIFORNIA, ON TUESDAY, MARCH 28TH, 1939, UPON THE PROPOSITION TO GRANT AND CON-VEY TO THE UNITED STATES OF AMERICA FOR MILITARY PUR-POSES CERTAIN TIDELANDS IN THE BAY OF SAN DIEGO, AND UPON THE PROPOSITION TO RECEDE AND TRANSFER TO THE STATE OF CALIFORNIA FOR USE BY SAID STATE AS A SITE FOR THE CONSTRUCTION OF A STATE OFFICE BUILDING AND OTHER BUILDINGS, CERTAIN TIDELANDS IN THE BAY OF SAN DIEGO. WHEREAS, a Special Municipal Election was held in the City of San Diego, California, on Tuesday, the 28th day of March, A.D. 1939, in pursuance of the provisions of Ordi-nance No. 1520 (New Series) of the ordinances of the said City, entitled, "An Ordinance calling a Special Municipal Election in The City of San Diego, California, and submitting to the electors of The City a proposition to grant and convey to the United States of Amer-

475

ica for military purposes certain tidelands in the Bay of San Diego, and a proposition to recede and transfer to the State of California for use by said State as a site for the construction of a State office Building and other buildings, certain tidelands in the Bay of San Diego; and consolidating said special municipal election with the special municipal election to be held in The City of San Diego on Tuesday, March 28, 1939, pursuant to the provisions of Ordinance No. 1519 (New Series), adopted January 24th, 1939," passed and adopted January 24th, 1939; and

WHEREAS, at said special municipal election there were submitted to the qualified voters of said City, in pursuance of the provisions of said Ordinance No. 1520 (New Series) the following propositions, to-wit:

PROPOSITION.

Shall The City of San Diego, through its Council, be empowered and authorized to grant and convey to the United States of America the hereinafter described area of tidelands and submerged lands situated within the boundaries of said The City of San Diego, being a portion of the lands conveyed to said City under and pursuant to the terms of that certain Act of the Legislature of the State of California, entitled, "An Act conveying certain tidelands and lands lying under inland navigable waters situate in the Bay of San Diego to the City of San Diego in furtherance of navigation and commerce and the fisheries, and providing for the government, management and control thereof," approved May 1, 1911, and amendments thereto, and which said tidelands are more particularly described as follows:

A strip of Municipal tidelands 430.48 feet in width lying northerly of and adjacent to the northerly line of the U.S.Destroyer Base, more particularly described as follows:

Beginning at Station 300 on the U.S.Bulkhead Line, as said bulkhead line is now established for the Bay of San Diego; thence due east a distance of 85.61 feet to the true point or place of beginning, said point being on the northerly boundary line of the U.S.Destroyer Base; thence north 0° 32' 40" west on a line parallel to and distant 25 feet easterly from the southerly

prolongation of the easterly line of 28th Street, a distance of 430.50 feet to a point; thence due east on a line parallel to and distant 430.48 feet northerly from the existing northerly boundary of the U.S.Destroyer Base a distance of 1108.14 feet to a point on a curve concave to the northeast and having a radius of 1550 feet, the center of which bears north 27° 23' 49" east; thence southeasterly along the arc of said curve an arc distance of 75.55 feet to a point; thence south 65° 23' 45" east a distance of 79.27 feet to the point of beginning of a 1450 foot radius curve concave to the southwest, the center of which bears south 24° 36' 15" west; thence southeasterly along the arc of said curve an arc distance of 371.63 feet to a point; thence south 50° 42' 40" east on a line parallel to and distant 150 feet southwesterly from the center line of the Atchison, Topeka & Santa Fe Railway to an intersection with the Mean High Tide Line of the Bay of San Diego, as said Mean High Tide Line was established by that certain Court Action No. 35473; thence along said Mean High Tide Line south 19° 17' 10" east a distance of 19.20 feet to a point; thence south 68° 33' 30" west a distance of 29.89 feet to a point; thence south 1° 15' 25" east a distance of 41.99 feet to an intersection with the northerly boundary line of the said U.S.Destroyer Base; thence due west along the said northerly bound-ary line of the U.S.Destroyer Base a distance of 1656.78 feet to the true point or place of beginning, containing 632,180 square feet, or 14.51 acres; for military uses of the United States, and for no other purpose or purposes, and particu-

larly to be used by the United States Navy Department in connection with and as a part of the Naval Destroyer Base in the City of San Diego?

PROPOSITION.

Shall The City of San Diego, through its Council, be empowered and authorized to recede and transfer to the State of California the hereinafter described area of tidelands and submerged lands situated within the boundaries of said The City of San Diego, being a portion of the lands conveyed to said City under and pursuant to the terms of that certain Act of the Legislature of the State of California, entitled, "An Act conveying certain tidelands and lands lying under inland navigable waters situate in the Bay of San Diego to the City of San Diego in furtherance of navigation and commerce and the fisheries, and proviging for the government, management and control thereof," approved May 1, 1911, and amendments thereto, and which said tidelands are more particularly described as follows:

All thatbportion of Block 11, Municipal Tidelands, Subdivision Tract No.1,

bounded on the north by the prolongation of the south line of Ash Street; on the east by Pacific Highway; on the south by A Street; and on the west by Belt Street; for the purpose only and exclusively of constructing thereon by the State of California a state office building costing not less than \$1,000,000.00, and other state buildings; the construction of said State Office building to be commenced within one year from the date of such receding, and carried on continuously to completion?

AND WHEREAS, all the various election boards designated in said Ordinance No. 1520 (New Series) have made returns of the said special municipal election to the City Clerk and to the Council, all as required by law; and

WHEREAS, said Council did on the second day next succeeding the date of said election then and there proceed to canvass the said returns, and said canvass having been postponed from day to day until all absent voter ballots have been received and canvassed, and the result thereof determined; NOW, THEREFORE,

BE IT RESOLVED by the Council of the City of San Diego, as follows:

That the result of said special municipal election is, and it is hereby declared to be, as follows:

That the whole number of ballots cast in said City at said special municipal election on the proposition authorizing The City of San Diego to grant and convey to the United States of America certain tidelands and submerged lands situated within the boundaries of said City, hereinbefore set out in full, and which appeared on the ballot as follows:

"PROPOSITION V. Shall The City of San Diego, through its Council, be empowered and authorized to grant and convey to the United States of America a strip of municipal tidelands 430.48 feet in width, and containing 14.51 acres, lying northerly of and adjacent to the northerly line of the UIS.Destroyer Base, for military uses of the United States, and for no other purpose or purposes, and particularly to be used by the United States Navy Department in connection with and as part of the Naval Destroyer Base in The City of San Diego; said tidelands being more particularly described in Ordinance No. 1520 (New Series) of the ordinances of said City?"

is Twenty-five thousand six hundred and six (25,606), as follows, to-wit: 21,927 votes For said proposition, 3,422 votes Against said proposition, Void ballots, 257

and said proposition has received the vote of a majority of the qualified voters voting thereon at said election.

That the whole number of ballots cast in said City at said special municipal election on the proposition authorizing The City of San Diego to recede and transfer to

476

the State of California certain tidelands and submerged lands situated within the boundaries of said City, hereinbefore set out in full, and which appeared on the ballot as follows:

"PROPOSITION VI. Shall The City of San Diego, through its Council, be empowered and authorized to recede and transfer to the State of California the following described tidelands situated in The City of San Diego, to-wit: All that portion of Block 11, Municipal Tidelands, Subdivision Tract No. 1, bounded on the north by the prolongation of the south line of Ash Street, on the east by Pacific Highway, on the south by A Street, and on the west by Belt Street; which said tidelands are to be used by the State of California for the purpose only and exclusively of constructing thereon a state office building costing not less than \$1,000,000.00, and other state buildings; the construction of said state office building to be commenced within one year from the date of such receding, and carried on continuously to completion?" is Thirty-three thousand and seventy-two (33,072), as follows, to-wit:

27,331 votes 5,484 votes For said proposition, Against said proposition,

Void ballots,

257 and said proposition has received the vote of a majority of the qualified voters voting thereon at said election.

Passed and adopted by the said Council of the said City of San Diego, California, this 4th day of April, 1939, by the following vote, to-wit: YEAS-Councilmen: Crandall, Wansley, Housh, Stannard, Siebert and Mayor Benbough NAYS-Councilmen: None ABSENT-Councilman: Fish

ATTEST: P.J.BENBOUGH

Mayor of the City of San Diegok California J.MLASHLEY

(BEAL)

City Clerk of the City of San Diego, California

By CLARK M. FOOTE, JR

Deputy.

I HEREBY CERTIFY that the above and foregoing resolution was passed by the Council of the said City of San Diego, at the time and by the vote, above stated. J.M.ASHIEY

(SEAL)

City Clerk of the City of San Diego, California By CLARK M. FOOTE, JR

Deputy.

R E S O L U T I O N NO. 69111 DECLARING THE RESULT OF THE SPECIAL MUNICIPAL ELECTION HELD IN THE CITY OF SAN DIEGO, CALIFORNIA, ON TUESDAY, MARCH 28, 1939, UPON ORDINANCE NO. 1313 (NEW SERIES), ENTITLED, "AN ORDINANCE CONCERNING FIREWORKS, REGULAT-ING THE SALE, EXPOSURE FOR SALE, DISTRIBUTION, USE OR POSSESSION THEREOF: PROVIDING PENALTIES FOR VIOLATIONS OF THE PROVISIONS OF THIS ORDINANCE; AND REPEALING ORDI-NANCE NO. 4417 OF THE ORDINANCES OF THE CITY OF SAN DIEGO, AND ALL ORDINANCES AMENDATORY THEREOF."

WHEREAS, a Special Municipal Election was held in the City of San Diego, California, on Tuesday, the 28th day of March, A.D. 1939, in pursuance of the provisions of Ordinance No. 1528 (New Series) of the ordinances of the said City, entitled, "An Ordinance calling a Special Municipal Election in the City of San Diego, California, and submitting to the electors of said City Ordinance No. 1313 (New Series), entitled, 'An Ordinance concerning fireworks, regulating the sale, exposure for sale, distribution, use or possession thereof; providing penalties for violations of the provisions of this ordinance; and repealing Ordinance No. 4417 of the Ordinances of the City of San Diego, and all ordinances amendatory thereof'; and consolidating said special municipal election with the special municipal election to be held in The City of San Diego on Tuesday, March 28, 1939, pursuant to the provisions of Ordinance No. 1519 (New Series), adopted January 24, 1939," passed and adopted January 31, 1939; and

WHEREAS, at said special municipal election there was submitted to the voters of said City Ordinance No. 1313 (New Serres) of the ordinances of said City, adopted by the Council on January 18, 1938, and against the passage of which a referendum petition was filed, which said ordinance reads as follows:

> "ORDINANCE NO. 1313 (NEW SERIES) AN ORDINANCE CONCERNING FIREWORKS, REGULATING THE SALE, EXPOSURE FOR SALE, DISTRIBUTION, USE OR POSSESSION THERE-OF; PROVIDING PENALTIES FOR VIOLATIONS OF THE PROVISIONS OF THIS ORDINANCE; AND REPEALING ORDINANCE NO. 4417 OF THE ORDINANCES OF THE CITY OF SAN DIEGO, AND ALL ORDI-NANCES AMENDATORY THEREOF.

BE IT ORDAINED by the Council of the City of San Diego, as follows:

Section 1. The sale, exposure for sale, use, distribution or possession of fireworks or pyrotechnics in the City of San Diego, except as hereinafter provided, is hereby declared by the Council of the City of San Diego to be against the public health, safety and welfare of the people of The City of San Diego.

Section 2. From and after the effective date of this ordinance, it shall be unlawful for any person, firm, partnership or corporation to offer for sale, expose for sale, sell, possess or use or explode any blank cartridge, toy pistol, toy cannon, toy cane or toy gun in which explosives are used; the type of balloon which requires fire underneath to propel the same; firecrackers, torpedoes, sky rockets, Roman candles, bombs, sparklers, or other fireworks of like construction, or any fireworks containing any explosive or inflammable compound, or any tablets or other device commonly used and sold as fireworks, containing nitrates, chlorates, exalates, sulphide of lead, barium, antimony, arsenic, mercury, nitro glycerin, phosphorus, or any compound containing any of the same, or other explosives, or any substance or combination of substances or article prepared for the purpose of producing a visible or an audible effect by combustion, explosion, deflagration, or detonation, other than aviation and railroad signal lighting flares, except as in this ordinance provided.

Section 3. Notwithstanding any of the provisions of this ordinance to the contrary, the City Council may, upon application in writing, upon the posting of a suitable bond, grant a permit for the public display of fireworks by religious, fraternal or civic organizations, fair associations, amusement parks, or other organizations or groups of individuals, approved by the Council, when such display is to be handled by a competent operator to be approved by the Chiefs of the Police and Fire Departments of the City. Such display shall be of such a character and so located, discharged or fired as in the opinion of the chiefs of said departments, after proper inspection, shall not be hazardous to property or endanger any person or persons. After such permits shall have been granted, sales, possession, use and distribution of fireworks for such display shall be lawful for that pur pose only.

Section 4. All such applications for permits shall set forth the date, the hour, place of making such display and place of storing fireworks prior to the firing of such display, and further the name or names of the person, persons, firm, partnership, corporation, association or group of individuals making the display; the name of the person or persons in charge of the igniting, firing, setting off, exploding, or causing to be exploded, such fireworks. The location of the storage place shall be subject to the approval of the Chief of the Fire Department of the City. No permit granted hereunder shall be transferable. Section 5. No permit hereinabove provided for shall be valid unless the applicant therefor shall execute and file with the City Clerk a good and sufficient bond in a sum of not less than 1,000 or more than 10,000 Dollars, conditioned for the payment of all damages which may be caused either to a person or persons or to property, by reason of the display so as aforesaid licensed, and arising from any act of the licensee, his agents, employees or sub-contractors. Such bond shall run to the City of San Diego, and shall be for the use and benefit of any person, persons, or the owner or owners of any property so damaged. Said bond shall further provide that any person or persons so injured or damaged shall be author ized to maintain an action thereon, or his or their heirs, executors, administrators, successors or assigns. Section 6. Any person, firm, partnership or corporation violating any of the provisions of this ordinance shall be subject to the following penalty: For selling, offering or exposing for sale, or having in possession with intent to sell any fireworks, as herein described, the sum of not to exceed one hundred dollars (\$100.00) for each offense, and/or by improsonment in the City Jail for not to exceed a per $\frac{1}{4}$ iod of thirty days, or by both such fine and imprisonment, in the discretion of the court having jurisdiction; for using, discharging or causing to be discharged, ignited, fired or otherwise set in action, or having in possession any fireworks, as the same are in this ordinance defined, a sum not exceeding twenty-five Dollars (\$25.00) for each offense. Section 7. That Ordinance No. 4417 of the ordinances of the City of San Diego, entitled, 'An Ordinance regulating the use of fireworks and other pyrotechnic display, and to limit their sale and storage,' approved April 7, 1911, and all ordinances amendatory thereof, or inconsistent herewith, be, and the same are hereby repealed.

Section 8. This ordinance shall take effect and be in force on the thirty-first day from and after its passage. Passed and adopted by the Council of the City of San Diego, California, this 18th day of January, 1938, by the following vote, to-wit: YEAS-Councilmen: Crandall, Wansley, Housh, Fish, Siebert and Mayor Benbough NAYS-Councilman: Stannard ABSENT-Councilmen: None ATTEST: P.J.BENBOUGH Mayor of the City of San Diego, California ALLEN H. WRIGHT (SEAL) City Clerk of the City of San Diego, California By FRED W. SICK Deputy. I HEREBY CERTIFY that, as to the foregoing ordinance, the provisions of Section 16 of the Charter of the City of San Diego requiring the reading of ordinances on two separate calendar days prior to passage, was, by a vote of not less than five members of the Council, dispensed with; and that said ordinance was by a vote of not less than five members of the Council put on its final passage at its first reading this 18th day of January, 1938. ALLEN H. WRIGHT (SEAL) City Clerk of the City of San Diego, California By FRED W. SICK Deputy." AND WHEREAS, all the various election boards appointed pursuant to the terms and provisions of said Ordinance No. 1528 (New Series) have made returns of the said special municipal election to the City Clerk and to the Council, all as required by law; and WHEREAS, said Council did on the second day next succeeding the date of said election then and there proceed to canvass the said returns, and said canvass having been postponed from day to day until all absent voter ballots have been received and canvassed, and the result thereof determined; NOW, THEREFORE, BE IT RESOLVED by the Council of the City of San Diego, as follows: That the result of said special municipal election is, and it is hereby declared to be, as follows: That the whole number of ballots cast in said City at said special municipal election on the question of adopting the ordinance concerning fireworks is Thirty-four thousand eighty (34,080). That on the question of adopting the ordinance concerning fireworks, hereinbefore set out in full, and which appeared on the ballot as follows: "PROPOSITION VII. Shall the ordinance concerning fireworks, regulating the sale, distribution, use or possession thereof; providing penalties for the violation of said ordinance; and repealing Ordinance No. 4417 of the ordinances of said City, and all ordinances amendatory thereof, be adopted?" the vote was: For the adoption of said ordinance, 18,151 votes Against the adoption of said ordinance, 15,672 votes Void ballots, 257 That the total number of votes given in said City for the adoption of said ordinance is Eighteen Thousand One Hundred Fifty-one (18,151), and the total number of votes given in said City against the adoption of said ordinance is Fifteen thousand six hundred seventy-two (15,672), and said ordinance having received the vote of a majority of all the voters voting thereon at said special municipal election, said ordinance is hereby declared to be effective from and after the date of this resolution. Passed and adopted by the said Council of the said City of San Diego, California, this 4th day of April, 1939, by the following vote, to-wit: YEAS-Councilmen: Crandall, Wansley, Housh, Stannard, Siebert and Mayor Benbough NAYS-Councilmen: None ABSENT-Councilman: Fish ATTEST: P.J.BENBOUGH Mayor of the City of San Diego, California J.M.ASHLEY City Clerk of the City of San Diego, California (SEAL) By CLARK M. FOOTE, JR Deputy. I HEREBY CERTIFY that the above and foregoing resolution was passed by the Council of the said City of San Diego, at the time and by the vote, above stated. J.M.ASHLEY (SEAL) City Clerk of the City of San Diego, California By CLARK M. FOOTE, JR Deputy.

478

R E S O L U T I O N NO. 69112 A RESOLUTION DECLARING THE RESULT OF THE SPECIAL MUNICIPAL ELECTION HELD IN THE CITY OF SAN DIEGO, CALIFORNIA, ON TUESDAY, THE 28TH DAY OF MARCH, 1939, UPON THE PROPOSITION OF WHETHER A BOARD OF FREEHOLD-ERS SHOULD BE ELECTED TO FRAME A NEW CHARTER FOR THE CITY OF SAN DIEGO PROVIDING FOR THE SEPARATION OF SAID CITY FROM THE COUNTY OF SAN DIEGO, AND THE FORMATION OF SAID CITY INTO A CONSOLIDATED CITY AND COUNTY TO BE GOVERNED BY SUCH CHARTER, AND FOR THE ELECTION OF FIFTEEN FREEHOLDERS TO PREPARE SUCH A CHARTER.

WHEREAS, a Special Municipal Election was held in The City of San Diego, California, on Tuesday, the 20th day of March A.D. 1939, in pursuance of the provisions of Ordinance No. 1522 (New Series) of the ordinances of the said Citym entitled, "An Ordinance calling a Special Municipal Election in The City of San Diego, California, and submitting to the voters thereof the proposition of whether a Board of Freeholders shall be elected to frame a new charger for The Citypf San Diego providing for the separation of said City from the County of San Diego, and the formation of said City into a consolidated City and County to be governed by such charter, and for the election of fifteen freeholders to prepare such a charter; and consolidating said special municipal election with the special municipal election to be held in The City of San Diego on Tuesday, March 28, 1939, pursuant to the provisions of Ordinance No. 1519 (New Series), adopted January 24th, 1939," passed and adopted January 24th, 1939; and

WHEREAS, at said special municipal election there were submitted to the qualified voters of said City, in pursuance of the provisions of said Ordinance No. 1522 (New Series) the following propositions, to-wit:

Ι. Shall a Board of Freeholders be elected to frame a new charter for The City of San Diego providing for the separation of said City from the County of San Diego, and the formation of said City into a consolidated City and County, to be governed by such charter, and having the combined powers of a City and County, as provided in Section 8-1/2 of Article XI of the Constitution of the State of California? II. The election of fifteen (15) freeholders to prepare such a charter for submission to the electors of said City. AND WHEREAS, all the various election boards designated in said Ordinance No.1522 (New Series) have made returns of the said special municipal election to the City Clerk and to the Council, all as required by law; and WHEREAS, said Council did on the second day out next succeeding the date of said election then and there proceed to canvass the said returns, and said canvass having been postponed from day to day, until all absent voter ballots have been received and canvassed, and the result thereof determined; NOW, THEREFORE, BE IT RESOLVED by the Council of the City of San Diego, as follows: That the result of said special municipal election is, and it is hereby declared to be, as follows: That the whole number of ballots cast in said City at said special municipal election is Twenty-five thousand six hundred twenty-nine (25,629). That on the proposition of whether a Board of Freeholders should be elected to frame a new charter for the City of San Diego providing for the separation of said City from the County of San Diego, hereinbefore set out in full, and which appeared on the ballot as follows: PROPOSITION VIII. Shall a Board of Freeholders be elected to frame a new charter for the City of San Diego providing for the separation of said City from the County of San Diego, and the formation of said City into a consolidated City and County, to be governed by such charter, and having combined powers of a City and County, as provided in Section 8-1/2 of Article XI of the Constitution of the State of California? the vote was: 5,999 votes; 19,373 votes; For said proposition, Against said proposition, Void ballots, and said proposition has not received the vote of a majority of the qualified voters voting thereon at said election. Passed and adopted by the said Council of the said City of San Diego, California, this 4th day of April, 1939, by the following vote, to-wit: YEAS-Councilmen: Crandall, Wansley, Housh, Stannard, Siebert and Mayor Benbough NAYS-Councilmen: None ABSENT-Councilman: Fish ATTEST: P.J.BENBOUGH Mayor of the City of San Diego, California. J.M.ASHLEY (SEAL) City Clerk of the City of San Diego, California By CLARK M. FOOTE, JR Deputy. I HEREBY CERTIFY that the above and foregoing resolution was passed by the Council of the said City of San Diego, at the time and by the vote, above stated. J.M.ASHLEY (SEAL) City Clerk of the City of San Diego, California By CLARK M. FOOTE, JR Deputy. RESOLUTION NO. 69113 BE IT RESOLVED by the Council of the City of San Diego, as follows: That permission be, and it is hereby granted to Richard T. Robinson, 521 "A" Street, to improve by private contract that portion of Bessemer Street and San Antonio Place petitioned for under Document No. 312821. The work is to be done under City inspection, in accordance with drawing number 5687-L. RESOLUTION NO. 69114 BE IT RESOLVED by the Council of the City of San Diego, as follows:

479

BE IT RESOLVED by the Council of the City of San Diego, as follows: That, providing no work is done until approved plans are submitted, permission is hereby granted to A.E.Young, 3320 Addison Street, to improve by private contract the northerly half of Addison Street from Willow Street westerly a distance of 150 feet.

RESOLUTION NO. 69115

BE IT RESOLVED by the Council of the City of San Diego, as follows: That the petition, contained in Document No. 312778, for paving the Alley in Block 78, Park Villas, is hereby granted.

The City Engineer is hereby authorized and directed to furnish a plat showing the district of lands to be assessed for this proposed improvement.

RESOLUTION NO. 69116

BE IT RESOLVED by the Council of the City of San Diego, as follows:

That a floor show license is hereby granted to Sherman Haynes and Louise Haynes at the Hof Brau Cafe, 402 West C Street; for use in connection with their dine and dance establishment at that location.

 $\mathbf{RESOLUTION} NO. 69117$

BE IT RESOLVED by the Council of the City of San Diego, as follows: That the application for license to conduct public dances on premises where intoxicating liquor is sold at the Hof Brau Cafe, applied for by Sherman Haynes and Louise Haynes, under the provisions of Ordinance No. 581, New Series, is hereby granted; to operate at 402 West C Street.

RESOLUTION NO. 69118

BE IT RESOLVED by the Council of the City of San Diego, as follows: That, providing the present structure is removed and a building suitable in appear ance to the Planning Commission is constructed, permission is hereby granted to Dr. F.D.Ullrich, 7788 Lookout Drive, La Jolla, to erect a garage to the front property line in Zone R-1, with a side yard of twenty-one inches, on Lot 15, La Jolla Hills.

That a variance to the restrictions of Section 8a of Ordinance No. 8924, as amended, of the ordinances of the City of San Diego, California, be and it is hereby granted, in so far as said restrictions relate to the property mentioned above.

RESOLUTION NO. 69119

BE IT RESOLVED by the Council of the City of San Diego, as follows:

That permission be, and it is hereby granted to W.C. and L.S.Crandall, Roseland Drive, La Jolla, to erect and operate a garage addition to a residence in Zone R-1, on Lot 46 and the southeasterly five feet of Lot 48, Assessors Map #33; Pueblo Lot 1285, with a side yard of three feet.

That a variance to the restrictions of Section 8a of Ordinance No. 8924, as amended, of the Ordinances of the City of San Diego, California, be and it is hereby granted, in so far as said restrictions relate to the property mentioned above.

RESOLUTION NO. 69120

BE IT RESOLVED by the Council of the City of San Diego, as follows:

That, conditioned upon the new structure having a tile roof to match the existing tile roof on the main body of the house, permission be, and it is hereby granted to Alice S. Veach, 202 Via Del Norte, to erect and operate a garage and maid's quarters on Lot 1, Block 9, La Jolla Hermosa, in Zone R-1, with a side yard of one foot, with a rear yard of five feet, and with a lot coverage of 40 per cent.

That a variance to the restrictions of Section 8a of Ordinance No. 8924, as amended, of the Ordinances of the City of San Diego, California, be and it is hereby granted, in so far as said restrictions relate to the property mentioned above.

RESOLUTION NO. 69121

BE IT RESOLVED by the Council of the City of San Diego, as follows:

That permission be, and it is hereby granted to W. Arthur Lane and Alice H. Lane, 3547 Union Street, to erect and operate a second residence in Zone R-1, on Lots 1 and 12, and portions of closed streets adjoining, Block 150, Middletown.

That a variance to the restrictions of Ordinance No. 802, New Series, of the Ordinances of the City of San Diego, California, be and it is hereby granted, in so far as said restrictions relate to the property mentioned above.

RESOLUTION NO. 69122

BE IT RESOLVED by the Council of the City of San Diego, as follows: That a revocable zone variance be, and it is hereby granted to Stanley E. Keagy, 2578 Market Street, to conduct the business of retail sale of lubricating oil in Zone R-4, on Lots 45 and 46, Block 23, L.W.Kimball's Addition, at the address mentioned.

That a variance to the restrictions of Ordinance No. 12942, of the Ordinances of the City of San Diego, California, be and it is hereby granted, in so far as said restrictions relate to the property mentioned above.

RESOLUTION NO. 69123

BE IT RESOLVED by the Council of the City of San Diego, as follows:

That a revocable zone variance, with the understanding that there will be no objectionable features such as noise, ordors, or unsightly signs, is hereby granted to Karl A. Henschele, 1365 Rosecrans Street, to operate a nursery in Zone R-4 on Lots 11, 12 and a portion of Lots 1 and 2, Block 46, Roseville.

That a variance to the restrictions of Ordinance No. 32, New Series, of the Ordinances of the City of San Diego, California, be and it is hereby granted, in so far as said restrictions relate to the property mentioned above.

RESOLUTION NO. 69124

BE IT RESOLVED by the Council of the City of San Diego, as follows: That the petition of residents protesting against an alleged zone violation at 3859 - 47th Street, and a petition for re-zoning of property on 47th Street, are hereby referred back to the City Planning Commission for a hearing; in consideration of not operating any machinery, etc., before 8:00 a.m. or after 4:00 p.m.

RESOLUTION NO. 68125

BE IT RESOLVED by the Council of the City of San Diego, as follows:

That the claim of Mrs. Winifred Dean, filed on February 15th, 1939, against the City of San Diego, in the amount of \$50.00; alleged to be due for damages sustained by reason of falling on a curbe near Fifth Avenue and Spruce Street; be and said claim is hereby denied.

RESOLUTION NO. 69126

BE IT RESOLVED by the Council of the City of San Diego, as follows:

That the claim of Grace M. Burdick, filed on March 21st, 1939, against the City of San Diego, in the amount of \$2500.00; claimed to be due on account of damages alleged to have been sustained by her running into the rear of a City truck; be and said claim is hereby denied.

RESOLUTION NO. 69127

BE IT RESOLVED by the Council of the City of San Diego, as follows:

That the interested City departments are hereby authorized to accept a compromise offer of \$70.00 in full settlement of damages done to an ornamental light post at 1969 Abbott Street, Ocean Beach, by L.P.Morrissey; and to execute a release upon the payment of this amount.

RESOLUTION NO. 69128

BE IT RESOLVED by the Council of the City of San Diego, as follows: That the interested City departments are hereby authorized to accept a compromise offer of \$40.00 in full settlement of damages done to an ornamental light stannard on Seventh Avenue near the Bank of America Building, by James Mennifield, of the Paramount Sales Company; and to execute a release upon the payment of this amount.

RESOLUTION NO. 69129

BE IT RESOLVED by the Council of the City of San Diego, as follows: That the claim of R.C.Woods, c/o San Diego Trust & Savings Bank, filed on March 29, 1939, against the City of San Diego, in the amount of \$6.08; alleged to be due on account of property damage occurring when claimant drove his automobile into an open ditch at or near Home Avenue and Federal Boulevard; be and said claim is hereby denied.

RESOLUTION NO. 69130

BE IT RESOLVED by the Council of the City of San Diego, as follows: That the San Diego Consolidated Gas and Electric Company is hereby authorized and directed to install a 400 c.p. overhead street lighttat the intersection of 29th and Nutmeg Streets.

RESODUTION NO. 69131

BE IT RESOLVED by the Council of the City of San Diego, as follows: That the San Diego Consolidated Gas and Electric Company is hereby authorized and directed to install 400 c.p. overhead street lights at the following locations: Reed Avenue at Gresham Street; 37th Street at Beta Street; Emerson Street at Scott Street.

RESOLUTION NO. 69132

BE IT RESOLVED by the Council of the City of San Diego, as follows: That the bid of the Capitol Electric Company to furnish The City of San Diego with light fixtures for Police Headquarters, City Jail and Court Rooms, Market Street Jail Site, for the sum of \$5280.00 Be, and the same is hereby accepted; and the contract for furnishing same is hereby awarded to said Capitol Electric Company.

BE IT FURTHER RESOLVED that the City Manager of the City of San Diego is hereby authorized and instructed to enter into and execute on behalf of the City of San Diego, a contract with said Capitol Electric Company for furnishing of said light fixtures, pursuant to the plans and specifications therefor on file in the office of the City Clerk. APPROVED AS TO FORM: H.B.DANIEL

APPROVED APR 3 1939 R.W.FLACK; City Manager.

CERTIFICATE OF CITY AUDITOR AND COMPTROLLER. I HEREBY CERTIFY that the indebtedness and obligation to be incurred by the contract or agreement authorized by the hereto attached resolution, can be incurred without the violation of any of the provisions of the Charter of the City of San Diego; and I do hereby further certify, in conformity with the requirements of Section 80 of the Charter of the City of San Diego, that sufficient moneys to meet the obligations of said contract are actually in the Treasury, or are anticipated to come into the Treasury, to the credit of the appropriation from which the same are to be drawn, and that the said moneys now actually in the Treasury, together with the moneys anticipated to come into the Treasury, to the credit of said appropriation, are otherwise unencumbered.

Dated April 4, 1939.

G.F.WATERBURY

481

Auditor and Comptroller of the City of San Diego, California. To be paid out of Series EB 551-1. Limited to \$5,280.00.

RESOLUTION NO. 69133

BE IT RESOLVED by the Council of the City of San Diego, as follows:

That the bid of the Standard Iron Works to furnish the City of San Diego with one centrifugal pump or pumps and motor for Point Loma Pumping Station, for the sum of \$1691.69 be, and the same is hereby accepted; and the contract for furnishing same is hereby awarded to said Standard Iron Works.

BE IT FURTHER RESOLVED That the City Manager of the City of San Diego, is hereby authorized and instructed to enter into and execute on behalf of the City of San Diego, a contract with said Standard Iron Works, for furnishing of said pump or pumps and motor, pursuant to the plans and specifications therefor on file in the office of the City Clerk. APPROVED AS TO FORM: H.B.DANIEL

CERTIFICATE OF CITY AUDITOR AND COMPTROLLER. I HEREBY CERTIFY that the indebtedness and obligation to be incurred by the contract or agreement authorized by the hereto attached resolution, can be incurred without the violation of any of the provisions of the Charter of the City of San Diego; and I do hereby further certify, in conformity with the requirements of Section 80 of the Charter of the City of San Diego, that sufficient moneys to meet the obligations of said contract are actually in the Treasury, or are anticipated to come into the Treasury, to the credit of the appropriation from which the same are to be drawn, and that the said moneys now actually in the Treasury, together with the moneys anticipated to come into the Treasury, to the credit of said appropriation, are otherwise unencumbered.

Dated April 4, 1939.

G.F. WATERBURY

Auditor and Comptroller of the City of San Diego, California. To be paid out of Series FA-B 541-2. Limited to \$1,691.69.

RESOLUTION NO. 69134

WHEREAS, the Council of the City of San Diego and the Board of Supervisors of the County of San Diego have heretofore authorized the incurring of certain expenditures from the joint Completion Construction Fund for the San Diego City and County Administration Building; and

WHEREAS, it is desirable and necessary that a person be designated and authorized to draw and approve requisitions upon said joint fund for said authorized expenditures; NOW THEREFORE,

BE IT RESOLVED by the Council of the City of San Diego, as follows:

That the Building Committee of the San Diego City and County Administration Building be, and it is hereby authorized and empowered to designate one of the members of said Committee to draw and approve requisitions against said joint Completion Construction Fund for authorized expenditures from the same.

BE IT FURTHER RESOLVED that this resolution shall be null and void and of no force and effect unless and until the Board of Supervisors of the County of San Diego shall have passed and adopted a resolution identical in substance and effect. Approved as to form by: H.B.DANIEL

Passed and adopted by the said Council of the said City of San Diego, California, this 4th day of April, 1939, by the following vote, to-wit: YEAS-Councilmen: Crandall, Wansley, Housh, Stannard, Siebert and Mayor Benbough NAYS-Councilmen: None ABEENT-Councilman: Fish

ATTEST: P.J.BENBOUGH Mayor of the City of San Diego, California. 482

(SEAL)

J.M.ASHLEY

City Clerk of the City of San Diego, California By CLARK M. FOOTE, JR

Deputy. I HEREBY CERTIFY that the above and foregoing resulution was passed by the Council of the said City of San Diego, at the time and by the vote, above stated. J.M.ASHLEY (SEAL)

City Clerk of the City of San Diego, California By CLARK M. FOOTE, JR

Deputy.

RESOLUTION OF AWARD NO. 69135

NORTH AND SOUTH ALLEY IN BLOCK 113, UNIVERSITY HEIGHTS.

RESOLVED, that the Council of the City of San Diego, California, having in open session on the 28th day of March, 1939, opened, examined and publicly declared all sealed proposals or bids for the following work to be done and improvement to be made in said City to-wit:

All the street work and improvement described in Resolution of Intention No. 68802, adopted by the Council on January 31, 1939, and on file in the office of the City Clerk of said City for the grading, paving and otherwise improving of the NORTH AND SOUTH ALLEY IN BLOCK 113, UNIVERSITY HEIGHTS, in the City of San Diego, California, within the limits and as particularly described in said Resolution of Intention.

For a particular description of the work reference is hereby made to said Resolution of Intention.

The costs and expenses of said work and improvement are to be assessed upon the district which is more particularly described in said Resolution of Intention.

The said Council determined that serial bonds extending over a period ending nine years from the second day of January next succeeding the fifteenth day of the next October following their date, bearing interest at the rate of six per cent. per annum, shall be issued to represent assessments of twenty-five dollars or more for the expenses of said work and improvement, as provided by the Improvement Act of 1911, and amendments thereto.

For further particulars, reference is hereby made to said Resolution of Intention Said Council hereby rejects all of said proposals or bids, except the next herein mentioned, and hereby awards the contract for said work or improvement to the lowest, regular responsible bidder, to-wit: To DALEY CORPORATION at the prices named in its bid, for said work, on file in the office of the Clerk of said City of San Diego, to-wit:

\$ 0.40 Excavation, per cubic yard, \$ 0.015 Preparation of subgrade, per square foot, \$ 0.158

Pavement, per square foot, 4" sewer laterals, installed, EACH

\$23.00 The City Clerk of said City is hereby directed to cause a notice of this award to be published twice in the San Diego Sun, a daily newspaper published and circulated in said City, and hereby designated for that purpose by said Council.

Passed and adopted by the said Council of the said City of San Diego, California, this 4th day of April, 1939, by the following vote, to-wit:

YEAS-Councilmen: Crandall, Wansley, Housh, Stannard, Siebert and Mayor Benbough NAYS-Councilmen: None ABSENT-Councilman: Fish

ATTEST: P.J.BENBOUGH

Mayor of the City of San Diego, California. J.M.ASHLEY

(SEAL)

City Clerk of the City of San Diego, California By CLARK M. FOOTE, JR

Deputy.

I HEREBY CERTIFY that the above and foregoing resolution was passed by the Council of the said City of San Diego, at the time and by the vote, above stated. J.M.ASHLEY

(SEAL)

City Clerk of the City of San Diego, California By CLARK M. FOOTE, JR

Deputy.

RESOLUTION OF AWARD NO. 69136 ALLEY IN BLOCK 146, UNIVERSITY HEIGHTS.

RESOLVED, that the Council of the City of San Diego, California, having in open session on the 28th day of March, 1939, opened, examined and publicly declared all sealed proposals or bids for the following work to be done and improvement to be made in said City, to-wit:

All the street work described in Resolution of Intention No. 68800, adopted by the Council on January 31, 1939, and on file in the office of the City Clerk of said City for the grading and paving of the ALLEY IN BLOCK 146, UNIVERSITY HEIGHTS, in the City of

San Diego, California, within the limits and as particularly described in said Resolution of Intention.

For a particular description of the work reference is hereby made to said Resolution of Intention.

The costs and expenses of said work and improvement are to be assessed upon the district which is more particularly described in said Resolution of Intention.

The said Council determined that serial bonds extending over a period ending nine years from the second day of January next succeeding the fifteenth day of the next October following their date, bearing interest at the rate of six per cent. per annum, shall be issued to represent assessments of twenty-five dollars or more for the expenses of said work and improvement, as provided by the Improvement Act of 1911, and amendments thereto. For further particulars, reference is hereby made to said Resolution of Intention Saod Council hereby rejects all of said proposals or bids, except the next herein mentioned, and hereby awards the contract for said work or improvement to the lowest, regu-lar responsible bidder, to-wit, To R.E.HAZARD & SONS at the prices named in its bid, for said work, on file in the office of the Clerk of said City of San Diego, to-wit: Excavation, per cubic yard, Preparation of subgrade, per square foot, Pavement, per square foot, \$ 0.16

The City Clerk of said City is hereby directed to cause a notice of this award to be published twice in the San Diego Sun, a daily newspaper published and circulated in said City, and hereby designated for that purpose by said Council.

Passed and adopted by the said Council of the said City of San Diego, California, this 4th day of April, 1939, by the following vote, to-wit:

YEAS-Councilmen: Crandall, Wansley, Housh, Stannard, Siebert and Mayor Benbough NAYS-Councilmen: None

ABSENT-Councilman: Fish

ATTEST: P.J.BENBOUGH

Mayor of the City of San Diego, California.

J.M.ASHLEY (SEAL) City Clerk of the City of San Diego, California By CLARK M. FOOTE, JR Deputy. I HEREBY CERTIFY that the above and foregoing resolution was passed by the Council of the said City of San Diego, at the time and by the vote, above stated. J.M.ASHLEY City Clerk of the City of San Diego, California (SEAL) By CLARK M. FOOTE, JR Deputy. RESOLUTION ORDERING IMPROVEMENT NO. 69137 KENSINGTON MANOR LIGHTING DISTRICT NO. 1. RESOLVED by the Council of the City of San Diego, California, that the public interest and convenience of said City require that the following improvement be made within said City, and therefore the said Council hereby orders the said following improvement to be made, to-wit: The furnishing of electric current for the lighting of the ornamental street lights located on: KENSINGTON DRIVE, between Jefferson Avenue and Hilldale Road; CANTERBURY DRIVE, for its entire length: SUSSEX DRIVE, for its entire length; WESTMINSTER TERRACE, for its entire length; NORFOLK TERRACE, between Kensington Drive and the easterly line of Kensington Manor Unit No. 1; ROCHESTER ROAD, for its entire length; LYMER DRIVE, for its entire length; MARLBOROUGH DRIVE, between Jefferson Avenue and Palisades Road; EDGEWARE ROAD, between the westerly prolongation of the southerly line of Lot 10, Block 13, Kensington Park, and Canterbury Drive, and between Middlesex Drive and Bedford Drive; HEMPSTEAD CIRCLE, for its entire length; HILLDALE ROAD, for its entire length; MIDDLESEX DRIVE, for its entire length; BEDFORD DRIVE, for its entire length; HASTINGS ROAD, for its entire length; BRISTOL ROAD, for its entire length; ROXBURY ROAD, for its entire length; BRAEBURN ROAD, for its entire length; PALISADES ROAD, for its entire length; and RIDGEWAY, for its entire length; Such furnishing of electric current shall be for a period of one year, from and including May 1, 1939, to-wit, to and including April 30, 1940. All of said work shall be done strictly in accordance with the plans and specifications contained in the report of the City Engineer of said City, being document entitled, "Engineer's Report and Assessment for Kensington Manor Lighting District No. 1", filed February 9, 1939, in the office of the City Clerk of said City. AND BE IT FURTHER RESOLVED that said Council declares, and said Council does hereby declare, that on the 21st day of March, 1939, said Council did by Resolution No. 69044 confirm the proposed assessment of the total amount of the costs and expenses of said proposed improvement, heretofore made and filed with the Clerk of said Council by the City Engineer of said City, and which said proposed assessment is contained in document entitled, "Engineer's Report and Assessment for Kensington Manor Lighting District No. 1," on file in the office of said City Clerk; and adopted as a whole the report of said City Engineer. as contained in said document. AND BE IT FURTHER RESOLVED that the said assessment is hereby levied upon the respective subdivisions of land in the assessment district, more particularly described in said assessment and report, and the diagram attached thereto, and made a part thereof. That the Clerk of said City of San Diego is hereby directed to transmit to the Treasurer of the said City of San Diego, the diagram and assessment contained in said report of said City Engineer. Passed and adopted by the said Council of the said City of San Diego, California, this 4th day of April, 1939, by the following vote, to-wit: YEAS-Councilmen: Crandall, Wansley, Housh, Stannard, Siebert and Mayor Benbough NAYS-Councilmen: None ABSENT-Councilman: Fish ATTEST: P.J.BENBOUGH Mayor of the City of San Diego, California. ByM.ASHLEY

City Clerk of the City of San Diego, California

483

(SEAL)

By CLARK M. FOOTE, JR Deputy. I HEREBY CERTIFY that the above and foregoing resolution was passed by the Council of the said City of San Diego, at the time and by the vote above stated. J.M.ASHLEY (SEAL) City Clerk of the City of San Diego, California By CLARK M. FOOTE, JR Deputy. :

RESOLUTION ORDERING WORK NO. 69138 HAINES STREET

RESOLVED, by the Council of the City of San Diego, California, that the public interest and convenience of said City require the work hereinafter described to be done, and the time prescribed during which objections to said work and improvement might be made having expired, and no objection thereto having been made, and said Council hereby finding that no assessment is necessary therefor:

NOW, THEREFORE, the said Council hereby orders the following work to be done in

said City, to-wit: The closing of HAINES.STREET, in the City of San Diego, California, between the southerly line of Diamond Street and the northerly line of Emerald Street.

And the said portion of said street is hereby closed.

Passed and adopted by the said Council of the said City of San Diego, California, this 4th day of April, 1939, by the following vote, to-wit: YEAS-Councilmen: Crandall, Wansley, Housh, Stannard, Siebert and Mayor Benbough NAYS-Councilmen: None ABSENT-Councilman: Fish

ATTEST: P.J.BENBOUGH

Mayor of the City of San Diego, California.

484

(SEAL)

J.M.ASHLEY

City Clerk of the City of San Diego, California. By CLARK M. FOOTE, JR

Deputy. I HEREBY CERTIFY that the above and foregoing resolution was passed by the Council of the said City of San Diego, at the time and by the vote, above stated. J.M.ASHLEY (SEAL) City Clerk of the City of San Diego, California

City Clerk of the City of San Diego, California By CLARK M. FOOTE, JR

Deputy.

R E S O L U T I O N NO. 69139 APPOINTING TIME AND PLACE FOR HEARING PROTESTS, AND DIRECTING CLERK TO GIVE NOTICE OF SAID HEARING. LOMA PORTAL LIGHTING DISTRICT NO. 1.

WHEREAS, the City Engineer of the City of San Diego, California, having made and filed on the 31st day of March, 1939, with the Clerk of the Council of said City of San Diego, a report, in writing, as required by Resolution of Intention No. 69066, adopted by said Council on the 21st day of March, 1939, and on file in the office of the City Clerk of said City, and said Clerk having presented the said report to said Council for considera tion, and said report appearing in all particulars to be in the form and substance required by law, NOW, THEREFORE,

BE IT RESOLVED by the Council of the City of San Diego, as follows:

That Tuesday, the 2nd day of May, 1939, at 10:00 o'clock in the fore noon of said day, and the Council Chamber on the third floor of the City Hall, in said City of San Diego, be, and the same hereby are, appointed as the time and place for hearing protests in relation to the following proposed improvement, to-wit:

The furnishing of electric current for the lighting of the ornamental street lights located on the following streets, in the City of San Diego, California, to-wit:

At the intersection of LOCUST STREET with Curtis Street, Dumas Street, Elliott Street, Freeman Street, Goldsmith Street, Homer Street, Ibsen Street, James Street and Kingsley Street.

At the intersection of Evergreen Street with Curtis Street, Dumas Street, Elliott Street, Freeman Street, Goldsmith Street, Homer Street, Ibsen Street, James Street and Kingsley Street.

At the intersection of WILLOW STREET with Curtis Street, Dumas Street, Elliott Street and Freeman Street.

At the intersection of PLUM STREET with Curtis Street.

At the intersection of CLOVE STREET with Curtis Street, Dumas Street and Elliott Street.

On DUMAS STREET, between Clove Street and Willow Street.

On ELLIOTT STREET, between Willow Street and the northwesterly line of Plumosa

Park.

On FREEMAN STREET, between Chatsworth Boulevard and Willow Street.

On GOLDSMITH STREET, between Chatsworth Boulevard and Evergreen Street.

On CHATSWORTH BOULEVARD, between the southwesterly line of Curtis Street produced northwesterly and its termination in Lytton Street.

On LYTTON STREET, between its termination in Chatsworth Boulevard and Rosecrans Street (excepting the northeasterly side of said Lytton Street betweenrEvergreeneStreet and Rosecrans Street).

On the northwesterly side of ROSECRANS STREET, between the northeasterly line of Curtis Street produced southeasterly and Lytton Street.

On POINSETTIA DRIVE, between Elliott Street and Amaryllis Drive.

On JONQUIL DRIVE, between Elliott Street and Lotus Drive.

On NARCISSUS DRIVE, between Elliott Street and Lotus Drive.

On HYACINTH DRIVE, between the northerly line of Wing Street produced westerly and the northeasterly line of Plumosa Park.

On AZALEA DRIVE, between Hyacinth Drive and the northeasterly line of Plumosa Park.

On WISTERIA DRIVE, between Azalea Drive and the northeasterly line of Plumosa Park.

On LOTUS DRIVE, between Poinsettia Drive and Hyacinth Drive.

On PLUMOSA DRIVE, between Hyacinth Drive and Chatsworth Boulevard; and

On AMARYLLIS DRIVE, between Poinsettia Drive and Lotus, Drive.

Such furnishing of electric current shall be for a period of one year from and including June 28, 1939, to-wit, to and including June 27, 1940.

And said Clerk of said Council is hereby directed to cause to be conspicuously posted along all streets and parts of streets and other public places and rights of way owned or held by said City where any work or improvement described in said Resolution of Intention is to be done or made, notices of the passage of said Resolution of Intention and of the filing of said report, in the manner and in the form required by law, and shall also cause a notice similar in substance to be published by two consecutive insertions in The San Diego Sun, a daily newspaper published and circulated in the City of San Diego. said newspaper being hereby designated by said Council for that purpose. And said Clerk is hereby further directed to post and publish the said notice, as above provided, at least ten days before the date set for the hearing of said protests. Passed and adopted by the said Council of the said City of San Diego, California, this 4th day of April, 1939, by the following vote, to-wit: YEAS-Councilmen: Crandall, Wansley, Housh, Stannard, Siebert and Mayor Benbough NAYS-Councilmen: None ABSENT-Councilman: Fish ATTEST: P.J.BENBOUGH Mayor of the City of San Diego, California J.M.ASHLEY (SEAL) City Clerk of the City of San Diego, California By CLARK M. FOOTE, JR Deputy I HEREBY CERTIFY that the above and foregoing resolution was passed by the Council of the said City of San Diego, at the time and by the vote, above stated. J.M.ASHLEY City Clerk of the City of San Diego, California (SEAL) By CLARK M. FOOTE, JR Deputy.

R E S O L U T I O N NO. 69140

APPOINTING TIME AND PLACE FOR HEARING PROTESTS, AND DIRECTING CLERK TO GIVE NOTICE OF SAID HEARING.

MISSION BEACH LIGHTING DISTRICT NO. 1.

WHEREAS, the City Engineer of the City of San Diego, California, having made and filed on the 24th day of March, 1939, with the Clerk of the Council of said City of San Diego, a report, in writing, as required by Resolution of Intention No. 68958, adopted by said Council on the 28th day of February, 1939, and on file in the office of the City Clerk of said City, and said Clerk having presented the said report to said Council for consideration, and said report appearing in all particulars to be in the form and substance required by law, NOW, THEREFORE,

BE IT RESOLVED by the Council of the City of San Diego, as follows:

That Tuesday, the 2nd day of May, 1939, at 10:00 o'clock in the fore noon of said day, and the Council Chamber on the third floor of the City Hall, in said City of San Diego, be, and the same hereby are, appointed as the time and place for hearing protests in relation to the following proposed improvement, to-wit:

The furnishing of electric current for the lighting of the street lamps on bracket arms attached to the poles between the street railway tracks on Mission Boulevard, between the southerly line of Ventura Place and the southerly line of Pacific Beach Drive, in the City of San Diego, California; together with the maintenance of said bracket arms, wires and lamps on said Mission Boulevard, within the limits above mentioned. Such furnishing of electric current and such maintenance of appliances shall be for a period of one year from and including May 15, 1939, to-wit, to and including May 14, 1940. And said Clerk of said Council is hereby directed to cause to be conspicuously

And said Clerk of said Council is hereby directed to cause to be conspicuously posted along all streets and parts of streets and other public places and rights of way owned or held by said City where any work or improvement described in said Resolution of Intention is to be done or made, notices of the passage of said Resolution of Intention and of the filing of said report, in the manner and in the form required by law, and shall also cause a notice similar in substance to be published by two consecutive insertions in The San Diego Sun, a daily newspaper published and circulated in the City of San Diego, said newspaper being hereby designated by said Council for that purpose.

And said Clerk is hereby further directed to post and publish the said notice, as above provided, at least ten days before the date set for the hearing of said protests.

Passed and adopted by the said Council of the said City of San Diego, California, this 4th day of April, 1939, by the following vote, to-wit: YEAS-Councilmen: Crandall, Wansley, Housh, Stannard, Siebert and Mayor Benbough NAYS-Councilmen: None ABSENT-Councilman: Fish

ATTEST: P.J.BENBOUGH

Mayor of the City of San Diego, California

J.M.ASHLEY

City Clerk of the City of San Diego, California By CLARK M. FOOTE, JR

(SEAL)

(SEAL)

Deputy. I HEREBY CERTIFY that the above and foregoing resolution was passed by the Council of the said City of San Diego, at the time and by the vote, above stated.

J.M.ASHLEY

City Clerk of the City of San Diego, California By CLARK M. FOOTE, JR

Deputy.

RESOLUTION NO. 69141

RELATING TO PROPOSED ASSESSMENT FOR IMPROVEMENTS IN ALLEY IN BLOCK 6, FRARY HEIGHTS; AND PORTION OF THORN STREET.

BE IT RESOLVED, by the Council of the City of San Diego, California, that it contemplates the passage of a resolution of intention to make certain improvements for which an assessment will be levied, and that it is hereby determined as follows:

1. That the proposed improvement consists of the grading, paving and otherwise improving of the ALLEY IN BLOCK 6, FRARY HEIGHTS, between the north line of Redwood Street and the south line of Thorn Street; and THORN STREET, between the northerly prolongation of the east and west lines of the Alley in Block 6, Frary Heights.

2. That the boundary of the proposed district of lands to be assessed to pay the costs and expenses of said contemplated improvement is shown upon that certain plat on file in the office of the City Clerk of said City under Document No. 312789. Reference is hereby made to said plat for a particular description of such district.

3. That said proposed improvement and said proposed assessment is to be done and made under the provisions of that certain act of the legislature of California commonly known and designated as the "Improvement Act of 1911" (Statutes of 1911, p. 730), and amendments thereto.

) Must sotar an aidening the smallining manant of the Oity Thadroom the mean

4. That, after considering the preliminary report of the City Engineer thereon and having determined the above matters, the initial view of this Council is that the said contemplated improvement is one in which the probable assessments will not exceed the limitations set up by the "Special Assessment, Investigation, Limitation and Majority Protest Act of 1931."

BE IT FURTHER RESOLVED, that the City Clerk of said City of San Diego be, and he is hereby authorized and directed to mail, prepaid, post cards, each with an addressed reply post card attached thereto, with the return postage thereon guaranteed, giving notice of said contemplated action, by addressing and mailing said cards to each person to whom land in the proposed assessment district is assessed on the last equalized County Assessment Rolly at his address as shown upon such roll, and to any person, whether owner in fee or having a lien upon, or legal or equitable interest in any land within said proposed district, who has filed his name and address and the designation of the land in which he is interested with the said City Clerk. Said return post card as sent out shall be addressed to the City Clerk of San Diego; said Clerk shall file his affidavit of mailing such notices and must include therein a list of the names and addressed to whom such notices were sent, all in manner and form as provided by law.

Passed and adopted by the said Council of the said City of San Diego, California, this 4th day of April, 1939, by the following vote, to-wit: YEAS-Councilmen: Crandall, Wansley, Housh, Stannard, Siebert and Mayor Benbough NAYS-Councilmen: None ABSENT-Councilman: Fish

ATTEST: P.J.BENBOUGH Mayor of the City of San Diego, California J.M.ASHLEY City Clerk of the City of San Diego, California By CLARK M. FOOTE, JR Deputy.

(SEAL)

I HEREBY CERTIFY that the above and foregoing resolution was passed by the Council of the said City of San Diego, at the time and by the vote, above stated.

(SEAL)

J.M.ASHLEY

City Clerk of the City of San Diego, California By CLARK M. FOOTE, JR

Deputy.

• • •

RESOLUTION NO. 69142

BE IT RESOLVED by the Council of the City of San Diego, as follows: That the City Engineer is hereby directed to furnish the Council with a diagram of the property affected and benefited by the work and improvement on The Alley in Block 148, University Heights, as particularly described in Resolution of Intention No. 68519 and to be assessed to pay the expenses thereof.

RESOLUTION NO. 69143

BE IT RESOLVED by the Council of the City of San Diego, as follows:

That the deed of Hugh McArthur and Ruth McArthur, executed in favor of the City of San Diego, bearing date December 7, 1938, conveying to said City an easement and right of way for street purposes through, along and across portions of the north half of the West half of the southeast quarter of Lot 25, of a portion of the Ex Mission Lands of San Diego, commonly known as Horton's Purchase, according to the Map thereof No. 283, filed in the Office of the County Recorder of San Diego County, California, be, and the same is hereby accepted on the conditions therein expressed; and the lands therein conveyed are hereby set aside and dedicated to the public use as and for public streets; and the land therein described as PARCEL 1 is hereby named C STREET; and the land therein described as PARCEL 2 is hereby named 42ND STREET;

And the City Clerk of said City is hereby authorized and directed to file the said deed of record in the office of the County Recorder of San Diego County, California, together with a certified copy of this resolution.

RESOLUTION NO. 69144

BE IT RESOLVED by the Council of the City of San Diego, as follows:

That the deed of D.A.Donofrio and Clara J. Donofrio, executed in favor of the City of San Diego, bearing date January 17, 1939, conveying to said City an easement and right of way for street purposes through, along and across a portion of the southwest quarter of the southeast quarter of Lot 25, of a portion of the Ex-Mission Lands of San Diego, commonly known as Horton's Purchase, according to the Map thereof No. 283, filed in the office of the County Recorder of San Diego County, California, be, and the same is hereby accepted on the conditions therein expressed; and the land therein conveyed is hereby set aside and dedicated to the public use as and for a public street, and the same is hereby named 42ND STREET;

And the City Clerk of said City is hereby authorized and directed to file the said deed of record in the office of the County Recorder of San Diego County, California, together with a certified copy of this resolution.

RESOLUTION NO. 69145

BE IT RESOLVED by the Council of the City of San Diego, as follows: That the deed of D.A.Donofrio and Clara J. Donofrio, executed in favor of the City of San Diego, bearing date September 19, 1938, conveying to said City an easement and right of way for street purposes through, along and across the south 30 feet of the southwest quarter of the southeast quarter of Lot 25 of a portion of the Ex-Mission Lands, commonly known as Horton's Eurchase, according to map thereof No. 283 filed in the office of the County Recorder of San Diego County, March 9, 1878, be, and the same is hereby accepted on the conditions therein expressed; and the land therein conveyed is hereby set aside and dedicated to the public use as and for a public street, and the same is hereby named HILLTOP DRIVE;

And the City Clerk of said City is hereby authorized and directed to file the said deed of record in the office of the County Recorder of San Diego County, California, together with a certified copy of this resolution.

RESOLUTION NO. 69146

BE IT RESOLVED by the Council of the City of San Diego, as follows: That any liability under the bond of David Vincent executed by the said David Vincent and the Hartford Accident & Indemnity Company to The City of San Diego, dated March 17, 1938, for any acts of said David Vincent in the performance of his duty as Supervising Record Clerk, Water Development Department, on and after April 3, 1939, be considered as not covered by the terms of said bond; and that from and after said date of April 3, 1939, said Hartford Accident & Indemnity Company as surety, be released from future liability for any act committed by the said David Vincent subsequent to said date. Approved as to form by: J.H.McKINNEY

486

RESOLUTION NO. 69147

BE IT RESOLVED by the Council of the City of San Diego, as follows: That any liability under the bond of Thomas H. Tulloch executed by the said Thomas H. Tulloch and the Glens Falls Indemnity Company to The City of San Diego, dated March 31, 1938, for any acts of said Thomas H. Tulloch in the performance of his duty as Record Clerk, also Acting as Relief Permit Clerk, on and after April 3, 1939, be considered as not covered by the terms of said bond; and that from and after said date of April 3,1939; said Glens Falls Indemnity Company as surety, be released from future liability for any act committed by the said Thomas H. Tulloch subsequent to said date. Approved as to form by: J.H.McKINNEY

RESOLUTION NO. 69148

BE IT RESOLVED by the Council of the City of San Diego, as follows:

That any liability under the bond of Lloyd W. Ham executed by the said Lloyd W. Ham and the National Surety Corporation to the City of San Diego, dated July 29, 1938, for any acts of said Lloyd W. Ham in the performance of his duty as Permit Clerk, Water Department, on and after April 1, 1939, be considered as not covered by the terms of said bond; and that from and after said date of April 1, 1939, said National Surety Corporation as surety, be released from future liability for any act committed by the said Lloyd W. Ham subsequent to said date.

Approved as to form by: J.H.McKINNEY

RESOLUTION NO. 69149

BE IT RESOLVED by the Council of the City of San Diego, as follows:

That the Diagram of the property affected or benefited by the work of improvement to be done on The Alley in Block 148, University Heights, in said City of San Diego, as described in Resolution of Intention No. 68519, and to be assessed to pay the expenses thereof, which said diagram has been made by the City Engineer of the City of San Diego, California, pursuant to directions from this Council, and which said diagram is dated April 4th, 1939, be, and the same is hereby approved.

And the Clerk of said City is directed at the same time of this approval, to certify the fact and date thereof, and to immediately deliver said diagram so certified to the City Engineer of said City.

RESOLUTION NO. 69150

BE IT RESOLVED by the Council of the City of San Diego, as follows: That the attendance of the City Attorney before the Engineers of the Railroad Commission in San Francisco on March 24, 1939, concerning further reduction of gas and electric rates, is hereby adpproved; and

BE IT FURTHER RESOLVED that the expenses incurred by the City Attorney in the attendance at said hearing in the sum of Forty-seven and 60/100 Dollars (\$47.60) is hereby ratified and approved, and that a warrant be drawn by the City Auditor in favor of the City Attorney to reimbuse him for the amount above set forth. Approved as to form by: H.B.DANIEL

Passed and adopted by the said Council of the said City of San Diego, California, this 4th day of April, 1939, by the following vote, to-wit: YEAS-Councilmen: Crandall, Wansley, Housh, Stannard, Siebert and Mayor Benbough NAYS-Councilmen: None ABSENT-Councilman: Fish

ATTEST: P.J.BENBOUGH

Mayor of the City of San Diego, California

J.M.ASHLEY

(SEAL)

City Clerk of the City of San Diego, California By CLARK M. FOOTE, JR

Deputy.

I HEREBY CERTIFY that the above and foregoing resolution was passed by the Council of the saidCity of San Diego, at the time and by the vote, above stated.

J.M.ASHLEY

(SEAL)

City Clerk of the City of San Diego, California By CLARK M. FOOTE, JR

Deputy.

487

RESOLUTION NO. 69151

WHEREAS, by Ordinance No. 1525 (New Series) of the ordinances of the City of San Diego, entitled, "An Ordinance establishing a plan and system for jointly maintaining and operating the San Diego City and County Administration Building on the Civic Center site," there was created the position of Superintendent of the San Diego City and County Administration Building and Grounds, to which position W.E.Roberts was temporarily appointed until the establishment by the Civil Service Commission of the City of San Diego of an eligible list therefor; and

WHEREAS, the said W.E.Roberts has duly qualified and is now eligible under the rules of said Civil Service Commission for permanent appointment to said position; NOW, THEREFORE.

BE IT RESOLVED by the Council of the City of San Diego, as follows:

That W.E.Roberts be, and he is hereby appointed to the position of Superintendent of the San Diego City and County Administration Building and Grounds, created by said Ordinance No. 1525 (New Series) at the compensation established and fixed for said position by said ordinance.

Presented by: JOHN S. SIEBERT

Approved as to form by: H.B.DANIEL

Passed and adopted by the said Council of the said City of San Diego, California, this 4th day of April, 1939, by the following vote, to-wit: YEAS-Councilmen: Crandall, Wansley, Housh, Stannard, Siebert and Mayor Benbough NAYS-Councilmen: None ABSENT-Councilman: Fish

ATTEST: P.J.BENBOUGH

Mayor of the City of San Diego, California J.M.ASHLEY

(SEAL)

(SEAL)

City Clerk of the City of San Diego, California By CLARK M. FOOTE, JR

Deputy. I HEREBY CERTIFY that the above and foregoing resolution was passed by the Council of the said City of San Diego, at the time and by the vote, above stated.

> J.M.ASHLEY City Clerk of the City of San Diego, California By CLARK M.FOOTE, JR Deputy.

 $R \equiv S O L U T I O N NO. 69152$

BE IT RESOLVED by the Council of the City of San Diego, as follows:

That temporary allocation of the Government Reference Library space on the fourth floor of the Civic Center Building to the Historical Records Survey is hereby authorized for use in their research of City and County records, as recommended by the Building Committee, Civic Center.

BE IT FURTHER RESOLVED that this resolution shall be null and void and of no force and effect unless and until the Board of Supervisors of the County of San Diego shall have passed and adopted a resolution identical in substance and effect. Presented by: JOHN S. SIEBERT

Approved as to form by: H.B.DANIEL

Passed and adopted by the said Council of the said City of San Diego, California, this 4th day of April, 1939, by the following vote, to-wit: YEAS-Councilmen: Crandall, Wansley, Housh, Stannard, Siebert and Mayor Benbough

NAYS-Councilmen: None ABSENT-Councilman: Fish

> ATTEST: P.J.BENBOUGH . Mayor of the City of San Diego, California J.M.ASHLEY City Clerk of the City of San Diego, California By CLARK M. FOOTE, JR Deputy.

(SEAL)

488I HEREBY CERTIFY that the above and foregoing resolution was passed by the Council of the said City of San Diego, at the time and by the vote, above stated. J.M.ASHLEY City Clerk of the City of San Diego, California (SEAL) By CLARK M. FOOTE, JR Deputy. RESOLUTION NO. 69153 BE IT RESOLVED by the Council of the City of San Diego, as follows: That a revocable zone variance is hereby granted to Chas. Lucas to conduct a retail Antique Shop in his home at 3402 Louisiana Street, which property is in Zone R-1, on the east 50 feet of the south ten feet of Lot 8, and the east 50 feet of Lots 9 to 11, Block 19, Pauly's Addition; provided there are no signs on the premises, nor any merchandise displayed, visible on the exterior of the building. That a variance to the restrictions of Ordinance No. 12889, of the ordinances of the City of San Diego, California, be and it is hereby granted, insofar as said restrictions relate to the property mentioned above; and subject to the provisions noted. I HEREBY CERTIFY that the above and foregoing is a full, true and correct copy_of Resolutions Nos. 69105 to 69153 inclusive of the Resolutions of the City of San Diego, Cali fornia, as passed and adopted by the Council of said City on the 4th day of April, 1939. J.M.ASHLEY City Clerk of the City, of San Diego, California (SEAL) By_____ Helen m Willig_____ Deputy. RESOLUTION NO. 69154 BE IT RESOLVED by the Council of the City of San Diego, as follows: That the following claims, Smileage Company, in the sum of \$ 263.39 \$1,187.57 \$ 5.17 San Diego Cons. Gas & Elect. Co. and Pacific Chemical Co., in the sum of attached to transmittal No. 1 of the Administration Building & Grounds Department, are hereby approved and allowed. RESOLUTIBON NO. 69155 BE IT RESOLVED by the Council of the City of San Diego, as follows: That the petition of property owners for closing a portion of Union Street adjoin ing Block 150 of Middletown, as contained in Document No. 312994, is hereby granted. The City Engineer is hereby authorized and directed to furnish a description of the lands to be closed, and a description of the district of lands to be assessed for the proposed closing. RESOLUTION NO. 69156 BE IT RESOLVED by the Council of the City of San Diego, as follows: That, subject to approval from the City Manager and the Electrical Inspector, permission is hereby granted to W.C. Gill, 3853 - 6th Avenue, to install temporary wiring in the Federal Housing Building in Balboa Park for the "Third Annual Spring Fair of Modern Home Ideas", to be held April 25th, 1939 to April 30, 1939; both dates inclusive. This wiring is to be open, type and installed under the supervision of the City Electrical Department, and removed when the Fair closes; without fees. RESOLUTION NO. 69157 BE IT RESOLVED by the Council of the City of San Diego, as follows: That permission be, and it is hereby granted to Antonio Ferraro, 1319 - 18th Street, to remodel the second floor at 515mFifth Avenue, on the southerly half of Lot E, Block 96, Horton's Addition for living quarters, in Zone M-2; provided this work meets with approval of the Building Department; that the lot coverage be 75% instead of 60%; that the rear yard be 5th feet instead of 10 feet; and that the side yard be zero instead of three feet on one side; and on the other side be $7\frac{1}{2}$ feet wide in part. That a variance to the restrictions of Section 8a of Ordinance No. 8924, as amended. of the Ordinances of the City of San Diego, California, be and it is hereby granted, in so far as said restrictions relate to the property mentioned above.

RESOLUTION NO. 69158

BE IT RESOLVED by the Council of the City of San Diego, as follows: That permission be, and it is hereby granted to Hurlburt, Frank & Slaughter, Inc., c/o 923 - 7th Avenue, to erect four residences on Lots 4, 5, 6 and 7, Block 25, Chatsworth Terrace, in Zone R-1, with a fifteen foot setback on Lytton Street and on Evergreen Street, and with a five foot setback on Kingsley Street.

That a variance to the restrictions of Ordinance No. 31, New Series, of the ordinances of the City of San Diego, California, be and it is hereby granted, in so far as said restrictions relate to the property mentioned above.

RESOLUTION NO. 69159

BE IT RESOLVED by the Council of the City of San Diego, as follows:

That the petition of Mrs. R.A.Keirle, 3945 Cleveland Avenue, contained in Document No. 313053, for permission to operate a small bakery in a garage at 3447 - 32nd Street, on Lots 13 and 14, Block 45, Park Villas, is hereby denied.

RESOLUTION NO. 69160

BE IT RESOLVED by the Council of the City of San Diego, as follows: That the City and County Purchasing Agents are hereby authorized to arrange for the recommended insurance covering boilers, furnace explosion, pressure piping, air tanks, and hot water pressure heating tank, from December 2nd, 1938 to March 8, 1941; as recommended by the Administration Building Control Committee.

> RESOLUTION NO. 69161 BE IT RESOLVED by the Council of the City of San Diego, as follows:

That the Superintendent of Building and Grounds is hereby authorized to enter into

a contract with the Otis Elevator Company for complete maintenance of the two Otis elevators in use at the Civic Center Administration Building; as recommended by the Administration Building Control Committee under Document No. 313057.

Be It Further Resolved that this resolution shall be null and void and of no force and effect unless and until the Board of Supervisors of the County of San Diego shall have passed and adopted a resolution identical in substance and effect.

RESOLUTION NO. 69162

BE IT RESOLVED by the Council of the City of San Diego, as follows: That the City Attorney is hereby requested to contact the Attorneys for the Pickering Estate, and the principals, relative to the immediate possession and control of the Mission Beach Amusement Center area.

RESOLUTION NO. 69163 DIRECTING NOTICE INVITING SEALED PROPOSALS Kensington Manor Lighting District No. 1

BE IT RESOLVED by the Council of the City of San Diego, California, as follows: That the City Clerk of the City of San Diego, California, be, and he hereby is, directed to publish for two days, in the newspaper hereinafter designated, in the manner

and form required by law, notice inviting sealed proposals or bids for doing all of the following work, to-wit:

The furnishing of electric current for the lighting of the ornamental street lights located on:

Kensington Drive, between Jefferson Avenue and Hilldale Road;

Canterbury Drive, for its entire length; Sussex Dfive, for its entire length; Westminster Terrace, for its entire length;

Norfolk Terrace, between Kensington Drive and the easterly line of Kensington Manor Unit No. 1;

Rochester Road; for its entire length;

Lymer Drive, for its entire length;

Marlborough Drive, between Jefferson Avenue and Palisades Road;

Edgeware Road, between the westerly prolongation of the southerly line of Lot 10, Block 13, Kensington Park, and Canterbury Drive, and between Middlesex Drive and Bedford

Drive;

Hempstead Circle, for its entire length; Hilldale Road, for its entire length; Middlesex Drive, for its entire length; Bedford Drive, for its entire length; Hastings Road, for its entire length; Bristol Road, for its entire length; Roxbury Road, for its entire length; Braeburn Road, for its entire length; Palisades Road, for its entire length; and Ridgeway, for its entire length.

Such furnishing of electric current shall be for a period of one year, from and including May 1, 1939, to-wit, to and including April 30, 1940.

All of said work shall be done strictly in accordance with the plans and specifications contained in the report of the City Engineer of said City, being document entitled, "Engineer's Report and Assessment for Kensington Manor Lighting District No. 1", filed

February 9, 1939, in the office of the City Clerk of said City. That the San Diego Sun, a daily newspaper, published and circulated and of general circulation in said City of San Diego, is hereby designated as the newspaper in which said notice inviting sealed proposals for doing the said work, shall be published, in the manner and form, and by the persons required by law.

Passed and adopted by the said Council of the said City of San Diego, California, thie 11th day of April, 1939, by the following vote, to-wit: YEAS - Councilmen: Crandall, Wansley, Housh, Fish and Mayor Benbough. NAYS - Councilmen: None.

ABSENT-Councilmen: Stannard and Siebert.

ATTEST: P.J.BENBOUGH

Mayor of The City of San Diego, California.

J.M.ASHLEY

City Clerk of The City of San Diego, California. By CLARK M. FOOTE JR.

(SEAL)

I HEREBY CERTIFY that the above and foregoing resolution was passed by the Council of the said City of San Diego, at the time and by the vote above stated.

J.M.ASHLEY

City Clerk of The City of San Diego, California. By CLARK M. FOOTE JR.

(SEAL)

Deputy

Deputy

489

RESOLUTION NO. 69164

DIRECTING NOTICE OF FILING OF ASSESSMENT AND OF THE

TIME AND PLACE OF HEARING THEREOF

RESOLVED, By the Council of The City of San Diego, California:

That the City Clerk of said City be, and he is hereby, authorized and directed to give notice of the filing by the City Engineer of said City of his assessment No. 1678, made to cover the costs and expenses of the work done upon The Alley in Block 148, University Heights, in said City, under Resolution of Intention No. 68519, adopted November 22nd, 1938, by said Council and also of the time and the place, to be therein fixed by said Clerk, when all persons interested in said work or assessment will be heard by said Council, by posting, mailing and publishing such notice in manner and form required by law, requiring all persons interested therein and feeling aggrieved thereby, to file in writing their appeals there-from, prior to the day fixed for said hearing. Such notice shall be published twice in the SAN DIEGO SUN, a newspaper published and circulated daily in said City and hereby designated for that purpose. The first publication of such notice shall be not less than fifteen (15) days before the time fixed for such hearing.

RESOLUTION NO. 69165

WHEREAS, the Harbor Commission of The City of San Diego, pursuant to the powers vested in said Commission by Section 54 of the Charter of said City, has entered into a lease of certain portions of the tidelands with RYAN AERONAUTICAL COMPANY, a corporation, for a period of five (5) years beginning April, 1939, upon the terms and conditions

contained in the form of lease, copy of which is hereto attached and made a part of this resolution; NOW, THEREFORE,

BE IT RESOLVED by the Council of The City of San Diego, as follows:

That said lease, copy of which is hereto attached, between the Harbor Commission and Ryan Aeronautical Company, a corporation, be, and the same is hereby in all respects ratified, confirmed and approved.

BE IT FURTHER RESOLVED, that the City Clerk be, and he is hereby directed to cause certified copies of this resolution to be attached to the original and duplicate original of said lease. Approved as to form by H.B.DANIEL

THIS INDENTURE OF LEASE, made and entered into this day of April, 1939, by and between THE CITY OF SAN DIEGO, a municipal corporation within the County of San Diego, State of California, acting by and through the Harbor Commission of said City, as Lessor, hereinafter called the "City," and RYAN AERONAUTICAL COMPANY, a private corporation organized and existing under and by virtue of the laws of the State of California, as Lessee, hereinafter called the "Corporation"; WITNESSETH:

That the City, Lessor as aforesaid, does by these presents demise and lease unto the Corporation, Lessee as aforesaid, upon the terms and conditions and for the purposes and uses hereinafter recited, and the Corporation hereby hires and accepts from the City, upon the terms and conditions and for the uses and purposes hereinafter recited, the property and appurtenances, rights and privileges hereinafter set out, in and to and concerning or pertaining to those lands bordering and extending into the Bay of San Diego, and being a portion of those lands conveyed to The City of San Diego by the State of California under the provisions of that certain Act of the Legislature of California, entitled, "An Act conveying certain tide lands and lands lying under inland navigable waters situate in the Bay of San Diego to the City of San Diego in furtherance of navigation and commerce and the fisheries, and providing for the government, management and control thereof," approved on the lst day of May, 1911, and as subsequently amended, said property, rights and privileges being particularly described as follows, to-wit: <u>FIRST:</u> Beginning at Station 458 on the U.S. combined Pierhead and Bulkhead line,

FIRST: Beginning at Station 458 on the U.S. combined Pierhead and Bulkhead line, as said U.S. combined Pierhead and Bulkhead line is now established for the Bay of San Diego; thence south 68° 30' east along the said U.S. combined Pierhead and Bulkhead line a distance of 891.95 feet to a point; thence north 22° 19' east a distance of 220.53 feet to the true point or place of beginning; thence continuing north 22° 19' east a distance of 582.94 feet to a point; thence at right angles south 67° 41' east a distance of 550.00 feet to a point; thence south 31° 11' east a distance of 700.00 feet to apoint on a curve concave to the southwest and having a radius of 9551.59 feet, the center of which bears south 17° 10' 45" west; thence northwesterly along the arc of said curve an arc distance of 1125.73 feet, more or less, to the true point or place of beginning, containing 10 acres of tideland area.

Said above described land being shown and designated upon the plat marked "Exhibit A," attached hereto and made a part of this lease.

<u>SECOND:</u> The full and free, non-exclusive, use, in common with others, of the municipal landing field and airport known as Lindbergh Field, as it now exists, or as it may be extended, ehlarged or improved; its ramps, runways, taxiways, passage ways, its boundary and flood lights, beacons, ceiling lights, aids, conveniences and other appurtenances as they each now exist, or be later provided, for flying purposes, and as a day and night port, landing field and terminal for aircraft and vehicles; and the City covenants that it will exercise ordinary care to maintain and preserve said landing field and facilities in reasonably safe and adequate condition during the full term of this lease and any extensions thereof.

THIRD: TO HAVE AND TO HOLD the said premises and appurtenances, together with the rights and privileges expressed herein or necessarily inferred therefrom, unto the said Ryan Aeronautical Company, for a period of five years commencing April, 1939, and extending to April, 1944, at and for a rental not exceeding fifty dollars (\$50.00) per month nor less than twenty-five dollars (\$25.00) per month during said term.

It is further understood and agreed that unless this lease shall have been terminated for a cause herein provided, upon the expiration of the five-year term hereby granted, the Corporation shall, provided it is not then in default as to any of the terms or conditions herein contained, have the right to a renewal of this lease upon the same terms and conditions and for the same purposes and uses for an additional period of five years; and at the end of the second said five-year period the Corporation shall, provided it is not then in default as to any of the terms or conditions herein contained, have the right to a renewal of this lease upon the same terms and conditions and for the same purposes and uses, for an additional period of five years; and thereafter, upon the same conditions and terms, except as hereinafter otherwise specifically stated, the Corporation shall have the right to a renewal for a fourth five-year term; and at the end of said fourth five-year term the right to a fifth five-year term; and at the end of the fifth five-year term the right to a renewal for a sixth five-year term; and at the end of the sixth vive-year term the right to a renewal for a seventh five-year term; and at the end of the seventh five-year term the right to a renewal for an eighth five-year term; and at the end of the eighth five-year term the right to a renewal for a ninth five-year term; and at the end of the ninth five-year term the right to a renewal for a tenth five-year term. Such option shall be exercised by notice in writing on the part of the Corporation filed with the Clerk of The City of San Diego at lease ninety days prior to the end of the term of this lease, and at least ninety days prior to the end of each or any fiveyear extension or renewal hereof, as hereinabove provided. Thereupon this lease shall continue in full force and effect, in accordance with all of the provisions hereof, during the ensuing period of five years and so through each succeeding period for which the Corporation shall exercise its option to renew the same. The rental payments shall be made monthly in advance on or about the 10th day of each and every month, the first payment to be made on or before the 10th day of April, 1939. It is contemplated that the rental to be made by the Corporation shall be variable in accordance with certain conditions subsequent which may hereafter arise. The base upon which the rental rate shall be calculated is the maximum amount of rental per month herein stated. In the event that in any calendar year subsequent to the year 1939 the Corporation shall be required to pay and shall pay taxes assessed, levied and collected by or on behalf and for the benefit of The City of San Diego upon the leasehold interest of the Corporation represented by this lease, then and in that event the rental for such calendar year shall be reduced by the amount of taxes upon said leasehold interest, so assessed, levied and collected by or on behalf and for the benefit of The City of San Diego; and the Corporation may withhold from rentals next falling due the amount of such taxes so paid during such calendar year, and the filing of tax receipts showing the same with the City Clerk of The City of San Diego shall be conclusive evidence of the amount of reduction in the rate of rental to which the Corporation was entitled during such calendar year; provided, however, anything to the contrary herein notwithstanding, that such reduction shall in no event operate to reduce the rent actually payable by the Corporation to the City during any calendar year below the sum of three hundred dollars (\$300.00).

490

LEASE

It is further understood and agreed that in the event of renewals or extensions of this lease as herein provided, the City may in its discretion, if the lease shall be in force and effect in the year 1964, increase for the remainder of the term or terms of the lease the rental base payable hereunder to a sum not exceeding one hundred dollars (\$100.00) per month;

In addition to the foregoing provisions, it is hereby agreed that this lease is granted and accepted upon the further terms and conditions following:

(1) That the demised premises shall be used principally for the purpose of manufacturing, repairing, operating and selling aircraft, aircraft parts, accessories and related products.

(2) That the Corporation shall within ninety days from the date of this lease begin the erection and construction upon the premises hereby leased of its main aircraft manufacturing plant, and shall diligently carry such construction to completion in accordance with the plans and specifications now prepared therefor; and that the Corporation shall during the remainder of the term of this lease and any extension or renewal thereof maintain and operate the same upon the said leased premises. If the Corporation shall fail to comply with the requirements of this condition as to the erection and completion of said manufacturing plant, or shall at any time during the term of this lease and any extension or renewal thereof, discontinue the use of said premises for the purposes herein contemplated, or shall establish and maintain its main manufacturing plant or operations elsewhere, the City shall have the right, as its sole and exclusive remedy, upon sixty days' written notice, to terminate this lease and all rights and privileges granted hereunder, save and except the right of the Corporation to remove buildings, improvements, structures and equipment that it may have heretofore placed upon said premises.

(3) That any buildings or structures erected upon the leased premises shall be in accordance with all valid City ordinances and regulations having application thereto, and that the plans therefor shall be, prior to the erection of such buildings or structures, submitted to and approved by the Harbor Commission and Planning Commission of said City.

That the Corporation will permit the authorized representatives or officers of the City and of the Harbor Commission of said City to enter upon the premises during the usual business hours for purposes of inspection.

That the Corporation; its agents and employees, will observe and obey such valid rules and regulations as may be promulgated and uniformly enforced by the proper Federal, State and City Officers or Departments, to insure the safe, orderly and convenient conduct of aerial operations upon and from the said airport.

(4) That in the use of said Lindbergh Field, as hereinabove provided, the Corporation shall be subject to all reasonable conditions, rules and regulations which are now or may hereafter be adopted by the Harbor Commission pursuant to the provisions of Ordinance No. 11829 of the ordinances of said City, and ordinances amendatory thereof and supplemental thereto, and likewise to all laws of the United States, State of California, the charter and ordinances of The City of San Diego, applicable to the operation of airports and/or aircraft and/or to the leasing of tidelands by said City.

(5) That said Corporation shall at all times carry fire equipment and apparatus satisfactory to the Harbor Commission.

(6) The Corporation shall indemnify and keep the City harmless from any claim, costs or judgments proximately resulting from its operations and occupancy under the terms hereof; provided, however, that prompt notice of any such claim as may be filed with the City shall be given to the Corporation, and it shall be afforded the timely privilege and option of defending same.

(7) All buildings, structures and improvements placed by the Corporation on said premises, and all equipment installed on said premises by the Corporation, and all field equipment furnished by the Corporation at its expense, shall remain the property of the Corporation, and any portion of the same may, at the discretion of the Corporation be removed by it from the premises at any time during the life of this lease, and upon the termination of this lease said buildings, improvements, structures and equipment shall be removed from said premises by the Corporation, or otherwise disposed of within a reasonable time after termination hereof; subject, however, to any constitutional, statutory or contract lien which the City may have for unpaid rents or charges.

(8) Neither the whole nor any portion of this lease shall be assignable or transferable, nor shall any portion in excess of a total of twenty per cent (20%) of the entire area hereby leased be sublet, without the consent of the Harbor Commission of said City evidenced by resolution duly and regularly adopted by said Commission. Provided, however, that said Harbor Commission shall not refuse or withhold its approval to an assignment or transfer of this lease to an assignee conducting an aircraft manufacturing business similar to that conducted or to be conducted on the leased premises by said Corporation, and whose financial standing and responsibility is at least equal to the present financial standing and responsibility of the Lessee herein.

(9) In event of breach by the Corporation of any of the covenants herein contained, the City may serve notice in writing upon the Corporation that if such breach is not cured within a sixty (60) day period; the City may declare this lease at an end, and upon such a declaration by the City of its termination of this lease, the said Corporation shall remove from the said demised premises and have no further right or claim thereto, and the City shall immediately thereupon, without recourse to the courts, have the right to take possession of said premises, and said Corporation shall forfeit all rights and claims thereto and thereunder; provided, however, that in the event of a termination of this lease as in this paragraph provided, the Corporation may within such reasonable time as the Harbor Commission may designate, remove all buildings, improvements, structures and equipment and other personal property of the Corporation from the premises herein leased, or otherwise dispose of the same; provided, further, that no such termination shall in any wise relieve the Corporation from the obligation to pay any rentals and charges accrued and unpaid up to the time thereof. (10) If at any time during the term of this lease the tenancy hereunder shall interfere with the use of any of the tidelands of San Diego Bay lying bayward of the bulkhead line as now established, or hereafter established, for navigation, commerce and fisheries, or in any manner become inconsistent with the trusts under which the said tidelands are held from the State of California, the City shall have the right to terminate this lease upon one year's notice and the payment to the Corporation of reasonable compensation, which shall be based upon and limited to compensation for the actual value at the time of the termination of this lease of such buildings, structures and physical improvements placed upon the demised premises by the Corporation as are authorized or permitted under the terms of this lease, and shall not be held to include or require compensation to be paid in any amount to said Corporation for any damage to or interference with, or loss of business or franchise, occasioned by any such termination.

491

5

(11) The City reserves the right to lay and maintain water or sewer pipes across any of the premises occupied or to be occupied by the Corporation hereunder, provided that said Corporation shall not be disturbed in the possession and use of said premises to any greater degree than may be necessary for such purposes.

(12) Reference is hereby made to all laws as now existing and as hereafter amended or enacted applicable to the leasing of tidelands by The City of San Diego, and by such reference all restrictions or conditions imposed or reservations made thereby are made a part of this lease with like effect as though the same were expressly set forth herein. (13) The City shall allow no buildings or other obstructions to be erected on the

field side of the premises herein leased. <u>FOURTH:</u> Subject to all of the terms and conditions heretofore or hereafter in this lease recited, the City does hereby grant for a period of five years from the date of

this lease an option to the Corporation to increase the ground area included in this lease by the addition of all or any portion of the following described area of tidelands, to-wit: PARCEL NO. 1: Beginning at Station 458 on the U.S. combined Pierhead and Bulkhead

line, as said U.S. combined Pierhead and Bulkhead line is now established for the Bay of San Diego; thence south 68° 30' east along the said U.S. combined Pierhead and Bulkhead line a distance of 891.95 feet to a point; thence north 22° 19' east a distance of 220.53 feet to the true point or place of beginning, said point being on a curve concave to the southwest having a radius of 9551.59 feet, the center of which bears south 10° 25' 35" west; thence northwesterly along the arc of said curve a distance of 251.08 feet to a point; thence leaving said curve north 22° 19' east a distance of 637.90 feet to a point; thence at fight angles south 67° 41' east a distance of 245.00 feet to a point; thence at right angles south 22° 19' west a distance of 582.94 feet, more or less, to the true point or place of beginning, containing 3.43 acres of tideland area. <u>PARCEL NO. 2</u>: Beginning at Station 458 on the U.S. combined Pierhead and Bulkhead

PARCEL NO. 2: Beginning at Station 458 on the U.S. combined Pierhead and Bulkhead line, as said U.S. combined Pierhead and Bulkhead line is now established for the Bay of San Diego; thence south 68° 30' east along the said U.S. combined Pierhead and Bulkhead line a distance of 891.95 feet to a point; thence north 22° 19' east a distance of 220.53 feet to a point on a curve concave to the southwest having a radius of 9551.59 feet, the center of which bears south 10° 25' 35" west; thence northwesterly along the arc of said curve a distance of 251.08 feet to the true point or place of beginning; thence continuing northwesterly along the arc of said curve a distance of 231.67 feet to a point; thence leaving said curve north 22° 19' east a distance of 694.30 feet to a point; thence at right angles south 67° 41' east a distance of 224.70 feet to a point; thence at right angles south 22° 19' west a distance of 637.90 feet, more or less, to the true point or place of beginning, containing 3.43 acres of tideland area.

PARCEL NO. 3: Beginning at Station 458 on the U.S. combined Pierhead and Bulkhead line, as said U.S. combined Pierhead and Bulkhead line is now established for the Bay of San Diego; thence south 68° 30' east along the said U.S. combined Pierhead and Bulkhead line a distance of 891.95 feet to a point; thence north 22° 19' east a distance of 220.53 feet to a point on a curve concave to the southwest having a radius of 9551.59 feet, the center of which bears south 10° 25' 35" west; thence northwesterly along the arc of said curve a distance of 482.75 feet to the true point or place of beginning; thence continuing northwesterly along the arc of said curve a distance of 215.10 feet to a point; thence leaving said curve north 22° 19' east a distance of 751.54 feet to a point; thence at right angles south 67° 41' east a distance of 207.30 feet to a point; thence at right angles south 22° 19' west a distance of 694.30 feet, more or less, to the true point or place of beginning, containing 3.44 acres of tideland area.

Said above described parcels of land being shown and designated upon the plat marked "Exhibit A," attached hereto and made a part of this lease.

In this connection it is understood and agreed that in the exercise of its option to increase the leased area, the Corporation, if it elects to take less than the whole area, shall be required to take portions of the same by parcels; that is to say, Parcel No. 1, or Parcels No. 1 and 2. In the event the Corporation shall elect only to exercise its option as to Parcel No. 1 within said five-year period, then its option to take the remaining portions of said total area, to-wit, Parcels No. 2 and 3, shall be extended for a period of five years from and after the exercise of its option to take Parcel No. 1. If within said extended option period the Corporation shall elect to exercise its option only as to Parcel No. 2, then its option to take Parcel No. 3 shall be extended for an additional period of five years from and after the exercise of its option to take Parcel No. 2.

It is further understood and agreed that the right of the Corporation to exercise said option or options is conditioned upon its showing to the Harbor Commission at the time of the exercise thereof that the increased area desired to be added to the premises hereby leased is actually immediately needed by the Corporation for the extension or enlargement of its plant and operations, and that the same will promptly be put to such beneficial use.

It is further understood and agreed that the rental payable by the Corporation for the premises hereby leased shall be increased at the rate of twenty-five dollars (\$25.00) per month for each of said parcels of land when and if taken by the Corporation as herein provided.

Such option or options shall be exercised by notice in writing on the part of the Corporation filed with the Clerk of The City of San Diego at least ninety (90) days prior to the end of the option period or periods.

FIFTH: It is understood and agreed that in event the maximum rental, that is to say, the base rental of fifty dollars (\$50.00) per month herein reserved shall be increased by the City in accordance with its right so to do, as provided on page four of this lease, or by reason of the addition to said premises of any or all of the optioned area hereinbefore described, that is to say, Parcels No. 1, No. 2 and No. 3, the Corporation shall have the right to a reduction from the maximum amount of said increased rental by the amount of taxes upon said leasehold interest assessed, levied and collected by or on behalf and for the benefit of The City of San Diego, and the filing of tax receipts showing the payment of the same by the Corporation with the City Clerk of The City of San Diego shall be conclusive evidence of the amount of reduction in the rate of rental to which the Corporation was entitled during such calendar year; provided, however, that anything to the contrary herein notwithstanding, such reduction shall in no event operate to reduce the rent actually payable by the Corporation to the City during any calendar year below fifty per cent (50%) of the total maximum rent established or provided to be established under the terms of this lease. It is further fully understood and contemplated that if and when any or all of said Parcels No. 1, No. 2 and No. 3 are added to the ground area included in this lease, as hereinabove provided, the same shall be subject to all of the terms and conditions of this lease, and shall be held by the Lessee for the term of this lease and any extension, extensions, renewal or renewals hereof. IN WITNESS WHEREOF, a majority of the members of the Harbor Commission of The City of San Diego, acting for and on behalf of said City, have hereunto subscribed their names as and for the act of said City, and the said Corporation, Lessee as aforesaid, has caused this instrument to be executed and its corporate name and seal to be hereunto affixed by its proper officers, and this instrument, when so executed, shall be deemed effective from the date first hereinabove written. This instrument is executed in duplicate, both of which shall be deemed originals.

THE CITY OF SAN DIEGO Lessor. By Members of the Harbor Commission of The City of San Diego. RYAN AERONAUTICAL COMPANY Lessee. By President.

I hereby approve the form of the foregoing Lease, this _____ day of April, 1939. City Attorney. By Assistant City Attorney: STATE OF CALIFORNIA,) SS. County of San Diego. _day of , 1939, personally appeared Emil Klicka and Ralph On this_ H. Van Deman, known to me to be the Members of the Harbor Commission of The City of San Diego, and known to me to be the persons who executed the within instrument on behalf of the Harbor Commission of The City of San Diego, and acknowledged to me that such commission executed the same. IN WITNESS WHEREOF, I have hereunto set my hand and affixed my official seal the day and year in this certificate first above written. Notary Public in and for the County of San Diego, State of California. STATE OF CALIFORNIA, SS. County of San Diego. On this day of _____, 1939, personally appeared T. Claude Ryan, known to me to be the President, and E.A.Smith, known to me to be the Secretary, of the Ryan Aeronautical Company, the corporation that executed the within instrument, known to me to be the persons who executed the within instrument on behalf of the corporation therein named, and acknowledged to me that such corporation executed the same. IN WITNESS WHEREOF, I have hereunto set my hand and affixed my official seal the day and year in this certificate first above written. Notary Public in and for the County of San Diego, State of California. Passed and adopted by the said Council of the said City of San Diego, California, this llth day of April, 1939, by the following vote, to-wit: YEAS - Councilmen: Crandall, Wansley, Housh, Fish and Mayor Benbough. NAYS - Councilmen: None. ABSENT-Councilmen: Stannard and Siebert. ATTEST: P.J.BENBOUGH Mayor of the City of San Diego, California J.M.ASHLEY City Clerk of the City of San Diego, California By CLARK M. FOOTE JR (SEAL) Deputy I HEREBY CERTIFY that the above and foregoing resolution was passed by the Council of the said City of San Diego, at the time and by the vote, above stated. J.M.ASHLEY City Clerk of the City of San Diego, California By CLARK M. FOOTE JR (SEAL) Deputy RESOLUTION NO. 69166 BE IT RESOLVED by the Council of the City of San Diego, as follows: That the deed of the Union Title Insurance and Trust Company, executed in favor of The City of San Diego, bearing date March 30, 1939, conveying to said City an easement and right of way for street purposes through, along and across portions of Lots E and F, in Block 1, of Central Homestead, according to Map thereof No. 358 filed in the office of the County Recorder of San Diego County, California, January 25, 1879, be, and the same is hereby accepted on the conditions therein expressed; and the lands therein conveyed are hereby set aside and dedicated to the public use as and for public streets; and the land therein designated as "Parcel 1" is hereby named ADA AVENUE; and the land therein designated as "Parcel 3" is hereby named FRANKLIN AVENUE; And the City Clerk of said City is hereby authorized and directed to file the said deed of record in the office of the County Recorder of San Diego County, California, together with a certified copy of this resolution.

> SOLUTION NO. 69167 RΕ

493

BE IT RESOLVED by the Council of the City of San Diego, as follows:

That the deed of The First National Trust and Savings Bank of San Diego, executed in favor of The City of San Diego, bearing date March 25, 1939, conveying to said City an easement and right of way for street purposes through, along and across portions of Lots E and F, in Block 1 of Central Homestead, according to map thereof No. 358 filed in the office of the County Recorder of San Diego County, California, January 25, 1879, be, and the same is hereby accepted on the conditions therein expressed; and the lands therein conveyed are hereby set aside and dedicated to the public use as and for public streets; and the land therein designated as "Parcel 1" is hereby named ADA AVENUE; and the land therein designated as "Parcel 3" is hereby named FRANKLIN AVENUE;

And the City Clerk of said City is hereby authorized and directed to file the said deed of record in the office of the County Recorder of San Diego County, California, together with a certified copy of this resolution.

RESOLUTION NO. 69168

BE IT RESOLVED by the Council of the City of San Diego, as follows: That the deed of Jacques Passmore and Lavena Passmore, executed in favor of The City of San Diego, bearing date April 4, 1939, conveying to said City an easement and right of way for sewer purposes through, along and across Lot 26, Block 175, University Heights, according to Amended Map thereof made by G.A.deHemecourt, recorded in Book 8 of Lis Pendens, at page 36 et seq., Records of the County Recorder's Office of San Diego County, California, be, and the same is hereby accepted on the conditions therein expressed;

And the City Clerk of said City is hereby authorized and directed to file the said deed of record in the office of the County Recorder of San Diego County, California, together with a certified copy of this resolution.

RESOLUTION NO. 69169

BE IT RESOLVED by the Council of the City of San Diego, as follows: That the deed of Hubert E. Wyllie and Rachel H. Wyllie, executed in favor of The City of San Diego, bearing date April 4, 1939, conveying to said City an easement and right of way for street purposes through, along and across portions of Lots 1, 2, 3, 4 and 5, Block 1, Bay Shore Addition to New Roseville, according to the Map thereof No. 1152, filed in the office of the County Recorder of San Diego County, California, and portions of Lots 1 and 2, Subdivision of Block 12, New Roseville, according to map thereof No. 864, filed in the office of said County Recorder, be, and the same is hereby accepted on the conditions therein expressed; and the lands therein conveyed are hereby set aside and dedicated to the public use as and for a public street, and the same are hereby named SCOTT STREET;

And the City Clerk of said City is hereby authorized and directed to file the said deed of record in the office of the County Recorder of San Diego County, California, together with a certified copy of this resolution.

RESOLUTION NO. 69170

BE IT RESOLVED by the Council of the City of San Diego, as follows: That the deed of Greg Rogers, Rose M. Rogers, Marie Lagana Patterson and F. & W. Thum Company, executed in favor of The City of San Diego, bearing date March 9, 1939,

conveying to said City an easement and right of way for street purposes through, along and across portions of Lots 1, 2, 3, 4 and 5, Block 1, Bay Shore Addition to New Roseville, according to the map thereof No. 1152, filed in the office of the County Recorder of San Diego County, California, and portions of Lots 1 and 2, Subdivision of Block 12, New Roseville, according to map thereof No. 864, filed in the office of said County Recorder, be, and the same is hereby accepted on the conditions therein expressed; and the lands therein conveyed are hereby set aside and dedicated to the public use as and for a public street, and the same are hereby named SCOTT STREET;

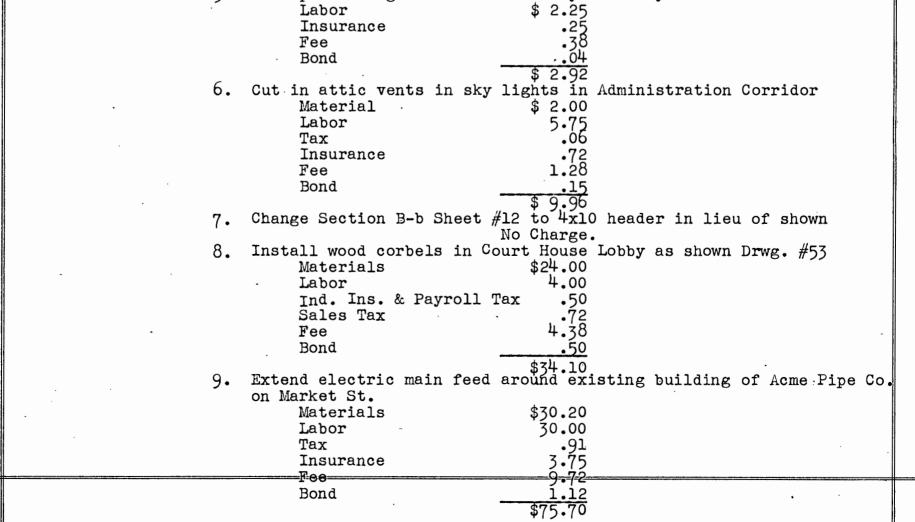
And the City Clerk of said City is hereby authorized and directed to file the said deed of record in the office of the County Recorder of San Diego County, California, together with a certified copy of this resolution.

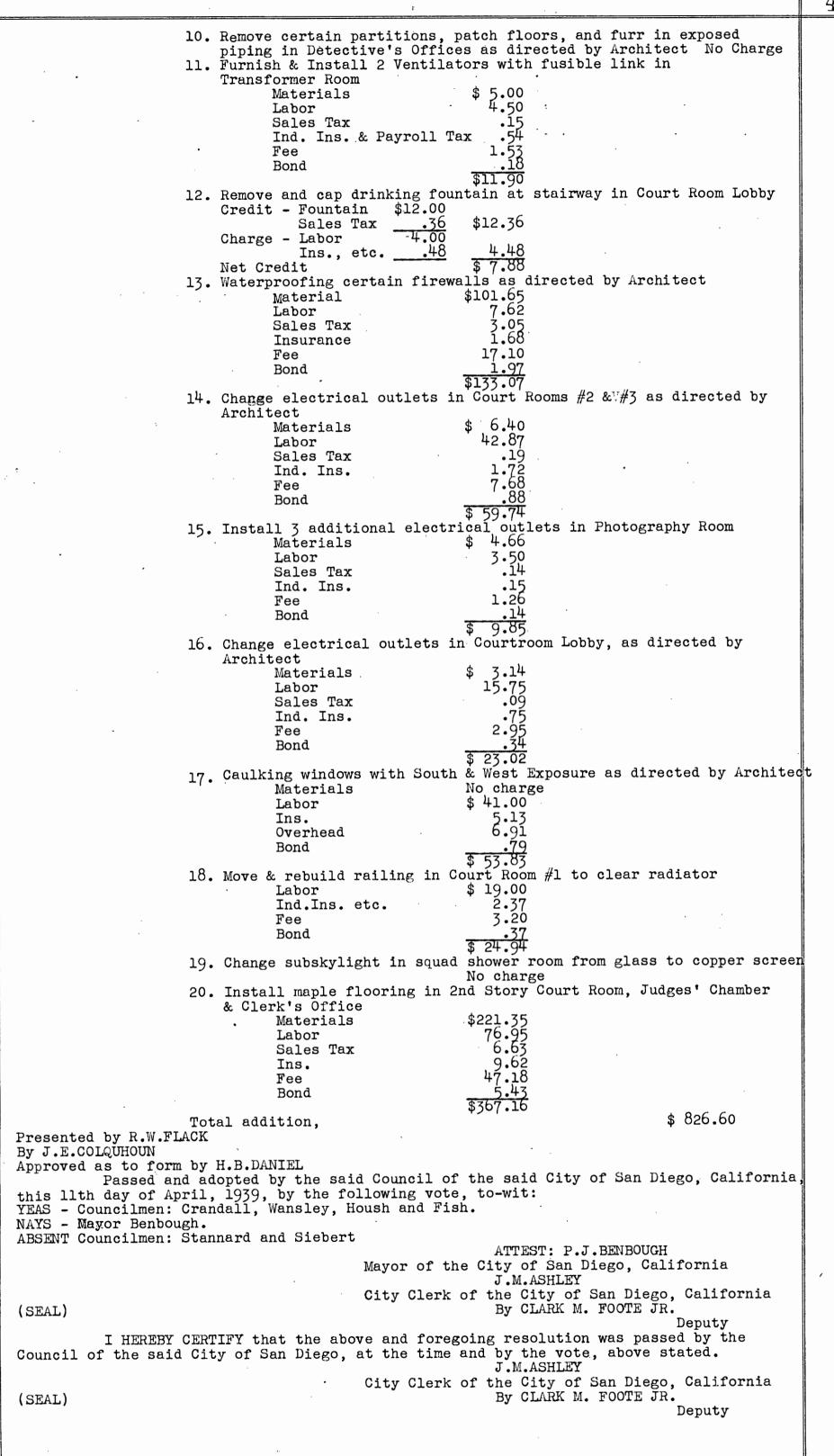
RESOLUTION NO. 69171

BE IT RESOLVED By the Council of The City of San Diego, as follows: That Change Order No. 7, in connection with the contract for the construction of Police Headquarters, City Jail and Court Rooms (Federal Works Project No. 1596-F), as recommended by the Supervising Architects and the City Manager, be, and the same is hereby approved; said change order being as follows:

| 1. | Furnish and install 18" globe vent over kitchen Material \$ 8.00 Labor 3.00 Sales Tax .24 Insurance .38 Fee 1.74 Bond .20 \$13.56 |
|----|---|
| 2. | Provide Screened Access Door in Space above Refrigerator Material tor \$ 3.10 Labor 2.50 Sales Tax .10 Insurance .31 Fee .90 Bond .10 \$ 7.01 |
| 3. | Provide furring at iron grilles in corridor at Identification Room doors Material \$ 2.60 Labor 3.50 Sales Tax .08 Insurance .44 Fee .99 Bond .11 \$ 7.72 |
| 4. | |
| 5. | |

494





RESOLUTION NO. 69172

BE IT RESOLVED by the Council of the City of San Diego, as follows: That Resolution No. 69092, adopted March 28th, 1939, is hereby repealed. That permission be, and it is hereby granted to the Broadway of America Highway Association, by Ed Fletcher, president, to display cardboard placards announcing the holding of a "Spectacular Spring Festival" in the City Stadium on Saturday, April 29th, 1939, from 1:30 to 5:00 P.M.; said placards to be placed on city lighting standards not prior to April 23rd, and to be removed on the night of the festival.

RĖSOLUTION NO. 69173

BE IT RESOLVED by the Council of the City of San Diego, as follows: That the City Attorney is hereby instructed to proceed with the necessary steps to eliminate squatters in Torrey Pines Park.

RÉSOLUTION NO. 69174

BE IT RESOLVED by the Council of the City of San Diego, as follows: That the City Manager and City Engineer are hereby authorized to make and submit to the Council: Survey of ownership of Buildings; Survey of cost of rehabilitation; Survey of probable cost of operation; of Mission Beach property.

RÉSOLUTION NO. 69175

BE IT RESOLVED by the Council of the City of San Diego, as follows: That the City Attorney is hereby authorized to make a survey to see if there has been a compliance with the terms of the Pickering lease at Mission Beach.

I HEREBY CERTIFY that the above and foregoing is a full, true and correct copy of Resolutions Nos. 69154 to 69175 inclusive of the Resolutions of the City of San Diego, California, as passed and adopted by the Council of said City on the 11th day of April, 1939 J.M.ASHLEY

City Clerk of the City of San Diego, California

(SEAL)

By_____ Aklan M. Willig_____ Deputy.

R E S O L U T I O N NO. 69176

BE IT RESOLVED By the Council of the City of San Diego, as follows: That the City Attorney is hereby authorized and directed to draft an ordinance establishing Architectural Control in a portion of Roseville Heights, as petitioned for under Document No. 313137.

RESOLUTION NO. 69177

BE IT RESOLVED by the Council of the City of San Diego, as follows: That permission be, and it is hereby granted to Capt. Albert Norris, 3702 India Street, to erect a dwelling and garage to the property line on Armada Terrace, and adjacent to the side line for garage construction, on a portion of Pueblo Lot 174 described as a fifty foot lot 200 feet southerly from the end of Armada Terrace on the east side of the street.

That the provisions of Setback Ordinance No. 12321, of the Ordinances of the City of San Diego, California, be and they are hereby suspended, in so far as they relate to the property mentioned above.

RÉSOLUTION NO. 69178

BE IT RESOLVED by the Council of the City of San Diego, as follows: That the petition of Dr. Frank J. Dingeman, 3466 India Street, contained in Document No. 313136, for permission to operate a Rest Home for aged persons in Zone R-2, on Lots 1 and 2, Block 23, San Diego Property Union, is hereby referred back to the City Planning Commission.

RESOLUTION NO. 69199

BE IT RESOLVED by the Council of the City of San Diego, as follows: That the petition of Property Owners for a special setback on Udall Street, between Rosecrans Street and Locust Street, is hereby referred to the City Attorney for preparation of the necessary ordinance.

RESOLUTION NO. 69180

BE IT RESOLVED by the Council of the City of San Diego, as follows: That permission be, and it is hereby granted The Texas Company, a California Corporation, to replace with a new type pump, the two gasoline pumps located on Lot 22, West Atlantic Street Addition, under the terms of Resolution No. 63280; but that the provisions of said resolution be not modified in any other respect. Approved as to form by: HARRY S. CLARK Passed and adopted by the said Council of the said City of San Diego, California, this 18th day of April, 1939, by the following vote, to-wit: YEAS-Councilmen: Crandall, Wansley, Housh, Fish, Siebert and Mayor Benbough NAYS-Councilmen: None ABSENT-Councilman: Stannard ATTEST: P.J.BENBOUGH Mayor of the City of San Diego, California. J.M.ASHLEY (SEAL) City Clerk of the City of San Diego, California By CLARK M. FOOTE, JR Deputy. I HEREBY CERTIFY that the above and foregoing resolution was passed by the Council of the said City of San Diego, at the time and by the vote, above stated. J.M.ASHLEY City Clerk of the City of San Diego, California (SEAL) By CLARK M. FOOTE, JR Deputy.

RESOLUTION NO. 69181

BE IT RESOLVED by the Council of the City of San Diego, as follows:

That the claim of W.S.Heller, 706 Zanzibar Court, Mission Beach, filed on April 7th, 1939, against the City of San Diego, in the amount of \$8.00; alleged to be due on account of property damage caused when a City rubbish truck, operated by City forces, backed into a plumosa palm tree, breaking and destroying said tree; is hereby granted. The City Auditor is hereby authorized and directed to arrange for the payment of

\$8.00 to Mr. Heller from the Small Claims Payment Fund, in full settlement of this claim.

RESOLUTION NO. 69182

BE IT RESOLVED by the Council of the City of San Diego, as follows: That the communication from Senator Ed Fletcher, contained in Document No. 313145, relative to pending legislation regarding Meat Inspection, is hereby referred to the City Manager with power to act.

RESOLUTION NO. 69183

BE IT RESOLVED by the Council of the City of San Diego, as follows: That the petition of George W. Marston, contained in Document No. 313176, for closing portions of Sunset Boulevard and Wallace Street, is hereby granted.

The petition is hereby referred to the City Attorney for preparation of the proper papers.

RESOLUTION NO. 69184

BE IT RESOLVED by the Council of the City of San Diego, as follows: That the petition of the Union Title Insurance and Trust Company for the operation of the lamps in the ornamental standards in Talmadge Park Estates, and the creation of a lighting district to pay for the cost of the current, is hereby referred to the City Attorngy and the City Engineer to start the proceedings.

RESOLUTION NO. 69185

BE IT RESOLVED by the Council of the City of San Diego, as follows: That Document No. 313142 is hereby referred to the City Attorney and the Hydraulic Engineer for a report on the effect the proposed Anza State Park Project will have on the City's water rights.

RESOLUTION NO. 69186

BE IT RESOLVED by the Council of the City of San Diego, as follows: That the bid of the Smith Booth Usher Company to furnish the City of San Diego with one truck mounted crane at the price of \$639.00 monthly each month until the sum of \$7898.04 has been paid be, and the same is hereby accepted; and the contract for furnishing same is hereby awarded to said Smith Booth Usher Company.

BE IT FURTHER RESOLVED that the Harbor Department of The City of San Diego is hereby authorized and instructed to enter into and execute on behalf of the City of San Diego, a contract with said Smith Booth Usher Company for furnishing of said truck crane, pursuant to the plans and specifications therefor on file in the office of the City Clerk. Approved as to form: H.B.DANIEL

April 18, 1939 Approved as to funds available G.F.WATERBURY City Auditor and Comptroller.

RESOLUTION NO. 69187

WHEREAS, Charles L. Good and Effie A. Good, husband and wife, did on the 16th day of June, 1924, convey to The City of San Diego all that real property situated in Section 16, Township 12 South, Range 2 East, S.B.M., County of San Diego, State of California, bounded and described as follows: Southwest quarter of the southwest quarter of Section 16, all in Township 12 South, Range 2 East, S.B.M., subject to the following conditions, that the City of San Diego shall by appropriate deed, re-transfer to grantors within five years from date any lands described in this deed not necessary or useful for the construction, operation and perpetual maintenance of any dam or pipe line for the impounding and diversion of water into other watersheds in perpetuity by the City of San Diego, from the Santa Ysabel River; and

WHEREAS, the said Charles L. Good has demanded in writing that the City of San Diego re-transfer the land above described to the grantors as provided for in said deed, on the grounds that the City of San Diego has made no use of said lands for the purpose for which they were acquired; NOW, THEREFORE,

BE IT RESOLVED by the Council of the City of San Diego, as follows: That the Mayor and City Clerk of the City of San Diego be, and they are hereby authorized and directed to execute, for and on behalf of, and in the name of the City of San Diego, a deed of the following described real property: Southwest quarter of the southwest quarter of Section 16, all in Township 12 South, Range 2 East, S.B.M., County of San Diego, State of California. Approved as to form by: **J.H.McKinney** Passed and adopted by the said Council of the said City of San Diego, California this 18th day of April, 1939, by the following vote, to-wit: YEAS-Gouncilmen: Crandall, Housh, Fish, Siebert and Mayor Benbough NAYS-Councilmen: None ABSENT-Councilmen: Wansley and Stannard ATTEST: P.J.BENBOUGH Mayor of the City of San Diego, California J.M.ASHLEY City Clerk of the City of San Diego, California (SEAL) By CLARK M. FOOTE, JR Deputy. I HEREBY CERTIFY that the above and foregoing resolution was passed by the Council of the said City of San Diego, at the time and by the vote, above stated. J.M.ASHLEY (SEAL) City Clerk of the City of San Diego, California By CLARK M. FOOTE, JR Deputy. RESOLUTION NO. 69188 🖡 BE IT RESOLVED by the Council of the City of San Diego, as follows: That any liability under the bond of Winthrop J. Willits executed by the said Winthrop J. Willits and the National Surety Corporation to the City of San Diego, dated March 5, 1938, for any acts of said Winthrop J. Willits in the performance of his duty as

License Collector, on and after March 1, 1939, be considered as not covered by the terms of said bond; and that from and after said date of March 1, 1939, said National Surety Corporation as surety, be released from future liability for any act committed by the said Winthrop J. Willits subsequent to said date. Approved as to form by: J.H.McKINNEY.

RESOLUTION NO. 69189

BE IT RESOLVED by the Council of the City of San Diego, as follows: That any liability under the bond of Robert B. Beckett executed by the said Robert B. Beckett and the National Surety Corporation to The City of San Diego, dated March 19, 1938, for any acts of said Robert B. Beckett in the performance of his duty as Jailor, Police Department, on and after March 11, 1939, be considered as not covered by the terms of said bond; and that from and after said date of March 11, 1939, said National Surety Corporation as surety, be released from future liability for any act committed by the said Robert B. Beckett subsequent to said date. Approved as to form by J.H.McKINNEY

RESOLUTION NO. 69190

BE IT RESOLVED by the Council of the City of San Diego, as follows: That any liability under the bond of Charles Claud Clark executed by the said Charles Claud Clark and the National Surety Corporation to The City of San Diego, dated March 30, 1938, for any acts of said Charles Claud Clark in the performance of his duty as License Collector, on and after April 2, 1939, be considered as not covered by the terms of said bond; and that from and after said date of April 2, 1939, said National Surety Corporation as surety, be released from future liability for any act committed by the said Charles Claud Clark subsequent to said date. Approved as to form by J.H.MCKINNEY

RESOLUTION NO. 69191

BE IT RESOLVED by the Council of the City of San Diego, As follows: That any liability under the bond of Olleigh Malcolm Cleaves executed by the said Olleigh Malcolm Cleaves and the National Surety Corporation to The City of San Diego, dated March 5, 1938, for any acts of said Olleigh Malcolm Cleaves in the performance of his duty as License Collector, on and after March 1, 1939, be considered as not covered by the terms of said bond; and that from and after said date of March 1, 1939, said National Surety Corporation as surety, be released from future liability for any act committed by the said Olleigh Malcolm Cleaves subsequent to said date. Approved as to form by J.H.McKINNEY

RESOLUTION NO. 69192

BE IT RESOLVED by the Council of the City of San Diego, as follows: That any liability under the bond of Francis S. Firkins executed by the said Francis S. Firkins and the National Surety Corporation to The City of San Diego, dated March 14, 1938, for any acts of said Francis S. Firkins in the performance of his duty as License Collector, on and after March 1, 1939, be considered as not covered by the terms of said bond; and that from and after said date of March 1, 1939, said National Surety Corporation as surety, be released from future liability for any act committed by the said Francis S. Firkins subsequent to said date.

Approved as to form by J.H.McKINNEY

RESOLUTION NO. 69193

BE IT RESOLVED by the Council of the City of San Diego, as follows: That any liability under the bond of Robert S. Jump executed by the said Robert S Jump and the National Surety Corporation to The City of San Diego, dated March 19, 1938, for any acts of said Robert S. Jump in the performance of his duty as Jailor, Police Department, on and after March 11, 1939, be considered as not covered by the terms of said bond; and that from and after said date of March 11, 1939, said National Surety Corporation as surety, be released from future liability for any act committed by the said Robert S. Jump subsequent to said date.

Approved as to form by J.H.McKINNEY

RESOLUTION NO. 69194

BE IT RESOLVED by the Council of the City of San Diego, as follows: That any liability under the bond of Eldridge T. Osborne executed by the said Eldridge T. Osborne and the National Surety Corporation to The City of San Diego, dated March 19, 1938, for any acts of said Eldridge T. Usborne in the performance of his duty as Jailor, Police Department, on and after March 11, 1939, be considered as not covered by the terms of said bond; and that from and after said date of March 11, 1939, said National Surety Corporation as surety, be released from future liability for any act committed by the said Eldridge T. Osborne subsequent to said date. Approved as to form by J.H.McKINNEY

498

RESOLUTION NO. 69195

BE IT RESOLVED by the Council of the City of San Diego, as follows: That any liability under the bond of Moreland Read Stafford executed by the said Moreland Read Stafford and the National Surety Corporation to The City of San Diego, dated March 5, 1938, for any acts of said Moreland Read Stafford in the performance of his duty as License Collector, on and after March 1, 1939, be considered as not covered by the terms of said bond; and that from and after said date of March 1, 1939, said National Surety Corporation as surety, be released from future liability for any act committed by the said Moreland Read Stafford subsequent to said date. Approved as to form by J.H.McKINNEY

RESOLUTION NO. 69196

BE IT RESOLVED by the Council of the City of San Diego, as follows: That any liability under the bond of H. Bruce Weston executed by the said H. Bruce Weston and the National Surety Corporation to The City of San Diego, dated March 19, 1938, for any acts of said H. Bruce Weston in the performance of his duty as Jailor, Police Department, on and after March 11, 1939, be considered as not covered by the terms of said bond; and that from and after said date of March 11, 1939, said National Surety Corporation as surety, be released from future liability for any act committed by the said H. Bruce Weston subsequent to said date.

Approved_as_to_form_by_J.H.McKINNEY

RESOLUTION NO. 69197

BE IT RESOLVED by the Council of the City of San Diego, as follows: That any liability under the bond of A.F.Crowell executed by the said A.F.Crowell and the Maryland Casualty Company to The City of San Diego, dated March 24, 1938, for any acts of said A.F.Crowell in the performance of his duty as Keeper, Savage Dam, on and after April 3, 1939, be considered as not covered by the terms of said bond, and that from and after said date of April 3, 1939, said Maryland Casualty Company as surety, be released from future liability for any act committed by the said A.F. Crowell subsequent to said date. Approved as to form by J.H.McKINNEY.

RESOLUTION OF INTENTION NO. 69198 Union Street

BE IT RESOLVED By the Council of The City of San Diego, that the public interest and convenience of said City require the closing up of a portion of the street hereinafter mentioned; and

BE IT FURTHER RESOLVED, that it is the intention of said Council to order the closing of the portion of UNION STREET adjacent to Lots 5 and 6, Block 150, Middletown, described as follows:

Beginning at the point of intersection of the northwesterly line of Upas Street as it now exists, with the northeasterly line of Union Street; thence northwesterly along the northeasterly line of Union Street to the northwesterly line of Lot 5, Block 150, Middletown, according to map thereof made by John E. Jackson, C.E., in January 1874; thence southwesterly along the southwesterly prolongation of the northwesterly line of said Lot 5 a distance of 29.0 feet to a point; thence southeasterly parallel to the northeasterly line of Union Street to a point distant 29.0 feet northwesterly from the southwesterly prolongation of the northwesterly line of Upas Street; thence southeasterly and easterly along the arc of a tangent curve concave northerly and having a radius of 29.0 feet to the point of beginning.

That it is not deemed necessary that any land be taken therefor.

That the exterior boundaries of the district of lands in said City to be affected by said work and improvement, and to be assessed to pay the damages, costs and expenses thereof, are described as follows:

Beginning at a point on the northwesterly line of Upas Street as it now exists, distant 50 feet northeasterly from the northeasterly line of Union Street; thence northwesterly parallel to the northeasterly line of Union Street to the northwesterly line of Lot 5, Block 150, Middletown; thence southwesterly along the northwesterly line of said Lot 5 and along the southwesterly prolongation of said line a distance of 85 feet to a point; thence southeasterly parallel to the northeasterly line of Union Street to an intersection with the northwesterly line of Upas Street; thence northeasterly along the northwesterly line of Upas Street to the point of beginning; excepting therefrom all public streets, roads, alleys, avenues and highways.

That THE SAN DIEGO SUN, a daily newspaper published and circulated, and of general circulation, in the said City of San Diego, be, and it is hereby designated as the newspaper in which the Director of Public Works of said City shall cause to be published, in the manner and form required by law, notice of the passage of this Resolution of Intention, and the said Director of Public Works is hereby directed to cause notices of the passage of this resolution to be posted in the manner and form required by law, and to cause a notice similar in substance to be published in said newspaper for a period of ten days in the manner required by law.

Passed and adopted by the said Council of the said City of San Diego, California, this 18th day of April, 1939, by the following vote, to-wit: YEAS - Councilmen: Crandall, Wansley, Housh, Fish, Siebert and Mayor Benbough. NAYS - None. ABSENT Councilman Stannard.

(SEAL)

(SEAL)

ATTEST: P.J.BENBOUGH Mayor of the City of San Diego, California J.M.ASHLEY City Clerk of The City of San Diego, California By CLARK M. FOOTE JR. Deputy I HEREBY CERTIFY that the above and foregoing resolution was passed by the Council

of the said City of San Diego, at the time and by the vote, above stated. J.M.ASHLEY City Clerk of The City of San Diego, California By CLARK M. FOOTE JR.

Deputy

RESOLUTION NO. 69199

SPECIAL ASSESSMENT PROCEEDINGS FOR THE IMPROVEMENT OF

THE ALLEY IN BLOCK 53, UNIVERSITY HEIGHTS.

499

WHEREAS, this Council did by its Resolution No. 68978, do and determine all the things required by Sections 2 and 13 of the "Special Assessment Investigation and Majority Protest Act of 1931"; and

WHEREAS, the owners of more than fifteen per cent of the area of the proposed assessment district, as described in said Resolution No. 68978, did by their return post cards demand the investigation provided for by said Act, NOW, THEREFORE,

BE IT RESOLVED, By this Council that it be, and it is hereby determined that the owners of more than fifteen per cent of the area of said assessment district by their return post cards did demand the making of the investigation as provided by said Act. BE IT FURTHER RESOLVED, that the City Engineer of said City be, and he is hereby

authorized and directed to prepare a written report upon the proposed improvement of the ALLEY IN BLOCK 53, UNIVERSITY HEIGHTS, between the north line of Monroe Avenue and the south line of Madison Avenue, in the City of San Diego, California, which report shall contain, in addition to the matters mentioned in Section 2 of said Act, the following information, to-wit:

A. Map, plat or diagram showing:

۰.,

1. The nature, location and extent of the improvement.

- 2. Each separate lot or parcel of land to be assessed.
- The total estimated improvement cost: Β.
 - 1. Incidental expenses to be separately shown.

2. Cost of each class of construction must be separately shown.

- C. Assessed value as per latest equalized County Assessment Roll. 1. Of each parcel to be assessed.
 - 2. The total assessed value of all lands to be assessed.

D. The total assessed value of improvements within the district.

Ε. Total true value of all lands to be assessed, determined as per Section 2 of said Act. F. The true value of each parcel of the lands to be assessed. G. The per parcel, and the total outstanding special assessments (exclusive of interestand penalties); showing: 1. Direct special assessments (as under 1911 Street Act). 2. Unpaid, levied advalorem special assessments. H. Unlevied advalorem special assessments which will be levied upon each parcel of land to be assessed to pay principal of bonds theretofore issued. 1. Estimated on each parcel of land to be assessed. 2. Total estimated amount of such special assessments upon all the lands to be assessed. Said estimates to be proportioned according to the assessed value on said last equalized assessment roll, and also proportioned according to zones (if any), and the percentages of such zones. I. Estimated direct and advalorem special assessments in all proceedings in which a resolution ordering work has been adopted, but assessment unlevied, showing: 1. Such estimates against each parcel of land to be assessed. 2. Total upon all the parcels of land to be assessed. The advalorem assessments to be computed in the manner provided in paragraph (i) of Section 3 of said Limitation Act. J. Estimated assessments to be levied in this proceeding as follows: 1. Estimated assessments upon each parcel of land to be assessed. 2. Total assessment to be levied upon all the lands to be assessed. Serial bonds to be issued to represent assessments of \$25.00 or over. Κ. 1. Number of years to run. 2. Actual rate of interest. The full report to be made in conformity with the provisions of the "Special Assessment Investigation, Limitation and Majority Protest Act of 1931," and particularly with Section 3 thereof, and delivered to the Council. Passed and adopted by the said Council of the said City of San Diego, California, this 18th day of April, 1939, by the following vote, to-wit: YEAS - Councilmen: Crandall, Wansley, Housh, Fish, Siebert and Mayor Benbough. NAYS - Councilmen: None. ABSENT Councilman: Stannard. ATTEST: P.J.BENBOUGH Mayor of the City of San Diego, California J.M.ASHLEY City Clerk of the City of San Diego, California By CLARK M. FOOTE JR. (SEAL) Deputy I HEREBY CERTIFY that the above and foregoing resolution was passed by the Counci of the said City of San Diego, at the time and by the vote, above stated. J.M.ASHLEY City Clerk of the City of San Diego, California By CLARK M. FOOTE JR. (SEAL) Deputy RESOLUTION NO. 69200 SPECIAL ASSESSMENT PROCEEDINGS FOR THE IMPROVEMENT OF THE ALLEY IN BLOCK 174, UNIVERSITY HEIGHTS. WHEREAS, this Council did by its Resolution No. 68957, do and determine all the things required by Sections 2 and 13 of the "Special Assessment Investigation, Limitation and Majority Protest Act of 1931"; and WHEREAS, the owners of more than fifteen per cent of the area of the proposed assessment district, as described in said Resolution No. 68957, did by their return post cards demand the investigation provided for by said Act, NOW, THEREFORE, BE IT RESOLVED By this Council that it be, and it is hereby determined that the owners of more than fifteen per cent of the area of said assessment district by their return post cards did demand the making of the investigation as provided by said Act. BE IT FURTHER RESOLVED, that the City Engineer of said City be, and he is hereby authorized and directed to prepare a written report upon the proposed improvement of the ALLEY IN BLOCK 174, UNIVERSITY HEIGHTS, between the south line of Polk Avenue and the north line of Lincoln Avenue, and the northerly half of LINCOLN AVENUE, between the east line of Alabama Street and the west line of Mississippi Street, in the City of San Diego, California, which report shall contain, in addition to the matters mentioned in Section 2 of said Act,

المرياد الجرائع المسادية الما

the following information, to-wit:

500

A. Map, plat or diagram showing:

1. The nature, location and extent of the improvement.

2. Each separate lot or parcel of land to be assessed.

B. The total estimated improvement cost:

1. Incidental expenses to be separately shown.

2. Cost of each class of construction must be separately shown.

C. Assessed value as per latest equalized County Assessment Roll.

1. Of each parcel to be assessed.

2. The total assessed value of all lands to be assessed.

- D. The total assessed value of improvements within the district.
- E. Total true value of all lands to be assessed, determined as per Section 2 of said Act.

F. The true value of each parcel of the lands to be assessed.

- G. The per parcel, and the total outstanding special assessments (exclusive of interest and penalties); showing:
 - . 1. Direct special assessments (as under 1911 Street Act).
 - 2. Unpaid, levied advalorem special assessments.
- H. Unlevied advalorem special assessments which will be levied upon each parcel of land to be assessed to pay principal of bonds theretofore issued.

1. Estimated on each parcel of land to be assessed.

- 2. Total estimated amount of such special assessments upon all the lands to be assessed. Said estimates to be proportioned according to the assessed value on said last equalized assessment roll, and also proportioned according to zones (if any), and the percentages of such zones.
- I. Estimated direct and advalorem special assessments in all proceedings in which a resolution ordering work has been adopted, but assessment unlevied, showing:
 - 1. Such estimates against each parcel of land to be assessed.
 - 2. Total upon all the parcels of land to be assessed. The advalorem assessments to be computed in the manner provided in paragraph (i) of Section <u>3 of said Limitation Act</u>

J. Estimated assessments to be levied in this proceeding as follows: 1. Estimated assessments upon each parcel of land to be assessed. 2. Total assessment to be levied upon all the lands to be assessed. K. Serial bonds to be issued to represent assessments of \$25.00 or over. 1. Number of years to run. 2. Actual rate of interest. The full report to be made in conformity with the provisions of the "Special Assessment Investigation, Limitation and Majority Protest Act of 1931," and particularly with Section 3 thereof, and delivered to the Council. Passed and adopted by the said Council of the said City of San Diego, California, this 18th day of April, 1939, by the following vote, to-wit: YEAS - Councilmen: Crandall, Wansley, Housh, Fish, Siebert and Mayor Benbough. NAYS - Councilmen: None. ABSENT Councilman: Stannard ATTEST: P.J.BENBOUGH Mayor of the City of San Diego, California (SEAL) J.M.ASHLEY City Clerk of the City of San Diego, California By CLARK M. FOOTE JR. Deputy I HEREBY CERTIFY that the above and foregoing resolution was passed by the Council of the said City of San Diego, at the time and by the vote, above stated. J.M.ASHLEY City Clerk of the City of San Diego, California By CLARK M. FOOTE JR. Deputy (SEAL) RESOLUTION NO. 69201 APPOINTING TIME AND PLACE FOR HEARING PROTESTS, AND DIRECTING CLERK TO GIVE NOTICE OF SAID HEARING San Diego Lighting District No. 1 WHEREAS, the City Engineer of the City of San Diego, California, having made and filed on the 14th day of April, 1939, with the Clerk of the Council of said City of San Diego, a report, in writing, as required by Resolution of Intention No. 69102, adopted by said Council on the 28th day of March, 1939, and on file in the office of the City Clerk of said City, and said Clerk having presented the said report to said Council for consideration, and said report appearing in all particulars to be in the form and substance required by law, NOW, THEREFORE, BE IT RESOLVED, by the Council of the City of San Diego as follows: That Tuesday, the 16th day of May, 1939, at 10:00 o'clock in the forenoon of said day, and the Council Chamber on the third floor of the City Hall, in said City of San Diego be, and the same hereby are, appointed as the time and place for hearing protests in relation to the following proposed improvement, to-wit: The furnishing of electric current for the lighting of the ornamental street lights located on the following streets, in the City of San Diego, California, to-wit: India Street, between Ivy Street and Broadway; Columbia Street, between Beech Street and Broadway; State Street, between Elm Street and Broadway; Union Street, between B Street and Broadway; Front Street, between B Street and Broadway; First Avenue, between Beech Street and Broadway; Second Avenue, between B Street and Broadway; Third Avenue, between A Street and Market Street; Fourth Avenue, between Ivy Street and Market Street; Fifth Avenue, between Laurel Street and K Street; Sixth Avenue, between A Street and Island Avenue; Seventh Avenue, between Beech Street and F Street; Eighth Avenue, between Beech Street and Market Street; Ninth Avenue, between B Street and Market Street; Tenth Avenue, between B Street and Market Street; Eleventh Avenue, between B Street and Market Street; Twelfth Avenue, between Russ Boulevard and Imperial Avenue; Sixteenth Street, between C Street and the south line of Sherman's Addition; Ash Street, between Seventh Avenue and Eighth Avenue; A Street, between India Street and Eighth Avenue; B Street, between Kettner Boulevard and Twelfth Avenue; C Street, between Kettner Boulevard and Twelfth Avenue; Broadway, between Pacific Highway and Sixteenth Street; E Street, between India Street and Sixteenth Street; F Street, between Columbia Street and Sixteenth Street;

Market Street, between the east line of State Street produced south and Sixteenth Street; Imperial Avenue, between National Avenue and Thirteenth Street; and National Avenue, between Twelfth Avenue and Sixteenth Street.

National Avenue, between inerion Avenue and Sixteenth Street,

Such furnishing of electric current shall be for the period of one year from and including July 1, 1939, to-wit, to and including June 30, 1940.

And said Clerk of said Council is hereby directed to cause to be conspicuously posted along all streets and parts of streets and other public places and rights of way owned or held by said City where any work or improvement described in said Resolution of Intention is to be done or made, notices of the passage of said Resolution of Intention and of the filing of said report, in the manner and in the form required by law, and shall also cause a notice similar in substance to be published by two consecutive insertions in The San Diego Sun, a daily newspaper published and circulated in the City of San Diego, said newspaper being hereby designated by said Council for that purpose.

And said Clerk is hereby further directed to post and publish the said notice, as above provided, at least ten days before the date set for the hearing of said protests. Passed and adopted by the said Council of the said City of San Diego, California, this 18th day of April, 1939, by the following vote, to-wit: YEAS - Councilmen: Crandall, Wansley, Housh, Fish, Siebert and Mayor Benbough. NAYS - Councilmen: None. ABSENT Councilman: Stannard.

(SEAL)

ATTEST: P.J.BENBOUGH Mayor of The City of San Diego, California. J.M.ASHLEY City Clerk of The City of San Diego, California. By CLARK M. FOOTE JR.

Deputy.

5:01

502 I HEREBY CERTIFY that the above and foregoing resolution was passed by the Council of the said City of San Diego, at the time and by the vote, above stated. J.M.ASHLEY City Clerk of The City of San Diego, California. (SEAL) By CLARK M. FOOTE JR. Deputy RESOLUTION OF AWARD NO. 69202 Talmadge Park Lighting District No. 3 RESOLVED, that the Council of the City of San Diego, California, having in open session on the 4th day of April, 1939, opened, examined and publicly declared all sealed proposals or bids offered for doing the following work, to-wit: The furnishing of electric current for the lighting of the ornamental street lights located on: 44th Street, between the southerly line of Talmadge Park Unit 3 and its termination in Highland Avenue; Highland Avenue, between the southerly line of Talmadge Park Unit 3 and its termination in 44th Street; 45th Street, between the northerly line of Monroe Avenue and the southerly line of Lot 464, Talmadge Park Unit 3; Max Drive, for its entire length; Monroe Avenue, between Fairmount Avenue and 47th Street; 47th Street, between Monroe Avenue and the northerly line of Talmadge Park Unit 3; Norma Drive, for its entire length; Constance Drive, for its entire length; Natalie Drive, for its entire length; Adams Avenue, between Natalie Drive and the easterly line of Talmadge Park Unit No. 3, produced southerly. Such furnishing of electric current shall be for a period of one year from and including April 1, 1939, to-wit, to and including March 31, 1940. All of said work shall be done strictly in accordance with the plans and specifications contained in the report of the City Engineer of said City, being document entitled, "Engineer's Report and Assessment for Talmadge Park Lighting District No. 3," filed January 23, 1939, in the office of the City Clerk of said City. Said Council hereby rejects all of said proposals or bids, except the next herein mentioned, and hereby awards the contract for said work to the lowest responsible bidder, to-wit: To: San Diego Consolidated Gas & Electric Company, at the prices specified in its bid for said work, on file in the office of the Clerk of said City of San Diego, to-wit: ONE THOUSAND THIRTY-THREE and 20/100 DOILARS (\$1,033.20). And said Council does hereby require and fix the sum of TWO HUNDRED FIFTY-NINE DOLLARS (\$259.00) as the penal sum of the undertaking to be given for the faithful perform-ance of the contract for the doing of said work. The Clerk of said City of San Diego is hereby directed to serve written notice upon the said San Diego Consolidated Gas & Electric Company, the bidder depositing the said lowest responsible bid, that the contract has been awarded to said bidder, for the doing of said work. AND BE IT FURTHER RESOLVED, that a majority of the members of the Council of said City of San Diego be, and they are, authorized and directed to enter into said contract with said San Diego Consolidated Gas & Electric Company on behalf of said City of San Diego. Passed and adopted by the said Council of the said City of San Diego, California, this 18th day of April, 1939, by the following vote, to-wit: YEAS - Councilmen Crandall, Wansley, Housh, Fish, Siebert and Mayor Benbough NAYS - Councilmen None. ABSENT Councilman Stannard ATTEST: P.J.BENBOUGH Mayor of the City of San Diego, California (SEAL) J.M.ASHLEY City Clerk of the City of San Diego, California By CLARK M. FOOTE JR. Deputy I HEREBY CERTIFY that the above and foregoing resolution was passed by the Council of the said City of San Diego, at the time and by the vote, above stated. J.M.ASHLEY City Clerk of the City of San Diego, California By CLARK M. FOOTE JR. (SEAL) Deputy RESOLUTION NO. 69203 of San Diego, as follows:

BE IT RESOLVED by the Council of the City

That Councilman Wesley C. Crandall and City Engineer Hans W. Jorgensen are hereby authorized to request the Beach Erosion Committee to come to San Diego to study the local condition.

RESOLUTION NO. 69204

BE IT RESOLVED by the Council of the City of San Diego, as follows: That the City Attorney and the City Engineer are hereby instructed to make such engineering studies and draw up such legal documents as are necessary, so that land in Torrey Pines Fark now occupied by cottages may be withdrawn from the Park.

RESOLUTION NO. 69205

BE IT RESOLVED by the Council of the City of San Diego, as follows: That the City Manager is hereby instructed to inform our United States Senator and representatives of the effect of the proposed measure upon participation in W.P.A.; regarding the telegram to the Manager from Paul V. Betters of the U.S. Conference of Mayors.

RESOLUTION NO. 69206

BE IT RESOLVED by the Council of the City of San Diego, as follows: That the City Manager is hereby authorized to take the necessary steps to secure and attach to the new Police Headquarters and Jail Building a suitable placque; placing there on the names of Federal and City officials responsible for its construction; the Manager to be permitted to eliminate the names from said placque of anyone who may request him to do so.

RESOLUTION NO. 69207

BE IT RESOLVED by the Council of the City of San Diego, as follows: That the request of the North San Diego Chamber of Commerce to use a recreational area in conjunction with its Fiesta is hereby referred to the City Manager and the Recreation Department, with power to act.

RESOLUTION NO. 69208


WHEREAS, Councilman Bruce R. Stannard has been stricken by illness, and WHEREAS, his health and well being are matters of grave concern to his colleagues on the Council,


THERÉFORE, BE IT RESOLVED that the Mayor and Council of the City of San Diego hereby extends its deepest sympathy to Councilman Stannard, and earnestly hopes for a rapid and complete recovery from his illness.

I HEREBY CERTIFY that the above and foregoing is a full, true and correct copy of Resolutions Nos. 69176 to 69208 inclusive of the Resolutions of the City of San Diego, California, as passed and adopted on the 18th day of April, 1939. J.M.ASHLEY

City Clerk of the City of San Diego, California

Helen m. Willig ____Deputy By____





.

