RESOLUTION NO. 70989

That the protest of Sadie I. Hammond, filed in the office of the City Clerk on February 9, 1940 under Document No. 318254, the protest of M. McConnell, filed in the office of the City Clerk on March 5, 1940 under Document No. 318733, the protest of Elizabeth Hay, filed in the office of the City Clerk on February 14, 1940 under Document No. 318340, and the protest of Walter M.Irwin, et al, filed in the office of the City Clerk on March 19,1940, under Document No. 319044, against the Engineer's estimate on the cost for the proposed work of improving the ALLEY IN BLOCK 61, RESUBDIVISION OF BLOCKS 39 and 56 NORMAL HEIGHTS, between the north line of Madison Avenue and the south line of the east and west alley in said Block 61, be and they are hereby sustained. The proceedings for said work be and they are hereby abandoned.

RESOLVED by the Council of the City of San Diego, as follows:
That the protest of Helen I.W.Lovelace, filed in the office of the City Clerk on February 26, 1940 under Document No. 318547, the protest of Eliza Long, filed in the Office of the City Clerk on March 9, 1940, under Document No. 318827, the protest of Eleanore A. Luitjens, filed in the office of the City Clerk on March 11, 1940 under Document No. 318838 the protest of Clara M. Griffin, filed in the office of the City Clerk on March 11, 1940, under Document No. 318869, the protest of Otto Geilenfeldt, filed in the office of the City Clerk on March 18, 1940 under Document No. 319001, against the Engineer's estimate on the cost for the proposed work of improving the ALLEY IN BLOCK 6, WILSHIRE PLACE, between the north line of El Cajon Boulevard and the south line of Meade Avenue, be and they are hereby

RESOLUTION NO. 70991
BE IT RESOLVED by the Council of the City of San Diego, as follows:
The City Attorney is hereby authorized and directed to prepare and submit to the Council a resolution declaring that the proposed improvement of the ALLEY IN BLOCK 6, WILSHIRE PLACE in said City, between the north line of El Cajon Boulevard and the south line of Meade Avenue, feasible and that the lands to be assessed therefor will be able to carry the burden of such proposed assessment.

denied, and all other protests are denied.

RESOLUTION NO. 70992 KENSINGTON MANOR LIGHTING DISTRICT NO.1

BE IT RESOLVED by the Council of the City of San Diego, as follows:

That the proposed assessment of the total amount of the costs and expenses of the work or improvement of furnishing electric current for the lighting of KENSINGTON DRIVE, CANTERBURY DRIVE, SUSSEX DRIVE, WESTMINSTER TERRACE, NORFOLK TERRACE, ROCHESTER ROAD, LYMER DRIVE, MARLBOROUGH DRIVE, EDGEWARE ROAD, HEMPSTEAD CIRCLE, HILLDALE ROAD, MIDDLESEX DRIVE, BEDFORD DRIVE, HASTINGS ROAD, BRISTOL ROAD, ROXBURY ROAD, BRAEBURN ROAD, PALISADES ROAD and RIDGEWAY, within the limits and as particularly described in Resolution of Intention No. 70723, adopted by the Council of said City on January 30, 1940, made and filed with the Clerk of said Council by the City Engineer of said City of San Diego, and which said proposed assessment is contained in the document entitled, "Engineer's Report and Assessment for Kensington Manor Lighting District No. 1," filed in the office of said City Clerk February 14, 1940, be, and the same is hereby confirmed.

BE IT FURTHER RESOLVED, that the report of said City Engineer, heretofore made and

filed with the Clerk of said Council, being contained in said document hereinabove referred to, be, and the same is hereby adopted as a whole.

RESOLVED by the Council of the City of San Diego, as follows:

Permission is hereby granted to Paalo Quinci, 2441 Columbia Street, to construct a bath room in connection with the existing residence on Lot 3 Block 73 Middletown in Zone C, with a side yard of 3 feet, a rear yard of 4 feet and with a lot coverage of 60 per cent.

Variance to the restrictions of Section 8a of Ordinance No. 8924, as amended, be and it is granted on the property mentioned above.

RESOLUTION NO. 70994

BE IT RESOLVED by the Council of the City of San Diego, as follows:

Permission is hereby granted to H.E.Aston, 1716 Monroe Avenue, to erect an apartement over a garage on the east 70 feet of Lots 21 to 24 Block 45 University Heights, in Zone R-4, with a side yard of 4 feet, a rear yard of 0 feet and with a lot coverage of 50 per cent. Variance to the restrictions of Section 8a of Ordinance No. 8924, as amended, be and it is hereby granted on the property mentioned above.

RESOLUTION NO. 70995
BE IT RESOLVED by the Council of the City of San Diego, as follows:
The petition of Wm. H. Wilson, 4058 - 3rd Avenue, for suspension of Setback Ordinance No. 13163, to permit the construction of a duplex on Lot 5 Block 8 Nutt's Addition not closer to the property line on First Avenue than 9 feet 6 inches, be and it is hereby denied.

RESOLUTION NO. 70996

BE IT RESOLVED by the Council of the City of San Diego, as follows:

Permission is hereby granted to Hillcrest Women's Club, by Harriet Miller, president, to install a double-face sign with the word HILLCREST illuminated with Zeon tubing over University Avenue, between Fourth and Fifth Avenues, with the understanding that the install ation will meet with the approval of the Building Department, and subject to approval of the City Attorney as to liability which might accrue through erection and maintenance.

R E S O L U T I O N NO. 70997

BE IT RESOLVED by the Council of the City of San Diego, as follows:

It is hereby determined that the Pound shall continue to be operated by the San Diego Humane Society, with the stipulation that program for sound proofing of the premises be carried into effect.

Resolutions - Book # 63

RESOLUTION NO. 70989

BE IT RESOLVED by the Council of the City of San Diego, as follows:

That the protest of Sadie I. Hammond, filed in the office of the City Clerk on
February 9, 1940 under Document No. 318254, the protest of M. McConnell, filed in the office
of the City Clerk on March 5, 1940 under Document No. 318733, the protest of Elizabeth Hay,
filed in the office of the City Clerk on February 14, 1940 under Document No. 318340, and
the protest of Walter M.Irwin, et al, filed in the office of the City Clerk on March 19,1940,
under Document No. 319044, against the Engineer's estimate on the cost for the proposed work
of improving the ALLEY IN BLOCK 61, RESUBDIVISION OF BLOCKS 39 and 56 NORMAL HEIGHTS, between the north line of Madison Avenue and the south line of the east and west alley in said
Block 61, be and they are hereby sustained. The proceedings for said work be and they are
hereby abandoned.

RESOLVED by the Council of the City of San Diego, as follows:
That the protest of Helen I.W.Lovelace, filed in the office of the City Clerk on
February 26, 1940 under Document No. 318547, the protest of Eliza Long, filed in the Office
of the City Clerk on March 9, 1940, under Document No. 318827, the protest of Eleanore A.
Luitjens, filed in the office of the City Clerk on March 11, 1940 under Document No. 318838,
the protest of Clara M. Griffin, filed in the office of the City Clerk on March 11, 1940,
under Document No. 318869, the protest of Otto Geilenfeldt, filed in the office of the City
Clerk on March 18, 1940 under Document No. 319001, against the Engineer's estimate on the
cost for the proposed work of improving the ALLEY IN BLOCK 6, WILSHIRE PLACE, between the
north line of El Cajon Boulevard and the south line of Meade Avenue, be and they are hereby
denied, and all other protests are denied.

RESOLUTION NO. 70991
BE IT RESOLVED by the Council of the City of San Diego, as follows:
The City Attorney is hereby authorized and directed to prepare and submit to the Council a resolution declaring that the proposed improvement of the ALLEY IN BLOCK 6, WILSHIRE PLACE in said City, between the north line of El Cajon Boulevard and the south line of Meade Avenue, feasible and that the lands to be assessed therefor will be able to carry the burden of such proposed assessment.

RESOLUTION NO. 70992 KENSINGTON MANOR LIGHTING DISTRICT NO.1

BE IT RESOLVED by the Council of the City of San Diego, as follows:

That the proposed assessment of the total amount of the costs and expenses of the work or improvement of furnishing electric current for the lighting of KENSINGTON DRIVE, CANTERBURY DRIVE, SUSSEX DRIVE, WESTMINSTER TERRACE, NORFOLK TERRACE, ROCHESTER ROAD, LYMER DRIVE, MARLBOROUGH DRIVE, EDGEWARE ROAD, HEMPSTEAD CIRCLE, HILLDALE ROAD, MIDDLESEX DRIVE, BEDFORD DRIVE, HASTINGS ROAD, BRISTOL ROAD, ROXBURY ROAD, BRAEBURN ROAD, PALISADES ROAD and RIDGEWAY, within the limits and as particularly described in Resolution of Intention No. 70723, adopted by the Council of said City on January 30, 1940, made and filed with the Clerk of said Council by the City Engineer of said City of San Diego, and which said proposed assessment is contained in the document entitled, "Engineer's Report and Assessment for Kensington Manor Lighting District No. 1," filed in the office of said City Clerk February 14, 1940, be, and the same is hereby confirmed.

BE IT FURTHER RESOLVED, that the report of said City Engineer, heretofore made and

filed with the Clerk of said Council, being contained in said document hereinabove referred to, be, and the same is hereby adopted as a whole.

RESOLUTION NO. 70993

BE IT RESOLVED by the Council of the City of San Diego, as follows:

Permission is hereby granted to Paalo Quinci, 2441 Columbia Street, to construct a bath room in connection with the existing residence on Lot 3 Block 73 Middletown in Zone C, with a side yard of 3 feet, a rear yard of 4 feet and with a lot coverage of 60 per cent.

Variance to the restrictions of Section 8a of Ordinance No. 8924, as amended, be and it is granted on the property mentioned above.

RESOLUTION NO. 70994

BE IT RESOLVED by the Council of the City of San Diego, as follows:

Permission is hereby granted to H.E.Aston, 1716 Monroe Avenue, to erect an apartement over a garage on the east 70 feet of Lots 21 to 24 Block 45 University Heights, in Zone R-4, with a side yard of 4 feet, a rear yard of 0 feet and with a lot coverage of 50 per cent. Variance to the restrictions of Section 8a of Ordinance No. 8924, as amended, be and it is hereby granted on the property mentioned above.

RESOLUTION NO. 70995

BE IT RESOLVED by the Council of the City of San Diego, as follows:

The petition of Wm. H. Wilson, 4058 - 3rd Avenue, for suspension of Setback Ordinance No. 13163, to permit the construction of a duplex on Lot 5 Block 8 Nutt's Addition not closer to the property line on First Avenue than 9 feet 6 inches, be and it is hereby denied.

RESOLUTION NO. 70996

BE IT RESOLVED by the Council of the City of San Diego, as follows:

Permission is hereby granted to Hillcrest Women's Club, by Harriet Miller, president, to install a double-face sign with the word HILLCREST illuminated with Zeon tubing over University Avenue, between Fourth and Fifth Avenues, with the understanding that the install ation will meet with the approval of the Building Department, and subject to approval of the City Attorney as to liability which might accrue through erection and maintenance.

R E S O L U T I O N NO. 70997

BE IT RESOLVED by the Council of the City of San Diego, as follows:

It is hereby determined that the Pound shall continue to be operated by the San Diego Humane Society, with the stipulation that program for sound proofing of the premises be carried into effect.

R E S O L U T I O N NO. 70998

BE IT RESOLVED by the Council of the City of San Diego, as follows:
That the Council does hereby find and declare that the attendance of the San
Diego High School Symphony Orchestra at the National Convention of Music Educators to be
held in Los Angeles March 30th to April 5th, 1940, and the playing by the San Diego High
School Orchestra over the Red network of the National Broadcasting Company in a coast to
coast half hour program on the night of March 30, 1940, are activities which will be instrumental in bringing visitors and new residents to the City of San Diego, and will be of
value in publicizing the advantages of San Diego as a residence and business city; and

BE IT FURTHER RESOLVED that the sum of \$200.00 be, and the same is hereby allocated from the "Council's Entertainment" item of the Promotional Advertising Fund of the City of San Diego as provided by Section 15 of Ordinance No. 1617 (New Series) of the ordinances of said City, to aid in defraying expenses of sending said San Diego High School Symphony Orchestra to the National Convention of Music Educators; with the understanding that bills will be presented after said orchestra returns from said convention.

RESOLUTION NO. 70999

BE IT RESOLVED by the Council of the City of San Diego, as follows:

The City Manager and City Attorney are hereby authorized and directed to prepare and submit an ordinance appropriating \$500.00 for the use of the Charter Revision Committee, up to the next Budget period.

RESOLUTION NO. 71000

BE IT RESOLVED by the Council of the City of San Diego, as follows:
The City Manager and City Engineer are hereby instructed to expedite the report
on the survey now being made in connection with sewage disposal, in which the City of La
Mesa desires to join by connecting its sewer system with the sewer system of the City of
San Diego.

RESOLUTION NO. 71001

BE IT RESOLVED by the Council of the City of San Diego, as follows:

An extension of time until March 18, 1940, is hereby granted to the Walter Ferem Company, 112 West 9th Street, Los Angeles, California, in which to complete its contract for sandblasting, painting and enameling the Chesterton Water Tank, in accordance with said contract on file in the office of the City Clerk under Document No. 317796.

RESOLUTION NO. 71002
BE IT RESOLVED by the Council of the City of San Diego, as follows:
The City Manager is hereby authorized and directed to arrange for an advertisement in the special edition of the San Diego Progress-Journal, and that the sum of \$45.00 be and it is hereby set aside in the "newspaper" item of the Advertising and Publicity Fund of the City of San Diego to cover said advertisement.

RESOLUTION OF AWARD NO. 71003 ALLEY BLOCK 55, UNIVERSITY HEIGHTS.

RESOLVED, that the Council of the City of San Diego, California, having in open session on the 12th day of March, 1940, opened, examined and publicly declared all sealed proposals or bids for the following work to be done and improvement to be made in said City, to-wit:

All the street work described in Resolution of Intention No. 70635, adopted by the Council on January 16, 1940, and on file in the office of the City Clerk of said City for the grading and paving of the ALLEY IN BLOCK 55, UNIVERSITY HEIGHTS, in the City of San Diego, California, within the limits and as particularly described in said Resolution of Intention.

For a particular description of the work reference is hereby made to said Resolution of Intention.

The costs and expenses of said work and improvement are to be assessed upon the district which is more particularly described in said Resolution of Intention.

The said Council determined that serial bonds extending over a period ending nine years from the second day of January next succeeding the fifteenth day of the next October following their date, bearing interest at the rate of six per cent. per annum, shall be issued to represent assessments of twenty-five dollars or more for the expenses of said work and improvement, as provided by the Improvement Act of 1911, and amendments thereto.

For further particulars, reference is hereby made to said Resolution of Intention Said Council hereby rejects all of said proposals or bids, except the next herein mentioned, and hereby awards the contract for said work or improvement to the lowest, regular responsible bidder, to-wit: To V.R.DENNIS, an individual doing business under the firm name of V.R.DENNIS CONSTRUCTION COMPANY, at the prices named in his bid, for said work, on file in the office of the Clerk of said City of San Diego, to-wit:

Excavation, per cubic yard, - - - - - - - - - \$ 0.50 Preparation of subgrade, per square foot, - - - - \$ 0.01 Pavement, per square foot, - - - - - \$ 0.138

The City Clerk of said City is hereby directed to cause a notice of this award to be published twice in the San Diego Union, a daily newspaper published and circulated in said City, and hereby designated for that purpose by said Council.

Passed and adopted by the said Council of the said City of San Diego, California, this 19th day of March, 1940, by the following vote, to-wit:

YEAS-Councilmen: Simpson, Weggenman, Housh, Fish, Knox, Flowers and Mayor Benhough

YEAS-Councilmen: Simpson, Weggenman, Housh, Fish, Knox, Flowers and Mayor Benbough NAYS-Councilmen: None

ABSENT-Councilmen: None

ATTEST: P.J.BENBOUGH

Mayor of the City of San Diego, California

FRED W. SICK
City Clerk of the City of San Diego, California
By AUGUST M. WADSTROM

Deputy.

I HEREBY CERTIFY that the above and foregoing resolution was passed by the Council of the said City of San Diego, at the time and by the vote, above stated.

FRED W. SICK
City Clerk of the City of San Diego, California
By AUGUST M. WADSTROM

By AUGUST M. WADSTROM
Deputy.

(SEAL)

(SEAL)

R E S O L U T I O N NO. 71004

BE IT RESOLVED by the Council of the City of San Diego, as follows: That the plans, drawings, typical cross-sections, profiles and specifications for the grading and paving of the ALLEY IN BLOCK 133, UNIVERSITY HEIGHTS, between the north line of Tyler Avenue and the south line of Van Buren Avenue, and TYLER AVENUE, between a line parallel to and distant 5.00 feet westerly from the southerly prolongation of the westerly line of the Alley in Block 133, University Heights, and a line parallel to and distant 30.00 feet easterly from said parallel line, in the City of San Diego, California, as prepared by the City Engineer of the City of San Diego and filed in the office of the City Clerk of said City on March 4, 1940, under Document No. 318680, be, and the same are hereby approved and adopted as the official plans, drawings, typical cross-sections, profiles and specifications for said work and improvement.

BE IT FURTHER RESOLVED, that that certain Plat No. 1769, showing the exterior boundaries of the district to be included in the assessment for the work and improvement upon the said streets hereinabove mentioned, be, and the same is hereby approved; and the City Clerk of said City is hereby directed to file said plat in the office of the City En-

gineer of said City.

RESOLUTION OF INTENTION NO.71005 ALLEY IN BLOCK 133, UNIVERSITY HEIGHTS, AND PORTION OF TYLER AVENUE.

RESOLVED, that it is the intention of the Council of the City of San Diego, California, to order the following work to be done and improvement to be made in said City, to-wit: That the ALLEY IN BLOCK 133, UNIVERSITY HEIGHTS, in said City, between the north line of Tyler Avenue and the south line of Van Buren Avenue, be graded, and the subgrade prepared and paved with a one and one-half inch asphalt concrete wearing surface laid upon

a two and one-half inch asphalt concrete base.

That the said work hereinbefore generally described on said ALLEY IN BLOCK 133, UNIVERSITY HEIGHTS, in said City, between the north line of Tyler Avenue and a line drawn westerly at right angles to the easterly line of said alley from a point thereon distant 260.00 feet northerly from the north line of Tyler Avenue, and between the south line of Van Buren Avenue and a line parallel to and distant 150.00 feet southerly from the south line of Van Buren Avenue, shall be done to the modified grades shown and indicated upon the plans, profiles and specifications hereinafter referred to, and to which reference is hereby made for the description of the grades at which the work is to be done.

That a portion of TYLER AVENUE, in said City, between a line parallel to and distant 5.00 feet westerly from the southerly prolongation of the westerly line of the Alley in Block 133, University Heights, and a line parallel to and distant 30.00 feet easterly from said parallel line, be graded, and the subgrade prepared with a one and one-half inch asphalt concrete wearing surface laid upon a two and one-half inch asphalt concrete base.

All of the said work hereinbefore generally described shall be constructed in the manner, at the locations, within the limits, of the materials, and of the dimensions as shown upon and in accordance with the plans, profiles, drawings, typical cross-sections and specifications therefor contained in Document No. 318680, on file in the office of the City Clerk of said City, and copies of which are on file in the office of the City Engineer of said City, and by this reference thereto all said plans, profiles, drawings, typical cross-

sections and specifications are made a part hereof. The said Council hereby determines and declares that serial bonds ahll be issued to represent each assessment of twenty-five dollars or more remaining unpaid after the full expiration of thirty days from the date of the warrant, to represent the expenses of said work and improvement. Said serial bonds shall extend over a period ending nine years from the second day of January next succeeding the fifteenth day of the next October following their date, and an even annual proportion of the principal sum thereof shall be payable by coupon on the second day of January every year after the fifteenth day of the next October following their date until the whole is paid. Said bonds shall bear interest at the rate of six per cent per annum, interest payable semi-annually by coupon, on all sums unpaid until the whole of said principal and interest are paid. Said bonds shall be issued and the principal and interest thereof shall be paid under and in pursuance of the Improvement Act of 1911, and amendments thereto.

That the contemplated work and improvement hereinbefore mentioned is in the opinion of said Council of more than local and ordinary public benefit, and the expenses of such work and improvement are made chargeable upon the district hereinafter described, and said Council does hereby declare said district to be the district benefited by said work and improvement, and to be assessed to pay the costs and expenses thereof. Said district is described as follows, to-wit: All that real property in the said City of San Diego included within the ex terior boundary lines of said district, as shown upon that certain plat No. 1769, indicating the exterior boundary lines of such district, which plat, approved by the Council, is on file in the office of the City Engineer of said City; excepting therefom all public streets, roads, alleys, avenue and highways. Reference is hereby made to said plat for a particular description of such district.

The Council in accordance with the provisions of Art. XII of the Charter of said City, have ascertained and declared by the adoption of Resolution No. 70977, adopted on the 12th day of March, 1940, that the prevailing rate of per diem wages paid by private employers in the said City of San Diego, for the same quality of service for a day of eight (8) hours for each craft, labor, typesof workman or mechanic needed to execute said work, is as follows:

Asphalt raker Asphalt spreader Asphalt spreader Asphalt spreader Auto mechanic Backfill machine operator Blacksmith Blacksmith Blademan Bricklayer Bricklayer Bricklayer Bricklayer Bulldozer operator Bulldozer operator Bulldozer operator Bulldozer operator Bulldozer operator Bulldozer Carpenter Bulldozer B		Per o hour day	Per nour
Asphalt spreader Auto mechanic Backfill machine operator Blacksmith Blademan Bricklayer Bricklayer Bulldozer operator Bulldozer operator Bulldozer operator Bulldozer operator Bulldozer operator Bulldozer Bulldozer operator Bulldozer Bul	Asphalt raker	\$ 5.00	\$ 0.625
Auto mechanic 6.00 0.75 Backfill machine operator 6.00 0.75 Blacksmith 6.00 0.75 Blademan 6.00 0.75 Bricklayer 12.00 1.50 Bricklayer tender 7.00 0.875 Bulldozer operator 6.00 0.75 Bulldozer operator over 50 HP 10.00 1.25 Carpenter 8.00 1.00 Caulker 6.00 0.75 Cement finisher 10.00 1.25 Clerk 6.00 0.75 Compressor operator 10.00 1.25 Concrete mixerman 7.00 0.875 Concrete spreader 5.00 0.625 Concrete tamper 5.00 0.625 Crane operator 9.00 1.125 Driller 7.00 0.875 Drills sharpener 6.00 0.75 Electrician 10.00 1.25			0.625
Backfill machine operator 6.00 0.75 Blacksmith 6.00 0.75 Blademan 6.00 0.75 Bricklayer 12.00 1.50 Bricklayer tender 7.00 0.875 Bulldozer operator 6.00 0.75 Bulldozer operator over 50 HP 10.00 1.25 Carpenter 8.00 1.00 Caulker 6.00 0.75 Cement finisher 10.00 1.25 Clerk 6.00 0.75 Compressor operator 10:00 1.25 Concrete mixerman 7.00 0.875 Concrete spreader 5.00 0.625 Concrete tamper 5.00 0.625 Crane operator 9.00 1.125 Driller 7.00 0.875 Drill sharpener 6.00 0.75 Electrician 10.00 1.25			
Blacksmith 6.00 0.75 Blademan 6.00 0.75 Bricklayer 12.00 1.50 Bricklayer tender 7.00 0.875 Bulldozer operator 6.00 0.75 Bulldozer operator over 50 HP 10.00 1.25 Carpenter 8.00 1.00 Caulker 6.00 0.75 Cement finisher 10.00 1.25 Clerk 6.00 0.75 Compressor operator 10:00 1.25 Concrete mixerman 7.00 0.875 Concrete spreader 5.00 0.625 Concrete tamper 5.00 0.625 Crane operator 9.00 1.125 Driller 7.00 0.875 Drillsharpener 6.00 0.75 Electrician 10.00 1.25			
Blademan 6.00 0.75 Bricklayer 12.00 1.50 Bricklayer tender 7.00 0.875 Bulldozer operator 6.00 0.75 Bulldozer operator over 50 HP 10.00 1.25 Carpenter 8.00 1.00 Caulker 6.00 0.75 Cement finisher 10.00 1.25 Clerk 6.00 0.75 Compressor operator 10:00 1.25 Concrete mixerman 7.00 0.875 Concrete tamper 5.00 0.625 Crane operator 9.00 1.125 Driller 7.00 0.875 Drills sharpener 6.00 0.75 Electrician 10.00 1.25		0.00	
Bricklayer 12.00 1.50 Bricklayer tender 7.00 0.875 Bulldozer operator 6.00 0.75 Bulldozer operator over 50 HP 10.00 1.25 Carpenter 8.00 1.00 Caulker 6.00 0.75 Cement finisher 10.00 1.25 Clerk 6.00 0.75 Compressor operator 10:00 1.25 Concrete mixerman 7.00 0.875 Concrete spreader 5.00 0.625 Concrete tamper 5.00 0.625 Crane operator 9.00 1.125 Driller 7.00 0.875 Drill sharpener 6.00 0.75 Electrician 10.00 1.25		6.00	
Bricklayer tender 7.00 0.875 Bulldozer operator 6.00 0.75 Bulldozer operator over 50 HP 10.00 1.25 Carpenter 8.00 1.00 Caulker 6.00 0.75 Cement finisher 10.00 1.25 Clerk 6.00 0.75 Compressor operator 10:00 1.25 Concrete mixerman 7.00 0.875 Concrete spreader 5.00 0.625 Concrete tamper 5.00 0.625 Crane operator 9.00 1.125 Driller 7.00 0.875 Drill sharpener 6.00 0.75 Electrician 10.00 1.25	Blademan	6.00	0.75
Bricklayer tender 7.00 0.875 Bulldozer operator 6.00 0.75 Bulldozer operator over 50 HP 10.00 1.25 Carpenter 8.00 1.00 Caulker 6.00 0.75 Cement finisher 10.00 1.25 Clerk 6.00 0.75 Compressor operator 10:00 1.25 Concrete mixerman 7.00 0.875 Concrete spreader 5.00 0.625 Concrete tamper 5.00 0.625 Crane operator 9.00 1.125 Driller 7.00 0.875 Drill sharpener 6.00 0.75 Electrician 10.00 1.25	Bricklayer	12.00	1.50
Bulldozer operator 6.00 0.75 Bulldozer operator over 50 HP 10.00 1.25 Carpenter 8.00 1.00 Caulker 6.00 0.75 Cement finisher 10.00 1.25 Clerk 6.00 0.75 Compressor operator 10:00 1.25 Concrete mixerman 7.00 0.875 Concrete spreader 5.00 0.625 Concrete tamper 5.00 0.625 Crane operator 9.00 1.125 Driller 7.00 0.875 Drill sharpener 6.00 0.75 Electrician 10.00 1.25	Bricklaver tender	7.00	0.875
Bulldozer operator over 50 HP 10.00 1.25 Carpenter 8.00 1.00 Caulker 6.00 0.75 Cement finisher 10.00 1.25 Clerk 6.00 0.75 Compressor operator 10:00 1.25 Concrete mixerman 7.00 0.875 Concrete spreader 5.00 0.625 Concrete tamper 5.00 0.625 Crane operator 9.00 1.125 Driller 7.00 0.875 Drill sharpener 6.00 0.75 Electrician 10.00 1.25			
Carpenter 8.00 1.00 Caulker 6.00 0.75 Cement finisher 10.00 1.25 Clerk 6.00 0.75 Compressor operator 10:00 1.25 Concrete mixerman 7.00 0.875 Concrete spreader 5.00 0.625 Concrete tamper 5.00 0.625 Crane operator 9.00 1.125 Driller 7.00 0.875 Drill sharpener 6.00 0.75 Electrician 10.00 1.25			
Caulker 6.00 0.75 Cement finisher 10.00 1.25 Clerk 6.00 0.75 Compressor operator 10:00 1.25 Concrete mixerman 7.00 0.875 Concrete spreader 5.00 0.625 Concrete tamper 5.00 0.625 Crane operator 9.00 1.125 Driller 7.00 0.875 Drill sharpener 6.00 0.75 Electrician 10.00 1.25			
Cement finisher 10.00 1.25 Clerk 6.00 0.75 Compressor operator 10:00 1.25 Concrete mixerman 7.00 0.875 Concrete spreader 5.00 0.625 Concrete tamper 5.00 0.625 Crane operator 9.00 1.125 Driller 7.00 0.875 Drill sharpener 6.00 0.75 Electrician 10.00 1.25			
Clerk 6.00 0.75 Compressor operator 10:00 1.25 Concrete mixerman 7.00 0.875 Concrete spreader 5.00 0.625 Concrete tamper 5.00 0.625 Crane operator 9.00 1.125 Driller 7.00 0.875 Drill sharpener 6.00 0.75 Electrician 10.00 1.25			
Compressor operator 10:00 1.25 Concrete mixerman 7.00 0.875 Concrete spreader 5.00 0.625 Concrete tamper 5.00 0.625 Crane operator 9.00 1.125 Driller 7.00 0.875 Drill sharpener 6.00 0.75 Electrician 10.00 1.25		10.00	
Concrete mixerman 7.00 0.875 Concrete spreader 5.00 0.625 Concrete tamper 5.00 0.625 Crane operator 9.00 1.125 Driller 7.00 0.875 Drill sharpener 6.00 0.75 Electrician 10.00 1.25	Clerk		0.75
Concrete mixerman 7.00 0.875 Concrete spreader 5.00 0.625 Concrete tamper 5.00 0.625 Crane operator 9.00 1.125 Driller 7.00 0.875 Drill sharpener 6.00 0.75 Electrician 10.00 1.25	Compressor operator	10:00	1.25
Concrete spreader \$5.00 0.625 Concrete tamper 5.00 0.625 Crane operator 9.00 1.125 Driller 7.00 0.875 Drill sharpener 6.00 0.75 Electrician 10.00 1.25	Concrete mixerman	7.00	0.875
Concrete tamper 5.00 0.625 Crane operator 9.00 1.125 Driller 7.00 0.875 Drill sharpener 6.00 0.75 Electrician 10.00 1.25		5.00	
Crane operator 9.00 1.125 Driller 7.00 0.875 Drill sharpener 6.00 0.75 Electrician 10.00 1.25			0.625
Driller 7.00 0.875 Drill sharpener 6.00 0.75 Electrician 10.00 1.25	• · · · · · · · · · · · · · · · · · · ·		
Drill sharpener 6.00 0.75 Electrician 10.00 1.25			7.755
Electrician 10.00 1.25			
Engineer, hoisting 10.00 1.25	Electrician	10.00	
	Engineer, hoisting	10.00	1.25

```
Engineer, asphalt plant
                                                10.00
                                                          1.25
                                                          0.75
                                                6.00
Finish machine operator
                                                6.00
Form setter
                                                          0.875
                                                 7.00
Jackhammer man
                                                          0.75
Kettleman, asphalt or lead
                                                6.00
                                                5.00
                                                          0.625
Laborer, common
                                                6.00
                                                          0.75
0.75
1.25
Materialman
Pipelayer
                                                6.00
Plumber
                                                10.00
Powderman
                                                6.00
                                                6.00
Pumpman
Reinforcing steel worker
                                               10.00
Road grader operator.
                                                6.00
Roller operator
                                               10.00
                                               10.00
Shovel operator, 1 yard and over
                                                          1.25
                                                8.00
                                                          1.00
Shovel operator, less than 1 yard
                                                          0.875
                                                7.00
Shovel fireman and watchman
Shovel oiler
                                                6.00
                                                5.00
                                                          0.625
Teamster
                                               10.00
Tractor operator, over 50 HP
                                                          0.75
0.75
1.25
0.68
Tractor operator, 50 HP and under
                                                6.00
                                               . 6.00
Timekeeper
Trenching machine operator
                                               10.00
                                               65.44
Truck driver, 15,500 lbs and under
Truck driver, over 15,500 lbs
                                                6.00
Watchman
                                                5.00
                                               11.00
Welder
                                                          1.375
                                                8.00
Skilled labor not above listed
                                                          1.00
```

Legal holidays, including Sundays and Saturdays where crafts work a five day week, and other overtime when permitted by law, to be paid for at the rate of time and one half.

NOTICE IS HEREBY GIVEN, that on Tuesday, the 16th day of April, 1940, at 10:00
o'clock A.M., in the Council Chamber of the City Hall of said The City of San Diego, any and all persons having any objections to the proposed work or improvement, to the grade at which said work is to be done, or to the extent of the district to be assessed to pay the costs and expenses of said proposed work or improvement, may appear before said Council and show cause why said proposed improvement should not be carried out in accordance with this Resolution.

That the Clerk of said City be, and he is hereby directed to cause this Resolution of Intention to be published twice in the San Diego Union, a daily newspaper published and circulated in said City, and hereby designated for that purpose by the Council.

That the Clerk of said City be, and is hereby directed to mail notice of the adoption of this Resolution of Intention, postage prepaid, to all persons owning real property proposed to be assessed, whose names and addresses appear on the last equalized County Assessment Roll, at his address as shown upon such roll, and to any person, whether owner in fee or having a lien upon, or legal or equitable interest in any land within said proposed district, who has filed his name and address and the designation of the land in which he is interested with the Clerk of said City, all in the time, form and manner required by law.

The Clerk of said City shall, upon completion of the mailing of said notices, file

with the City Council an affidavit setting forth time and manner of the compliance with the

above requirements for mailing such notices.

That the City Engineer of said City shall, after the adoption of this Resolution of Intention, cause to be conspicuously posted along the line of said contemplated work or improvement, at not more than three hundred feet in distance apart, but not less than three in all, notices of the passage of this Resolution of Intention, and when the work to be done is only upon an entire crossing or intersection, or any part thereof, he shall cause such notices to be conspicuously posted in front of each quarter block or irregular block liable to be assessed, and when the work is chargeable upon a district, he shall cause such notices to be conspicuously posted upon all open streets within such district at not more than three hundred feet in distance apart on each street so posted; all in the time, form and manner re quired by law; and thereupon said City Engineer shall cause to be filed in the office of the City Clerk of said City, an affidavit showing the posting of said notices of improvement. All of the herein proposed work shall be done in pursuance of an Act of the Legis-

lature of the State of California, designated as the "Improvement Act of 1911," approved April 7, 1911, and amendments thereto.

Passed and adopted by the said Council of the said City of San Diego, California, this 19th day of March, 1940, by the following vote, to-wit:

YEAS-Councilmen: Simpson, Weggenman, Housh, Fish, Knox, Flowers and Mayor Benbough NAYS-Councilmen: None

ABSENT-Councilmen: None

ATTEST: P.J.BENBOUGH Mayor of the City of San Diego, California FRED W. SICK City Clerk of the City of San Diego, California By AUGUSTM. WADSTROM

(SEAL)

Deputy. I HEREBY CERTIFY that the above and foregoing resolution was passed by the Council of the said City of San Diego, at the time and by the vote, above stated. FRED W. SICK

(SEAL)

City Clerk of the City of San Diego, California By AUGUST M. WADSTROM

Deputy.

 $\tt R$ E S O L U T I O N NO. 71006 BE IT RESOLVED by the Council of the City of San Diego, as follows: That the plans, drawings, typical cross-sections, profiles and specifications for the grading, paving and otherwise improving of the ALLEY IN BLOCK 25, RESUBDIVISION OF BLOCKS K AND L, TERALTA, in said City, between the north line of Orange Avenue and the south line of El Cajon Boulevard, as prepared by the City Engineer of the City of San Diego and filed in the office of the City Clerk of said City on March 4, 1940, under Document No. 318684, be, and the same are hereby approved and adopted as the official plans, drawings, typical crosssections, profiles and specifications for said work and improvement.

BE IT FURTHER RESOLVED that that certain Plat No. 1767, showing the exterior boundaries of the district to be included in the assessement for the work and improvement upon the said alley hereinabove mentioned, be, and the same is hereby approved; and the City Clerk of said City is hereby directed to file said plat in the office of the City Engineer of said

City.

RESOLUTION OF INTENTION NO. 71007

ALLEY IN BLOCK 25, RESUBDIVISION OF BLOCKS K AND L, TERALTA.

RESOLVED, that it is the intention of the Council of the City of San Diego, California, to order the following work to be done and improvement to be made in said City, towit:

That the ALLEY IN BLOCK 25, RESUBDIVISION OF BLOCKS K AND L, TERALTA, in said City, between the north line of Orange Avenue and the south line of El Cajon Boulevard, be graded, and the subgrade prepared; and that said alley be paved with a six inch pavement consisting of a three inch crushed stone sub-base, two inch asphalt concrete base and a one inch asphalt concrete wearing surface; and that a cement concrete sewer lateral and appurtenances, and cast iron water main, connections, fittings and appurtenances be constructed therein.

All of the said work hereinbefore generally described shall be constructed in the manner, at the locations, within the limits, of the materials, and of the dimensions as shown upon and in accordance with the plans, profiles, drawings, typical cross-sections and specifications therefor contained in Document No. 318684, on file in the office of the City Clerk of said City, and copies of which are on file in the office of the City Engineer of said City, and by this reference thereto all said plans, profiles, drawings, typical cross-sections

and specifications are made a part hereof.

The said Council hereby determines and declares that serial bonds shall be issued to represent each assessment of twenty-five dollars or more remaining unpaid after the full expiration of thirty days from the date of the warrant, to represent the expenses of said work and improvement. Said serial bonds shall extend over a period ending nine years from the second day of January next succeeding the fifteenth day of the next October following their date, and an even annual proportion of the principal sum thereof shall be payable by coupon on the second day of January every year after the fifteenth day of the next October following their date until the whole is paid. Said bonds shall bear interest at the rate of six per cent per annum, interest payable semi-annually by coupon, on all sums unpaid until the whole of said principal and interest are paid. Said bonds shall be issued and the principal and interest thereof shall be paid under and in pursuance of the Improvement Act of 1911, and amendments thereto.

That the contemplated work and improvement hereinbefore mentioned is in the opinion of said Council of more than local and ordinary public benefit, and the expenses of such work and improvement are made chargeable upon the district hereinafter described, and said Council does hereby declare said district to be the district benefited by said work and improvement, and to be assessed to pay the costs and expenses thereof. Said district is described as follows, to-wit: All that real property in the said City of San Diego included within the exterior boundary lines of said district, as shown upon that certain plat No. 1767, indicating the exterior boundary lines of such district, which plat, approved by the Council, is on file in the office of the City Engineer of said City; excepting therefrom all public streets, roads, alleys, avenue and highways. Reference is hereby made to said plat for a particular description of such district.

The Council in accordance with the provisions of Art. XII of the Charter of said City, have ascertained and declared by the adoption of Resolution No. 70976, adopted on the 12th day of March, 1940, that the prevailing rate of per diem wages paid by private employers in the said City of San Diego, for the same quality of service for a day of eight (8) hours for each craft, labor, type of workman or mechanic needed to execute said work, is as follows:

rait, labor, type of workman or mechanic	needed to execute	
	Per 8 hour day	Per hour
Asphalt raker	\$ 5.00	\$0.625
Asphalt spreader	5.00	0.625
Auto mechanic	6.00	0.75
Backfill machine operator	6.00	0.75
Blacksmith	6.00	0.75
Blademan	6.00	0.75
Bricklayer	12.00	1.50
Bricklayer tender	7.00	0.875
	6.00	
Bulldozer operator		0.75
Bulldozer operator over 50 HP	10.00	1.25
Carpenter	8.00	1.00
Caulker	6.00	0.75
Cement finisher	10.00	1.25
Clerk	6.00	· 0.75
Compressor operator	10.00	1.25
Concrete mixerman	7.00	0.875
Concrete spreader	5.00	0.625
Concrete tamper	5.00	0.625
Crane operator	9.00	1.125
Driller	7.00	0.875
Drill sharpener	6.00	0.75
Electrician	10.00	0.75 1.25
Engineer, hoisting	10.00	1.25
Engineer, asphalt plant	10.00	1.25
Finish machine operator	6.00	0.75
Form setter	6.00	0.75
Jackhammer man	7.00	0.875
Kettleman, asphalt or lead	6.00	0.75
Laborer, common	5.00	0.625
Materialman	6.00	0.75
	6.00	
Pipelayer		0.75
Plumber	10.00	1.25
Powderman	6.00	0.75
Pumpman	6.00	0.75
Reinforcing steel worker	10.00	1.25
Road grader operator	6.00	0.75
Roller operator	10.00	1.25
Shovel operator, 1 yard and over	10.00	1.25
Shovel operator, less than 1 yard	8.00	1.00
Shovel fireman and watchman	7.00	0.875
Shovel oiler	6.00	0.75
Teamster	5.00	0.625
Tractor operator, over 50 HP	10.00	1.25
Tractor operator, 50 HP and under	6.00	o•75
Timekeeper	6.00	0.75
Trenching machine operator	10.00	1.25
Truck driver, 15,500 lbs and under	5.44	ō.68
Truck driver, over 15,500 lbs	6.00	0.75
Watchman	5.00	0.625
Welder	11.00	1.375
Skilled labor not above listed	8.00	1.00
PETETOG TODOL HOU GOOD TIPOCG	0.00	1.00

Legal holidays, including Sundays and Saturdays where crafts work a five day week, and other overtime when permitted by law, to be paid for at the rate of time and one half.

NOTICE IB HEREBY GIVEN, that on Tuesday, the 16th day of April, 1940, at 10:00 o'clock A.M., in the Council Chamber of the City Hall of said The City of San Diego, any and all persons having any objections to the proposed work or improvement, to the grade at which said work is to be done, or to the extent of the district to be assessed to pay the costs and expenses of said proposed work or improvement, may appear before said Council and show cause why said proposed improvement should not be carried out in accordance with this Resolution.

That the Clerk of said City be, and he is hereby directed to cause this Resolution of Intention to be published twice in the San Diego Union, a daily newspaper published and

circulated in said City, and hereby designated for that purpose by the Council.

That the Clerk of saidCity Be, and is hereby directed to mail notice of the adoption of this Resolution of Intention, postage prepaid, to all persons owning real property proposed to be assessed, whose names and addresses appear on the last equalized County Assessment Roll, at his address as shown upon such roll, and to any person, whether owner in fee or having a lien upon, or legal or equitable interest in any land within said proposed district, who has filed his name and address and the designation of the land in which he is interested with the Clerk of said City, all in the time, form and manner required by law.

The Clerk of said City shall, upon completion of the mailing of said notices, file with the City Council an affidavit setting forth time and manner of the compliance with the

above requirements for mailing such notices.

That the City Engineer of said City shall, after the adoption of this Resolution of Intention, cause to be conspicuously posted along the line of said contemplated work or improvement, at not more than three hundred feet in distance apart, but not less than three in all, notices of the passage of this Resolution of Intention, and when the work to be done is only upon an entire crossing or intersection, or any part thereof, he shall cause such notices to be conspicuously posted in front of each quarter block or irregular block liable to be assessed, and when the work is chargeable upon a district, he shall cause such notices to be conspicuously posted upon all open streets within such district at not more than three hundred feet in distance apart on each street so posted; all in the time, form and manner required by law; and thereupon said City Engineer shall cause to be filed in the office of the City Clerk of said City, an affidavit showing the posting of said notices of improvement.

All of the herein proposed work shall be done in pursuance of an Act of the Legislature of the State of California, designated as the "Improvement Act of 1911," approved

April 7, 1911, and amendments thereto.

Passed and adopted by the said Council of the said City of San Diego, California, this 19th day of March, 1940, by the following vote, to-wit:

YEAS-Councilmen: Simpson, Weggenman, Housh, Fish, Knox, Flowers and Mayor Benbough

NAYS-Councilmen: None ABSENT-Councilmen: None

ATTEST: P.J.BENBOUGH

Mayor of the City of San Diego, California

FRED W. SICK

City Clerk of the City of San Diego, California

By AUGUST M. WADSTROM

(SEAL)

I HEREBY CERTIFY that the above and foregoing resolution was passed by the Council of the said City of San Diego, at the time and by the vote, above stated.

FRED W. SICK

(SEAL)

City Clerk of the City of San Diego, California
By AUGUST M. WADSTROM

Deputy.

R ESOLUTION NO. 71008
DIRECTING NOTICE INVITING SEALED PROPOSALS. TALMADGE
PARK LIGHTING DISTRICT NO. 3.

PARK LIGHTING DISTRICT NO. 3.

BE IT RESOLVED by the Council of the City of San Diego, California, as follows:

That the City Clerk of the City of San Diego, California, be, and he hereby is,

directed to publish for two days, in the newspaper hereinafter designated, in the manner and

form required by law, notice inviting sealed proposals or bids for doing all of the following

work, to-wit:

The furnishing of electric current for the lighting of the ornamental street lights

located on:
44TH STREET, between the southerly line of Talmadge Park Unit 3 and its termination

in Highland Avenue;
HIGHLAND AVENUE, between the southerly line of Talmadge Park Unit 3 and its termination in 44th Street;

45TH STREET, between the northerly line of Monroe Avenue and the southerly line of

Lot 464, Talmadge Park Unit 3;

MAX DRIVE, for its entire length;

MONROE AVENUE, between Fairmount Avenue and 47th Street;

47TH STREET, between Monroe Avenue and the northerly line of Talmadge Park Unit 3; NORMA DRIVE, for its entire length;

CONSTANCE DRIVE, for its entire length; NATALIE DRIVE, for its entire length; and

ADAMS AVENUE, between Natalie Drive and the easterly line of Talmadge Park Unit No. 3, produced southerly.

Such furnishing of electric current shall be for a period of one year from and in-

cluding April 1, 1940, to-wit, to and including March 31, 1941.

All of said work shall be done strictly in accordance with the plans and specifications contained in the report of the City Engineer of said City, being document entitled, "Engineer's Report and Assessment for Talmadge Park Lighting District No. 3," filed February 3, 1940, in the office of the City Clerk of said City.

That THE SAN DIEGO UNION, a daily newspaper, published and circulated and of general circulation in said City of San Diego, is hereby designated as the newspaper in which said notice inviting sealed proposals for doing the said work, shall be published, in the manner and form and by the persons required by law.

and form, and by the persons required by law.

Passed and adopted by the said Council of the said City of San Diego, California,

this 19th day of March, 1940, by the following vote, to-wit:

YEAS Councilmen: Simpson, Weggenman, Housh, Fish, Knox, Flowers and Mayor Benbough NAYS-Councilmen: None

ABSENT-Councilmen: None

ATTEST: P.J.BENBOUGH

Mayor of the City of San Diego, California

FRED W. SICK

City Clerk of the City of San Diego, California

By AUGUST M. WADSTROM

(SEAL)

Deputy.

I HEREBY CERTIFY that the above and foregoing resolution was passed by the Council of the said City of San Diego, at the time and by the vote above stated. FRED W. SICK

(SEAL)

City Clerk of the City of San Diego, California By AUGUST M. WADSTROM

Deputy.

RESOLUTION NO. 71009 DIRECTING NOTICE INVITING SEALED PROPOSALS. TALMADGE PARK LIGHTING DISTRICT NO. 4.

BE IT RESOLVED by the Council of the City of San Diego, California, as follows: That the City Clerk of the City of San Diego, California, be, and he hereby is, directed to publish for two days, in the newspaper hereinafter designated, in the manner and form required by law, notice inviting sealed proposals or bids for doing all of the following work, to-wit:

The furnishing of electric current for the lighting of the ornamental street

lights located on:

JEAN DRIVE, for its entire length;

ADAMS AVENUE, between the westerly and the easterly lines of Talmadge Park Estates; MADISON AVENUE, between the westerly and the easterly lines of Talmadge Park Es-

tates:

MONROE AVENUE, between the westerly and the easterly lines of Talmadge Park Es-

tates;

47TH STREET, between the south line of Talmadge Park Estates and Adams Avenue; EUCLID AVENUE, between the south line of Talmadge Park Estates and Adams Avenue; 48TH STREET, between the south line of Talmadge Park Estates and Adams Avenue; ESTRELLA AVENUE, between the south line of Talmadge Park Estates and Adams Avenue 49TH STREET, between the south line of Talmadge Park Estates and Adams Avenue; MIRACLE DRIVE, for its entire length; and LORRAINE DRIVE, for its entire length.

Such furnishing of electric current shall be for a period of one year from and in#

cluding April 1, 1940, to-wit, to and including March 31, 1941.

That TheSAN DIEGO UNION, a daily newspaper, published and circulated and of gener al circulation in said City of San Diego, is hereby designated as the newspaper in which said notice inviting sealed proposals for doing the said work, shall be published, in the manner and form, and by the persons required by law.

Passed and adopted by the said Council of the said City of San Diego, California,

this 19th day of March, 1940, by the following vote, to-wit:

YEAS-Councilmen: Simpson, Weggenman, Housh, Fish, Knox, Flowers and Mayor Benbough

NAYS-Councilmen: None ABSENT-Councilmen: None

ATTEST: P.J.BENBOUGH Mayor of the City of San Diego, California FRED W. SICK City Clerk of the City of San Diego, California By AUGUST M. WADSTROM

(SEAL)

(SEAL)

I HEREBY CERTIFY that the above and foregoing resolution was passed by the Council of the said City of San Diego, at the time and by the vote above stated.

FRED W. SICK

City Clerk of the City of San Diego, California By AUGUST M. WADSTROM

Deputy.

RESOLUTION ORDERING WORK NO. 71010 ALLEY IN BLOCK 33, REMONDINO'S SUBDIVISION OF BLOCK 33. SHERMAN'S ADDITION.

RESOLVED, by the Council of the City of San Diego, California, that the public interest and convenience of said City require the work hereinafter described to be done, and the time prescribed during which objections to said work and improvement might be made having expired, and no objection thereto having been made, and said Council hereby finding that no assessment is necessary therefor:

NOW, THEREFORE, the said Council hereby orders the following work to be done in

said City, to-wit:

The closing of the ALLEY IN BLOCK 33, REMONDINO'S SUBDIVISION OF BLOCK 33, SHER-MAN'S ADDITION, according to the Map thereof No. 53, on file in the office of the County Recorder of San Diego County, California, between the east line of 17th Street and the west line of 18th Street, in the City of San Diego, California; And the said portion of said Alley is hereby closed.

Passed and adopted by the said Council of the said City of San Diego, California, this 19th day of March, 1940, by the following vote, to-wit: YEAS-Councilmen: Simpson, Weggenman, Housh, Fish, Knox, Flowers and Mayor Benbough

NAYS-Councilmen: None ABSENT-Councilmen: None

ATTEST: P.J.BENBOUGH Mayor of the City of San Diego, California FRED W. SICK City Clerk of the City of San Diego, California

(SEAL)

By AUGUST M. WADSTROM Deputy. I HEREBY CERTIFY that the above and foregoing resolution was passed by the Council of the said City of San Diego, at the time and by the vote, above stated.

(SEAL)

FRED W. SICK City Clerk of the City of San Diego, California By AUGUST M. WADSTROM

Deputy.

RESOLUTION NO. 71011 APPROVING ENGINEER'S REPORT AND FIXING TIME AND PLACE FOR HEARING THEREON - PORTION OF STRANDWAY.

WHEREAS, the City Engineer of the City of San Diego, California, having made and filed on the 11th day of March, 1940, with the Clerk of the Council of said City of San Diego, a report in writing, on the proposed improvement of STRANDWAY, between the northerly line of Ventura Place and the southerly line of San Jose Place, in the City of San Diego, California, in conformity with the provisions of the Special Assessment, Investigation, Limitation and Majority Protest Act of 1931; and

WHEREAS, this Council has duly considered said report; NOW, THEREFORE,

BE IT RESOLVED, by the Council of the City of San Diego, as follows: That said report of the City Engineer be, and the same is hereby approved by this

BE IT FURTHER RESOLVED, that Tuesday, the 23rd day of April, 1940, at 10:00 o'clock in the fore noon of said day and the Council Chamber on the second floor of the City Hall, in said City of San Diego, be, and the same hereby are appointed as the time and place for hearing on said report; that it be, and it is hereby ordered that such hearing shall be held before the Council of said City; and that the City Clerk of said City be, and he is hereby authorized and directed to mail notice, with postage thereon prepaid, to each person to whom land in the proposed assessment district is assessed on the last equalized assessment County assessment roll, at his address as shown on said roll, and to any person, whether owner in fee or having a lien upon or legal or equitable interest in any land within the proposed district, who has filed his name and address and a designation of the lands in which he is interested with said Clerk; said notice to be mailed at least thirty (30) days prior to the date of said hearing.

Passed and adopted by the said Council of the said City of San Diego, California,

this 19th day of March, 1940, by the following vote, to-wit:

YEAS-Councilmen: Simpson, Weggenman, Housh, Fish, Knox, Flowers and Mayor Benbough

NAYS-Councilmen: None ABSENT-Councilmen: None

> ATTEST: P.J.BENBOUGH Mayor of the City of San Diego, California FRED W. SICK City Clerk of the City of San Diego, California By AUGUST M. WADSTROM

(SEAL)

Council.

Deputy. I HEREBY CERTIFY that the above and foregoing resolution was passed by the Council of the said City of San Diego, at the time and by the vote, above stated.

(SEAL)

FRED W. SICK City Clerk of the City of San Diego, California By AUGUST M. WADSTROM

Deputy.

RESOLUTION NO. 71012 RELATING TO PROPOSED ASSESSMENT FOR IMPROVEMENTS IN THE ALLEY IN BLOCK 190, SAN DIEGO LAND AND TOWN COMPANY'S

BE IT RESOLVED by the Council of the City of San Diego, California, that it contemplates the passage of a resolution of intention to make certain improvements for which an assessment will be levied, and that it is hereby determined as follows:

1. That the proposed improvement consists of the grading, paving and otherwise improving of the ALLEY IN BLOCK 190, SAN DIEGO LAND AND TOWN COMPANY'S ADDITION, between the northwesterly line of Sampson Street and the southeasterly line of Evans Street, in the City of San Diego, California.

2. That the boundary of the proposed district of lands to be assessed to pay the costs and expenses of said contemplated improvement is shown upon that certain plat on file in the office of the City Clerk of said City under Document No. 318829. Reference is hereby made to said plat for a particular description of such district.

3. That said proposed improvement and said proposed assessment is to be done and made under the provisions of that certain act of the legislature of California commonly known and designated as the "Improvement Act of 1911" (Statutes of 1911, p. 730), and amend ments thereto.

4. That, after considering the preliminary report of the City Engineer thereon and having determined the above matters, the initial view of this Council is that the said contemplated improvement is one in which the probable assessments will not exceed the limitations set up by the "Special Assessment, Investigation, Limitation and Majority Protest Act of 1961."

BE IT FURTHER RESOLVED, that the City Clerk of said City of San Diego be, and he is hereby authorized and directed to mail, prepaid, post cards, each with an addressed reply post card attached thereto, with the return postage thereon guaranteed, giving notice of said contemplated action, by addressing and mailing said cards to each person to whom land in the proposed assessment district is assessed on the last equalized County Assessment Roll, at his address as shown upon such roll, and to any person, whether owner in fee or having a lien upon, or legal or equitable interest in any land within said proposed district, who has filed his name and address and the designation of the land in which he is interested with the said City Clerk. Said return post card as sent out shall be addressed to the City Clerk of San Diego; said Clerk shall file his affidavit of mailing such notices and must in clude therein a list of the names and addresses to whom such notices were sent, all in manner and form as provided by law.

Passed and adopted by the said Council of the said City of San Diego, California, this 19th day of March, 1940, by the following vote, to-wit:

YEAS-Councilmen: Simpson, Weggenman, Housh, Fish, Knox, Flowers and Mayor Benbough

NAYS-Councilmen: None ABSENT-Councilmen: None

> ATTEST: P.J.BENBOUGH Mayor of the City of San Diego, California FRED W. SICK City Clerk of the City of San Diego, California By AUGUST M. WADSTROM

(SEAL)

I HEREBY CERTIFY that the above and foregoing resolution was passed by the Council of the said City of San Diego, at the time and by the vote, above stated.

FRED W. SICK (SEAL)

City Clerk of the City of San Diego, California By AUGUST M. WADSTROM

Deputy.

RESOLUTION NO. 71013 RELATING TO PROPOSED ASSESSMENT FOR IMPROVEMENTS IN THE ALLEY IN BLOCK 6, SUBDIVISION OF BLOCKS 3, 6, 9 AND 12, CITY HEIGHTS ANNEX NO. 1, AND PORTION OF WIGHTMAN STREET.

BE IT RESOLVED by the Council of the City of San Diego, California, that it contemplates the passage of a resolution of intention to make certain improvements for which an assessment will be levied, and that it is hereby determined as follows:

1. That the proposed improvement consists of the grading, paving and otherwise improving of the ALLEY IN BLOCK 6, SUBDIVISION OF BLOCKS 3, 6, 9 and 12, CITY HEIGHTS ANNEX NO. 1, between the north line of Wightman Street and the south line of University Avenue, and WIGHTMAN STREET, between the southerly prolongation of the west line of the Alley in

Block 6, Subdivision of Blocks 3, 6, 9 and 12, City Heights Annex No. 1 and the southerly prolongation of the east line of said alley, in the City of San Diego, California.

2. That the boundary of the proposed district of lands to be assessed to pay the costs and expenses of said contemplated improvement is shown upon that certain plat on file in the office of the City Clerk of said City under Document No. 318830. Reference is hereby made to said plat for a particular description of such district.

3. That said proposed improvement and said proposed assessment is to be done and made under the provisions of that certain act of the legislature of California commonly known and designated as the "Improvement Act of 1911" (Statutes of 1911, p. 730), and amend

ments thereto.

4. That, after considering the preliminary report of the City Engineer thereon and having determined the above matters, the initial view of this Council is that the said contemplated improvement is one in which the probable assessments will not exceed the limitations set up by the "Special Assessment, Investigation, Limitation and Majority Protest Act of 1931."

BE IT FURTHER RESOLVED, that the City Clerk of said City of San Diego be, and he is hereby authorized and directed to mail, prepaid, post cards, each with an addressed reply post card attached thereto, with the return postage thereon guaranteed, giving notice of said contemplated action, by addressing and mailing said cards to each person to whom land in the proposed assessment district is assessed on the last equalized County Assessment Roll, at his address as shown upon such roll, and to any person, whether owner in fee or having a lien upon, or legal or equitable interest in any land within said proposed district, who has filed his name and address and the designation of the land in which he is interested with the said City Clerk. Said return post card as sent out shall be addressed to the City Clerk of San Diego; said Clerk shall file his affidavit of mailing such notices and must include therein a list of the names and addresses to whom such notices were sent, all in manuer and form as provided by law.

Passed and adopted by the said Council of the said City of San Diego, California,

this 19th day of March, 1940, by the following vote, to-wit:

YEAS-Councilmen: Simpson, Weggenman, Housh, Fish, Knox, Flowers and Mayor Benbough NAYS-Councilmen: None

ABSENT-Councilmen: None

ATTEST: P.J.BENBOUGH Mayor of the City of San Diego, California FRED W. SICK City Clerk of the City of San Diego, California

(SEAL)

(SEAL)

By AUGUST M. WADSTROM I HEREBY CERTIFY that the above and foregoing resolution was passed by the Coun-

cil of the said City of San Diego, at the time and by the vote, above stated. FRED W. SICK

City Clerk of the City of San Diego, California By AUGUST M. WADSTROM

Deputy.

RESOLUTION NO. 71014
ALLEY IN BLOCK 152, UNIVERSITY HEIGHTS, AND POLK AVENUE.

WHEREAS, the Council of the City of San Diego proposes to adopt a resolution of intention under the Improvement Act of 1911, Stat. 1911, p. 730, and amendments thereto, for the grading, paving and otherwise improving the ALLEY IN BLOCK 152, UNIVERSITY HEIGHTS, between the north line of Polk Avenue and the south line of Howard Avenue; and POLK AVENUE, between the southerly prolongation of the west line of the alley in said Block 152, University Heights, and a line parallel to and distant 30 feet east of the southerly prolongation of said west line, in the City of San Diego, California; and
WHEREAS, the Council of the City of San Diego, pursuant to the authority vested

in them by the provisions of the Improvement Act of 1911, and amendments thereto, will invite sealed proposals or bids for doing all of the work hereinbefore described, within said

above described limits; NOW, THEREFORE,

BE IT RESOLVED by the Council of the City of San Diego, as follows: That in connection with said work and in accordance with the provisions of Art. XII of the Charter of the City of San Diego, this Council does hereby ascertain and declare that the prevailing rate of per diem wages paid by private employers in the City of San Diego for the same quality of service for a day of eight (8) hours for each craft, laborer, type of workman or mechanic needed to execute said work is as follows:

•	Per 8 hour day	Per hour
Asphalt raker	\$ 5.00	\$0.625
Asphalt spreader	√ 5.00	0.625
Auto mechanic	6. 00	0.75
Backfill machine operator	6.00	0.75
Blacksmith	6 . 00.	0 . 75
Blademan	6.00	o•75
Bricklayer	12.00	1.50
Bricklayer tender	7.00	0.875
Bulldozer operator	6.00	0.75
Bulldozer operator over 50 HP	10.00	1.25
Carpenter	8.00	1.00
Caulker	6.00	0.75
Cement finisher	10.00	1.25
Clerk	6.00	0.75
Compressor operator	10.00	1.25
Concrete mixerman	7.00	0.875
Concrete spreader	5.00	0.625
Concrete tamper	5.00	0.625
Crane operator	9.00	1.125
Driller	7.00	0.875
Drill sharpener	6.00	0.75
Electrician	10.00	1.25
Engineer, hoisting	10.00	1.25
Engineer, asphalt plant	10.00	1.25
Finish maching operator	6.00	0.75
Form setter	6.00	0.75
Jackhammer man	7.00	0.875
Kettleman, asphalt or lead	6.00	0.75
Laborer, common	5.00	0.625
Materialman	6.00	0.75
Pipelayer	6.00	0.75
Plumber	10.00	1.25
Powderman	6.00	0.75
Pumpman .	.6.00	
i dinpineti	.0.00	0.75

Reinforcing steel worker Road grader operator	10.00	1.25 0.75
Roller operator	10.00 10.00	1.25 1.25
Shovel operator, 1 yard and over Shovel operator, less than 1 yard	8.00	1.00
Shovel fireman and watchman	7.00	0.875
Shovel oiler	6.00	0.75
Teamster	5.00	0.625
Tractor operator, over 50 HP	10.00	1.25
Tractor operator, 50 HP and under	6.00	0.75
Time keeper	6.00	0.75
Trenching machine operator	10.00 5.44	1.25 0.68
Truck driver, 15,500 lbs and under Truck driver, over 15,500 lbs	6.00	0.75
Watchman	5.00	0.625
Welder	11.00	1.375
Skilled labor not above listed	8.00	1.00
Tamal balidana inaludina Sundana and	Cotundora whome	anofta v

Legal holidays, including Sundays and Saturdays where crafts work a five day week and other overtime when permitted by law, to be paid for at the rate of time and one-half.

The foregoing schedule of prevailing rates of per diem wages and rates for overtime and legal holidays, is based, unless otherwise specified, upon a working day of eight hours. In the event that laborers, workmen and mechanics are employed less than eight hours per day, or other basis specified, the per diem wages shall be deemed to be that fraction of the foregoing rates that the number of hours of employment bears to eight hours, or other basis specified.

Passed and adopted by the said Council of the said City of San Diego, California,

this 19th day of March, 1940, by the following vote, to-wit:

YEAS-Councilmen: Simpson, Weggenman, Housh, Fish, Knox, Flowers and Mayor Benbough

NAYS-Councilmen: None ABSENT-Councilmen: None

ATTEST: P.J.BENBOUGH Mayor of the City of San Diego, California

FRED W. SICK City Clerk of the City of San Diego, California

(SEAL) By AUGUST M. WADSTROM

Deputy. I HEREBY CERTIFY that the above and foregoing resolution was passed by the Council of the said City of San Diego, at the time and by the vote, above stated. FRED W. SICK

(SEAL)

City Clerk of the City of San Diego, California By AUGUST M. WADSTROM Deputy.

RESOLUTION NO. 71015

BE IT RESOLVED by the Council of the City of San Diego, as follows: That the Diagram of the property affected or benefited by the work of improvement to be done on The Alley in Block 46, Park Villas in said City of San Diego, as described in Resolution of Intention No. 70294, and to be assessed to pay the expenses thereof, which said diagram has been made by the City Engineer of the City of San Diego, California, pursuant to directions from this Council, and which said diagram is dated March 14th, 1940, be and the same is hereby approved.

And the Clerk of said City is directed at the same time of this approval, to cert Ty the fact and date thereof, and to immediately deliver said diagram so certified to the

City Engineer of said City.

RESOLUTION NO. 71016

BE IT RESOLVED by the Council of the City of San Diego, as follows: That the City Engineer is hereby directed to furnish the Council with a diagram of the property affected and benefited by the work and improvement on ALLEY IN BLOCK 6, FRARY HEIGHTS, and PORTION OF THORN STREET, as particularly described in Resolution of Intention No. 70508 and to be assessed to pay the expenses thereof.

> R E S O L U T I O N NO. 71017 RESOLUTION AUTHORIZING EXECUTION OF A LEASE OF CERTAIN LANDS OWNED BY THE CITY OF SAN DIEGO TO DOUGLAS McCLAIN AND GEORGE McCLAIN.

WHEREAS, Douglas McClain and George McClain, doing business under the firm name and style of McClain Bros., of Lakeside, California, is desirous of leasing certain lands owned by the City of San Diego, hereinafter described, for stock grazing and/or agriculture purposes; and

WHEREAS, the lands proposed to be leased are described as follows: Lots 124 to 129, inclusive, Lakeside Farms; also, Lot 59, El Cajon Valley Company's Lands; also, that portion of Lot 130, Lakeside Farms, lying between the southerly prolongation of the easterly line of Lot 124 and the southerly prolongation of the westerly line of Lot 128, Lakeside Farms; also, those portions of Lot 1, Riverview Farms, described as follows:

Beginning at the northwesterly corner of said Lot 1; thence North 63° 13' East along the northwesterly line of said Lot 1 a distance of 1027.75 feet to a point; thence at right angles southeasterly a distance of 507.27 feet to a point; thence South 65° .53' West a distance of 1239.88 feet to the westerly line of said Lot 1; thence northerly along the westerly line of said Lot 1 to the point of beginning; also, beginning at the southwesterly corner of said Lot 1; thence northerly along the westerly line of said Lot 1, 176.68 feet to a point; thence North 65° 53' East 1417.05 feet to a point; thence southerly at right angles 449.02 feet to the northerly line of the railroad right of way; thence westerly along the northerly line of the railroad right of way 1639.68 feet to the point of beginning; being 89 acres of land, more or less;

and

WHEREAS, said lands are not at present being put to any productive use by the City, and the leasing of the same will provide some revenue not otherwise obtainable there from; and

WHEREAS, the Auditor and Comptroller of said City has appraised the value of said lands at the sum of \$6100.00; NOW, THEREFORE,

BE IT RESOLVED by the Council of the City of San Diego, as follows: That the City Manager of said City be, and he is hereby authorized and empowered to execute a lease with Douglas McClain and George McClain, doing business under the firm name and style of McClain Bros., of Lakeside, California, for said above-described lands

for a period of three years, commencing on the execution of said lease, at a rental of Eighty-nine Dollars (\$89.00) per year, payable quarterly in advance; the form of which said lease is attached hereto, marked "Exhibit A" and made a part of this resolution. Presented by: F.A.RHODES

Approved as to form by: J.H.McKINNEY EXHIBIT "A"

LEASE THIS AGREEMENT, made and entered into this day of March, 1940, by and between THE CITY OF SAN DIEGO, a municipal corporation of the County of San Diego, State of California, hereinafter designated as the City, and DOUGLAS McCLAIN and GEORGE McCLAIN, doing business under the firm name and style of McClain Bros., of the City of Lakeside, County of San Diego, State of California, hereinafter called the Lessees, WITNESSETH:

That the City, for and in consideration of the payment of the rent to be paid by the Lessees, as hereinafter set forth, and in consideration of the covenants of the Lessees hereinafter set out and their faithful performance by such Lessees, and upon and subject to the terms, conditions and reservations herein set forth, does by these presents lease, demise and let unto the said Lessees the following described property, situate in the County of San Diego, State of California, to-wit:

Lots 124 to 129, inclusive, Lakeside Farms; also, Lot 59, El Cajon Valley Company's Lands; also, that portion of Lot 130, Lakeside Farms, lying between the southerly prolongation of the easterly line of Lot 124 and the southerly prolongation of the westerly line of Lot 128, Lakeside Farms; also, those por-

tions of Lot 1, Riverview Farms, described as follows:

Beginning at the northwesterly corner of said Lot 1; thence North 63° 13' East along the northwesterly line of said Lot 1 a distance of 1027.75 feet to a point; thence at right angles southeasterly a distance of 507.27 feet to a point; thence South 65° 53' West a distance of 1239.88 feet to the westerly line of said Lot 1; thence northerly along the westerly line of said Lot 1 to the point of beginning; also, beginning at the southwesterly corner of said Lot 1; thence northerly along the westerly line of said Lot 1, 176.68 feet to a point; thence North 65° 53' East 1417.05 feet to a point; thence southerly at right angles 449.02 feet to the northerly line of the railroad right of way; thence westerly along the northerly line of the railroad right of way 1639.68 feet to the point of beginning; being 89 acres of land, more or less.

, 1940, and ending on the For a term of three (3) years, beginning on the day of day of _____, 1943, at the following rentals: Eighty-nine Dollars (\$89:00) per year, payable in advance at the office of the Lessor quarterly during said term.

In consideration of the covenants herein contained the parties hereto agree as

follows:

First. That the above described premises are leased to said lessee for stock grazing and/or agricultural purposes only, and for no other purpose or purposes.

Second. That this lease shall not be assigned or transferred, nor shall the said lessee have the right to sublet the leased premises, or any part thereof, without the consent in writing of the Council of said City.

Third. That the City reserves all gas, oil and mineral rights in and on said premises herein leased, with the right to go upon said property and prospect or drill for oil, gas and minerals.

Fourth. That the lessee shall keep and maintain said premises in as good repair and condition as he may receive them at his own expense (ordinary wear and tear and the acts of God excepted) and the said City shall not be called upon to make any expenditures or repairs on said premises.

Fifth. The City reserves and shall always have the right to enter said premises for the purpose of viewing and ascertaining the condition of same, and/or for the purpose of drilling, operating and maintaining wells and pipelines on said premises, and for the purpose of making repairs to or developing the water system of said City; but the City shall not be required to furnish any water on said premises, except for domestic purposes, where mains and connections are installed, and then only according to the terms of Ordinance No. 8410 and amendments thereto.

Sixth. That the said lessee, paying the said rent and performing the covenants, and agreements aforesaid, shall and may at all times during the said term, peaceably and

quietly have, hold and enjoy the said premises for the term aforesaid.

Seventh. Said lessee agrees that on the last day of said term, or other sooner termination of this lease, the said lessee shall and will peaceably and quietly leave, surrender and yield up unto said City the said premises, in as good state and condition as the same are now in or may be put into, reasonable use and wear thereof and damage by the elements excepted.

Eighth. It is understood and agreed by the said parties that the said City may ter minate this lease at any time by giving sixty (60) days' notice of such termination to the lessee, and by tendering to said lessee a proportionate part of any rentals paid in advance by said lessee.

Ninth. It is further agreed by and between the parties hereto that in case of the violation by the lessee of any of the terms and conditions of this lease, the City may either terminate this lease upon notice and take possession of the premises, or may enter and possess the same as the agent of the lessee and for its account.

Tenth. That the City reserves all sand, gravel and timber rights in and on said

premises herein leased.

Eleventh. That the Lessees shall construct and maintain stock-proof enclosures, with gates for access, around each well within the area leased, without cost or expense to

That the Lessees shall maintain all exterior line fences and repair same at their own expense. All fences constructed or reconstructed by Lessees during the term of this lease shall become the unencumbered property of the City upon the termination of this lease.

It is understood and agreed that a waiver by the City of any default hereunder shall not be considered, nor held to be, a waiver of any subsequent or other default, and also that consent to the subletting of said premises or any part thereof, or to the assignment of this lease, shall not be construed or considered as a consent to any other or subsequent subletting or assignment.

It is further understood and agreed that if the Lessees shall make default in the performance of any of the terms, conditions or covenants of this lease by the Lessees to be kept, observed or performed, lessees will in such case pay to the City the expenses and costs incurred by the City in any action which may be commenced by the City based on, or arising out of, any such default, including a reasonable attorney's fee.

IN WITNESS WHEREOF, this agreement is executed by the City of San Diego, acting by and through the City Manager of said City, under and pursuant to Resolution No. of the Council, authorizing such execution, and said Lessees have hereunto subscribed their names, the day and year first hereinabove written.

THE CITY OF SAN DIEGO, Lessor, By _____City Manager

Doing business under the firm name and style of McCLAIN BROS.

I HEREBY APPROVE the form of the foregoing Lease this _____ day of March, 1940.

D.L.AULT, City Attorney

Deputy City Attorney. By

Passed and adopted by the said Council of the said City of San Diego, California, this 19th day of March, 1940, by the following vote, to-wit: YEAS-Councilmen: Simpson, Weggenman, Housh, Fish, Knox, Flowers and Mayor Benbough

NAYS-Councilmen: None ABSENT-Councilmen: None

> ATTEST: P.J.BENBOUGH Mayor of the City of San Diego, California

(SEAL)

FRED W. SICK City Clerk of the City of San Diego, California By AUGUST M. WADSTROM

Deputy. I HEREBY CERTIFY that the above and foregoing resolution was passed by the Council of the said City of San Diego, at the time and by the vote, above stated.

(SEAL)

FRED W. SICK City Clerk of the City of San Diego, California By AUGUST M. WADSTROM Deputy.

RESOLUTION NO. 71018

WHEREAS, Chas. L. Good, Lemon Grove, California, is desirous of leasing certain lands owned by the City of San Diego, hereinafter described, for stock grazing purposes; and

WHEREAS, the lands proposed to be leased are described as follows: All of Tract "C" of the Rancho El Cajon, according to Partition Map thereof on on file in the office of the County Clerk of San Diego County, California; ALSO, All that portion of Tract "T" of the Rancho El Cajon according to said Partition Map, described as follows: Commencing at a redwood post, the most easterly corner of Tract "C", said map, said redwood post being the second station mentioned in the description of said Tract "C" as per Referees' report filed in the Partition Suit of Lankershim, et al., vs. Crane, et al; thence running due north 37.27 chains to the north boundary of Section 30, Township 15 South, Range 1 West, S.B.B.M., as same is shown on said Partition Map; thence west along the north line of said Section 30, 37.65 chains to the northwest corner of said section; thence West along the north boundary line of Section 25 of said Township, 34.65 chains to a point due north of the northwest corner of said Tract "C"; thence South 17.44 chains to a redwood post at the northwest corner of Tract "C"; thence North 61° 30' East along the northerly line of said Tract "C" 24 chains; thence continuing a long the northerly line of said Tract "C" North 70° 30' East 17.40 chains; thence South 49° 30' East 45.65 Chains to the point of beginning; AISO,

All that certain strip of land adjoining the south side of the east half of said Tract "C" and north of a straight line drawn from the southeast corner of said Tract "C" westerly to the Third Station on said southern line west of said corner as shown on said Partition Map, excepting from said Tracts "C" and "T" all that portion thereof conveyed by Levi Chase to Hosmer McKoon, January 19, 1903, by deed recorded in Book 326, at page 19, of deeds, records of said San Diego County, described as follows: Being a part of Lot "C" of the El Cajon Partition Map, on file in the office of the Recorder of said San Diego County, and being Lot "A" as shown on a map made by Benj. McLaren, Surveyor, on the 12th day of January, 1903, on file in the office of the County Recorder of said San Diego County: ALSO

All of Tract 7 of the Fanita Rancho, in the County of San Diego, State of California, according to Map thereof No. 790, filed in the office of the County Recorder of said County of San Diego, excepting therefrom that portion thereof conveyed by Fannie McKoon, et al., to Nackie H. Scripps, January 25, 1913, by deed recorded in Book 597, at page 93, of Deeds, records of said County Recorder, described as follows: Bounded by a line commencing in the southwest quarter of Section 29, Township 15, South, Range 1 West, S.B.B.M., at the point where the center meridian line of Section 29, said Township and Range, intersects the center line of the County Road, also known as and called Woodside Avenue; thence westerly along the center line of said County Road or Woodside Avenue, a distance of 20.00 feet to a point; thence northerly parallel to and 20.00 feet distant from said center meridian line of Section 29 a distance of 1485 feet, more or less to the center of the San Diego River; thence easterly and along said center line of said San Diego River and following the meanderings thereof to its intersection with the said center meridian line of said Section 29; thence southerly along said center meridian line of said Section 29 to the point of beginning; AISO excepting any portion thereof that may be within Lot 7, in Block G, of the Fanita Rancho in said County, according to Map thereof No. 688, filed in the office of said County Recorder; ALSO.

All of Lots 1 and 2, Block H, and Lots 1 to 6 inclusive, Block G, of Fanita Rancho in said County, according to Map thereof No. 688, filed in the office of said County Recorder, August 22, 1891, excepting from said Lot 6, Block G, the easterly 30 feet thereof, said excepted portion sometimes being known as Lot "C", according to Licensed Surveyor's Map No.136 filed in the office of said County Recorder January 20, 1903; ALSO, excepting that portion of Lots 2 and 3, in Block G, according to said Map No. 688, that lies within Tract "C#, according to the said Partition Map of Rancho El Cajon; ALSO,

All of Lot "A", according to the Plat of the "Chase McKoon-Stock Line", in said County, according to Licensed Surveyor's Map thereof No. 136, filed in the office of said

County Recorder, January 20, 1903;
containing in all, 433 acres of land, more or less; and
WHEREAS, said lands are not at present being put to any productive use by the City
and the leasing of the same will provide some revenue not otherwise obtainable therefrom; and

WHEREAS, the Auditor and Comptroller of said City has appraised the value of said lands at the sum of \$43,300.00; NOW, THEREFORE,

BE IT RESOLVED by the Council of the City of San Diego, as follows:

That the City Manager of said City be, and he is hereby authorized and empowered to execute a lease with Chas. L. Good, of Lemon Grove, California, for said above-described lands for a period of five years, commencing on the 15th day of April, 1940, and ending on the 14th day of April, 1945, at a rental of Forty Dollars (\$40.00) per month, payable monthly in advance; the form of which said lease is attached hereto, marked "Exhibit A" and made a part of this resolution.

EXHIBIT "A"

LEASE day of March, 1940, by and between THIS AGREEMENT, made and entered into this THE CITY OF SAN DIEGO, a municipal corporation of the County of San Diego, State of California, hereinafter designated as the City, and CHAS. L. GOOD, of Lemon Grove, California, hereinaftër called the Lessee, WITNESSETH:

That the City, for and in consideration of the payment of the rent to be paid by the Lessee, as hereinafter set forth, and in consideration of the covenants of the Lessee hereinafter set out and their faithful performance by such Lessee, and upon and subject to the terms, conditions and reservations herein set forth, does by these presents lease, demise and let unto the said Lessee the following described property, situate in the County of San Diego, State of California, to-wit:

All of Tract "C" of the Rancho El Cajon, according to Partition Map thereof on

file in the office of the County Clerk of San Diego County, California; ALSO,

All that portion of Tract "T" of the Rancho El Cajon according to said Partition Map, described as follows: Commencing at a redwood post, the most easterly corner of Tract "C", said map, said redwood post being the second station mentioned in the description of said Tract "C" as per Referees' report filed in the Partition Suit of Lankershim, et al., vs. Crane, et al.; thence running due north 37.27 chains to the north boundary of Section 30, Township 15 South, Range 1 West, S.B.B.M., as same is shown on said Partition Map; thence west along the north line of said Section 30, 37.65 chains to the northwest corner of said section; thence West along the north boundary line of Section 25 of said Township, 34.65 chains to a point due north of the northwest corner of said Tract "C"; thence South 17.44 chains to a redwood post at the northwest corner of Tract "C"; thence North 61° 30' East along the northerly line of said Tract "C" 24 chains; thence continuing along the northerly line of said Tract "C" North 70° 30' East 17.40 chains; thence South 49° 30' East 45.65 chains to the point of beginning; ALSO,

All that certain strip of land adjoining the south side of the east half of said Tract "C" and north of a straight line drawn from the southeast corner of said Tract "C" westerly to the Third Station on said southern line west of said corner as shown on said Partition Map, excepting from said Tracts "C" and "T" all that portion thereof conveyed by Levi Chase to Hosmer McKoon, January 19, 1903, by deed recorded in Book 326, at page 19, of deeds, records of said San Diego County, described as follows: Being a part of Lot "C" of the El Cajon Partition Map, on file in the office of the Recorder of said San Diego County, and being Lot "A" as shown on a map made by Benj. McLaren, Surveyor, on the 12th day of January, 1903, on file in the office of the County Recorder of said San Diego County; ALSO,

All of Tract 7 of the Fanita Rancho, in the County of San Diego, State of California, according to Map thereof No. 790, filed in the office of the County Recorder of said County of San Diego, excepting therefrom that portion thereof conveyed by Fannie McKoon, et al., to Nackie H. Scripps, January 25, 1913, by deed recorded in Book 597, at page 93, of Deeds, records of said County Recorder, described as follows: Bounded by a line commencing in the southwest quarter of Section 29, Township 15 South, Range 1 West, S.B.B.M., at the point where the center meridian line of Section 29, said Township and Range, intersects the center line of the County Road, also known as and called Woodside Avenue; thence westerly a long the center line of said County Road or Woodside Avenue, a distance of 20.00 feet to a point; thence northerly parallel to and 20.00 feet distant from said center meridian line of Section 29 a distance of 1485 feet, more or less, to the center of the San Diego River; thence easterly and along said center line of said San Diego River and following the meanderings thereof to its intersection with the said center meridian line of said Section 29; thence southerly along said center meridian line of said Section 29 to the point of beginning; ALSO, excepting any portion thereof that may be within Lot 7, in Block G, of the Fanita Rancho in said County, according to Map thereof No. 688, filed in the office of said County Recorder; ALSO,

All of Lots 1 and 2, Block H, and Lots 1 to 6 inclusive, Block G, of Fanita Rancho in said County, according to Map thereof No. 688, filed in the office of said County Recorder, August 22, 1891, excepting from said Lot 6, Block G, the easterly 30 feet thereof, said excepted portion sometimes being known as Lot "C", according to Licensed Surveyor's Map No. 136, filed in the office of said County Recorder January 20, 1903; ALSO, excepting that portion of Lots 2 and 3, in Block G, according to said Map No. 688, that lies within Tract "C", according to the said Partition Map of Rancho El Cajon; ALSO,

All of Lot "A", according to the plat of the "Chase McKoon-Stock Line", in said

County, according to Licensed Surveyor's Map thereof No. 136, filed in the office of said

County Recorder, January 20, 1903;

containing in all, 433 acres of land, more or less. For a term of five (5) years, beginning on the 15th day of April, 1940, and ending on the 14th day of April, 1945, at the following rentals: Forty Dollars (\$40.00) per month payable in advance at the office of the Lessor monthly during said term.

In consideration of the covenants herein contained the parties hereto agree as follows:

First. That the above described premises are leased to said lessee for stock grazing purposes only, and for no other purpose of purposes.

Second. That this lease shall not be assigned or transferred, nor shall the said lessee have the right to sublet the leased premises, or any part thereof, without the consent in writing of the Council of said City.

Third. That the City reserves all gas, oil and mineral rights in and on said premises herein leased, with the right to go upon said property and prospect or drill for

oil, gas and minerals.

Fourth. That the lessee shall keep and maintain said premises in as good repair and condition as he may receive them at his own expense (ordinary wear and tear and the acts of God excepted) and the said City shall not be called upon to make any expenditures or repairs on said premises.

Fifth. The City reserves and shall always have the right to enter said premises for the purpose of viewing and ascertaining the condition of same, and/or for the purpose of drilling, operating and maintaining wells and pipelines on said premises, and for the purpose of making repairs to or developing the water system of said City; but the City shall not be required to furnish any water on said premises, except for domestic purposes, where mains and connections are installed, and then only according to the terms of Ordinance No. 8410 and amendments thereto.

Sixth. That the said lessee, paying the said rent and performing the covenants and agreements aforesaid, shall and may at all times during the said term, peaceably and quietly

have, hold and enjoy the said premises for the term aforesaid.

Seventh. Said lessee agrees that on the last day of said term, or other sooner termination of this lease, the said lessee shall and will peaceably and quietly leave, surrender and yield up unto said City the said premises, in as good state and condition as the same are now in or may be put into, reasonable use and wear thereof and damage by the elements excepted.

Eighth. It is understood and agreed by the said parties that the said City may terminate this lease at any time by giving sixty (60) days' notice of such termination to the lessee, and by tendering to said lessee a proportionate part of any rentals paid in advance by said lessee.

Ninth. It is further agreed by and between the parties hereto that in case of the violation by the lessee of any of the terms and conditions of this lease, the City may either terminate this lease upon notice and take possession of the premises, or may enter and possess the same as the agent of the lessee and for its account.

It is understood and agreed that a waiver by the City of any default hereunder shall not be considered, nor held to be, a waiver of any subsequent or other default, and a

also that consent to the subletting of said premises or any part thereof, or to the assignment of this lease, shall not be construed or considered as a consent to any other or subsequent subletting or assignment.

It is further understood and agreed that if the Lessee shall make default in the performance of any of the terms, conditions or covenants of this lease by the Lessee to be kept, observed or performed, Lessee will in such case pay to the City the expenses and costs in curred by the City in any action which may be commenced by the City based on, or arising out of, any such default, including a reasonable attorney's fee.

IN WITNESS WHEREOF, this agreement is executed by the City of San Diego, acting by and through the City Manager of said City, under and pursuant to Resolution No. of the Council, authorizing such execution, and said Lessee has hereunto subscribed his name, the day and year first hereinabove written.

THE CITY OF SAN DIEGO, Lessor, By _____City Manager

Lessee
I HEREBY APPROVE the form of the foregoing Lease this _____day of _____,
D.L.AULT, City Attorney

By _____Deputy City Attorney.

Presented by: F.A.RHODES

Approved as to form by: J.H.McKINNEY

Passed and adopted by the said Council of the said City of San Diego, California,

this 19th day of March, 1940, by the following vote, to-wit: YEAS-Councilmen: Simpson, Weggenman, Housh, Fish, Knox, Flowers and Mayor Benbough

NAYS-Councilmen: None ABSENT-Councilmen: None

> ATTEST: P.J.BENBOUGH Mayor of the City of San Diego, California FRED W. SICK

(SEAL)

City Clerk of the City of San Diego, California By AUGUST M. WADSTROM

I HEREBY CERTIFY that the above and foregoing resolution was passed by the Council of the said City of San Diego, at the time and by the vote, above stated.

(SEAL)

FRED W. SICK City Clerk of the City of San Diego, California By AUGUST M. WADSTROM

Deputy.

RESOLUTION NO. 71019
WHEREAS, in accordance with the provisions of Sections 194 and 195 of the Streets and Highway Code, the Department of Public Works of the State of California shall expend or cause to be expended within the cities of the State from the State Highway Fund an amount equal to the net revenue derived from the quarter cent per gallon of tax on motor vehicle fuel upon streets of major importance as are agreed upon by the Department and the legislative bodies of the cities of this state; NOW, THEREFORE,

BE IT RESOLVED by the Council of the City of San Diego, as follows:
That the City Manager of said City be, and he is hereby authorized to execute and
forward to the Division of Public Works of the State of California the: First Supplemental Memorandum of Agreement for Expenditure of 1/4 Cent Gas Tax on Streets of Major Importance (Mission Boulevard) covering the expenditure of funds for the improvement of Mission Boulevard, within the limits of the city of San Diego, as set forth in Document No. 318344, on file in the office of the City Clerk of said City.

BE IT FURTHER RESOLVED, that the City Clerk of said City be, and he is hereby authorized and directed to forward a certified copy of this resolution to the Secretary of the California Highway Commission of the State of California.

Approved as to form by: H.B.DANIEL

Passed and adopted by the said Council of the said City of San Diego, California. this 19th day of March, 1940, by the following vote, to-wit: YEAS-Councilmen: Simpson, Weggenman, Housh, Fish, Knox, Flowers and Mayor Benbough NAYS-Councilmen: None

ABSENT-Councilmen: None

ATTEST: P.J.BENBOUGH Mayor of the City of San Diego, California FRED W. SICK City Clerk of the City of San Diego, California By AUGUST M. WADSTROM

(SEAL)

I HEREBY: CERTIFY that the above and foregoing resolution was passed by the Council of the said City of San Diego, at the time and by the vote, above stated. FRED W. SICK

(SEAL)

City Clerk of the City of San Diego, California By AUGUST M. WADSTROM

Deputy.

RESOLUTION NO. 71020

WHEREAS, by way of completion of the purchase of the San Dieguito Water System from the San Diego Water Supply Company, the Union Bank and Trust Company of Los Angeles, trustee for said water company, mailed to the City Attorney's office the following instruments: Certificate of Satisfaction and Discharge of Trust Indenture and Full Reconveyance

Grant deed, Deed and Bill of Sale, and

Assignment and Agreement, which instruments have never been placed of record by the City Clerk of the City of San Diego, due to the fact that a delay was occasioned by a determination on the part of the City Council as to the form of policy insurance or a showing of title by a title company in the City of San Diego; and

WHEREAS, the Union Title Insurance and Trust Company is now preparing a search of title of the lands and holdings included within the boundaries of the San Dieguito water sys tem, as per instructions of the City Manager of said City; and

WHEREAS, counsel for the Union Title Insurance and Trust Company has requested that the above described instruments of conveyance be placed of record in the County of San Diego in order that the Union Title Insurance and Trust Company may show title vested in the City of San Diego in accordance with said instruments to be recorded; NOW, THEREFORE,

BE IT RESOLVED by the Council of the City of San Diego, as follows: That the City Clerk of the City of San Diego be, and he is hereby authorized and empowered to file for record in the Recorder's Office of the County of San Diego the following described documents:

One copy of Certificate of Satisfaction and Discharge of Trust Indenture and Full Reconveyance, in the Recorder's Office of the County of San Diego, and Two copies thereof with the Registrar of Titles of San Diego County, in the

Recorder's Office of said San Diego County,

all executed by the Union Bank and Trust Company of Los Angeles, as trustee; Grant Deed conveying the lands within said Irrigation District,

Deed and Bill of Sale, and Assignment and Agreement,

all executed by San Diego Water Supply Company.

BE IT FURTHER RESOLVED, That the City Clerk be, and he is hereby authorized and empowered to pay the necessary recording charges in connection therewith.

Approved as To Form By

D. L. AULT, City Attorney

Passed and adopted by the said Council of the said City of San Diego, California, this 19th day of March, 1940, YEAS-Councilmen: Simpson, Weggenman, Housh, Fish, Knox, Flowers and Mayor Benbough. NAYS-Councilmen: None. ABSENT-Councilmen: None.

(SEAL)

ATTEST: P. J. BENBOUGH
Mayor of the City of San Diego, California
FRED W. SICK

City Clerk of the City of San Diego, California
By AUGUST M. WADSTROM Deputy

I HEREBY CERTIFY that the above and foregoing resolution was passed by the Council of the said City of San Diego, at the time and by the vote, above stated.

FRED W. SICK

(SEALC)

City Clerk of the City of San Diego, California
By AUGUST M. WADSTROM

Deputy.

RESOLUTION NO. 71021

BE IT RESOLVED by the Council of the City of San Diego, as follows:

That the deed of Betty M. Perkins and Glen O. Perkins, executed in favor of The City of San Diego, bearing date February 1, 1940, conveying to said City an easement and right of way for street purposes through, along and across portions of Lots 5, 6, 7 and 8, Los Ranchitos, according to the Map thereof No. 2213, filed in the office of the County Recorder of San Diego County, California, be, and the same is hereby accepted on the conditions therein expressed; and the land therein conveyed is hereby set aside and dedicated to the public use as and for a public street, and the same is hereby named MACAULAY STREET;

And the City Clerk of said City is hereby authorized and directed to file the said deed of record in the office of the County Recorder of San Diego County, California, together

with a certified copy of this resolution.

RESOLUTION NO. 71022

BE IT RESOLVED by the Council of the City of San Diego, as follows:

That the subordination agreement signed by San Diego Trust and Savings Bank,
bearing date February 20, 1940, wherein said Bank subordinates all its right, title and
interest under a certain deed of trust executed by Bessie M. Perkins, dated January 7, 1937,
recorded January 21, 1937, in Book 609, at page 216 of official records in the office of the
County Recorder of San Diego County, California, to the right of way and easement for street
purposes heretofore conveyed by Betty M. Perkins and Glen O. Perkins to The City of San Diego
through, along and across portions of Lots 5, 6, 7 and 8, LosRanchitos, according to the Map
thereof No. 2213, filed in the office of the County Recorder of said County, be, and the same
is hereby accepted on the conditions therein expressed;

And the City Clerk of said City is hereby authorized and directed to file the said deed of record in the office of the County Recorder of San Diego County, California, together

with a certified copy of this resolution

RESOLUTION NO. 71023

BE IT RESOLVED by the Council of the City of San Diego, as follows:

That the deed of Ella C. Beale, executed in favor of TheCity of San Diego, bearing date February 13, 1940, conveying to said City portions of Lots 1, 2 and 3, Block 1, Glen-artney, according to the Map thereof No. 1458, filed in the office of the County Recorder of San Diego County, California, be, and the same is hereby accepted on the conditions there in expressed; and the land therein conveyed is hereby set aside and dedicated to the public use as and for a public street, and the same is hereby named NARRAGANSETT AVENUE;

And the City Clerk of said City is hereby authorized and directed to file the said deed of record in the office of the County Recorder of San Diego County, California, together

with a certified copy of this resolution.

RESOLUTION NO. 71024

BE IT RESOLVED by the Council of the City of San Diego, as follows:
That the deed of Thomas O. Burger and Beatrice V. Burger, executed in favor of The
City of San Diego, bearing date March 15, 1940, conveying to said City an easement and right
of way for water pipe purposes through, along and across a portion of Lot 13, Randolph
Terrace, according to the Map thereof No. 1991, filed in the office of the County Recorder
of San Diego County, California, and a portion of Pueblo Lot 1119 of the Pueblo Lands of
San Diego, according to the Map thereof made by James Pascoe in the year 1870, a copy of
which map is filed as Miscellaneous Map No. 36 in the office of said County Recorder, be, and
the same is hereby accepted on the conditions therein expressed;

And the City Clerk of said City is hereby authorized and directed to file the said deed of record in the office of the County Recorder of San Diego County, California, together

with a certified copy of this resolution.

RESOLUTION NO. 71025

BE IT RESOLVED by the Council of the City of San Diego, as follows:

That the deed of Justin C. Evenson, executed in favor of The City of San Diego,
bearing date October 9, 1939, conveying to said City an easement and right of way for drainage purposes through, along and across a portion of Lot 5 of the Partition of the Lands in
Pueblo Lot 1105, according to the Map thereof in Superior Court case No. 1029, filed for
record in the office of the Clerk of the Court of the County of San Diego, State of California, be, and the same is hereby accepted on the conditions therein expressed;

And the City Clerk of said City is hereby authorized and directed to file the said deed of record in the office of the County Recorder of San Diego County, California, together

with a certified copy of this resolution.

RESOLUTION NO. 71026

BE IT RESOLVED by the Council of the City of San Diego, as follows: That the deed of J. Hartley Taylor and Nettie B. Taylor, executed in favor of The City of San Diego, bearing date December 2, 1939, conveying to said City an easement and right of way for drainage purposes through, along and across a portion of Lot 5 of the Partition of the lands in Pueblo Lot 1105, according to Map thereof in Superior Court case No. 1029, filed for record in the office of the Clerk of the Court of the County of San Diego, State of California, be, and the same is hereby accepted on the conditions therein expressed; And the City Clerk of said City is hereby authorized and directed to file the said deed of record in the office of the County Recorder of San Diego County, California, together with a certified copy of this resolution.

RESOLUTION NO. 71027

BE IT RESOLVED by the Council of the City of San Diego, as follows: That the Mayor and any member of the Council, desiring to attend, be and they are hereby authorized to attend the Spring Conference of Mayors and Councilmen to be held in the City of Fresno on March 28th and 29th, 1940; and to incur the necessary incidental expense in connection with said trip.

RESOLUTION NO. 71028

BE IT RESOLVED by the Council of the City of San Diego, as follows: That the City Auditor and Comptroller be, and he is hereby authorized and directed to transfer the sum of \$295.00 from Item J. C. 164 to Item J. C. 352, as provided for in Section 35, Series J. C., General Account, of Ordinance No. 1617 of the Ordinances of said City, for the purpose of providing sufficient funds for the payment of the City of San Diego's membership dues in the League of California Cities for the calendar year 1940. Approved as to funds available.

> G. F. Waterbury 3-18-40

RESOLUTION NO. 71029

THAT WHEREAS, The City of San Diego is desirous of sponsoring a WPA project for the construction of a recreational gymnasium building on the Memorial Playgrounds in The City of San Diego, provided the Board of Education of the San Diego Unified School District adopts a resolution similar to this resolution; NOW, THEREFORE,

BE IT RESOLVED By the Council of The City of San Diego, as follows: That the City Manager of The City of San Diego be, and he is hereby authorized and empowered to make application to the Works Projects Administration for the construction of a recreational gymnasium building on the Memorial Playgrounds in The City of San Diego, as co-sponsor with the Board of Education of the San Diego Unified School District; and

BE IT FURTHER RESOLVED, that the said City Manager be, and he is hereby authorized and empowered, in conjunction with the Board of Education of the San Diego Unified School District, to enter into a contract with the Works Project Administration for the construction of said recreational gymnasium building on the Memorial Playgrounds, in accordance with the plans and specifications of the architects or structural engineers employed to prepare the same, and as approved by the Works Projects Administration, and subject to the approval of the City Attorney's Office of said City; and

BE IT FURTHER RESOLVED, that the said City Manager be, and he is hereby authorized and empowered, in conjunction with the Board of Education of the San Diego Unified School District, to enter into a contract with H. Louis Bodmer, architect, for the preparation of detailed plans and specifications for the construction of said recreational gymnasium building, in accordance with the terms of the contract heretofore entered into between The City of San Diego and H. Louis Bodmer on the 21st day of December, 1939, and on file in the office of the City Clerk of said City under Document No. 317414.

Approved as to form by D. L. AULT city Attorney. Passed and adopted by the said Council of the said City of San Diego, California, this 19th day of March, 1940, by the following vote, to-wit: YEAS- Councilmen: Simpson, Weggenman, Housh, Fish, Knox, Flowers and Mayor Benbough.

NAYS-Councilmen: None ABSENT-Councilmen: None

ATTEST: P. J. BENBOUGH Mayor of the City of San Diego, California FRED W. SICK

(SEAL)

City Clerk of the City of San Diego, California By AUGUST M. WADSTROM

Deputy. I HEREBY CERTIFY that the above and foregoing resolution was passed by the Council of the said City of San Diego, at the time and by the vote, above stated.

> FRED W. SICK City Clerk of the City of San Diego, California

(SEAL)

By AUGUST M. WADSTROM

Deputy.

I HEREBY CERTIFY that the above and foregoing is a full, true and correct copy of Resolutions Nos. 70989 to 71029 inclusive of the Resolutions of the City of San Diego, California, as passed and adopted by the Council of said City on the 19th day of March, 1940. FRED W. SICK

City Clerk of the City of San Diego, California

By Helen M. Willia Deputy.

RESOLUTION NO. 71030

BE IT RESOLVED by the Council of the City of San Diego, as follows: That the protest of United States Department of the Interior Office of Indian Affairs, Field Service, Mission Indian Agency, Riverside, California, on behalf of Mrs. Eliza Paipa, filed in the office of the City Clerk on March 15, 1940, under Document No. 318967, against the proposed work of improving Monroe Avenue and Mission Avenue, under Resolution of Intention No. 70876, be and it is hereby overruled, and all other protests are overruled.

RESOLVED by the Council of the City of San Diego, as follows: Permission is hereby granted to Thesan Diego Corporation, 530 Broadway, by D. N. Millan, Assistant Secretary, to construct three single-family residences in Zone R-1 on Lot 45 Block A Cabrillo Terrace, provided that each house will be built on a plot of ground 50 feet wide or more, and contain over 5,000 square feet of area.

Variance to the restrictions of Ordinance No. 32 New Series, is hereby granted on

the property mentioned above.

RESOLUTION NO. 71032

BE IT RESOLVED by the Council of the City of San Diego, as follows: Permission is hereby granted to Spencer L. Rogers and Helen D. Rogers, 6920 Mohawk Street. to erect a single-family residence and garage in Zone R-1 on the north 50 feet of the south 150 feet exc. the west 15 feet Lot 9, the north 50 feet of the south 150 feet Lots 10 and 11 Block 5 Golden Park.

Variance to the restrictions of Ordinance No. 32 New Series, be and it is hereby

granted on the property mentioned above.

RESOLUTION NO. 71033

BE IT RESOLVED by the Council of the City of San Diego, as follows: Permission is hereby granted to Wesley B. Buttermore, 3581 Park Villa Drive, to erect a rumpus room over a garage in a 22 foot bank in Zone R-4, with a side yard of 0 feet, a rear yard of 20 feet and a lot coverage of 50%, on Lot 3 Block 101 Middletown. Variance to the restrictions of Section 8a of Ordinance No. 8924, as amended, be

and it is hereby granted on the property mentioned above.

RESOLUTION NO. 71034 BE IT RESOLVED by the Council of the City of San Diego, as follows: Permission is hereby granted to Richard Carl Levi, 3542 - 6th Avenue, to erect a residence and garage in Zone R-1 on portions of Lots 8 and 9 Mission Hills #2, with a side yard of 5 feet, a rear yard of 10 feet and a lot coverage of 40 per cent. Variance to the restrictions of Section 8a of Ordinance No. 8924 as amended, be and it is hereby granted on the property mentioned above.

RESOLUTION NO. 71035 BE IT RESOLVED by the Council of the City of San Diego, as follows: The City Attorney is hereby authorized and directed to prepare and present an ordinance changing the zoning on Lots 106 and 107 Block 2 Resubdivision of Blocks 1 to 12 Fairmount from Zone "C" to Zone "R-4".

RESOLUTION NO. 71036 BE IT RESOLVED by the Council of the City of San Diego, as follows: Permission is hereby granted to Herbert W. Sharman, 1902 - 31st Street, to construct a residence and garage in Zone R-1 on Lots 18 and 19 Block 1 Roseville Heights, with side yard of 4 feet, a rear yard of 14 feet and a lot coverage of 40 per cent. Variance to the restrictions of Section 8a of Ordinance No. 8924, as amended, be and it is hereby granted on the property mentioned above.

RESOLUTION NO. 71037 BE IT RESOLVED by the Council of the City of San Diego, as follows: The petition of San Diego Post #6, American Legion, by John H. Briel, for free electrical permit and free inspection, to use and install open type temporary electric wiring and lighting equipment in connection with Crafts 20 Big Shows at the foot of Market Street from March 28-to April 7, 1940, inclusive; provided all amusement devices, seats, rides, etc., are safe, suitable for the purposes used, and subject to approval by the inspection department, be and it is hereby granted.

RESOLUTION NO. 71038 BE IT RESOLVED by the Council of the City of San Diego, as follows: The San Diego Consolidated Gas & Electric Company is hereby authorized and directed to install 400 c.p. overhead street lamps at the intersections of 8th Avenue with J Street and L Street, and at the right of way line between the two railroad companies.

RESOLUTION NO. 71039 BE IT RESOLVED by the Council of the City of San Diego, as follows: The application of Ambrose Ferrari, 405 West University Avenue, for license to conduct public dance at "Ye Copper Kettle", 2161 Logan Avenue, on premises where intoxicating liquor is sold, is hereby granted; subject to compliance with existing regulations.

RESOLUTION NO. 71040 BE IT RESOLVED by the Council of the City of San Diego, as follows: The petition for paving Ibsen Street, between Rosecrans and Evergreen Streets, contained in Document No. 318623, be and it is hereby granted. Type of pavement to be 4"asphalt concrete.

The City Engineer is hereby authorized and directed to prepare and submit a plat of the district to be assessed for this proposed improvement.

RESOLUTION NO. 71041 BE IT RESOLVED by the Council of the City of San Diego, as follows: The petition for paving Florence Street, between 37th and 38th Streets, contained in Document No. 318796, be and it is hereby granted. Type of pavement to be 4" asphalt concrete.

The City Engineer is hereby authorized and directed to prepare and submit a plat of the district to be assessed for this proposed improvement.

RESOLUTION NO. 71042 BE IT RESOLVED by the Council of the City of San Diego, as follows: The petition of Mrs. Josephine H. Flood, 3223 Quimby Street, for the installation of a boulevard stop at the corner of Willow Street and Zola Street, be and it is hereby denied.

RESOLUTION NO. 71043 BE IT RESOLVED by the Council of the City of San Diego, as follows: The request of H. H. Horton, 350 Douglass Street, for the adoption of an ordinance establishing a setback line in alleys, be and it is hereby denied.

RESOLUTIOON NO. 71044

BE IT RESOLVED by the Council of the City of San Diego, as follows: The petition of Clinton Berry, 2305 - 3rd Avenue, requesting the suspension of the twelve dollar inspection by the Health Department for three apartment units on Lots K and L Block 264 Horton's Addition, and the granting of the inspection fee of four dollars covering said three units, be and it is hereby denied.

RESOLUTION NO. 71045 BE IT RESOLVED by the Council of the City of San Diego, as follows; The request of Mission Hills-Hillcrest Coordinating Council, Horace Mann Junior High School, by George E. Easton, Secretary, for the installation of a manually operated traffic signal at the intersection of Normal Street and Park Boulevard, be and it is hereby

RESOLUTION NO. 71046

WHEREAS, The Harbor Commission of the City of San Diego, California, is vested with the responsibility of maintaining and developing the Port of San Diego, its tidelands, marine terminal facilities, fishing industry and the movement of domestic and foreign water borne commerce to, from, and via this port; and

WHEREAS, registered steamship tonnage in the U.S. Intercoastal trade has been and is being curtailed, restricted, and rapidly reduced by charter transfer of vessels to other services or trades, by sale of vessels to foreign governments and/or transfer of vessels to

foreign flags; and

WHEREAS, domestic commerce moving in the intercoastal trade between U.S.Atlantic Coast ports and the Port of San Diego is an economical and an important mode of transportation to this port, the community and territory served by this port, and the shippers and receivers of intercoastal cargo using this port; and

WHEREAS, the U.S. intercoastal trade is said to be undertonnaged and shippers and receivers of waterborne cargo are said to be experiencing great difficulty in securing

space for the transportation of commodities moving in this trade; and

WHEREAS, it is alleged that approximately 123 vessels, which are said to be under the twenty-year statutory limit, as laid-up by reason of war conditions, many of which are

suitable for service in the intercoastal trade; therefore,

BE IT RESOLVED, that the City Council of the City of San Diego urge the U. S.Mari time Commission to provide to American shipping companies operating in the intercoastal trade, sufficient retistered vessel tonnage, which may be available in the laid-up fleet, to replace registered vessel tonnage which has been, and may in the future be, withdrawn from the U.S.Intercoastal trade route because of sale to foreign governments, transfer to foreign flags, or charter diversion to other services or trades; and

BE IT FURTHER RESOLVED, that a copy of this resolution, with appropriate letter of transmittal, be forwarded to Chairman Emory S. Land of the U.S. Maritime Commission.

Passed and adopted by the said Council of the said City of San Diego, California, this 26th day of March, 1940, by the following vote, to-wit: YEAS-Councilmen: Simpson, Weggenman, Housh, Fish, Knox and Flowers

NAYS-Councilmen: None ABSENT Mayor Benbough

ATTEST: HERBERT E. FISH VICE MAYOR OF THE CITY OF SAN DIEGO, CALIFORNIA FRED W. SICK City Clerk of the City of San Diego, California By AUGUST M. WADSTROM

Deputy I HEREBY CERTIFY that the above and foregoing resolution was passed by the Council of the said City of San Diego, at the time and by the vote, above stated.

FRED W. SICK

(SEAL)

(SEAL)

City Clerk of the City of San Diego, California By AUGUST M. WADSTROM

Deputy

R ESOLUTION NO. 71047
BE IT RESOLVED by the Council of the City of San Diego, as follows: The communication from Ocean Beach Women's Club, 2137 Sunset Cliffs Blvd., by Mrs. A. Dumont, Civic Department, bearing Document No. 319120, is hereby referred to the City Planning Engineer for the preparation and submission to this Council of a plan for the devel opment of the beaches within the City of San Diego.

RESOLUTION NO. 71048

BE IT RESOLVED by the Council of the City of San Diego, The City Manager is hereby authorized and directed to cause to be painted loading and unloading zones at the following locations:

On the west side of 13th Street, about 50 feet south of Market Street - an 18 foot zone,

On the north side of "G" Street, starting at a point 100 feet east of 12th Avenue an 18 foot zone,

In front of 755 State Street to serve the U.S. Forestry and Customs Service offices an 18 foot zone.

RESOLUTION NO. 71049

BE IT RESOLVED by the Council of the City of San Diego, as follows: The City Attorney is hereby authorized and directed to prepare an ordinance establishing a boulevard stop on the southwest corner and a boulevard stop on the northeast corner of Newton Avenue and Sigsbee Street, with the stops on Newton Avenue. The City Park Department is requested to take steps to have the shrubbery trimmed

at the southwest corner of Newton Avenue and Sigsbee Street, as a Safety measure.

RESOLUTION NO. 71050

BE IT RESOLVED by the Council of the City of San Diego, as follows: The City Attorney is hereby authorized and directed to prepare an ordinance prohibiting the parking of automobiles on the west side of Frontera Street, from Moorland Drive to Ingraham Street.

 $$\rm R$ E S 0 L U T I 0 N NO. 71051 BE IT RESOLVED by the Council of the City of San Diego, as follows: The interested City departments are hereby authorized and directed to accept the amounts shown below for delinquent street improvement bonds; as recommended by the City Funds Commission under Document No. 319121:

1. Block of six bonds in Block 224 and 225 Pacific Beach; amount offered by Herbert Kelly (Series 814) - \$275.00

2. Bond 679, Series, 1257, E. 62.5 feet of Lot 48 Block 2 Wilshire Place; amount offered by Walter and Bertha Blauman - \$200.00

3. Bond 7, Series 847, Lot 5, Block_11, F. T. Scripps Add. to La Jolla Park;

amount offered by Armistead B. Carter - \$184.39 4. Bonds 39 and 40, Series 799, Lots 7 & 8 Block 21 Fairmount; amount offered by The Essery Co. - Par and interest.

mudhole on "F" Street, be and it is hereby denied.

RESOLUTION NO. 71052 BE IT RESOLVED by the Council of the City of San Diego, as follows: The claim of May Turner Riach, M.D. Suite 334 Bank of America Building, San Diego! filed in the office of the City Auditor & Comptroller on January 15, 1940, against the City of San Diego, in the amount of \$93.72, with subsequent charges totaling \$136.62; said amount claimed to be due on account of property damage caused to her automobile by driving into a

RESOLUTION NO. 71053 BE IT RESOLVED by the Council of the City of San Diego, as follows: The claim of Caroline B. Perkins, 3535 Front Street, filed in the office of the City Auditor & Comptroller on March 5, 1940, against the City of San Diego, in the amount of \$65.00; said amount claimed to be due on account of personal injuries due to faulty construction and flagstones of the walk on the west side of Fifth Avenue near Ivy Lane, be and it is hereby granted, as recommended by the City Attorney under date of March 20, 1940, and as recommended by the City Auditor & Comptroller under date of March 22, 1940.

RESOLUTION NO. 71054 WHEREAS, the City Lakes Fish and Game Commission has recommended to the Council of the City of San Diego that the fishing season at the Barrett, Upper Otay and Lower Otay Reservoirs open on April 27, 1940; and

WHEREAS, the Council of the City of San Diego desires to adopt such recommendation, and by the terms of Ordinance No. 873 (New Series), adopted April 2, 1936, it is empowered to adopt such regulation; NOW, THEREFORE,

BE IT RESOLVED by the Council of the City of San Diego, as follows: That the fishing season at Barrett, Upper Otay and Lower Otay Reservoirs be, and

the same is hereby ordered to open on April 27, 1940. Passed and adopted by the said Council of the said City of San Diego, California, this 26th day of March, 1940, by the following vote, to-wit:

YEAS-Councilmen: Simpson, Weggenman, Housh, Fish, Knox and Flowers NAYS-Councilmen: None

ABSENT-Mayor Benbough

ATTEST: HERBERT E. FISH Vice Mayor of the City of San Diego, California FRED W. SICK

(SEAL)

City Clerk of the City of San Diego, California ByAUGUST M. WADSTROM

I HEREBY CERTIFY that the above and foregoing resolution was passed by the Council of the said City of San Diego, at the time and by the vote, above stated.

(SEAL)

FRED W. SICK City Clerk of the City of San Diego, California By AUGUST M. WADSTROM

Deputy.

 $$\rm R$ E S O L U T I O N NO. 71055 BE IT RESOLVED by the Council of the City of San Diego, as follows: There is hereby referred to the City Manager the verbal suggestion of Supervisor Walter Bellon that the City of San Diego join with the County of San Diego in creating a project to use C.C.C. labor for the purpose of irradicating the mosquito menace in Mission Valley.

RESOLVED by the Council of the City of San Diego, as follows: The City Manager and the City Attorney are hereby authorized and directed to prepare and present to the Council an ordinance providing for the licensing of all dogs within the city limits of San Diego.

 $$\rm R$ E S 0 L U T I 0 N NO. 71057 BE IT RESOLVED by the Council of the City of San Diego, as follows: The City Manager is hereby authorized to enter into a contract for the employment of George W. Thompson as boxing instructor, full time, in the Playground Department, for a period of two months at \$154.00 per month.

RESOLUTION NO. 71058 WHEREAS, it appears by a communication from Fred D. Pyle, Hydraulic Engineer of the City of San Diego, dated March 26, 1940, on file with the City Clerk, that the work performed by Walter Ferem, A.J.Renwick and K.P.Ellis, co-partners, doing business under the firm name and style of WALTER FEREM COMPANY, under their contract for sandblasting, painting and enameling the Chesterton Water Tank, which said contract is dated January 13, 1940, and is on file in the office of the City Clerk of said City as Document No. 317796, have been performed and completed in accordance with the plans and specifications therefor to the satisfaction of the Hydraulic Engineer in charge of and having supervision over the performance of said work, and the acceptance thereof is recommended by him; NOW, THEREFORE,

BE IT RESOLVED by the Council of the City of San Diego, as follows: That the materials furnished and work performed in sandblasting, painting and enameling the Chesterton Water Tank, by Walter Ferem, A.J. Renwick and K.P. Ellis, co-partners, doing business under the firm name and style of Walter Ferem Company, the contractors under said contract, be, and the same are hereby accepted by the City of San Diego.

BE IT FURTHER RESOLVED, that any and all moneys withheld from said contractors under the provisions of said contract shall be payable at the time, in the manner, upon the conditions, and subject to the provisions, all as set forth in said contract.

BE IT FURTHER RESOLVED, that the City Clerk be, and he is hereby instructed to execute and file with the County Recorder of the County of San Diego a notice of the completion and acceptance of said contract work by said City.

Approved as to form by: D.L.AULT Passedand adopted by the said Council of the said City of San Diego, California, this 26th day of March, 1940, by the following vote, to-wit:

YEAS-Councilmen: Simpson, Weggerman, Housh, Fish, Knox and Flowers

NAYS-Councilmen: None ABSENT-Mayor Benbough

> ATTEST: HERBERT E. FISH Vice Mayor of the City of San Diego, California FRED W. SICK

City Clerk of the City of San Diego, California

By AUGUST M. WADSTROM

Deputy.

I HEREBY CERTIFY that the above and foregoing resolution was passed by the Council of the said City of San Diego, at the time and by the vote, above stated.

(SEAL)

(SEAL)

FRED W. SICK City Clerk of the City of San Diego, California By AUGUST M. WADSTROM

Deputy.

RESOLUTION NO. 71059

BE IT RESOLVED by the Council of the City of San Diego, as follows: The City Attorney is hereby authorized and directed to prepare and present the proper resolution to cancel water accounts which are uncollectable by reason of bankruptcy, change of owner, vacant property, houses burned or town down, consumers moved out of the City, and indigents who are not covered by any welfare agency, as recommended by the City Manager!

RESOLUTION NO. 71060

BE IT RESOLVED by the Council of the City of San Diego, as follows: The City Attorney is hereby authorized and directed to prepare a resolution requesting the Board of Supervisors to make settlement with the City of San Diego for current used by the County of San Diego at the Federal Building during occupancy of the building for WPA projects use, on a basis of fifty per cent of the disputed bill phus the full amount of the metered service since December 8, 1939, as recommended by the City Manager.

R E S O L U T I O N NO. 71061

BE IT RESOLVED by the Council of the City of San Diego, as follows:

That the plans, drawings, typical cross-sections, profiles and specifications for the grading and paving of the ALLEY IN BLOCK F, McFADDEN AND BUXTON'S NORTH PARK and ALLEY IN BLOCK F, McFADDEN AND BUXTON'S NORTH PARK and ALLEY IN BLOCK F, McFADDEN AND BUXTON'S NORTH PARK and ALLEY IN BLOCK F, McFADDEN AND BUXTON'S NORTH PARK and ALLEY IN BLOCK F, McFADDEN AND BUXTON'S NORTH PARK and ALLEY IN BLOCK F, McFADDEN AND BUXTON'S NORTH PARK and ALLEY IN BLOCK F, McFADDEN AND BUXTON'S NORTH PARK and ALLEY IN BLOCK F, McFADDEN AND BUXTON'S NORTH PARK and ALLEY IN BLOCK F, McFADDEN AND BUXTON'S NORTH PARK and ALLEY IN BLOCK F, McFADDEN AND BUXTON'S NORTH PARK and ALLEY IN BLOCK F, McFADDEN AND BUXTON'S NORTH PARK BUXTON'S NORTH PARK BUXTON'S NORTH PARK BUXTON'S NORTH BU IN BLOCK 33, PARK VILLAS, in said City, between the north line of Dwight Street and the south line of Landis Street, as prepared by the City Engineer of the City of San Diego and filed in the office of the City Clerk of said City on March 4, 1940, under Document No. 318682, be, and the same are hereby approved and adopted as the official plans, drawings, typical cross-sections, profiles and specifications for said work and improvement.

BE IT FURTHER RESOLVED that that certain Plat No. 1768, showing the exterior boundaries of the district to be included in the assessment for the work and improvement upon the said alley hereinabove mentioned, be, and the same is hereby approved; and the City Clerk of said City is hereby directed to file said plat in the office of the City En-

gineer of said City.

RESOLUTION OF INTENTION NO. 71062 ALLEY IN BLOCK F, McFADDEN AND BUSTON'S NORTH PARK AND ALLEY IN BLOCK 33, PARK VILLAS.

RESOLVED, that it is the intention of the Council of the City of San Diego, California, to order the following work to be done and improvement to be made in said City, to-wit: That the ALLEY IN BLOCK F, McFADDEN AND BUXTON'S NORTH PARK and ALLEY IN BLOCK 33, PARK VILLAS, in said City, between the north line of Dwight Street and the south line of Landis Street, be graded, and the subgrade prepared; and that said alley be paved with a six inch pavement consisting of a three inch crushed stone sub-base, two inch asphalt concrete base and a one inch asphalt concrete wearing surface.

All of the said work hereinbefore generally described shall be constructed in the manner, at the locations, within the limits, of the materials, and of the dimensions as shown upon and in accordance with the plans, profiles, drawings, typical cross-sections and specifications therefor contained in Document No. 318682, on file in the office of the City Clerk of said City, and copies of which are on file in the office of the City Enginer of said City, and by this reference thereto all said plans, profiles, drawings, typical cross-sections and

specifications are made a part hereof.

The said Council hereby determines and declares that serial bonds shall be issued to represent each assessment of twenty-five dollars or more remaining unpaid after the full expiration of thirty days from the date of the warrant, to represent the expenses of said work and improvement. Said serial bonds shall extend over a period ending nine years from the second day of January next succeeding the fifteenth day of the next October following their date, and an even annual proportion of the principal sum thereof shall be payable by coupon on the second day of January every year after the fifteenth day of the next October following their date until the whole is paid, Said bonds shall bear interest at the rate of six per cent per annum, interest payable semi-annually by coupon, on all sums unpaid until the whole of said principal and interest are paid. Said bonds shall be issued and the principal and interest thereof shall be paid under and in pursuance of the Improvement Act of 1911, and amendments thereto.

That the contemplated work and improvement hereinbefore mentioned is in the opinion of said Council of more than local and ordinary public benefit, and the expenses of such work and improvement are made chargeable upon the district hereinafter described, and said Council does hereby declare said district to be the district benefited by said work and improvement, and to be assessed to pay the costs and expenses thereof. Said district is described as follows, to-wit: All that real property in the said City of San Diego included within the exterior boundary lines of said district, as shown upon that certain plat No. 1768, indicating the exterior boundary lines of such district, which plat, approved by the Council, is on file in the office of the City Engineer of said City; excepting therefrom all public streets, roads, alleys, avenue and highways. Reference is hereby made to said plat for a particular description of such district.

The Council in accordance with the provisions of Art. XII of the Charter of said

City, have ascertained and declared by the adoption of Resolution No. 70975, adopted on the 12th day of March, 1940, that the prevailing rate of per diem wages paid by private employers in the said City of San Diego, for the same quality of service for a day of eight (8) hours for each craft, labor, type of workman or mechanic needed to execute said work, is as follows:

, , , , , , , , , , , , , , , , , , , ,	Per 8 hour day	Per hour
Asphalt raker	\$ 5.00	\$0.625
Asphalt sprēader ·	5.00	0.625
Autommechanic	6.00	0.75
Backfill machine operator	6.00	0.75
Blacksmith	6.00	0.75
Blademan	6.00	0.75
Bricklayer	12.00	1.50
Bricklayer tender	7.00	0.875
Bulldozer operator	6.00	0.75
Bulldozer operator over: 50 HP	10.00	1.25
Carpenter	8.00	1.00
Caulker	6.00	0.75
Cement finisher	10.00	1.25
Clerk	6.00	0.75
Compressor operator	10.00	1.25
Concrete mixerman	7.00	0.875
Concrete spreader	5. 00	0.625
Concrete tamper	5.00	0.625
Crane operator	9.00	1.125
Driller	₹.00	0.875
Drill sharpener	6.00	0.75
Electrician	10.00	1.25
Engineer, hoisting	10.00	1.25
Engineer, asphalt plant	10.00	1.25
Finish machine operator	6.00	0.75
Form setter	6.00	0.75
Jackhammer man	7.00	0.875
Kettleman, asphalt or lead	6.00	0.75
Laborer, common	5.00	0.625
Materialman	6.00	0.75
Pipelayer	6.00	0.75
Plumber	10.00	1.25
Powderman	. 6.00	0.75
Pumpman	6.00	0.75
Reinforcing steel worker	10.00	1.25
Road grader operator	6.00	0.75
Roller operator	10.00	1.25
Shovel operator, 1 yard and over	10.00	1.25
Shovel operator, less than 1 yard	8.00	1.00
Shovel fireman and watchman	7.00	0.875
Shovel oiler	6.00 .	0.75
Teamster	5.00	0.625
Tractor operator, over 50HP	10.00	1.25
Tractor operator, 50 HP and under	6.00	0.75 0.75
Time keeper	6.00	0.75
Trenching machine operator	10.00	1.25 0.68
Truck driver, 15,500 lbs and under	5.44	0.68
Truck driver, over 15,500 lbs	6.00	0.75
Watchman	5.00	0.625
Welder	11.00	1.375
Skilled labor not above listed Legal holidays, including Sundays and	8.00	1.00
LEVAL DOLLOAVS, INCLUDING DUNDAVS AND	DALUTGAVS WHERE CTATES	work a tive

Legal holidays, including Sundays and Saturdays where crafts work a five day week! and other overtime when permitted by law, to be paid for at the rate of time and one half. NOTICE IS HEREBY GIVEN, that on Tuesday, the 23rd day of April, 1940, at 10:00 o'clock A.M., in the Council Chamber of the City Hall of said The City of San Diego, any and all persons having any objections to the proposed work or improvement, to the grade at which said work is to be done, or to the extent of the district to be assessed to pay the costs and expenses of said proposed work or improvement, may appear before said Council and show cause why said proposed improvement should not be carried out in accordance with this Resolution.

That the Clerk of said City be, and he is hereby directed to cause this Resolution of Intention to be published twice in the San Diego Union, a daily newspaper published and

circulated in said City, and hereby designated for that purpose by the Council. That the Clerk of said City be, and is hereby directed to mail notice of the adopt ion of this Resolution of Intention, postage prepaid, to all persons owning real property proposed to be assessed, whose names and addresses appear on the last equalized County Ass essment Roll, at his address as shown upon such roll, and to any person, whether owner in fee or having a lien upon, or legal or equitable interest in any land within said proposed district, who has filed his name and address and the designation of the land in which he is interested with the Clerk of said City, all in the time, form and manner required by law.

The Clerk of said City shall, upon completion of the mailing of said notices, file with the City Council an affidavit setting forth time and manner of the compliance with the above requirements for mailing such notices.

That the City Engineer of said City shall, after the adoption of this Resolution of Intention, cause to be conspicuously posted along the line of said contemplated work or improvement, at not more than three hundred feet in distance apart, but not less than three in all, notices of the passage of this Resolution of Intention, and when the work to be dome is only upon an entire crossing or intersection, or any part thereof, he shall cause such notices to be conspicuously posted in front of each quarter block or irregular block liable to be assessed, and when the work is chargeable upon a district, he shall cause such notices to be conspicuously posted upon all open streets within such district at not more than thre hundred feet in distance apart on each street so posted; all in the time, form and manner required by law; and thereupon said City Engineer shall cause to be filed in the office of the City Clerk of said City, an affidavit showing the posting of said notices of improvement.

All of the herein proposed work shall be done in pursuance of an Act of the Legis# lature of the State of California, designated as the "Improvement Act of 1911," approved April 7, 1911, and amendments thereto.

Passed and adopted by the said Council of the said City of San Diego, California, this 26th day of March, 1940, by the following vote, to-wit:

YEAS-Councilmen: Simpson, Weggenman, Housh, Fish, Knox and Flowers

NAYS-Councilmen: None ABSENT-Mayor Benbough

ATTEST: HERBERT E. FISH Vice Mayor of the City of San Diego, California (SEAL)

FRED W. SICK

City Clerk of the City of San Diego, California
By AUGUST M. WADSTROM

Deputy.

I HEREBY CERTIFY that the above and foregoing resolution was passed by the Council of the said City of San Diego, at the time and by the vote, above stated.

FRED W. SICK

City Clerk of the City of San Diego, California

By AUGUST M. WADSTROM Deputy.

(SEAL)

RESOLUTION OF AWARD NO. 71063

North and South Alleys in Blocks 3 and 4, Hartley's North Park.
RESOLVED, that the Council of the City of San Diego, California, having in open session on the 19th day of March, 1940, opened, examined and publicly declared all sealed proposals or bids for the following work to be done and improvement to be made in said City to-wit:

All the street work described in Resolution of Intention No.70673, adopted by the Council on January 23, 1940, and on file in the office of the City Clerk of said City for the grading and paving of the NORTH AND SOUTH ALLEYS IN BLOCKS 3 AND 4, HARTLEY'S NORTH PARK, in the City of San Diego, California, within the limits and as particularly described in said Resolution of Intention.

For a particular description of the work reference is hereby made to said

Resolution of Intention.

The costs and expenses of said work and improvement are to be assessed upon the district which is more particularly described in said Resolution of Intention.

The said Council determined that serial bonds extending over a period ending nine years from the second day of January next succeeding the fifteenth day of the next October following their date, bearing interest at the rate of six per cent. per annum, shall be issued to represent assessments of twenty-five dollars or more for the expenses of said work and improvement, as provided by the Improvement Act of 1911, and amendments thereto.

For further particulars, reference is hereby made to said Resolution of Intention. Said Council hereby rejects all of said proposals or bids, except the next herein mentioned, and hereby awards the contract for said work or improvement to the lowest, regular responsible bidder, to-wit: To HARRY L.FOSTER at the prices named in his bid, for said work, on file in the office of the Clerk of said City of San Diego, to-wit:

Excavation, per cubic yard\$0.48
Preparation of subgrade, per square foot,\$0.01
Pavement, per square foot,\$0.154

The City Clerk of said City is hereby directed to cause a notice of this award to be published twice in the San Diego Union, a daily newspaper published and circulated in said City, and hereby designated for that purpose by said Council.

Passed and adopted by the said Council of the said City of San Diego, California, this 26th day of March, 1940, by the following vote, to-wit:

YEAS-Councilmen: Simpson, Weggenman, Housh, Fish, Knox and Flowers

NAYS-Councilmen: None ABSENT² Mayor Benbough

(SEAL)

ATTEST. HERBERT E. FISH

Vice Mayor of the City of San Diego, California FRED W. SICK

City Clerk of the City of San Diego, California
By AUGUST M. WADSTROM Deputy

I HEREBY CERTIFY that the above and foregoing resolution was passed by the Council of the said City of San Diego, at the time and by the vote, above stated.

FRED W. SICK

(SEAL)

City Clerk of the City of San Diego, California
By AUGUST M. WADSTROM Deputy

RESOLUTION OF AWARD NO. 71064

University Avenue Lighting District No. 2

RESOLVED, that the Council of the City of San Diego, California, having in open session on the 19th day of March, 1940, opened, examined and publicly declared all sealed proposals or bids offered for doing the following work, to-wit:

The furnishing of electric current for the lighting of the ornamental street lights located on the curb lines of the following streets in the City of San Diego, California, to-wit:

FOURTH AVENUE, between the south line of Washington Street and the north line of Robinson Avenue;

FIFTH AVENUE, between the south line of University Avenue and the north line of Robinson Avenue; and

UNIVERSITY AVENUE, between the easterly line of Third Avenue and the westerly line of Park Boulevard.

Such furnishing of electric current shall be for a period of one year from and including March 16, 1940, to-wit, to and including March 15, 1941.

All of said work shall be done strictly in accordance with the plans and specifi-

All of said work shall be done strictly in accordance with the plans and specifications contained in the report of the City Engineer of said City, being document entitled, "Engineer's Report and Assessment for University Avenue Lighting District No. 2," filed January 8, 1940, in the office of the City Clerk of said City.

RESOLUTION OF AWARD NO. 71064

University Avenue Lighting District No. 2

Resolved, that the Council of the City of San Diego, California, having in open session on the 19th day of March, 1940, opened, examined and publicly declared all sealed proposals or bids offered for doing the following work, to-wit:

The furnishing of electric current for the lighting of the ornamental street lights located on the curb lines of the following streets in the City of San Diego, California, towit:

FOURTH AVENUE, between the south line of Washington Street and the north line of Robinson Avenue;

FIFTH AVENUE, between the south line of University Avenue and the north line of Robinson Avenue; and UNIVERSITY AVENUE, between the easterly line of Third Avenue and the westerly line

of Park Boulevard.

Such furnishing of electric current shall be for a period of one year from and including March 16, 1940, to-wit, to and including March 15, 1941.

All of said work shall be done strictly in accordance with the plans and specifica-

tions contained in the report of the City Engineer of said City, being document entitled, "Engineer's Report and Assessment for University Avenue Lighting District No. 2," filed January 8, 1940, in the office of the City Clerk of said City.

Said Council hereby rejects all of said proposals or bids, except the next herein mentioned, and hereby awards the contract for said work to the lowest responsible bidder, towit:

To: SAN DIEGO CONSOLIDATED GAS & ELECTRIC COMPANY, at the prices specified in its bid for said work, on file in the office of the Clerk of said City of San Diego, to-wit: ONE THOUSAND SIX HUNDRED THIRTY-FIVE DOLLARS (\$1,635.00)

And said Council does hereby require and fix the sum of FOUR HUNDRED NINE DOLLARS (\$409.00) as the penal sum of the undertaking to be given for the faithful performance of the contract for the doing of said work.

The Clerk of said City of San Diego is hereby directed to serve written notice upon the said SAN DIEGO CONSOLIDATED GAS & ELECTRIC COMPANY, the bidder depositing the said lowest responsible bid, that the contract has been awarded to said bidder, for the doing of said work.

AND BE IT FURTHER RESOLVED, that a majority of the members of the Council of said City of San Diego be, and they are, authorized and directed to enter into said contract with said SAN DIEGO CONSOLIDATED GAS & ELECTRIC COMPANY on behalf of said City of San Diego.

Passed and adopted by the said Council of the said City of San Diego, California, this 26th day of March, 1940, by the following vote, to-wit:

YEAS-Councilmen Simpson, Weggenman, Housh, Fish, Knox and Flowers NAYS-Councilmen None

ABSENT - Mayor Benbough

(SEAL) ATTEST;

HERBERT E. FISH

Vice Mayor of the City of San Diego, California FRED W. SICK

City Clerk of the City of San Diego, California
By AUGUST M. WADSTROM Deputy

I HEREBY CERTIFY that the above and foregoing resolution was passed by the Council of the said City of San Diego, at the time and by the vote, above stated.

FRED W. SICK

(SEAL)

City Clerk of the City of San Diego, California, By AUGUST M. WADSTROM Deputy

RESOLUTION ORDERING WORK NO. 71065 Alley in Block 26, Ocean Beach

RESOLVED, By the Council of The City of San Diego, California, that the public interest and convenience require the work hereinafter described to be done, and therefore the said Council hereby orders the following work to be done and improvement to be made in said City, to-wit:

All the street work and improvement described in Resolution of Intention No.70828, adopted by the Council on February 20, 1940, and on file in the office of the City Clerk of said City for the grading, paving and otherwise improving of the ALLEY IN BLOCK 26, OCEAN BEACH, in the City of San Diego, California, within the limits and as particularly described in said Resolution of Intention.

For a particular description of the work reference is hereby made to said Resolution of Intention.

The costs and expenses of said work and improvement are to be assessed upon the district which is more particularly described in said Resolution of Intention.

The said Council determined that serial bonds extending over a period ending nine years from the second day of January next succeeding the fifteenth day of the next October following their date, bearing interest at the rate of six per cent per annum, shall be issued to represent assessments of twenty-five dollars or more for the expenses of said work and improvement, as provided by the Improvement Act of 1911, and amendments thereto.

For further particulars, reference is hereby made to said Resolution of Intention. The City Clerk of said City is hereby directed to post conspicuously for five (5) days, on or near the Council chamber door of the said Council, in the manner and form required by law, a notice, with specifications, together with a copy of the prevailing wage adopted by Resolution No. 70754, adopted on the 6th day of February, 1940, all of which is more particularly set forth in the Resolution of Intention, inviting sealed proposals or bids for doing the work ordered; and said Clerk is hereby directed to publish twice in the San Diego Union, a daily newspaper published and circulated in said City, and hereby designated for that purpose by said Council a notice inviting such proposals for doing the said work, and referring to the specifications and prevailing wage schedule posted or on file.

Passed and adopted by the said Council of the said City of San Diego, California, this 26th day of March, 1940, by the following vote, to-wit:

YEAS- Councilmen: Simpson, Weggenman, Housh, Fish, Knox and Flowers

NAYS-Councilmen: None ABSENT - Mayor Benbough

(SEAL) ATTEST:

HERBERT E. FISH

Vice Mayor of the City of San Diego, California

FRED W. SICK

City Clerk of the City of San Diego, California By AUGUST M. WADSTROM Deputy

I HEREBY CERTIFY that the above and foregoing resolution was passed by the Council of the said City of San Diego, at the time and by the vote, above stated.

(SEAL)

FRED W. SICK

City Clerk of the City of San Diego, California
By AUGUST M. WADSTROM Deputy

RESOLUTION ORDERING WORK NO. 71066

Hawthorn Street

RESOLVED, By the Council of The City of San Diego, California, that the public interest and convenience require the work hereinafter described to be done, and therefore the said Council hereby orders the following work to be done and improvement to be made in said City, to-wit:

All the street work described in Resolution of Intention No. 70830, adopted by the Council on February 20, 1940, and on file in the office of the City Clerk of said City for the grading and paving of HAWTHORN STREET, in the City of San Diego, California, within the limits and as particularly described in said Resolution of Intention.

For a particular description of the work reference is hereby made to said Resolution of Intention.

The costs and expenses of said work and improvement are to be assessed upon the District which is more particularly described in said Resolution of Intention.

The said Council determined that serial bonds extending over a period ending nine years from the second day of January next succeding the fifteenth day of the next October following their date, bearing interest at the rate of six per cent per annum, shall be issued to represent assessments of twenty-five dollars or more for the expenses of said work and improvement, as provided by the Improvement Act of 1911, and amendments thereto.

For further particulars, reference is hereby made to said Resolution of Intention. The City Clerk of said City is hereby directed to post conspicuously for five (5) days, on or near the Council chamber door of the said Council, in the manner and form required by law, a notice, with specifications, together with a copy of the prevailing wage adopted by Resolution No. 70755, adopted on the 6th day of February, 1940, all of which is more particularly set forth in the Resolution of Intention, inviting sealed proposals or bids for doing the work ordered; and said Clerk is hereby directed to publish twice in the San Diego Union, a daily newspaper published and circulated in said City, and hereby designated for that purpose by said Council a notice inviting such proposals for doing the said work, and referring to the specifications and prevailing wage schedule posted or on file. Passed and adopted by the said Council of the said City of San Diego, California, this 26th day of March, 1940, by the following vote, to-wit: YEAS-Councilmen: SIMPSON, WEGGENMAN, HOUSH, FISH, KNOX and FLOWERS NAYS-Councilmen: None ABSENT- Mayor Benbough HERBERT E. FISH Vice Mayor of the City of San Diego, California (SEAL) ATTEST: FRED W. SICK City Clerk of the City of San Diego, California
By AUGUST M. WADSTROM Deputy I HEREBY CERTIFY that the above and foregoing resolution was passed by the Council of the said City of San Diego, at the time and by the vote, above stated. FRED W. SICK City Clerk of the City of San Diego, California (SEAL) By AUGUST M. WADSTROM Deputy RESOLUTION ORDERING IMPROVEMENT NO. 71067 Kensington Manor Lighting District No.1 RESOLVED, by the Council of the City of San Diego, California, that the public interest and convenience of said City require that the following improvement be made within said City, and therefore the said Council hereby orders the said following improvement to be made, to-wit: The furnishing of electric current for the lighting of the ornamental street lights licated on: KENSINGTON DRIVE, between Jefferson Avenue and Hilldale Road; CANTERBURY DRIVE, for its entire length; SUSSEX DRIVE, for its entire length; WESTMINSTER TERRACE, for its entire length; NORFOLK TERRACE, between Kensington Drive and the easterly line of Kensington Manor Unit No. 1; ROCHESTER ROAD, for its entire length; LYMER DRIVE, for its entire length; MARLBOROUGH DRIVE, between Jefferson Avenue and Palisades Road; EDGEWARE ROAD, between the westerly prolongation of the southerly line of Lot 10, Block 13, Kensington Park and Canterbury Drive, and between Middlesex Drive and Bedford Drive: HEMPSTEAD CIRCLE, for its entire length; HILLDALE ROAD, for its entire length; MIDDLESEX DRIVE, for its entire length; BEDFORD DRIVE, for its entire length; HASTINGS ROAD, for its entire length; BRISTOL ROAD, for its entire length; ROXBURY ROAD, for its entire length; BRAEBURN ROAD, for its entire length; PALISADES ROAD, for its entire length; and RIDGEWAY, for its entire length. Such furnishing of electric current shall be for a period of one year, from and including May 1, 1940, to-wit; to and including April 30, 1941. All of said work shall be done strictly in accordance with the plans and specifications contained in the report of the City Engineer of said City, being document entitled, "Engineer's Rport and Assessment for Kensington Manor Lighting District No. 1," filed February 14, 1940, in the office of the City Clerk of said City. And Be It Further Resolved that said Council declares, and said Council does hereby declare, that on the 19th day of March, 1940, said Council did by Resolution No. 70992 confirm the proposed assessment of the total amount of the costs and expenses of said proposed improvement, heretofore made and filed with the Clerk of said Council by the City Engineer of said City, and which said proposed assessment is contained in document entitled, "Engineer's Report and Assessment for Kensington Manor Lighting District No. 1," on file in the office of said City Clerk; and adopted as a whole the report of said City Engineer, as contained in said document. And Be It Further Resolved that the said assessment is hereby levied upon the respecttive subdivisions of land in the assessment district, more particularly described in said assessment and report, and the diagram attached thereto, and made a part thereof. That the Clerk of said City of San Diego is hereby directed to transmit to the Treasurer of the said City of San Diego, the diagram and assessment contained in said report of said City Engineer. Passed and adopted by the said Council of the said City of San Diego, California, this 26th day of March, 1940, by the following vote, to-wit: YEAS- Councilmen: SIMPSON, WEGGENMAN, HOUSH, FISH, KNOX and FLOWERS NAYS Councilmen: None ABSENT- Mayor Benbough HERBERT E. FISH

(SEAL)ATTEST:

Vice Mayor of The City of San Diego, California. FRED W. SICK

City Clerk of The City of San Diego, California. By AUGUST M. WADSTROM Deputy.

I HEREBY CERTIFY that the above and foregoing resolution was passed by the Council of the said City of San Diego, at the time and by the vote above stated.

(SEAL)

FRED W. SICK City Clerk of The City of San Diego, California. By AUGUST M. WADSTRON Deputy.

RESOLUTION NO. 71068. APPROVING ENGINEER'S REPORT AND FIXING TIME AND PLACE FOR HEARING THEREON - PORTIONS OF GARRISON STREET & EVERGREEN STREET. WHEREAS, the City Engineer of The City of San Diego, California, having made and filed on the 18th day of March, 1940, with the Clerk of the Council of said City of San Diego, a report in writing, on the proposed improvement of GARRISON STREET, between the northwesterly line of Rosecrans Street and the southeasterly line of Willow Street; and EVERGREEN STREET, between the northeasterly line of Garrison Street and the southwesterly line of Hugo Street, in said City, in conformity with the provisions of the Special Assessment, Investigation, Limitation and Majority Protest Act of 1931; and WHEREAS, this Council has duly considered said report; NOW, THEREFORE, BE IT RESOLVED, By the Council of The City of San Diego, as follows: That said report of the City Engineer be, and the same is hereby approved by this

Council. BE IT FURTHER RESOLVED, that Tuesday, the 30th day of April, 1940, at 10:00 o'clock in the forenoon of said day and the Council Chamber on the second floor of the City Hall, in said City of San Diego, be, and the same hereby are appointed as the time and place for

hearing on said report; that it be, and it is hereby ordered that such hearing shall be held before the Council of said City; and that the City Clerk of said City be, and he is hereby authorized and directed to mail notice, with postage thereon prepaid, to each person to whom land in the proposed assessment district is assessed on the last equalized assessment County assessment roll, at his address as shown on said roll, and to any person, whether owner in fee or having a lien upon or legal or equitable interest in any land within the proposed district, who has filed his name and address and a designation of the lands in which he is interested with said Clerk; said notice to be mailed at least thirty (30) days prior to the date of said hearing.

Passed and adopted by the said Council of the said City of San Diego, California, this 26th day of March, 1940, by the following vote, to-wit:

YEAS-Councilmen: SIMPSON, WEGGENMAN, HOUSH, FISH, KNOX and FLOWERS

NAYS-Councilmen None ABSENT º MAYOR BENGOUGH

(SEAL) ATTEST:

HERBERT E. FISH Vice Mayor of the City of San Diego, California FRED W. SICK

City Clerk of the City of San Diego, California By AUGUST M. WADSTROM Deputy

I HEREBY CERTIFY that the above and foregoing resolution was passed by the Council of the said City of San Diego, at the time and by the vote, above stated.

(SEAL)

FRED W. SICK City Clerk of the City of San Diego, California By AUGUST M.WADSTROM Deputy

RESOLUTION NO. 71069. APPROVING ENGINEER'S REPORT AND FIXING TIME AND PLACE FOR HEARING THEREON-ALLEY IN BLOCK 169, UNIVERSITY HEIGHTS WHEREAS, the City Engineer of The City of San Diego, California, having made and filed on the 18th day of March, 1940, with the Clerk of the Council of said City of San Diego, a report in writing, on the proposed improvement of the ALLEY IN BLOCK 169, UNIVER-SITY HEIGHTS, between the north line of Lincoln Avenue and the south line of Polk Avenue, in said City, in conformity with the provisions of the Special Assessment, Investigation, Limitation and Majority Protest Act of 1931; and

WHEREAS, this Council has duly considered said report; NOW, THEREFORE, BE IT RESOLVED, By the Council of The City of San Diego, as follows; That said report of the City Engineer be, and the same is hereby approved by this

Council. BE IT FURTHER RESOLVED, that Tuesday, the 30th day of April, 1940, at 10:00 o'clock in the forenoon of said day and the Council Chamber on the second floor of the City Hall, in said City of San Diego, be, and the same hereby are appointed as the time and place for hearing on said report; that it be, and it is hereby ordered that such hearing shall be held before the Council of said City, and that the City Clerk of said City be, and he is hereby authorized and directed to mail notice, with postage thereon prepaid, to each person to whom land in the proposed assessment district is assessed on the last equalized assessment County assessment roll, at his address as shown on said roll, and to any person, whether owner in fee or having a lien upon or legal or equitable interest in any land within the proposed district, who has filed his name and address and a designation of the lands in which he is interested with said Clerk; said notice to be mailed at least thirty (30) days prior to the date of said hearing.

Passed and adopted by the said Council of the said City of San Diego, California, this 26th day of March, 1940, by the following vote, to-wit:

YEAS-Councilmen: SIMPSON, WEGGENMAN, HOUSH, FISH, KNOX and FLOWERS

NAYS-Councilmen: None ABSENT- Mayor Benbough (SEAL) ATTEST:

HERBERT E. FISH Vice Mayor of the City of San Diego, California FRED W. SICK

City Clerk of the City of San Diego, California By AUGUST M. WADSTROM Deputy

I HEREBY CERTIFY that the above and foregoing resolution was passed by the Council of the said City of San Diego, at the time and by the vote, above stated. FRED W. SICK

(SEAL)

City Clerk of the City of San Diego, California By AUGUST M. WADSTROM Deputy

RESOLUTION NO. 71070. RESOLUTION DIRECTING THE WORK TO BE DONE UNDER THE DIRECTION OF THE CITY ENGINEER - ALLEY IN BLOCK 26, OCEAN BEACH

WHEREAS, the Council of The City of San Diego did, on the 20th day of February, 1940, pass its Resolution of Intention No.70828, to order certain work to be done and improvement to be made in the ALLEY IN BLOCK 26, OCEAN BEACH, in said City, between the northwesterly line of Froude Street and the southeasterly line of Ebers Street, which Resolution of Intention is hereby expressly referred to for further particulars, and said Council did thereafter on the 26th day of March, 1940, duly pass its Resolution Ordering Work No. 71065, ordering said work to be done and said improvement to be made in said ALLEY IN BLOCK 26, OCEAN BEACH, which said Resolution Ordering Work is also hereby referred to for further particulars; and

WHEREAS, said Council desires that said work be done under the direction of the

City Engineer of said City; NOW, THEREFORE,

BE IT RESOLVED, By the Council of The City of San Diego, as follows: That said Council does hereby direct that the aforesaid work shall be done under the direction of the City Engineer of said City, and the materials used shall comply with said specifications and be to the satisfaction of said City Engineer, instead of the Superintendent of Streets of said City.

Passed and addopted by the said Council of the said City of San Diego, California, this 26th day of March, 1940, by the following vote, to-wit:

YEAS-Councilmen: SIMPSON, WEGGENMAN, HOUSH, FISH, KNOX and FLOWERS NAYS-Councilmen: None

ABSENT- MAYOR BENBOUGH

(SEAL) ATTEST:

HERBERT E. FISH Vice Mayor of the City of San Diego, California FRED W. SICK

<u>City Clerk of the City of San Diego, California</u>

By AUGUST M. WADSTROM Deputy

I HEREBY CERTIFY that the above and foregoing resolution was passed by the Council of the said City of San Diego, at the time and by the vote, above stated

(SEAL)

FRED W. SICK
City Clerk of the City of San Diego, California
By AUGUST M. WADSTROM Deputy

RESOLUTION NO. 71071. RESOLUTION DIRECTING THE ASSESSMENT TO BE
MADE AND SIGNED BY THE CITY ENGINEER - ALLEY IN BLOCK 26,0CEAN BEACH.
WHEREAS, the Council of The City of San Diego, did on the 20th day of February,1940,
pass Resolution of Intention No. 70828, ordering certain work and improvements to be made in
pursuance of proceedings taken under the "Improvement Act of 1911" and which are described
in said Resolution of Intention, reference to said Resolution being hereby expressly made
for further particulars; and

WHEREAS, said Council desires that the assessment hereafter to be made in the pro-

ceeding shall be made and signed by the City Engineer; NOW, THEREFORE,

BE IT RESOLVED, By the Council of The City of San Diego, as follows:

That the assessment hereafter to be made, covering cost and expenses of the work to be done and improvement to be made, as described in said Resolution of Intention No. 70828, shall be made and signed by the City Engineer instead of by the Superintendent of Streets of said City.

Passed and adopted by the said Council of the said City of San Diego, California, this 26th day of March, 1940, by the following vote, to-wit:

YEAS-Councilmen: SIMPSON, WEGGENGAN, HOUSH, FISH, KNOX and FLOWERS

NAYS- Councilmen: None ABSENT-MAYOR BENBOUGH

(SEAL) ATTEST:

HERBERT E. FISH

Vice Mayor of the City of San Diego, California FRED W. SICK

City Clerk of the City of San Diego, California
By AUGUST M. WADSTROM Deputy

I HEREBY CERTIFY that the above and foregoing resolution was passed by the Council of the said City of San Diego, at the time and by the vote, above stated.

FRED W. SICK

(SEAL)

City Clerk of the City of San Diego, California
By AUGUST M. WADSTROM Deputy

RESOLUTION NO. 71072. RESOLUTION DIRECTING THE WORK TO BE DONE UNDER THE DIRECTION OF THE CITY ENGINEER - HAWTHORN STREET.

WHEREAS, the Council of The City of San Diego did, on the 20th day of February, 1940, pass its Resolution of Intention No. 70830 to order certain work to be done and improvement to be made in HAWTHORN STREET, in said City, between the east line of 29th Street and the west line of Dale Street, which Resolution of Intention is hereby expressly referred to for further particulars, and said Council did thereafter on the 26th day of March, 1940, duly pass its Resolution Ordering Work No. 71066, ordering said work to be done and said improvement to be made in said Hawthorn Street, which said Resolution Ordering Work is also hereby referred to for further particulars; and

WHEREAS, said Council desires that said work be done under the direction of the City

Engineer of said City; NOW, THEREFORE,

BE IT RESOLVED, By the Council of The City of San Diego, as follows:

That said Council does hereby direct that the aforesaid work shall be done under the direction of the City Engineer of said City, and the materials used shall comply with said specifications and be to the satisfaction of said City Engineer, instead of the Superintendent of Streets of said City.

Passed and adopted by the said Council of the said City of San Diego, California, this 26th day of March, 1940, by the following vote, to-wit:

YEAS- Councilmen: SIMPSON, WEGGENMAN, HOUSE, FISH, KNOX and FLOWERS

NAYS- Councilmen: None ABSENT-MAYOR BENBOUGH

(SEAL) ATTEST:

HERBERT E. FISH

Vice Mayor of the City of San Diego, California FRED W. SICK

City Clerk of the City of San Diego, California
By AUGUST M. WADSTROM Deputy

I HEREBY CERTIFY that the above and foregoing resolution was passed by the Council of the said City of San Diego, at the time and by the vote, above stated.

(SEAL)

City Clerk of the City of San Diego, California
By AUGUST M. WADSTROM Deputy

FRED W. SICK

RESOLUTION NO. 71073. RESOLUTION DIRECTING THE ASSESSMENT TO BE MADE AND SIGNED BY THE CITY ENGINEER. - HAWTHORN STREET.

WHEREAS, the Council of The City of San Diego, did on the 20th day of February, 1940, pass Resolution of Intention No. 70830, ordering certain work and improvements to be made in pursuance of proceedings taken under the "Improvement Act of 1911" and which are described in said Resolution of Intention, reference to said Resolution being hereby expressly made for further particulars; and

WHEREAS, said Council desires that the assessment hereafter to be made in the pro-

ceeding shall be made and signed by the City Engineer; NOW, THEREFORE,

BE IT RESOLVED. By the Council of The City of San Diego, as follows:

That the assessment hereafter to be made, covering cost and expenses of the work to be done and improvement to be made, as described in said Resolution of Intention No. 70830, shall be made and signed by the City Engineer instead of by the Superintendent of Streets of said City.

Passed and adopted by the said Council of the said City of San Diego, California, this 26th day of March, 1940, by the following vote, to-wit:

YEAS- Councilmen: SIMPSON, WEGGENMAN, HOUSE, FISH, KNOX and FLOWERS

NAYS- Councilmen: None

ABSENT MAYOR BENBOUGH (SEAL) ATTEST:

HERBERT E. FISH

Vice Mayor of the City of San Diego, California FRED W. SICK

City Clerk of the City of San Diego, California By AUGUST M. WADSTROM Deputy

I HEREBY CERTIFY that the above and foregoing resolution was passed by the Council of the said City of San Diego, at the time and by the vote, above stated.

(SEAL) City Clerk of the City of San Diego, California

By AUGUST M. WADSTROM Deputy

RESOLUTION OF INTENTION NO.71074

22n d Street

BE IT RESOLVED, By the Council of The City of San Diego, that the public interest and convenience of said City require the closing up of a portion of the street hereinafter mentioned; and

BE IT FURTHER RESOLVED, that it is the intention of said Council to order the closing of the west 30 feet of 22ND STREET, between the north line of A Street as it now exists, and the south line of Russ Boulevard; also, the east 30 feet of 22nd Street, between the said north line of A Street and the south line of Russ Boulevard, in the City of San Diego, California.

That it is not deemed necessary that any land be taken therefor.

That the exterior boundaries of the district of lands in said City to be affected by said work and improvement, and to be assessed to pay the damages, costs and expenses

thereof, are described as follows:

Beginning at a point on the north line of A Street distant 50 feet easterly from the east line of 22nd Street; thence northerly parallel to the east line of said 22nd Street to the south line of Russ Boulevard; thence westerly along the south line of said Russ Boulevard to a point thereon distant 50 feet westerly from the west line of 22nd Street; thence southerly parallel to the west line of said 22nd Street to the north line of A Street; thence easterly along the north line of said A Street to the point of beginning; excepting therefrom all public streets, roads, alleys, avenues and highways.

That the San Diego Union, a daily newspaper published and circulated, and of general circulation, in the said City of San Diego, be, and it is hereby designated as the newspaper in which the City Manager and Director of Public Works of said City shall cause to be published, in the manner and form required by law, notice of the passage of this Resolution of Intention, and the said City Manager and Director of Public Works is hereby directed to cause notices of the passage of this resolution to be posted in the manner and form required by law, and to cause a notice similar in substance to be published in said newspaper for a period of ten days in the manner required by law.

Passed and adopted by the said Council of the said City of San Diego, California,

this 26th day of March, 1940, by the following vote, to-wit:

YEAS-Councilmen: SIMPSON, WEGGENMAN, HOUSH, FISH, KNOX and FLOWERS

NAYS-Councilmen: None ABSENT- MAYOR BENBOUGH (SEAL) ATTEST:

HERBERT E. FISH

Vice Mayor of the City of San Diego, California

FRED W. SICK

City Clerk of the City of San Diego, California
By AUGUST M. WADSTROM Deputy

I HEREBY CERTIFY that the above and foregoing resolution was passed by the Council of the said City of San Diego, at the time and by the vote, above stated.

FRED W. SICK

(SEAL)

City Clerk of the City of San Diego, California
By AUGUST M. WADSTROM Deputy

RESOLUTION OF INTENTION NO. 71075 LOMA PORTAL LIGHTING DISTRICT NUMBER ONE.

RESOLVED that it is the intention of the Council of the City of San Diego, California, pursuant to the provisions of the "Lighting District Ordinance of 1938", to order the following work to be done and improvement to be made in said City, to-wit:

The furnishing of electric current for the lighting of the ornamental street lights located on the following streets, in the City of San Diego, California, to-wit:

At the intersection of LOCUST STREET with Curtis Street, Dumas Street, Elliott Street, Freeman Street, Goldsmith Street, Homer Street, Ibsen Street, James Street and Kingsley Street.

At the intersection of EVERGREEN STREET with Curtis Street, Dumas Street, Elliott Street, Freeman Street, Goldsmith Street, Homer Street, Ibsen Street, James Street and Kingsley Street.

At the intersection of WILLOW STREET with Curtis Street, Dumas Street, Elliott Street and Freeman Street.

At the intersection of PLUM STREET with Curtis Street. At the intersection of CLOVE STREET with Curtis Street

At the intersection of CLOVE STREET with Curtis Street, Dumas Street and Elliott Street.

On DUMAS STREET between Clove Street and Willow Street.

On ELLIOTT STREET between Willow Street and the northwesterly line of Plumosa Park. On FREEMAN STREET between Chatsworth Boulevard and Willow Street.

On GOLDSMITH STREET between Chatsworth Boulevard and Willow Street.

On CHATSWORTH BOULEVARD between the southwesterly line of Curtis Street produced northwesterly and its termination in Lytton Street.

On LYTTON STREET between its termination in Chatsworth Boulevard and Rosecrans Street (excepting the northeasterly side of said Lytton Street between Evergreen Street and Rosecrans Street.

On the northwesterly side of ROSECRANS STREET between the northeasterly line of Curtis Street produced southeasterly and Lytton Street.

On POINSETTIA DRIVE between Elliott Street and Amaryllis Drive.

On JONQUIL DRIVE between Elliott Street and Lotus Drive. On NARCISSUS DRIVE between Elliott Street and Lotus Drive.

On HYACHINTH DRIVE between the northerly line of Wing Street produced westerly and the northeasterly line of Plumosa Park.

On AZALEA DRIVE between Hyacinth Drive and the northeasterly line of Plumosa Park.

On WISTERIA DRIVE between Azalea Drive and the northeasterly line of Plumosa Park. On LOTUS DRIVE between Poinsettia Drive and Hyachinth Drive.

On PLUMOSA DRIVE between Hyachinth Drive and Chatsworth Boulevard; and

On AMARYLLIS DRIVE between Poinsettia Drive and Lotus Drive.

Such furnishing of electric current shall be for a period of one year from and including June 28, 1940, to-wit, to and including June 27, 1941.

Said work of improvement shall be done in all respects according to, at the places shown by and of the materials provided for in the plans and specifications therefor to be hereafter prepared by the City Engineer of said City, and furnished to this Council, as here inafter set forth.

That the exterior boundaries of the district in said City of San Diego to be benefited by said improvement, and to be assessed to pay the costs and expenses thereof, and to be known as the assessment district, are hereby specified as follows, to-wit:

Beginning at the most northerly corner of Plumosa Park; thence southeasterly along the northeasterly line of Plumosa Park to the most easterly corner of Lot 12, Block C, Plumosa Park; thence southerly in a direct line to the most northerly corner of Lot 15, Block C, Plumosa Park; thence southeasterly along the northeasterly line of said Lot 15, to the most easterly corner thereof; thence easterly in a direct line to the most northerly corner

of Lot 1, Block A, Plumosa Park; thence southeasterly along the northeasterly line of Plumosa Park to a point distant 20 feet southeasterly from the southerly line of Wisteria Drive; thence southerly along the easterly line of Lot 16, Block B, Plumosa Park, to the southeasterly corner thereof; thence southerly in a direct line to the northeasterly corner of Villa Lot 58, Chatsworth Terrace; thence easterly and northeasterly along the southerly and southeasterly lines of Wing Street to the most westerly corner of Villa Lot 68, Chatsworth Terrace; thence northeasterly in a direct line to the southwesterly corner of Lot 23, Country Club Terrace; thence northerly along the westerly line of said Lot 23, to the northwesterly corner thereof; thence northeasterly along the northwesterly lines of Lots 23, 22, 21 and 20, Country Club Terrace, to the northeasterly corner of said Lot 20; thence southerly in a direct line to the most northerly corner of Lot 19, Country Club Terrace; thence southeasterly along the northeasterly line of said Lot 19, to the most easterly corner thereof; thence southeasterly in a direct line to the point of intersection of the northeasterly line of Lytton Street with the easterly line of Evergreen Street; thence southeasterly, along the northeasterly line of Lytton Street to the northwesterly line of Rosecrans Street; thence southeasterly in a direct line to the point of intersection of the southwesterly line of Lytton Street with the southeasterly line of Rosecrans Street; thence southwesterly along the southeasterly line of Rosecrans Street to its intersection with the southeasterly prolongation of the southwesterly line of Curtis Street; thence northwesterly in a direct line to the most easterly corner of Lot 10, Block 236, Roseville; thence southwesterly along the southeasterly line of said Lot 10 to the most southerly corner thereof; thence northwesterly along a line parallel to and distant 100 feet southwesterly from the southwesterly line of Curtis Street and its northwesterly prolongation to a point distant 100 feet northwesterly from the north westerly line of Chatsworth Boulevard; thence northeasterly along a line parallel to and dis tant 100 feet northwesterly from the northwesterly line of Chatsworth Boulevard to the south erly line of Curtis Street; thence northeasterly in a direct line to the most southwesterly corner of Lot 77, Point Loma Villas; thence northerly along the westerly line of said Lot 77 to the most southerly corner of Lot 75, Point Loma Villas; thence northwesterly along the southwesterly line of Lots 75 to 67, inclusive to the easterly line of Villa Drive; thence northerly in a direct line to a point on the easterly line of Lot D, Point Loma Villas, distant 91.48 feet southeasterly from the most northerly corner of said Lot D; thence northwesterly in a direct line to a point on the southeasterly line of Lot 3, Block J, Plumosa Park, distant 95 feet southwesterly from the most easterly corner of said Lot 3; thence southwesterly along the southeasterly line of said Lot 3, a distance of 4.97 feet to a point thence northwesterly in a direct line to a point on the northwesterly line of said Lot 3, distant 100 feet southwesterly from the most northerly corner thereof; thence southwesterly along the northwesterly line of said Lot 3, to the most westerly corner thereof; thence northwesterly along the southwesterly line of Block J. Plumosa Park and along the northwesterly prolongation of the southwesterly line of said Block J, to the northwesterly line of Plumosa Park; thence northeasterly along the northwesterly line of Plumosa Park to the point or place of beginning; excepting therefrom all public streets, roads, alleys, avenues and highways.

Said Council does hereby order that the entire amount of the costs and expenses of

said improvement shall be assessed upon the district above described.

That the proposed improvement is hereby referred to the City Engineer of said City, and said City Engineer is hereby directed to make and file, with the Clerk of said Council, a report, in writing, presenting the following:

1. Plans and specifications for the work required in order to make said improvements;

2. An estimate of the cost of said improvement and of the incidental expenses in

connection therewith; 3. A diagram showing the district referred to, and also the boundaries and dimen-

sions of the respective subdivisions of the land within said district, each of which subdivisions shall be given a separate number in red ink upon said diagram.

4. A proposed assessment of the total amount of the costs and expenses of the proposed improvement upon the several subdivisions of land in said district in proportion to the estimated benefits to be received by such subdivisions, respectively, from said improvement. Said assessment shall refer to such subdivisions upon said diagram by the respective red ink numbers thereof, and shall show the names of the owners, if known, otherwise designating them as unknown. No mistake in the name of the owner of any parcel of land shall affect the validity of the assessment thereon.

5. BE IT FURTHER RESOLVED, that this Council by virtue of authority vested in it by provisions of "Lighting District Ordinance of 1938" does hereby determine to exercise the right, to the exclusion of all other bidders, to acquire in the name of the Cityoof San Diego, California, at the sale for any delinquency arising from the non-payment of any assessment which shall be made and levied in these proceedings, any lien which shall accrue, or any property which is required to be sold, under the provisions of said Ordinance appertaining to said proceedings, for the non-payment of any such assessment or any delinquency incurred by the non-paymnet thereof.

6. That the Auditor and Comptroller of the City of San Diego, California, be, and he is hereby designated for the purpose and is hereby directed to attend at any sale of property to be made for any delinquency of any assessment to be made and levied in this prof ceeding and atssuch sale he is hereby empowered to bid in and acquire, in the name of the City of San Diego, California, to the exclusion of other bidders, all liens and delinquent property at such delinquent sales.

This proceeding shall be designated as Loma Portal Lighting District Number One. Passed and adopted by the said Council of the said City of San Diego, California, this 26th day of March, 1940, by the following vote, to-wit:

YEAS-Councilmen: SIMPSON, WEGGENMAN, HOUSH, FISH, KNOX and FLOWERS

NAYS-Councilmen: None ABSENT-MAYOR BENBOUGH

(SEAL) ATTEST:

HERBERT E. FISH

Vice Mayor of the City of San Diego, California. FRED W. SICK

City Clerk of the City of San Diego, California.
By AUGUST M. WADSTROM Deputy

I HEREBY CERTIFY that the above and foregoing resolution was passed by the Council of the said City of San Diego, at the time and by the vote, above stated.

FRED W. SICK (SEAL)

City Clerk of the City of San Diego, California. By AUGUST M. WADSTROM Deputy.

RESOLUTION NO. 71076. EAST AND WEST ALLEY IN BLOCK 43, W.P. HERBERT'S SUBDIVISION

WHEREAS, the Council of The City of San Diego proposes to adopt a resolution of intention under the Improvement Act of 1911, Stat. 1911, p.730, and amendments thereto, for the grading and paving of the EAST AND WEST ALLEY IN BLOCK 43, W.P. HERBERT'S SUBDIVISION, between the east line of 36th Street and the west line of Cherokee Avenue, in the City of San Diego, California; and

WHEREAS, the Council of The City of San Diego, pursuant to the authority vested in

them by the provisions of the Improvement Act of 1911, and amendments thereto, will invite sealed proposals or bids for doing all of the work hereinbefore described, within said above described limits; NOW, THEREFORE,

BE IT RESOLVED, By the Council of The City of San Diego, as follows:

That in connection with said work and in accordance with the provisions of Art.XII of the Charter of The City of San Diego, this Council does hereby ascertain and declare that the prevailing rate of per diem wages paid by private employers in the City of San Diego for the same quality of service for a day of eight (8) hours for each craft, laborer, type of workman or mechanic needed to execute said work is as follows:

echanic needed to execute said work			
	Per 8 hour day		Per hour
Asphalt raker	\$ 5.00		\$0.625
Asphalt spreader	5.00		0.625
Auto mechanic	6.00		0.75
Backfill machine operator	6.00		0.75
Blacksmith	6.00		0.75
Blademan	6.00		0.75
Bricklayer	12.00		1.50
Bricklayer tender	7.00		0.875
Bulldozer operator	6.00		0.75
Bulldozer operator over 50 HP	10.00		1.25
Carpenter	8.00		1.00
Caulker	6.00		0.75
Cement finisher	10.00		1.25
	6.00		0.75
Clerk			1.25
Compressor operator	10.00		
Concrete mixerman	7.00		0.875
Concrete spreader	5.00		0.625
Concrete tamper	5.00		0.625
Crane operator	9.00		1.125
Driller	7.00		0.875
Drill sharpener	6.00		0.75
Electrician	10.00		1.25
Engineer, hoisting	10.00		1.25
Engineer, asphalt plant	10.00		1.25
Finish machine operator	6.00		0.75
Form setter	6.00		0.75
Jackhammer man	7.00		0.875
Kettleman, asphalt or lead	6.00		0.75
Laborer, common	5.00		0.625
Materialman	6.00		0.75
Pipelayer	6.00		0.75
Plumber	10.00		1.25
Powderman	6.00		0.75
Pumpman	6.00		0.75
Reinforcing steel worker	10.00	,	1.25
Road grader operator	6.00		0.75
	10.00		1.25
Roller operator	10.00		1.25
Shovel operator, 1 yard and over	8.00		1.00
Showel operator, less than 1 yard			0.875
Shovel fireman and watchman	7.00		
Shovel oiler	6.00		0.75
Teamster	5.00		0.625
Tractor operator, over 50 HP	10.00		1.25
Tractor operator, 50 HP and under	6.00		0.75
Time keeper	6.00		0.75
Trenching machine operator	10.00		1.25
Truck driver, 15,500 lbs and under	5.44		0.68
Truck driver, over 15,500 lbs.	6.00		0.75
Watchman	5.00		0.625
Welder	11.00		1.375
Skilled labor not above listed	8.00		1.00
		,	

Legal holidays, including Sundays and Saturdays where crafts work a five day week, and other overtime when permitted by law, to be paid for at the rate of time and onehalf.

The foregoing schedule of prevailing rates of per diem wages and rates for overtime and legal holidays, is based, unless otherwise specified, upon a working day of eight hours. In the event that laborers, workmen and mechanics are employed less than eight hours per day, or other basis specified, the per diem wages shall be deemed to be that fraction of the foregoing rates that the number of hours of employment bears to eight hours, or other basis specified.

Passed and adopted by the said Council of the said City of San Diego, California,

this 26th day of March, 1940, by the following vote, to-wit: YEAS-Councilmen: SIMPSON, WEGGENMAN, HOUSH, FISH, KNOX and FLOWERS

NAYS-Councilmen: None

ABSENT- MAYOR BENBOUGH

(SEAL) ATTEST:

HERBERT E. FISH

Vice Mayor of the City of San Diego, California FRED W. SICK

City Clerk of the City of San Diego, California By AUGUST M. WADSTROM Deputy

I HEREBY CERTIFY that the above and foregoing resolution was passed by the Council of the said City of San Diego, at the time and by the vote, above stated. FRED W. SICK

City Clerk of the City of San Diego, California By AUGUST M. WADSTROM Deputy

(SEAL)

RESOLUTION NO. 71077. RELATING TO PROPOSED ASSESSMENT FOR IMPROVEMENTS

IN THE ALLEY IN BLOCK 35, CITY HEIGHTS.

BE IT RESOLVED, By the Council of The City of San Diego, California, that it contemplates the passage of a resolution of intention to make certain improvements for which an assessment will be levied, and that it is hereby determined as follows:

1. That the proposed improvement consists of the grading, paving and otherwise improving of the ALLEY IN BLOCK 35, CITY HEIGHTS, in said City, between the north line of University Avenue and the south line of Polk Avenue.

2. That the boundary of the proposed district of lands to be assessed to pay the costs and expenses of said contemplated improvement is shown upon that certain plat on file in the office of the City Clerk of said City under Document No. 319037. Reference is hereby made to said plat for a particular description of such district.

3. That said proposed improvement and said proposed assessment is to be done and

made under the provisions of that certain act of the legislature of California commonly known and designated as the "Improvement Act of 1911" (Statutes of 1911, p. 730), and amendments thereto.

That, after considering the preliminary report of the City Engineer thereon and having determined the above matters, the initial view of this Council is that the said contemplated improvement is one in which the probable assessments will not exceed the limitations set up by the "Special Assessment, Investigation, Limitation and Majority Protest Act

BE IT FURTHER RESOLVED, that the City Clerk of said City of San Diego be, and he is hereby authorized and directed to mail, prepaid, post cards, each with an addressed reply post card attached thereto, with the return postage thereon guaranteed, giving notice of said contemplated action, by addressing and mailing said cards to each person to whom land in the proposed assessment district is assessed on the last equalized County Assessment Roll, at his address as shown upon such roll, and to any person, whether owner in fee or having a lien upon, or legal or equitable interest in any land within said proposed district, who has filed his name and address and the designation of the land in which he is interested with the said City Clerk. Said return post card as sent out shall be addressed to the City Clerk of San Diego; said Clerk shall file his affidavit of mailing such notices and must include therein a list of the names and addresses to whom such notices were sent, all in manner and form as provided by law.

Passed and adopted by the said Council of the said City of San Diego, California,

this 26th day of March, 1940, by the following vote, to-wit:

YEAS-Councilmen: SIMPSON, WEGGENMAN, HOUSH, FISH, KNOX and FLOWERS NAYS-Councilmen: None

ABSENT MAYOR BENBOUGH

(SEAL) ATTEST:

HERBERT E. FISH

Vice Mayor of the City of San Diego, California

FRED W. SICK

City Clerk of the City of San Diego, California By AUGUST M. WADSTROM Deputy

I HEREBY CERTIFY that the above and foregoing resolution was passed by the Council of the said City of San Diego, at the time and by the vote, above stated.

(SEAL)

FRED W. SICK City Clerk of the City of San Diego, California By AUGUST M. WADSTROM Deputy

RESOLUTION NO. 71078. RELATING TO PROPOSED ASSESSMENT FOR IMPROVE-MENTS IN THE ALLEY IN BLOCK; 1, CARMEL HEIGHTS.

BE IT RESOLVED, By the Council of The City of San Diego, California, that it contemplates the passage of a resolution of intention to make certain improvements for which an assessment will be levied, and that it is hereby determined as follows:

1. That the proposed improvement consists of the grading, paving and otherwise improving of the ALLEY IN BLOCK 1, CARMEL HEIGHTS, in said City, between the north line of Palm Street and the south line of Redwood Street.

2. That the boundary of the proposed district of lands to be assessed to pay the costs and expenses of said contemplated improvement is shown upon that certain plat on file in the office of the City Clerk of said City under Document No. 319038. Reference is hereby made to said plat for a particular description of such district.

3. That said proposed improvement and said proposed assessment is to be done and made under the provisions of that certain act of the legislature of California commonly known and designated as the "Improvement Act of 1911" (Statutes of 1911, p. 730), and amendments thereto.

4. That, after considering the preliminary report of the City Engineer thereon an having determined the above matters, the initial view of this Council is that the said contemplated improvement is one in which the probable assessments will not exceed the limitations set up by the "Special Assessment, Investigation, Limitation and Majority Protest Act of 1931."

BE IT FURTHER RESOLVED, that the City Clerk of said City of San Diego be, and he is hereby authorized and directed to mail, prepaid, post cards, each with an addressed reply post card attached thereto, with the return postage thereon guaranteed, giving notice ofsaid contemplated action, by addressing and mailing said cards to each person to whom land in the proposed assessment district is assessed on the last equalized County Assessment Roll, at his address as shown upon such roll, and to any person, whether owner in fee or having a lien upon, or legal or equitable interest in any land within said proposed district, who has file his name and address and the designation of the land in which he is interested with the said City Clerk. Said return post card as sent out shall be addressed to the City Clerk of San Diego; said Clerk shall file his affidavit of mailing such notices and must include therein a list of the names and addresses to whom such notices were sent, all in manner and form as provided by law.

Passed and adopted by the said Council of the said City of San Diego, California,

this 26th day of March, 1940, by the following vote, to-wit:

YEAS-Councilmen: SIMPSON, WEGGENMAN, HOUSH, FISH, KNOX and FLOWERS NAYS-Councilmen: None

ABSENT- MAYOR BENBOUGH (SEAL) ATTEST:

HERBERT E. FISH

Vice Mayor of the City of San Diego, California

FRED W. SICK

City Clerk of the City of San Diego, California By AUGUST M. WADSTROM Deputy

I HEREBY CERTIFY that the above and foregoing resolution was passed by the Council of the said City of San Diego, at the time and by the vote, above stated.

(SEAL)

FRED W. SICK City Clerk of the City of San Diego, California By AUGUST M. WADSTROM Deputy

RESOLUTION NO. 71079. RELATING TO PROPOSED ASSESSMENT FOR IMPROVES MENTS IN THE ALLEY IN BLOCK A, ALTADENA.

BE IT RESOLVED, By the Council of The City of San Diego, California, that it contemplates the passage of a resolution of intention to make certain improvements for which an assessment will be levied, and that it is hereby determined as follows:

1. That the proposed improvement consists of the grading, paving and otherwise improving of the ALLEY IN BLOCK A, ALTADENA, between the north line of Thorn Street and the south line of Upas Street, in the City of San Diego, California.

2. That the boundary of the proposed district of lands to be assessed to pay the costs and expenses of said contemplated improvement is shown upon that certain plat on file in the office of the City Clerk of said City under Document No. 319039. Reference is hereby made to said plat for a particular description of such district.

3. That said proposed improvement and said proposed assessment is to be done and

made under the provisions of that certain act of the legislature of California commonly known and designated as the "Improvement Act of 1911" (Statutes of 1911, p. 730), and amendments thereto.

4. That, after considering the preliminary report of the City Engineer thereon and having determined the above matters, the initial view of this Council is that the said contemplated improvement is one in which the probable assessments will not exceed the limitations set up by the "Special Assessment, Investigation, Limitation and Majority Protest

BE IT FURTHER RESOLVED, that the City Clerk of said City of San Diego be, and he is hereby authorized and directed to mail, prepaid, post cards, each with an addressed reply post card attached thereto, with the return postage thereon guaranteed, giving notice of said contemplated action, by addressing and mailing said cards to each person to whom land in the proposed assessment district is assessed on the last equalized County Assessment Roll, at his address as shown upon such roll, and to any person, whether owner in fee or having a lien upon, or legal or equitable interest in any land within said proposed district, who has filed his name and address and the designation of the land in which he is interested with the said City Clerk. Said return post card as sent out shall be addressed to the City Clerk of San Diego; said Clerk shall file his affidavit of mailing such notices and must include therein a list of the names and addresses to whom such notices were sent, all in manner and form as provided by law.

Passed and adopted by the said Council of the said City of San Diego, California,

this 26th day of March, 1940, by the following vote, to-wit:

YEAS- Councilmen: SIMPSON, WEGGENMAN, HOUSH, FISH, KNOX AND FLOWERS

NAYS- Councilmen: None ABSENT°-MAYOR BENBOUGH

(SEAL) ATTEST:

HERBERT R. FISH

Vice Mayor of the City of San Diego, California FRED W. SICK

City Clerk of the City of San Diego, California By AUGUST M. WADSTROM Deputy

■ HEREBY CERTIFY that the above and foregoing resolution was passed by the Counci

↓ of the said City of San Diego, at the time and by the vote, above stated.

FRED W. SICK

City Clerk of the City of San Diego, California By AUGUST M. WADSTROM Deputy

(SEAL)

RESOLUTION NO. 71080. RELATING TO PROPOSED ASSESSMENT FOR IMPROVEMENTS IN THE ALLEY IN BLOCK K. ALTADENA.

BE IT RESOLVED, By the Council of The City of San Diego, California, that it contemplates the passage of a resolution of intention to make certain improvements for which

an assessment will be levied, and that it is hereby determined as follows: 1. That the proposed improvement consists of the grading and paving of the ALLEY IN BLOCK K, ALTADENA, in said City, between the north line of Redwood Street and the south

line of Thorn Street. 2. That the boundary of the proposed district of lands to be assessed to pay the costs and expenses of said contemplated improvement is shown upon that certain plat on file in the office of the City Clerk of said City under Document No. 319034. Reference is hereby

made to said plat for a particular description of such district. 3. That said proposed improvement and said proposed assessment is to be done and made under the provisions of that certain act of the legislature of California commonly known and designated as the "Improvement Act of 1911" (Statutes of 1911, p.730), and amendments

That, after considering the preliminary report of the City Engineer thereon and having determined the above matters, the initial view of this Council is that the said contemplated improvement is one in which the probable assessments will not exceed the limitations set up by the "Special Assessment, Investigation, Limitation and Majority Protest Act of 1931.

BE IT FURTHER RESOLVED, that the City Clerk of said City of San Diego, be and he is hereby authorized and directed to mail, prepaid, post cards, each with an addressed reply post card attached thereto, with the return postage thereon guaranteed, giving notice of said contemplated action, by addressing and mailing said cards to each person to whom land in the proposed assessment district is assessed on the last equalized County Assessment Roll, at his address as shown upon such roll, and to any person, whether owner in fee or having a lien upon, or legal or equitable interest in any land within said proposed district, who has filed his name and address and the designation of the land in which he is interested with the said City Clerk. Said return post card as sent out shall be addressed to the City Clerk of San Diego; said Clerk shall file his affidavit of mailing such notices and must include therein a list of the names and addresses to whom such notices were sent, all in manner and form as provided by law.

Passed and adopted by the said Council of the said City of San Diego, California,

this 26th day of March, 1940, by the following vote, to-wit:

YEAS-Councilmen: SIMPSON, WEGGENMAN, HOUSH, FISH, KNOX and FLOWERS NAYS-Councilmen: None

ABSENT- MAYOR BENBOUGH

(SEAL) ATTEST:

HERBERT E. FISH Vice Mayor of the City of San Diego, California

FRED W. SICK City Clerk of the City of San Diego, California By AUGUST M. WADSTROM Deputy

I HEREBY CERTIFY that the above and foregoing resolution was passed by the Council of the said City of San Diego, at the time and by the vote, above stated.

FRED W. SICK

(SEAL)

City Clerk of the City of San Diego, California
By AUGUST M. WADSTROM Deputy

RESOLUTIONNO. 71081 WHEREAS, the City Engineer of The City of San Diego, California, in accordance with the provisions of the "Special Assessment Investigation, Limitation and Majority Protest Act of 1931" and amendments thereto, and as directed by Resolution No. 70222 of the Council of said City, has prepared and filed in the office of the City Clerk of said City, under Document No. 317959, a report upon the proposed improvement of the ALLEY IN BLOCK 6, WILSHIRE PLACE, in said City, between the north line of El Cajon Boulevard and the south line of Meade Avenue; and

WHEREAS, said report of the City Engineer shows that the estimated total cost of the improvements is less than one-half of the true value of all lands to be assessed, but that in the case of each of ten parcels the proposed assessment will exceed one-half of the true value of that parcel; and

WHEREAS, this Council has considered the said report of the City Engineer: NOW.

THEREFORE,

BE IT RESOLVED, By the Council of The City of San Diego, as follows:

That the proposed improvement of the ALLEY IN BLOCK 6, WILSHIRE PLACE, in said City, between the north line of El Cajon Boulevard and the south line of Meade Avenue, is hereby determined to be feasible and that the lands to be assessed therefor will be able to carry the burden of such proposed assessment.

BE IT FURTHER RESOLVED, that the City Engineer is hereby authorized and directed to prepare the necessary plans and specifications forthe grading, paving and otherwise improving of the ALLEY IN BLOCK 6, WILSHIRE PLACE, in said City, within the limits hereinabove mentioned.

Passed and adopted by the said Council of the said City of San Diego, California, this 26th day of March, 1940, by the following vote, to-wit:

YEAS-Councilmen: SIMPSON, WEGGENMAN, HOUSH, FISH, KNOX and FLOWERS

NAYS-Councilmen: None ABSENT² MAYOR BENBOUGH

(SEAL) ATTEST:

HERBERT E. FISH

Vice Mayor of the City of San Diego, California FRED W. SICK

City Clerk of the City of San Diego, California
By AUGUST M. WADSTROM Deputy

I HEREBY CERTIFY that the above and foregoing resolution was passed by the Council of the said City of San Diego, at the time and by the vote, above stated.

FRED W. SICK

(SEAL)

City Clerk of the City of San Diego, California
By AUGUST M. WADSTROM Deputy

RESOLUTION NO. 71082. SPECIAL ASSESSMENT PROCEEDINGS FOR THE IMPROVEMENT OF THE ALLEY IN BLOCK 18, SUBDIVISION OF LOTS 20 TO 50, BLOCK N, TERALTA.

WHEREAS, this Council did by its Resolution No. 70721, do and determine all the things required by Sections 2 and 13 of the "Special Assessment Investigation, Limitation and Majority Protest Act of 1931"; and

WHEREAS, the owners of more than fifteen per cent of the area of the proposed assessment district, as described in said Resolution No. 70721, did by their return post cards demand the investigation provided for by said Act; NOW, THEREFORE,

BE IT RESOLVED by this Council that it be, and it is hereby determined that the owners of more than fifteen per cent of the area of said assessment district by their return post cards did demand the making of the investigation as provided by said Act.

BE IT FURTHER RESOLVED, that the City Engineer of said City be, and he is hereby authorized and directed to prepare a written report upon the proposed improvement of the ALLEY IN BLOCK18, SUBDIVISION OF LOTS 20 TO 50, BLOCK N, TERALTA, between the north line of Polk Avenue and the south line of Orange Avenue, in the City of San Diego, California, which report shall contain, in addition to the matters mentioned in Section 2 of said Act, the following information, to-wit:

A. Map, plat or diagram showing:

- 1. The nature, location and extent of the improvement.
- 2. Each separate lot or parcel of land to be assessed.

. The total estimated improvement cost:

- 1. Incidental expenses to be separately shown.
 2. Cost of each class of construction must be separately shown.
- . Assessed value as per latest equalized County Assessment Roll.

1. Of each parcel to be assessed.

- 2. The total assessed value of lands to be assessed.
- D. The total assessed value of improvements within the district.
- E. Total true value of all lands to be assessed, determined as per Section 2 of said Act.
 - . The true value of each parcel of the lands to be assessed.
- G. The per parcel, and the total outstanding special assessments (exclusive of interest and penalties); showing:
 - 1. Direct special assessments (as under 1911 Street Act). 2. Unpaid, levied advalorem special assessments.
- H. Unlevied advalorem special assessments which will be levied upon each parcel of land to be assessed to pay principal of bonds theretofore issued.
- l. Estimated on each parcel of land to be assessed.

 2. Total estimated amount of such special assessments upon all the lands to be assessed. Said estimates to be proportioned according to the assessed value on said last equalized assessment roll, and also proportioned according to zones (if any), and the percentages of such zones.
- I. Estimated direct and advalorem special assessments in all proceedings in which a resolution ordering work has been adopted, but assessment unlevied, showing:

1. Such estimates against each parcel of land to be assessed.

- 2. Total upon all the parcels of land to be assessed. The advalorem assessments to be computed in the manner provided in paragraph (i) of Section 3 of said Limitation Act.
 - J. Estimated assessments to be levied in this proceeding as follows:
 - 1. Estimated assessments upon each parcel of land to be assessed.
 - 2. Total assessment to be levied upon all the lands to be assessed. K. Serial bonds to be issued to represent assessments of \$25.00 or over.
 - l. Num ber of years to run.

2. Actual rate of interest.

The full report to be made in conformity with the provisions of the "Special Assessment Investigation, Limitation and Majority Protest Act of 1931," and particularly with Section 3 thereof, and delivered to the Council.

Passed and adopted by the said Council of the said City of San Diego, California this 26th day of March, 1940, by the following vote, to-wit:

YEAS-Councilmen: SIMPSON, WEGGENMAN, HOUSH, FISH, KNOX and FLOWERS

NAYS-Councilmen: None ABSENT-MAYOR BENBOUGH

(SEAL) ATTEST:

HERBERT E. FISH

Vice Mayor of the City of San Diego, California FRED W. SICK

City Clerk of the City of San Diego, California
By AUGUST M. WADSTROM Deputy

I HEREBY CERTIFY that the above and foregoing resolution was passed by the Council of the said City of San Diego, at the time and by the vote, above stated.

(SEAL)

FRED W. SICK
City Clerk of the City of San Diego, California
By AUGUST M. WADSTROM Deputy

RESOLUTION NO.71083

BE IT RESOLVED by the German Council of the City of San Diego, as follows: That the City Engineer is hereby directed to furnish the Gommon Council with a diagram of the property affected and benefited by the work and improvement on The North and South Alley and East and West Alley in Block 111, University Heights, as particulary described in Resolution of Intention No. 70526 and to be assessed to pay the expenses thereof.

RESOLUTION NO. 71084

BE IT RESOLVED by the Council of the City of San Diego, as follows: That the deed of Byrl Dean Phelps and Maria Devereux Phelps, executed in favor of The City of San Diego, bearing date March 18, 1940, conveying to said City an easement and right of way for sewer purposes through, along and across portions of Lots 18, 19, 20, 21, 22 and 23, Block 15, Frary Heights, according to the Map thereof No. 940, filed in the ôffice of the County Recorder of San Diego County, California, be, and the same is hereby accepted on the conditions therein expressed;

And the City Clerk of said City is hereby authorized and directed to file the said deed of record in the office of the County Recorder of San Diego County, California, together

with a certified copy of this resolution.

RESOLUTION NO. 71085

BE IT RESOLVED by the Council of the City of San Diego, as follows: That the deed of Byrl Dean Phelps and Maria Devereux Phelps, executed in favor of The City of San Diego, bearing date March 18, 1940, conveying to said City an easement and right of way for street purposes through, along and across portions of Lots 16, 17, 18 and 31 to 36, both inclusive, all in Block 15, Frary Heights, according to the Map thereof No. 940, filed in the office of the County Recorder of San Diego County, California, be, and the same is hereby accepted on the conditions therein expressed; and the lands therein conveyed are hereby set aside and dedicated to the public use as and for a public street, and the same are hereby named NUTMEG PLACE:

And the City Clerk of said City is hereby authorized and directed to file the said deed of record in the office of the County Recorder of San Diego County, California, together

with a certified copy of this resolution.

RESOLUTION NO. 71086

BE IT RESOLVED by the Council of the City of San Diego, as follows: The City Planning Commission is hereby requested to make a recommendation on the matter of a proposed closing of Newton Avenue between 26th Street and the San Diego Unified School District property, and is further requested to hold a hearing on said proposed closing on April 3, 1940.

RESOLUTION NO. 71087

BE IT RESOLVED by the Council of the City of San Diego, as follows: The action of the City Manager in granting the request of the San Diego Surf Board Club, Lloyd Baker, president, c/o Asher's Service Station, Mission Beach, for permission to erect a structure on top of the City's sewage ocean front pump structure at Loring Street, Pacific Beach, for use in storing their surf boards, be and it is hereby approved.

I HEREBY CERTIFY THAT the above and foregoing is a full, true and correct copy of Resolutions Nos. 71030 to 71087 inclusive of the Resolutions of the City of San Diego. California, as passed and adopted by the Council of said City on the 26th day of March, 1940.

FRED W. SICK City Clerk of the City of San Diego, California

Helon M. Willia

RESOLUTION NO. 71088 MISSION BEACH LIGHTING DISTRICT NO. 1.

BE IT RESOLVED by the Council of the City of San Diego, as follows: That the proposed assessment of four-fifths of the total amount of the costs and expenses of the work or improvement of furnishing electric current for the lighting of MISSION BOULEVARD, between the southerly line of Ventura Place and the southerly line of Pacific Beach Drive, in the City of San Diego, California, made and filed with the Clerk of said Council by the City Engineer of said City of San Diego, and which said proposed assess ment is contained in the document entitled, "Engineer's Report and Assessment for Mission Beach Lighting District No. 1," filed in the office of said City Clerk February 28, 1940, be, and the same is hereby confirmed.

BE IT FURTHER RESOLVED that the report of said City Engineer, heretofore made and filed with the Clerk of said Council, being contained in said document hereinabove referred

to, be, and the same is hereby adopted as a whole.

RESOLUTION NO. 71089

BE IT RESOLVED by the Council of the City of San Diego, as follows:

Permission is hereby granted to Adrian A. Spurlock, 3150 Main Street, to conduct an auto trailer camp of twelve trailer sites on Lots 38, 39, 40 Block 36 H.P.Whitney's Addition, provided a suitable hedge be planted and maintained around the property.

R E S O L U T I O N NO. 71090 BE IT RESOLVED by the Council of the City of San Diego, as follows; Permission is hereby granted to S.L.Barlow and Grace Barlow to construct a residence and garage on Lot 1 Block 162 Middletown not closer to the property line on Columbia Street than nine feet.

The provisions of Setback Ordinance 12321 be, and they are hereby suspended on the property mentioned above.

 $$\rm R$ E S O L U T I O N NO. 71091 BE IT RESOLVED by the Council of the City of San Diego, as follows: Permission is hereby granted to Frank Mateka, 3017 Canon Street, to construct an addition to the existing store building on Lot 7 Block 5 New Roseville, in Zone R-4, with no side yard.

Variance to the restrictions of Ordinance 32 New Series be, and it is hereby granted on the property mentioned above.

RESOLUTION NO. 71092

BE IT RESOLVED by the Council of the City of San Diego, as follows: Permission is hereby granted to E.A.Sutton, 2690 Dove Street, to construct four single-family residences on Lot 11 Encanto, in an R-1 zone, provided he grant an easement to widen Skyline Drive to eighty feet, as shown on the Major Street Plan of the City of San Diego, and that each parcel of ground will contain over 5,000 square feet. Variance to the restrictions of Ordinance 116 New Series, be and it is hereby

granted on the property mentioned above.

RESOLUTION NO. 71093

BE IT RESOLVED by the Council of the City of San Diego, as follows: Permission is hereby granted to Emma Wegeforth Tyler, 3529 Union Street, to convert an existing garage on Lots 3 and 10 Block 150 Middletown, in an R-1 Zone, into a guest room, with the following provisions:

That it be one story high,

That no cooking facilities be installed,

That the building not exceed 356 square feet in area, and that it be kept at least 10 feet from the rear lot line; and That at no time shall any additions of any kind be attached or built onto the

building. Variance to the restrictions of Ordinance 802 New Series be, and it is hereby granted on the property mentioned above.

RESOLUTION NO. 71094 BE IT RESOLVED by the Council of the City of San Diego, as follows: The suggestion of the San Diego Highway Development Association, by Arnold Klaus, Secretary, that the City of San Diego officially call attention of the State Highway Commission, State Director of Public Works and other interested officials to the fact that highways which bisect San Vicente reservoir will be flooded by the construction of San Vicente dam, and urging the relocation of that section of State Highway #198 affected thereby, be and it is hereby referred to the City Manager for notification of such fact.

RESOLUTION NO. 71095 BE IT RESOLVED by the Council of the City of San Diego, as follows: Councilman Fred W. Simpson, City Manager Fred A. Rhodes and City Planning Engineer Glen Rick be and they are hereby authorized and directed to attend the meeting of the Shore line Planning Association of California, Inc., to be held at Long Beach on Wednesday, April 10, for the purpose of representing the City of San Diego in studies being made on the problem of beach erosion and developing a master plan of development for the Southern California shore line, and

BE IT FURTHER RESOLVED that said representatives be and they are hereby authorized to incur the necessary expenses in connection with said trip.

RESOLUTION NO. 71096

BE IT RESOLVED by the Council of the City of San Diego, as follows: The City Clerk is hereby authorized and directed to notify the Del Mar Water, Light and Power Company, 8th floor Garland Bmilding, 740 South Broadway, Los Angeles, that the City of San Diego is not interested in acquiring its water system, as offered in communication under date of March 13, 1940, signed by H. Kressmann, Secretary.

RESOLUTION NO. 71097

BE IT RESOLVED by the Council of the City of San Diego, as follows: The request of the Escondido Chamber of Commerce, by Pansy P. Claggett, secretary, for permission to use a portion of the northern end of Lake Hodges, above the bridge, for the purpose of landing seaplanes in connection with the Engle Aircraft Company activities be, and it is hereby denied, as recommended by the City Manager and Hydraulic Engineer.

RESOLUTION NO. 71098
WHEREAS, the Harbor Commission of the City of San Diego, California, is vested with the responsibility of maintaining and developing the Port of San Diego, its tidelands, marine terminal facilities, fishing industry and the movement of domestic and foreign water borne commerce, to, from, and via this port; and

WHEREAS, registered steamship tonnage in the U.S.Intercoastal trade has been and is being curtailed, restricted, and rapidly reduced by charter transfer of vessels to other services or trades, by sale of vessels to foreign governments and/or transfer of vessels to llags and

WHEREAS, domestic commerce moving in the intercoastal trade between U.S.Atlantic Coast ports and the Port of San Diego is an economical and an important mode of transportation to this port, the community and territory served by this port, and the shipperseandmreceiversaof intercoastal cargo using this port; and

WHEREAS, the U.S.intercoastal trade is said to be undertonnaged and shippers and receivers of waterborne cargo are said to be experiencing great difficulty in securing space for the transportation of commodities moving in this trade; and

WHEREAS, it is alleged that approximately 123 vessels, which are said to be under the twenty-year statutory limit, are laid-up by reason of war conditions, many of which are

suitable for service in the intercoastal trade; therefore,

BE IT RESOLVED, that the City Council of the City of San Diego urge Senator Hiram Johnson, Senator Sheridan Downey and Representative Ed. V. Izac, to request the U.S. Maritime Commission to provide to American shipping companies operating in the intercoastal trade, sufficient registered vessel tonnage, which may be available in the laid-up fleet, to replace registered vessel tonnage which has been, and may in the future be, withdrawn from the U.S.intercoastal trade route because of sale to foreign governments, transfer to foreign flags, or charter diversion to other services or trades; and

BE IT FURTHER RESOLVED that copies of this resolution, with appropriate letters of transmittal, be forwarded to Senator Johnson, Senator Downey and Representavive Izac. Passed and adopted by the said Council of the said City of San Diego, California,

this 2nd day of April, 1940, by the following vote, to-wit: YEAS-Councilmen: Simpson, Weggenman, Housh, Fish, Knox and Flowers NAYS-Councilmen: None

ABSENT-Mayor Benbough

ATTEST: HERBERT E. FISH Vice Mayor of the City of San Diego, California FRED W. SICK City Clerk of the City of San Diego, California

(SEAL)

I HEREBY CERTIFY that the above and foregoing resolution was passed by the Council of the said City of San Diego, at the time and by the vote, above stated. FRED W. SICK

(SEAL)

City Clerk of the City of San Diego, California By AUGUST M. WADSTROM

Deputy.

 $$\rm R$ E S O L U T I O N NO. 71099 BE IT RESOLVED by the Council of the City of San Diego, as follows: That the bid of Frank Doran to furnish the City of San Diego with the rental of one trench excavator, one bulldozer, and one backfiller together with extra parts and accessories, for the price of \$950.00 each month until the sum of \$9500.00 has been paid, when all rentals shall cease and bidder shall execute and deliver to the City of San Diego a bill of sale for above equipment be, and the same is hereby accepted; and the contract for furnishing same is hereby awarded to said Frank Doran.

BE IT FURTHER RESOLVED that the City Manager of the City of San Diego is hereby authorized and instructed to enter into and execute on behalf of the City of San Diego. a contract with said Frank Doran for furnishing of said trench excavator, bulldozer and backfiller, pursuant to the plans and specifications therefor on file in the office of the

City Clerk.

Approved as to form by: HARRY S. CLARK

CERTIFICATE OF CITY AUDITOR AND COMPTROLLER. I HEREBY CERTIFY that the indebtedness and obligation to be incurred by the contract or agreement authorized by the hereto attached resolution, can be incurred without the violation of any of the provisions of the Charter of the City of San Diego; and I do hereby further certify, in conformity with the requirements of Section 80 of the Charter of the City of San Diego, that sufficient moneys to meet the obligations of said contract are actually in the Treasury, or are anticipated to come into the Treasury, to the credit of the appropriation from which the same are to be drawn, and that the said moneys now actually in the Treasury, together with the moneys anticipated to comeminto the Treasury, to the credit of said appropriation, are otherwise unencumbered. Dated April 1st, 1940. G.F.WATERBURY

Auditor and Comptroller of the City of San Diego, California By J.S.BARBER

To be paid out of ORD. JB 1651 ORD. JB 1760. ORD ON 1761. Limited to \$9,500.00.

RESOLUTION NO. 71100

BE IT RESOLVED by the Council of the City of San Diego, as follows: That the bid of the American Concrete & Steel Pipe Company to furnish the City of San Diego with 940 feet of 48" reinforced concrete pipe, centrifugally cast, and 104 feet of 24" concrete pipe, centrifugally cast, for the sum of \$5383.20, be, and the same is hereby accepted; and the contract for furnishing same is hereby awarded to said American Concrete & Steel Pipe Company.

BE IT FURTHER RESOLVED that the City Manager of the City of San Diego is hereby authorized and instructed to enter into and execute on behalf of the City of San Diego, a contract with said American Concrete & Steel Pipe Company, for furnishing of said concrete pipe, pursuant to the plans and specifications therefor on file in the office of the City

Approved as to form: HARRY S. CLARK

CERTIFICATE OF CITY AUDITOR AND COMPTROLLER. I HEREBY CERTIFY that the indebtedness and obligation to be incurred without the violation of any of the provisions of the Charter of the City of San Diego; and I do hereby further certify, in conformity with the requirements of Section 80 of the Charter of the City of San Diego, that sufficient moneys to meet the obligations of said contract are actually in the Treasury, or are anticipated to come into the Treasury, to the credit of the appropriation from which the same are to be drawn, and that the said moneys now actually in the Treasury, together with the moneys anticipated to come into the Treasury, to the credit of said appropriation, are otherwise unencum-

Dated April 1st, 1940. G.F.WATERBURY

Auditor and Comptroller of the City of San Diego, California By J.S.BARBER

To be paid out of ORD. JB. 1755. Limited to \$5,383.20.

RESOLUTION NO. 71101

BE IT RESOLVED by the Council of the City of San Diego, as follows: The claim of Morris Pomeranz, c/o The Palace Jewelry Co., 818 - 5th Avenue, San Diego, filed in the office of the City Auditor & Comptroller on February 28, against the City of San Diego, in the amount of \$4.64; said amount claimed to be due on account of property damage caused when claimant drove his automobile into a chuck hole on Pershing Drive, causing one tire to blow out, be and it is hereby denied.

RESOLUTION NO. 71102 BE IT RESOLVED by the Council of the City of San Diego, as follows: The recommendation of the City Attorney that no appeal be taken from the judgment in the case of Charles Quayle, et al. v. The City of San Diego for recovery of additional compensation claimed to be due to them for extra architectural work and additional expense incurred by them under instructions from the City, involved in preparing plans of the Police Headquarters and Jail, be and it is hereby adopted.

RESOLUTION NO. 71103 BE IT RESOLVED by the Council of the City of San Diego, as follows: The first two murals undertaken by Charles Reiffel and George Rhone, under their agreement with the City, dated the 15th day of December, 1939, to execute and install three murals in the City Council Chamber, be, and they are hereby accepted.

The City Manager is hereby authorized to amend said agreement, with the consent of the artists, to provide payment of two thirds of the contract price at this time, and the payment of the third mural at the time of its acceptance.

```
RESOLUTION NO. 71104
```

The City of San Diego has fortunately been endowed with many worthy citizens who have contributed in a marked degree to the advancement and progress of our City, and WHEREAS, San Diego has recently suffered the loss of a most worthy citizen in the passing of Kate Sessions who contributed most in establishing the horticultural beauty of our city. One who gave graciously of her time and professional knowledge so that, today, San Diego is known as the "beauty spot" of California, therefore, be it

RESOLVED, that the Honorable Mayor and the members of the City Council of San Diego desire to pay fitting homage to the memory of the late Kate Sessions, and that due notice is hereby taken, officially, of the demise of this worthy woman, and that this resolution be spread upon the minutes of this meeting so that same may become a part of the official record and placed in the archives for official documents.

Passed and adopted by the said Council of the said City of San Diego, California,

this 2nd day of April, 1940, by the following vote, to-wit:

YEAS-Councilmen: Simpson, Weggenman, Housh, Fish, Knox and Flowers

NAYS-Councilmen: None ABSENT-Mayor Benbough

ATTEST: HERBERT E. FISH

Vice Mayor of the City of San Diego, California FRED W. SICK

City Clerk of the City of San Diego, California

By AUGUST M. WADSTROM

I HEREBY CERTIFY that the above and foregoing resolution was passed by the Council of the said City of San Diego, at the time and by the vote, above stated. FRED W. SICK

(SEAL)

(SEAL)

City Clerk of the City of San Diego, California By AUGUST M. WADSTROM

Deputy.

RESOLUTION OF AWARD NO. 71105 47TH STREET

RESOLVED, that the Council of the City of San Diego, California, having in open session on the 26th day of March, 1940, opened, examined and publicly declared all sealed proposals or bids for the following work to be done and improvement to be made in said City, to-wit:

All the street work and improvement described in Resolution of Intention No. 70713, adopted by the Council on January 30, 1940, and on file in the office of the City Clerk of said City for the grading, paving and otherwise improving of 47TH STREET, in the City of San Diego, California, within the limits and as particularly described in said Resolution of Intention.

For a particular description of the work reference is hereby made to said Resolution of Intention.

The costs and expenses of said work and improvement are to be assessed upon the district which is more particularly described in said Resolution of Intention.

The said Council determined that serial bonds extending over a period ending nine years from the second day of January next succeeding the fifteenth day of the next October following their date, bearing interest at the rate of six per cent. per annum, shall be issued to represent assessments of twenty-five dollars or more for the expenses of said work and improvement, as provided by the Improvement Act of 1911, and amendments thereto.

For further particulars, reference is hereby made to said Resolution of Intention. Said Council hereby rejects all of said proposals or bids, except the next herein mentioned, and hereby awards the contract for said work or improvement to the lowest, regular responsible bidder, to-wit: To V:R. DENNIS, an individual doing business under the firm name and style of V.R.DENNIS CONSTRUCTION COMPANY, at the prices named in his bid, for said work, on file in the office of the Clerk of said City of San Diego, to-wit:

6" cast iron water main, with connections, fittings and appurtenances, laid, per lineal foot, - - - - - \$ 1.25

Fire hydrants, with appurtenances, installed complete, EACH,\$125.00

6" sewer laterals, installed, EACH, - - - - - - - - \$20.00

4" sewer laterals, installed, EACH, - - - - - - - - \$20.00

The City Clerk of said City is hereby directed to cause a notice of this award to

be published twice in the San Diego Union, a daily newspaper published and circulated in

said City, and hereby designated for that purpose by said Council. Passed and adopted by the said Council of the said City of San Diego, California, this 2nd day of April, 1940, by the following vote, to-wit:

YEAS-Councilmen: Simpson, Weggenman, Housh, Fish, Knox and Flowers

NAYS-Councilmen: None ABSENT-Mayor Benbough

(SEAL)

ATTEST: HERBERT E. FISH Vice Mayor of the City of San Diego, California

FRED W. SICK City Clerk of the City of San Diego, California

By AUGUST M. WADSTROM

Deputy. I HEREBY CERTIFY that the above and foregoing resolution was passed by the Goun-

cil of the said City of San Diego, at the time and by the vote, above stated.

FRED W. SICK (SEAL)

City Clerk of the City of San Diego, California By AUGUST M. WADSTROM

Deputy.

RESOLUTION NO. 71106

BE IT RESOLVED by the Council of the City of San Diego, as follows: The report of the committee recommending a lease with Messrs. Wayne W. Daillard, Warren Worcester and Curtis Coleman on the Mission Beach amusement center, to cover all concessions except the plunge, be and it is hereby adopted.

The City Attorney is hereby authorized and directed to prepare a lease for presentation to the Council, based on said recommendation, except that burglary and hold-up

insurance shall be \$10,000.00 instead of \$5,000.

RESOLUTION ORDERING WORK NO. 71107

MONROE AVENUE AND MISSION AVENUE.

RESOLVED, by the Council of the City of San Diego, California, that the public interest and convenience require the work hereinafter described to be done, and therefore the said Council hereby orders the following work to be done and improvement to be made in said City, to-wit:

All the street work and improvement described in Resolution of Intention No. 70876, adopted by the Council on February 27, 1940, and on file in the office of the City Clerk of said City for the grading, paving and otherwise improving of MONROE AVENUE and MISSION AVENUE, in the City of San Diego, California, within the limits and as particularly described in said Resolution of Intention.

For a particular description of the work reference is hereby made to said Resolu-

tion of Intention.

The costs and expenses of said work and improvement are to be assessed upon the

district which is more particularly described in said Resolution of Intention.

The said Council determined that serial bonds extending over a period ending nine years from the second day of January next succeeding the fifteenth day of the next October followint their date, bearing interest at the rate of six per cent per annum, shall be issued to represent assessments of twenty-five dollars or more for the expenses of said work and improvement, as provided by the Improvement Act of 1911, and amendments thereto.

For further particulars, reference is hereby made to said Resolution of Intention. The City Clerk of said City is hereby directed to post conspicuously for five (5) days, on or near the Council chamber door of the said Council, in the manner and form required by law, a notice, with specifications, together with a copy of the prevailing wage adopted by Resolution No. 70836, adopted on the 20th day of February, 1940, all of which is more particularly set forth in the Resolution of Intention, inviting sealed proposals or bids for doing the work ordered; and said Clerk is hereby directed to publish twice in the San Diego Union, a daily newspaper published and circulated in said City, and hereby designated for that purpose by said Council a notice inviting such proposals for doing the said work, and referring to the specifications and prevailing wage schedule posted or on file.

Passed and adopted by the said Council of the said City of San Diego, California,

this 2nd day of April, 1940, by the following vote, to-wit:

YEAS-Councilmen? Simpson, Weggenman, Housh, Fish, Knox and Flowers

NAYS-Councilmen: None ABSENT-Mayor Benbough

ATTEST: HERBERT E. FISH

Vice Mayor of the City of San Diego, California
FRED W. SICK

City Clerk of the City of San Diego, California
By AUGUST M. WADSTROM

(SEAL)

Deputy.

I HEREBY CERTIFY that the above and foregoing resolution was passed by the Council of the said City of San Diego, at the time and by the vote, above stated.

FRED W. SICK

(SEAL)

City Clerk of the City of San Diego, California
By AUGUST M. WADSTROM

Deputy.

RESOLUTION NO. 71108
ALLEY IN BLOCK 152, UNIVERSITY HEIGHTS, AND A PORTION OF POLK AVENUE.

BE IT RESOLVED, by the Council of the City of San Diego, as follows:
That the plans, drawings, typical cross-sections, profiles and specifications for the grading, paving and otherwise improving of the ALLEY IN BLOCK 152, UNIVERSITY HEIGHTS, between the north line of Polk Avenue and the south line of Howard Avenue; and POLK AVENUE, between the southerly prolongation of the west line of the Alley in Block 152, University Heights, in said City, as prepared by the City Engineer of the City of San Diego and filed in the office of the City Clerk of said City on March 9, 1940, under Document No. 318828, be, and the same are hereby approved and adopted as the official plans, drawings, typical cross-sections, profiles and specifications for said work and improvement.

BE IT FURTHER RESOLVED, that that certain Plat No. 1773, showing the exterior boundaries of the district to be included in the assessment for the work and improvement upon the said streets hereinabove mentioned, be, and the same is hereby approved; and the City Clerk of said City is hereby directed to file said plat in the office of the City En-

gineer of said City.

RESOLUTION OF INTENTION NO. 71109
ALLEY IN BLOCK 152, UNIVERSITY HEIGHTS, AND A PORTION OF POLK AVENUE.

RESOLVED, that it is the intention of the Council of the City of San Diego, California, to order the following work to be done and improvement to be made in said City, towit:

That the ALLEY IN BLOCK 152, UNIVERSITY HEIGHTS, in said City, between the north line of Polk Avenue and the south line of Howard Avenue, be graded, and the subgrade prepared; and that said alley be paved with a six inch pavement consisting of a three inch crushed stone sub-base, two inch asphalt concrete base and a one inch asphalt concrete wearing surface; and that concrete tile drains and cast iron pipe drains be constructed therein.

That cast iron pipe drains be constructed in a portion of POLK AVENUE, in said City, between the southerly prolongation of the west line of the Alley in Block 152, University Heights, and a line parallel to and distant 30.00 feet east of the southerly prolongation of said west line.

All of the said work hereinbefore generally described shall be constructed in the manner, at the locations, within the limits of the materials, and of the dimensions as shown upon and in accordance with the plans, profiles, drawings, typical cross-sections and specifications therefor contained in Document No. 318828, on file in the office of the City Clerk of said City, and copies of which are on file in the office of the City Engineer of said City, and by this reference thereto all said plans, profiles, drawings, typical cross-sections and specifications are made a part hereof.

The said Council hereby determines and declares that serial bonds shall be issued to represent each assessment of twenty-five dollars or more remaining unpaid after the full expiration of thirty days from the date of the warrant, to represent the expenses of said work and improvement. Said serial bonds shall extend over a period ending nine years from the second day of January next succeeding the fifteenth day of the next October following their date, and an even annual proportion of the principal sum thereof shall be payable by coupon on the second day of January every year after the fifteenth day of the next October following their date until the whole is paid. Said bonds shall bear interest at the rate of six per cent per annum, interest payable semi-annually by coupon, on all sums unpaid until

the whole of said principal and interest are paid. Said bonds shall be issued and the principal and interest thereof shall be paid under and in pursuance of the Improvement Act of 1911, and amendments thereto.

That the contemplated work and improvement hereinbefore mentioned is in the opinion of said Council of more than local and ordinary public benefit, and the expenses of such work and improvement are made chargeable upon the district hereinafter described, and said Council does hereby declare said district to be the district benefited by said work and improvement, and to be assessed to pay the costs and expenses thereof. Said district is described as follows, to-wit: All that real property in the said City of San Diego included within the exterior boundary lines of said district, as shown upon that certain plat No. 1773, indicating the exterior boundary lines of such district, which plat, approved by the Council, is on file in the office of the City Engineer of said City; excepting therefrom all public streets, roads, alleys, avenue and highways. Reference is hereby made to said plat for a particular description of such district.

The Council in accordance with the provisions of Art. XII of the Charter of said City, have ascertained and declared by the adoption of Resolution No. 71014, adopted on the 19th day of March, 1940, that the prevailing rate of per diem wages paid by private employers in the said City of San Diego, for the same quality of service for a day of eight (8) hours for each craft, labor, type of workman or mechanic needed to execute said work, is as follows:

crait, labor, type of workman or mecha	urc needed	to exe	cute s			
A	Pe	r 8 hou		=	Per hou	<u>r</u>
Asphalt raker	•	\$ 5.00	,	•	\$ 0.625	
Asphalt spreader		5.00			0.625	
Auto mechanic		6.00			0.75	
Backfill machine operator		6.00			0.75	
Blacksmith		6.00			0.75	
Blademan		6.00			0.75	
Bricklayer		12.00			1.50	
Bricklayer tender		7.00			0.875	
Bulldozer operator		6.00			0.75	
Bulldozer operator over 50 HP		10.00			1.25	
Carpenter		8.00			1.00	
Caulker		6.00			0.75	
Cement finisher		10.00			1.25	
Clerk		6.00			0.75	
Compressor operator		10.00			1.25	
Concrete mixerman		7.00			0.875	
Concrete spreader		5.00			0.625	
Concrete tamper .		5.00			0.625	
Crane operator		9.00			1.125	
Driller		7.00			0.875	
Drill sharpener		6.00			0.75	
Electrician		10.00			1.25	
Engineer, hoisting	,	10.00			1.25	
Engineer, asphalt plant		10.00			1.25	
Finish machine operator		6.00			0.75	
Form setter .	•	6.00			0.75	
Jackhammer man		7.00			0.875	
Kettleman, asphalt or lead		6.00			0.75	
Laborer, common		5.00			0.625	
Materialman		5.00			0.75	
Pipelayer	•	6.00			0.75	
Plumber		10.00			1.25	
Powderman		6.00	•		0.75	
Pumpman	:	6.00			0.75 1.25	
Reinforcing steel worker		10.00			1.25	
Road grader operator		6.00			0.75	
Roller operator		10.00			1.25	
Shovel operator, 1 yard and over	•	10.00			1.25	
Shovel operator, less than 1 yard		8.00			1.00	
Shovel fireman and watchman		7.00			0.875	
Shovel oiler		6.00		•	0.75	
Teamster		5.00			0.625	
Tractor operator, over 50 HP	1	10.00			1.25	
Tractor operator, 50 HP and under		6.00			0.75	
Time keeper	•	6.00			0.75	
Trenching maching operator		10.00 5.44			1.25 0.68	
Truck driver, 15,500 lbs and under	, .	6.00				
Truck driver, over 15,500 lbs		5.00			0.75 0.625	
Watchman . Welder	,	11.00			1.375	
Skilled labor not above listed	•	8.00			1.00	
Legal holidays, including Sundays and	Saturdavs		crafts	work		ď
			~- 00			~

Legal holidays, including Sundays and Saturdays where crafts work a five day week and other overtime when permitted by law, to be paid for at the rate of time and one-half.

NOTICE IS HEREBY GIVEN, that on Tuesday, the 30th day of April, 1940, at 10:00 o'clock A.M., in the Council Chamber of the City Hall of said The City of San Diego, any and all persons having any objections to the proposed work or improvement, to the grade at which said work is to be done, or to the extent of the district to be assessed to pay the costs and expenses of said proposed work or improvement, may appear before said Council and show cause why said proposed improvement should not be carried out in accordance with this Resolution.

That the Clerk of said City be, and he is hereby directed to cause this Resolution of Intention to be published twice in the San Diego Union, a daily newspaper published and circulated in said City and hereby designated for that purpose by the Council

circulated in said City, and hereby designated for that purpose by the Council.

That the Clerk of said City be, and is hereby directed to mail notice of the adoption of this Resolution of Intention, postage prepaid, to all persons owning real property proposed to be assessed, whose names and addresses appear on the last equalized County Assessment Roll, at his address as shown upon such roll, and to any person, whether owner in fee or having a lien upon, or legal or equitable interest in any land within said proposed district, who has filed his name and address and the designation of the land in which he is interested with the Clerk of said City, all in the time, form and manner required by law.

The Clerk of said City shall, upon completion of the mailing of said notices, file with the Cîty Council an affidavit setting forth time and manner of the compliance with the above requirements for mailing such notices.

That the City Engineer of said City shall, after the adoption of this Resolution of Intention, cause to be conspicuously posted along the line of said contemplated work or improvement, at not more than three hundred feet in distance apart, but not less than three in all, notices of the passage of this Resolution of Intention, and when the work to be done is only upon an entire crossing or intersection, or any part thereof, he shall cause such notices to be conspicuously posted in front of each quarter block or irregular block liable

```
to be assessed, and when the work is chargeable upon a district, he shall cause such notice
to be conspicuously posted upon all open streets within such district at not more than three
hundred feet in distance apart on each street so posted; all in the time, form and manner
required by law; and thereupon said City Engineer shall cause to be filed in the office of
the City Clerk of said City, an affidavit showing the posting of said notices of improvement.
          All of the herein proposed work shall be done in pursuance of an Act of the Legis#
lature of the State of California, designated as the "Improvement Act of 1911", approved
```

April 7, 1911, and amendments thereto. Passed and adopted by the said Council of the said City of San Diego, California,

this 2nd day of April, 1940, by the following vote, to-wit:

YEAS-Councilmen: Simpson, Weggenman, Housh, Fish, Knox and Flowers

NAYS-Councilmen: None ABSENT-Mayor Benbough

ATTEST: HERBERT E. FISH Vice Mayor of the City of San Diego, California FRED W. SICK

(SEAL)

City Clerk of the City of San Diego, California By AUGUST M. WADSTROM Deputy.

I HEREBY CERTIFY that the above and foregoing resolution was passed by the Council of the said City of San Diego, at the time and by the vote, above stated. FRED W. SICK

(SEAL)

City Clerk of the City of San Diego, California By AUGUST M. WADSTROM

Deputy.

RESOLUTION NO. 71110 DIRECTING NOTICE INVITING SEALED PROPOSALS. KENSINGTON MANOR LIGHTING DISTRICT NO. 1.

BE IT RESOLVED by the Council of the City of San Diego, California, as follows: That the City Clerk of the City of San Diego, California, be, and he hereby is, directed to publish for two days, in the newspaper hereinafter designated, in the manner and form required by law, notice inviting sealed proposals or bids for doing all of the following work, to-wit:

The furnishing of electric current for the lighting of the ornamental street

lights located on:

KENSINGTON DRIVE, between Jefferson Avenue and Hilldale Road; CANTERBURY DRIVE, for its entire length; SUSSEX DRIVE, for its entire length; WESTMINSTER TERRACE, for its entire length;

NORFOLK TERRACE, between Kensington Drive and the easterly line of Kensington

Manor Unit No. 1;

ROCHESTER ROAD, for its entire length; LYMER DRIVE, for its entire length;

MARLBOROUGH DRIVE, between Jefferson Avenue and Palisades Road;

EDGEWARE ROAD, between the westerly prolongation of the southerly line of Lot 10 Block 13, Kensington Park and Canterbury Drive, and between Middlesex Drive and Bedford Drive; HEMPSTEAD CIRCLE, for its entire length;

HILLDALE ROAD, for its entire length; MIDDLESEX DRIVE, for its entire length; BEDFORD DRIVE, for its entire length; HASTINGS ROAD, for its entire length; BRISTOL ROAD, for its entire length; ROXBURY ROAD, for its entire length; BRAEBURN ROAD, for its entire length; PALISADES ROAD, for its entire length; and

RIDGEWAY, for its entire length;

Such furnishing of electric current shall be for a period of one year, from and

including May 1, 1940, to-wit, to and including April 30, 1941.

All of said work shall be done strictly in accordance with the plans and specifications contained in the report of the City Engineer of said City, being document entitled, "Engineer's Report and Assessment for Kensington Manor Lighting District No. 1," filed February 14, 1940, in the office of the City Clerk of said City.

That The SAN DIEGO UNION, a daily newspaper, published and circulated and of general circulation in said City of San Diego, is hereby designated as the newspaper in which said notice inviting sealed proposals for doing the said work, shall be published, in the manner and form, and by the persons required by law.

Passed and adopted by the said Council of the said City of San Diego, California,

this 2nd day of April, 1940, by the following vote, to-wit: YEAS-Councilmen: Simpson, Weggenman, Housh, Fish, Knox and Flowers

NAYS-Councilmen: None ABSENT-Mayor Benbough

ATTEST: HERBERT E. FISH Vice Mayor of the City of San Diego, California FRED W. SICK City Clerk of the City of San Diego, California By AUGUST M. WADSTROM

(SEAL)

Deputy. I HEREBY CERTIFY that the above and foregoing resolution was passed by the Council of the said City of San Diego, at the time and by the vote above stated. FRED W.SICK

(SEAL)

City Clerk of the City of San Diego, California. By AUGUST M. WADSTROM Deputy.

RESOLUTION ORDERING WORK NO. 71111
ALLEY LYING WESTERLY OF AND CONTIGUOUS TO THE WEST LINE OF C.H.TINGEY SUBDIVISION, AND BETWEEN THE SOUTH LINE OF MONROE AVENUE AND THE NORTH LINE OF MEADE AVENUE.

RESOLVED, by the Council of the City of San Diego, California, that the public in terest and convenience of said City require the work hereinafter described to be done, and the time prescribed during which objections to said work and improvement might be made having expired, and no objection thereto having been made, and said Council hereby finding that no assessment is necessary therefor:

NOW, THEREFORE, the said Council hereby orders the following work to be done in

said City, to-wit:

The closing of the ALLEY lying westerly of and contiguous to the west line of C.H. Tingey Subdivision, according to the map thereof No. 1941, on file in the office of the

County Recorder of San Diego County, California, and between the south line of Monroe Avenue and the north line of Meade Avenue, in the City of San Diego, California.

And the said portions of said Alley are hereby closed.

Passed and adopted by the said Council of the said City of San Diego, California, this 2nd day of April, 1940, by the following vote, to wit:

YEAS-Councilmen: Simpson, Weggenman, Housh, Fish, Knox and Flowers

NAYS-Councilmen: None ABSENT-Mayor Benbough

ATTEST: HERBERT E. FISH

Vice Mayor of the City of San Diego, California

FRED W. SICK

City Clerk of the City of San Diego, California

(SEAL) '

By AUGUST M. WADSTROM Deputy.

I HEREBY CERTIFY that the above and foregoing resolution was passed by the Council of the said City of San Diego, at the time and by the vote, above stated.

(SEAL)

FRED W. SICK City Clerk of the City of San Diego, California By AUGUST M. WADSTROM

Deputy.

RESOLUTION ORDERING WORK NO. 71112 REDWOOD STREET AND SPRUCE STREET

. RESOLVED, by the Council of the City of San Diego, California, that the public interest and convenience of said City require the work hereinafter described to be done, and the time prescribed during which objections to said work and improvement might be made having expired, and no objection thereto having been made, and said Council hereby finding that no assessment is necessary therefor:

NOW, THEREFORE, the said Council hereby orders the following work to be done in

said City, to-wit:

The closing of that portion of SPRUCE STREET lying between the southwesterly line of California Street and the Mean High Tide Line of the Bay of San Diego, as said Mean High Tide Line was established by that certain Superior Court Action No. 35473; and, also, the closing of all that portion of REDWOOD STREET lying between the southwesterly line of said California Street and said Mean High Tide Line, in the City of San Diego, California.

And the said portions of said streets are hereby closed. Passed and adopted by the said Council of the said City of San Diego, California, this 2nd day of April, 1940, by the following vote, to-wit:

YEAS-Councilmen: ?Simpson, Weggenman, Housh, Fish, Knox and Flowers NAYS-Councilmen: None

ABSENT-Mayor Benbough

ATTEST: HERBERT E. FISH

Vice Mayor of the City of San Diego, California FRED W. SICK

City Clerk of the City of San Diego, California

By AUGUST M. WADSTROM

I HEREBY CERTIFY that the above and foregoing resolution was passed by the Council of the said City of San Diego, at the time and by the vote, above stated.

(SEAL)

(SEAL)

FRED W. SICK City Clerk of the City of San Diego, California By AUGUST M. WADSTROM

Deputy.

RESOLUTION NO. 71113 RESOLUTION DIRECTING THE ASSESSMENT TO BE MADE AND SIGNED BY THE CITY ENGINEER - MONROE AVENUE AND MISSION AVENUE.

WHEREAS, the Council of the City of San Diego, did on the 27th day of February, 1940, pass Resolution of Intention No. 70876, ordering certain work and improvements to be made in pursuance of proceedings taken under the "Improvement Act of 1911" and which are described in said Resolution of Intention, reference to said Resolution being hereby expressly made for further particulars; and

WHEREAS, said Council desires that the assessment hereafter to be made in the pro-

ceeding shall be made and signed by the City Engineer; NOW, THEREFORE,

BE IT RESOLVED by the Council of the City of San Diego, as follows: That the assessment hereafter to be made, covering cost and expenses of the work to be done and improvement to be made, as described in said Resolution of Intention No.70876 shall be made and signed by the City Engineer instead of by the Superintendent of Streets of said City.

Passed and adopted by the said Council of the said City of San Diego, California this 2nd day of April, 1940, by the following vote, to-wit: YEAS-Councilmen: Simpson, Weggenman, Housh, Fish, Knox and Flowers

NAYS-Councilmen: None

ABSENT-Mayor Benbough

ATTEST: HERBERT E. FISH Vice Mayor of the City of San Diego, California. FRED'W. SICK City Clerk of the City of San Diego, California By AUGUST M. WADSTROM

(SEAL)

I HEREBY CERTIFY that the above and foregoing resolution was passed by the Council of the said City of San Diego, at the time and by the vote, above stated.

(SEAL)

FRED W. SICK City Clerk of the City of San Diego, California, By AUGUST M. WADSTROM

Deputy.

RESOLUTION NO. 71114 RESOLUTION DIRECTING THE WORK TO BE DONE UNDER THE DIR-ECTION OF THE CITY ENGINEER - MONROE AVENUE AND MISSION

WHEREAS, the Council of the City of San Diego did, on the 27th day of February, 1940, pass its Resolution of Intention No. 70876 to order certain work to be done and improvement to be made in MONORE AVENUE, between the east line of Park Boulevard and the west line of Alabama Street; and MISSION AVENUE, between the east line of Florida Street and the west line of Louisiana Street, which Resolution of Intention is hereby expressly referred to for further particulars, and said Council did thereafter on the 2nd day of April, 1940, duly

pass its Resolution Ordering Work No. 71107, ordering said work to be done and said improvement to be made in said Monroe Avenue and Mission Avenue, which said Resolution Ordering Work is also hereby referred to for further particulars; and

WHEREAS, said Council desires that said work be done under the direction of the

City Engineer of said City; NOW, THEREFORE,

BE IT RESOLVED by the Council of the City of San Diego, as follows:

That said Council does hereby direct that the aforesaid work shall be done under the direction of the City Engineer of said City, and the materials used shall comply with said specifications and be to the satisfaction of said City Engineer, instead of the Superintendent of Streets of said City.

Passed and adopted by the said Council of the said City of San Diego, California, this 2nd day of April, 1940, by the following vote, to-wit:

YEAS-Councilmen: Simpson, Weggenman, Housh, Fish, Knox and Flowers

NAYS-Councilmen: None ABSENT-Mayor Benbough

(SEAL)

ATTEST: HERBERT E. FISH

Vice Mayor of the City of San Diego, California FRED W. SICK

City Clerk of the City of San Diego, California

By AUGUST M. WADSTROM
Deputy.

I HEREBY CERTIFY that the above and foregoing resolution was passed by the Council of the said City of San Diego, at the time and by the vote, above stated.

(SEAL)

FRED W. SICK

City Clerk of the City of San D

City Clerk of the City of San Diego, California
By AUGUST M. WADSTROM

Deputy.

RESOLUTION NO. 71115
APPROVING ENGINEER'S REPORT AND FIXING TIME AND PLACE
FOR HEARING THEREON - ALLEY IN BLOCK "B", ALTADENA, AND
A PORTION OF THORN STREET.

WHEREAS, the City Engineer of the City of San Diego, California, having made and filed on the 26th day of March, 1940, with the Clerk of the Council of said City of San Diego, a report in writing, on the proposed improvement of the ALLEY IN BLOCK "B", ALTADENA between the north line of Thorn Street and the south line of Upas Street; and THORN STREET, between a line parallel to and distant 5 feet westerly from the southerly prolongation of the west line of said Alley in Block B, in the City of San Diego, California, in conformity with the provisions of the Special Assessment, Investigation, Limitation and Majority Protest Act of 1931; and

WHEREAS, this Council has duly considered said report; NOW, THEREFORE,

BE IT RESOLVED, by the Council of the City of San Diego, as follows:

That said report of the City Engineer be and the same is hereby approved by the

That said report of the City Engineer be, and the same is hereby approved by this Council.

BE IT FURTHER RESOLVED, that Wednesday the 8th day of May, 1940, at 10:00 o'clock in the fore noon of said day and the Council Chamber on the second floor of the City Hall, in said City of San Diego, be, and the same hereby are appointed as the time and place for hearing on said report; that it be, and it is hereby ordered that such hearing shall be held before the Council of said City; and that the City Clerk of said City be, and he is hereby authorized and directed to mail notice, with postage thereon prepaid, to each person to whom land in the proposed assessment district is assessed on the last equalized assessment County assessment roll, at his address as shown on said roll, and to any person, whether owner in fee or having a lien upon or legal or equitable interest in any land within the proposed district, who has filed his name and address and a designation of the lands in which he is interested with said Clerk; said notice to be mailed at least thirty (30) days prior to the date of said hearing.

Passed and adopted by the said Council of the said City of San Diego, California, this 2nd day of April, 1940, by the following vote, to-wit:

YEAS-Councilmen: Simpson, Weggenman, Housh, Fish, Knox and Flowers

NAYS-Councilmen: None ABSENT-Mayor Benbough

ATTEST: HERBERT E. FISH

Vice Mayor of the City of San Diego, California
FRED W. SICK

City Clerk of the City of San Diego, California

By AUGUST M. WADSTROM

(SEAL)

Deputy.

I HEREBY CERTIFY that the above and foregoing resolution was passed by the Council of the said City of San Diego, at the time and by the vote, above stated.

(SEAL)

FRED W. SICK
City Clerk of the City of San Diego, California
By AUGUST M. WADSTROM

Deputy.

R E S O L U T I O N NO. 71116
PORTION OF ORANGE AVENUE

WHEREAS, the Council of the City of San Diego proposes to adopt a resolution of intention under the Improvement Act of 1911, Stat. 1911, p. 730, and amendments thereto, for the grading, paving and otherwise improving of ORANGE AVENUE, in said City, between the northerly prolongation of the east line of 37th Street and the west line of 40th Street;

WHEREAS, the Council of the City of San Diego, pursuant to the authority vested in them by the provisions of the Improvement Act of 1911, and amendments thereto, will invite sealed proposals or bids for doing all of the work hereinbefore described, within said above described limits; NOW, THEREFORE,

BE IT RESOLVED by the Council of the City of San Diego, as follows:

That in connection with said work and in accordance with the provisions of Art.

XII of the Charter of the City of San Diego, this Council does hereby ascertain and declare that the prevailing rate of per diem wages paid by private employers in the City of San Diego for the same quality of service for a day of eight (8) hours for each craft, laborer, type of workman or mechanic needed to execute said work is as follows:

	<u>Per 8 hour day</u>	Per hour
Asphalt raker	\$ 5.00	\$ 0.625
Asphalt spreader	5.00	0.625
Auto mechanic	6.00	0.75
Backfill machine operator	6.00	0.75
Blacksmith	6.00	0 . 75 ^
Blademan	6.00	0.75

```
. 12.00
Bricklayer
Bricklayer tender
                                            7.00
                                                     0.875
Bulldozer operator
                                            6.00
                                                     0.75
Bulldozer operator over 50 HP
                                          10.00
                                           8.00
                                                     1.00
Carpenter
                                           6.00
Caulker
                                          10.00
Cement finisher
                                           6.00
                                                     0.75
Clerk
                                           10.00
Compressor operator
                                           7.00
Concrete mixerman
                                          5.00
5.00
                                                     0.625
Concrete spreader
                                                     0.625
Concrete tamper
                                           9.00
Crane operator
                                            7.00
                                                     0.875
Driller
                                           6.00
                                                     0.75
Drill sharpener
                                          10.00
Electrician
                                        10.00
Engineer, hoisting
Engineer, asphalt plant
                                           10.00
                                                     1.25
                                                     0.75
Finish machine operator
                                           6.00
                                          6.00
                                                     0.75
Form setter
                                           7.00
                                                     0.875
Jackhammer man
                                          6.00
Kettleman, asphalt or lead
                                                     0.75
                                          5.00
                                                     0.625
Laborer, common
                                           5.00
Materialman
                                           6.00
Pipelayer \
                                          10.00
Plumber
                                        6.00
Powderman
                                           6.00
Pumpman
                                          10.00
Reinforcing steel worker
Road grader operator .
                                          6.00
                                       10.00
Roller operator
                                         10.00
Shovel operator, 1 yard and over
                                         8.00
7.00
Shovel operator, less than 1 yard
                                                     0.875
Shovel fireman and watchman
                                         6.00
5.00
Shovel oiler
                                        10.00
Teamster
Tractor operator, over 50 HP
                                         6.00
Tractor operator, 50 HP and under
                                          6.00
Time keeper
                                        10.00
Trenching machine operator
                                         5.44
6.00
                                                     0.68
Truck driver, 15,500 lbs and under
Truck driver, over 15,500 lbs
                                                     0.75
                                           5.00
Watchman
                                          11.00
Welder
                                           8.00
Skilled labor not above listed
                                                     1.00
```

Legal holidays, including Sundays and Saturdays where crafts work a five day week, and other overtime when permitted by law, to be paid for at the rate of time and one-half. The foregoing schedule of prevailing rates of per diem wages and rates for overtime and legal holidays, is based, unless otherwise specified, upon a working day of eight hours. In the event that laborers, workmen and mechanics are employed less than eight hours per day, or other basis specified, the per diem wages shall be deemed to be that fraction of the foregoing rates that the number of hours of employment bears to eight hours, or other basis specified.

Passed and adopted by the said Council of the said City of San Diego, California, this 2nd day of April, 1940, by the following vote, to-wit:

YEAS-Councilmen: Simpson, Weggenman, Housh, Fish, Knox and Flowers

NAYS-Councilmen: None

(SEAL)

ABSENT-Mayor Benbough

ATTEST: HERBERT E. FISH Vice Mayor of the City of San Diego, California

FRED W. SICK

City Clerk of the City of San Diego, California By AUGUST M: WADSTROM

Deputy. I HEREBY CERTIFY that the above and foregoing resolution was passed by the Council of the said City of San Diego, at the time and by the vote, above stated.

FRED W. SICK (SEAL)

City Clerk of the City of San Diego, California By AUGUST M. WADSTROM

Deputy.

RESOLUTION NO. 71117 RELATING TO PROPOSED ASSESSMENT FOR IMPROVEMENTS IN THE ALLEY IN BLOCK 164, MISSION BEACH.

BE IT RESOLVED, by the Council of the City of San Diego, California, that it contemplates the passage of a resolution of intention to make certain improvements for which an assessment will be levied, and that it is hereby determined as follows:

1. That the proposed improvement consists of the grading, paving and otherwise improving of the ALLEY IN BLOCK 164, MISSION BEACH, in said City, between the easterly line

of Strandway and the westerly line of Mission Boulevard. 2. That the boundary of the proposed district of lands to be assessed to pay the costs and expenses of said contemplated improvement is shown upon that certain plat on file in the office of the City Clerk of said City under Document No. 319123. Reference is hereby

made to said plat for a particular description of such district. 3. That said proposed improvement and said proposed assessment is to be done and made under the provisions of that certain act of the legislature of California commonly known and designated as the "Improvement Act of 1911" (Statutes of 1911, p. 730), and

amendments thereto. 4. That, after considering the preliminary report of the City Engineer thereon and having determined the above matters, the initial view of this Council is that the said contemplated improvement is one in which the probable assessments will not exceed the limitations set up by the "Special Assessment, Investigation, Limitation and Majority Protest Act

BE IT FURTHER RESOLVED, that the City Clerk of said City of San Diego be, and he is hereby authorized and directed to mail, prepaid, post cards, each with an addressed reply post card attached thereto, with the return postage thereon guaranteed, giving notice of said contemplated action, by addressing and mailing said cards to each person to whom land in the proposed assessment district is assessed on the last equalized County Assessment Roll, at his address as shown upon such roll, and to any person, whether owner in fee or

having a lien upon, or legal or equitable interest in any land within said proposed district, who has filed his name and address and the designation of the land in which he is interested with the said City Clerk. Said return post card as sent out shall be addressed to the City Clerk of San Diego; said Clerk shall file his affidavit of mailing such notices and must include therein a list of the names and addresses to whom such notices were sent, all in manner and form as provided by law.

Passed and adopted by the said Council of the said City of San Diego, California,

this 2nd day of April, 1940, by the following vote, to-wit:

YEAS-Councilmen: Simpson, Weggenman, Housh, Fish, Knox and Flowers

NAYS-Councilmen: None ABSENT-Mayor Benbough

(SEAL)

ATTEST: HERBERT E. FISH

Vice Mayor of the City of San Diego, California

FRED W. SICK

City Clerk of the City of San Diego, California

By AUGUST M. WADSTROM

I HEREBY CERTIFY that the above and foregoing resolution was passed by the Council of the said City of San Diego, at the time and by the vote, above stated.

(SEAL) FRED W. SICK City Clerk of the City of Sa

City Clerk of the City of San Diego, California
By AUGUST M. WADSTROM

Deputy.

RESOLUTION NO. 71118
RELATING TO PROPOSED ASSESSMENT FOR IMPROVEMENTS IN A PORTION OF 44TH STREET.

BE IT RESOLVED by the Council of the City of San Diego, California, that it contemplates the passage of a resolution of intention to make certain improvements for which an assessment will be levied, and that it is hereby determined as follows:

1. That the proposed improvement consists of the grading, paving and otherwise improving of 44TH STREET, in said City, between the north line of El Cajon Boulevard and the north line of Orangewood, according to Map No. 1293, filed in the office of the Recorder of San Diego County, California.

San Diego County, California.

2. That the boundary of the proposed district of lands to be assessed to pay the costs and expenses of said contemplated improvement is shown upon that certain plat on file in the office of the City Clerk of said City under Document No. 319035. Reference is hereby made to said plat for a particular description of such district.

3. That said proposed improvement and said proposed assessment is to be done and made under the provisions of that certain act of the legislature of California commonly known and designated as the "Improvement Act of 1911" (Statutes of 1911, p. 730), and amendments thereto.

4. That, after considering the preliminary report of the City Engineer thereon and having determined the above matters, the initial view of this Council is that the said contemplated improvement is one in which the probable assessments will not exceed the limitations set up by the "Special Assessment, Investigation, Limitation and Majority Protest Act of 1931."

BE IT FURTHER RESOLVED, that the City Clerk of said City of San Diego be, and he is hereby authorized and directed to mail, prepaid, post cards, each with an addressed reply post card attached thereto, with the return postage thereon guaranteed, giving notice of said contemplated action, by addressing and mailing said cards to each person to whom land in the proposed assessment district is assessed on the last equalized County Assessment Roll, at his address as shown upon such roll, and to any person, whether owner in fee or having a lien upon, or legal or equitable interest in any land within said proposed district, who has filed his name and address and the designation of the land in which he is interested with the said City Clerk. Said return post card as sent out shall be addressed to the City Clerk of San Diego; said Clerk shall file his affidavit of mailing such notices and must include therein a list of the names and addresses to whom such notices were sent, all in manner and form as provided by law.

Passed and adopted by the said Council of the said City of San Diego, California,

this 2nd day of April, 1940, by the following vote, to-wit: YEAS-Councilmen: Simpson, Weggenman, Housh, Fish, Knox and Flowers

NAYS-Councilmen: None

ABSENT-Mayor Benbough

ATTEST: HERBERT E. FISH

Vice Mayor of the City of San Diego, California.

FRED W. SICK

City Clerk of the City of San Diego, California

By AUGUST M. WADSTROM

(SEAL)

Deputy.

I HEREBY CERTIFY that the above and foregoing resolution was passed by the Council of the said City of San Diego, at the time and by the vote, above stated.

(SEAL)

FRED W. SICK
City Clerk of the City of San Diego, California
By AUGUST M. WADSTROM

Deputy.

RESOLUTION OF INTENTION NO. 71119 SAN DIEGO LIGHTING DISTRICT NUMBER ONE

RESOLVED, that it is the intention of the Council of the City of San Diego, California, pursuant to the provisions of the "Lighting District Ordinance of 1938", to order the following work to be done and improvement to be made, in said City, to-wit:

The furnishing of electric current for the lighting of the ornamental street lights located on the following streets, in the City of San Diego, California, to-wit:

INDIA STREET between Ivy Street and Broadway;
COLUMBIA STREET between Beech Street and Broadway;
STATE STREET between Elm Street and Broadway;
UNION STREET between B Street and Broadway;
FRONT STREET between B Street and Broadway;
FIRST AVENUE between Beech Street and Broadway;
SECOND AVENUE between B Street and Broadway;
THIRD AVENUE between A Street and Market Street;
FOURTH AVENUE between Ivy Street and Market Street;
FIFTH AVENUE between Laurel Street and K Street;
SIXTH AVENUE between A Street and Island Avenue;
SEVENTH AVENUE between Beech Street and F Street;
EIGHTH AVENUE between Beech Street and Market Street;
NINTH AVENUE between B Street and Market Street;

TENTH AVENUE between B Street and Market Street; ELEVENTH AVENUE between B Street and Market Street; TWELFTH AVENUE between Russ Boulevard and Imperial Avenue; SIXTEENTH STREET between C Street and the south line of Sherman's Addition. ASH STREET between Seventh Avenue and Eighth Avenue; A STREET between India Street and Eighth Avenue; B STREET between Kettner Boulevard and Twelfth Avenue; C STREET between Kettner Boulevard and Twelfth Avenue; BROADWAY between Pacific Highway and Sixteenth Street; E STREET between India Street and Sixteenth Street; F STREET between Columbia Street and Sixteenth Street; MARKET STREET between the east line of State Street produced south and Sixteenth

Street.

IMPERIAL AVENUE between National Avenue and Thirteenth Street; and NATIONAL AVENUE between Twelfth Avenue and Sixteenth Street.

Such furnishing of electric current shall be for the period of one year from and

including July 1, 1940, to-wit, to and including June 30, 1941. Said work of improvement shall be done in all respects according to, at the places shown by, and of the materials provided for, in the plans and specifications therefor to be hereafter prepared by the City Engineer of said City and furnished to this Council, a\$ hereinafter set forth.

That the exterior boundaries of the district in said City of San Diego to be benefited by said improvement, and to be assessed to pay the costs and expenses thereof, and to

be known as the assessment district, are hereby specified as follows, to-wit:

Beginning at a point on the south line of Beech Street distant 100 feet east of the east line of 8th Avenue; thence west along the south line of Beech Street to a point distant 100 feet west of the west line of Seventh Avenue; thence south along a line parallel to and distant 100 feet west of the west line of Seventh Avenue to a point distant 50 feet north of the north line of A Street; thence west along a line parallel to and distant 50 feet north of the north line of A Street to a point distant 100 feet east of the east line of Fifth Avenue; thence north along a line parallel to and distant 100 feet east of the east line of Fifth Avenue to the south line of Laurel Street; thence west along the south line of Laurel Street to a point distant 100 feet west of the west line of Fifth Avenue; thence south along a line parallel to and distant 100 feet west of the west line of Fifth Avenue to the south line of Ivy Street; thence west along the south line of Ivy Street to a point distant 100 feet west of the west line of Fourth Avenue; thence south along a line parallel to and distant 100 feet west of the west line of Fourth Avenue to a point distant 50 feet north of the north line of A Street; thence west along a line parallel to and distant 50 feet north of the north line of A Street to the east line of Second Avenue; thence south along the east line of Second Avenue to a point distant 50 feet south of the south line of A Street; thence east along a line parallel to and distant 50 feet south of the south line of A Street to a point distant 100 feet east of the east line of Second Avenue; thence south along a line parallel to and distant 100 feet east of the east line of Second Avenue to a point distant 50 feet north of the north line of B Street; thence west along a line parallel to and distant 50 feet north of the north line of B Street to a point distant 100 feet west of the west line of Second Avenue; thence north along a line parallel to and distant 100 feet west of the west line of Second Avenue to a point distant 50 feet south of the south line of A Street; thence east along a line parallel to and distant 50 feet south of the south line of A Street to the west line of Second Avenue; thence north along the west line of Second Avenue to a point distant 50 feet north of the north line of A Street; thence west along a ling parallel to and distant 50 feet north of the north line of A Street to a point distant 100 feet east of the east line of First Avenue; thence north along a line parallel to and distant 100 feet east of the east line of First Avenue to the south line of Beech Street; thence west along the south line of Beech Street to a point distant 100 feet west of the west line of Fifst Avenue; thence south along a line parallel to and distant 100 feet west of the west line of First Avenue to a point distant 50 feet north of the north line of A Street; thence west along a line parallel to and distant 50 feet north of the north line of A Street to the east line of Front Street; thence south along the east line of Front Street to a point distant 50 feet south of the south line of A Street; thence east along a line parallel to and distant 50 feet south of the south line of A Street to a point distant 100 feet east of the east line of Front Street; thence south along a line parallel to and distant 100 feet east of the east line of Front Street to a point distant 50 feet north of the north line of B Street; thence west along a line parallel to and distant 50 feet north of the north line of B Street to a point distant 100 feet east of the east line of State Street; thence north along a line parallel to and distant 100 feet east of the east line of State Street to a point distant 50 feet south of the south line of A Street; thence east along a line parallel to and distant 50 feet south of the south line of A Street to the west line of Front Street; thence north along the west line of Front Street to a point distant 50 feet north of the north line of A Street; thence west along a line parallel to and distant 50 feet north of the north line of A Street to a point distant 100 feet east of the east line of State Street; thence north along a line parallel to and distant 100 feet east of the east line of State Street to the south line of Date Street; thence northerly in a direct line to a point on the north line of Date Street distant 99.64 feet easterly from the easterly line of Date Street; thence northerly on a line parallel to and distant 97.80 feet easterly from the easterly line of State Street and its southerly production to the southerly line of Elm Street; thence westerly along the southerly line of Elm Street to a point distant 97.80 feet westerly from the westerly line of State Street; thence southerly along a line parallel to and distant 97.80 feet westerly from the westerly line of State Street to the north line of Date Street; thence southerly in a direct line to a point on the south line of Date Street distant 100 feet west of the west line of State Street; thence south along a line parallel to and distant 100 feet west of the west line of State Street to the south line of Beech Street; thence west along the south line of Beech Street to a point distant 100 feet east of the east line of India Street; thence north along a line parallel to and distant 100 feet east of the east line of India Street to the south line of Date Street thence northerly in a direct line to a point on the north line of Date Street distant 99.17 feet easterly from the easterly line of India Street; thence northerly along a line parallel to and distant 97.80 feet easterly from the easterly line of India Street and its southerly and northerly productions, to the southeasterly line of Fir Street; thence northwesterly in a direct line to a point on the northwesterly line of Fir Street distant 100 feet northeasterly from the northeasterly line of India Street; thence northwesterly along a line parallel to and distant 100 feet northeasterly from the northeasterly line of India Street to the southeasterly line of Ivy Street; thence southwesterly along the southeasterly line of Ivy Street to a point distant 100 feet southwesterly from the southwesterly line of India Street; thence southeasterly along a line parallel to and distant 100 feet southwesterly from the southwesterly line of India Street to the northwesterly line of Fir Street; thence southeasterly in a direct line to a point on the southeasterly line of Fir Street distant 99.48 feet southwesterly from the westerly line of India Street; thence southerly along a line parallel to and distant 97.80 feet westerly from the westerly line of India Street to the north line of Date Street; thence southerly in a direct line to a point on the south line of Date Street distant 100 feet west of the west line of India Street; thence south along a

line parallel to and distant 100 feet west of the west line of India Street to a point distant 50 feet north of the north line of C Street; thence west along a line parallel to and distant 50 feet north of the north line of C Street and its westerly prolongation, to the west line of Kettner Boulevard; thence south along the westerly line of Kettner Boulevard a distance of 180 feet to a point; thence east along a line parallel to and distant 50 feet south of the south line of C Street and its westerly prolongation, to a point distant 100 feet west of the west line of India Street; thence south along a line parallel to and distant 100 feet west of the west line of India Street to a point distant 50 feet north of the north line of Broadway; thence west along a line parallel to and distant 50 feet north of the north line of Broadway to a point distant 510 feet west of the east line of Kettner Boulevard; thence south along a line parallel to and distant 510 feet west of the east line of Kettner Boulevard to a point distant 50 feet south of the south line of Broadway; thence east along a line parallel to and distant 50 feet south of the south line of Broadway to the west line of Front Street; thence easterly in a direct line to a point on the east line of Front Street distant 35 feet south of the south line of Broadway; thence east along a line parallel to and distant 35 feet south of the south line of Broadway to a point distant 100 feet west of the west line of Third Avenue; thence south along a line parallel to and distant 100 feet west of the west line of Third Avenue to a point distant 50 feet north of the north line of E Street; thence west along a line parallel to and distant 50 feet north of the north line of E Street to the east line of India Street; thence south along the east line of India Street to a point distant 50 feet south of the south line of E Street; thence east along a line parallel to and distant 50 feet south of the south line of E Street to a point distant 100 feet west of the west line of Third Avenue; thence south along a line parallel to and distant 100 feet west of the west line of Third Avenue to a point distant 50 feet north of the north line of F Street; thence west along a line parallel to and distant 50 feet north of the north line of E Street to the east line of Columbia Street; thence south along the east line of Columbia Street to a point distant 50 feet south of the south line of F Street; thence east along a line parallel to and distant 50 feet south of the south line of F Street to the east line of State Street; thence north along the east line of State Street to the south line of F Street; thence east along the south line of F Street to the west line of Union Street; thence south along the west line of Union Street a distance of 50 feet to a point; thence west along a line parallel to and distant 50 feet south of the south line of F Street to a point distant 100 feet west of the west line of 3rd Avenue; thence south along a line parallel to and distant 100 feet west of the west line of Third Avenue to a point distant 50 feet north of the north line of Market Street; thence west along a line parallel to and distant 50 feet north of the north line of Market Street to the east line of State Street; thence south along the east line of State Street and its southerly production, to a point distant 50 feet south of the south line of Market Street; thence east along a line parallel to and distant 50 feet south of the south line of Market Street to a point distant 100 feet west of the west line of Fifth Avenue; thence south along a line parallel to and distant 100 feet west of the west line of Fifth Avenue to the north line of K Street; thence east along the north line of K Street to a point distant 100 feet east of the east line of Fifth Avenue; thence north along a line parallel to and distant 100 feet east of the east line of Fifth Avenue to the north line of Island Avenue; thence east along the north line of Island Avenue to a point distant 100 feet east of the east line of Sixth Avenue; thence north along a line parallel to and distant 100 feet east of the east line of Sixth Avenue to a point distant 50 feet south of the south line of Market Street; thence east along a line parallel to and distant 50 feet south of the south line of Market Street to the west line of Seventh Avenue; thence north along the west line of Seventh Avenue to a point distant 50 feet north of the north line of Market Street; thence west along a line parallel to and distant 50 feet north of the north line of Market Street a distance of 100 feet to a point; thence north along a line parallel to and distant 100 feet west of the west line of Seventh Avenue to a point distant 50 feet south of the south line of F Street; thende east along a line parallel to and distant 50 feet south of the south line of F Street to a point distant 100 feet east of the east line of Seventh Avenue; thence south along a line parallel to and distant 100 feet east of the east line of Seventh Avenue to a point distant 50 feet north of the north line of Market Street; thence west along a line parallel to and distant 50 feet north of the north line of Market Street to the east line of Seventh Avenue; thence south along the east line of Seventh Avenue to a point distant 50 feet south of the south line of Market Street; thence east along a line parallel to and distant 50 feet south of the south line of Market Street to a point distant 100 feet west of the west line of Twelfth Avenue; thence south along a line parallel to and distant 100 feet west of the west line of Twelfth Avenue to the north line of Imperial Avenue; thence southeasterly in a direct line to the northwest corner of Lot L, Block 154, Horton's Addition; thence south along the west line of Lots L and K, Block 154, Horton's Addition to the southwest corner of said Lot K; thence east along the south line of said Lot K to the southeast corner thereof; thence southeasterly in a direct line to the southwest corner of Lot E, Block 153, Horton's Addition; thence east along the south line of said Lot E, to the southeast corner thereof; thence south along the west line of Lot G, Block 153, Horton's Addition to the southwest corner thereof; thence southeasterly in a direct line to the point of intersection of the original center line of Fourteenth Street with the south line of Commercial Avenue; thence south along said center line of Fourteenth Street a distance of 100 feet to a point; thence east in a direct line to the northwest corner of Lot J, Block 168, Horton's Addition; thence south along the west line of said Lot J to the southwest corner thereof; thence southeasterly in a direct line to the point of intersection of the west line of Pueblo Lot 1157 with a line parallel to and distant 150 feet southwesterly from the southwesterly line of National Avenue; thence southeasterly along said parallel line to the northwesterly line of Sixteenth Street; thence northeasterly along the northwesterly line of Sixteenth Street to a point distant 140 feet northeasterly from the northeasterly line of National Avenue; thence northwesterly along a line parallel to and distant 140 feet northeasterly from the northeasterly line of National Avenue to the south line of Sherman's Addition; thence west along the southline of Sherman's Addition to the original center line of Fifteenth Street; thence north along the said center line of Fifteenth Street a distance of 33.30 feet to a point; thence west in a direct line to the southeast corner of Lot 2, Block 72, Sherman's Addition; thence north along the east lines of Lots 2 and 1, Block 72, Sherman's Addition to the northeast corner of said Lot 1; thence northwesterly in a direct line to the southeast corner of Lot F, Block 169, Horton's Addition; thence north along the east line of said Lot F to the northeast corner thereof; thence west along the north line of said Lot F to the northwest corner thereof; thence north westerly in a direct line to the northeast corner of Lot J, Block 153, Horton's Addition; thence west along the north line of said Lot J to the northwest corner thereof; thence north in a direct line to the northeast corner of Lot A, Block 153, Horton's Addition; thence northwesterly in a direct line to the northeast corner of Lot G, Block 151, Horton's Addition; thence west along the north line of said Lot G, to the northwest corner thereof; thence north along a line parallel to and distant 100 feet east of the east line of Twelfth Avenue to a point distant 50 feet south of the south line of Market Street; thence east along a line parallel to and distant 50 feet south of the south line of Market Street to the west line of Sherman's Addition; thence south along the west line of Sherman's Addition to the southwest corner of Lot 1, Block 18, Sherman's Addition; thence east along the south line of Lots 1. 2, 3 and 4, Block 18, Sherman's Addition to the southeast corner of said Lot 4; thence north easterly in a direct line to the southwest corner of Lot 1, Block 17, Sherman's Addition;

thence east along the south line of said Lot l to the southeast corner thereof; thence south along a line parallel to and distant 100 feet west of the west line of Sixteenth Street to the south line of Sherman's Addition; thence east along the south line of Sherman's Addition to the northwesterly corner of Lot 25, Block 137, Mannasse and Schiller's Subdivision of Pueblo Lot 1157; thence southwesterly along the northwesterly line of said Lot 25 to the most westerly corner thereof; thence southeasterly along the southwesterly line of said Lot 25 to the most southerly corner thereof; thence northeasterly in a direct line to the point of intersection of the southerly line of Sherman's Addition with the southeaster# ly line of Sixteenth Street; thence northerly in a direct line to the point of intersection of the east line of Sixteenth Street with the south line of Commercial Avenue; thence north easterly in a direct line to the southeast corner of Lot 6, Block 57, Sherman's Addition; thence north along a line parallel to and distant 100 feet east of the east line of Sixteen th Street to the south line of C Street; thence west along the south line of C Street to a point distant 100 feet west of the west line of Sixteenth Street; thence south along a line parallel to and distant 100 feet west of the west line of Sixteenth Street to a point distant 33.33 feet north of the north line of Broadway; thence west along a line parallel to and distant 33.33 feet north of the north line of Broadway to the east line of Fifteenth Street; thence south along the east line of Fifteenth Street to a point distant 50 feet south of the south line of Broadway; thence east along a line parallel to and distant 50 feet south of the south line of Broadway to a point distant 100 feet west of the west line of Sixteenth Street; thence south along a line parallel to and distant 100 feet west of the west line of Sixteenth Street to a point distant 50 feet north of the north line of E Street; thence west along a line parallel to and distant 50 feet north of the north line of E Street to the west line of Fifteenth Street; thence north along the west line of Fifteenth Street to a point distant 100.30 feet north of the north line of Broadway; thence west along a line parallel to and distant 100.30 feet north of the north line of Broadway a distance of 125 feet to a point; thence north along a line parallel to and distant 125 feet west of the west line of Fifteenth Street a distance of 40.20 feet to a point; thence west along a line parallel to and distant 140.50 feet north of the north line of Broadway to the east line of Horton's Addition; thence south along the east line of Horton's Addition addistance of 40.50 feet to a point; thence west along a line parallel to and distant 100 feet north of the north line of Broadway to the east line of Fourteenth Street; thence westerly in a direct line to a point on the west line of Fourteenth Street distant 90 feet north of the north line of Broadway; thence west along a line parallel to and distant 90 feet north of the north line of Broadway to the east line of Thirteenth Street; thence south along the east line of Thirteenthth Street to a point distant 50 feet south of the south line of Broadway; thence east along a line parallel to and distant 50 feet south of the south line of Broadway to the east line of Horton's Addition; thence south along the east line of Horton's Addition addistance of 200 feet to a point; thence west along a line parallel to and distant 50 feet north of the north line of E Street to the east line of Thirteenth Street; thence south along the east line of Thirteenth Street to a point distant 50 feet south of the south line of E Street; thence east along a line parallel to and distant 50 feet south of the south line of E Street to the west line of Fourteenth Street; thence easterly in a direct line to a point on the east line of Fourteenth Street distant 46.67 feet south of the south line of E Street; thence east along a line parallel to and distant 46.67 feet south of the south line of E Street a distance of 104.25 feet to a point; thence south along a line parallel to and distant 104.25 feet east of the east line of Fourteenth Street to a point distant 140 feet north of the north line of E Street; thence west along a line parallel to and distant 140 feet north of the north line of F Street to the east line of Fourteenth Street; thence southwest erly in a direct line to a point on the west line of Fourteenth Street distant 50 feet nort of the north line of F Street; thence west along a line parallel to and distant 50 feet north of the north line of F Street to the east line of Thirteenth Street; thence south along the east line of Thirteenth Street to a point distant 50 feet south of the south line of F Street; thence east along a line parallel to and distant 50 feet south of the south line of F Street to the west line of Sherman's Addition; thence south along the west line of Sherman's Addition a distance of 90 feet to a point; thence east along a line parallel to and distant 140 feet south of the south line of F Street to the west line of Fifteenth Street; thence northeasterly in a direct line to the southwest corner of Lot 12, Block 14, Sherman's Addition; thence east along the south line of said Lot 12 to the southeast corner thereof; thence south along a line parallel to and distant 100 feet west of the west line of Sixteenth Street to a point distant 50 feet north of the north line of Market Street; thence west along a line parallel to and distant 50 feet north of the north line of Market Street to the west line of Sherman's Addition; thence north along the west line of Sherman'a Addition to a point distant 50 feet north of the north line of Market Street in Horton's Addition; thence west along a line parallel to and distant 50 feet north of the north line of Market Street to a point distant 100 feet east of the east line of Twelfth Avenue; thence north along a line parallel to and distant 100 feet east of the east line of Twelfth Avenue to a point distant 50 feet south of the south line of F Street; thence east along a line parallel to and distant 50 feet south of the south line of F Street to the west line of Thirteenth Street; thence north along the west line of Thirteenth Street to a point distant 50 feet north of the north line of F Street; thence west along a line parallel to and distant 50 feet north of the north line of F Street a distance of 100 feet to a point; thence north along a line parallel to and distant 100 feet east of the east line of Twelfth Avenue a distance of 200 feet to a point; thence east along a line parallel to and distant 50 feet south of the south line of E Street to the west line of Thirteenth Street; thence north along the west line of Thirteenth Street to a point distant 50 feet north of the north line of E Street; thence west along a line parallel to and distant 50 feet north of the north line of E Street a distance of 100 feet to a point; thence north along a line parallel to and distant 100 feet east of the east line of Twelfth Avenue a distance of 200 feet to a point; thence east along a line parallel to and distant 50 feet south of the south line of Broadway to the west line of Thirteenth Street; thence north along the west line of Thirteenth Street to a point distant 50 feet north of the north line of Broadway; thence west along a line parallel to and distant 50 feet north of the north line of Broadway a distance of 100 feet to a point; thence north along a line parallel to and distant 100 feet east of the east line of Twelfth Avenue to the south line of Russ Boulevard; thence west along the south line of Russ Boulevard to a point distant 100 feet west of the west line of Twelfth Avenue; thence south along a line parallel to and distant 100 feet west of the west line of Twelfth Avenue to a point distant 50 feet north of the north line of B Street; thence west along a line parallel to and distant 50 feet north of the north line of B Street to a point distant 100 feet east of the east line of Eighth Avenue; thence north along a line parallel to and distant 100 feet east of the east line of Eighth Avenue to the south line of Beech Street, which is the point of beginning; excepting therefrom all public streets, roads, alleys, avenues and highways.

Said Council does hereby order that the entire amount of the costs and expenses of said improvement shall be assessed upon the district above described.

That the proposed improvement is hereby referred to the City Engineer of said City, and said City Engineer is hereby directed to make and file, with the Clerk of said Council, a report, in writing, presenting the following:

1. Plans and specifications for the work required in order to make said improve-

ments;

2. An estimate of the cost of said improvement and of the incidental expenses in connection therewith;

3. A diagram showing the district referred to, and also the boundaries and dimensions of the repsective subdivisions of the land within said district, each of which subdi-

visions shall be given a separate number in red ink upon said diagram.

4. A proposed assessment of the total amount of the costs and expenses of the proposed improvement upon the several subdivisons of land in said district in proportion to the estimated benefits to be received by such subdivisions, respectively, from said improvement Said assessment shall refer to such subdivisions upon said diagram by the respective red ink numbers thereof, and shall shown the names of the owners, if known, otherwise designating them as unknown. No mistake in the name of the owner of any parcel of land shall affect the validity of the assessment thereon.

5. BE IT FURTHER RESOLVED, that this Council by virtue of authority vested in it by provisions of "Lighting District Ordinance of 1938" does hereby determine to exercise the right, to the exclusion of all other bidders, to acquire in the name of the City of San Diego, California, at the sale for any delinquency arising from the non-payment of any assessment which shall be made and levied in these proceedings, any lien which shall accrue, or any property which is required to be sold, under the provisions of said ordinance appertaining to said proceedings, for the non-payment of any such assessment or any delinquency in-

curred by the non-payment thereof.

6. That the Auditor and Comptroller of the City of San Diego, California, be, and he is hereby designated for the purpose and is hereby directed to attend at any sale of property to be made for any delinquency of any assessment to be made and levied in this proceeding and at such sale he is hereby empowered to bid in and acquire, in the name of the City of San Diego, California, to the exclusion of other bidders, all liens and delinquent property at such delinquent sales.

This proceeding shall be designated as San Diego Lighting District Number One. Passed and adopted by the said Council of the said City of San Diego, California,

this 2nd day of April, 1940, by the following vote, to-wit:

YEAS-Councilmen: Simpson, Weggenman, Housh, Fish, Knox and Flowers NAYS-Councilmen: None

ABSENT-Mayor Benbough

ATTEST: HERBERT E. FISH

Vice Mayor of the City of San Diego, California
FRED W. SICK

City Clerk of the City of San Diego, California
By AUGUST M. WADSTROM

(SEAL)

I HEREBY CERTIFY that the above and foregoing resolution was passed by the Council of the said City of San Diego, at the time and by the vote, above stated.

FRED W. SICK

(SEAL)

City Clerk of the City of San Diego, California By AUGUST M. WADSTROM

Deputy.

RESOLUTION NO. 71120

WHEREAS, the City Manager, in a communication dated March 6, 1940, filed with the City Clerk as Document No. 318800, has recommended an easement for a County road between the Upper Otay Dam and the Savage Dam, in accordance with the letter from the City Engineer dated February 10, 1940, covering a description of said proposed easement, together with drawings numbered 5682-L, 5683-L and 5684-L attached thereto, all of which is attached to the letter of the City Manager, as aforesaid; and

WHEREAS, the City Council, by Resolution No. 70958, adopted March 12, 1940, approved

the granting of said easement for County road; and

WHEREAS, the City Hydraulic Engineer, in a communication dated March 22, 1940, addressed to the City Attorney's office, states that the granting of said easement will be of great benefit to the City of San Diego in its operation of Savage Dam, Otay Filter Plant and Otay Recreational Area, and which communication is attached to Document No. 318800, filed with the City Clerk, as aforesaid; NOW, THEREFORE,

BE IT RESÓLVED by the Council of the City of San Diego, as follows:

That the Mayor of the City of San Diego and the City Clerk of said City be, and they are hereby authorized and directed to execute and acknowledge for and on behalf of, and as the act and deed of the City of San Diego, a municipal corporation, in the County of San Diego, State of California, a deed conveying an easement for a right of way for a public highway through, over and across that portion of Rancho Janal, in the County of San Diego, State of California, according to the Map thereof No. 989 on file in the office of the County Recorder of said County of San Diego, said right of way to be 100.00 feet in width, 50.00

feet on each side of the following described center line: Beginning at Station 613 plus 06.31 as shown on the maps of San Diego County Road Survey No. 558 on file in the Office of the County Surveyor of said County of San Diego; thence North 78° 13' West along the center line of said Road Survey a distance of 584.69 feet to the TRUE POINT OF BEGINNING, said true point of beginning being the point of a tangent curve concaved southwesterly having a radius of 1000.00 feet; thence southeasterly along the arc of said curve a distance of 550.94 feet to a point of tangency; thence South 46° 39' East a distance of 686.02 feet to the point of a tangent curve concaved westerly having a radius of 400.00 feet; thence southeasterly, southerly and southwesterly along the arc of the last described curve a distance of 522.66 feet to a point of tangency; thence South 28° 13' West a distance of 345.06 feet to the point of a tangent curve concaved northeasterly having a radius of 250.00 feet; thence southwesterly, southerly and southeasterly along the arc of the last described curve a distance of 438.95 feet to a point of tangency; thence South 72° 23' East a distance of 106.98 feet to the point of a tangent curve concaved southwesterly having a radius of 300.00 feet; thence southeasterly and southerly along the arc of the last described curve a distance of 361.45 feet to a point of tangency; thence South 3° 21' East a distance of 822.97 feet to the point of a tangent curve concaved northwesterly having a radius of 300.00 feet; thence southwesterly along the arc of the last described curve a distance of 397.94 feet to a point of tangency; thence South 72° 39' West a distance of 391.80 feet to the point of a tangent curve concaved easterly having a radius of 210.00 feet; thence southwesterly, southerly and southeasterly along the arc of the last described curve a distance of 524.24 feet to a point of tangency; thence South 70° 23' East a distance of 422.24 feet to the point of a tangent curve concaved southwesterly having a radius of 400.00 feet; thence southeasterly and southerly along the arc of the last described curve a distance of 420.51 feet to a point of tangency; thence South 10° 09' East a distance of 371.01 feet to the point of a tangent curve concaved northwesterly having a radius of 450.00 feet; thence southerly and southwesterly along the arc of the last described curve a distance of 538.00 feet to a point of tangency; thence South 58° 21' West a distance of 117.99 feet to the point of a tangent curve concaved easterly having a

radius of 250.00 feet; thence southwesterly, southerly and southeasterly along the arc of the last described curve a distance of 473.13 feet to a point of tangency; thence South 50° 05' East a distance of 471.26 feet to the point of a tangent curve concaved westerly having a radius of 400.00 feet; thence southeasterly, southerly and southwesterly along the arc of the last described curve a distance of 672.53 feet to a point of tangency; thence South 46° 15' West a distance of 200.01 feet to the point of a tangent curve concaved northwesterly having a radius of 500.00 feet; thence southwesterly and westerly along the arc of the last described curve a distance of 499.16 feet to a point of tangency; thence North 76° 33' West a distance of 117.67 feet to the point of a tangent curve concaved southeasterly having a radius of 200.00 feet; thence southwesterly southerly and southeasterly along the arc of the last described curve a distance of 494.86 feet to a point of tangency; thence South 38° 19' East a distance of 45.38 feet to the point of a tangent curve concaved westerly having a radius of 350.00 feet; thence southeasterly, southerly and southwesterly along the arc of the last described curve a distance of 408.87 feet to a point of tangency; thence South 28° 37' West a distance of 620.13 feet to the point of a tangent curve concaved easterly having a radius of 500.00 feet; thence southwesterly, southerly and southeasterly along the arc of the last described curve a distance of 544,54 feet to a point of tangency; thence South 33° 47° East a distance of 488.16 feet to the point of a tangent curve concaved southwesterly having a radius of 1000.00 feet; thence southeasterly along the arc of the last described curve a distance of 499.74 feet to a point of tangency; thence South 5° 09' East a distance of 2180.13 feet to a point on the south line of said Rancho Janal distant thereon 282.30 feet South 89° 22' 30" East from Corner No. 2 thereof as shown on said Map No. 989.

Approved as to form by: JAMES J. BRECKENRIDGE

Passed and adopted by the said Council of the said City of San Diego, California, this 2nd day of April, 1940, by the following vote, to-wit: YEAS-Councilmen: Simpson, Weggenman, Housh, Fish, Knox and Flowers NAYS-Councilmen: None

ABSENT-Mayor Benbough

ATTEST: HERBERT E. FISH

Vice Mayor of the City of San Diego, California
FRED W. SICK

City Clerk of the City of San Diego, California
By AUGUST M. WADSTROM

(SEAL)

Deputy.

I HEREBY CERTIFY that the above and foregoing resolution was passed by the Council of the said City of San Diego, at the time and by the vote, above stated.

FRED W. SICK

(SEAL)

City Clerk of the City of San Diego, California By AUGUST M. WADSTROM

Deputy.

RESOLUTION NO. 71121

WHEREAS, the Otay Agricultural Corporation, a corporation, successor to the Aleutian Development Company, is desirous of leasing certain City-owned lands hereinafter described, for agricultural and stock grazing purposes; and

WHEREAS, the City Manager recommends the granting of said lease for purposes as

aforesaid; and
WHEREAS, the lands proposed to be leased are described as follows:
All that portion of Rancho Janal, in the County of San Diego, State of

California, described as follows:

Commencing at corner number 3 of the original survey of said Rancho, as shown on the United States Patent therefor, recorded in Patent Book 1, at page 89, recorded July 20, 1872; thence westerly on the south line of said Rancho between corner number 3 and corner number 2, a distance of 3978.95 feet to an intersection with the outer boundary of a strip of land 100 feet wide adjoining and being above the 150 foot contour line of the reservoir as shown and delineated upon Map of Rancho Janal made by Lew B. Harris, being No. 989 filed in the office of the Recorder of said San Diego County May 21, 1906, showing that portion of said Rancho occupied by the Lower Otay Reservoir up to the 150 foot contour line, and also showing a strip of land 100 feet wide adjoining and being above said 150 foot contour line; thence following the meanders of said outer boundary of said 100 foot strip in a general northerly, westerly and easterly direction to its intersection with the easterly line of the Rancho Janal between corner number 3 and corner number 4, said point being 5320.45 feet northerly from corner number 3; thence south on the easterly line of Rancho Janal between Corners number 4 and 3 a distance of 5320.45 feet to corner number 3, true point of beginning, containing 362.0 acres;

WHEREAS, said lands are not at present being put to any productive use by the City and the leasing of same will not interfere in any manner with the use by the City of its impounding system in the vicinity thereof; and

WHEREAS, the Auditor and Comptroller of the said City has appraised the value of the lands to be leased at the sum of Two Thousand Seven Hundred Forty-five Dollars (\$2,745.00); NOW, THEREFORE,

BE IT RESOLVED by the Council of the City of San Diego, as follows:

That the City Manager of said City be, and he is hereby authorized and empowered to execute a lease with the Otay Agricultural Corporation, a corporation, successor to the Aleutian Development Company, for said above described lands for a period of five (5) years commencing on the 1st day of April, 1940, at a rental of Fifty Dollars (\$50.00) per year, payable yearly in advance, the form of which said lease is attached hereto, marked Exhibit "A", and made a part of this resolution.

Approved as to form by: JAMES J. BRECKENRIDGE

Passed and adopted by the said Council of the said City of San Diego, California, this 2nd day of April, 1940, by the following vote, to-wit:

YEAS-Councilmen: Simpson, Weggenman, Housh, Fish, Knox and Flowers

NAYS-Councilmen: None ABSENT-Mayor Benbough

ATTEST: HERBERT E. FISH

Vice Mayor of the City of San Diego, California
FRED W. SICK

City Clerk of the City of San Diego, California
By AUGUST M. WADSTROM

Deputy.

(SEAL)

I HEREBY CERTIFY that the above and foregoing resolution was passed by the Council of the said City of San Diego, at the time and by the vote, above stated.

(SEAL)

FRED W. SICK City Clerk of the City of San Diego, California By AUGUST M. WADSTROM

Deputy.

EXHIBIT "A" LEASE

1940, by and be-THIS AGREEMENT, made and entered into this_ day of tween THE CITY OF SAN DIEGO, a municipal corporation of the County of San Diego, State of California, hereinafter designated as the City, and the OTAY AGRICULTURAL CORPORATION, a corporation, successor to the Aleutian Development Company, hereinafter designated as the Lessee, WITNESSETH:

That for and in consideration of the payment of the rents to be paid by the Lessed, as hereinafter set forth, and in consideration of the covenants of the Lessee hereinafter set out and their faithful performance by such Lessee, and upon and subject to the terms, conditions and reservations herein set forth, the City does by these presents lease, demise and let unto the said Lessee the following described property, situate in the County of San Diego, State of California, to-wit:

All that portion of Rancho Janal, in the County of San Diego, State of

California, described as follows:

Commencing at corner number 3 of the original survey of said Rancho, as shown on the United States Patent therefor, recorded in Patent Book 1, at page 89, recorded July 20, 1872; thence westerly on the south line of said Rancho between corner number 3 and corner number 2, a distance of 3978.95 feet to an intersection with the outer boundary of a strip of land 100 feet wide adjoining and being above the 150 foot contour line of the reservoir as shown and delineated upon Map of Rancho Janal made by Lew B. Harris, being No. 989 filed in the office of the Recorder of said San Diego County May 21, 1906, showing that portion of said Rancho occupied by the Lower Otay Reservoir up to the 150 foot contour line, and also showing a strip of land 100 feet wide adjoining and being above said 150 foot contour line; thence following the meanders of said outer boundary of said 100 foot strip in a general northerly, westerly and easterly direction to its intersection with the easterly line of the Rancho Janal between corner number 3 and corner number 4, said point being 5320.45 feet northerly from corner number 3; thence south on the easterly line of Rancho Janal between corners number 4 and 3 a distance of 5320,45 feet to corner number 3, being the true point of beginning, containing 362.0 acres.

For a term of five (5) years, beginning on the 1st day of , 1945, at the following rental: Fifty Dollars (\$50.00) per ing on the day of year, payable yearly in advance at the office of the Lessor during said term.

follows:

First. That the above described premises are leased to said Lessee for agricultural and/or stock grazing purposes only, and for no other purpose or purposes, except that Lessee has the right during the life of this lease to apply the State of California Game Management Area regulations to these premises.

In consideration of the covenants herein contained the parties hereto agree as

Second. That this lease shall not be assigned or transferred, nor shall the said Lessee have the right to sublet the leased premises, or any part thereof, without the con-

sent in writing of the Council of said City.

Third. That the City reserves all gas, oil and mineral rights in and on said premises herein leased, with the right to go upon said property and prospect or drill for oil, gas and minerals.

Fourth. That the Lessee shall keep and maintain said premises in as good repair and condition as it may receive them at its own expense (ordinary wear and tear and the acts of Good excepted) and the said City shall not be called upon to make any expenditures or re-

pairs on said premises.

Fifth. The City reserves and shall always have the right to enter said premises for the purpose of viewing and ascertaining the condition of same, and/or for the purpose of drilling, operating and maintaining wells and pipelines on said premises, and for the purpose pose of making repairs to or developing the water system of said City; but the City shall not be required to furnish any water on said premises.

Sixth. That the said Lessee, paying the said rent and performing the covenants and agreements aforesaid, shall and may at all times during the said term, peaceably and quietly have, hold and enjoy the said premises for the term aforesaid.

Seventh. Said Lessee agrees that on the last day of said term, or other sooner termination of this lease, the said Lessee shall and will peaceably and quietly leave, surrender and yield up unto said City the said premises, in as good state and condition as the same are now in or may be put into, reasonable use and wear thereof and damage by the elements excepted.

Eighth. It is further agreed by the parties hereto that whenever the City Council of said City in good faith determines that the lands leased herein are necessary to be occupied and used by the City for the preservation of its water rights or for the purpose of pro viding increased water storage capacity in connection with the City's Lower Otay Reservoir, as recommended by the Hydraulic Engineer of said City, then and in that event this lease may be terminated by the City upon giving to the Lessee sixty (60) days notice, in writing, of such termination; and the City of San Diego shall not be liable in any manner whatsoever by reason thereof.

Ninth. It is further agreed by and between the parties hereto that in case of the violation by the Lessee of any of the terms and conditions of this lease, the City may either terminate this lease upon notice and take possession of the premises, or may enter and

possess the same as the agent of the Lessee and for its account.

Tenth. It is further agreed that Lessee will reconstruct certain portions of the existing fence on the Rancho Janal in the vicinity of the shore line of the Lower Otay Reservoir, at points where the present trail survey passes through the fence, in such manner that the City may economically construct a trail near the shore line, and that Lessee will at all times maintain said fence in such manner as to keep stock from approaching the shore of Lower Otay Reservoir; and also maintain the City's portion of the south and east division fences.

Eleventh. It is further agreed that Lessee will permit City employees and the general public to use the existing road through said leased property, and that it will place no gates or obstructions across said road. Lessee, however, may install adequate cattle guards thereon, and permission is hereby granted for the same.

Twelfth. It is agreed between the parties hereto that the City shall not be liable

for any damage resulting from injury to livestock grazing on said leased lands.

Thirteenth. It is further agreed that Lessee, during the term hereof, may drive cattle or other livestock from the Otay Rancho over and across those portions of land owned by the City lying in Section 13, Township 18 South, Range 1 West, and Section 18, Township 18 South, Range 1 East, to the premises leased herein; provided, however, Lessee will first

construct a trail in a location satisfactory to the City Hydraulic Engineer.

Fourteenth. It is understood and agreed that a waiver by the City of any default hereunder shall not be considered, nor held to be, a waiver of any subsequent or other default, and also that consent to the subletting of said premises or any part thereof, or to the assignment of this lease, shall not be construed or considered as a consent to any other or subsequent subletting or assignment.

Fifteenth. It is understood and agreed that if the Lessee shall make default in the performance of any of the terms, conditions or covenants of this lease by the Lessee to be kept, observed or performed, Lessee will in such case pay to the City the expenses and costs incurred by the City in any action which may be commenced by the City based on, or arising out of, any such default, including a reasonable attorney's fee.

Sixteenth. It is further understood and agreed between the parties hereto that upon the expiration of the term hereof, if said Lessee is not in default in any of the terms and covenants herein, then, at the option of said Lessee and with the consent of the City Council of said City, expressed by resolution, this lease may be renewed for another term of five (5) years, upon the same terms and conditions as herein expressed.

Seventeenth. It is mutually agreed by and between the parties hereto that this lease is subject to the provisions of the Charter of said City, the Constitution and general laws of the State of California; and that should it be determined that this lease is unauth orized thereby, then in that event this lease shall ipso facto terminate and the City shall not be liable in any manner whatsoever by reason thereof.

IN WITNESS WHEREOF, this agreement is executed by The City of San Diego, acting by and through the City Manager of said City, under and pursuant to Resolution No. 71121 of the Council, authorizing such execution, and said Lessee has caused this instrument to be executed by its proper officers thereunto duly authorized and its corporate name and seal to be hereunto affixed the day and year in this agreement first above written.

THE CITY OF SAN DIEGO, Lessor

By _____ City Manager

OTAY AGRICULTURAL CORPORATION, Lessee

ATTEST:

I HEREBY APPROVE the form of the foregoing Lease this ____ day of _____, 1940.

RESOLUTION NO. 71122

BE IT RESOLVED by the Council of the City of San Diego, as follows:
That the City Manager be, and he is hereby authorized and directed, for and on behalf of the City of San Diego, to make application to the Board of Supervisors of the County of San Diego, State of California, for the granting by said Board of Supervisors of an option to purchase the northwest quarter of Lot 39 of Horton's Purchase, according to Map No. 283 of a portion of the Ex-Mission Lands of San Diego, commonly known as Horton's Purchase, filed March 9, 1878, in the office of the County Recorder of San Diego County, California, under and pursuant to the terms and conditions of Section 3897d of the Political Code of the State of California; the purchase price of said lands not to exceed the sum of two hundred fifty dollars (\$250.00).

Approved as to form by: H.B.DANIEL

BE IT RESOLVED by the Council of the City of San Diego, as follows:

That the deed of Adelaide N. Peterman, executed in favor of the City of San Diego bearing date March 21, 1940, conveying to said City an easement and right of way for street purposes through, along and across portions of the public streets and alleys in Buena Vista Tract, according to the Map thereof No. 515, filed in the office of the County Recorder of San Diego County, California, vacated by order of the Board of Supervisors of said County of San Diego, March 23, 1914, be, and the same is hereby accepted on the conditions therein expressed; and the lands therein conveyed are hereby set aside and dedicated to the public use as and for public streets; and the land therein designated as "Parcel 1" is hereby named BROADWAY:

And the City Clerk of said City is hereby authorized and directed to file the said deed of record in the office of the County Recorder of San Diego County, California, together with a certified copy of this resolution.

 $$\rm R$ E S O L U T I O N NO. 7112^{ } BE IT RESOLVED by the Council of the City of San Diego, as follows:

That the quitclaim deed of Duncan D. McArthur and Minnie Louise McArthur, executed in favor of the City of San Diego, bearing date March 22, 1940, quitclaiming unto the City of San Diego an easement and right of way for street purposes through, along and across the north half of the Alley in Block 2 lying south of Lots 7 to 12 inclusive, and the south half of Broadway (formerly known as "D" Street) lying north of and adjoining said Lots 7 to 12 inclusive on the north, all being in said Block 2, in Buena Vista Tract, being a subdivision of the southwest quarter of Lot 25 of Horton's Purchase in Ex-Mission Rancho, according to Map thereof No. 515, filed in the office of the County Recorder of San Diego County, California, March 22, 1888, be, and the same is hereby accepted on the conditions therein expressed:

And the City Clerk of said City is hereby authorized and directed to file the said quitclaim deed of record in the office of the County Recorder of San Diego County, California, together with a certified copy of this resolution.

RESOLVED by the Council of the City of San Diego, as follows:
That the deed of Eugene J. Baehr, Jr., and Leona Baehr, executed in favor of the City of San Diego, bearing date March 16, 1940, conveying to said City an easement and right of way for sewer purposes through, along and across the east 4 feet of the south 40 feet of Lot 21, in Block 33 of H.M.Higgins Addition, according to Map thereof No. 309, filed in the office of the County Recorder of San Diego County, California, November 29, 1872, be, and the same is hereby accepted on the conditions therein expressed;

And the City Clerk of said City is hereby authorized and directed to file the said deed of record in the office of the County Recorder of San Diego County, California, together with a certified copy of this resolution.

RESOLUTION NO. 71126

BE IT RESOLVED by the Council of the City of San Diego, as follows:

That the subordination agreement signed by the Bank of America National Trust and Savings Association and the Corporation of America, bearing date March 26, 1940, wherein said parties subordinate all their right, title and interest under a certain deed of trust

recorded in Book 920, page 84 of Deeds, in the office of the County Recorder of San Diego County, California, to the right of way and easement for sewer purposes heretofore conveyed by Eugene J. Baehr, Jr., and Leona Baehr, to the City of San Diego, through, along and across a portion of Lot 21, Block 33 of H.M. Higgins Addition, according to Map thereof No. 309 filed in the office of said County Recorder, be, and the same is hereby accepted on the conditions therein expressed;

And the City Clerk of said City is hereby authorized and directed to file the said subordination agreement of record in the office of the County Recorder of San Diego County,

California, together with a certified copy of this resolution.

RESOLUTION NO. 71127

BE IT RESOLVED by the Council of the City of San Diego, as follows: That the deed of Edwin A. Benjamin, executed in favor of the City of San Diego, bearing date March 6, 1940, conveying to said City an easement and right of way for sewer purposes through, along and across a portion of Lot 31, in Block 7 of McLaren's H Street Addition, according to the Map thereof No. 291, filed for record in the office of the County Recorder of San Diego County, California, be, and the same is hereby accepted on the conditions therein expressed;

And the City Clerk of said City is hereby authorized and directed to file the said deed of record in the office of the County Recorder of San Diego County, California, togeth

er with a certified copy of this resolution.

RESOLUTION NO. 71128

BE IT RESOLVED by the Council of the City of San Diego, as follows: That the deed of Robert H. Lawson and Alta O. Lawson, executed in favor of the City of San Diego, bearing date March 7, 1940, conveying to said City an easement and right of way for sewer purposes through, along and across portions of Lots 8 and 9, in Block 3 of McLaren's H Street Addition, according to Map thereof No. 291, filed in the office of the County Recorder of San Diego County, California, be, and the same is hereby accepted on the conditions therein expressed;

And the City Clerk of said City is hereby authorized and directed to file the said deed of record in the office of the County Recorder of San Diego County, California,

together with a certified copy of this resolution.

RESOLUTION NO. 71129

BE IT RESOLVED by the Council of the City of San Diego, as follows: That the deed of Frances L. Cooper, Alice V. Basake, Linnie Cooper and Nelson B. Cooper, executed in favor of the City of San Diego, bearing date March 5, 1940, conveying to said City an easement and right of way for sewer purposes through, along and across a portion of the north half of the northeast quarter of Pueblo Lot 1151 of the Pueblo Lands of San Diego, according to the map thereof made by James Pascoe in 1870, a copy of which map is filed as Miscellaneous Map No. 36 in the office of the County Recorder of San Diego County, California, be, and the same is hereby accepted on the conditions therein expressed: And the City Clerk of said City is hereby authorized and directed to file the said deed of record in the office of the County Recorder of San Diego County, California, togeth er with a certified copy of this resolution.

R.ESOLUTION NO. 71130

BE IT RESOLVED by the Council of the City of San Diego, as follows: That the deed of Leonard Whitehouse and Minnie Whitehouse, executed in favor of the City of San Diego, bearing date January 22, 1940, conveying to said City an easement and right of way for sewer purposes through, along and across a portion of the north half of the northeast quarter of Pueblo Lot 1151 of the Pueblo Lands of San Diego, according to the map thereof made by James Pascoe in 1870, a copy of which map is filed as Miscellaneous Map No. 36 in the office of the County Recorder of San Diego County, California, be, and the same is hereby accepted on the conditions therein expressed;

And the City Clerk of said City is hereby authorized and directed to file the said deed of record in the office of the County Recorder of San Diego County, California,

together with a certified copy of this resolution.

RESOLUTION NO. 71131

BE IT RESOLVED by the Council of the City of San Diego, as follows: That the deed of Ralph W. Evans, as Building and Loan Commissioner for the State of California, in the liquidation of the SEABOARD BUILDING & LOAN ASSOCIATION, a corporation, executed in favor of the City of San Diego, bearing date March 21, 1940, conveying to said City an easement and right of way for sewer purposes through, along and across a portion of the north half of the northeast quarter of Pueblo Lot 1151 of the Pueblo Lands of San Diego, according to the Map thereof made by James Pascoe in 1870, which map is filed as Miscellaneous Map No. 36 in the office of the County Recorder of San Diego County, California, be, and the same is hereby accepted on the conditions therein expressed;

And the City Clerk of said City is hereby authorized and directed to file the said deed of record in the office of the County Recorder of San Diego County, California,

together with a certified copy of this resolution.

R E S O L U T I O N NO. 71132 BE IT RESOLVED by the Council of the City of San Diego, as follows: That the deed of Investment Securities Corporation, executed in favor of the City of San Diego, bearing date March 18, 1940, conveying to said City an easement and right of way for sewer purposes through, along and across a portion of Lot 17, Block 7 in Spring Garden Tract, according to the Map thereof No. 1331 filed in the office of the County Recorder of San Diego County, California, be, and the same is hereby accepted on the conditions therein expressed;

And the City Clerk of said City is hereby authorized and directed to file the said deed of record in the office of the County Recorder of San Diego County, California,

together with a certified copy of this resolution.

R E S O L U T I O N NO. 71133 BE IT RESOLVED by the Council of the City of San Diego, as follows: That the deed of O.B.Frevert, executed in favor of the City of San Diego, bearing date February 29, 1940, conveying to said City an easement and right of way for sewer purposes through, along and across a portion of Pueblo Lot 1151 of the Pueblo Lands of San Diego, according to the map thereof made by James Pascoe in the year 1870, a copy of which map is filed as Miscellaneous Map No. 36 in the office of the County Recorder of San Diego County,

California, be, and the same is hereby accepted on the conditions therein expressed;
And the City Clerk of said City is hereby authorized and directed to file the said deed of record in the office of the County Recorder of San Diego County, California, together with a certified copy of this resolution.

RESOLUTION NO. 71134

BE IT RESOLVED by the Council of the City of San Diego, as follows:

That the deed of Walter S. Broderick and Annie E. Broderick, executed in favor of the City of San Diego, bearing date March 11, 1940, conveying to said City an easement and right of way for sewer purposes through, along and across portions of Lots 5, 6 and 7, in Block 3 of Mc Laren's H Street Addition, according to the Map thereof No. 291, filed for record in the office of the County Recorder of San Diego County, California, be, and the same is hereby accepted on the conditions therein expressed;

And the City Clerk of said City is hereby authorized and directed to file the said deed of record in the office of the County Recorder of San Diego County, California,

together with a certified copy of this resolution.

R E S O L U T I O N NO. 71135 BE IT RESOLVED by the Council of the City of San Diego, as follows: The following claims, attached to Transmittal No. 39, of the Administration

Building and Grounds Department, are hereby approved and allowed: Claim Date Order Number Net Amount of Claim Claim Number 3/15/40 0385 California Sheet Metal Works 32.96 0389 3/22/40 0395 0397 21.84 0390 National Sign & Adv. Co. 3/15/40 19.43 0391 Industries Supply Co. 3/22/40 2.18 0410 Sheal Oil Co. 3/15/40 0440 Austin Safe & Desk Company 10.00 0394 3/22/40 8.83 0450 Benton Roof & Paint Company 3/15/40 0452 City of San Diego - Purchasing Dept. 0456 San Diego Paint Company 0396 Pacific Chemical Company 29.43 0397 0398 0460 Electric Supplies Distributing Co. Edward Rohde 0461 0462 Pacific Lawn Mower Works 3/22/40 0401 0463 Western Metal Supply Co. 0465 City Water Department 0402 77 0467 San Diego County Garage 0403 25.00 4.47 11 0469 0404 W.E.Roberts 0470 0405 TT County Stores Division ** 0471 0406 Hercules Oil Company 18.54 047年 77 Armstrong Nurseries 0407 77 0477 2.09 0408 California Electric Works 11 0409 0481 City of San Diego 18.72 3/15/40 0489 0410 U.S.Postoffice 10.00 3/22/40 0411 0490 Telephone Department - County

RESOLUTION NO. 71136

BE IT RESOLVED by the Council of the City of San Diego, as follows:
The following claims, attached to Transmittal No. 40, of the Administration Build
and Grounds Department, are hereby approved and allowed:

		are hereby approved and allowed:	4
Claim Date	Order Number	Net Amount of Claim	Claim Number
3/2 § /40	0418-0454-0464	San Diego Janitor Supply Co. \$ 103.31	0412
11	0459-0487	Whitney & Co. 136.58	0413
11	ó466 '	Buel Town Co. 2.40	0414
17	0468	Otis Elevator Company 115.50	0415
ff	04.73	Blake, Moffite & Towne 144.85	0416
11	0476	Western Metal Supply Co. 2.18	0417
· 11	o478	Crane Company 6.18	0418
11	0479	City of San Diego - Purchasing Dept. 29.53	0419
. 17	o48ó	Earl Hixson 50.00	0420
11	0483	California Stamp Company 6.70	0421
11	o48 4	Fred C. Silverthorn & Sons, Inc. 1.39	0422
11	0485	Don Shira 6.44	0423
71	0486	Pacific Chemical Company 11.81	0424
TT .	0488	Arey Jones Company 1.57	0425
•		\$618.44	

I HEREBY CERTIFY that the above and foregoing is a full, true and correct copy of Resolutions Nos. 71088 to 71136 inclusive of the Resolutions of the City of San Diego, California, as passed and adopted by the Council of said City on the 2nd day of April, 1940.

FRED W. SICK

City Clerk of the City of San Diego, California

By Kelen M. Willia Deputy.

RESOLUTION NO. 71137
BE IT RESOLVED by the Council of the City of San Diego, as follows:
The application of Mrs. Belle Saul, 3231 National Avenue, for a license to operate a second hand clothing and furniture store at the same address be, and it is hereby denied.

RESOLVED by the Council of the City of San Diego, as follows:

The recommendation of the City Engineer on the petition for narrowing Locust

Street between Xenophon Street and Voltaire that the center 40 feet be left open, and that no proceedings be started for the closing until the owners of all lots abutting on the street have signed the petition, and that if and when the closing is made the costs and expenses be borne by the petitioners, be and said recommendation is hereby adopted.

R E S O L U T I O N NO. 71139

BE IT RESOLVED by the Council of the City of San Diego, as follows:

Permission is hereby granted to Harold L. Caulkins and Myrtle C. Caulkins,

1265 Lincoln Avenue, to construct a single-family residence in Zone R-1 on Block 34 University Heights (except the east 50 feet thereof).

Variance to the restrictions of Ordinance No. 12889 be, and it is hereby granted on the property mentioned above.

R E S O L U T I O N NO. 71140
BE IT RESOLVED by the Council of the City of San Diego, as follows: Permission is hereby granted to Harvey Williams, 1665 Froude Street, to construct three single-family residences in Zone R-1 on Lots 1 to 6 Block 10 Ocean Beach; two to be or parcels 70 feet x 88 feet each; and one on a parcel 62 feet x 140 feet. Variance to the restrictions of Ordinance No. 12793 be, and it is hereby granted

on the property mentioned above.

RESOLUTION NO. 71141

BE IT RESOLVED by the Council of the City of San Diego, as follows: Permission is hereby granted to 0.W.Cotton, 524 B Street, to construct two single-family residences in Zone R-1 on Lot 2 and the west 50 feet of Lot 3 Block 161 La Playa; each residence to be on a parcel 100 feet x 150 feet.

Variance to the restrictions of Ordinance No. 32 N.S. be, and it is hereby granted

on the property mentioned above.

RESOLUTION NO. 71142

BE IT RESOLVED by the Council of the City of San Diego, as follows: Permission is hereby granted to Clarence P. Lee, 7435 Cuvier Street, La Jolla, to construct two single -family residences in an R-1 zone on Lots 20, 21 and 22 Block 3 Center Addition to La Jolla; each residence to be on a parcel 63 feet x 90 feet.

Variance to the restrictions of Ordinance No. 13294 be and it is hereby granted

on the property mentioned above.

RESOLUTION NO. 71143

BE IT RESOLVED by the Council of the City of San Diego, as follows: The City Manager is hereby requested to investigate and make a recommendation to the Council on the matter of investigation fees now imposed by the City for applications on zone variances, setback suspensions and zone changes.

RESOLUTION NO. 71144

BE IT RESOLVED by the Council of the City of San Diego, as follows: Suspension of the provisions of Subdivision Ordinance No. 1025 New Series is hereby granted on a proposed subdivision to be known as DORCAS KNOLL to permit (a) a 40-foot wide road, (b) a smaller center line radius, (c) the scale of the map to be different from the usual scale, (d) a private easement to serve two lots.

RESOLUTION NO. 71145

BE IT RESOLVED by the Council of the City of San Diego, as follows: That the tentative map of a proposed subdivision to be known as DORCAS KNOLL is hereby approved, subject to the following conditions:

1. That Dorcas Street be graded to a grade approved by the City Engineer's office

2. That a 4-inch water main be installed as shown on the plat;

3. That a drainage structure be constructed to carry the surface water off the street on the easement shown on the plat;

4. That individual septic tanks and cesspools be permitted on each lot under the approval of the Health Department.

R E S O L U T I O N NO. 71146
BE IT RESOLVED by the Council of the City of San Diego, as follows:
Permission is hereby granted to Edward G. Stockton, 6823 Draper Street, La Jolla, to connect a new house to an existing sewer line on the southerly 50 feet of the northerly 105 feet of Lots 9 and 10 Block D Starkey's Prospect Park, which sewer line now serves the southerly 100 feet of Lot 9 in said block. The City of San Diego shall be relieved from all responsibility for any damages

resulting from this connection.

R E S O L U T I O N NO. 71147
BE IT RESOLVED by the Council of the City of San Diego, as follows: The recommendation of the City Engineer that the City of San Diego acceptathe offer of E.A.Sutton to grant an easement for street purposes, sixty feet in width, through Lot 11 Encanto, for 66th Street, is hereby adopted. The further recommendation of the Engineer that Mr. Sutton deed a strip of land 10 feet in width on each side of Skyline Drive through said Lot, is hereby adopted.

The City Attorney is hereby authorized and directed to prepare the necessary re-

solution to accept said easements.

RESOLUTION NO. 71148

BE IT RESOLVED by the Council of the City of San Diego, as follows: The City Planning Commission is hereby requested to investigate the advisability of rezoning of property westerly of the Santa Fe Railway right of way in Pueblo Lot 256, as described in communication from V.M. Hatfield, Hotel Kingston, under date of April 3, 1940, and make a recommendation thereon to the Council.

RESOLUTION NO. 71149 BE IT RESOLVED by the Council of the City of San Diego, as follows: The petition of V.M. Hatfield, Hotel Kingston, requesting waiving of the fee for rezoning the following described property: NEly 1320 ft SWly of A.T.& S.F. Ry. right of way except street, in Pueblo Lot 256, be and it is hereby denied.

RESOLUTION NO. 71150 BE IT RESOLVED by the Council of the City of San Diego, as follows: Councilman Addison E. Housh is hereby appointed on the committee making a survey for recommendation to the Council, on the matter of Homes for the Aged.

R ESOLUTION NO. 71151
BE IT RESOLVED by the Council of the City of San Diego, as follows: The claim of Theodore E. Sorenson, QM3c, U.S.Navy, USS MOFFETT (362), filed in the office of the City Auditor & Comptroller on March 18, 1940, against the City of San Diego, in the amount of \$36.84; said amount claimed to be due on account of property damage caused to claimant's automobile by the colliding of a motorcycle driven by a police officer in discharge of his duties at Market Street and Twelfth Avenue, be and it is hereby granted. BE IT FURTHER RESOLVED that the City Auditor & Comptroller be, and he is hereby authorized and directed to pay said claim from the "Small Claims Payment Fund."

RESOLUTION NO. 71152

BE IT RESOLVED by the Council of the City of San Diego, as follows: That the Purchasing Agent of the City of San Diego be, and he is hereby authorized and directed to advertise for sealed proposals or bids for furnishing The City of San Diego with 288 feet of 6", and 4716 feet of 12" B. & S. cast iron pipe, Class 250, in accordance with Notice to Bidders, Specifications, Bidding Instructions and Requirements, on file in the office of the City Clerk bearing Document No. 319468.

RESOLUTION NO. 71153

BE IT RESOLVED by the Council of the City of San Diego, as follows: That the recommendation of the City Manager to start proceedings for the paving and otherwise improving of EUCLID AVENUE between El Cajon Boulevard and Monroe Avenue, be, and the said recommendation is hereby adopted; and

BE IT FURTHER RESOLVED that the City Engineer be and he is hereby authorized and directed to prepare and submit a plat of the district to be assessed for said improvement.

RESOLUTION NO. 71154

BE IT RESOLVED by the Council of the City of San Diego, as follows: The City Manager is hereby requested to attempt to have the poles which support the new illuminated HILLCREST sign erected on University Avenue removed, and have said poles replaced by smaller ornamental poles.

RESOLUTION NO. 71155

BE IT RESOLVED by the Council of the City of San Diego, as follows: The general liability policy of the Hartford Accident and Indemnity Company, GL-495551, on behalf of Hillcrest Women's Club, which has attached thereto an endorsement making The City of San Diego one of the insured, protecting them against damages and liability arising from the erection of a Zeon sign "Hillcrest", suspended across University Avenue between Fourth and Fifth Avenues, be and said policy is hereby accepted.

RESOLUTION NO. 71156

BE IT RESOLVED by the Council of the City of San Diego, as follows: Permission is hereby granted to John E. Loftus, 4975 Newport Avenue, to occupy premises at 4894 Newport Avenue for a period of six months without the installation of toilet facilities.

R E S O L U T I O N NO. 71157
BE IT RESOLVED by the Council of the City of San Diego, as follows:
The City Manager is hereby requested to communicate with the owners of the building located at the southeast corner of Pacific Highway and Broadway, in attempt to have said building removed.

RESOLUTION NO. 71158

WHEREAS, there has been filed with the Council of the City of San Diego a petition of the Pacific Highway Committee for the beautification of Pacific Highway, in said City; and

WHEREAS, the City Manager has recommended that a request be made to the State Highway Commission for allocation of \$2500.00 from the City's 1/4 cent Gas Tax Funds for said improvement; NOW, THEREFORE,

BE IT RESOLVED, That the Council hereby requests that the State Highway Commission allocate from the City of San Diego's 1/4 cent Gas Tax Funds the sum of \$2500.00 for the beautification of Pacific Highway, in said City.

BE IT FURTHER RESOLVED that the City Clerk of said City be, and he is hereby directed to furnish a certified copy of this resolution to Mr. E.E. Wallace, Division Engineer of said State Highway Commission.

Passed and adopted by the said Council of the said City of San Diego, California, this 9th day of April, 1940, by the following vote, to-wit: YEAS-Councilmen: Simpson, Weggenman, Housh, Fish, Knox, Flowers and Mayor Benbough

NAYS-Councilmen: None ABSENT-Councilmen: None

agreement.

ATTEST: P.J.BENBOUGH Mayor of the City of San Diego, California FRED W. SICK City Clerk of the City of San Diego, California

(SEAL)

By AUGUST M. WADSTROM

Deputy. I HEREBY CERTIFY that the above and foregoing resolution was passed by the Council of the said City of San Diego, at the time and by the vote, above stated.

FRED W. SICK (SEAL)

City Clerk of the City of San Diego, California By AUGUST M. WADSTROM

RESOLUTION NO. 71159 BE IT RESOLVED by the Council of the City of San Diego, as follows: That the City Manager be, and he is hereby authorized and empowered to enter into an agreement between the City of San Diego and the State Relief Administration for the assignment of relief workers on a project for the cleaning of kelp from the beaches and for general maintenance of parks, in the City of San Diego, all in accordance with the terms of said

R E S O L U T I O N NO. 71160

BE IT RESOLVED by the Council of the City of San Diego, as follows: Permission is hereby granted to Walter Bellon, Jr. and M.E.Sloper to construct a three foot sidewalk, instead of the standard five foot walk, on the east side of Golden Gate Drive south of Madison Avenue, west of Villa Lot 81 University Heights.

RESOLUTION NO. 71161

BE IT RESOLVED by the Council of the City of San Diego, as follows: There is hereby referred to the City Manager for recommendation a proposed W.P.A project for the cleaning of weeds from parking areas and/or lots.

RESOLUTION NO. 71162 ORANGE AVENUE

BE IT RESOLVED by the Council of the City of San Diego, as follows: That the plans, drawings, typical cross-sections, profiles and specifications for the grading, paving and otherwise improving of ORANGE AVENUE, in said City, between the northerly prolongation of the east line of 37th Street and the westerly line of 40th Street as prepared by the City Engineer of the City of San Diego and filed in the office of the City Clerk of said City on March 27, 1940, under Document No. 319256, be, and the same are hereby approved and adopted as the official plans, drawings, typical cross-sections, pro-

files and specifications for said work and improvement. BE IT FURTHER RESOLVED, that that certain Plat No. 1774, showing the exterior boundaries of the district to be included in the assessment for the work and improvement upon the said street hereinabove mentioned, be, and the same is hereby approved; and the City Clerk of said City is hereby directed to file said plat in the office of the City En-

gineer of said City.

RESOLUTION OF INTENTION NO. 71163 ORANGE AVENUE

RESOLVED, that it is the intention of the Council of the City of San Diego,

California, to order the following work to be done and improvement to be made in said City. to-wit:

That portions of ORANGE AVENUE, in said City, between the northerly prolongation of the east line of 37th Street and the westerly line of 40th Street, be graded, and the sub-grade prepared; and that said portions of Orange Avenue be paved with a six inch pavement consisting of a three inch crushed stone sub-base, two inch asphalt concrete base and a one inch asphalt concrete wearing surface; and that Portland cement concrete curb; a cement concrete sewer lateral and appurtenances, and a copper water service connection and appurtenances be constructed therein.

That the said work hereinbefore generally described on said ORANGE AVENUE, in said City, between the northerly prolongation of the east line of 39th Street and the westerly line of 40th Street, shall be done to the modified grades shown and indicated upon the plans, profiles and specifications hereinafter referred to, and to which reference is here-

by made for the description of the grades at which the work is to be done.

All of the said work hereinbefore generally described shall be constructed in the manner, at the locations, within the limits, of the materials, and of the dimensions as shown upon and in accordance with the plans, profiles, drawings, typical cross-sections and specifications therefor contained in Document No. 319256, on file in the office of the City Clerk of said City, and copies of which are on file in the office of the City Engineer of said City, and by this reference thereto all said plans, profiles, drawings, typical crosssections and specifications are made a part hereof.

The said Council hereby determines and declares that serial bonds shall be issued to represent each assessment of twenty-five dollars or more remaining unpaid after the full expiration of thirty days from the date of the warrant, to represent the expenses of said work and improvement. Said serial bonds shall extend over a period ending nine years from the second day of January next succeeding the fifteenth day of the next October following their date, and an even annual proportion of the principal sum thereof shall be payable by coupon on the second day of January every year after the fifteenth day of the next October following their date until the whole is paid. Said bonds shall bear interest at the rate of six per cent per annum, interest payable semi-annually by coupon, on all sums unpaid until the whole of said principal and interest are paid. Said bonds shall be issued and the principal and interest thereof shall be paid under and in pursuance of the Improvement Act of 1911, and amendments thereto.

That the contemplated work and improvement hereinbefore mentioned is in the opinion of said Council of more than local and ordinary public benefit, and the expenses of such work and improvement are made chargeable upon the district hereinafter described, and said Council does hereby declare said district to be the district benefited by said work and improvement, and to be assessed to pay the costs and expenses thereof . Said district is described as follows, to-wit: All that real property in the said City of San Diego included within the exterior boundary lines of said district, as shown upon that certain plat No. 1774, indicating the exterior boundary lines of such district, which plat, approved by the Council, is on file in the office of the City Engineer of said City; excepting therefrom all public streets, roads, alleys, avenue and highways. Reference is hereby made to said plat for a particular description of such district.

The Council in accordance with the provisions of Art. XII of the Charter of said City, have ascertained and declared by the adoption of Resolution No. 71116, adopted on the 2nd day of April, 1940, that the prevailing rate of per diem wages paid by private employers in the said City of San Diego, for the same quality of service for a day of eight (8) hours for each craft, labor, typesof workman or mechanic needed to execute said work, is as follows:

	Per 8 hour day	Per hour
Asphalt raker	\$ 5.00	\$ 0.625
Asphalt spreader	5.00	0.625
Auto mechanic	6.00	0.75
Backfill machine operator	6.00	0.75
Blacksmith	6.00	0.75
Blademan	6.00	0.75
Bricklayer	12.00	1.50
Bricklayer tender	7.00	0.875
Bulldozer operator	6.00	0.75
Bulldozer operator over 50 HP	. 10.00	1.25
Carpenter	8.00	1.00
Caulker	6.00	0.75
Cement finisher	10.00	1.25
Clerk	6.00	0.75
Compressor operator	10.00	1.25
Concrete mixerman	7.00	0.875
Concrete spreader	5.00	0.625

```
Concrete tamper.
                                                  5.00
                                                             0.625
                                                  9.00
Crane operator
Driller
                                                  7.00
Drill sharpener
                                                  6.00
Electrician
                                                 10.00
Engineer, hoisting
                                                 10.00
Engineer, asphalt plant
                                                10.00
Finish machine operator
                                                 6.00
Form setter
                                                 6.00
Jackhammer man
                                                 7.00
Kettleman, asphalt or lead
Laborer, common
                                                 5.00
                                                 6.00
Materialman
                                                             0.75
Pipelayer
                                                 6.00
                                                             0.7
Plumber
                                                10.00
Powderman
                                                 6.00
                                                             0.7
                                                 6.00
Pumpman
Reinforcing steel worker
                                                10.00
                                                            0.75
Road grader operator
                                                 6.00
Roller operator
                                                10.00
Shovel operator, h yard and over Shovel operator, less than 1 yard
                                                             1.25
                                                10.00
                                                 8.00
                                                            1.00
                                                             0.875
Shovel fireman and watchman
                                                7.00
6.00
Shovel oiler
Teamster
                                                             0.625
                                                 5.00
                                                10.00
Tractor operator, over 50 HP
                                                            1.25
0.75
Tractor operator, 50 HP and under
                                                 6.00
Time keeper
                                                 6.00
                                                             0.7
Trenching machine operator
                                                10.00
                                                            0.68
Truck driver, 15,500 lbs and under
                                                6.00
Truck driver, over 15,500 lbs
                                                            0.75
                                                            0.625
Watchman
                                                 5.00
                                                11.00
Welder
                                                            1.00
                                                 8.00
Skilled labor not above listed
```

Legal holidays, including Sundays and Saturdays where crafts work a five day week, and other overtime when permitted by law, to be paid for at the rate of time and one-half.

NOTICE IS HEREBY GIVEN, that on Wednesday, the 8th day of May, 1940, at 10:00 o'clock A.M., in the Council Chamber of the City Hall of said The City of San Diego, any and allpersons having any objections to the proposed work or improvement, to the grade at which said work is to be done, or to the extent of the district to be assessed to pay the costs and expenses of said proposed work or improvement, may appear before said Council and show cause why said proposed improvement should not be carried out in accordance with this Resolution.

That the Clerk of said City be, and he is hereby directed to cause this Resolution of Intention to be published twice in the San Diego Union, a daily newspaper published and circulated in said City, and hereby designated for that purpose by the Council.

That the Clerk of said City be, and is hereby directed to mail notice of the adoption of this Resolution of Intention, postage prepaid, to all persons owning real property proposed to be assessed, whose names and addresses appear on the last equalized County Assessment Roll, at his address as shown upon such roll, and to any person, whether owner in fee or having a lien upon, or legal or equitable interest in any land within said proposed district, who has filed his name and address and the designation of the land in which he is interested with the Clerk of said City, all in the time, form and manner required by

The Clerk of said City shall, upon completion of the mailing of said notices, file with the City Council an affidavit setting forth time and manner of the compliance with the above requirements for mailing such notices.

That the City Engineer of said City shall, after the adoption of this Resolution of Intention, cause to be conspicuously posted along the line of said contemplated work or improvement, at not more than three hundred feet in distance apart, but not less than three in all, notices of the passage of this Resolution of Intention, and when the work to be done is only upon an entire crossing or intersection, or any part thereof, he shall cause such notices to be conspicuously posted in front of each quarter block or irregular block liable to be assessed, and when the work is chargeable upon a district, he shall cause such notices to be conspicuously posted upon all open streets within such district at not more than three hundred feet in distance apart on each street so posted; all in the time, form and manner required by law; and thereupon said City Engineer shall cause to be filed in the office of the City Clerk of said City, an affidavit showing the posting of said notices of improvement.

All of the herein proposed work shall be done in pursuance of an Act of the Legis lature of the State of California, designated as the "Improvement Act of 1911," approved

April 7, 1911, and amendments thereto.

Passed and adopted by the said Council of the said City of San Diego, California, this 9th day of April, 1940, by the following vote, to-wit:

YEAS-Councilmen: Simpson, Weggenman, Housh, Fish, Knox, Flowers and Mayor Benbough

NAYS-Councilmen: None ABSENT-Councilmen: None

ATTEST: P.J.BENBOUGH
Mayor of the City of San Diego, California
FRED W. SICK
City Clerk of the City of San Diego, California
By AUGUST M. WADSTROM

(SEAL)

I HEREBY CERTIFY that the above and foregoing resolution was passed by the Council of the said City of San Diego, at the time and by the vote, above stated.

(SEAL)

CIT of the said City of San Diego, at the time and by the vote, above stated.

FRED W. SICK

City Clerk of the City of San Diego, California

By AUGUST M. WADSTROM
Deputy

Deputy

RESOLVED by the Council of the City of San Diego, as follows:
That the plans, drawings, typical cross-sections, profiles and specifications for the grading and paving of the EAST AND WEST ALLEY IN BLOCK 43, W.P.HERBERT'S SUBDIVISION, between the east line of 36th Street and the west line of Cherokee Avenue, in said City, as prepared by the City Engineer of the City of San Diego and filed in the office of the City Clerk of said City on March 18, 1940, under Document No. 319016, be, and the same are hereby approved and adopted as the official plans, drawings, typical cross=sections, profiles

and specifications for said work and improvement.

BE IT FURTHER RESOLVED, that that certain Plat No. 1786, showing the exterior

boundaries of the district to be included in the assessment for the work and improvement up on the said alley hereinabove mentioned, be, and the same is hereby approved; and the City Clerk of said City is hereby directed to file said plat in the office of the City Engineer of said City.

RESOLUTION OF INTENTION NO. 71165

EAST AND WEST ALLEY IN BLOCK 43, W.P.HERBERT'S SUBDIVISION.

RESOLVED, that it is the intention of the Council of the City of San Diego, California, to order the following work to be done and improvement to be made in said City, towit:

That the EAST AND WEST ALLEY IN BLOCK 43, W.P.HERBERT'S SUBDIVISION, in said City between the east line of 36th Street and the west line of Cherokee Avenue, be graded, and the subgrade prepared; and that said alley be paved with a six inch pavement consisting of a three inch crushed stone sub-base, two inch asphalt concrete base and a one inch asphalt concrete wearing surface.

All of the said work hereinbefore generally described shall be constructed in the manner, at the locations, within the limits, of the materials, and of the dimensions as shown upon and in accordance with the plans, profiles, drawings, typical cross-sections and specifications therefor contained in Document No. 319016, on file in the office of the City Clerk of said City, and copies of which are on file in the office of the City Engineer of said City, and by this reference thereto all said plans, profiles, drawings, typical cross-

sections and specifications are made a part hereof.

The said Council hereby determines and declares that serial bonds shall be issued to represent each assessment of twenty-five dollars or more remaining unpaid after the full expiration of thirty days from the date of the warrant, to represent the expenses of said work and improvement. Said serial bonds shall extend over a period ending nine years from the second day of January next succeeding the fifteenth day of the next October following their date, and an even annual proportion of the principal sum thereof shall be payable by coupon on the second day of January every year after the fifteenth day of the next October following their date until the whole is paid. Said bonds shall bear interest at the rate of six per cent per annum, interest payable semi-annually by coupon, on all sums unpaid until the whole of said principal and interest are paid. Said bonds shall be issued and the principal and interest thereof shall be paid under and in pursuance of the Improvement Act of 1911, and amendments thereto.

That the contemplated work and improvement hereinbefore mentioned is in the opinion of said Council of more than local and ordinary public benefit, and the expenses of such work and improvement are made chargeable upon the district hereinafter described, and said Council does hereby declare said district to be the district benefited by said work and improvement, and to be assessed to pay the costs and expenses thereof. Said district is described as follows, to-wit: All that real property in the said City of San Diego included within the exterior boundary lines of said district, as shown upon that certain plat No. 1786, indicating the exterior boundary lines of such district, which plat, approved by the Council, is on file in the office of the City Engineer of said City; excepting therefrom all public streets, roads, alleys, avenue and highways. Reference is hereby made to said plat for a particular description of such district.

The Council in accordance with the provisions of Art. XII of the Charter of said City, have ascertained and declared by the adoption of Resolution No. 71076, adopted on the 26th day of March, 1940, that the prevailing rate of per diem wages paid by private employers in the said City of San Diego, for the same quality of service for a day of eight (8) hours for each craft, labor, type of workman or mechanic needed to execute said work, is as follows:

Per 8 hour day

Per hour

	***		Per o nour d	lay	Per hour	
Asphalt raker		•	\$ 5.00		\$ 0.625	
Asphalt spreader		•	5.00		0.625	
Auto mechanic	`	>	6.00		0.75	
Backfill machine operato	\mathbf{r}		6.00		0.75	
Blacksmith			6.00	•	0.75	
Blademan			6.00		0.75	
Bricklayer			12.00		1.50	
Bricklayer tender			7.00		0.875	
Bulldozer operator			6.00		0.75	
Bulldozer operator over	50 HP		10.00		1.25	
Carpenter)	*	8.00		1.00	
Caulker			6.00	•	0.75	
Cement finisher	•	•	10.00		1.25	
Clerk			6.00		0.75	
Compressor operator	•		10.00		1.25	
Concrete mixerman					0.875	
			7 :∙00			
Concrete spreader		•	5.00		0.625	
Concrete tamper			5.00		0.625	
Crane operator		-	9.00		1.125	
Driller			7.00		0.875	
Drill sharpener		• •	; 6 . 00	·	0.75	
Electrician		•	10.00		1.25	
Engineer, hoisting	•		10.00		1.25	
Engineer, asphalt plant			10.00		1.25	
Finish machine operator			6.00		0.7 <u>5</u>	
Form setter		•	6.00		0.75	
Jackhammer man	_ 5		7.00	•	0.875	
Kettleman, asphalt or le	eaa		6.00		0.75	
Laborer, common			5.00		0.625	
Materialman			6.00		0 • <u>7</u> 5	
Pipelayer	•		6.00		9. 75	
Plumber		•	10.00		1.25	
Powderman			6.00		0.75	
Pumpman			6.00		0.75	
Reinforcing steel worker	•		10.00		1.25	
Road grader operator		•	6.00		o•75	
Roller operator	_		10.00		1.25	
Shovel operator, 1 yard	and over		10.00		1.25	
Shovel operator, less th	an 1 yard		8.00		1.00	
Shovel fireman and watch	man		7.00		0.875	
Shovel oiler			6.00		0.75	
Teamster			5.00	•	0.625	
Tractor operator, over 5			10.00		1.25	
Tractor operator, 50 HP	and under		6.00		0.75	
Time keeper			6.00		0.75 0.75 1.25	
Trenching machine operat		•	10.00		1.25	
Truck driver, 15,500 lbs			5•44	•	0.68	-
Truck driver, over 15,50	00 lbs		6.00 ·	•	0.75	

0.625 5.00 Watchman 11.00 Welder 8.00 1.00 Skilled labor not above listed

Legal holidays, including Sundays and Saturdays where crafts work a five day week, and other overtime when permitted by law, to be paid for at the rate of time and one-half. NOTICE IS HEREBY GIVEN, that on Wednesday, the 8th day of May, 1940, at 10:00 o'clock A.M., in the Council Chamber of the City Hall of said The City of San Diego, any and all persons having any objections to the proposed work or improvement, to the grade at which said work is to be done, or to the extent of the district to be assessed to pay the costs and expenses of said proposed work or improvement, may appear before said Council and shown cause why said proposed improvement should not be carried out in accordance with this Resolution.

That the Clerk of said City be, and he is hereby directed to cause this Resolution of Intention to be published twice in the San Diego Union, a daily newspaper published and circulated in said City, and hereby designated for that purpose by the Council.

That the Clerk of said City be, and is hereby directed to mail notice of the adopt. ion of this Resolution of Intention, postage prepaid, to all persons owning real property proposed to be assessed, whose names and addresses appear on the last equalized County Assessment Roll, at his address as shown upon such roll, and to any person, whether owner in fee or having a lien upon, or legal or equitable interest in any land within said proposed district, who has filed his name and address and the designation of the land in which he is interested with the Clerk of said City, all in the time, form and manner required by law.

The Clerk of said City shall, upon completion of the mailing of said notices, file with the City Council an affidavit setting forth time and manner of the compliance with the

above requirements for mailing such notices.

That the City Engineer of said City shall, after the adoption of this Resolution of Intention, cause to be conspicuously posted along the line of said contemplated work or improvement, at not more than three hundred feet in distance apart, but not less than three in all, notices of the passage of this Resolution of Intention, and when the work to be done is only upon an entire crossing or intersection, or any part thereof, he shall cause such notices to be conspicuously posted in front of each quarter block or irregular block liable to be assessed, and when the work is chargeable upon a district, he shall cause such notices to be conspicuously posted upon all open streets within such district at not more than three hundred feet in distance apart on each street so posted; all in the time, form and manner required by law; and thereupon said City Engineer shall cause to be filed in the office of the City Clerk of said City, an affidavit showing the posting of said notices of improvement.

All of the herein proposed work shall be done in pursuance of an Act of the Legislature of the State of California, designated as the "Improvement Act of 1911," approved

April 7, 1911, and amendments thereto.

Passed and adopted by the said Council of the said City of San Diego, California, this 9th day of April, 1940, by the following vote, to-wit:

YEAS-Councilmen: Simpson, Weggenman, Housh, Fish, Knox, Flowers and Mayor Benbough

NAYS-Councilmen: None ABSENT-Councilmen: None

> ATTEST: P.J. BENBOUGH Mayor of the City of San Diego, California FRED W. SICK City Clerk of the City of San Diego, California By AUGUST M. WADSTROM

(SEAL)

Deputy. I HEREBY CERTIFY that the above and foregoing resolution was passed by the Council of the said City of San Diego, at the time and by the vote, above stated. FRED W. SICK

(SEAL)

City Clerk of the City of San Diego, California By AUGUST M. WADSTROM

Deputy.

RESOLUTION ORDERING IMPROVEMENT NO. 71166 MISSION BEACH LIGHTING DISTRICT NO.1.

RESOLVED by the Council of the City of San Diego, California, that the public interest and convenience of said City require that the following improvement be made within said City, and therefore the said Council hereby orders the said following improvement to be made, to-wit:

The furnishing of electric current for the lighting of the street lamps on bracket arms attached to the poles between the street railway tracks on MISSION BOULEVARD, between the southerly line of Ventura Place and the southerly line of Pacific Beach Drive, in the City of San Diego, California; together with the maintenance of said bracket arms, wires and lamps on said Mission Boulevard, within the limits above mentioned. Such furnishing of electric current and such maintenance of appliances shall be for a period of one year from and including May 15, 1940, to-wit, to and including May 14, 1941.

All of said work shall be done strictly in accordance with the plans and specifications contained in the report of the City Engineer of said City, being document entitled, "Engineer's Report and Assessment for Mission Beach Lighting District No. 1," filed February

28, 1940, in the office of the City Clerk of said City.

AND BE IT FURTHER RESOLVED that said Council declares, and said Council does hereby declare, that on the 2nd day of April, 1940, said Council did by Resolution No. 71088. confirm the proposed assessment of the total amount of the costs and expenses of said proposed improvement, heretofore made and filed with the Clerk of said Council by the City Engineer of said City, and which said proposed assessment is contained in document entitled. "Engineer's Report and Assessment for Mission Beach Lighting District No. 1," on file in the office of said City Clerk; and adopted as a whole the report of said City Engineer, as contained in said document.

AND BE IT FURTHER RESOLVED that the said assessment is hereby levied upon the respective subdivisions of land in the assessment district, more particularly described in said assessment and report, and the diagram attached thereto, and made a part thereof.

That the Clerk of said City of San Diego is hereby directed to transmit to the Treasurer of the said City of San Diego, the diagram and assessment contained in said report of said City Engineer.

Passed and adopted by the said Council of the said City of San Diego, California, this 9th day of April, 1940, by the following vote, to-wit: YEAS-Councilmen: Simpson, Weggenman, Housh, Fish, Knox, Flowers and Mayor Benbough

NAYS-Councilmen: None ABSENT-Councilmen: None

ATTEST: P.J.BENBOUGH Mayor of the City of San Diego, California FRED W.SICK City Clerk of the City of San Diego, California

(SEAL)

By AUGUST M. WADSTROM

Deputy.

I HEREBY CERTIFY that the above and foregoing resolution was passed by the Council of the said City of San Diego, at the time and by the vote above stated. FRED W. SICK

(SEAL)

City Clerk of the City of San Diego, California By AUGUST M. WADSTROM

Deputy.

RESOLUTION OF AWARD NO. 71167 TALMADGE PARK LIGHTING DISTRICT NO.1

RESOLVED, that the Council of the City of San Diego, California, having in open session on the 2nd day of April, 1940, opened, examined and publicly declared all sealed proposals or bids offered for doing the following work, to-wit:

The furnishing of electric current for the lighting of the ornamental street lights located on:

VAN DYKE AVENUE, between the southerly and northerly boundary lines of Talmadge Park;

TALMADGE DRIVE, for its entire length;

VAN DYKE PLACE, for its entire length; and

ADAMS AVENUE, between the westerly line of Talmadge Park and the southerly pro-

longation of the easterly line of Lot 184, Talmadge Park.

Such furnishing of electric current shall be for a period of one year from and

including April 1, 1940, to-wit, to and including March 31, 1941.

All of said work shall be done strictly in accordance with the plans and specifications contained in the report of the City Engineer of said City, being document entitled, "Engineer's Report and Assessment for Talmadge Park Lighting District No. 1," filed January 26, 1940, in the office of the City Clerk of said City.

Said Council hereby rejects all of said proposals or bids, except the next herein mentioned, and hereby awards the contract for said work to the lowest responsible bidder, to-wit: TO SAN DIEGO CONSOLIDATED GAS & ELECTRIC COMPANY, at the prices specified in its bid for said work, on file in the office of the Clerk of said City of San Diego, to-wit: SIX HUNDRED FIFTY-FIVE AND 20/100 DOLLARS (\$655.20).

And said Council does hereby require and fix the sum of ONE HUNDRED SIXTY-FOUR DOLLARS (\$164.00) as the penal sum of the undertaking to be given for the faithful per-

formance of the contract for the doing of said work.

The Clerk of said City of San Diego is hereby directed to serve written notice upon the said SAN DIEGO CONSOLIDATED GAS & ELECTRIC COMPANY, the bidder depositing the said lowest responsible bid, that the contract has been awarded to said bidder, for the doing of said work.

AND BE IT FURTHER RESOLVED that, a majority of the members of the Council of said City of San Diego be, and they are, authorized and directed to enter into said contract with said SAN DIEGO CONSOLIDATED GAS & ELECTRIC COMPANY on behalf of said City of San Diego.

Passed and adopted by the said Council of the said City of San Diego, California,

this 9th day of April, 1940, by the following vote, to-wit:

YEAS-Councilmen: Simpson, Weggenman, Housh, Fish, Knox, Flowers and Mayor Benbough

NAYS-Councilmen: None ABSENT-Councilmen: None

ATTEST: P.J.BENBOUGH Mayor of the City of San Diego, California FRED W. SICK City Clerk of the City of San Diego, California By AUGUST M. WADSTROM

(SEAL)

Deputy. I HEREBY CERTIFY that the above and foregoing resolution was passed by the Council of the said City of San Diego, at the time and by the vote, above stated. FRED W. SICK

(SEAL)

City Clerk of the City of San Diego, California By AUGUST M. WADSTROM

Deputy.

RESOLUTION OF AWARD NO. 71168 TALMADGE PARK LIGHTING DISTRICT NO. 2

RESOLVED that the Council of the City of San Diego, California, having in open session on the 2nd day of April, 1940, opened, examined and publicly declared all sealed proposals or bids offered for doing the following work, to-wit:

The furnishing of electric current for the lighting of the ornamental street

lights located on:

HART DRIVE, for its entire length; ARGOS DRIVE, for its entire length; ALDER PLACE, for its entire length; and

JEFFERSON STREET, between the westerly line of Talmadge Park Unit No. 2 and its termination in Alder Place.

Said furnishing of electric current shall be for a period of one year from and including April 1, 1940, to-wit, to and including March 31, 1941.

All of said work shall be done strictly in accordance with the plans and specifications contained in the report of the City Engineer of said City, being document entitled, "Talmadge Park Lighting District No. 2," filed January 26, 1940, in the office of the City Clerk of said City.

Said Council hereby rejects all of said proposals or bids, except the next herein mentioned, and hereby awards the contract for said work to the lowest responsible bidder, to-wit: To SAN DIEGO CONSOLIDATED GAS & ELECTRIC COMPANY, at the prices specified in its bid for said work, on file in the office of the Clerk of said City of San Diego, to-wit: THREE HUNDRED NINETY AND 60/100 DOLLARS (\$390.60).

And said Council does hereby require and fix the sum of NINETY-EIGHT DOLLARS. (\$98.00) as the penal sum of the undertaking to be given for the faithful performance of the contract for the doing of said work.

The Clerk of said City of San Diego is hereby directed to serve written notice upon the said SAN DIEGO CONSOLIDATED GAS & ELECTRIC COMPANY, the bidder depositing the said lowest responsible bid, that the contract has been awarded to said bidder, for the doing of

AND BE IT FURTHER RESOLVED that, a majority of the members of the Council of said City of San Diego be, and they are, authorized and directed to enter into said contract with said SAN DIEGO CONSOLIDATED GAS & ELECTRIC COMPANY on behalf of said City of San Diego.

Passed and adopted by the said Council of the said City of San Diego, California, this 9th day of April, 1940, by the following vote, to wit:
YEAS-Councilmen: Simpson, Weggenman, Housh, Fish, Knox, Flowers and Mayor Benbough

NAYS-Councilmen: None

ABSENT-Councilmen: None

ATTEST: P.J. BENBOUGH -Mayor-of-the-City-of-San-Diego,-Galifornia(BEAL)

FRED W. SICK...

City Clerk of the City of San Diego, California By AUGUST M. WADSTROM

Deputy.

I HEREBY CERTIFY that the above and foregoing resolution was passed by the Council of the said City of San Diego, at the time and by the vote, above stated.

FRED W. SICK

(SEAL)

City Clerk of the City of San Diego, California By AUGUST M. WADSTROM

Deputy.

RES.OLUTION NO. 71169 APPROVING ENGINEER'S REPORT AND FIXING TIME AND PLACE FOR HEARING THEREON - PORTION OF ESTUDILLO STREET.

WHEREAS, the City Engineer of the City of San Diego, California, having made and filed on the 1st day of April, 1940, with the Clerk of the Council of said City of San Diego, a report in writing, on the proposed improvement of ESTUDILLO STREET, between the northeast erly line of Pacific Highway and the southwesterly line of Moore Street, in said City, in conformity with the provisions of the Special Assessment, Investigation, Limitation and Majority Protest Act of 1931; and

WHEREAS, this Council has duly considered said report; NOW, THEREFORE, BE IT RÉSOLVED by the Council of the City of San Diego, as follows:

That said report of the City Engineer be, and the same is hereby approved by this

Council.

BE IT FURTHER RESOLVED, that Tuesday, the 14th day of May, 1940, at 10:00 o'clock in the fore noon of said day and the Council Chamber on the third floor of the City Hall, in said City of San Diego, be, and the same hereby are appointed as the time and place for hearing on said report; that it be, and it is hereby ordered that such hearing shall be held before the Council of said City; and that the City Clerk of said City be, and he is hereby authorized and directed to mail notice, with postage thereon prepaid, to each person to whom land in the proposed assessment district is assessed on the last equalized assessment County assessment roll, at his address as shown on said roll, and to any person, whether owner in fee or having a lien upon or legal or equitable interest in any land within the proposed district, who has filed his name and address and a designation of the lands in which he is interested with said Clerk; said notice to be mailed at least thirty (30) days prior to the date of said hearing.

Passed and adopted by the said Council of the said City of San Diego, California,

this 9th day of April, 1940, by the following vote, to-wit:

YEAS-Councilmen: Simpson, Weggenman, Housh, Fish, Knox, Flowers and Mayor Benbough

NAYS-Councilmen: None ABSENT-Councilmen: None

(SEAL)

ATTEST: P.J.BENBOUGH Mayor of the City of San Diego, California FRED W. SICK FRED W. SICK City Clerk of the City of San Diego, California
By AUGUST M. WADSTROM

I HEREBY CERTIFY that the above and foregoing resolution was passed by the Council of the said City of San Diego, at the time and by the vote, above stated.

(SEAL)

FRED W. SICK City Clerk of the City of San Diego, California By AUGUST M. WADSTROM

Deputy.

RESOLUTION NO. 71170 RELATING TO PROPOSED ASSESSMENT FOR IMPROVEMENTS IN A PORTIONS OF ELIZABETH STREET AND OCEAN VIEW BOULEVARD.

BE IT RESOLVED by the Council of the City of San Diego, California, that it contemplates the passage of a resolution of intention to make certain improvements for which and assessment will be levied, and that it is hereby determined as follows:

1. That the proposed improvement consists of the installation of a sanitary sewer in ELIZABETH STREET, between the north line of T Street and the south line of Ocean View Boulevard; and OCEAN VIEW BOULEVARD, between the northerly prolongation of the east line and west line of Elizabeth Street, in the City of San Diego, California.

2. That the boundary of the proposed district of lands to be assessed to pay the costs and expenses of said contemplated improvement is shown upon that certain plat on file in the office of the City Clerk of said City under Document No. 319351. Reference is hereby made to said plat for a particular description of such district.

3. That said proposed improvement and said proposed assessment is to be done and made under the provisions of that certain act of the legislature of California commonly known and designated as the "Improvement Act of 1911" (Statutes of 1911, p. 730), and amendments thereto.

4. That, after considering the preliminary report of the City Engineer thereon and having determined the above matters, the initial view of this Council is that the said contemplated improvement is one in which the probable assessments will not exceed the limitations set up by the "Special Assessment, Investigation, Limitation and Majority Protest Act of 1931."

BE IT FURTHER RESOLVED, that the City Clerk of said City of San Diego be, and he is hereby authorized and directed to mail, prepaid, post cards, each with an addressed reply post card attached thereto, with the return postage thereon guaranteed, giving notice of said contemplated action, by addressing and mailing said cards to each person to whom land in the proposed assessment district is assessed on the last equalized County Assessment Roll, at his address as shown upon such roll, and to any person, whether owner in fee or hav ing a lien upon, or legal or equitable interest in any land within said proposed district, who has filed his name and address and the designation of the land in which he is interested with the said City Clerk. Said return post card as sent out shall be addressed to the City Clerk of San Diego; said Clerk shall file his affidavit of mailing such notices and must include therein a list of the names and addresses to whom such notices were sent, all in manner and form as provided by law.

Passed and adopted by the said Council of the said City of San Diego, California,

this 9th day of April, 1940, by the following vote, to-wit:

YEAS-Councilmen: Simpson, Weggenman, Housh, Fish, Knox, Flowers and Mayor Benbough

NAYS-Councilmen: None ABSENT-Councilmen: None

> ATTEST: P.J.BENBOUGH Mayor of the City of San Diego, California FRED W. SICK

(SEAL)

City Clerk of the City of San Diego, California By AUGUST M. WADSTROM

Deputy.

I HEREBY CERTIFY that the above and foregoing resolution was passed by the Council of the said City of San Diego, at the time and by the vote, above stated.

(SEAL)

FRED W. SICK
City Clerk of the City of San Diego, California
By AUGUST M. WADSTROM

Deputy.

R E S O L U T I O N NO. 71171
RELATING TO PROPOSED ASSESSMENT FOR IMPROVEMENTS IN A PORTION OF STRANDWAY.

BE IT RESOLVED by the Council of the City of San Diego, California, that it contemplates the passage of a resolution of intention to make certain improvements for which an assessment will be levied, and that it is hereby determined as follows:

1. That the proposed improvement consists of the grading and paving of STRANDWAY, between the southerly line of San Jose Place and the southerly line of Santa Rita Place, in

the City of San Diego, California.

2. That the boundary of the proposed district of lands to be assessed to pay the costs and expenses of said contemplated improvement is shown upon that certain plat on file in the office of the City Clerk of said City under Document No. 319352. Reference is hereby made to said plat for a particular description of such district.

3. That said proposed improvement and said proposed assessment is to be done and made under the provisions of that certain act of the legislature of California commonly known and designated as the "Improvement Act of 1911" (Statutes of 1911, p. 730), and amend

ments thereto.

4. That, after considering the preliminary report of the City Engineer thereon and having determined the above matters, the initial view of this Council is that the said contemplated improvement is one in which the probable assessments will not exceed the limitations set up by the "Special Assessment, Investigation, Limitation and Majority Protest

Act of 1931."

BE IT FURTHER RESOLVED, that the City Clerk of said City of San Diego be, and he is hereby authorized and directed to mail, prepaid, post cards, each with an addressed reply post card attached thereto, with the return postage thereon guaranteed, giving notice of said contemplated action, by addressing and mailing said cards to each person to whom land in the proposed assessment district is assessed on the last equalized County Assessment Roll, at his address as shown upon such roll, and to any person, whether owner in fee or having a lien upon, or legal or equitable interest in any land within said proposed district, who has filed his name and address and the designation of the land in which he is interested with the said City Clerk. Said return post card as sent out shall be addressed to the City Clerk of San Diego; said Clerk shall file his affidavit of mailing such notices and must include therein a list of the names and addresses to whom such notices were sent, all in manner and form as provided by law.

Passed and adopted by the said Council of the said City of San Diego, California,

this 9th day of April, 1940, by the following vote, to-wit:

YEAS-Councilmen: Simpson, Weggenman, Housh, Fish, Knox, Flowers and Mayor Benbough

NAYS-Councilmen: None ABSENT-Councilmen: None

ATTEST P.J.BENBOUGH
Mayor of the City of San Diego, California
FRED W. SICK

(SEAL)

City Clerk of the City of San Diego, California
By AUGUST M. WADSTROM

Deputy.

I HEREBY CERTIFY that the above and foregoing resolution was passed by the Council of the said City of San Diego, at the time and by the vote, above stated.

(SEAL)

FRED W. SICK
City Clerk of the City of San Diego, California
By AUGUST M. WADSTROM

Deputy.

R E S O L U T I O N NO. 71172 RELATING TO PROPOSED ASSESSMENT FOR IMPROVEMENTS IN PORTIONS OF 41ST STREET, AND BROADWAY.

BE IT RESOLVED by the Council of the City of San Diego; California, that it contemplates the passage of a resolution of intention to make certain improvements for which an assessment will be levied, and that it is hereby determined as follows:

1. That the proposed improvement consists of the installation of a water main and appurtenances and fire hydrant and appurtenances in 41ST STREET, between the south line of Hilltop Drive and the south line of Broadway; and BROADWAY, between the west line of 41st Street and the west line of 42nd Street, in the City of San Diego, California.

Street and the west line of 42nd Street, in the City of San Diego, California.

2. That the boundary of the proposed district of lands to be assessed to pay the costs and expenses of said contemplated improvement is shown upon that certain plat on file in the office of the City Clerk of said City under Document No. 319310. Reference is hereby made to said plat for a particular description of such district.

3. That said proposed improvement and said proposed assessment is to be done and made under the provisions of that certain act of the legislature of California commonly known and designated as the "Improvement Act of 1911" (Statutes of 1911, p. 730), and amend-

ments thereto.

4. That, after considering the preliminary report of the City Engineer thereon and having determined the above matters, the initial view of this Council is that the said contemplated improvement is one in which the probable assessments will not exceed the limitations set up by the "Special Assessment, Investigation, Limitation and Majority Protest Act of 1931."

BE IT FURTHER RESOLVED, that the City Clerk of said City of San Diego be, and he is hereby authorized and directed to mail, prepaid, post cards, each with an addressed reply post card attached thereto; with the return postage thereon guaranteed, giving notice of said contemplated action, by addressing and mailing said cards to each person to whom land in the proposed assessment district is assessed on the last equalized County Assessment Roll, at his address as shown upon such roll, and to any person, whether owner in fee or having a lien upon, or legal or equitable interest in any land within said proposed district, who has filed his name and address and the designation of the land in which he is interested with the said City Clerk. Said return post card as sent out shall be addressed to the City Clerk of San Diego; said Clerk shall file his affidavit of mailing such notices and must include therein a list of the names and addresses to whom such notices were sent, all in manner and form as provided by law.

Passed and adopted by the said Council of the said City of San Diego, California,

this 9th day of April, 1940, by the following vote, to-wit:

YEAS-Councilmen: Simpson, Weggenman, Housh, Fish, Knox, Flowers and Mayor Benbough

NAYS-Councilmen: None

ABSENT-Councilmen: None.

ATTEST: P.J.BENBOUGH Mayor of the City of San Diego, California

(SEAL)

FRED W. SICK City Clerk of the City of San Diego, California

By AUGUST M. WADSTROM Deputy.

I HEREBY CERTIFY that the above and foregoing resolution was passed by the Council of the said City of San Diego, at the time and by the vote, above stated.

(SEAL)

FRED W. SICK City Clerk of the City of San Diego, California By AUGUST M. WADSTROM

Deputy.

RESOLUTION NO. 71173 RESOLUTION AUTHORIZING THE EXECUTION OF A LEASE OF CER-TAIN LANDS OWNED BY THE CITY OF SAN DIEGO WITH CLETO VEDOVA.

WHEREAS, Cleto Vedova, of Santa Ysabel, California, is desirous of leasing certain lands owned by the City of San Diego, hereinafter described, for stock grazing and agricultural purposes; and

> WHEREAS, the lands proposed to be leased are described as follows: All that certain real property situated in the County of San Diego, State of

California; particularly described as follows, to-wit:

The southeast quarter of the southeast quarter of Section 16; east half of the northeast quarter of Section 17; east half, the southwest quarter, the south half of the northwest quarter and the northwest quarter of the northwest quarter of Section 21; the southeast quarter, the southwest quarter of the northwest quarter and the northwest quarter of the southwest quarter of Section 22; the southwest quarter of the northwest quarter of Section 26; the north half of the southwest quarter, the northwest quarter of the southeast quarter and the north half of Section 27; the northeast quarter of the southeast quarter and the north half of Section 28; all in Township 12 south, Range 2 east, S.B.B.M.; also, all that land lying below contour elevation 2113 feet, U.S.G. Survey datum within the following described tracts; the northeast quarter of the northwest quarter of Section 21; the southeast quarter of the southwest quarter of Section 22; the northeast quarter of the southwest quarter, the west half of the southeast quarter and the southeast quarter of the southeast quarter of Section 28, Township 12 south, Range 2 east, S.B.B.M.; being 1845 acres of land, more or less; EXCEPTING therefrom all public roads, highways and easements; and

WHEREAS, said lands are not at present being put to any productive use by the City, and the leasing of the same will provide some revenue not otherwise obtainable there-

from; and

WHEREAS, the Auditor and Comptroller of said City has appraised the value of said lands at the sum of \$19,700.00; NOW, THEREFORE,

BE IT RESOLVED by the Council of the City of San Diego, as follows:

That the City Manager of said City be, and he is hereby authorized and empowered to execute a lease with Cleto Vedova, of Santa Ysabel, California, for said above described lands for a period of five (5) years, commencing on the 10th day of April, 1940, and ending on the 9th day of April, 1945, at a rental of three hundred eighty dollars (\$380.00) per year, payable annually in advance; the form of which said lease is attached hereto and made a part of this resolution. Presented by: F.A.RHODES

Approved as to form by J.H.McKINNEY

LEASE THIS AGREEMENT OF LEASE, made and entered into this day of , 1940, by and between THE CITY OF SAN DIEGO, a municipal corporation of the County of San Diego, State of California, hereinafter designated as the Lessor, acting by and through the City Manager of said City, and CLETO VEDOVA, of Santa Ysabel, California, hereinafter designated as the Lessee, WITNESSETH:

That the Lessor, for and in consideration of the payment of the rents to be paid by the Lessee, as hereinafter set forth, and in consideration of the covenants of the Lessee hereinafter set out and their faithful performance by such Lessee, and upon and subject to the terms, conditions and reservations herein set forth, hereby demises and leases unto the Lessee that certain real property situated in the County of San Diego, State of California,

particularly described as follows, to-wit:

The southeast quarter of the southeast quarter of Section 16; east half of the northeast quarter of Section 17; east half, the southwest quarter, the south half of the northwest quarter and the northwest quarter of the northwest quarter of Section 21; the southeast quarter, the southwest quarter of the northwest quarter and the northwest quarter of the southwest quarter of Section 22; the southwest quarter of the northwest quarter of Section 26; the north half of the southwest quarter, the northwest quarter of the southeast quarter and the north half of Section 27; the northeast quarter of the southeast quarter and the north half of Section 28; all in Township 12 south, Range 2 east, S.B.B.M.; also, all that land lying below contour elevation 2113 feet, U.S.G. Survey datum within the following described tracts; the northeast quarter of the northwest quarter of Section 21; the southeast quarter of the southwest quarter of Section 22; the northeast quarter of the southwest quarter, the west half of the southeastquarter and the southeast quarter of the southeast quarter of Section 28, Township 12 south, Range 2 east, S.B.B.M.; being 1845 acres of land, more or less.

EXCEPTING therefrom all public roads, highways and easements.

And subject, also, to all easements, encumbrances and liens of every kind, nature

and description whatsoever, against or in respect to said property.

TO HAVE AND TO HOLD the said premises and each and every parcel thereof unto the _ day of said Lessee, for a period of five (5) years, commencing on the , 1945, at a yearly rental of three hundred eighty and ending on the ____ day of & dollars (\$380.00), payable yearly in advance.

In consideration of the premises the Lessee agrees with the Lessor as follows: (a) That the Lessee will pay the said rental promptly at the times when the same

shall become payable, as above provided;

(b) That the Lessee will use the land for agricultural and/or stock grazing purposes only; and that Lessee will cultivate the lands and care for the same and the crops thereon according to the rules of good husbandry; that Lessee will at all times, and at Lessee's own cost and expense, protect and keep the buildings and other improvements and all personal property located on said premises in good repair and condition; that Lessee will not commit any waste or damage, or suffer any such to be committed upon the said premises, or respecting any of the buildings, improvements or personal property thereon;

(c) That the Lessee will not permit sheep to pasture or graze upon said land; (d) That the Lessee will construct such stock-proof fences as may be required, at his own expense; such fences to become the property of the Lessor upon the termination

(e) Lessor reserves the right to make engineering investigations, core drillings, tunneling, test pits or any work incidental to the proper determination of dam location

and formation of bedrock material;

(f) Lessor reserves all timber, sand, gravel, oil and mineral rights in and on said premises herein leased, and shall always have the right of ingress and egress at all times on said demised premises for the purpose of exercising said reserved rights;

(g) That Lessee will fully and faithfully keep and observe each and all of the terms and conditions of said lease to be kept or observed, and upon the expiration of the term, or the earlier termination thereof, Lessee will surrender the demised premises, together with all improvements thereon, and each and every part thereof, without demand or notice! and in as good condition as the same are in at the time of the execution of this lease, wear and tear and damage by the elements excepted;

(h) That the Lessor shall have the right to enter said lands for inspection, for the purpose of water development, and/or the right to cancel this lease in the event the Lessor deems the use of the land necessary for water development; provided, however, that the Lessor shall, as a condition to the exercise of said right of termination, give to the

Lessee at least sixty (60) days! notice of Lessor's intention so to do;

(i) The Lessee shall not have the right to make, or suffer to be made, any alteration in said premises, or of any buildings or improvements thereon, without first obtaining, in each instance, the written consent thereto by the Lessor, nor shall the Lessee have the right to underlet said premises, or any part thereof, or to assign this lease, without first obtaining, in each instance, the written consent thereto by the Lessor.

It is agreed that if any default shall be made by the Lessee in the payment of any rent, promptly when the same shall become due, according to the terms hereof, or in respect to the performance or observance of any covenant, term or conditition of this lease to be kept or observed by the Lessee, the Lessor shall have the right to terminate this lease and to enter upon said premises and take possession of the same, and of each and every part thereof, and the Lessee shall peaceably surrender full possession of said premises to the Lessor.

It is understood and agreed that a waiver by the Lessor of any default hereunder shall not be considered nor held to be a waiver of any subsequent or other default, and also that consent to the subletting of said premises, or any part thereof, or to the assignment of this lease, shall not be construed or considered as a consent to any other or subsequent subletting or assignment.

It is further understood and agreed that if the Lessee shall make default in the performance of any of the terms, conditions or covenants of this lease by the Lessee to be kept, observed or performed, Lessee will in such case pay to the Lessor the expenses and costs incurred by the Lessor in any action which may be commenced by the Lessor based on, or arising out of, any such default.

IN WITNESS WHEREOF, this lease is executed by the City of San Diego, acting by and through the City Manager of said City, under and pursuant to Resolution No. the Council authorizing such execution, and the said Lessee has hereunto subscribed his name the day and year first hereinabove written.

THE CITY OF SAN DIEGO, Lessor. ____City Manager.

I hereby approve the form of the foregoing Lease, this __day_of April, 1940. City Attorney.

Deputy City Attorney Ву Passed and adopted by thesaid Council of the said City of San Diego, California, this 9th day of April, 1940, by the following vote, to-wit: YEAS-Councilmen: Simpson, Weggenman, Housh, Fish, Knox, Flowers and Mayor Benbough

NAYS-Councilmen: None ABSENT-Councilmen: None

> ATTEST: P.J.BENBOUGH Mayor of the City of San Diego, California FRED W. SICK City Clerk of the City of San Diego, California By AUGUST M. WADSTROM

(SEAL) -

I HEREBY CERTIFY that the above and foregoing resolution was passed by the Council of the said City of San Diego, at the time and by the vote, above stated.

FRED W. SICK (SEAL)

City Clerk of the City of San Diego, California By AUGUST M. WADSTROM

RESOLUTION NO. 71174

WHEREAS, the City Manager has reported that the work undertaken by Charles Reiffel and George Rhone, under their agreement with the City, dated the 15th day of December, 1939, to execute and install three murals in the City Council Chamber, has been satisfactorily completed in accordance with said agreement, and the acceptance of said murals is recommended by the Manager; NOW, THEREFORE,

BE IT RESOLVED by the Council of the City of San Diego, as follows:

That the three murals executed and installed by Charles Reiffel and George Rhone in the Council Chamber of the San Diego City and County Administration Building, be, and the

same are hereby accepted.

BE IT FURTHER RESOLVED, that the consideration provided in said agreement, to-wit, the sum of \$625.00, heretofore provided for said purposes, be paid forthwith to said Charles Reiffel and George Rhone. Presented by: F.A.RHODES

Approved as to form by: H.B.DANIEL

Passed and adopted by the said Council of the said City of San Diego, California, this 9th day of April, 1940, by the following vote, to-wit: YEAS-Councilmen: Simpson, Housh, Knox, Flowers and Mayor Benbough NAYS-Councilmen: Weggenman and Fish

ABSENT-Councilmen: None

ATTEST: P.J.BENBOUGH Mayor of the City of San Diego, California FRED W. SICK City Clerk of the City of San Diego, California By AUGUST M. WADSTROM

Deputy.

(SEAL)

I HEREBY CERTIFY that the above and foregoing resolution was passed by the Council of the said City of San Diego, at the time and by the vote, above stated.

(SEAL)

FRED W. SICK City Clerk of the City of San Diego, California By AUGUST M. WADSTROM

Deputy.

RESOLUTION NO. 71175

BE IT RESOLVED by the Council of the City of San Diego, as follows: Resolution 71003, accepting the first two murals executed by Charles Reiffel and George Rhone and installed in the Council Chamber, and authorizing the City Manager to amend the contract therefor to provide payment of two thirds of the contract price, adopted by the Council on April 2, 1940, be, and the said resolution is hereby repealed.

RESOLUTION NO. 71176

BE IT RESOLVED by the Council of the City of San Diego, as follows: That the bills submitted by the San Diego City and County Convention Bureau, in the sum of \$69.86, be and they are hereby approved for payment, as recommended by the City Manager under date of April 4th, 1940; and
BE IT FURTHER RESOLVED, that a requisition be and it is hereby authorized to be

drawn on the Advertising and Publicity Fund of the City of San Diego for said amount.

RESOLUTION NO. 71177

BE IT RESOLVED by the Council of the City of San Diego, as follows: That the deed of Tom J. Allen and Annie S. Allen, executed in favor of the City of San Diego, bearing date March 29, 1940, conveying to said City an easement and right of way for street purposes through, along and across a portion of Lot 2 of Subdivision of Block 12 of New Roseville, according to the Map thereof No. 864, filed for record in the office of the County Recorder of San Diego County, California, be, and the same is hereby accepted on the conditions therein expressed; and the land therein conveyed is hereby set aside and dedicated to the public use as and for a public street, and the same is hereby named SCOTT STREET;

And the City Clerk of said City is hereby authorized and directed to file the said deed of record in the office of the County Recorder of San Diego County, California, together with a certified copy of this resolution.

RESOLVED by the Council of the City of San Diego, as follows: That any liability under the bond of Robert C. Klingenberg executed by the said Robert C. Klingenberg and the National Automobile Insurance Company to the City of San Diego, dated March 28, 1938, for any acts of said Robert C. Klingenberg in the performance of his duty as Starter and Caddy Master, Also Acting as Assistant and Relief Cashier, Golf Course, on and after March 28, 1939, be considered as not covered by the terms of said bond; and that from and after said date of March 28, 1939, said National Automobile Insurance Company as surety, be released from future liability for any act committed by the said Robert C. Klingenberg subsequent to said date. Approved as to form: J.H.McKINNEY.

RESOLUTION NO. 71179

BE IT RESOLVED by the Council of the City of San Diego, as follows: There is hereby referred to the City Manager for recommendation the matter of including in Ordinance No. 1786 entitled "An Ordinance regulating bathing, swimming, surf board riding and rowing in the City of San Diego, and providing a penalty for the violation hereof", the regulation of canoes, small sail boats and small power boats, and to make a recommendation on the size of the boats to be regulated.

I HEREBY CERTIFY that the above and foregoing is a full, true and correct copy of Resolutions Nos. 71137 to 71179 inclusive of the Resolutions of the City of San Diego, Cali fornia, as passed and adopted by the Council of said City on the 9th day of April, 1940. FRED W. SICK

City Clerk of the City of San Diego, California.

By Helen m. Willia Deputy.

RESOLUTION NO. 71180 BE IT RESOLVED by the Council of the City of San Diego, as follows: That the protest of Harry W. Horton, filed in the office of the City Clerk on March 27, 1940, under Document No. 319264, and the verbal protests of Clarence A. Parr, William J. Medusky, Amelia Salazar, against the Engineer's estimate on the cost for the proposed work of improving the ALLEY IN BLOCK "C" ALTADENA between the north line of Thorn Street and the south line of Upas Street; and the northerly 30 feet of THORN STREET between the southerly prolongation of the west line of the Alley in said Block C, Altadena, and a line parallel to and distant 25 feet easterly of the southerly prolongation of said west line, be and they are hereby denied.

R E S O L U T I O N NO. 71181
BE IT RESOLVED by the Council of the City of San Diego, as follows: That protests against certain sections of the proposed food handling ordinance be and they are hereby denied.

 $$\rm R$ E S 0 L U T I 0 N NO. 71182 BE IT RESOLVED by the Council of the City of San Diego, as follows: Permission is hereby granted to Florence B. King, 4213 - 36th Street to construct an addition to a bedroom on Lot 21 and north 5 feet of Lot 22 Block 34 Teralta, with a side yard of 2 feet, a rear yard of 15 feet and a lot coverage of 50 per cent. Variance to the restrictions of Section 8a of Ordinance No. 8924 as amended be and it is hereby granted on the property mentioned above.

R E S O L U T I O N NO. 71183
BE IT RESOLVED by the Council of the City of San Diego, as follows: An extension of sixty days time is hereby granted to J.W.Anderson, 3281 Wightman Street, from April 9, 1940, to erect three single-family residences on Lots 27 and 28 Tract 1353 Normal Heights, as petitioned for by Kenneth L. Mark. Variance to the restrictions of Ordinance No. 12989, as granted by Resolution No. 70574, is hereby granted for sixty days time from April 9, 1940.

RESOLUTION NO. 71184 BE IT RESOLVED by the Council of the City of San Diego, as follows: Permission is hereby granted to A.M.Houston, 3511 Bancroft Street, to conduct an auto court consisting of sixteen units on Lot 13 (except the north fifty feet) Granada Tract.

R E S O L U T I O N NO. 71185
BE IT RESOLVED by the Council of the City of San Diego, as follows: Permission is hereby granted to The M. Hall Company, 953 - 8th Avenue, by L.H. Fish, to construct three single-family residences on Lot 2 Block 508 Old San Diego, in Zone R-1; each residence to be on a parcel of ground 58-1/3 feet wide by 225 feet deep. This permission is granted on the conditions that the owner grant the City an easement of five feet to widen Juan Street, and that a fifteen-foot setback be maintained from the new street line.

Variance is hereby granted on the property mentioned above, to the provisions of Ordinance No. 12990.

RESOLUTION NO. 71186 BE IT RESOLVED by the Council of the City of San Diego, as follows: Permission is hereby granted to James A. and Clara C. Considine, 4021 Dove Street to erect a private garage sixty feet from the front property line on Lot 6 Reynard Hills in an R-4 Zone, with a side yard of 1 foot, a rear yard of 10 feet and a lot coverage of 50 per as cent.

Variance to the restrictions of Section 8a of Ordinance No. 8924 as amended, is hereby granted on the property mentioned above.

R E S O L U T I O N NO. 71187
BE IT RESOLVED by the Council of the City of San Diego, as follows: The City Manager is hereby requested to invite Mr. Winston Updegraf, Managing Editor of Western City, 458 South Spring Street, Los Angeles, to come to San Diego for the purpose of giving the City information on disposal plants, and to arrange a date for the meeting.

RESOLUTION NO. 71188 BE IT RESOLVED by the Council of the City of San Diego, as follows: The petition of H.I.Bailar, 2801 University Avenue, for the establishment of angle parking in the 2800 block on University Avenue be, and it is hereby denied.

RESOLUTION NO.71189 BE IT RESOLVED by the Council of the City of San Diego, as follows: The petition of Ratliff Dancing Academy and Associated Arts, 1106 Broadway, by Victor H. Ratliff, for a loading and unloading zone at the address mentioned, is hereby denied.

RESOLUTION NO. 71190 BE IT RESOLVED by the Council of the City of San Diego, as follows: The petition of J. Sweet, 903 West "G" Street, for the installation of a boulevard stop sign at Presidio Drive, Marilouise Way and Arista Drive in Presidio Hills be, and it is hereby denied.

R E S O L U T I O N NO. 71191 BE IT RESOLVED by the Council of the City of San Diego, as follows: The City Manager is hereby authorized and directed to cause to be painted a loading and unloading zone at 802 B Street, to serve the Mission Bell Market.

RESOLUTION NO. 71192 BE IT RESOLVED by the Council of the City of San Diego, as follows: The request of C.P.Sweetser, 2541 C Street, for a loading zone of twenty feet on the east side of Fourth Avenue north of Island Avenue, be and it is hereby denied.

RESOLUTION NO. 71193 BE IT RESOLVED by the Council of the City of San Diego, as follows: The City Manager is hereby authorized and directed to cause to be painted a fifty foot passenger zone at 7909 Herschel Street, La Jolla, as a passenger loading and unloading zone and for baggage loading for use of Pacific Greyhound Lines, 1st and Broadway, San Diego.

RESOLUTION NO. 71194 BE IT RESOLVED by the Council of the City of San Diego, as follows: The City Manager is hereby authorized to cause to bepainted a twenty seven foot loading and unloading zone at 941 Seventh Avenue and to paint out the existing zone at 915 Seventh Avenue.

RESOLUTION NO. 71195 BE IT RESOLVED by the Council of the City of San Diego, as follows: Mayor P.J. Benbough is hereby requested to arrange a conference with the Council and the Traffic Commission regarding the Traffic Commission's recommendation to abolish loading zones in central traffic district and the installation of new zones.

RESOLUTION OF AWARD NO. 71196

.NILE STREET

RESOLVED, that the Council of the City of San Diego, California, having in open session on the 2nd day of April, 1940, opened, examined and publicly declared all sealed proposals or bids for the following work to be done and improvement to be made in said City to-wit:

All the street work and improvement described in Resolution of Intention No. 70748, adopted by the Council on February 6, 1940, and on file in the office of the City Clerk of said City for the grading, paving and otherwise improving of NILE STREET, in the City of San Diego, California, within the limits and as particularly described in said Resolution of Intention.

For a particular description of the work reference is hereby made to said

Resolution of Intention.

The costs and expenses of said work and improvement are to be assessed upon the district which is more particularly described in said Resolution of Intention.

The said Council determined that serial bonds extending over a period ending nine years from the second day of January next succeeding the fifteenth day of the next October following their date, bearing interest at the rate of six per cent. per annum, shall be issued to represent assessments of twenty-five dollars or more for the expenses of said work and improvement, as provided by the Improvement Act of 1911, and amendments thereto.

For further particulars, reference is hereby made to said Resolution of Intention Said Council hereby rejects all of said proposals or bids, except the next herein mentioned, and hereby awards the contract for said work or improvement to the lowest, regular responsible bidder, to-wit: To V.R.DENNIS, an individual doing business under the firm name and style of V.R.DENNIS CONSTRUCTION COMPANY, at the prices named in his bid, for said work, on file in the office of the Clerk of said City of San Diego, to-wit:

Excavation, per cubic yard, \$

and appurtenances, laid, per lineal foot, . . . \$ 2.00
Reconstruction of curb inlet, as shown on the plans,
complete, for the sum of, \$100.00
The City Clerk of said City is hereby directed to cause a notice of this award to be published twice in the San Diego Union, a daily newspaper published and circulated in said City, and hereby designated for that purpose by said Council.

Passed and adopted by the said Council of the said City of San Diego, California,

this 16th day of April, 1940, by the following vote, to-wit:

YEAS-Councilmen: Simpson, Weggenman, Housh, Fish, Knox, Flowers and Mayor Benbough NAYS-Councilmen: None

ABSENT-Councilmen: None

ATTEST: P.J.BENBOUGH Mayor of the City of San Diego, California, FRED W. SICK City Clerk of the City of San Diego, California By AUGUST M. WADSTROM

(SEAL)

I HEREBY CERTIFY that the above and foregoing resolution was passed by the Council of the said City of San Diego, at the time and by the vote, above stated. FRED W. SICK

City Clerk of the City of San Diego, California By AUGUST M. WADSTROM

Deputy.

RESOLUTION OF AWARD NO. 71197 TALMADGE PARK LIGHTING DISTRICT NO. 3

RESOLVED, that the Council of the City of San Diego, California, having in open session on the 9th day of April, 1940, opened, examined and publicly declared all sealed proposals or bids offered for doing the following work, to-wit:

The furnishing of electric current for the lighting of the ornamental street

lights located on:

44TH STREET, between the southerly line of Talmadge Park Unit 3 and its termination in Highland Avenue: HIGHLAND AVENUE, between the southerly line of Talmadge Park Unit 3 and its termina-

tion in 44th Street;

45TH STREET, between the northerly line of Monroe Avenue and the southerly line of Lot 464, Talmadge Park Unit 3;

MAX DRIVE, for its entire length;

MONROE AVENUE, between Fairmount Avenue and 47th Street:

47TH STREET, between Monroe Avenue and the northerly line of Talmadge Park Unit 3 NORMA DRIVE, for its entire length;

CONSTANCE DRIVE, for its entire length; NATALIE DRIVE, for its entire length; and

ADAMS AVENUE, between Natalie Drive and the easterly line of Talmadge Park Unit No. 3, produced southerly.

Such furnishing of electric current shall be for a period of one year from and

including April 1, 1940, to-wit, to and including March 31, 1941. All of said work shall be done strictly in accordance with the plans and specifications contained in the report of the City Engineer of said City, being document entitled, "Engineer's Report and Assessment for Talmadge Park Lighting District No. 3," filed Febru-

ary 3, 1940, in the office of the City Clerk of said City.

Said Council hereby rejects all of said proposals or bids, except the next herein mentioned, and hereby awards the contract for said work to the lowest responsible bidder, to-wit: To: SAN DIEGO CONSOLIDATED GAS & ELECTRIC COMPANY, at the prices specified in its bid for said work, on file in the office of the Clerk of said City of San Diego, to-wit: ONE THOUSAND THIRTY-THREE AND 20/100 DOLLARS (\$1,033.20).

And said Council does hereby require and fix the sum of TWO HUNDRED FIFTY-NINE DOLLARS (\$259.00) as the penal sum of the undertaking to be given for the faithful performance of the contract for the doing of said work.

The Clerk of said City of San Diego is hereby directed to serve written notice upon the said SAN DIEGO CONSOLIDATED GAS & ELECTRIC COMPANY, the bidder depositing the said lowest responsible bid, that the contract has been awarded to said bidder, for the doing of said work.

AND BE IT FURTHER RESOLVED, that a majority of the members of the Council of said City of San Diego be, and they are, authorized and directed to enter into said contract with said SAN DIEGO CONSOLIDATED GAS & ELECTRIC COMPANY on behalf of said City of San Diego. Passed and adopted by the said Council of the said City of San Diego, California,

this 16th day of April, 1940, by the following vote, to-wit:

YEAS-Councilmen: Simpson, Weggenman, Housh, Fish, Knox, Flowers and Mayor Benbough

NAYS-Councilmen: None

ABSENT-Councilmen: None

ATTEST: P.J.BENBOUGH Mayor of the City of San Diego, California

FRED W. SICK

(SEAL)

City Clerk of the City of San Diego, California By AUGUST M. WADSTROM

Deputy. I HEREBY CERTIFY that the above and foregoing resolution was passed by the Council of the said City of San Diego, at the time and by the vote, above stated.

(SEAL)

FRED W. SICK City Clerk of the City of San Diego, California By AUGUST M. WADSTROM

Deputy.

RESOLUTION OF AWARD NO. 71198

TALMADGE PARK LIGHTING DISTRICT NO.4 RESOLVED, that the Council of the City of San Diego, California, having in open

session on the 9th day of April, 1940, opened, examined and publicly declared all sealed proposals or bids offered for doing the following work, to-wit:

The furnishing of electric current for the lighting of the ornamental street lights located on:

JEAN DRIVE, for its entire length;

ADAMS AVENUE, between the westerly and the easterly lines of Talmadge Park Estates; MADISON AVENUE, between the westerly and the easterly lines of Talmadge Park Es-

tates;

MONROE AVENUE, between the westerly and the easterly lines of Talmadge Park Es-

tates;

47TH STREET, between the south line of Talmadge Park Estates and Adams Avenue; EUCLID AVENUE, between the south line of Talmadge Park Estates and Adams Avenue; 48TH STREET, between the south line of Talmadge Park Estates and Adams Avenue; ESTRELLA AVENUE, between the south line of Talmadge Park Estates and Adams Avenue 49TH STREET, between the south line of Talmadge Park Estates and Adams Avenue;

MIRACLE DRIVE, for its entire length; and LORRAINE DRIVE, for its entire length.

Such furnishing of electric current shall be for a period of one year from and

including April 1, 1940, to-wit, to and including March 31, 1941.

All of said work shall be done strictly in accordance with the plans and specifications contained in the report of the City Engineer of said City, being document entitled, "Engineer's Report and Assessment for Talmadge Park Lighting District No. 4," filed February 3, 1940, in the office of the City Clerk of said City.

Said Council hereby rejects all of said proposals or bids, except the next herein mentioned, and hereby awards the contract for said work to the lowest responsible bidder, to-wit: To SAN DIEGO CONSOLIDATED GAS & ELECTRIC COMPANY, at the prices specified in its bid for said work, on file in the office of the Clerk of said City of San Diego, to-wit: EIGHT HUNDRED NINETY-SEVEN AND 60/100 DOLLARS (\$897.60).

And said Council does hereby require and fix the sum of TWO HUNDRED TWENTY-FIVE DOLLARS (\$225.00) as the penal sum of the undertaking to be given for the faithful perform-

ance of the contract for the doing of said work.

The Clerk of said City of San Diego is hereby directed to serve written notice upon the said SAN DIEGO CONSOLIDATED GAS & ELECTRIC COMPANY, the bidder depositing the said lowest responsible bid, that the contract has been awarded to said bidder, for the doing of said work.A

AND BE IT FURTHER RESOLVED, that a majority of the members of the Council of said City of San Diego be, and they are, authorized and directed to enter into said contract with said SAN DIEGO CONSOLIDATED GAS & ELECTRIC COMPANY on behalf of said City of San Diego.

Passed and adopted by the said Council of the said City of San Diego, California,

this 16th day of April, 1940, by the following vote, to-wit: YEAS-Councilmen: Simpson, Weggenman, Housh, Fish, Knox, Flowers and Mayor Benbough

NAYS-Councilmen: None ABSENT-Councilmen: None

ATTEST: P.J.BENBOUGH Mayor of the City of San Diego, California.

(SEAL)

FRED W. SICK City Clerk of the City of San Diego, California By AUGUST M. WADSTROM

Deputy. I HEREBY CERTIFY that, the above and foregoing resolution was passed by the Council of the said City of San Diego, at the time and by the vote, above stated. FRED W. SICK

(SEAL)

City Clerk of the City of San Diego, California By AUGUST M. WADSTROM

Deputy.

RESOLUTION ORDERING WORK NO. 71199

ALLEY BLOCK 152, MISSION BEACH. RESOLVED, by the Council of the City of San Diego, California, that the public interest and convenience require the work hereinafter described to be done, and therefore the said Council hereby orders the following work to be done and improvement to be made in said City, to-wit:

All the street work and improvement described in Resolution of Intention No. 70962, adopted by the Council on March 12, 1940, and on file in the office of the City Clerk of said City for the grading, paving and otherwise improving of the ALLEY IN BLOCK 152, MISSION BEACH, in the City of San Diego, California, within the limits and as particularly described in said Resolution of Intention.

For a particular description of the work reference is hereby made to said Resolution of Intention.

The costs and expenses of said work and improvement are to be assessed upon the district which is more particularly described in said Resolution of Intention.

The said Council determined that serial bonds extending over a period ending nine years from the second day of January next succeeding the fifteenth day of the next October following their date, bearing interest at the rate of six per cent per annum, shall be issued to represent assessments of twenty-five dollars or more for the expenses of said work and improvement, as provided by the Improvement Act of 1911, and amendments thereto. For further particulars, reference is hereby made to said Resolution of Intention.

The City Clerk of said City is hereby directed to post conspicuously for five (5) days, on or near the Council chamber door of the said Council, in the manner and form required by law, a notice, with specifications, together with a copy of the prevailing wage adopted by Resolution No. 70927, adopted on the 5th day of March, 1940, all of which is more particularly set forth in the Resolution of Intention, inviting sealed proposals or bids for doring the work ordered; and said Clerk is hereby directed to publish twice in the San Diego Union a daily newspaper published and circulated in said City, and hereby designated for that purpose by said Council a notice inviting such proposals for doing the said work, and referring to the specifications and prevailing wage schedule posted or on file.

Passed and adopted by the said Council of the said City of San Diego, California,

this 16th day of April, 1940, by the following vote, to-wit:

YEAS-Councilmen: Simpson, Weggenman, Housh, Fish, Knox, Flowers and Mayor Benbough

NAYS-Councilmen: None ABSENT-Councilmen: None

> ATTEST: P.J.BENBOUGH Mayor of the City of San Diego, California. FRED W. SICK

(SEAL)

City Clerk of the City of San Diego, California By AUGUST M. WADSTROM

I HEREBY CERTIFY that the above and foregoing resolution was passed by the Council of the said City of San Diego, at the time and by the vote, above stated. FRED W. SICK

(SEAL)

City Clerk of the City of San Diego, California By AUGUST M. WADSTROM

Deputy.

RESOLUTION NO. 71200 DIRECTING NOTICE INVITING SEALED PROPOSALS. MISSION BEACH LIGHTING DISTRICT NO. 1.

BE IT RESOLVED by the Council of the City of San Diego, California, as follows: That the City Clerk of the City of San Diego, California, be, and he hereby is, directed to publish for two days, in the newspaper hereinafter designated, in the manner and form required by law, notice inviting sealed proposals or bids for doing all of the following work, to wit:

The furnishing of electric current for the lighting of the street lamps on bracket arms attached to the poles between the street railway tracks on MISSION BOULEVARD, between the southerly line of Ventura Place and the southerly line of Pacific Beach Drive, in the City of San Diego, California; together with the maintenance of said bracket arms, wires and lamps on said Mission Boulevard, within the limits above mentioned. Such furnishing of elect ric current and such maintenance of appliances shall be for a period of one year from and in cluding May 15, 1940, to-wit, to and including May 14, 1941.

All of said work shall be done strictly in accordance with the plans and specifications contained in the report of the City Engineer of said City, being document entitled, "Engineer's Report and Assessment for Mission Beach Lighting District No. 1," filed February 28, 1940, in the office of the City Clerk of said City.

That the SAN DIEGO UNION, a daily newspaper, published and circulated and of general circulation in said City of San Diego, is hereby designated as the newspaper in which said notice inviting sealed proposals for doing the said work, shall be published, in the manner and form, and by the persons required by law.

Passed and adopted by the said Council of the said City of San Diego, California,

this 16th day of April, 1940, by the following vote, to-wit:

YEAS-Councilmen: Simpson, Weggenman, Housh, Fish, Knox, Flowers and Mayor Benbough NAYS-Councilmen: None

ABSENT-Councilmen: None

ATTEST: P.J.BENBOUGH Mayor of the City of San Diego, California FRED W. SICK City Clerk of the City of San Diego, California By AUGUST M. WADSTROM

(SEAL)

I HEREBY CERTIFY that the above and foregoing resolution was passed by the Council of the said City of San Diego, at the time and by the vote, above stated. FRED W. SICK

(SEAL)

City Clerk of the City of San Diego, California By AUGUST M. WADSTROM

Deputy.

RESOLUTION NO. 71201 APPOINTING TIME AND PLACE FOR HEARING PROTESTS, AND DIRECTING CLERK TO GIVE NOTICE OF SAID HEARING. LOMA PORTAL LIGHTING DISTRICT NO. 1.

WHEREAS, the City Engineer of the City of San Diego, California, having made and filed on the 12th day of April, 1940, with the Clerk of the Council of said City of San Diego, a report, in writing, as required by Resolution of Intention No. 71075, adopted by said Council on the 26th day of March, 1940, and on file in the office of the City Clerk of said City, and said Clerk having presented the said report to said Council for consideration and said report appearing in all particulars to be in the form and substance required by law NOW, THEREFORE,

BE IT RESOLVED by the Council of the City of San Diego, as follows: That Tuesday, the 14th day of May, 1940, at 10:00 o'clock in the fore noon of said day, and the Council Chamber on the third floor of the City Hall, in said City of San Diego, be, and the same hereby are, appointed as the time and place for hearing protests in relation to the following proposed improvement, to-wit:

The furnishing of electric current for the lighting of the ornamental street lights located on the following streets, in the City of San Diego, California, to-wit:

At the intersection of LOCUST STREET with Curtis Street, Dumas Street, Elliott Street, Freeman Street, Goldsmith Street, Homer Street, Ibsen Street, James Street and Kings

Át the intersection of EVERGREEN STREET with Curtis Street, Dumas Street, Elliott Street, Freeman Street, Goldsmith Street, Homer Street, Ibsen Street, James Street and Kings ley Street;

At the intersection of WILLOW STREET with Curtis Street, Dumas Street, Elliott Street and Freeman Street;

At the intersection of PLUM STREET with Curtis Street; At the intersection of CLOVE STREET with Curtis Street, Dumas Street and Elliott

Street; On DUMAS STREET, between Clove Street and Willow Street;

On ELLIOTT STREET, between Willow Street and the northwesterly line of Plumosa Park; On FREEMAN STREET, between Chatsworth Boulevard and Willow Street; On GOLDSMITH STREET, between Chatsworth Boulevard and Evergreen Street; On CHATSWORTH BOULEVARD, between the southwesterly line of Curtis Street produced northwesterly and its termination in Lytton Street; On LYTTON STREET, between its termination in Chatsworth Boulevard and Rosecrans Street (excepting the northeasterly side of said Lytton Street between Evergreen Street and Rosecrans Street; On the northwesterly side of ROSECRANS STREET, between the northeasterly line of Curtis Street produced southeasterly and Lytton Street; On POINSETTIA DRIVE, between Elliott Street and Amaryllis Drive; On JONQUIL DRIVE, between Elliott Street and Lotus Drive; On NARCISSUS DRIVE, between Elliott Street and Lotus Drive; On HYACINTH DRIVE, between the northerly line of Wing Street produced westerly and the northeasterly line of Plumosa Park; On AZALEA DRIVE, between Hyacinth Drive and the northeasterly line of Plumosa Park; On WISTERIA DRIVE, between Azalea Drive and the northeasterly line of Plumosa Park; On LOTUS DRIVE, between Poinsettia Drive and Hyacinth Drive; On PLUMOSA DRIVE, between Hyacinth Drive and Chatsworth Boulevard; and On AMARYLLIS DRIVE, between Poinsettia Drive and Lotus Drive. Such furnishing of electric current shall be for a period of one year from and including June 28, 1940, to-wit, to and including June 27, 1941. And said Clerk of said Council is hereby directed to cause to be conspicuously posted along all streets and parts of streets and other public places and rights of way owned or held by said City where any work or improvement described in said Resolution of Intention is to be done or made, notices of the passage of said Resolution of Intention and of the filing of said report, in the manner and in the form required by law, and shall also cause a notice similar in substance to be published by two consecutive insertions in The San Diego Union, a daily newspaper published and circulated in the City of San Diego, said newspaper being hereby designated by said Council for that purpose. And said Clerk is hereby further directed to post and publish the said notice, as above provided, at least ten days before the date set for the hearing of said protests. Passed and adopted by the said Council of the said City of San Diego, California, this 16th day of April, 1940, by the following vote, to-wit: YEAS-Councilmen: Simpson, Weggenman, Housh, Fish, Knox, Flowers and Mayor Benbough NAYS-Councilmen: None ABSENT-Councilmen: None ATTEST: P.J.BENBOUGH Mayor of the City of San Diego, California FRED W. SICK City Clerk of the City of San Diego, California (SEAL) By AUGUST M. WADSTROM I HEREBY CERTIFY that the above and foregoing resolution was passed by the Council of the said City of San Diego, at the time and by the vote, above stated. FRED W. SICK (SEAL) City Clerk of the City of San Diego, California By AUGUST M. WADSTROM Deputy. RESOLUTION NO. 71202 RELATING TO PROPOSED ASSESSMENT FOR IMPROVEMENTS IN THE ALLEY IN BLOCK-12, SUBDIVISION OF LOTS 20 TO 50, BLOCK N, TERALTA. BE IT RESOLVED by the Council of the City of San Diego, California, that it contemplates the passage of a resolution of intention to make certain improvements for which an assessment will be levied, and that it is hereby determined as follows: 1. That the proposed improvement consists of the grading, paving and otherwise improving of the ALLEY IN BLOCK 12, SUBDIVISION OF LOTS 20 TO 50, BLOCK N, TERALTA, in said City, between the north line of Polk Avenue and the south line of Orange Avenue. 2. That the boundary of the proposed district of lands to be assessed to pay the costs and expenses of said contemplated improvement is shown upon that certain plat on file in the office of the City Clerk of said City under Document No. 319457. Reference is hereby made to said plat for a particular description of such district. 3. That said proposed improvement and said proposed assessment is to be done and made under the provisions of that certain act of the legislature of California commonly known and designated as the "Improvement Act of 1911" (Statutes of 1911, p. 730), and amendments thereto. 4. That, after considering the preliminary report of the City Engineer thereon and having determined the above matters, the initial view of this Council is that the said contemplated improvement is one in which the probable assessments will not exceed the limitations set up by the "Special Assessment, Investigation, Limitation and Majority Protest Act BE IT FURTHER RESOLVED, that the City Clerk of said City of San Diego be, and he is hereby authorized and directed to mail, prepaid, post cards, each with an addressed reply post card attached thereto, with the return postage thereon guaranteed, giving notice of said contemplated action, by addressing and mailing said cards to each person to whom land in the proposed assessment district is assessed on the last equalized County Assessment Roll at his address as shown upon such roll, and to any person, whether owner in fee or having a lien upon, or legal or equitable interest in any land within said proposed district, who has filed his name and address and the designation of the land in which he is interested with the said City Clerk. Said return post card as sent out shall be addressed to the City Clerk of San Diego; said Clerk shall file his affidavit of mailing such notices and must include therein a list of the names and addresses to whom such notices were sent, all in manner and form as provided by law. Passed and adopted by the said Council of the said City of San Diego, California, this 16th day of April, 1940, by the following vote, to-wit: YEAS-Councilmen: Simpson, Weggenman, Housh, Fish, Knox, Flowers and Mayor Benbough

ATTEST: P.J.BENBOUGH

Mayor of the City of San Diego, California

FRED W. SICK

(SEAL)

City Clerk of the City of San Diego, California

By AUGUST M. WADSTROM

Deputy.

NAYS-Councilmen: None ABSENT-Councilmen: None

I HEREBY CERTIFY that the above and foregoing resolution was passed by the Council of the said City of San Diego, at the time and by the vote, above stated.

(SEAL)

FRED W. SICK City Clerk of the City of San Diego, California By AUGUST M. WADSTROM

Deputy.

RESOLUTION NO. 71203 RELATING TO PROPOSED ASSESSMENT FOR IMPROVEMENTS IN THE ALLEY IN BLOCK 37, AMENDED MAP OF CITY HEIGHTS.

BE IT RESOLVED by the Council of the City of San Diego, California, that it contemplates the passage of a resolution of intention to make certain improvements for which an assessment will be levied, and that it is hereby determined as follows:

1. That the proposed improvement consists of the grading, paving and otherwise improving of the ALLEY IN BLOCK 37, AMENDED MAP OF CITY HEIGHTS, in said City, between the north line of University Avenue and the south line of Polk Avenue.

2. That the boundary of the proposed district of lands to be assessed to pay the costs and expenses of said contemplated improvement is shown upon that certain plat on file in the office of the City Clerk of said City under Document No. 319458. Reference is hereby made to said plat for a particular description of such district.

3. That said proposed improvement and said proposed assessment is to be done and made under the provisions of that certain act of the legislature of California commonly known and designated as the "Improvement Act of 1911" (Statutes of 1911, p. 730), and amend

ments thereto.

4. That, after considering the preliminary report of the City Engineer thereon and having determined the above matters, the initial view of this Council is that the said contemplated improvement is one in which the probable assessments will not exceed the limitations set up by the "Special Assessment, Investigation, Limitation and Majority Protest Act of 1931."

BE IT FURTHER RESOLVED, that the City Clerk of said City of San Diego be, and he is hereby authorized and directed to mail, prepaid, post cards, each with an addressed reply post card attached thereto, with the return postage thereon guaranteed, giving notice of said contemplated action, by addressing and mailing said cards to each person to whom land in the proposed assessment district is assessed on the last equalized County Assessment Roll, at his address as shown upon such roll, and to any person, whether owner in fee or having a lien upon, or legal or equitable interest in any land within said proposed district, who has filed his name and address and the designation of the land in which he is interested with the said City Clerk. Said return post card as sent out shall be addressed to the City Clerk of San Diego; said Clerk shall file his affidavit of mailing such notices and must in clude therein a list of the names and addresses to whom such notices were sent, all in manner and form as provided by law.

Passed and adopted by the said Council of the said City of San Diego, California,

this 16th day of April, 1940, by the following vote, to-wit:

YEAS-Councilmen: Simpson, Weggenman, Housh, Fish, Knox, Flowers and Mayor Benbough

NAYS-Councilmen: None ABSENT-Councilmen: None

ATTEST: P.J.BENBOUGH Mayor of the City of San Diego, California FRED W. SICK City Clerk of the City of San Diego, California By AUGUST M. WADSTROM

(SEAL)

I HEREBY CERTIFY that the above and foregoing resolution was passed by the Council of the said City of San Diego, at the time and by the vote, above stated.

FRED W. SICK (SEAL)

City Clerk of the City of San Diego, California By AUGUST M. WADSTROM

Deputy.

Deputy.

RESOLUTION NO. 71204 RELATING TO PROPOSED ASSESSMENT FOR IMPROVEMENTS IN A PORTION OF BOSTON AVENUE.

BE IT RESOLVED, by the Council of the City of San Diego, California, that it contemplates the passage of a resolution of intention to make certain improvements for which an assessment will be levied, and that it is hereby determined as follows:

1. That the proposed improvement consists of the grading, paving and otherwise improving of BOSTON AVENUE, in said City, between the east line of 28th Street and the west

line of 30th Street.

2. That the boundary of the proposed district of lands to be assessed to pay the costs and expenses of said contemplated improvement is shown upon that certain plat on file in the office of the City Clerk of said City under Document No. 319456. Reference is hereby made to said plat for a particular description of such district.

3. That said proposed improvement and said proposed assessment is to be done and made under the provisions of that certain act of the legislature of California commonly known and designated as the "Improvement Act of 1911" (Statutes of 1911, p. 730), and amend

ments thereto. 4. That, after considering the preliminary report of the City Engineer thereon and having determined the above matters, the initial view of this Council is that the said contemplated improvement is one in which the probable assessments will not exceed the limitations set up by the "Special Assessment, Investigation, Limitation and Majority Protest Act of 1931."

BE IT FURTHER RESOLVED, that the City Clerk of said City of San Diego be, and he is hereby authorized and directed to mail, prepaid, post cards, each with an addressed reply post card attached thereto, with the return postage thereon guaranteed, giving notice of said contemplated action, by addressing and mailing said cards to each person to whom land in the proposed assessment district is assessed on the last equalized County Assessment Roll, at his address as shown upon such roll, and to any person, whether owner in fee or having a lien upon, or legal or equitable interest in any land within said proposed district, who has filed his name and address and the designation of the land in which he is interested with the said City Clerk. Said return post card as sent out shall be addressed to the City Clerk of San Diego; said Clerk shall file his affidavit of mailing such notices and must include therein a list of the names and addresses to whom such notices were sent, all in manner and form as provided by law.

Passed and adopted by the said Council of the said City of San Diego, California, this 16th day of April, 1940, by the following vote, to-wit:

YEAS-Councilmen: Simpson, Weggenman, Housh, Fish, Knox, Flowers and Mayor Benbough

NAYS-Councilmen: None ABSENT-Councilmen: None

ATTEST: P.J.BENBOUGH
Mayor of the City of San Diego. Califor

Mayor of the City of San Diego, California FRED W. SICK

(SEAL)

City Clerk of the City of San Diego, California
By AUGUST M. WADSTROM

Deputy.

I HEREBY CERTIFY that the above and foregoing resolution was passed by the Council of the said City of San Diego, at the time and by the vote, above stated.

(SEAL)

FRED W. SICK
City Clerk of the City of San Diego, California
By AUGUST M. WADSTROM

Deputy.

RESOLUTION NO. 71205

RESOLUTION DIRECTING THE ASSESSMENT TO BE MADE AND SIGNED BY THE CITY ENGINEER - ALLEY BLOCK 152, MISSION BEACH.

WHEREAS, the Council of the City of San Diego, did on the 12th day of March, 1940, pass Resolution of Intention No. 70962, ordering certain work and improvements to be made in pursuance of proceedings taken under the "Improvement Act of 1911" and which are described in said Resolution of Intention, reference to said Resolution being hereby expressly made for further particulars; and

WHEREAS, said Council desires that the assessment hereafter to be made in the pro-

ceeding shall be made and signed by the City Engineer; NOW, THEREFORE,

BE IT RESOLVED by the Council of the City of San Diego, as follows:

That the assessment hereafter to be made, covering cost and expenses of the work to be done and improvement to be made, as described in said Resolution of Intention No. 70962, shall be made and signed by the City Engineer instead of by the Superintendent of Streets of said City.

Passed and adopted by the said Council of the said City of San Diego, California,

this 16th day of April, 1940, by the following vote, to-wit:

YEAS-Councilmen: Simpson, Weggenman, Housh, Fish, Knox, Flowers and Mayor Benbough

NAYS-Councilmen: None ABSENT Councilmen: None

ATTEST: P.J.BENBOUGH
Mayor of the City of San Diego, California
FRED W. SICK

(SEAL)

City Clerk of the City of San Diego, California
By AUGUST M. WADSTROM

I HEREBY CERTIFY that the above and foregoing resolution was passed by the Council of the said City of San Diego, at the time and by the vote, above stated.

(SEAL)

FRED W. SICK
City Clerk of the City of San Diego, California
By AUGUST M. WADSTROM

Deputy.

RESOLUTION DIRECTING THE WORK TO BE DONE UNDER THE DIRECTION OF THE CITY ENGINEER - ALLEY BLOCK 152,

WHEREAS, the Council of the City of San Diego did, on the 12th day of March,1940, pass its Resolution of Intention No. 70962 to order certain work to be done and improvement to be made in the ALLEY IN BLOCK 152, MISSION BEACH, in said City, between the easterly line of Mission Boulevard and the westerly line of Bayside Lane, which Resolution of Intention is hereby expressly referred to for further particulars, and said Council did thereafter on the 16th day of April, 1940, duly pass its Resolution Ordering Work No. 71199, ordering said work to be done and said improvement to be made in said Alley in Block 152, Mission Beach, which said Resolution Ordering Work is also hereby referred to for further particulars; and

WHEREAS, said Council desires that said work be done under the direction of the

City Engineer of said City; NOW, THEREFORE,

BE IT RESOLVED by the Council of the City of San Diego, as follows:

That said Council does hereby direct that the aforesaid work shall be done under the direction of the City Engineer of said City, and the materials used shall comply with said specifications and be to the satisfaction of said City Engineer, instead of the Superintendent of Streets of said City.

Passed and adopted by the said Council of the said City of San Diego, California,

this 16th day of April; 1940, by the following vote, to-wit:

YEAS-Councilmen: Simpson, Weggenman, Housh, Fish, Knox, Flowers and Mayor Benbough NAYS-Councilmen: None

ABSENT-Councilmen: None

ATTEST: P.J.BENBOUGH

Mayor of the City of San Diego, California

FRED W. SICK

City Clerk of the City of San Diego, California

By AUGUST M. WADSTROM

(SEAL)

I HEREBY CERTIFY that the above and foregoing resolution was passed by the Council of the said City of San Diego, at the time and by the vote, above stated.

FRED W. SICK

(SEAL)

City Clerk of the City of San Diego, California
By AUGUST M. WADSTROM

Deputy.

R E S O L U T I O N NO. 71207 ALLEY IN BLOCK 6, WILSHIRE PLACE.

WHEREAS, the Council of the City of San Diego proposes to adopt a resolution of intention under the Improvement Act of 1911, Stat. 1911, p. 730, and amendments thereto, for the grading, paving and otherwise improving of the ALLEY IN BLOCK 6, WILSHIRE PLACE, between the north line of El Cajon Boulevard and the south line of Meade Avenue, in the City of San Diego, California; and

WHEREAS, the Council of the City of San Diego, pursuant to the authority vested in them by the provisions of the Improvement Act of 1911, and amendments thereto, will invite

sealed proposals or bids for doing all of the work hereinbefore described, within said above described limits; NOW., THEREFORE,

BE IT RESOLVED by the Council of the City of San Diego, as follows:

That in connection with said work and in accordance with the provisions of Art. XII of the Charter of the City of San Diego, this Council does hereby ascertain and declare that the prevailing rate of per diem wages paid by private employers in the City of San Diego for the same quality of service for a day of eight (8) hours for each craft, laborer, type of workman or mechanic needed to execute said work is as follows:

	Per 8 hour day	Per hour
Asphalt raker.	\$ 5.00	\$ 0.625
Asphalt spreader	5.00	0.625
Auto mechanic	6.00	0.75
Backfill machine operator	6.00	0.75
Blacksmith	6.00	0.75
Blademan	6.00	0.75
Bricklayer	12.00	1.50
Bricklayer tender	7.00	0.875
Bulldozer operator	6.00	0.75
Bulldozer operator over 50 HP	10.00	1.25
Carpenter	8.00	1.00
Caulker	6.00	0.75
Cement finisher	10.00	1.25
Clerk	6.00	0.75
Compressor operator	.10.00	1.25
Concrete mixerman	7.00	0 • 875
Concrete spreader	5∙00	0.625
Concrete tamper	5. 00	0.625
Crane operator	9. 00	1.125
Driller	7 . 00	0.875
Drill sharpener	6.00	0.75
Electrician	10.00	1.25
Engineer, hoisting	10.00	1.25
Engineer, asphalt plant	10.00	1.25
Finish machine operator	6.00	o . 75
Form setter	6.00	0.75
Jackhammer man	7.00	0.875
Kettleman, asphalt or lead	6.00	0.75
Laborer, common	5.00	0:625
Materialman	6.00	0.75
Pipelayer	6.00	0.75
Plumber	10.00	1.25
Powderman	6.00	o •75
Pumpman	6.00	0.75
Reinforcing steel worker	10.00	1.25
Road grader operator	6.00	o•75
Roller operator	10.00	1.25
Shovel operator, 1 yard and over	10.00	1.25
Shovel operator, less than 1 yard	8.00	1.00
Shovel fireman and watchman	7.00	° • 875
Shovel oiler	6.00	°•75_
Teamster	5.00	0.625
Tractor operator, over 50 HP	10.00	1.25
Tractor operator, 50 HP and under	6.00	°•75
Time keeper	6.00	0.75
Trenching machine operator	10.00	1.25
Truck driver, 15,500 lbs and under	5.44	0.68
Truck driver, over 15,500 lbs	6.00	0.75
Walder	5.00	0.625
Welder Skilled labor not above listed	11.00 8.00	1.375
Tegal holidays including Sundays and S		1.00

Legal holidays, including Sundays and Saturdays where crafts work a five day week, and other overtime when permitted by law, to be paid for at the rate of time and one-half.

The foregoing schedule of prevailing rates of per diem wages and rates for overtime and legal holidays, is based, unless otherwise specified, upon a working day of eight hours. In the event that laborers, workmen and mechanics are employed less than eight hours per day, or other basis specified, the per diem wages shall be deemed to be that fraction of the foregoing rates that the number of hours of employment bears to eight hours, or other basis specified.

Passed and adopted by the said Council of the said City of SanDiego, California, this 16th day of April, 1940, by the following vote, to-wit:

YEAS-Councilmen: Simpson, Weggenman, Housh, Fish, Knox, Flowers and Mayor Benbough NAYS-Councilmen: None

ABSENT-Councilmen: None

(SEAL)

(SEAL)

ATTEST: P.J.BENBOUGH
Mayor of the City of San Diego, California

FRED W. SICK City Clerk of the City of San Diego, California

By AUGUST M. WADSTROM

Deputy.

I HEREBY CERTIFY that the above and foregoing resolution was passed by the Coun-

cil of the said City of San Diego, at the time and by the vote, above stated. FRED W. SICK

City Clerk of the City of San Diego, California
By AUGUST M. WADSTROM

Deputy.

R E S O L U T I O N NO. 71208

BE IT RESOLVED by the Council of the City of San Diego, as follows:

That the City Engineer is hereby directed to furnish the Council with a diagram of the property affected and benefited by the work and improvement on the Alleys in Blocks 3 and 4, Hartley's North Park as particularly described in Resolution of Intention No. 70673 and to be assessed to pay the expenses thereof.

RESOLVED by the Council of the City of San Diego, as follows:
That the City Manager of the City of San Diego be, and he is hereby authorized and empowered to execute, for and on behalf of the City of San Diego, a lease agreement, wherein and whereby The City of San Diego leases to the Mission Beach Roller Coaster Company.

a corporation, for a term of five years beginning on the 16th day of April, 1940, a portion of the Mission Beach Amusement Center, for the purpose of operating a roller coaster and a miniature steam railroad thereon; the compensation for said privilege to be at the rate of 7-1/2% of the gross receipts from all sources derived from the operation and maintenance of said roller coaster and miniature steam railroad.

RESOLVED by the Council of the City of San Diego, as follows:
That the Purchasing Agent of the City of San Diego be, and he is hereby authorized and directed to advertise for sealed proposals or bids for furnishing the City of San Diego with 868 feet of 36" vitrified, salt-glazed, clay, B and S. pipe, in accordance with Notice to Bidders, Specifications, Bidding Instructions and Requirements, on file in the office of the City Clerk bearing Document No. 319654.

Approved as to form: HARRY S. CLARK

RESOLVED by the Council of the City of San Diego, as follows:

That the Purchasing Agent be and he is hereby authorized to sell or otherwise dispose of the parts of a dismantled ½-yard Byer's shovel, now stored at Public Works Department Yards, 20th and B Streets, San Diego, in accordance with the provisions of Section 5.07 of Ordinance No. 258, commonly known as the Administrative Code.

Approved as to form: D.L.AULT

Approved Apr. 10 1940 F.A.RHODES

RESOLVED by the Council of the City of San Diego, as follows:
That the bills submitted by the San Diego Chamber of Commerce, in the sum of \$1,686.03, be and they are hereby approved for payment, as recommended by the City Manager under date of April 11, 1940; and
BE IT FURTHER RESOLVED, that a requisition be and it is hereby authorized to be

RESOLUTION NO. 71213
ADOPTING MAP OF GILBERT'S HILLCREST ADDITION, AND

drawn on the Advertising and Publicity Fund of the City of San Diego for said amount.

ACCEPTING THE PUBLIC STREETS AND EASEMENTS THEREIN. BE IT RESOLVED by the Council of the City of San Diego, as follows: Said Council hereby finds that that certain map, entitled, "Gilbert's Hillcrest Addition, surveyed by Loebenstein & Elder, a portion of the west half of the southeast quarter of the northwest quarter of Pueblo Lot "C" of the Pueblo Lands of San Diego, in the City of San Diego, County of San Diego, State of California, according to map thereof made by James Pascoe in 1870, known as Miscellaneous Map No. 36 on file in the office of the County Record er of San Diego County, particularly described as follows: Beginning at the southeast corner of Beacon Hill Terrace, according to Map thereof No. 1971, on file in the office of the County Recorder of San Diego County; thence along the east line of Beacon Hill Terrace and Louis Park, according to Map thereof No. 1692 on file in said Recorder's Office, N. 0° 12' W, 658.60 feet to the northeast corner of said Louis Park; thence along the easterly prolongation of the north line of said Louis Park, N 89° 45' E, 332.28 feet to an intersection with the west line of Fifth Street Addition, as same is shown on Map No. 577 on file in said Recorder's Office; thence S 0° 01' 06" E along said west line, 658.60 feet to the north line of Florence Heights Addition, according to Map thereof No. 892 on file in said Recorder's Office; thence along said north line of Florence Heights Addition, S 89° 45' W, 330.20 feet to the point of beginning," is made in the manner and form prescribed by law, and conforms to the surrounding surveys; and that said map and the subdivision of land shown thereon is hereby allowed; and said Council hereby accepts on behalf of the public the following streets hereby allowed; and said Council hereby accepts on behalf of the public the following streets shown on said map, to-wit: portion of Front Street, portion of Lewis Street, Albatross Drive, and easements shown thereon for public purposes; and said streets and easements are hereby declared to be public streets and easements, and dedicated to the public use.

The Clerk of said City is hereby authorized and directed to endorse upon said map, as and for the act of this Council, that said streets and easements are accepted on behalf of the public as hereinbefore stated; and said City Clerk is hereby directed to transmit said map to the Clerk of the Board of Supervisors of the County of San Diego, California.

Passed and adopted by the said Council of the said City of San Diego, California, this 16th day of April, 1940, by the following vote, to-wit: YEAS-Councilmen: Simpson, Weggenman, Housh, Fish, Knox, Flowers and Mayor Benbough NAYS-Councilmen: None ABSENT-Councilmen: None

ATTEST: P.J.BENBOUGH

Mayor of the City of San Diego, California

FRED W. SICK

(SEAL)

City Clerk of the City of San Diego, California

By AUGUST M. WADSTROM

I HEREBY CERTIFY that the above and foregoing resolution was passed by the Council of the said City of San Diego, at the time and by the vote, above stated.

(SEAL)

City Clerk of the City of San Diego, California

By AUGUST M. WADSTROM

Deputy.

RESOLUTION NO. 71214

BE IT RESOLVED by the Council of the City of San Diego, as follows:

That the deed of the Union Title Insurance and Trust Company, executed in favor of the City of San Diego, bearing date April 12, 1940, conveying to said City an easement and right of way for street purposes through, along and across the following described real property:

Beginning at a point on the easterly prolongation of the north line of Louis Park, according to map thereof No. 1692 on file in the office of the County Recorder of San Diego County, distant thereon North 89° 45' east 61.96 feet from the northeast corner of said Louis Park; thence North 58° 26' east to an intersection with the north line of the west 1/2 of the southeast 1/4 of the northwest 1/4 of Pueblo Lot "C", according to Map thereof made by James Pascoe in 1870; thence easterly along said northerly line, to the west line of Front Street as conveyed to the City of San Diego by deed recorded in Book No. 618, at page 236, of Deeds, Records of San Diego County; thence southerly along said west line of Front Street, 5.00 feet; thence westerly, parallel with the north line of said west 1/2 of the southeast 1/4 of the northwest 1/4, 100.00 feet; thence along a curve to the left, having a radius of

100.00 feet and lying concave to the southeast, to an intersection with the easterly prolongation of the north line of said Louis Park; thence westerly along said prolongation to the point of beginning;

be, and the same is hereby accepted on the conditions therein expressed; and the land therein conveyed is hereby set aside and dedicated to the public use as and for a public

And the City Clerk of said City is hereby authorized and directed to file the said deed of record in the office of the County Recorder of San Diego County, California, together with a certified copy of this resolution.

RESOLUTION NO. 71215

BE IT RESOLVED by the Council of the City of San Diego, as follows: That the partial reconveyance executed by the Union Title Insurance and Trust Company, trustee under deed of trust executed by John M. Kendrick and Gertrude B. Kendrick, recorded December 2, 1939, in Book 973, at page 93 et seq., of Official Records in the office of the County Recorder of San Diego County, California, quit-claiming and reconveying to the person or persons legally entitled thereto the following described real property:

. Beginning at a point on the easterly prolongation of the north line of Louis Park, according to Map thereof No. 1692 on file in the office of the County Recorder of San Diego County distant thereon North 896 45' East 61.96 feet from the northeast corner of said Louis Park; thence North 58° 26' east to an intersection with the north line of the west half of the southeast quarter of the northwest quarter of Pueblo Lot "C", according to Map thereof made by James Pascoe in 1870; thence easterly along said northerly line to the west line of Front Street as conveyed to the City of San Diego by deed recorded in Book No. 618, at page 236, of Deeds, Records of San Diego County; thence southerly along said west line of Front Street, 5.00 feet; thence westerly, parallel with the north line of said west half of the southeast quarter of the northwest quarter, 100.00 feet; thence along a curve to the left, having a radius of 100.00 feet and lying concave to the southeast, to an intersection with the easterly prolongation of the north line of said Louis Park; thence westerly along said prolongation to the point of beginning; be and the same is hereby accepted on the conditions therein conveyed;

And the City Clerk of said City is hereby authorized and directed to file the said Partial Reconveyance of record in the office of the County Recorder of San Diego County, California, together with a certified copy of this resolution.

RESOLUTION NO. 71216

BELIT RESOLVED by the Council of the City of San Diego, as follows: That the deed of Emil Mehl and Elsa Mehl, executed in favor of the City of San Diego, bearing date April 4, 1940, conveying to said City an easement and right of way for street purposes through, along and across portions of Pueblo Lots 1118 and 1119 of the Pueblo Lands of San Diego, according to the map thereof made by James Pascoe in the year 1870, a copy of which map is filed in the office of the County Recorder of San Diego County, California, as Miscellaneous Map No. 36; also, a portion of Lot 4 in Pueblo Lot 1105, according to Partition Map of Pueblo Lots 1104 and 1105, filed in the office of the County Clerk of said County in Civil Action No. 1029 of the Superior Court of the State of California, in and for the County of San Diego, be, and the same is hereby accepted on the conditions therein expressed; and the lands therein conveyed are hereby set aside and dedicated to the public use as and for a public road and the same are hereby named CAMINO DEL RIO;

And the City Clerk of said City is hereby authorized and directed to file the said deed of record in the office of the County Recorder of San Diego County, California, togeth-

er with a certified copy of this resolution.

RESOLUTION NO. 71217

BE IT RESOLVED by the Council of the City of San Diego, as follows: That the deed of N. McDonald and Mabel A. McDonald, executed in favor of the City of San Diego, bearing date March 25, 1940, conveying to said City an easement and right of way for sewer purposes through, along and across a portion of Lot 42, Block A, Cabrillo Terrace Addition, according to Map No. 1448 filed June 6, 1912 in the office of the County Recorder of San Diego County, California, be, and the same is hereby accepted on the conditions therein expressed:

And the City Clerk of said City is hereby authorized and directed to file the said deed of record in the office of the County Recorder of San Diego County, California, togeth-

er with a certified copy of this resolution.

R E S O L U T I O N NO. 71218

BE IT RESOLVED by the Council of the City of San Diego, as follows: Permission is hereby granted to George Denny, Jr., 3051 - 38th Street, to continue the operation of religious services in a tent erected by the Pentecostal Church on the

southeast corner of 38th and Thorn Streets, for a period of two weeks from April 16, 1940, on the same conditions as contained in Resolution 70137 adopted October 17, 1939. A hearing is hereby set for April 30, 1940, at 10:00 A.M. in the Council Chamber relative to the further extension of said religious services in the tant.

sion of said project in its program of road development.

RESOLUTION NO. 71219 BE IT RESOLVED by the Council of the City of San Diego, as follows: It is the sense of this Council that the relocation of Route 198 from Shady Dell to Foster, around San Vicente Reservoir be and said relocation is hereby approved. BE IT FURTHER RESOLVED that the Mayor, City Manager, Hydraulic Engineer and the president of the San Diego Highway Development Association are hereby designated as a committee to present this resolution to members of the State Chamber of Commerce visiting that area, and to urge that group to recommend to the State Highway Commission the inclu-

I HEREBY CERTIFY that the above and foregoing is a full, true and correct copy of Resolutions Nos. 71180 to 71219 inclusive of the Resolutions of the City of San Diego, California, as passed and adopted by the Council of said City on the 16th day of April, 1940. FRED W. SICK

City Clerk of the City of San Diego, California

(SEAL)

BE IT RESOLVED by the Council of the City of San Diego, as follows:

Mayor P.J.Benbough is hereby requested to arrange a conference between the Council, City Manager and City Engineer regarding consideration of types of pavement to be installed in the City.

R E S O L U T I O N NO. 71221

BE IT RESOLVED by the Council of the City of San Diego, as follows:

A permit is hereby granted to Steele Tomlinson, 7821 Fay Avenue, La Jolla, to operate two taxicabs in La Jolla; color scheme and rates to be in accordance with application on file in the Office of the City Clerk, bearing Document No. 319789.

RESOLUTION NO. 71222

BE IT RESOLVED by the Council of the City of San Diego, as follows:
Permission is hereby granted to Mrs. E.T.Rider, Rt. 2 Box 189A and Robert T.
Officer, 3577 Grim Street, to construct two residences on portions of Pueblo Lot 1110, with each dwelling to be on a plot containing at least one acre in area and 1000 feet in width.
The Property is a portion of Pueblo Lot 1110 south of Camino Del Rio.

Variance to the provisions of Ordinance 148 New Series be and it is hereby granted

on the property mentioned above.

RESOLUTION NO. 71223

BE IT RESOLVED by the Council of the City of San Diego, as follows:

Permission is hereby granted to J.E. and Nell Taylor, owners, and Mrs. Anna
Crawford, lessor, to operate a rest home at 1211 - 31st Street, Lot 105 Block 1 W.B.Gross
Subdivision, for a period of three years from the date of this resolution, provided that no bed-ridden patients are taken, no signs are displayed, and no mental or alcoholic patients accepted.

Variance to the provisions of Ordinance 12795 be and it is hereby granted on the

Variance to the provisions of Ordinance 12795 be and it is hereby granted on the property mentioned above.

RESOLUTION NO. 71224

BE IT RESOLVED by the Council of the City of San Diego, as follows:

Permission is hereby granted to W.A.Snell, 5540 Electric Avenue, to construct a second residence on Lots 24 and 25 Block 15 Bird Rock Addition, with a side yard of 4 feet on the north side.

Variance to the restrictions of Ordinance 13294 be and it is hereby granted on the property mentioned above.

RESOLUTION NO. 71225

BE IT RESOLVED by the Council of the City of San Diego, as follows:

Permission is hereby granted to K.F. Vaughn, 4606 Castellar Street, to construct
three single-family residences on Lots 20 and 21 Block 27 Ocean Beach Park, not closer than
ten feet from Seaside Street.

Variance to the restrictions of Ordinance 12793 be and it is hereby granted on the property mentioned above.

R E S O L U T I O N NO. 71226

BE IT RESOLVED by the Council of the City of San Diego, as follows:
A permit is hereby granted to Harry Saville, 375 San Elijo Street, to operate a taxicab in La Jolla; color scheme and rates to be in accordance with application on file in the office of the City Clerk, bearing Document No. 319790.

RESOLVED by the Council of the City of San Diego, as follows:
Permission is hereby granted to Frank Pomeranz, 833 Bank of America Building, to construct a single-residence on Lot 254 Talmadge Park, with a side yard of 5 feet, a rear yard of 12 feet and a lot coverage of 50 per cent.
Variance to the restrictions of Section 8a of Ordinance 8924 as amended, be and it is hereby granted on the property mentioned above.

R ESOLUTION NO. 71228

BE IT RESOLVED by the Council of the City of San Diego, as follows:

Permission is hereby granted to Frank C. Russell, 1004 Montecito Way, to construct a garage in connection with a single-family residence, on Lot 22 Presidio Ridge, not closer to the property line on Arista Court than four feet.

The provisions of setback ordinance 12321 be and they are hereby suspended on the property mentioned above.

R E S O L U T I O N NO. 71229

BE IT RESOLVED by the Council of the City of San Diego, as follows:

Permission is hereby granted to J.M.McLeese, 3960 Park Boulevard, to construct a 22-unit auto court on portions of Lot 2 in Block 430 and 3 & 4 in Block 404 Old San Diego.

RESOLVED by the Council of the City of San Diego, as follows:
Permission is hereby granted to Income Properties Corporation, by John H.
Williams, 3440 Midway Drive, to conduct a 60-unit auto trailer camp on the northeast 500 feet of the northwest 300 feet of Pueblo Lot 240, provided it is constructed and landscaped in accordance with plans submitted to the Planning Commission.

RESOLUTION NO. 71231
BE IT RESOLVED by the Council of the City of San Diego, as follows:
The petition of Harry C. Clark, A.L.Sulis and Marcus M. Cory, for the closing of the east twelve and one half feet of Columbia Street between Thorn and Upas Streets, be and it is hereby denied.

BE IT RESOLVED by the Council of the City of San Diego, as follows: Permission is hereby granted to Heller Investment Company, 908 San Diego Trust & Savings Building, to improve at their expense, the alley adjacent to Lots 1,2,3,4,5 and 6, Block 20 Montemar Ridge Unit #1, in accordance with plan attached to petition bearing document number 319707, at private contract.

RESOLUTION NO. 71233

BE IT RESOLVED by the Council of the City of San Diego, as follows: In connection with the petition for lighting the ornamental street lights on Ingraham Street between the northwesterly line of Rosecrans Street and the Northwesterly line of Pueblo Lot 240, being standards numbers 4438 to 4465 inc., the following recommendation made by the City Engineer and approved by the City Manager be and it is hereby adopted:
"The petitioners have signed for 48% of the frontage. Before a lighting district

is created to be assessed for the cost of the current, the owners of at least a majority of the frontage should be in favor of the improvement, and I recommend that the petitioners be informed that additional signatures will be required to make the frontage percentage not less

than 51."

R E S O L U T I O N NO. 7123 $^{\text{H}}$ BE IT RESOLVED by the Council of the City of San Diego, as follows: The petition for paving Fenelon Street between Willow and Rosecrans Streets, contained in Document No. 317301, be and it is hereby granted. Type of pavement to be 4" asphalt

The City Engineer is hereby authorized and directed to prepare and submit a plat of the district to be assessed for this proposed improvement.

R ESOLUTION NO. 71235
BE IT RESOLVED BY THE Council of the City of San Diego, as follows:
Permission is hereby granted to Assembly of God Church, Inc., La Jolla, by James O. Dowell, pastor, 4342 Ingraham Street, Pacific Beach, to erect a tent 30 ft x 50 ft on Lot 17 Block 23 La Jolla Park, for a period of eight weeks, for the purpose of conducting religious services. This permit is granted on the conditions that the seats and lighting system are arranged and constructed in a safe, legitimate manner and that the services close not later than 10 o'clock P.M., and that the holding of said meetings shall not be regarded as a right to solicit public funds for church building or other cause.

RESOLUTION NO. 71236

BE IT RESOLVED by the Council of the City of San Diego, as follows: Mayor P.J.Benbough is hereby authorized to comply with the request of Merchants Association of San Diego, Inc., 15th Floor San Diego Trust & Savings Building, and appoint two members of the Council to attend a meeting for the purpose of considering the possibility of decorating streets during the Christmas holiday season.

RESOLUTION NO. 71237

BE IT RESOLVED by the Council of the City of San Diego, as follows: The request of Navy News, California Theatre Building, by Frederick Fish, publisher, for an advertisement of the special home coming edition be and it is hereby denied.

RESOLUTION NO. 71238

BE IT RESOLVED by the Council of the City of San Diego, as follows: The tentative Map of Juan Street Addition, being a re-subdivision of part of Block 378 Old San Diego, be and it is hereby approved.

RESOLUTION NO. 71239

BE IT RESOLVED by the Council of the City of San Diego, as follows: The recommendation of the City Attorney and District Attorney that the claims of the City of San Diego against the County of San Diego for electric current consumed by Countysponsored W.P.A. projects housed in the Federal Building, Balboa Park, be adjusted on the following basis:

Services in full to Jan. 1st, 1940 . . from Jan.1st, 1940 to Jan. 8, 1940 . . . Jan. 8th, 1940 to Feb. 8, 1940 . . Feb.8th, 1940 to Mch. 1, 1940.

Total Amount be and said recommendation, on file in the office of the City Clerk under Document No. 319715, be and it is hereby accepted.

R E S O L U T I O N NO. 71240
BE IT RESOLVED by the Council of the City of San Diego, as follows: The City Manager is hereby instructed to make an investigation and file a report on the possibility of creating a project for the cleaning of weeds from parking areas and lots as a State Relief Project.

 $$\rm R$ E S O L U T I O N NO. 71241 BE IT RESOLVED by the Council of the City of San Diego, as follows: The City Manager is hereby authorized to file with the Secretary of the Navy a letter outlining the desirability of elimination of San Diego bay pollution, together with brochure illustrating and outlining the difficulties and nuisances to which the Navy Departments are subjected in consequence of the existing sewer outfalls into San Diego Bay.

R E S O L U T I O N NO. 71242
BE IT RESOLVED by the Council of the City of San Diego, as follows: Thursday, April 25 at 10:00 A.M. is hereby set for a conference with Mr. Winston Updegraf, Managing Editor of Western City magazine, at which time Mr. Updegraf will talk to the Mayor and Council upon rubbish disposal methods.

R E S O L U T I O N NO. 71243
BE IT RESOLVED by the Council of the City of San Diego, as follows: Members of the Council, the City Manager and Hydraulic Engineer are hereby authorized to attend a meeting of the California Highway Commission in Riverside, Friday, April 26, for the purpose of placing before the commission request of the City of San Diego for re-routing the State highway around San Vicente Reservoir Basin and re-alighment of U.S. Highway 395.

BE IT FURTHER RESOLVED, that the necessary expense incidental to said trip to

Riverside be and it is hereby authorized.

RESOLUTION NO. 71244

BE IT RESOLVED by the Council of the City of San Diego, as follows; It is the sense of this Council that the relocation of Route 198 from Shady Dell to Foster, around San Vicente Reservoir be and said relocation is hereby approved. The Council goes on record as endorsing the re-alignment of U.S. Highway 395.

BE IT FURTHER RESOLVED that the City Manager is hereby authorized to present this resolution to members of the State Highway Commission, meeting in Riverside, on Friday,

April 26.

RESOLUTION NO. 71245

BE IT RESOLVED by the Council of the City of San Diego, as follows: That the Purchasing Agent of the City of San Diego be, and he is hereby authorized and directed to advertise for sealed proposals or bids for furnishing the City of San Diego with 11,000 feet of 2" standard weight black pipe, in accordance with Notice to Bidders, Specifications, Bidding: Instructions and Requirements, on file in the office of the City Clerk bearing Document No. 319823. Approved as to form: H.B.DANIEL

RESOLUTION NO. 71246

BE IT RESOLVED by the Council of the City of San Diegok as follows: That the Purchasing Agent of the City of San Diebo be, and he is hereby authorized and directed to advertise for sealed proposals or bids for furnishing The City of San Diego with 3600 feet 6" standard bell and spigot cast iron pipe Class 250; and/or 3600 feet 6" asbestos-cement pipe of 250 pounds per square inch working pressure, in accordance with Notice to Bidders, Specifications, Bidding Instructions and Requirements, on file in the office of the City Clerk bearing Document No. 319820. Approved as to form: H.B.DANIEL

RESOLUTION OF AWARD NO. 71247 HAWTHORN STREET

RESOLVED that the Council of the City of San Diego, California, having in open session on the 16th day of April, 1940, opened, examined and publicly declared all sealed proposals or bids for the following work to be done and improvement to be made in said City, to-wit:

All the street work described in Resolution of Intention No. 70830, adopted by the Council on February 20, 1940, and on file in the office of the City Clerk of said City for the grading and paving of HAWTHORN STREET, in the City of San Diego, California, within the limits and as particularly described in said Resolution of Intention.

For a particular description of the work reference is hereby made to said Resolu-

tion of Intention.

The costs and expenses of said work and improvement are to be assessed upon the

district which is more particularly described in said Resolution of Intention.

The said Council determined that serial bonds extending over a period ending nine years from the second day of January next succeeding the fifteenth day of the next October following their date, bearing interest at the rate of six per cent. per annum, shall be issued to represent assessments of twenty-five dollars or more for the expenses of said work and improvement, as provided by the Improvement Act of 1911, and amendments thereto.

For further particulars, reference is hereby made to said Resolution of Intention. Said Council hereby rejects all of said proposals or bids, except the next herein mentioned, and hereby awards the contract for said work or improvement to the lowest, regular responsible bidder, to-wit: To R.E.HAZARD & SONS, a corporation, at the prices named in its bid, for said work, on file in the office of the Clerk of said City of San Diego, to-wit:

Preparation of subgrade, per square foot, \$ 0.01

The City Clerk of said City is hereby directed to cause a notice of this award to be published twice in the San Diego Union, a daily newspaper published and circulated in said City, and hereby designated for that purpose by said Council.

Passed and adopted by the said Council of the said City of San Diego, California, this 23rd day of April, 1940; by the following vote, to-wit:

YEAS-Councilmen: Simpson, Weggenman, Housh, Fish, Flowers and Mayor Benbough

NAYS-Councilmen: None ABSENT-Councilman: Knox

> ATTEST: P.J.BENBOUGH Mayor of the City of San Diego, California FRED W. SICK City Clerk of the City of San Diego, California

(SEAL)

(SEAL)

By AUGUST M. WADSTROM Deputy. I HEREBY CERTIFY that the above and foregoing resolution was passed by the Coun-

cil of the said City of San Diego, at the time and by the vote, above stated.

FRED W. SICK

City Clerk of the City of San Diego, California By AUGUST M. WADSTROM

Deputy.

RESOLUTION OF AWARD NO. 71248 ALLEY IN BLOCK 26, OCEAN BEACH.

RESOLVED, that the Council of the City of San Diego, California, having in open session on the 16th day of April, 1940, opened, examined and publicly declared all sealed proposals or bids for the following work to be done and improvement to be made in said City,

All the street work and improvement described in Resolution of Intention No.70828, adopted by the Council on February 20, 1940, and on file in the office of the City Clerk of said City for the grading, paving and otherwise improving of the ALLEY IN BLOCK 26, OCEAN

BEACH, in the City of San Diego, California, within the limits and as particularly described in said Resolution of Intention.

For a particular description of the work reference is hereby made to said Resolu-

tion of Intention.

The costs and expenses of said work and improvement are to be assessed upon the district which is more particularly described in said Resolution of Intention.

The said Council determined that serial bonds extending over a period ending nine years from the second day of January next succeeding the fifteenth day of the next October following their date, bearing interest at the rate of six per cent. per annum, shall be issued to represent assessments of twenty-five dollars or more for the expenses of said work and improvement, as provided by the Improvement Act of 1911, and amendments thereto.

For further particulars, reference is hereby made to said Resolution of Intention Said Council hereby rejects all of said proposals or bids, except the next herein mentioned, and hereby awards the contract for said work or improvement to the lowest, regular responsible bidder, to-wit: To GRIFFITH COMPANY, a corporation, at the prices named in its bid, for said work, on file in the office of the Clerk of said City of San Diego, to-wit:

Preparation of subgrade, per square foot, \$ 0.01

The City Clerk of said City is hereby directed to cause a notice of this award to be published twice in the San Diego Union, a daily newspaper published and circulated in said City, and hereby designated for that purpose by said Council.

Passed and adopted by the said Council of the said City of San Diego, California, this 23rd day of April, 1940, by the following vote; to-wit:

YEAS-Councilmen: Simpson, Weggenman, Housh, Fish, Flowers and Mayor Benbough NAYS-Councilmen: None

ABSENT-Councilman: Knox

ATTEST: P.J.BENBOUGH Mayor of the City of San Diego, California FRED W. SICK City Clerk of the City of San Diego, California

(SEAL)

By AUGUST M. WADSTROM

Deputy. I HEREBY CERTIFY that the above and foregoing resolution was passed by the Council of the said City of San Diego, at the time and by the vote, above stated. FRED W. SICK

(SEAL)

City Clerk of the City of San Diego, California By AUGUST M. WADSTROM Deputy.

RESOLUTION ORDERING WORK NO. 71249

ALLEY IN BLOCK 1, CITY HEIGHTS ANNEX NO.1. RESOLVED, by the Council of the City of San Diego, California, that the public interest and convenience require the work hereinafter described to be done, and therefore the said Council hereby orders the following work to be done and improvement to be made in said City, to-wit:

All the street work and improvement described in Resolution of Intention No.70966 adopted by the Council on March 12, 1940, and on file in the office of the City Clerk of said City for the grading, paving and otherwise improving of the ALLEY IN BLOCK 1, CITY HEIGHTS ANNEX NO. 1, in the City of San Diego, California, within the limits and as particularly described in said Resolution of Intention.

For a particular description of the work reference is hereby made to said Resolu-

tion of Intention.

The costs and expenses of said work and improvement are to be assessed upon the

district which is more particularly described in said Resolution of Intention. The said Council determined that serial bonds extending over a period ending nine

years from the second day of January next succeeding the fifteenth day of the next October following their date, bearing interest at the rate of six per cent per annum, shall be issued to represent assessments of twenty-five dollars or more for the expenses of said work and improvement, as provided by the Improvement Act of 1911, and amendments thereto.

For further particulars, reference is hereby made to said Resolution of Intention The City Clerk of said City is hereby directed to post conspicuously for five (5) days, on or near the Council chamber door of the said Council, in the manner and form required by law, a notice, with specifications, together with a copy of the prevailing wage adopted by Resolution No. 70640, adopted on the 16th day of January, 1940, all of which is more particularly set forth in the Resolution of Intention, inviting sealed proposals or bids for doing the work ordered; and said Clerk is hereby directed to publish twice in the San Diego Union, a daily newspaper published and circulated in saidCity, and hereby designat ed for that purpose by said Council a notice inviting such proposals for doing the said and referring to the specifications and prevailing wage schedule posted or on file.

Passed and adopted by the said Council of the said City of San Diego, California, this 16th day of April, 1940, by the following vote, to-wit:

YEAS-Councilmen: Simpson, Weggenman, Housh, Fish, Flowers and Mayor Benbough NAYS-Councilmen: None ABSENT-Councilman: Knox

ATTEST: P.J.BENBOUGH Mayor of the City of San Diego, California FRED W. SICK

City Clerk of the City of San Diego, California By AUGUST M. WADSTROM

I HEREBY CERTIFY that the above and foregoing resolution was passed by the Council of the said City of San Diego, at the time and by the vote, above stated.

(SEAL)

(SEAL)

FRED W. SICK City Clerk of the City of San Diego, California By AUGUST M. WADSTROM

Deputy.

RESOLUTION ORDERING WORK NO. 71250 ALLEY IN BLOCK 25, RESUBDIVISION OF BLOCKS K AND L, TERALTA. RESOLVED, by the Council of the City of San Diego, California, that the public interest and convenience require the work hereinafter described to be done, and therefore the said Council hereby orders the following work to be done and improvement to be made in said City, to-wit;

All the street work and improvement described in Resolution of Intention No. 71007, adopted by the Council March 19, 1940, and on file in the office of the City Clerk of said City for the grading, paving and otherwise improving of the ALLEY IN BLOCK 25, RE-SUBDIVISION OF BLOCKS K AND L, TERALTA, in the City of San Diego, California, within the limits and as particularly described in said Resolution of Intention.

For a particular description of the work reference is hereby made to said Resolu-

tion of Intention.

The costs and expenses of said work and improvement are to be assessed upon the

district which is more particularly described in said Resolution of Intention.

The said Council determined that serial bonds extending over a period ending nine years from the second day of January next succeeding the fifteenth day of the next October following their date, bearing interest at the rate of six per cent per annum, shall be issued to represent assessments of twenty-five dollars or more for the expenses of said work and improvement, as provided by the Improvement Act of 1911, and amendments thereto.

For further particulars, reference is hereby made to said Resolution of Intention. The City Clerk of said City is hereby directed to post conspicuously for five (5) days; on or near the Council chamber door of the said Council, in the manner and form required by law, a notice, with specifications, together with a copy of the prevailing wage adopted by Resolution No. 70976, adopted on the 12th day of March, 1940, all of which is more particularly set forth in the Resolution of Intention, inviting sealed proposals or bids for doing the work ordered; and said Clerk is hereby directed to publish twice in the San Diego Union, a daily newspaper published and circulated in said City, and hereby designated for that purpose by said Council a notice inviting such proposals for doing the said work, and referring to the specifications and prevailing wage schedule posted or on file.

Passed and adopted by the said Council of the said City of San Diego, California,

this 23rd day of April, 1940, by the following vote, to-wit: YEAS-Councilmen: Simpson, Weggenman, Housh, Fish, Flowers and Mayor Benbough

NAYS-Councilmen: None

ABSENT-Councilman: Knox

ATTEST: P.J.BENBOUGH
Mayor of the City of San Diego, California
FRED W. SICK

(SEAL)

City Clerk of the City of San Diego, California
By AUGUST M. WADSTROM

I HEREBY CERTIFY that the above and foregoing resolution was passed by the Council of the said City of San Diego, at the time and by the vote, above stated.

(SEAL)

FRED W. SICK
City Clerk of the City of San Diego, California
By AUGUST M. WADSTROM

Deputy.

RES OLUTION NO. 71251 ALLEY IN BLOCK 6, WILSHIRE PLACE.

BE IT RESOLVED by the Council of the City of San Diego, as follows:

That the plans, drawings, typical cross-sections, profiles and specifications for the grading, paving and otherwise improving of the ALLEY IN BLOCK 6, WILSHIRE PLACE, between the north line of El Cajon Boulevard and the south line of Meade Avenue, in the City of San Diego, California, as prepared by the City Engineer of the City of San Diego and filed in the office of the City Clerk of said City on April 8, 1940, under Document No. 319466, be, and the same are hereby approved and adopted as the official plans, drawings, typical cross-sections, profiles and specifications for said work and improvement.

BE IT FURTHER RESOLVED, that that certain Plat No. 1759, showing the exterior boundaries of the district to be included in the assessment for the work and improvement upon the said alley hereinabove mentioned, be, and the same is hereby approved; and the City Clerk of said City is hereby directed to file said plat in the office of the City Engineer

of said City.

RESOLUTION OF INTENTION NO. 71252 ALLEY IN BLOCK 6, WILSHIRE PLACE

RESOLVED, that it is the intention of the Council of the City of San Diego, California, to order the following work to be done and improvement to be made in said City, towit:

That the ALLEY IN BLOCK 6, WILSHIRE PLACE, in said City, between the north line of El Cajon Boulevard and the south line of Meade Avenue, be graded, and the subgrade prepared and paved with a Portland cement concrete pavement; and that a cast iron water main, connections, fittings and appurtenances be constructed therein.

All of the said work hereinbefore generally described shall be constructed in the manner, at the locations, within the limits, of the materials, and of the dimensions as shown upon and in accordance with the plans, profiles, drawings, typical cross-sections and specifications therefor contained in Document No. 319466, on file in the office of the City Clerk of said City, and copies of which are on file in the office of the City Engineer of said City, and by this reference thereto all said plans, profiles, drawings, typical cross-sections and specifications are made a part hereof.

The said Council hereby determines and declares that serial bonds shall be issued to represent each assessment of twenty-five dollars or more remaining unpaid after the full expiration of thirty days from the date of the warrant, to represent the expenses of said work and improvement. Said serial bonds shall extend over a period ending nine years from the second day of January next succeeding the fifteenth day of the next October following their date, and an even annual proportion of the principal sum thereof shall be payable by coupon on the second day of January every year after the fifteenth day of the next October following their date until the whole is paid. Said bonds shall bear interest at the rate of six per cent per annum, interest payable semi-annually by coupon, on all sums unpaid until the whole of said principal and interest are paid. Said bonds shall be issued and the principal and interest thereof shall be paid under and in pursuance of the Improvement Act of 1911, and amendments thereto.

That the contemplated work and improvement hereinbefore mentioned is in the opinion of said Council of more than local and ordinary public benefit, and the expenses of such work and improvement are made chargeable upon the district hereinafter described, and said Council does hereby declare said district to be the district benefited by said work and improvement, and to be assessed to pay the costs and expenses thereof. Said district is described as follows, to-wit: All that real property in the said City of San Diego included within the exterior boundary lines of said district, as shown upon that certain plat No.1759 indicating the exterior boundary lines of such district, which plat, approved by the Council is on file in the office of the City Engineer of said City; excepting therefrom all public streets, roads, alleys, avenue and highways. Reference is hereby made to said plat for a particular description of such district.

The Council in accordance with the provisions of Art. XIIof the Charter of said City, have ascertained and declared by the adoption of Resolution No. 71207, adopted on the 16th day of April, 1940, that the prevailing rate of per diem wages paid by private employers

in the said City of San Diego, for the same quality of service for a day of eight (8) hours for each craft, labor, type of workman or mechanic needed to execute said work, is as follows:

· · · · · · · · · · · · · · · · · · ·	Per 8 hour day	Per hour
Asphalt raker	\$ 5.00	\$ 0.625
Asphalt spreader	5. 00	0.625
Auto mechanic	6.00	0.75
Backfill machine operator	6.00	0.75
Blacksmith	6.00	0.75
Blademan	6.00	0.75
Bricklayer	12.00°	1.50
Bricklayer tander	7.00	ō.875
Bulldozer operator	6.00	0.75
Bulldozer operator over 50 HP	10.00	1.25
Carpenter	8.00	1.00
Caulker	6.00	0.75
Cement finisher	10.00	1.25
Clerk	6.00	0.75
Compressor operator	10.00	1.25
Concrete mixerman	7.00	0.875
Concrete spreader	5.00	0.625
Concrete tamper	5.00	0.625
Crane operator	9.00	
Driller	7.00	1.125 0.875
Drill sharpener	6.00	0.075
Electrician		0.75
	10.00	1.25
Engineer, hoisting	10.00	1.25
Engineer, asphalt plant	10.00	1.25
Finish machine operator	6.00	0.75
Form setter	6.00	0.75_
Jackhammer man	7.00	0.875
Kettleman, asphalt or lead	6.00	0.75
Laborer, common	5.00	0.625
Materialman	6.00	0.75
Pipelayer	6.00	0.75
Plumber	10.00	1.25
Powderman	6.00	0.75
Pumpman	6.00	9. 75
Reinforcing steel worker	10.00	1.25
Road grader operator	, 6.00	0.75
Roller operator	10.00	1.25
Shovel operator, 1 yard and over	10.00	1,-25
Shovel operator, less than 1 yard	8.00	1.00
Shovel fireman and watchman	7.00	0 <u>.87</u> 5
Shovel oiler	6.00	0.75
Teamster	5.00	0.625
Tractor operator, over 50 HP	10.00	1.25
Tractor operator, 50 HP and under	. 6.00	0.75
Time keeper	6.00	9.75
Trenching machine operator	10.00	1.25
Truck driver, 15,500 lbs and under	5.44	0.68
Truck driver, over 15,500 lbs	6.00	0.75
Watchman	5.00	0.625
Welder	`ll.00	1.375
Skilled labor not above listed	8.00	1.00

Legal holidays, including Sundays and Saturdays where crafts work a five day week, and other overtime when permitted by law, to be paid for at the rate of time and one-half. NOTICE IS HEREBY GIVEN, that on Tuesday, the 21st day of May, 1940, at 10:00 o'clock A.M., in the Council Chamber of the City Hall of said The City of San Diego, any and all persons having any objections to the proposed work or improvement, to the grade at which said work is to be done, or to the extent of the district to be assessed to pay the costs and expenses of said proposed work or improvement, may appear before said Council and show cause why said proposed improvement should not be carried out in accordance with this Resolution.

That the Clerk of said City be, and he is hereby directed to cause this Resolution of Intention to be published twice in the San Diego Union, a daily newspaper published and circulated in said City, and hereby designated for that purpose by the Council.

That the Clerk of said City be, and is hereby directed to mail notice of the adopt ion of this Resolution of Intention, postage prepaid, to all persons owning real property proposed to be assessed, whose names and addresses appear on the last equalized County Assessment Roll, at his address as shown upon such roll, and to any person, whether owner in fee or having a lien upon, or legal or equitable interest in any land within said proposed aistrict, who has filled his name and address and the designation of the land in which he is interested with the Clerk of said City, all in the time, form and manner required by law.

The Clerk of said City shall, upon completion of the mailing of said notices, file with the City Council an affidavit setting forth time and manner of the compliance with the above requirements for mailing such notices.

That the City Engineer of said City shall, after the adoption of this Resolution of Intention, cause to be conspicuously posted along the line of said contemplated work or improvement, at not more than three hundred feet in distance apart, but not less than three in all, notices of the passage of this Resolution of Intention, and when the work to be done is only upon an entire crossing or intersection, or any part thereof, he shall cause such notices to be conspicuously posted in front of each quarter block or irregular block liable to be assessed, and when the work is chargeable upon a district, he shall cause such notices to be conspicuously posted upon all open streets within such district at not more than three hundred feet in distance apart on each street so posted; all in the time, form and manner re quired by law; and thereupon said City Engineer shall cause to be filed in the office of the City Clerk of said City, an affidavit showing the posting of said notices of improvement.

All of the herein proposed work shall be done in pursuance of an Act of the Legislature of the State of California, designated as the "Improvement Act of 1911," approved

April 7, 1911, and amendments thereto.

Passed and adopted by the said Council of the said City of San Diego, California, this 23rd day of April, 1940, by the following vote, to-wit: YEAS-Councilmen: Simpson, Weggenman, Housh, Fish, Flowers and Mayor Benbough

NAYS-Councilmen: None

ABSENT-Councilman: Knox

ATTEST: P.J.BENBOUGH Mayor of the City of San Diego, California FRED W. SICK City Clerk of the City of San Diego, California. By AUGUST M. WADSTROM

(SEAL)

Deputy.

I HEREBY CERTIFY that the above and foregoing resolution was passed by the Council of the said City of San Diego, at the time and by the vote, above stated.

(SEAL)

FRED W. SICK.
City Clerk of the City of San Diego, California
By AUGUST M. WADSTROM

Deputy.

RESOLUTION NO. 71253
APPROVING ENGINEER'S REPORT AND FIXING TIME AND PLACE
FOR HEARING THEREON - PORTION OF MENLO AVENUE.

WHEREAS, the City Engineer of the City of San Diego, California, having made and filed on the 15th day of April, 1940, with the Clerk of the Council of said City of San Diego, a report in writing, on the proposed improvement of MENLO AVENUE, between the northerly line of El Cajon Boulevard and the north line of the Granada Tract, in the City of San Diego, California, in conformity with the provisions of the Special Assessment, Investigation, Limitation and Majority Protest Act of 1931; and

WHEREAS, this Council has duly considered said report; NOW, THEREFORE, BE IT RESOLVED by the Council of the City of San Diego, as follows:

That said report of the City Engineer be, and the same is hereby approved by this

Council.

BE IT FURTHER RESOLVED, that Tuesday, the 28th day of May, 1940, at 10:00 o'clock in the fore noon of said day and the Council Chamber on the second floor of the City Hall, in said City of San Diego, be, and the same hereby are appointed as the time and place for hearing on said report; that it be, and it is hereby ordered that such hearing shall be held before the Council of said City; and that the City Clerk of said City be, and he is hereby authorized and directed to mail notice, with postage thereon prepaid, to each person to whom land in the proposed assessment district is assessed on the last equalized assessment County assessment roll, at his address as shown on said roll, and to any person, whether owner in fee or having a lien upon or legal or equitable interest in any land within the proposed district, who has filed his name and address and a designation of the lands in which he is interested with said Clerk; said notice to be mailed at least thirty (30) days prior to the date of said hearing.

Passed and adopted by the said Council of the said City of San Diego, California,

this 23rd day of April, 1940, by the following vote, to-wit:

YEAS-Councilmen: Simpson, Weggenman, Housh, Fish, Flowers and Mayor Benbough

NAYS-Councilmen: None ABSENT-Councilman: Knox

ATTEST: P.J.BENBOUGH

Mayor of the City of San Diego, California

FRED W. SICK

(SEAL)

City Clerk of the City of San Diego, California
By AUGUST M. WADSTROM

I HEREBY CERTIFY that the above and foregoing resolution was passed by the Council of the said City of San Diego, at the time and by the vote, above stated.

FRED W. SICK

(SEAL)

City Clerk of the City of San Diego, California
By AUGUST M. WADSTROM

Deputy.

RESOLUTION NO. 71254
APPROVING ENGINEER'S REPORT AND FIXING TIME AND PLACE
FOR HEARING THEREON - PORTIONS OF MONROE AVENUE AND
OHIO STREET.

WHEREAS, the City Engineer of the City of San Diego, California, having made and filed on the 15th day of April, 1940, with the Clerk of the Council of said City of San Diego, a report in writing, on the proposed improvement of MONROE AVENUE, between the east line of 30th Street and the west line of Ohio Street; and OHIO STREET, between the south line of Madison Avenue and the westerly prolongation of the south line of Tract 3, Partition Map of the East Half of Pueblo Lot G, in said City, in conformity with the provisions of the Special Assessment, Investigation, Limitation and Majority Protest Act of 1931; and

WHEREAS, this Council has duly considered said report; NOW, THEREFORE, BE IT RESOLVED by the Council of the City of San Diego, as follows: That said report of the City Engineer be, and the same is hereby approved by this

Council.

BE IT FURTHER RESOLVED, that Tuesday, the 28th day of May, 1940, at 10:00 o'clock in the fore noone of said day and the Council Chamber on the second floor of the City Hall, in said City of San Diego, be, and the same hereby are appointed as the time and place for hearing on said report; that it be, and it is hereby ordered that such hearing shall be held before the Council of said City; and that the City Clerk of said City be, and he is hereby authorized and directed to mail notice, with postage thereon prepaid, to each person to whom land in the proposed assessment district is assessed on the last equalized assessment County assessment roll, at his address as shown on said roll, and to any person, whether owner in fee or having a lien upon or legal or equitable interest in any land within the proposed district, who has filed his name and address and a designation of the lands in which he is interested with said Clerk; said notice to be mailed at least thirty (30) days prior to the date of said hearing.

Passed and adopted by the said Council of the said City of San Diego, California, this 23rd day of April, 1940, by the following vote, to-wit: YEAS-Councilmen: Simpson, Weggenman, Housh, Fish, Elowers and Mayor Benbough

NAYS-Councilmen: None ABSENT-Councilman: Knox

ATTEST: P.J.BENBOUGH

Mayor of the City of San Diego, California

FRED W. SICK

City Clerk of the City of San Diego, California

By AUGUST M. WADSTROM

(SEAL)

(SEAL)

Deputy.

I HEREBY CERTIFY that the above and foregoing resolution was passed by the Council of the said City of San Diego, at the time and by the vote, above stated.

FRED W. SICK

City Clerk of the City of San Diego, California
By AUGUST M. WADSTROM

Deputy.

RESOLUTION NO. 71255 SPECIAL ASSESSMENT PROCEEDINGS FOR THE IMPROVEMENT OF A PORTION OF MAIN STREET.

WHEREAS, this Council did by its Resolution No. 70924, do and determine all the things required by Sections 2 and 13 of the "Special Assessment Investigation, Limitation and Majority Protest Act of 1931"; and

WHEREAS, the owners of more than fifteen per cent of the area of the proposed assessment district, as described in said Resolution No. 70924, did by their return post cards demand the investigation provided for by said Act; NOW, THEREFORE,

BE IT RESOLVED by this Council that it be, and it is hereby determined that the owners of more than fifteen per cent of the area of said assessment district by their return post cards did demand the making of the investigation as provided by said Act.

BE IT FURTHER RESOLVED, that the City Engineer of said City be, and he is hereby authorized and directed to prepare a written report upon the proposed improvement of MAIN STREET, between the southeasterly boundary line of the City of San Diego and the east line of 32nd Street, in the City of San Diego, California, which report shall contain, in addition to the matters mentioned in Section 2 of said Act, the following information, to-wit:

A. Map, plat or diagram showing:

1. The nature, location and extent of the improvement. 2. Each separate lot or parcel of land to be assessed.

B. The total estimated improvement cost:

1. Incidental expenses to be separately shown.

2. Cost of each class of construction must be separately shown.

C. Assessed value as per latest equalized County Assessment Roll.

1. Of each parcel to be assessed.

2. The total assessed value of lands to be assessed.

D. The total assessed value of improvements within the district. E. Total true value of all lands to be assessed, determined as per Section 2 of

said Act.

F. The true value of each parcel of the lands to be assessed. G. The per parcel, and the total outstanding special assessments (exclusive of interest and penalties); showing:

1. Direct special assessments (as under 1911 Street Act).

2. Unpaid, levied advalorem special assessments. H. Unlevied advalorem special assessments which will be levied upon each parcel

of land to be assessed to pay principal of bonds theretofore issued. 1. Estimated on each parcel of land to be assessed.

2. Total estimated amount of such special assessments upon all the lands to be assessed. Said estimates to be proportioned according to the assessed value on said last equalized assessment roll, and also proportioned according to zones (if any), and the percentages of such zones.

I. Estimated direct and advalorem special assessments in all proceedings in which

a resolution ordering work has been adopted, but assessment unlevied, showing:

1. Such estimates against each parcel of land to be assessed. 2. Total upon all the parcels of land to be assessed. The advalorem assessments to be computed in the manner provided in paragraph (i) of Section 3 of said Limitation Act.

J. Estimated assessments to be levied in this proceeding as follows:

1. Estimated assessments upon each parcel of land to be assessed. 2. Total assessment to be levied upon all the lands to be assessed.

K. Serial bonds to be issued to represent assessments of \$25.00 or over.

1. Number of years to run. 2. Actual rate of interest.

The full report to be made in conformity with the provisions of the "Special Assessment Investigation, Limitation and Majority Protest Act of 1931," and particularly with Section 3 thereof, and delivered to the Council.

Passed and adopted by the said Council of the said City of San Diego, California, this 23rd day of April, 1940, by the following vote, to-wit:

YEAS-Councilmen: Simpson, Weggenman, Housh, Fish, Flowers and Mayor Benbough

NAYS-Councilmen: None

ABSENT-Councilman: Knox

ATTEST: P.J.BENBOUGH Mayor of the City of San Diego, California FRED W. SICK City Clerk of the City of San Diego, California By August M. Wadstrom

(SEAL)

Deputy. I HEREBY CERTIFY that the above and foregoing resolution was passed by the Council of the said City of San Diego, at the time and by the vote, above stated.

(SEAL)

FRED W. SICK City Clerk of the City of San Diego, California AUGUST M. WADSTROM

Deputy.

RESOLUTION NO. 71256 RESOLUTION DETERMINING THAT THE PROPOSED ASSESSMENT FOR THE IMPROVEMENT OF THE ALLEY IN BLOCK "C", ALTADENA, AND A PORTION OF THORN STREET, IN THE CITY OF SAN DIEGO, WILL NOT EXCEED THE LIMITATIONS OF THE SPECIAL ASSESSMENT IN-VESTIGATION. LIMITATION AND MAJORITY PROTEST ACT OF 1931 AND AMENDMENTS THERETO.

WHEREAS, The City Engineer of the City of San Diego, California, did on the 5th day of March, 1940, file with the Clerk of the Council of said City a written report on the proposed improvement of the ALLEY IN BLOCK "C" ALTADENA, and THORN STREET, within the limits and as particularly described in Resolution No. 70257, adopted by the Council of said City November 8, 1939, in conformity with the provisions of the Special Assessment Investigation, Limitation and Majority Protest Act of 1931 and amendments thereto; and

WHEREAS, all investigations and reports provided for by said Act in connection with the said proposed improvement have been completed; NOW, THEREFORE,

BE IT RESOLVED by the Council of the City of San Diego, as follows: That the proposed assessment for the improvement of the ALLEY IN BLOCK "C", ALTA-DENA and THORN STREET, within the limits and as particularly described in said Resolution No. 70257, will not exceed the limitations of the Special Assessment Investigation, Limitation and Majority Protest Act of 1931 and amendments thereto.

BE IT FURTHER RESOLVED, that the City Engineer is hereby authorized and directed to prepare the necessary plans and specifications for the grading, paving, sidewalking and curbing of the ALLEY IN BLOCK "C", ALTADENA, and THORN STREET, in said City, within the limits and as particularly described in said Resolution No. 70257.

Passed and adopted by the said Council of the said City of San Diego, California,

this 23rd day of April, 1940, by the following vote, to-wit:

YEAS-Councilmen: Simpson, Weggenman, Housh, Fish, Knox, Flowers and Mayor Benbough

NAYS-Councilmen: None ABSENT-Councilmen: None

ATTEST: P.J.BENBOUGH Mayor of the City of San Diego, California,

(SEAL)

FRED W. SICK City Clerk of the City of San Diego, California By AUGUST M. WADSTROM

Deputy. I HEREBY CERTIFY that the above and foregoing resolution was passed by the Council of the said City of San Diego, at the time and by the vote, above stated.

(SEAL)

FRED W. SICK City Clerk of the City of San Diego, California By AUGUST M. WADSTROM

Deputy.

RESOLUTION NO. 71257 RELATING TO PROPOSED ASSESSMENT FOR IMPROVEMENTS IN PORTIONS OF IBSEN STREET.

BE IT RESOLVED, by the Council of the City of San Diego, California, that it contemplates the passage of a resolution of intention to make certain improvements for which an assessment will be levied, and that it is hereby determined as follows:

1. That the proposed improvement consists of the grading and paving of IBSEN STREET, between the northwesterly line of Rosecrans Street and the southeasterly line of Evergreen

Street, in the City of San Diego, California.
2. That the boundary of the proposed district of lands to be assessed to pay the costs and expenses of said contemplated improvement is shown upon that certain plat on file in the office of the City Clerk of said City under Document No. 319638. Reference is hereby made to said plat for a particular description of such district.

3. That said proposed improvement and said proposed assessment is to be done and made under the provisions of that certain act of the legislature of California commonly known and designated as the "Improvement Act of 1911" (Statutes of 1911, p. 730), and amend ments thereto.

4. That, after considering the preliminary report of the City Engineer thereon and having determined the above matters, the initial view of this Council is that the said contemplated improvement is one in which the probable assessments will not exceed the limitations set up by the "Special Assessment, Investigation, Limitation and Majority Protest Act of 1931."

BE IT FURTHER RESOLVED, that the City Clerk of said City of San Diego be, and he is hereby authorized and directed to mail, prepaid, post cards, each with an addressed reply post card attached thereto, with the return postage thereon guaranteed, giving notice of said contemplated action, by addressing and mailing said cards to each person to whom land in the proposed assessment district is assessed on the last equalized County Assessment Roll, at his address as shown upon such roll, and to any person, whether owner in fee or having a lien upon, or legal or equitable interest in any land within said proposed district, who has filed his name and address and the designation of the land in which he is interested with the said City Clerk. Said return post card as sent out shall be addressed to the City Clerk of San Diego; said Clerk shall file his affidavit of mailing such notices and must include therein a list of the names and addresses to whom such notices were sent, all in manner and form as provided by law.

Passed and adopted by the said Council of the said City of San Diego, California,

this 23rd day of April, 1940, by the following vote, to-wit:

YEAS-Councilmen: Simpson, Weggenman, Housh, Fish, Knox, Flowers and Mayor Benbough

NAYS-Councilmen: None ABSENT-Councilmen: None

> ATTEST: P.J.BENBOUGH Mayor of the City of San Diego, California FRED W. SICK City Clerk of the City of San Diego, California By AUGUST M. WADSTROM

(SEAL)

Deputy. I HEREBY CERTIFY that the above and foregoing resolution was passed by the Council of the said City of San Diego, at the time and by the vote, above stated. FRED W. SICK

(SEAL)

City Clerk of the City of San Diego, California By AUGUST M. WADSTROM

Deputy.

RESOLUTION NO. 71258 RELATING TO PROPOSED ASSESSMENT FOR IMPROVEMENTS IN PORTIONS OF DICKENS STREET AND EMERSON STREET.

BE IT RESOLVED, by the Council of the City of San Diego, California, that it contemplates the passage of a resolution of intention to make certain improvements for which an assessment will be levied, and that it is hereby determined as follows:

1. That the proposed improvement consists of the grading, paving and otherwise improving of DICKENS STREET, between the southeasterly line of Evergreen Street and the northeasterly prolongation of the southeasterly line of Lot 10, Block 29, Roseville; and EMERSON STREET, between the southeasterly line of Rosecrans Street and the northwesterly line of

Scott Street, in the City of San Diego, California. 2. That the boundary of the proposed district of lands to be assessed to pay the costs and expenses of said contemplated improvement is shown upon that certain plat on file in the office of the City Clerk of said City under Document No. 319637. Reference is hereby made to said plat for a particular description of such district.

3. That said proposed improvement and said proposed assessment is to be done and made under the provisions of that certain act of the legislature of California commonly known and designated as the "Improvement Act of 1911" (Statutes of 1911, p. 730), and amendments thereto.

4. That, after considering the preliminary report of the City Engineer thereon and having determined the above matters, the initial view of this Council is that the said contemplated improvement is one in which the probable assessments will not exceed the limitations set up by the "Special Assessment, Investigation, Limitation and Majority Protest Act of 1931."

BE IT FURTHER RESOLVED, that the City Clerk of said City of San Diego be, and he is hereby authorized and directed to mail, prepaid, post cards, each with an addressed reply post card attached thereto, with the return postage thereon guaranteed, giving notice of said contemplated action, by addressing and mailing said cards to each person to whom land in the

proposed assessment district is assessed on the last equalized County Assessment Roll, at his address as shown upon such roll, and to any person, whether owner in fee or having a lien upon, or legal or equitable interest in any land within said proposed district, who has filed his name and address and the designation of the land in which he is interested with the said City Clerk. Said return post card as sent out shall be addressed to the City Clerk of San Diego; said Clerk shall file his affidavit of mailing such notices and must include therein a list of the names and addresses to whom such notices were sent, all in manner and form as provided by law.

Passed and adopted by the said Council of the said City of San Diego, California,

this 23rd day of April, 1940, by the following vote, to-wit:

YEAS-Councilmen: Simpson, Weggenman, Housh, Fish, Knox, Flowers and Mayor Benbough NAYS-Councilmen: None

ABSENT-Councilmen: None

ATTEST: P.J.BENBOUGH

Mayor of the City of San Diego, California FRED W. SICK

City Clerk of the City of San Diego, California

(SEAL)

By AUGUST M. WADSTROM

Deputy. I HEREBY CERTIFY that the above and foregoing resolution was passed by the Council of the said City of San Diego, at the time and by the vote, above stated.

(SEAL)

FRED W. SICK City Clerk of the City of San Diego, California By AUGUST M. WADSTROM

Deputy.

RESOLUTION NO. 71259 RESOLUTION DIRECTING THE WORK TO BE DONE UNDER THE DIRECTION OF THE CITY ENGINEER - ALLEY IN BLOCK 25. RESUBDIVISION OF BLOCKS K AND L, TERALTA.

WHEREAS, the Council of the City of San Diego did, on the 19th day of March, 1940 pass its Resolution of Intention No. 71007 to order certain work to be done and improvement to be made in the ALLEY IN BLOCK 25, RESUBDIVISION OF BLOCKS K AND L, TERALTA, which Resolution of Intention is hereby expressly referred to for further particulars, and said Council did thereafter on the 23rd day of April, 1940, duly pass its Resolution Ordering Work No. 71250, ordering said work to be done and said improvement to be made in said Alley in Block 25, Resubdivision of Blocks K and L, Teralta, which said Resolution Ordering Work is also hereby referred to for further particulars; and

WHEREAS, said Council desires that said work be done under the direction of the

City Engineer of said City; NOW, THEREFORE,

BE IT RESOLVED, by the Council of the City of San Diego, as follows: That said Council does hereby direct that the aforesaid work shall be done under the direction of the City Engineer of said City, and the materials used shall comply with said specifications and be to the satisfaction of said City Engineer, instead of the Superintendent of Streets of said City.

Passed and adopted by the said Council of the said City of San Diego, California,

this 23rd day of April, 1940, by the following vote, to-wit:

YEAS-Councilmen: Simpson, Weggenman, Housh, Fish, Knox, Flowers and Mayor Benbough NAYS-Councilmen: None

ABSENT-Councilmen: None

ATTEST: P.J.BENBOUGH

Mayor of the City of San Diego, California

FRED W. SICK

City Clerk of the City of San Diego, California

By AUGUST M. WADSTROM

Deputy. I HEREBY CERTIFY that the above and foregoing resolution was passed by the Council of the said City of San Diego, at the time and by the vote, above stated.

(SEAL)

(SEAL)

FRED W. SICK City Clerk of the City of San Diego, California By AUGUST M. WADSTROM

Deputy.

RESOLUTION NO. 71260 RESOLUTION DIRECTING THE ASSESSMENT TO BE MADE AND SIGNED BY THE CITY ENGINEER - ALLEY IN BLOCK 25. RE-SUBDIVISION OF BLOCKS K AND L, TERALTA.

WHEREAS, the Council of the City of San Diego, did on the 19th day of March, 1940, pass Resolution of Intention No. 71007, ordering certain work and improvements to be made in oursuance of proceedings taken under the "Improvement Act of 1911" and which are described in said Resolution of Intention, reference to said Resolution being hereby expressly made for further particulars; and

WHEREAS, said Council desires that the assessment hereafter to be made in the proceeding shall be made and signed by the City Engineer; NOW, THEREFORE,

BE IT RESOLVED by the Council of the City of San Diego, as follows: That the assessment hereafter to be made, covering cost and expenses of the work to be done and improvement to be made, as described in said Resolution of Intention No.71007, shall be made and signed by the City Engineer instead of by the Superintendent of Streets of said City.

Passed and adopted by the said Council of the said City of San Diego, California, this 23rd day of April, 1940, by the following vote, to-wit: YEAS-Councilmen: Simpson, Weggenman, Housh, Fish, Knox, Flowers and Mayor Benbough

NAYS-Councilmen: None ABSENT-Councilmen: None

ATTEST: P.J.BENBOUGH Mayor of the City of San Diego, California FRED W. SICK

(SEAL)

City Clerk of the City of San Diego, California By AUGUST M. WADSTROM .

I HEREBY CERTIFY that the above and foregoing resolution was passed by the Council of the said City of San Diego, at the time and by the vote, above stated. FRED W. SICK

(SEAL)

City Clerk of the City of San Diego, California By AUGUST M. WADSTROM

Deputy.

RESOLUTION NO. 71261 RESOLUTION DIRECTING THE WORK TO BE DONE UNDER THE DIRECTION OF THE CITY ENGINEER - ALLEY IN BLOCK 1, CITY HEIGHTS ANNEX NO. 1.

WHEREAS, the Council of the City of San Diego did, on the 12th day of March, 1940, pass its Resolution of Intention No. 70966 to order certain work to be done and improvement to be made in the ALLEY IN BLOCK 1, CITY HEIGHTS ANNEX NO. 1, in said City, between the north line of University Avenue and the south line of Polk Avenue, which Resolution of Intention is hereby expressly referred to for further particulars, and said Council did thereafter on the 16th day of April, 1940, duly pass its Resolution Ordering Work No. 71249, ordering said work to be done and said improvement to be made in said Alley in Block 1, City Heights Annex No. 1, which said Resolution Ordering Work is also hereby referred to for further particulars; and

WHEREAS, said Council desires that said work be done under the direction of the

City Engineer of said City; NOW, THEREFORE,

BE IT RESOLVED, By the Council of the City of San Diego, as follows: That said Council does hereby direct that the aforesaid work shall be done under the direction of the City Engineer of said City, and the materials used shall comply with said specifications and be to the satisfaction of said City Engineer, instead of the Superintendent of Streets of said City.

Passed and adopted by the said Council of the said City of San Diego, California,

this 23rd day of April, 1940, by the following vote, to-wit:

YEAS-Councilmen: Simpson, Weggenman, Housh, Fish, Flowers and Mayor Benbough

NAYS-Councilmen: None ABSENT-Councilmen: None

ATTEST: P.J.BENBOUGH

Mayor of the City of San Diego, California

FRED W. SICK

(SEAL) City Clerk of the City of San Diego, California By AUGUST M. WADSTROM

Deputy.

I HEREBY CERTIFY that the above and foregoing resolution was passed by the Council of the said City of San Diego, at the time and by the vote, above stated. FRED W. SICK

(SEAL)

City Clerk of the City of San Diego, California By AUGUST M. WADSTROM

Deputy.

RESOLUTION NO. 71262 RESOLUTION DIRECTING THE ASSESSMENT TO BE MADE AND SIGNED BY THE CITY ENGINEER - ALLEY IN BLOCK 1, CITY HEIGHTS ANNEX NO.1.

WHEREAS, the Council of the City of San Diego, did on the 12th day of March, 1940 pass Resolution of Intention No. 70966, ordering certain work and improvements to be made in pursuance of proceedings taken under the "Improvement Act of 1911" and which are described in said Resolution of Intention, reference to said Resolution being hereby expressly made for further particulars; and

WHEREAS, said Council desires that the assessment hereafter to be made in the proceeding shall be made and signed by the City Engineer; NOW, THEREFORE,

BE IT RESOLVED by the Council of the City of San Diego, as follows:

That the assessment hereafter to be made, covering cost and expenses of the work to be done and improvement to be made, as described in said Resolution of Intention No.70966, shall be made and signed by the City Engineer instead of by the Superintendent of Streets of said City.

Passed and adopted by the said Council of the said City of San Diego, California, this 23rd day of April, 1940, by the following vote, to-wit:

YEAS-Councilmen: Simpson, Weggenman, Housh, Fish, Knox, Flowers and Mayor Benbough

NAYS-Councilmen: None

ABSENT-Councilmen: None

ATTEST: P.J.BENBOUGH

Mayor of the City of San Diego, California

FRED W. SICK

City Clerk of the City of San Diego, California By AUGUST M. WADSTROM

I HEREBY CERTIFY that the above and foregoing resolution was passed by the Council of the said City of San Diego, at the time and by the vote, above stated.

(SEAL)

(SEAL)

FRED W. SICK City Clerk of the City of San Diego. California By AUGUST M. WADSTROM

Deputy.

RESOLUTION NO. 71263

ALLEY IN BLOCK 147, MISSION BEACH.
WHEREAS, the Council of the City of San Diego proposes to adopt a resolution of intention under the Improvement Act of 1911, Stat. 1911, p. 730, and amendments thereto, for the grading, paving and otherwise improving of the ALLEY IN BLOCK 147, MISSION BEACH, between the easterly line of Mission Boulevard and the westerly line of Bayside Lane, in said City;

WHEREAS, the Council of the City of San Diego, pursuant to the authority vested in them by the provisions of the Improvement Act of 1911, and amendments thereto, will invite sealed proposals or bids for doing all of the work hereinbefore described, within said above described limits; NOW, THEREFORE,

BE IT RESOLVED by the Council of the City of San Diego, as follows: That in connection with said work and in accordance with the provisions of Art.XII of the Charter of the City of San Diego, this Council does hereby ascertain and declare that the prevailing rate of per diem wages paid by private employers in the City of San Diego for the same quality of service for a day of eight (8) hours for each craft, laborer, type of workman or mechanic needed to execute said work is as follows:

	Per 8 hour day	Per hour
Asphalt raker	\$ 5.00	\$ 0.625
Asphalt spreader	5.00	0.625
Auto mechanic	ნ₊00	0.75
Backfill machine operator	6.00	0.75
Blacksmith	6.00	0.75
Blademan	6.00	0.75
Bricklayer	12.00	1.50
Bricklayer tender	7.00	0.875

Bulldozer operator Bulldozer operator over 50 HP Carpenter Caulker	6.00 10.00 8.00 6.00	0.75 1.25 1.00 0.75
Cement finisher	10.00	1.25
Clerk	6.00	0.75
Compressor operator	10.00	1.25
Concrete mixerman Concrete spreader	7.00 5.00	0.875 0.625
Concrete tamper	5.00	0.625
Crane operator	9.00	1.125
Driller	7.00	0.875
Drill sharpener	6.00	0.75
Electrician	10.00	1.25
Engineer, hoisting	10.00	ī.25
Engineer, asphalt plant	10.00	1.25
Finish machine operator	6.00	o . 75
Form setter	6.00	o•75
Jackhammer man	7.00	0.875
Kettleman, asphalt or lead	6.00	0.75
Laborer, common	5.00	0.625
Materialman	6.00	0.75
Pipelayer	6.00	0.75
Plumber	10.00	1.25
Powderman	6.00	· 0.75
Pumpman	6.00	0.75
Reinforcing steel worker	10.00	1.25
Road grader operator	6.00	9.75
Roller operator	10.00	1.25
Shovel operator, 1 yard and over	10.00 8.00	1.25 1.00
Shovel operator, less than 1 yard Shovel fireman and watchman	7.00	0.875
Shovel oiler	6.00	0.75
Teamster	5.00	0.625
Tractor operator, over 50 HP	10.00	1.25
Tractor operator, 50 HP and under	6.00	0.75
Time keeper	6.00	0.75
Trenching machine operator	10.00	0.75 1.25 0.68
Truck driver, 15,500 lbs and under	5.44	0.68
Truck driver, over 15,500 lbs 8	5.00	0.75
Watchman	5.00	0.625
Welder	11.00	1.375
Skilled labor not above listed	00.8	1:00

Legal holidays, including Sundays and Saturdays where crafts work a five day week, and other overtime when permitted by law, to be paid for at the rate of time and one half.

The foregoing schedule of prevailing rates of per diem wages and rates for overtime and legal holidays, is based, unless otherwise specified, upon a working day of eight hours. In the event that laborers, workmen and mechanics are employed less than eight hours per day, or other basis specified, the per diem wages shall be deemed to be that fraction of the foregoing rates that the number of hours of employment bears to eight hours, or other basis specified.

Passed and adopted by the said Council of the said City of San Diego, California, this 23rd day of April, 1940, by the following vote, to-wit: YEAS-Councilmen: Simpson, Weggenman, Housh, Fish, Knox, Flowers and Mayor Benbough

NAYS-Councilmen: None ABSENT-Councilmen: None

ATTEST: P.J.BENBOUGH

Mayor of the City of San Diego, California

FRED W. SICK

City Clerk of the City of San Diego, California

(SEAL)

By AUGUST M. WADSTROM
Deputy.

I HEREBY CERTIFY that the above and foregoing resolution was passed by the Council of the said City of San Diego, at the time and by the vote, above stated.

FRED W. SICK

(SEAL)

City Clerk of the City of San Diego, California
By AUGUST M. WADSTROM

Deputy.

RESOLUTION NO. 71264

BE IT RESOLVED by the Council of the City of San Diego, as follows:

That the City Engineer is hereby directed to furnish the Council with a diagram of the property affected and benefited by the work and improvement on The Alley in Block 55, University Heights, as particularly described in Resolution of Intention No. 70635 and to be assessed to pay the expenses thereof.

RESOLVED by the Council of the City of San Diego, as follows:

That the City Manager be, and he is hereby authorized and directed to execute on behalf of the City of San Diego a pipe line license with C.F. Wupper, wherein said C.F. Wupper, as licensor, licenses the City of San Diego, as licensee, to construct and/or maintain a pipe line to be used for carrying water across or along the property of said licensor, for a period of five (5) years, at the rate of Ten Dollars (\$10.00) per year, payable by licensee yearly in advance, as per copy of said Pipe Line License filed in the office of the City Clerk of said City as Document No. 319720.

RESOLUTION NO. 71266

BE IT RESOLVED by the Council of the City of San Diego, as follows:
That the deed of J.D.Wier and Esther L. Wier, executed in favor of the City of San Diego, bearing date April 18, 1940, conveying to said City an easement and right of way for street purposes through, along and across a portion of Pueblo Lot 186 of the Pueblo Lands of San Diego, according to the map thereof made by James Pascoe in 1870 on file in the office of the City Engineer of said City, and of Lot 2 of the Subdivision of Block 12 of New Roseville, according to the Map thereof No. 664, filed for record in the office of the County Recorder of San Diego County, California, be, and the same is hereby accepted on the conditions therein expressed; and the lands therein conveyed are hereby set aside and dedicated to the public use as and for a public street, and the same are hereby named SCOTT STREET;

And the City Clerk of said City is hereby authorized and directed to file the said deed of record in the office of the County Recorder of San Diego County, California, together with a certified copy of this resolution.

RESOLUTION NO. 71267

BE IT RESOLVED by the Council of the City of San Diego, as follows:

That the deed of The Federal Land Bank of Berkeley, Carl H. Impink and Irene D.

Impink, executed in favor of the City of San Diego, bearing date March 29, 1940, conveying to said City an easement and right of way for street purposes through, along and across portions of Lots 13 and 14, E.W.Morse's Subdivision of the West Half of Pueblo Lot 1106, according to Map thereof No. 103, filed in the office of the County Recorder of San Diego County, California, be, and the same is hereby accepted on the conditions therein expressed; and the lands therein conveyed are hereby set aside and dedicated to the public use as and for public street, and the same are hereby named CAMINO DEL RIO;

And the City Clerk of said City is hereby authorized and directed to file the said deed of record in the office of the County Recorder of San Diego County, California,

together with a certified copy of this resolution.

RESOLUTION NO. 71268

BE IT RESOLVED by the Council of the City of San Diego, as follows:

That the deed of J.Hartley Taylor and Nettie B. Taylor, executed in favor of the City of San Diego, conveying to said City an easement and right of way for street purposes through, along and across portions of Pueblo Lot 1118 of the Pueblo Lands of San Diego, according to the Map thereof made by James Pascoe in the year 1870, a copy of which map is filed as Miscellaneous Map No. 36 in the office of the County Recorder of San Diego County, California; also, portions of Lots 4 and 5, in Pueblo Lot 1105, according to Partition Map of Pueblo Lots 1104 and 1105, filed in the office of the County Clerk of said County of San Diego in Civil Action No. 1029 of the Superior Court of the State of California, in and for the County of San Diego, be, and the same is hereby accepted on the conditions therein expressed; and the lands therein conveyed are hereby set aside and dedicated to the public use as and for a public street, and the same are hereby named CAMINO DEL RIO;

And the City Clerk of said City is hereby authorized and directed to file the said deed of record in the office of the County Recorder of San Diego County, California, togeth-

er with a certified copy of this resolution.

I HEREBY CERTIFY that the above and foregoing is a full, true and correct copy of Resolutions Nos. 71220 to 71268 inclusive of the Resolutions of the City of San Diego, California, as passed and adopted by the Council of said City on the 23d day of April, 1940.

FRED W. SICK

City Clerk of the City of San Diego, California.

By Helen M. Willia Deputy.

RESOLUTION NO. 71269

BE IT RESOLVED, by the Council of the City of San Diego, as follows:

That the protest of Austa F. Mathison, filed in the office of the City Clerk on April 29, 1940, under Document No. 319916, and the protest of Eugene H. Stevens, filed in the office of the City Clerk on April 29, 1940 under Document No. 319914, and the verbal protest of Arthur A. Schulz, against the Engineer's estimate on the cost for the proposed work of improving the ALLEY IN BLOCK 169, UNIVERSITY HEIGHTS, between the north line of Lincoln Avenue and the south line of Polk Avenue, be and they are hereby denied, and all other protests are hereby denied.

RESOLUTION NO. 71270

WHEREAS, the City of La Mesa, through its duly qualified officers, has at various times discussed with the members of the City Council of the City of San Diego a proposal to construct at its own expense a main outfall sewer line from its own boundaries to a point within the City of San Diego at or near the city outfall at Home Avenue; and WHEREAS, the said sewer line, after completion thereof, shall be and remain the

property of the City of San Diego; and

WHEREAS, it is intended by the City of La Mesa to use said main sewer line only for the effluent from its Imhoff treatment plant now operated by said City, up to and until such time as the City of San Diego constructs and completes a sewage disposal plant at a point intorwhich sewage from the City of La Mesa shall flow; and

WHEREAS, the City Manager of the City of San Diego has held various conferences with the officials of the said City of La Mesa with respect to the advisability of such a

project; and

WHEREAS, a proposed agreement has been drawn up, embodying the results of said many conferences, and is now on file with the City Clerk as Document No. 319912, to which reference is hereby made for further particulars; and

WHEREAS, the State Department of Public Health, by C. G. Gillespie, Chief of the Bureau of Sanitary Engineering, in a communication dated February 23, 1940; J.R.deFrees, Rear Admiral U.S.Navy, Commandant of the Eleventh Naval District, in a communication dated March 8, 1940; and Edward Beale, Director, Bureau of Sanitation of the City of San Diego, in a communication dated March 12, 1940, all find no objection to said proposal, which communications are now on file in the office of the City Clerk as Document No. 319911, reference to which is boroby made for first borotical and all the communication dated for first borotical and all the communication dated for first borotical and communication dated for first borotic dated for

which is hereby made for further particulars; and

WHEREAS, the City Manager recommends the terms of said agreement; NOW, THEREFORE, BE IT RESOLVED, by the Council of the City of San Diego, as follows:

That a majority of the members of the City Council be, and they are hereby author-

ized and directed to execute on behalf of said City, an agreement between the City of La Mesa and the City of San Diego for the uses and purposes hereinbefore set forth, as per the terms of said agreement filed with the City Clerk as Document No. 319912 aforesaid; subject, however, to said agreement having first been adopted by a majority in excess of two-thirds (2/3) of the electors of said City of La Mesa at a regular or special election, and subject, further, to plans and specifications by the City Engineer's office of the City of San Diego for the construction of said main sewer line and the delineation thereof.

Approved as to form by: JAMES J. BRECKENRIDGE

Passed and adopted by the said Council of the said City of San Diego, California, this 30th day of April, 1940, by the following vote, to-wit:

YEAS-Councilmen: Simpson, Weggenman, Housh, Fish, Knox, Flowers and Mayor Benbough NAYS-Councilmen: None

ABSENT-Councilmen: None

ATTEST: P.J.BENBOUGH
Mayor of the City of San Diego, California.

(SEAL)

(SEAL)

FRED W. SICK

City Clerk of the City of San Diego, California By AUGUST M. WADSTROM

I HEREBY CERTIFY that the above and foregoing resolution was passed by the Council of the said City of San Diego, at the time and by the vote, above stated.

FRED W. SICK City Clerk of the City of San Diego, California

By AUGUST M. WADSTROM

Deputy.

RESOLUTION NO. 71271

BE IT RESOLVED by the Council of the City of San Diego, as follows: Permission is hereby granted to George Denny, 3051 - 38th Street, to continue the operation of religious services in a tent erected by the Pentecostal Church on the southeast corner of 38th and Thorn Streets, for a period of sixty days from April 30, 1940, from 8:00 A.M. to 7 P.M. only.

 $$\rm R$ E S O L U T I O N NO. 71272 BE IT RESOLVED by the Council of the City of San Diego, as follows: The San Diego Consolidated Gas and Electric Company is hereby authorized and directed to install a 400 c.p. overhead street lamp at the intersection of Cleveland Avenue and Blaine Avenue.

R E S O L U T I O N NO. 71273
BE IT RESOLVED by the Council of the City of San Diego, as follows: The following permits are hereby granted to the S.E.S. Society, Pt. Loma, in connection with its annual fiesta to be held on Point Loma, May 11 and 12.

Permit for temporary wiring over Addison Street, between Scott and Shafter Streets, to consist of decorative strips down the sides, with cross-overs.

A free permit and inspection covering the wiring, to be installed by a competent

licensed electrician.

Permit for a parade on Addison Street, between Evergreen and Shafter Streets -

one at 8 P.M. on May 11 and one at 9 A.M. to 11 A.M. on May 12.

Temporary closing of Addison Street, between Scott and Shafter Streets from May 8 to May 13 inclusive, during the erection of decorations, the fiesta itself, and removal of the decorations.

The display of fire works on the evening of May 11, to be discharged on the bay front between Addison and Carlton Streets, in accordance with Ordinance No. 1313 New Series and in accordance with State law.

Permit for street dance in this area on Thursday May 9, Saturday May 11 and Sun-

day May 12, without license fee therefor.

The permits are granted subject to checking and approval by the building and electrical inspectors.

RESOLUTION NO. 71274

BE IT RESOLVED by the Council of the City of San Diego, as follows: A free food handling permit is hereby granted to the S.E.S. Society, Pt. Loma, for the annual Fiesta to be held on Point Loma - Addison Street, between Scott and Shafter Streets - on May 11 and 12, subject to regulation by the Health Department.

RESOLUTION NO. 71275

BE IT RESOLVED by the Council of the City of San Diego, as follows: Permission is hereby granted to Roy Thomas, 2906 B Street, to construct an 8' x 14' addition to the side of the existing residence, 4 feet from the east lot line and 12 feet from the north lot line on the south sixty feet of Lots 25 and 26 Block 89 E.W.Morse's Add., with a lot coverage of 50 per cent.

Variance to the restrictions of Section 8a of Ordinance 8924 as amended, be and it is hereby granted on the property mentioned above.

RESOLUTION NO. 71276

BE IT RESOLVED by the Council of the City of San Diego, as follows: Permission is hereby granted to Frank Funaro, 1861 National Avenue, to operate an apartment over storage room on Lots 33 to 35 Block 130 Mannasse and Schiller's Subdivision, in Zone M-1, with a side yard of 0 feet, a rear yard of 20 feet, and a lot coverage of 45

Variance to the restrictions of Section 8a of Ordinance 8924 as amended, be and it is hereby granted on the property mentioned above.

 $$\rm R$ E S O L U T I O N NO. 71277 BE IT RESOLVED by the Council of the City of San Diego, as follows: Permission is hereby granted to Margaret Swenson, 3561 - 6th Avenue, to operate a convalescent home at the above address on Lots 14, 15 & 16 Block 2 Crittenden's Addition for a period of three years, provided no patients are taken who might be called mental, alcoholic, or contagious cases, nor any signs displayed advertising the convalescent home. Variance to the restrictions of Ordinance 12988 be and it is hereby granted on the property mentioned above for a period of three years from the date of this resolution.

 $\tt R$ E S O L U T I(O N NO. 71278 BE IT RESOLVED by the Council of the City of San Diego, as follows: Permission is hereby granted to Alice Maude Horton and Maurice Horton, 117 - 2nd Avenue, Chula Vista, to construct two single-family residences on Lots 13, 14,15, Block 104 Resubdivision of Roseville, each residence to be on a lot 50 feet x 75 feet, facing Willow Street, provided that the setback of fifteen feet is maintained on both Macaulay and Willow Streets.

Variance to the restrictions of Ordinance 31 New Series, be and it is hereby granted on the property mentioned above.

BE IT RESOLVED by the Council of the City of San Diego, as follows:
The petition of Central Liquidating Company, 1200 Fourth Avenue, by H.K.Rumbaugh,
Secretary, for variance to the restrictions of Ordinance 13294 to permit the operation of a
restaurant at 1179 Coast Boulevard, La Jolla, on portions of Lots 1, 2 and 3 Block 59 La
Jolla Park, be and it is hereby denied:

R E S O LU T IO N NO. 71280

BE IT RESOLVED by the Council of the City of San Diego, as follows:

The petition of Harry LaVee, 1965 - 5th Avenue, for variance to the restrictions of Ordinance 12987 to permit the construction of an office building on Lot L Block 229, Horton's Addition, in Zone R-4, be and it is hereby denied.

R E S O LU T I O N NO. 71281

BE IT RESOLVED by the Council of the City of San Diego, as follows:

The petition of E. E. Nettleton and Harriet M. Nettleton for permission to construct an addition to a garage and the alteration of an existing building on the west 85 feet of the north 35.15 feet of Lot 1 Block 19 Bovyers Subdivision to the front property line of 35th Street, be and it is hereby denied.

RESOLUTION NO. 71282

BE IT RESOLVED by the Council of the City of San Diego, as follows:
The petition for paving Hugo Street between Rosecrans Street and Willow Street, contained in Document No. 319717, be and it is hereby granted. Type of pavement to be 4" asphalt concrete.

The City Engineer is hereby authorized and directed to prepare and submit a plat of the district to be assessed for this proposed improvement.

R E S O L U T I O N NO. 71283

BE IT RESOLVED by the Council of the City of San Diego, as follows:

The petition for the closing of Burnham Place between Van Dyke Avenue and Eairmount Avenue, contained in Document No. 319164, be and it is hereby denied.

RESOLUTION NO. 71284

BE IT RESOLVED by the Council of the City of San Diego, as follows:

An extension of ninety days' time from May 6, 1940, is hereby granted to Caudell & Johnson, by Arthur S. Johnson, for the completion of the contract for the improvement of the Alley in Block 53 University Heights, as more particularly described in Resolution of Intention No. 69806.

R E S O L U T I O N NO. 71285

BE IT RESOLVED by the Council of the City of San Diego, as follows:

The following claims, attached to Transmittal No. 41, of the Administration Building and Grounds Department, are hereby approved and allowed:

ing and aro	andb .DCpar omc.	no, are hereby approved and a	allowed:				, H
Claim Date	Order Num	ber -		Amount of	Claim	Claim Nu	mber
1/23/40	0447	Western Metal Supply Co.		1.84		0426	
11	0450	Southern California Baking	Company	4.94		0427	.
11	0472-0562	J.F.Zwiener		4.64		0428	
11		Hazard Gould & Co.		3.29		0429	
11		Pittsburgh Paints	•	2.05		0430	
11		City of San Diego		57.10		0431	
tt .		Pacific Garden Nursery		9.27		0432	1
11	0497	San Diego Consolidated Gas 8	k ć	J•=1		0172	l
:	•	Electric Co.		724.21		0433	1
. 11	0499	City Water Department		149.30		0434	1
17		County Telephone Department		3.65	•	0435	1
11 1		Electric Supplies Distribut:				0436	1 .
11	0505	Butler's Feed Mills		2.94		0437	Ì
f †		W.E.Roberts		25.00		0438	ļ
**	0510	Benton Roof & Paint Co.		8.06		0439	
17	0513	Austin Safe & Desk Company		10:00		044ó (
f1	0514	W.P.Fuller & Co.	•	4.09		0441	1 .
f †	0516	Blake, Moffitt & Towne		93 • 37		0442	I
11		County Garage		10.30		0443	
11	0518	County Stores Division		9.35		0444	ı
17		Hercules Oil Company		148.36		0445	
			•	-			ll l

R E S O L U T I O N NO. 71286

BE IT RESOLVED by the Council of the City of San Diego, as follows:

The petition of Pearl Mae Gregorie (formerly Pearl Mae Clauder), 3791 Arnold Avenue, for refund of Ten Dollars (\$10.00) for a zone variance applied for in error on Lots 1 and 2 Block 75 Park Villas, whereas petitioner owned Lots 1 and 2 Block 73, which would not have required a zone variance for the use that was to be made of the premises, be, and said petition is hereby denied.

R E S O L U T I O N NO. 71287

BE IT RESOLVED by the Council of the City of San Diego, as follows:

The invitation of the Library Commission and the City Librarian, for the Mayor and members of the Council to meet with them at their next regular meeting on Friday, May 10, 4 P.M., in the Library office, be and it is hereby accepted.

R E S O L U T I O N NO. 71288

BE IT RESOLVED by the Council of the City of San Diego, as follows:
The invitation of San Diego Race Relations Society, by Dennis V. Allen, President,
2844 Franklin Avenue, to be present at a patriotic program at Russ Auditorium, 7:30 P.M.
Friday, May 17, 1940, be and it is hereby accepted.

BE IT RESOLVED by the Council of the City of San Diego, as follows:

The San Diego Consolidated Gas and Electric Company is hereby authorized and directed to install overhead street lamps at the following locations:

Poplar Street at Tuberose Street, 400 c.p.
Wightman Street at Arnold Avenue, 400 c.p.
Clovis Street at Temecula Street, 400 c.p.
Clovis Street at Mentone Street, 400 c.p.
West Point Loma Boulevard at Temecula Street, 600 c.p.

RESOLVED by the Council of the City of San Diego, as follows:

The City Manager is hereby authorized and directed to cause a 27-foot passenger

zone to be painted on the east side of First Avenue, at a point starting immediately north
of the red zone at the fire hydrant which is located just north of Broadway, to serve the

Broadway Building, 1017 First Avenue.

RESOLUTION NO. 71291

BE IT RESOLVED by the Council of the City of San Diego, as follows:

That the Purchasing Agent be, and he is hereby authorized to sell or otherwise dispose of 1842 feet of the 32" abandoned Otay-San Diego First Main Pipe Line, in the Sweetwater Valley, in accordance with the provisions of Section 5.07 of Ordinance No. 258, known as the Administrative Code.

R E S O L U T I O N NO. 71292

BE IT RESOLVED by the Council of the City of San Diego, as follows:

That the bid of the United States Pipe & Foundry Company to furnish the City of
San Diego with 288 feet of 6" and 4716 feet of 12" cast iron pipe, for the sum of \$11,312.36
be, and the same is hereby accepted; and the contract for furnishing same is hereby awarded

to said United States Pipe & Foundry Company.

BE IT FURTHER RESOLVED that the City Manager of the City of San Diego is hereby authorized and instructed to enter into and execute on behalf of the City of San Diego, a

contract with said United States Pipe & Foundry Company pursuant to the plans and specifications therefor on file in the office of the City Clerk.

That the City Clerk return all checks submitted herewith, with the exception of checks submitted by the low and the second low bidder.

Approved as to form: D.L.AULT

RESOLVED by the Council of the City of San Diego, as follows:

Permissinn is hereby granted to Bureau of Radio and Electrical Appliances of San Diego County, by W.C. Gill, 3053 - 6th Avenue, to install temporary wiring in the Federal Housing Building, Balboa Park, for the fourth annual Spring Fair, to be held April 30 to May 5, both inclusive. The wiring is to be open type, installed under the supervision of the City Electrical Department, and removed at the close of the fair, without the payment offees therefor.

RESOLUTION NO. 71294 ALLEY IN BLOCK 147, MISSION BEACH.

BE IT RESOLVED by the Council of the City of San Diego, as follows:
That the plans, drawings, typical cross-sections, profiles and specifications
for the grading, paving and otherwise improving of the ALLEY IN BLOCK 147, MISSION BEACH,
between the easterly line of Mission Boulevard and the westerly line of Bayside Lane, in
said City, as prepared by the City Engineer of the City of San Diego and filed in the office
of the City Clerk of said City on April 15, 1940, under Document No. 319643, be, and the
same are hereby approved and adopted as the official plans, drawings, typical cross-sections,
profiles and specifications for said work and improvement.

BE IT FURTHER RESOLVED that that certain Plat No. 1789, showing the exterior boundaries of the district to be included in the assessment for the work and improvement upon the said alley hereinabove mentioned, be, and the same is hereby approved; and the City Clerk of said City is hereby directed to file said plat in the office of the City Engineer

of said City.

RESOLUTION NO. 71295
BE IT RESOLVED by the Council of the City of San Diego, as follows:

WHEREAS, pursuant to Section 107 of the Charter of the City of San Diego, and Section 12.01 of Ordinance No. 258 (New Series) of the ordinances of said City, as amended, which said ordinance is commonly known and referred to as the Administrative Code, the City Council is required from time to time to determine the officers and employees of the City who shall give bonds for the faithful performance of their duties, and to fix the amount of such bonds; NOW, THEREFORE,

BE IT RESOLVED by the Council of the City of San Diego, as follows:
That in addition to the officers and employees mentioned in Resolution No. 67722,
and until the further action of this Council, the following named officers and employees of
The City of San Diego shall give bonds for the faithful performance of their duties in the
penal sums set opposite the titles of said officers and employees, to-wit:
Supervisor of Activities, San Diego, California \$2,000.00

Approved as to form: D.L.AULT APPROVED APR 29 1940 F.A.RHODES, City Manager.

RESOLUTION OF INTENTION NO. 71296

ALLEY IN BLOCK 147, MISSION BEACH.

RESOLVED, that it is the intention of the Council of the City of San Diego, California, to order the following work to be done and improvement to be made in said City, towit:

That the ALLEY IN BLOCK 147, MISSION BEACH, in said City, between the easterly line of Mission Boulevard and the westerly line of Bayside Lane, be graded, and the subgrade prepared and paved with a Portland cement concrete pavement; and that cast iron pipe sewer laterals and copper water service connections and appurtenances be constructed therein.

All of the said work hereinbefore generally described shall be constructed in the manner, at the locations, within the limits, of the materials, and of the dimensions as shown upon and in accordance with the plans, profiles, drawings, typical cross-sections and specifications therefor contained in Document No. 319643, on file in the office of the City

Clerk of said City, and copies of which are on file in the office of the City Engineer of said City, and by this reference thereto all said plans, profiles, drawings, typical cross-

sections and specifications are made a part hereof.

The said Council hereby determines and declares that serial bonds shall be issued to represent each assessment of twenty-five dollars or more remaining unpaid after the full expiration of thirty days from the date of the warrant, to represent the expenses of said work and improvement. Said serial bonds shall extend over a period ending nine years from the second day of January next succeeding the fifteenth day of the next October following their date, and an even annual proportion of the principal sum thereof shall be payable by coupon on the second day of January every year after the fifteenth day of the next October following their date until the whole is paid. Said bonds shall bear interest at the rate of six per cent per annum, interest payable semi-annually by coupon, on all sums unpaid until the whole of said principal and interest are paid. Said bonds shall be issued and the principal and interest thereof shall be paid under and in pursuance of the Improvement Act of 1911, and amendments thereto.

That the contemplated work and improvement hereinbefore mentioned is in the opinion of said Council of more than local and ordinary public benefit, and the expenses of such work and improvement are made chargeable upon the district hereinafter described, and said Council does hereby declare said district to be the district benefited by said work and improvement, and to be assessed to pay the costs and expenses thereof. Said district is described as follows, to-wit: All that real property in the said City of San Diego included within the exterior boundary lines of said district, as shown upon that certain plat No. 1789, indicating the exterior boundary lines of such district, which plat, approved by the Council, is on file in the office of the City Engineer of said City; excepting therefrom all public streets, roads, alleys, avenue and highways. Reference is hereby made to said plat

for a particular description of such district.

The Council in accordance with the provisions of Art. XII of the Charter of said City, have ascertained and declared by the adoption of Resolution No. 71263, adopted on the 23rd day of April, 1940, that the prevailing rate of per diem wages paid by private employers in the said City of San Diego, for the same quality of service for a day of eight (8) hours for each craft, labor, type of workman or mechanic needed to execute said work, is as follows:

Per 8 hour day

Per hour

	Per o nour day	\$ 0.625
Asphalt raker	\$ 5.00	\$ 0.625
Asphalt spreader	5.00	0.625
Auto mechanic	6.00	0.75
Backfill machine operator	< 6.00	0.75
Blacksmith	6.00	o•75
Blademan	6.00	0.75
Bricklayer	12.00	1.50
Bricklayer tender	7.00	0.875
Bulldozer operator	6.00	0.75
	10.00	1.25
Bulldozer operator over 50 HP	8.00	1.00
Carpenter		
Caulker	6.00	0.75
Cement finisher	10.00	1.25
Clerk	6.00	0.75
Compressor operator	10.00	1.25
Concrete mixerman	7.00	0.875
Concrete spreader	5.00	0.625
Concrete tamper	5.00	0.625
Crane operator	9.00	1.125
Driller	7.00	0.875
Drill sharpener	6.00	o.75
Electrician	10.00	1.25
Engineer, hoisting	10.00	1.25
Engineer, asphalt plant	10.00	1.25
Finish machine operator	6.00	°•75
Form setter	6.00	°•75_
Jackhammer man	7.00	o <u>.87</u> 5
Kettleman, asphalt or lead	6.00	0.75
Laborer, common	5.00	0.625
Materialman	6.00	0.75
Pipelayer	6.00	°•75
Plumber	10.00	1.25
Powderman	6.00	0.75
Pumpman	6.00	7.75
Reinforcing steel worker	. 10.00	1.25
Road grader operator	. 6.00	9,75
Roller operator	10.00	1.425
Shovel operator, 1 yard and over	10.00	1.25
Shovel operator, less than 1 yard	8.00	1.00
Shovel fireman and watchman	7.00	0.875
Shovel oiler	6.00	0.75
Teamster	. 5.00	: 0.625
Tractor operator, over 50 HP	10.00	1.25
Tractor operator, 50 HP and under	6.00	0.75
Time keeper	6.00	0.75
Trenching machine operator	10.00	1.25
Truck driver, 15,500 lbs and under	5.44	0.68
Truck driver, over 15,500 lbs	6.00	0.75
Watchman	5.00	0.625
Welder	11.00	1.375
Skilled labor not above listed	8.00	1.00

Legal holidays, including Sundays and Saturdays where crafts work a five day week, and other overtime when permitted by law, to be paid for at the rate of time and one half.

NOTICE IS HEREBY GIVEN, that on Tuesday, the 28th day of May, 1940, at 10:00 o'clock A.M., in the Council Chamber of the City Hall of said The City of San Diego, any and all persons having any objections to the proposed work or improvement, to the grade at which said work is to be done, or to the extent of the district to be assessed to pay the costs and expenses of said proposed work or improvement, may appear before said Council and show cause why said proposed improvement should not be carried out in accordance with this Resolution.

That the Clerk of said City be, and he is hereby directed to cause this Resolution of Intention to be published twice in the San Diego Union, a daily newspaper published and circulated in said City, and hereby designated for that purpose by the Council.

That the Clerk of said City be, and is hereby directed to mail notice of the adoption of this Resolution of Intention, postage prepaid, to all persons owning real property proposed to be assessed, whose names and addresses appear on the last equalized County Assessment Roll, at his address as shown upon such roll, and to any person, whether owner in fee or having a lien upon, or legal or equitable interest in any land within said proposed district, who has filed his name and address and the designation of the land in which he is

interested with the Clerk of said City, all in the time, form and manner required by law.

The Clerk of said City shall, upon the completion of the mailing of said notices, file with the City Council an affidavit setting forth time and manner of the compliance with the above requirements for mailing such notices.

That the City Engineer of said City shall, after the adoption of this Resolution of Intention, cause to be conspicuously posted along the line of said contemplated work or improvement, at not more than three hundred feet in distance apart, but not less than three in all, notices of the passage of this Resolution of Intention, and when the work to be done is only upon an entire crossing or intersection, or any part thereof, he shall cause such notices to be conspicuously posted in front of each quarter block or irregular block liable to be assessed, and when the work is chargeable upon a district, he shall cause such notices to be conspicuously posted upon all open streets within such district at not more than three hundred feet in distance apart on each street so posted; all in the time, form and manner required by law; and thereupon said City Engineer shall cause to be filed in the office of the City Clerk of said City, an affidavit showing the posting of said notices of improvement.

All of the herein proposed work shall be done in pursuance of an Act of the Legis lature of the State of California, designated as the "Improvement Act of 1911," approved April 7, 1911, and amendments thereto.

Passed and adopted by the said Council of the said City of San Diego, California,

this 30th day of April, 1940, by the following vote, to-wit: YEAS-Councilmen: Simpson, Weggenman, Housh, Fish, Knox, Flowers and Mayor Benbough

NAYS-Councilmen: None

ABSENT-Councilmen: None

ATTEST: P.J.BENBOUCH
Mayor of the City of San Diego, California
FRED W. SICK
City Clerk of the City of San Diego. California

(SEAL)

City Clerk of the City of San Diego, California
By August M. Wadstrom
Deputy.

I HEREBY CERTIFY that the above and foregoing resolution was passed by the Council of the said City of San Diego, at the time and by the vote, above stated.

(SEAL)

FRED W. SICK
City Clerk of the City of San Diego, California
By AUGUST M. WADSTROM

Deputy.

RESOLUTION OF AWARD NO. 71297 MONROE AVENUE AND MISSION AVENUE.

RESOLVED, that the Council of the City of San Diego, California, having in open session on the 23rd day of April, 1940, opened, examined and publicly declared all sealed proposals or bids for the following work to be done and improvement to be made in said City, to-wit:

All the street work and improvement described in Resolution of Intention No.70876 adopted by the Council on February 27, 1940, and on file in the office of the City Clerk of said City for the grading, paving and otherwise improving of MONROE AVENUE and MISSION AVENUE, in the City of San Diego, California, within the limits and as particularly described in said Resolution of Intention.

For a particular description of the work reference is hereby made to said Resolution of Intention.

The costs and expenses of said work and improvement are to be assessed upon the district which is more particularly described in said Resolution of Intention.

The said Council determined that serial bonds extending over a period ending nine years from the second day of January next succeeding the fifteenth day of the next October following their date, bearing interest at the rate of six per cent. per annum, shall be issued to represent assessments of twenty-five dollars or more for the expenses of said work and improvement, as provided by the Improvement Act of 1911, and amendments thereto.

For further particulars, reference is hereby made to said Resolution of Intention. Said Council hereby rejects all of said proposals or bids, except the next herein mentioned, and hereby awards the contract for said work or improvement to the lowest, regular responsible bidder, to-wit: To GRIFFITH COMPANY, a corporation, at the prices named in its bid, for said work, on file in the office of the Clerk of said City of San Diego, to-wit:

and appurtenances, laid, per lineal foot, . . . \$ 1.10

The City Clerk of said City is hereby directed to cause a notice of this award to be published twice in the San Diego Union, a daily newspaper published and circulated in

said City, and hereby designated for that purpose by said Council.

Passed and adopted by the said Council of the said City of San Diego, California,

this 30th day of April, 1940, by the following vote, to-wit: YEAS-Councilmen: Simpson, Weggenman, Housh, Fish, Knox, Flowers and Mayor Benbough

NAYS-Councilmen: None ABSENT-Councilmen: None

ATTEST: P.J.BENBOUGH
Mayor of the City of San Diego, California
FRED W. SICK
City Clerk of the City of San Diego, California
By AUGUST M. WADSTROM

(SEAL)

I HEREBY CERTIFY that the above and foregoing resolution was passed by the Council of the said City of San Diego, at the time and by the vote, above stated.

(SEAL)

FRED W. SICK
City Clerk of the City of San Diego, California
By AUGUST M. WADSTROM

Deputy.

RESOLUTION OF AWARD NO. 71298
KENSINGTON MANOR LIGHTING DISTRICT NO.1.

RESOLVED, that the Council of the City of San Diego, California, having in open session on the 23rd day of April, 1940, opened, examined and publicly declared all sealed proposals or bids offered for doing the following work, to-wit:

The furnishing of electric current for the lighting of the ornamental street.

The furnishing of electric current for the lighting of the ornamental street lights located on:

KENSINGTON DRIVE, between Jefferson Avenue and Hilldale Road; CANTERBURY DRIVE, for its entire length; SUSSEX DRIVE, for its entire length;

```
WESTMINSTER TERRACE, for its entire length;
           NORFOLK TERRACE, between Kensington Drive and the easterly line of Kensington
Manor Unit No. 1:
           ROCHESTER ROAD, for its entire length;
           LYMER DRIVE, for its entire length;
           MARLBOROUGH DRIVE, between Jefferson Avenue and Palisades Road;
           EDGEWARE ROAD, between the westerly prolongation of the southerly line of Lot 10,
Block 13, Kensington Park and Canterbury Drive, and between Middlesex Drive and Bedford
Drive:
           HEMPSTEAD CIRCLE, for its entire length;
           HILLDALE ROAD, for its entire length;
           MIDDLESEX DRIVE, for its entire length;
          BEDFORD DRIVE, for its entire length;
HASTINGS ROAD, for its entire length;
BRISTOL ROAD, for its entire length;
ROXBURY ROAD, for its entire length;
           BRAEBURN ROAD, for its entire length; PALISADES ROAD, for its entire length; and
           RIDGEWAY, for its entire length.
           Such furnishing of electric current shall be for a period of one year, from and
including May 1, 1940, to-wit, to and including April 30, 1941.

All of said work shall be done strictly in accordance with the plans and specifi-
cations contained in the report of the City Engineer of said City, being document entitled,
"Engineer's Report and Assessment for Kensington Manor Lighting District No.1", filed Febru
ary 14, 1940, in the office of the City Clerk of said City.
           Said Council hereby rejects all of said proposals or bids, except the next herein
mentioned, and hereby awards the contract for said work to the lowest responsible bidder, to
wit: To: SAN DIEGO CONSOLIDATED GAS & ELECTRIC COMPANY, at the prices specified in its bid
for said work, on file in the office of the Clerk of said City of San Diego, to-wit: ONE THOUSAND EIGHT HUNDRED EIGHTY-ONE AND 60/100 DOLLARS ($1,881.60).
           And said Council does hereby require and fix the sum of FOUR HUNDRED SEVENTY-ONE
DOLLARS ($471.00) as the penal sum of the undertaking to be given for the faithful perform-
ance of the contract for the doing of said work.
The Clerk of said City of San Diego is hereby directed to serve written notice up on the said SAN DIEGO CONSOLIDATED GAS & ELECTRIC COMPANY, the bidder depositing the said
lowest responsible bid, that the contract has been awarded to said bidder, for the doing
of said work.
           AND BE IT FURTHER RESOLVED, that a majority of the members of the Council of said
City of San Diego be, and they are, authorized and directed to enter into said contract with
said SAN DIEGO CONSOLIDATED GAS & ELECTRIC COMPANY on behalf of said City of San Diego.
           Passed and adopted by the said Council of the said City of San Diego, California,
this 30th day of April, 1940, by the following vote, to-wit:
YEAS-Councilmen: Simpson, Weggenman, Housh, Fish, Knox, Flowers and Mayor Benbough
NAYS-Councilmen: None
ABSENT-Councilmen: None
                                                            ATTEST: P.J.BENBOUGH
                                                 Mayor of the City of San Diego, California FRED W. SICK
(SEAL)
                                            City Clerk of the City of San Diego, California
                                                            By AUGUST M. WADSTROM
                                                                                 Deputy.
           I HEREBY CERTIFY that the above and foregoing resolution was passed by the Coun-
cil of the said City of San Diego, at the time and by the vote, above stated.
                                                            FRED W. SICK
(SEAL)
                                            City Clerk of the City of San Diego, California
                                                           By AUGUST M. WADSTROM
                                                                                   Deputy.
                                 RESOLUTION ORDERING WORK NO. 71299
                      ALLEY IN BLOCK 133, UNIVERSITY HEIGHTS, AND PORTION
                     OF TYLER AVENUE.
           RESOLVED, by the Council of the City of San Diego, California, that the public
interest and convenience require the work hereinafter described to be done, and therefore
the said Council hereby orders the following work to be done and improvement to be made in
said City, to-wit:
All the street work described in Resolution of Intention No. 71005, adopted by the Council March 19, 1940, and on file in the office of the City Clerk of said City for the
grading and paving of the ALLEY IN BLOCK 133, UNIVERSITY HEIGHTS, and a portion of TYLER AVENUE, in the City of San Diego, California, within the limits and as particularly describ-
ed in said Resolution of Intention.
           For a particular description of the work reference is hereby made to said Resolu-
tion of Intention.
           The costs and expenses of said work and improvement are to be assessed upon the
district which is more particularly described in said Resolution of Intention.
           The said Council determined that serial bonds extending over a period ending nine
years from the second day of January next succeeding the fifteenth day of the next October
following their date, bearing interest at the rate of six per cent per annum, shall be issued
to represent assessments of twenty-five dollars or more for the expenses of said work and in-
provement, as provided by the Improvement Act of 1911, and amendments thereto.
           For further particulars, reference is hereby made to said Resolution of Intention.
           The City Clerk of said City is hereby directed to post conspicuously for five (5)
days, on or near the Council chamber door of the said Council, in the manner and form re-
quired by law, a notice, with specifications, together with a copy of the prevailing wage
adopted by Resolution No. 70977, adopted on the 12th day of March, 1940, all of which is
more particularly set forth in the Resolution of Intention, inviting sealed proposals or
bids for doing the work ordered; and said Clerk is hereby directed to publish twice in the
San Diego Union a daily newspaper published and circulated in said City, and hereby designat -
ed for that purpose by said Council a notice inviting such proposals for doing the said work,
and referring to the specifications and prevailing wage schedule posted or on file.
          Passed and adopted by the said Council of the said City of San Diego, California,
this 30th day of April, 1940, by the following vote, to-wit:
YEAS-Councilmen: Simpson, Weggenman, Housh, Fish, Knox, Flowers and Mayor Benbough
NAYS-Councilmen: None
ABSENT-Councilmen: None
                                                            ATTEST: P.J.BENBOUGH
                                                 Mayor of the City of San Diego, California
                                                            FRED W. SICK
```

(SEAL)

By AUGUST M. WADSTROM

Deputy.

City Clerk of the City of San Diego, California

I HEREBY CERTIFY that the above and foregoing resolution was passed by the Council of the said City of San Diego, at the time and by the vote, above stated. FRED W. SICK

(SEAL)

City Clerk of the City of San Diego, California By AUGUST M. WADSTROM

Deputy.

RESOLUTION NO. 71300 APPOINTING TIME AND PLACE FOR HEARING PROTESTS, AND DIRECTING CLERK TO GIVE NOTICE OF SAID HEARING. SAN DIEGO, LIGHTING DISTRICT NO. 1.

WHEREAS, the City Engineer of the City of San Diego, California, having made and filed on the 22nd day of April, 1940, with the Clerk of the Council of said City of San Diego, a report, in writing, as required by Resolution of Intention No. 71119, adopted by said Council on the 2nd day of April, 1940, and on file in the office of the City Clerk of said City, and said Clerk having presented the said report to said Council for consideration, and said report appearing in all particulars to be in the form and substance required by law, NOW, THEREFORE.

BE IT RESOLVED, by the Council of the City of San Diego, as follows: That Tuesday, the 28th day of May, 1940, at 10:00 o'clock in the fore noon of said day, and the Council Chamber on the third floor of the City Hall, in said City of San Diego be, and the same hereby are appointed as the time and place for hearing protests in relation to the following proposed improvement, to-wit:

The furnishing of electric current for the lighting of the ornamental street lights located on the following streets, in the City of San Diego, California, to-wit:

INDIA STREET, between Ivy Street and Broadway; COLUMBIA STREET, between Beech Street and Broadway; STATE STREET, between Elm Street and Broadway; UNION STREET, between B Street and Broadway; FRONT STREET, between B Street and Broadway; FERST AVENUE, between Beech Street and Broadway; SECOND AVENUE, between B Street and Broadway; THIRD AVENUE, between A Street and Market Street; FOURTH AVENUE, between Ivy Street and Market Street; FIFTH AVENUE, between Laurel Street and K Street; SIXTH AVENUE, between A Street and Island Avenue; SEVENTH AVENUE, between Beech Street and F Street; EIGHTH AVENUE, between Beech Street and Market Street; NINTH AVENUE, between B Street and Market Street; TENTH AVENUE, between B Street and Market Street; ELEVENTH AVENUE, between B Street and Market Street;
TWELFTH AVENUE, between Russ Boulevard and Imperial Avenue;
SIXTEENTH STREET, between C Street and the south line of Sherman's Addition; ASH STREET, between Seventh Avenue and Eighth Avenue; A STREET, between India Street and Eighth Avenue;
B STREET, between Kettner Boulevard and Twelfth Avenue;
C STREET, between Kettner Boulevard and Twelfth Avenue;
BROADWAY; between Pacific Highway and Sixteenth Street;
E STREET; between India Street and Sixteenth Street;
F STREET, between Columbia Street and Sixteenth Street; MARKET STREET, between the east line of State Street produced south and Sixteenth

Street;

IMPERIAL AVENUE, between National Avenue and Thirteenth Street; and NATIONAL AVENUE, between Twelfth Avenue and Sixteenth Street.

Such furnishing of electric current shall be for the period of one year from and

including July 1, 1940, to-wit, to and including June 30, 1941.

And said Clerk of said Council is hereby directed to cause to be conspicuously posted along all streets and parts of streets and other public places and rights of way owned or held by said City where any work or improvement described in said Resolution of Intention is to be done or made, notices of the passage of said Resolution of Intention and of the filing of said report, in the manner and in the form required by law, and shall also cause a notice similar in substance to be published by two consecutive insertions in The San Diego Union, a daily newspaper published and circulated in the City of San Diego, said newspaper being hereby designated by said Council for that purpose.

And said Clerk is hereby further directed to post and publish the said notice, as above provided, at least ten days before the date set for the hearing of said protests. Passed and adopted by the said Council of the said City of San Diego, California,

this 30th day of April, 1940, by the following vote, to-wit:

YEAS-Councilmen: Simpson, Weggenman, Housh, Fish, Knox, Flowers and Mayor Benbough NAYS-Councilmen: None

ABSENT-Councilmen: None

ATTEST: P.J.BENBOUGH Mayor of the City of San Diego, California FRED W. SICK City Clerk of the City of San Diego, California By AUGUST M. WADSTROM

(SEAL)

Deputy. I HEREBY CERTIFY that the above and foregoing resolution was passed by the Council of the said City of San Diego, at the time and by the vote, above stated.

FRED W. SICK

City Clerk of the City of San Diego, California By AUGUST M. WADSTROM Deputy.

(SEAL)

RESOLUTION NO. 71301 APPROVING ENGINEER'S REPORT AND FIXING TIME AND PLACE FOR

HEARING THEREON - PORTION OF 36TH STREET. WHEREAS, the City Engineer of the City of San Diego, California, having made and filed on the 23rd day of April, 1940, with the Clerk of the Council of said City of San Diego, a report in writing, on the proposed improvement of 36TH STREET, between the north line of Adams Avenue and the southwesterly line of Mountain View Drive, in the City of San Diego, California, in conformity with the provisions of the Special Assessment, Investigation, Limitation and Majority Protest Act of 1931; and

WHEREAS, this Council has duly considered said report; NOW, THEREFORE, BE IT RESOLVED, by the Council of the City of San Diego, as follows: That said report of the City Engineer be, and the same is hereby approved by this

Council.

BE IT FURTHER RESOLVED, that Tuesday, the 4th day of June, 1940, at 10:00 o'clock in the fore noon of said day and the Council Chamber on the athird floor of the City Hall, in said City of San Diego, be, and the same hereby are appointed as the time and place for hearing on said report; that it be, and it is hereby ordered that such hearing shall be held before the Council of said City; and that the City Clerk of said City be, and he is hereby authorized and directed to mail notice, with postage thereon prepaid, to each person to whom land in the proposed assessment district is assessed on the last equalized assessment County assessment roll, at his address as shown on said roll, and to any person, whether owner in fee or having a lien upon or legal or equitable interest in any land within the proposed district, who has filed his name and address and a designation of the lands in which he is interested with said Clerk; said notice to be mailed at least thirty (30) days prior to the date of said hearing.

Passed and adopted by the said Council of the said City of San Diego, California,

this 30th day of April, 1940, by the following vote, to-wit:

YEAS-Councilmen: Simpson, Weggenman, Housh, Fish, Knox, Flowers and Mayor Benbough

NAYS-Councilmen: None ABSENT-Councilmen: None

(SEAL)

ATTEST: P.J.BENBOUGH

Mayor of the City of San Diego, California FRED W. SICK

City Clerk of the City of San Diego, California

By AUGUST M. WADSTROM Deputy.

I HEREBY CERTIFY that the above and foregoing resolution was passed by the Council of the said City of San Diego, at the time and by the vote, above stated.

FRED W. SICK (SEAL)

City Clerk of the City of San Diego, California By AUGUST M. WADSTROM

Deputy.

Deputy.

RESOLUTION NO. 71302 APPROVING ENGINEER'S REPORT AND FIXING TIME AND PLACE FOR HEARING THEREON - ALLEY IN BLOCK 8, SUBDIVISION OF LOTS 20 TO 50, BLOCK N, TERALTA.

WHEREAS, the City Engineer of the City of San Diego, California, having made and filed on the 22nd day of April, 1940, with the Clerk of the Council of said City of San Diego, a report in writing, on the proposed improvement of the ALLEY IN BLOCK 8, SUBDIVISION OF LOTS 20 To 50, BLOCK N, TERALTA, between the north Aine of Polk Avenue and the south line of Orange Avenue, in the City of San Diego, California, in conformity with the provisions of the Special Assessment, Investigation, Limitation and Majority Protest Act of 1931; and

WHEREAS, this Council has duly considered said report; NOW, THEREFORE, BE IT RESOLVED by the Council of the City of San Diego, as follows:

That said report of the City Engineer be, and the same is hereby approved by this Council.

BE IT FURTHER RESOLVED, that Thesday, the 4th day of June, 1940, at 10:00 o'clock in the fore noon of said day and the Council Chamber on the Ethird floor of the City Hall, in said City of San Diego, be, and the same hereby are appointed as the time and place for hearing on said report; that it be, and it is hereby ordered that such hearing shall be held before the Council of said City; and that the City Clerk of said City be, and he is hereby, authorized and directed to mail notice, with postage thereon prepaid, to each person to whom land in the proposed assessment district is assessed on the last equalized assessment County assessment roll, at his address as shown on said roll, and to any person, whether owner in fee or having a lien upon or legal or equitable interest in any land within the proposed district, who has filed his name and address and a designation of the lands in which he is interested with said Clerk; said notice to be mailed at least thirty (30) days prior to the date of said hearing.

Passed and adopted by the said Council of the said City of San Diego, California,

this 30th day of April, 1940, by the following vote, to-wit:

YEAS-Councilmen: Simpson, Weggenman, Housh, Fish, Knox, Flowers and Mayor Benbough

NAYS-Councilmen: None ABSENT-Councilmen: None

ATTEST: P.J.BENBOUGH Mayor of the City of San Diego, California FRED W. SICK City Clerk of the City of San Diego, California

By AUGUST M. WADSTROM

(SEAL)

I HEREBY CERTIFY that the above and foregoing resolution was passed by the Council of the said City of San Diego, at the time and by the vote, above stated.

FRED W. SICK

(SEAL) City Clerk of the City of San Diego, California By AUGUST M. WADSTROM

R E S O L U T I O N NO. 71303 SPECIAL ASSESSMENT PROCEEDINGS FOR THE IMPROVEMENT OF A

PORTION OF BAYSIDE LANE AND THE ALLEY IN BLOCK 234, MISSION WHEREAS, this Council did by its Resolution No. 70978, do and determine all the things required by Sections 2 and 13 of the "Special Assessment Investigation, Limitation

and Majority Protest Act of 1931"; and WHEREAS, the owners of more than fifteen per cent of the area of the proposed assessment district, as described in said Resolution No. 70978, did by their return post

cards demand the investigation provided for by said Act; NOW, THEREFORE, BE IT RESOLVED by this Council that it be, and it is hereby determined that the owners of more than fifteen per cent of the area of said assessment district by their return

post cards did demand the making of the investigation as provided by said Act. BE IT FURTHER RESOLVED, that the City Engineer of said City be, and he is hereby authorized and directed to prepare a written report upon the proposed improvement of BAYSIDE LANE, between the north line of Ventura Place and the southerly line of the Alley in Block 234, Mission Beach; and the ALLEY IN BLOCK 234, MISSION BEACH, between the easterly line of Mission Boulevard and a line drawn from the southeasterly corner of Lot A, Block 234, Mission Beach, to the northeasterly corner of Lot H, in said Block 234, in the City of San Diego, California, which report shall contain, in addition to the matters mentioned in Section 2 of said Act, the following information, to-wit:

> A. Map, plat or diagram showing: 1. The nature, location and extent of the improvement. 2. Each separate lot or parcel of land to be assessed.

B. The total estimated improvement cost:

1. Incidental expenses to be separately shown:

2. Cost of each class of construction must be separately shown.

C. Assessed value as per latest equalized County Assessment Roll.

1. Of each parcel to be assessed.

- 2. The total assessed value of lands to be assessed.

 D. The total assessed value of improvements within the district.
- E. Total true value of all lands to be assessed, determined as per Section 2 of said Act.

F. The true value of each parcel of the lands to be assessed.

G. The per parcel, and the total outstanding special assessments (exclusive of interest and penalties); showing:

1. Direct special assessments (as under 1911 Street Act).
2. Unpaid, levied advalorem special assessments.

H. Unlevied advalorem special assessments which will be levied upon each parcel of land to be assessed to pay principal of bonds theretofore issued.

1. Estimated on each parcel of land to be assessed.

2. Total estimated amount of such special assessments upon all the lands to be assessed. Said estimates to be proportioned according to the assessed value on said last equalized assessment roll, and also proportioned according to zones (if any), and the percentages of such zones.

I. Estimated direct and advalorem special assessments in all proceedings in which

a resolution ordering work has been adopted, but assessment unlevied, showing:

1. Such estimates against each parcel of land to be assessed.

2. Total upon all the parcels of land to be assessed. The advalorem assessments to be computed in the manner provided in paragraph (i) of Section 3 of said Limitation Act.

J. Estimated assessments to be levied in this proceeding as follows:

- 1. Estimated assessments upon each parcel of land to be assessed.
 2. Total assessment to be levied upon all the lands to be assessed.
- K. Serial bonds to be issued to represent assessments of \$25.00 or over.

1. Number of years to run.

2. Actual rate of interest.

The full report to be made in conformity with the provisions of the "Special Assessment Investigation, Limitation and Majority Protest Act of 1931," and particularly with Section 3 thereof, and delivered to the Council.

Passed and adopted by the said Council of the said City of San Diego, California, this 30th day of April, 1940, by the following vote, to-wit:
YEAS-Councilmen: Simpson, Weggenman, Housh, Fish, Knox, Flowers and Mayor Benbough

NAYS-Councilmen: None ABSENT-Councilmen: None

ATTEST: P.J.BENBOUGH
Mayor of the City of San Diego, California
FRED W. SICK
City Clerk of the City of San Diego, California
By AUGUST M. WADSTROM

(SEAL)

Deputy.

I HEREBY CERTIFY that the above and foregoing resolution was passed by the Council of the said City of San Diego, at the time and by the vote, above stated.

(SEAL)

City Clerk of the City of San Diego, California
By AUGUST M. WADSTROM_

FRED W. SICK

Deputy.

Deputy.

RESOLUTION NO. 71394
RELATING TO PROPOSED ASSESSMENT FOR IMPROVEMENTS IN A PORTION OF FLORENCE STREET.

BE IT RESOLVED by the Council of the City of San Diego, California, that it contemplates the passage of a resolution of intention to make certain improvements for which an assessment will be levied, and that it is hereby determined as follows:

l. That the proposed improvement consists of the grading, paving and otherwise improving of FLORENCE STREET, between the east line of 37th Street and the west line of 38th Street, in the City of San Diego, California,

2. That the boundary of the proposed district of lands to be assessed to pay the costs and expenses of said contemplated improvement is shown upon that certain plat on file in the office of the City Clerk of said City under Document No. 319770. Reference is hereby made to said plat for a particular description of such district.

3. That said proposed improvement and said proposed assessment is to be done and made under the provisions of that certain act of the legislature of California commonly known and designated as the "Improvement Act of 1911" (Statutes of 1911, p. 730), and amendments thereto.

4. That, after considering the preliminary report of the City Engineer thereon and having determined the above matters, the initial view of this Council is that the said contemplated improvement is one in which the probable assessments will not exceed the limitations set up by the "Special Assessment, Investigation, Limitation and Majority Protest Act of 1931".

BE IT FURTHER RESOLVED, that the City Clerk of said City of San Diego be, and he is hereby authorized and directed to mail, prepaid, post cards, each with an addressed reply post card attached thereto, with the return postage thereon guaranteed, giving notice of said contemplated action, by addressing and mailing said cards to each person to whom land in the proposed assessment district is assessed on the last equalized County Assessment Roll, at his address as shown upon such roll, and to any person, whether owner in fee or having a lien upon, or legal or equitable interest in any land within said proposed district, who has filed his name and address and the designation of the land in which he is interested with the said City Clerk. Said return post card as sent out shall be addressed to the City Clerk of San Diego; said Clerk shall file his affidavit of mailing such notices and must include therein a list of the names and addresses to whom such notices were sent, all in manner and form as provided by law.

Passed and adopted by the said Council of the said City of San Diego, California, this 30th day of April, 1940, by the following vote, to-wit:

YEAS-Councilmen: Simpson, Weggenman, Housh, Fish, Knox, Flowers and Mayor Benbough NAYS-Councilmen: None

ABSENT-Councilmen: None

ATTEST: P.J.BENBOUGH

Mayor of the City of San Diego, California

FRED W. SICK

City Clerk of the City of San Diego, California

By AUGUST M. WADSTROM

(SEAL)

I HEREBY CERTIFY that the above and foregoing resolution was passed by the Council of the said City of San Diego, at the time and by the vote, above stated. FRED W_{\bullet} SICK

(SEAL)

City Clerk of the City of San Diego, California
By AUGUST M. WADSTROM

Deputy.

R E S O L U T I O N NO. 71305 RELATING TO PROPOSED ASSESSMENT FOR IMPROVEMENTS IN A PORTION OF IVY STREET.

BE IT RESOLVED, by the Council of the City of San Diego, California, that it contemplates the passage of a resolution of intention to make certain improvements for which an assessment will be levied, and that it is hereby determined as follows:

1. That the proposed improvement consists of the grading, paving and construction of curb in IVY STREET, between the west line of Bancroft Street and the west line of 33rd

Street, in the City of San Diego, California.

2. That the boundary of the proposed district of lands to be assessed to pay the costs and expenses of said contemplated improvement is shown upon that certain plat on file in the office of the City Clerk of said City under Document No. 319744. Reference is hereby made to said plat for a particular description of such district.

3. That said proposed improvement and said proposed assessment is to be done and made under the provisions of that certain act of the legislature of California commonly known and designated as the "Improvement Act of 1911" (Statutes of 1911, p. 730), and amendments thereto.

4. That, after considering the preliminary report of the City Engineer thereon and having determined the above matters, the initial view of this Council is that the said contemplated improvement is one in which the probable assessments will not exceed the limitations set up by the "Special Assessment, Investigation, Limitation and Majority Protest Act of 1931."

BE IT FURTHER RESOLVED, that the City Clerk of said City of San Diego be, and he is hereby authorized and directed to mail, prepaid, post cards, each with an addressed reply post card attached thereto, with the return postage thereon guaranteed, giving notice of said contemplated action, by addressing and mailing said cards to each person to whom land in the proposed assessment district is assessed on the last equalized County Assessment Roll, at his address as shown upon such roll, and to any person, whether owner in fee or having a lien upon, or legal or equitable interest in any land within said proposed district, who has filed his name and address and the designation of the land in which he is interested with the said City Clerk. Said return post card as sent out shall be addressed to the City Clerk of San Diego; said Clerk shall file his affidavit of mailing such notices and must include therein a list of the names and addresses to whom such notices were sent, all in manner and form as provided by law.

Passed and adopted by the said Council of the said City of San Diego, California, this 30th day of April, 1940, by the following vote, to-wit:

YEAS-Councilmen: Simpson, Weggenman, Housh, Fish, Knox, Flowers and Mayor Benbough

NAYS-Councilmen: None ABSENT-Councilmen: None

ATTEST: P.J.BENBOUGH

Mayor of the City of San Diego, California

FRED W. SICK

(SEAL)

City Clerk of the City of San Diego, California
By AUGUST M. WADSTROM

I HEREBY CERTIFY that the above and foregoing resolution was passed by the Council of the said City of San Diego, at the time and by the vote, above stated.

(SEAL)

FRED W. SICK
City Clerk of the City of San Diego, California
By AUGUST M. WADSTROM_

Deputy.

R E S O L U T I O N NO. 71306

ALLEY IN BLOCK "C", ALTADENA, AND A PORTION OF THORN STREET.

WHEREAS, the Council of the City of San Diego proposes to adopt a resolution of intention under the Improvement Act of 1911, Stat. 1911, p: 730, and amendments thereto, for the grading, paving, sidewalking and curbing of the ALLEY IN BLOCK "C", ALTADENA, between the north line of Thorn Street and the south line of Upas Street; and the northerly 30 feet of THORN STREET, between the southerly prolongation of the west line of the Alley in said Block C, Altadena, and a line parallel to and distant 25 feet easterly of the southerly

prolongation of said west line, in the City of San Diego, California; and
WHEREAS, the Council of the City of San Diego, pursuant to the authority vested
in them by the provisions of the Improvement Act of 1911, and amendments thereto, will invite sealed proposals or bids for doing all of the work hereinbefore described, within said
above described limits; NOW, THEREFORE,

BE IT RESOLVÉD, by the Council of the City of San Diego, as follows:

That in connection with said work and in accordance with the provisions of Art.

XII of the Charter of the City of San Diego, this Council does hereby ascertain and declare that the prevailing rate of per diem wages paid by private employers in the City of San Diego for the same quality of service for a day of eight (8) hours for each craft, laborer, type of workman or mechanic needed to execute said work is as follows:

. '	Per 8 hour day	Per hour
Asphalt raker	\$ 5.00	\$ 0.625
Asphalt spreader	· 5.00	0.625
Auto mechanic	6.00	0.75
Backfill machine operator	6 .0 0	0.75
Blacksmith	6.00	0.75
Blademan	6.00	0.75
Bricklayer .	12.00	1.50
Bricklayer tender	7.00	0.875
Bulldozer operator	6.00	0.75
Bulldozer operator over 50 HP	10.00	1.25
Carpenter	8.00	1.00
Caulker	6.00	0.75
Cement finisher	10.00	1.25
Clerk	6.00	0.75
Compressor operator	10.00	1.25
Concrete mixerman	7.00	0.875
Concrete spreader	5.00	0.625
Concrete tamper	5.00	0.625
Crane operator	9.00	1.125
orano, oboranor	9.00	رعد• د

```
7.00
 Driller
                                                        0.875
 Drill sharpener
                                              6.00
                                                        0.75
 Electrician
                                             10.00
                                                        1.25
 Engineer, hoisting
                                             10.00
                                                        1.25
Engineer, asphalt plant
                                             10.00
                                              6.00
 Finish machine operator
                                                        0.75
                                           6.00
 Form setter
                                              7.00
 Jackhammer man
                                                        0.875
 Kettleman, asphalt or lead
                                              6.00
 Laborer, common
                                              5.00
                                                        0.625
 Materialman
                                              6.00
                                                        0.75
 Pipelayer
                                              6.00
                                                        0.75
 Plumber
                                             10.00
 Powderman
                                              6.00
                                                        0.75
 Pumpman
                                              6.00
                                                        0.75
 Reinforcing steel worker
                                             10.00
 Road grader operator
                                              6.00
                                                        0.75
                                             10.00
 Roller operator
 Shovel operator, 1 yard and over
                                             10.00
 Shovel operator, less than 1 yard
                                             8.00
                                                        1.00
 Shovel fireman and watchman
                                              7:00
                                                        0.875
 Shovel oiler
                                              6.00
                                              5.00
 Teamster
                                             10.00
 Tractor operator, over 50 HP
 Tractor operator, 50 HP and under
                                              6.00
 Time keeper
                                             6.00
                                            10.00
 Trenching machine operator
                                             5.44
                                                        0.68
 Truck driver, 15,500 lbs and under
                                             6.00
 Truck driver, over 15,500 lbs
 Watchman
                                             5.00
                                             11.00
 Welder
                                              8.00
 Skilled labor not above listed
                                                        1.00
```

Legal hilidays, including Sundays and Saturdays where crafts work a five day week, and other overtime when permitted by law, to be paid for at the rate of time and one half. The foregoing schedule of prevailing rates of per diem wages and rates for overtime and legal holidays, is based, unless otherwise specified, upon a working day of eight hours. In the event that laborers, workmen and mechanics are employed less than eight hours per day or other basis specified, the per diem wages shall be deemed to be that fraction of the fore going rates that the number of hours of employment bears to eight hours, or other basis specified.

Passed and adopted by the said Council of the said City of San Diego, California, this 30th day of April, 1940, by the following vote, to-wit: YEAS-Councilmen: Simpson, Weggenman, Housh, Fish, Knox, Flowers and Mayor Benbough NAYS-Councilmen: None ABSENT-Councilmen: None

> ATTEST: P.J.BENBOUGH Mayor of the City of San Diego, California FRED W. SICK City Clerk of the City of San Diego, California By AUGUST M. WADSTROM

(SEAL)

Deputy.

I HEREBY CERTIFY that the above and foregoing resolution was passed by the Council of the said City of San Diego, at the time and by the vote, above stated. FRED W. SICK

(SEAL)

City Clerk of the City of San Diego, California By AUGUST M. WADSTROM

Deputy.

RESOLUTION NO. 71307 RESOLUTION DIRECTING THE WORK TO BE DONE UNDER THE

DIRECTION OF THE CITY ENGINEER - ALLEY IN BLOCK 133,
UNIVERSITY HEIGHTS, AND PORTION OF TYLER AVENUE.
WHEREAS, the Council of the City of San Daego did, on the 19th day of March, 1940, pass its Resolution of Intention No. 71005 to order certain work to be done and improvement to be made in the ALLEY IN BLOCK 133, UNIVERSITY HEIGHTS, and portion of TYLER AVENUE, which Resolution of Intention is hereby expressly referred to for further particulars, and said Council did thereafter on the 23rd day of April, 1940, duly pass its Resolution Ordering Work No. 71299, ordering said work to be done and said improvement to be made in said Alley in Block 133, University Heights, and portion of Tyler Avenue, which said Resolution Ordering Work is also hereby referred to for further particulars; and

WHEREAS, said Council desires that said work be done under the direction of the Cit

Engineer of said City; NOW, THEREFORE,

BE IT RESOLVED by the Council of the City of San Diego, as follows: That said Council does hereby direct that the aforesaid work shall be done under the direction of the City Engineer of said City, and the materials used shall comply with said specifications and be to the satisfaction of said City Engineer, instead of the Superintendent of Streets of said City.

Passed and adopted by the said Council of the said City of San Diego, California, this 30th day of April, 1940, by the following vote, to-wit: YEAS-Councilmen: Simpson, Weggenman, Housh, Fish, Knox, Flowers and Mayor Benbough

NAYS-Councilmen: None ABSENT-Councilmen: None

> ATTEST: P.J.BENBOUGH Mayor of the City of San Diego, California FRED W. SICK City Clerk of the City of San Diego, California

(SEAL)

By AUGUST M. WADSTROM I HEREBY CERTIFY that the above and foregoing resolution was passed by the Coun-

cil of the said City of San Diego, at the time and by the vote, above stated. FRED W. SICK (SEAL) City Clerk of the City of San Diego, California By AUGUST M. WADSTROM

Deputy.

RESOLUTION NO. 71308 RESOLUTION DIRECTING THE ASSESSMENT TO BE MADE AND SIGNED BY THE CITY ENGINEER - ALLEY IN BLOCK 133, UNIVERSITY HEIGHTS, AND PORTION OF TYLER AVENUE.

WHEREAS, the Council of the City of San Diego, did on the 19th day of March, 1940, pass Resolution of Intention No. 71005, ordering certain work and improvements to be made in pursuance of proceedings taken under the "Improvement Act of 1911" and which are described in said Resolution of Intention, reference to said Resolution being hereby expressly made for further particulars; and

WHEREAS, said Council desires that the assessment hereafter to be made in the pro-

ceeding shall be made and signed by the City Engineer; NOW, THEREFORE,

BE IT RESOLVED by the Council of the City of San Diego, as follows:

That the assessment hereafter to be made, covering cost and expenses of the work to be done and improvement to be made, as described in said Resolution of Intention No. 71005, shall be made and signed by the City Engineer instead of by the Superintendent of Streets of said City.

Passed and adopted by the said Council of the said City of San Diego, California,

this 30th day of April, 1940, by the following vote, to-wit:

YEAS-Councilmen: Simpson, Weggenman, Housh, Fish, Knox, Flowers and Mayor Benbough

NAYS-Councilmen: None ABSENT-Councilmen: None

> ATTEST: P.J.BENBOUGH Mayor of the City of San Diego, California FRED W. SICK City Clerk of the City of San Diego, California

(SEAL)

By AUGUST M. WADSTROM Deputy.

I HEREBY CERTIFY that the above and foregoing resolution was passed by the Council of the said City of San Diego, at the time and by the vote, above stated.

(SEAL)

FRED W. SICK City Clerk of the City of San Diego, California By AUGUST M. WADSTROM

Deputy.

RESOLUTION NO. 71309

BE IT RESOLVED by the Council of the City of San Diego, as follows: That the City Engineer is hereby directed to furnish the Council with a diagram of the property affected and benefited by the work and improvement on 47TH STREET, as particularly described in Resolution of Intention No. 70713 and to be assessed to pay the expenses thereof.

RESOLUTION NO. 71310

WHEREAS, the State Highway Commission and the City of San Diego have entered into a Memorandum of Agreement, a copy of which is filed in the office of the City Clerk of said City under Document No. 304478, under date of September 7, 1937, and supplemented by Document No. 311269, under date of December 8, 1938, covering the work to be done on streets of major importance within the City limits, in accordance with the provisions of Chapter 767, Statutes of 1933; and

WHEREAS, Project 5b of the above mentioned agreements provides for the acquisition of certain lands for the extension of Washington Street, in the City of San Diego, from

Fifth Avenue to Lincoln Avenue; and

WHEREAS, the City Manager has recommended the purchase of the following described parcel of real property, excepting the improvements thereon, to-wit:

PARCEL 13. Those portions of Lots 16 and 17; Block 9, Estudillo and Capron's Addition, in the City of San Diego, County of San Diego, State of California, according to the Map thereof No. 650, filed in the office of the County Recorder of said County of San Diego, particu-

larly described as follows, to-wit: Commencing at the northwesterly corner of Lot 17, Block 9, said Estudillo and Capron's Addition; thence North 89° 40' 00" East along the northerly line of said Lot 17 being also along the southerly line of Washington Street, formerly Monterey Avenue, a distance of 119.92 feet (Record: 120.00) feet) to the northeasterly corner of said Lot 17; thence South 0° 17' 30" East along the easterly line of said Lot 17, a distance of 24.68 feet to a point on a curve concaved northerly whose center bears North 8° 16' 36" West 3050.00 feet from said last described point; thence westerly along the arc of said curve a distance of 120.77 feet to a point on the westerly line of Lot 16, said Block 9 which bears South 0° 17' 30"
East 38.99 feet from the point of commencement; thence North 0° 17' 30" West along the westerly line of said Lots 16 and 17, a distance of 38.99 feet to the point of commencement; for the following price, to-wit: the sum of Twenty-nine Hundred Dollars (\$2900.00); NOW,

THEREFORE, BE IT RESOLVED by the Council of the City of San Diego, as follows: That the City Manager be, and he is hereby authorized to purchase the real property hereinabove described, at and for the price hereinabove set forth, all for the purpose of extending Washington Street, in the City of San Diego, California, from Fifth Avenue to Lincoln Avenue, in accordance with the provisions of Project 5b of the Agreement hereinabove mentioned; and said City Manager is hereby authorized to draw requisitions on the Rights of

Way Trust and Revolving Fund, in the amount hereinabove set forth.

BE IT FURTHER RESOLVED, that the City Manager be, and he is hereby authorized to expend the sum of Fifty Dollars (\$50.00), or any portion thereof, necessary for the payment of any escrow charges or incidental expenses in connection with the acquisition of the real property hereinabove described, said funds to be withdrawn by requisition of the Manager from

said Rights of Way Trust and Revolving Fund. Passed and adopted by the said Council of the said City of San Diego, California,

this 30th day of April, 1940, by the following vote, to-wit: YEAS-Councilmen: Simpson, Weggenman, Housh, Fish, Knox, Flowers and Mayor Benbough

NAYS-Councilmen: None

(SEAL)

ABSENT-Councilmen: None ATTEST: P.J.BENBOUGH Mayor of the City of San Diego, California FRED W. SICK

City 6lerk of the City of San Diego, California By AUGUST M. WADSTROM

Deputy. I HEREBY CERTIFY that the above and foregoing resolution was passed by the Council of the said City of San Diego, at the time and by the vote, above stated.

FRED W.SICK (SEAL) City Clerk of the City of San Diego, California By AUGUST M. WADSTROM

THAT WHEREAS, the City of San Diego is desirous of sponsoring a W.P.A. project for the construction of a recreational gymnasium building on the Memorial Playgrounds in the City of San Diego, provided the Board of Education of the San Diego Unified School District enters into a similar project; and

WHEREAS, said School District has entered into a contract with H. Louis Bodmer, architect, for architect's fees for the construction of such a building under a similar pro-

ject; NOW, THEREFORE

BE IT RESOLVED by the Council of the City of San Diego, as follows:

That the City Manager of the City of San Diego be, and he is hereby authorized and empowered to make application to the W.P.A. for the construction of a recreational gymansium building on the Memorial Playgrounds in the City of San Diego.

BE IT FURTHER RESOLVED that the City Manager be, and he is hereby authorized and empowered to enter into a contract with the W.P.A. for the construction of said recrational gymnasium building on said Memorial Playgrounds in accordance with the plans and specifications of the architect employed to prepare the same, and as approved by the W.P.A., and subject to the approval of the City Attorney's office of said City; and

BE IT FURTHER RESOLVED that the City Manager be, and he is hereby authorized and empowered to enter into a contract with H. Louis Bodmer, architect, for the preparation of detailed plans and specifications for the construction of said recreational gymnasium building in accordance with the terms of that certain contract, a copy of which is on file in the

office of the CITY Clerk of said City under Document No. 320010; and
BE IT FURTHER RESOLVED that Resolution No. 70391, adopted by the City Council, December 5, 1939, and Resolution No. 71029, adopted by the City Council, March 19, 1940, be,

and the same are hereby repealed. Approved as to form by: JAMES J. BRECKENRIDGE

Passed and adopted by the said Council of the said City of San Diego, California. this 30th day of April, 1940, by the following vote, topwit:

YEAS-Councilmen: Simpson, Weggenman, Housh, Fish, Knox, Flowers and Mayor Benbough MAYS-Councilmen: None

ABSENT-Councilmen: None

ATTEST: P.J.BENBOUGH Mayor of the City of San Diego, California FRED W. SICK City Clerk of the City of San Diego, California

(SEAL)

By AUGUST M. WADSTROM Deputy.

I HEREBY CERTIFY that the above and foregoing resolution was passed by the Council of the said City of San Diego, at the time and by the vote, above stated. FRED W. SICK (SEAL) City Clerk of the City of San Diego, California

By AUGUST $M_{\bullet, \setminus}$ WADSTROM Deputy.

 $$\rm R$ E S O L U T I O N NO. 71312 BE IT RESOLVED by the Council of the City of San Diego, as follows: That the City Manager be, and he is hereby authorized and directed to execute on behalf of the City of San Diego a contract of employment between The City and Marshall Cruiz whereby said Marshall Cruiz is to have full and complete charge of the City Dump located on a portion of Pueblo Lot 1186, as per copy filed in the office of the City Clerk as Document No. 319966, and which by reference thereto is made a part hereof as though fully set out herein.

RESOLUTION NO. 71313 BE IT RESOLVED by the Council of the City of San Diego, as follows: That the City Manager be, and he is hereby authorized and directed, for and on behalf of the City of San Diego, to make application to the Board of Supervisors of the County of San Diego, State of California, for the granting by said Board of Supervisors of an option to purchase the northwest quarter of Lot 39 of Horton's Purchase, according to Map No. 283 of a portion of the Ex-Mission Lands of San Diego, commonly known as Horton's Purchase, filed March 9, 1878, in the office of the County Recorder of San Diego County, California, under and pursuant to the terms and conditions of Section 3897d of the Political Code of the State

of California; the purchase price of said lands not to exceed the sum of two hundred fifty dollars (\$250.00).

RESOLUTION NO. 71314

BE IT RESOLVED by the Council of the City of San Diego, as follows: That the deed of the M. Hall Company, a corporation executed in favor of the City of San Diego, bearing date April 17, 1940, conveying to said City an easement and right of way for sewer purposes through, along and across a portion of Lot 2, Block 508, Old San Diego, according to Map thereof by James Pascoe in 1870, on file in the office of the City Engineer of the City of San Diego, EXCEPTING therefrom the southeasterly 58-1/3 feet; also, that portion of the southeasterly half of Arista Street adjoining said Lot 2 on the northwest, as vacated and closed to public use January 10, 1916 by Resolution No. 20941 of the Common Council of the City of San Diego, be, and the same is hereby accepted on the condition therein expressed;

And the City Clerk of said City is hereby authorized and directed to file the said deed of record in the office of the County Recorder of San Diego County, California,

together with a certified copy of this resolution.

I HEREBY CERTIFY that the above and foregoing is a full, true and correct copy of Resolutions Nos. 71269 to 71314 inclusive of the Resolutions of the City of San Diego, California, as passed and adopted by the Council of said City on the 30th day of April, 1940. FRED W. SICK

City Clerk of the City of San Diego, California

By Kelen m. William Deputy.

BE IT RESOLVED by the Council of the City of San Diego, as follows:

That the protest of Burr H. Prentice, filed in the office of the City Clerk on
March 26, 1940, under Document No. 319179, the protest of George W. Clause, filed in the
office of the City Clerk on April 19, 1940, the protest of Dr. Sydney A. Smith, filed in
the office of the City Clerk on April 23, 1940, and the verbal protests of Bessie E. Bing,
John Chambers, John A. Plint, George Neumann, Luther B. Powell, against the Engineer's estimate on the cost for the proposed work of improving STRANDWAY between the northerly line
of Ventura Place and the southerly line of San Jose Place, be and they are hereby denied,
and all other protests are hereby denied.

R E S O L U T I O N NO. 71316

BE IT RESOLVED by the Council of the City of San Diego, as follows:

That the verbal protest of Olive May Small in her own behalf and in behalf of
Hazle D. Dodson, against the Engineer's estimate on the cost for the proposed work of improving the ALLEY IN BLOCK "B" ALTADENA, and a portion of THORN STREET, be and they are hereby denied, and all other protests are hereby denied.

R E S O LU T I O N NO. 71317
BE IT RESOLVED by the Council of the City of San Diego, as follows:
That Councilman Albert E. Flowers be and he is hereby elected to serve as Vice Mayor.

RESOLUTION NO. 71318

BE IT RESOLVED by the Council of the City of San Diego, as follows:

The petition for paving the Alley in Block 83, City Heights, contained in Document No. 319894, be and it is hereby granted. Type of pavement to be 6" asphalt concrete.

The City Engineer is hereby authorized and directed to prepare and submit a plat of the district to be assessed for this proposed improvement.

RESOLUTION NO. 71319
BE IT RESOLVED by the Council of the City of San Diego, as follows:
Permission is hereby granted to Ernest C. Bullard, 3777 Texas Street, to construct a 3-unit auto court on Lot 7 Block 92 Middletown, in accordance with plans submitted to the Planning Commission.

RESOLVED by the Council of the City of San Diego, as follows:

Permission is hereby granted to Charles L. Snow, 2135 Morena Boulevard, to conduct an auto trailer camp of 140 units on portions of Lots 402, 403 and 431 Old San Diego, adjacent to Kurtz Street, on the following conditions: That the first unit of 20 trailer spaces be started at once and completed within six months, and in accordance with plans, plat and letter filed by Mr. Snow, attached to petition bearing Document No. 320068.

RESOLVED by the Council of the City of San Diego, as follows:

Permission is hereby granted to C.V. and Audrey A. Bernardini, 4685 Vista Street,
to construct an addition to the existing store building on a portion of Lot 26 East Redlands,
not closer to the property line on El Cajon Boulevard than four feet.

The provisions of Setback Ordinance 13056 be and they are hereby suspended on the
property mentioned above.

RESOLUTION NO. 71322

BE IT RESOLVED by the Council of the City of San Diego, as follows:

Permission is hereby granted to Charles Decker, 1740 - 47th Street, to conduct a dump on the north half of the southeast quarter of Lot 13 Horton's Purchase, on 47th Street north of Federal Boulevard, for a period of six months.

Variance to the restrictions of Ordinance No. 35 New Series, be and it is hereby granted on the property mentioned above, for a period of six months.

RESOLVED by the Council of the City of San Diego, as follows:

Permission is hereby granted to Mr. and Mrs. Frank Cassel, 3934 El Cajon Boulevard to construct a single-family residence on a portion of Lot 28 La Mesa Colony, on a parcel having a frontage of 60 feet.

Variance to the restrictions of Ordinance No. 13558 be, and it is hereby granted on the property mentioned above.

RESOLVED by the Council of the City of San Diego, as follows:

Permission is hereby granted to F. Rose, 3685 Columbia Street, to erect a single-family residence on a portion of Estudillo Street closed adjoining Lot 7 Block 205 and Lot 12 Block 202 Middletown, excepting the northwesterly 10 feet and the southeasterly 10 feet thereof, being a parcel of land 60 feet x 112 feet.

Variance to the restrictions of Ordinance 12990 be and it is hereby granted on the property mentioned above.

RESOLUTION NO. 71325
BE IT RESOLVED by the Council of the City of San Diego, as follows:
The petition for paving Polk Avenue between Arizona and Louisiana Streets, contained in Document No. 319857, be and it is hereby granted. Type of pavement to be 4" asphalt concrete.

The City Engineer is hereby authorized and directed to prepare and submit a plat of the district to be assessed for this proposed improvement.

WHEREAS, the City Engineer of the City of San Diego, California, in accordance with the provisions of the "Special Assessment Investigation, Limitation and Majority Protest Act of 1931" and amendments thereto, and as directed by Resolution No. 70424 of the Council of said City, has prepared and filed in the office of the City Clerk of said City, under Document No. 319036, a report upon the proposed improvement of GARRISON STREET, between the northwesterly line of Rosecrans Street and the southeasterly line of Willow Street and EVERGREEN STREET, between the northeasterly line of Carrison Street and the southwesterly line of Hugo Street, in said City; and

WHEREAS, said report of the City Engineer shows that the estimated total cost of the improvement is less than one-half of the true value of all lands to be assessed, but that in the case of each of twenty-two parcels the proposed assessment will exceed onehalf of the

true value of that parcel; and

WHEREAS, this Council has considered the said report of the City Engineer; NOW,

THEREFORE,

BE IT RESOLVED by the Council of the City of San Diego, as follows: That the proposed improvement of GARRISON STREET, between the northwesterly line of Rosecrans Street and the southeasterly line of Willow Street; and EVERGREEN STREET, between the northeasterly line of Garrison Street and the southwesterly line of Hugo Street, in said City, is hereby determined to be feasible and that the lands to be assessed therefor will be able to carry the burden of such proposed assessment.

BE IT FURTHER RESOLVED, that the City Engineer is hereby authorized and directed to prepare the necessary plans and specifications for the grading, paving and otherwise improving of GARRISON STREET and EVERGREEN STREET, within the limits hereinabove mentioned, in

the City of San Diego, California.

Passed and adopted by the said Council of the Said City of San Diego, California,

this 8th day of May, 1940, by the following vote; to-wit: YEAS-Councilmen: Simpson, Weggenman, Housh, Fish, Knox, Flowers and Mayor Benbough

NAYS-Councilmen: None ABSENT-Councilmen: None

> ATTEST: P.J.BENBOUGH Mayor of the City of San Diego, California FRED W. SICK City Clerk of the City of San Diego, California

(SEAL)

By AUGUST M. WADSTROM I HEREBY CERTIFY that the above and foregoing resolution was passed by the Council of the said City of San Diego, at the time and by the vote, above stated.

(SEAL)

FRED W. SICK City Clerk of the City of San Diego, California By AUGUST M. WADSTROM

Deputy.

RESOLUTION NO. 71327

BE IT RESOLVED by the Council of the City of San Diego, as follows: The City Attorney is hereby authorized and directed to prepare easements requested by the State Division of Highways in the San Diego River, Lakeside Pumping Areas, subject to the right of the City to install, operate and maintain pipe lines under and across the proposed highway, the City to have access from the highway to the land owned or leased by it, as petitioned for under Document No. 319516, and as recommended by the Hydraulic Engineer and City Manager. P 3

RESOLUTION NO. 71328

BE IT RESOLVED by the Council of the City of San Diego, as follows: Mayor P.J.Benbough is hereby requested to obtain from the housing committee a report on its progress made to date, and send a reply based thereon to J.R.Defrees, Rear Admiral, U.S.Navy, Commandant, Eleventh Naval District; and

BE IT FURTHER RESULVED, That the Mayor is requested to send a copy of the communication addressed to the Mayor and Council by Admiral Defrees, on file in the office of the City Clerk as Document No. 320023, to Mr. Fred Mitchell, chairman of the housing committee, together with a copy of his reply to the Admiral's communication.

RESOLUTION NO. 71329

WHEREAS, the Police Department of the City of San Francisco has invited The City of San Diego to send a delegation of its Junior Traffic Patrol to the Golden Gate International Exposition to participate with delegations from other cities in School Safety Patrol Day cerëmonies on Wednesday, May 29, 1940; and

WHEREAS, in recognition of the splindid work performed by our Junior Traffic Patro and in order that The City of San Diego be represented at the Golden Gate International Ex-

position on School Safety Patrol; Day; NOW, THEREFORE,

BE IT RESOLVED by the Council of the City of San Diego, as follows: That a delegation of ten (10) boys be selected from the City's Junior Traffic Patrol and taken under the care and auspices of the Police Department to San Francisco for School Safety Patrol Day at the Golden Gate International Exposition, Wednesday, May 29, 1940; and that the sum of Three Hundred Dollars (\$300.00), or so much thereof as may be necessary, be expended from the funds of the Police Department for the expenses of said delegation.

BE IT FURTHER RESOLVED, that the City's official photographer be, and he is hereby

authorized and directed to accompany said delegation to San Francisco for the purpose of tak ing motion pictures at the Exposition during the activities on School Safety Patrol Day; and that the sum of not to exceed Twenty-five Dollars (\$25.00) be expended from the funds of the

Police Department for his expenses on said trip. Passed and adopted by the said Council of the said City of San Diego, California,

this 8th day of May, 1940, by the following vote, to-wit: YEAS-Councilmen: Simpson, Weggenman, Housh, Fish, Knox, Flowers and Mayor Benbough

NAYS-Councilmen: None ABSENT-Councilmen: None

> ATTEST: P.J.BENBOUGH Mayor of the City of San Diego, California FRED W. SICK City Clerk of the City of San Diego, California By AUGUST M. WADSTROM

(SEAL)

I HEREBY CERTIFY that the above and foregoing resolution was passed by the Council of the said City of San Diego, at the time and by the vote, above stated.

FRED W. SICK (SEAL) City Clerk of the City of San Diego, California By AUGUST M. WADSTROM

-Deputy-.

BE IT RESOLVED by the Council of the City of San Diego, as follows:

The recommendation of the San Diego City and County Administration Building and Grounds Committee that the request of the San Diego Historical Society relative to the installation of a bronze commemorative plate in the corridor of the Civic Center Hall as a memorial to Alonzo E. Horton be granted be, and said recommendation is hereby approved.

RESOLUTION NO. 71331

BE IT RESOLVED by the Council of the City of San Diego, as follows:

That the bid of the Pacific Clay Products Company to furnish the City of San Diego with 868 linear feet of 36" vitrified, salt-glazed, clay, bell and spigot pipe, for the sum of \$5364.00 be, and the same is hereby accepted; and the contract for furnishing same is hereby awarded to said Pacific Clay Products Company.

BE IT FURTHER RESOLVED that the City Manager of the City of San Diego is hereby authorized and instructed to enter into and execute on behalf of the City of San Diego, a contract with said Pacific Clay Products Company, for furnishing of said pipe, pursuant to the plans and specifications therefor on file in the office of the City Clerk.

Approved as to form: H.B.DANIEL .

RESOLVED by the Council of the City of San Diego, as follows:
The claim of Mrs. Effie S. Pond, 4170 Park Boulevard, filed in the office of the City Clerk on April 29, 1940; in the amount of \$59.00; said amount being claimed to be on account of personal injury on the sidewalk just west of 1430 University on the 4th day of April, 1940, be and said claim is hereby denied.

R E S O L U T I O N NO. 71333

BE IT RESOLVED by the Council of the City of San Diego, as follows:

The claim of Lester O. McIntosh, 3927 Park Boulevard, against the City of San Diego, in the amount of \$\\\\\$41.95\; said amount claimed to be due on account of property damage while driving his car on Eleventh Street extension, be, and said claim is hereby denied.

RESOLVED by the Council of the City of San Diego, as follows:
The claim of Selectile Company, 4088 University Avenue, against the City of San Diego, in the amount of \$20.00; said amount claimed to be due on account of property damage to claimant's automobile when driving into west end of the alley connecting Central and 41st Streets, between University Avenue and Polk Street, be, and it is hereby denied.

RESOLUTION NO. 71335

BE IT RESOLVED by the Council of the City of San Diego, as follows:

The claim of Lyman E. M. Caulk, U.S.Naval Hospital, in the amount of \$5,000.00; said amount claimed to be on account of personal injuries received while riging a horse in Balboa Park, be and it is hereby denied.

R E S O L U T I O N NO. 71336

BE IT RESOLVED by the Council of the City of San Diego, as follows:

The claim of Jerry D'Aniello, 205 So. Figueroa Street, Los Angeles, against the City of San Diego in the amount of \$29.48; said amount claimed to be due on account of property damage caused when his car struck a ditch near 3153 Main Street, be, and it is hereby denied.

RESOLVED by the Council of the City of San Diego, as follows:
That any liability under the bond of Arthur L. Glore, executed by the said Arthur L. Glore and the National Surety Company to the City of San Diego, dated May 9, 1930 and assumption of liability certificate dated September 12, 1933 in connection with maintenance of water main along Morena Boulevard at San Diego River Bridge, on and after May 8, 1940, be considered as not covered by the terms of said bond; and that from and after said date of May 8, 1940, said National Surety Company as surety, be released from future liability for any act committed by the said Arthur L. Glore subsequent to said date.

RESOLVED by the Council of the City of San Diego, as follows:
The City Attorney is hereby authorized and directed to prepare and submit a form of ordinance appropriating \$300.00 from the Unappropriated Balance Fund for the purpose of acquiring ten feet on the east side of Rosecrans Street for the purpose of widening of said street, and for acquiring five feet for the widening of Scott Street, as recommended by the City Manager under Document No. 320124.

R E S O L U T I O N NO. 71339

BE IT RESOLVED by the Council of the City of San Diego, as follows:

The City Manager is hereby authorized to secure one Professional Transferable Membership for the sum of \$25.00 in the Twelfth Annual Institute of Government to be held at the University of Southern California, June 10-14, inclusive, 1940.

R E S O L U T I O N NO. 71340

BE IT RESOLVED by the Council of the City of San Diego, as follows:

The City Attorney is hereby authorized and directed to make formal application to the Railroad Commission for permission to install grade crossings over the Santa Fe Railway tracks on California Street at Palm Street and Vine Street.

RESOLUTION NO. 71341
BE IT RESOLVED by the Council of the City of San Diego, as follows:
The San Diego Consolidated Gas and Electric Company is hereby authorized and directed to install 400 c.p. overhead street lights at the following locations:
5th Avenue between K and L Streets
Laurel and Brant Streets
Diamond and Morrell Streets.

BE IT RESOLVED by the Council of the City of San Diego, as follows:
That the plans, drawings, typical cross-sections, profiles and specifications for
the grading, paving and otherwise improving of the ALLEY IN BLOCK C, ALTADENA, between the
north line of Thorn Street and the south line of Upas Street, and THORN STREET, between the
southerly prolongation of the west line of the alley in said Block C. Altadena, and a line
parallel to and distant 25.00 feet easterly of the southerly prolongation of said west line,
in said City, as prepared by the City Engineer of the City of San Diego and filed in the
office of the City Clerk of said City on April 30, 1940, under Document No. 319988, be, and
the same are hereby approved and adopted as the official plans, drawings, typical crosssections, profiles and specifications for said work and improvement.

BE IT FURTHER RESOLVED, that that certain Plat No. 1777, showing the exterior boundaries of the district to be included in the assessment for the work and improvement upon the said streets hereinabove mentioned, be, and the same is hereby approved; and the City Clerk of said City is hereby directed to file said plat in the office of the City En-

gineer of said City.

RESOLUTION ORDERING WORK NO. 71343
ALLEY IN BLOCK F, McFADDEN AND BUXTON'S NORTH PARK AND ALLEY
IN BLOCK 33, PARK VILLAS.

RESOLVED, by the Council of the City of San Diego, California, that the public interest and convenience require the work hereinafter described to be done, and therefore the said Council hereby orders the following work to be done and improvement to be made in

said City, to-wit:

All the street work described in Resolution of Intention No. 71062, adopted by the Council on March 26, 1940, and on file in the office of the City Clerk of said City for the grading and paving of the ALLEY IN BLOCK F, McFADDEN AND BUXTON'S NORTH PARK and ALLEY IN BLOCK 33, PARK VILLAS, in the City of San Diego, California, within the limits and as particularly described in said Resolution of Intention.

For a particular description of the work reference is hereby made to said Resolu-

tion of Intention.

The costs and expenses of said work and improvement are to be assessed upon the

district which is more particularly described in said Resolution of Intention.

The said Council determined that serial bonds extending over a period ending nine years from the second day of January next succeeding the fifteenth day of the next October following their date, bearing interest at the rate of six per cent per annum, shall be issued to represent assessments of twenty-five dollars or more for the expenses of said work and improvement, as provided by the Improvement Act of 1911, and amendments thereto.

For further particulars, reference is hereby made to said Resolution of Intention. The City Clerk of said City is hereby directed to post conspicuously for five (5) days, on or near the Council chamber door of the said Council, in the manner and form required by law, a notice, with specifications, together with a copy of the prevailing wage adopted by Resolution No. 70975, adopted on the 12th day of March, 1940, all of which is more particularly set forth in the Resolution of Intention, inviting sealed proposals or bigs for doing the work ordered; and said Clerk is hereby directed to publish twice in the San Diego Union a daily newspaper published and circulated in said City, and hereby designated for that purpose by said Council a notice inviting such proposals for doing the said work, and referring to the specifications and prevailing wage schedule posted or on file.

Passed and adopted by the said Council of the said City of San Diego, California,

this 8th day of May, 1940, by the following vote, to-wit:

YEAS-Councilmen: Simpson, Weggenman, Housh, Fish, Knox, Flowers and Mayor Benbough

NAYS-Councilmen: None ABSENT-Councilmen: None

ATTEST: P.J.BENBOUGH
Mayor of the City of San Diego, California
FRED W. SICK
City Clerk of the City of San Diego, California
By AUGUST M. WADSTROM

(SEAL)

Deputy.

I HEREBY CERTIFY that the above and foregoing resolution was passed by the Council of the said City of San Diego, at the time and by the vote, above stated.

FRED W. SICK

City Clerk of the City of San Diego, California.

By AUGUST M. WADSTROM

Deputy.

(SEAL)

RESOLUTION OF INTENTION NO. 71344

ALLEY IN BLOCK C, ALTADENA, AND A PORTION OF THORN STREET

RESOLVED, that it is the intention of the Council of the City of San Diego, California, to order the following work to be done and improvement to be made in said City, towit:

That the ALLEY IN BLOCK C, ALTADENA, in said City, between the north line of Thorn Street and the south line of Upas Street, be graded, and the subgrade prepared and paved with a six inch pavement consisting of a three inch crushed stone base, two inch asphalt concrete base and a one inch asphalt concrete wearing surface; and that cement concrete sewer laterals and appurtenances be constructed therein.

That Portland cement concrete curb be constructed in the northerly 30.00 feet of THORN STREET, in said City, between the southerly prolongation of the west line of the alley in said Block C, Altadena, and a line parallel to and distant 25.00 feet easterly of the

southerly prolongation of said west line.

All of the said work hereinbefore generally described shall be constructed in the manner, at the locations, within the limits, of the materials, and of the dimensions as shown upon and in accordance with the plans, profiles, drawings, typical cross-sections and specifications therefor contained in Document No. 319988, on file in the office of the City Clerk of said City, and copies of which are on file in the office of the City Engineer of said City, and by this reference thereto all said plans, profiles, drawings, typical cross-sections and specifications are made a part hereof.

The said Council hereby determines and declares that serial bonds shall be issued to represent each assessment of twenty-five dollars or more remaining unpaid after the full expiration of thirty days from the date of the warrant, to represent the expenses of said work and improvement. Said serial bonds shall extend over a period ending nine years from the second day of January next succeeding the fifteenth day of the next October following their date, and an even annual proportion of the principal sum thereof shall be payable by coupon on the second day of January every year after the fifteenth day of the next October following their date until the whole is paid. Said bonds shall bear interest at the rate of six per cent per annum, interest payable semi-annually by coupon, on all sums unpaid until the whole of said principal and interest are paid. Said bonds shall be issued and the principal and interest thereof shall be paid under and in pursuance of the Improvement Act

of 1911, and amendments thereto.

That the contemplated work and improvement hereinbefore mentioned is in the opinion of said Council of more than local and ordinary public benefit, and the expenses of such work and improvement are made chargeable upon the district hereinafter described, and said Council does hereby declare said district to be the district benefited by said work and improvement, and to be assessed to pay the costs and expenses thereof. Said district is described as follows, to-wit: All that real property in the said City of San Diego included within the exterior boundary lines of said district, as shown upon that certain plat No. 1777, indicating the exterior boundary lines of such district, which plat, approved by the Council, is on file in the office of the City Engineer of said City; excepting therefrom all public streets, roads, alleys, avenue and highways. Reference is hereby made to said plat for a particular description of such district.

The Council in accordance with the provisions of Art. XII of the Charter of said City, have ascertained and declared by the adoption of Resolution No. 71305, adopted on the 30th day of April, 1940, that the prevailing rate of per diem wages paid by private employers in the said City of San Diego, for the same quality of service for a day of eight (8) hours for each craft, labor, type of workman or mechanic needed to execute said work, is

Per 8 hour day

Per hour

as follows:

	, <u>10</u>	T O Hour day	=	t CI HOUI	
Asphalt raker		\$ 5.00	(\$ 0.625	
Asphalt spreader		\$ 5.00 5.00		0.625	
Auto mechanic		6.00		0.75	
Backfill machine operator		6.00		0.75	
Blacksmith	•	6.00		0.75	
Blademan		6.00		0.75	
Bricklayer		12.00		1.50	
Bricklayer tender		7.00		0.875	
Bulldozer operator		6.00		0.75	
Bulldozer operator over 50 HP	•	10.00		1.25	
Carpenter		8.00		1.00	
Caulker		6.00		0.75	
Cement finisher		10.00		1.25	
Clerk		6.00		0.75	
Compressor operator		10.00		1.25	,
Concrete mixerman		7.00		0.875	
Concrete spreader		5.00		0.625	
Concrete tamper		5.00		0.625	
Crane operator	•	9.00		1.125	
Driller	,	7.00		0.875	
Drill sharpener		6.00		0.75	
Electrician		10.00		1.25	
		10.00		1.25	
Engineer, hosting		10.00		1.25	
Engineer, asphalt plant		6.00		0.75	
Finish machine operator		6.00		0.75	
Form setter		7.00	,	0.75 0.875	
Jackhammer man		6.00		0.75	
Kettleman, asphalt or lead		5.00		0.75 0.625	
Laborer, common		6.00			
Materialman		6.00		0.75	
Pipelayer				0.75	
Plumber		10.00		1.25	
Powderman		6.00		0.75	
Pumpman		10.00		0.75	
Reinforcing steel worker		6.00		1.25	
Road grader operator		10.00		0.75 1.25	
Roller operator		10.00		1.25	
Shovel operator, 1 yard and over		8.00		1.00	
Shovel operator, less than 1 yard Shovel fireman and watchman		7.00		0.875	٠
Shovel oiler		6.00		0.75	
Teamster		5.00		0.625	
Tractor operator, over 50 HP		10.00		1.25	
Tractor operator, 50 HP and under	'3	6.00		0.75	
Time keeper		6.00		0.75	
Trenching machine operator		10.00		1.25	
Truck driver, 15,500 lbs and under		5.44		0.68	
Truck driver, over 15,500 lbs		6.00		0.75	
Watchman	<i>y</i> .	5.00		0.625	
Welder		11.00		1.375	
Skilled labor not above listed		8.00		1.00	
Legal holidays, including Sundays and	Saturdavs		work		d

Legal holidays, including Sundays and Saturdays where crafts work a five day week, and other overtime when permitted by law, to be paid for at the rate of time and one half.

NOTICE IS HEREBY GIVEN, that on Tuesday, the 4th day of June, 1940, at 10:00 o'clock A.M., in the Council Chamber of the City Hall of said The City of San Diego, any and all persons having any objections to the proposed work or improvement, to the grade at which said work is to be done, or to the extent of the district to be assessed to pay the costs and expenses of said proposed work or improvement, may appear before said Council and show cause why said proposed improvement should not be carried out in accordance with this Resolution.

That the Clerk of said City be, and he is hereby directed to cause this Resolution of Intention to be published twice in the San Diego Union, a daily newspaper published and

circulated in said City, and hereby designated for that purpose by the Council.

That the Clerk of said City be, and is hereby directed to mail notice of the adoption of this Resolution of Intention, postage prepaid, to all persons owning real property proposed to be assessed, whose names and addresses appear on the last equalized County Assessment Roll, at his address as shown upon such roll, and to any person, whether owner in fee or having a lien upon, or legal or equitable interest in any land within said proposed district, who has filed his name and address and the designation of the land in which he is interested with the Clerk of said City, all in the time, form and manner required by law.

interested with the Clerk of said City, all in the time, form and manner required by law.

The Clerk of said City shall, upon completion of the mailing of said notices, file with the City Council an affidavit setting forth time and manner of the compliance with the

above requirements for mailing such notices.

That the City Engineer of said City shall, after the adoption of this Resolution of Intention, cause to be conspicuously posted along the line of said contemplated work or improvement, at not more than three hundred feet in distance apart, but not less than three in all, notices of the passage of this Resolution of Intention, and when the work to be done is only upon an entire crossing or intersection, or any part thereof, he shall cause such notices to be conspicuously posted in front of each quarter block or irregular block liable to be assessed, and when the work is chargeable upon a district, he shall cause such notices to be conspicuously posted upon all open streets within such district at not more than three hundred feet in distance apart on each street so posted; all in the time, form and manner re-

quired by law; and thereupon said City Engineer shall cause to be filed in the office of the City Clerk of said City, an affidavit showing the posting of said natices of improvement.

All of the herein proposed work shall be done in pursuance of an Act of the Legis lature of the State of California, designated as the "Improvement Act of 1911", approved April 7, 1911, and amendments thereto.

Passed and adopted by the said Council of the said City of San Diego, California,

this 8th day of May, 1940, by the following vote, to-wit: YEAS-Councilmen: Simpson, Weggenman, Housh, Fish, Knox, Flowers and Mayor Benbough

NAYS-Councilmen: None ABSENT-Councilmen: None

> ATTEST: P.J.BENBOUGH Mayor of the City of San Diego, California FRED W. SICK

(SEAL)

City Clerk of the City of San Diego, California

By AUGUST M. WADSTROM Deputy.

I HEREBY CERTIFY that the above and foregoing resolution was passed by the Council of the said City of San Diego, at the time and by the vote, above stated. FRED W. SICK

(SEAL)

City Clerk of the City of San Diego, California By AUGUST M. WADSTROM

Deputy.

RESOLUTION NO. 71345 SPECIAL ASSESSMENT PROTEEDINGS FOR THE IMPROVEMENT OF THE ALLEY IN BLOCK 6, SUBDIVISION OF BLOCKS 3,6, 9 AND 12, CITY HEIGHTS ANNEX NO. 1, AND PORTION OF WIGHTMAN

WHEREAS, this Council did by its Resolution No. 71013, do and determine all the things required by Sections 2 and 13 of the "Special Assessment Investigation, Limitation and Majority Protest Act of 1931"; and

WHEREAS, the owners of more than fifteen per cent of the area of the proposed

assessment district, as described in said Resolution No. 71013, did by their return post cards demand the investigation provided for by said Act; NOW, THEREFORE,

BE IT RESOLVED by this Council that it be, and it is hereby determined that the owners of more than fifteen per cent of the area of said assessment district by their return post cards did demand the making of the investigation as provided by said Act.

BE IT FURTHER RESOLVED, that the City Engineer of said City be, and he is hereby authorized and directed to prepare a written report upon the proposed improvement of the ALLEY IN BLOCK 6, SUBDIVISION OF BLOCKS 3, 6, 9 and 12, CITY HEIGHTS ANNEX NO. 1, between the north line of Wightman Street and the south line of University Avenue, and WIGHTMAN STREET, between the southerly prolongation of the west line of the Alley in Block 6, Subdivision of Blocks 3, 6, 9 and 12, City Heights Annex No. 1 and the southerly prolongation of the east line of said alley, in the City of San Diego, California, which report shall contain, in addition to the matters mentioned in Section 2 of said Act, the following information. tion, to-wit:

A. Map, plat or diagram showing:

- 1. The nature, location and extent of the improvement. 2. Each separate lot or parcel of land to be assessed.
- B. The total estimated improvement cost:

1. Incidental expenses to be separately shown.

- 2. Cost of each class of construction must be separately shown.
- C. Assessed value as per latest equalized County Assessment Roll.

1. Of each parcel to be assessed.

- 2. The total assessed value of lands to be assessed.
- D. The total assessed value of improvements within the district. E. Total true value of all lands to be assessed, determined as per Section 2 of
- F. The true value of each parcel of the lands to be assessed.

said Act.

G. The per parcel, and the total outstanding special assessments (exclusive of interest and penalties); showing:

1. Direct special assessments (as under 1911 Street Act). 2. Unpaid, levied advalorem special assessments.

- H. Unlevied advalorem special assessments which will be levied upon each parcel of land to be assessed to pay principal of bonds theretofore issued.
- 1. Estimated on each parcel of land to be assessed. 2. Total estimated amount of such special assessments upon all the lands to be assessed. Said estimates to be proportioned according to the assessed value on said last equalized assessment roll, and also proportioned according to zones (if any), and the percentages of such zones.

I. Estimated direct and advalorem special assessments in all proceedings in which a resolution ordering work has been adopted, but assessment unlevied, showing:

1. Such estimates against each parcel of land to be assessed.

- 2. Total upon all the parcels of land to be assessed. The advalorem assessments to be computed in the manner provided in paragraph (i) of Section 3 of said Limitation Act.
 - J. Estimated assessments to be levied in this proceeding as follows:
 - 1. Estimated assessments upon each parcel of land to be assessed.
 - 2. Total assessment to be levied upon all the lands to be assessed. K. Serial bonds to be issued to represent assessments of \$25.00 or over.
 - 1. Number of years to run.

2. Actual rate of interest.

The full report to be made in conformity with the provisions of the "Special Assessment Investigation, Limitation and Majority Protest Act of 1931," and particularly with Section 3 thereof, and delivered to the Council.

Passed and adopted by the said Council of the said City of San Diego, California, this 8th day of May, 1940, by the following vote, to-wit: YEAS-Councilmen: Simpson, Weggenman, Housh, Eish, Knox, Flowers and) Mayor Benbough NAYS-Councilmen: None

ABSENT-Councilmen: None

ATTEST: P.J.BENBOUGH Mayor of the City of San Diego, California FRED W. SICK City Clerk of the City of San Diego, California By AUGUST M. WADSTROM Deputy.

(SEAL)

I HEREBY CERTIFY that the above and foregoing resolution was passed by the Council of the said City of San Diego, at the time and by the vote, above stated.

(SEAL)

FRED W. SICK City Clerk of the City of San Diego, California By AUGUST M. WADSTROM

Deputy.

RESOLUTION NO. 71346 RESOLUTION DETERMINING THAT THE PROPOSED ASSESSMENT FOR THE IMPROVEMENT OF THE ALLEY IN BLOCK 169, UNIVERSITY HEIGHTS, IN THE CITY OF SAN DIEGO, WILL NOT EXCEED THE LIMITATIONS OF THE SPECIAL ASSESSMENT INVESTIGATION. LIMITATION AND MAJORITY PROTEST ACT OF 1931 AND AMEND-MENTS THERETO.

WHEREAS, the City Engineer of the City of San Diego, California, did on the 18th day of March, 1940, file with the Clerk of the Council of said City a written report on the proposed improvement of the ALLEY IN BLOCK 169, UNIVERSITY HEIGHTS, within the limits and as particularly described in Resolution No. 70374, adopted by the Council of said City November 28, 1939, in conformity with the provisions of the Special Assessment Investigation, Limitation and Majority Protest Act of 1931 and amendments thereto; and

WHEREAS, all investigations and reports provided for by said Act in connection

WHEREAS, all investigations and reports provided for by said Act in connection

with the said proposed improvement have been completed; NOW, THEREFORE,

BE IT RESOLVED, by the Council of the City of San Diego, as follows: That the proposed assessment for the improvement of the ALLEY IN BLOCK 169, UNIVER-SITY HEIGHTS, within the limits and as particularly described in said Resolution No. 70374,

will not exceed the limitations of the Special Assessment Investigation, Limitation and Majority Protest Act of 1931 and amendments thereto.

BE IT FURTHER RESOLVED, that the City Engineer is hereby authorized and directed to prepare the necessary plans and specifications for the grading and paving of the ALLEY IN BLOCK 169, UNIVERSITY HEIGHTS, in said City, within the limits and as particularly described in said Resolution No. 70374.

Passed and adopted by the said Council of the said City of San Diego, California,

this 8th day of May, 1940, by the following vote, to-wit: YEAS-Councilmen: Simpson, Weggenman, Housh, Fish, Knox, Flowers and Mayor Benbough

NAYS-Councilmen: None ABSENT-Councilmen: None

(SEAL)

ATTEST: P.J.BENBOUGH Mayor of the City of San Diego, California FRED W. SICK

City Clerk of the City of San Diego, California By AUGUST M. WADSTROM

Deputy. I HEREBY CERTIFY that the above and foregoing resolution was passed by the Council of the said City of San Diego, at the time and by the vote, above stated. FRED W. SICK

(SEAL)

City Clerk of the City of San Diego, California By AUGUST M. WADSTROM

Deputy.

RESOLUTION DIRECTING THE WORK TO BE DONE UNDER THE DIR-

ECTION OF THE CITY ENGINEER - ALLEY IN BLOCK F, McFADDEN
AND BUXTON'S NORTH PARK AND ALLEY IN BLOCK 33, PARK VILLAS.
WHEREAS, the Council of the City of San Diego did, on the 26th day of March, 1940, pass its Resolution of Intention No. 71062 to order certain work to be done and improvement to be made in the ALLEY IN BLOCK F, McFADDEN AND BUXTON'S NORTH PARK and ALLEY IN BLOCK 33, PARK VILLAS, which Resolution of Intention is hereby expressly referred to for further particulars, and said Council did thereafter on the 30th day of April 1040 duly pass its Resolution of Intention is hereby expressly referred to for further particulars, and said Council did thereafter on the 30th day of April 1040 duly pass its Resolution of Intention is hereby expressly referred to for further particulars. ticulars, and said Council did thereafter on the 30th day of April, 1940, duly pass its Resolution Ordering Work No. 71343, ordering said work to be done and said improvement to be made in said Alley in Block F, McFadden and Buxton's North Park and Alley in Block 33, Park Villas, which said Resolution Ordering Work is also hereby referred to for further particulars; and

WHEREAS, said Council desires that said work be done under the direction of the

City Engineer of said City; NOW, THEREFORE,

BE IT RESOLVED by the Council of the City of San Diego, as follows: That said Council does hereby direct that the aforesaid work shall be done under the direction of the City Engineer of said City, and the materials used shall comply with said specifications and be to the satisfaction of said City Engineer, instead of the Superintendent of Streets of said City.

Passed and adopted by the said Council of the said City of San Diego, California, this 8th day of May, 1940, by the following vote, to-wit: YEAS-Councilmen: Simpson, Weggenman, Housh, Fish, Knox, Flowers and Mayor Benbough

NAYS-Councilmen: None

ABSENT-Councilmen: None

ATTEST: P.J. BENBOUGH Mayor of the City of San Diego, California FRED W. SICK

(SEAL)

City Clerk of the City of San Diego, California By AUGUST M. WADSTROM

Deputy. I HEREBY CERTIFY that the above and foregoing resolution was passed by the Council of the said City of San Diego, at the time and by the vote, above stated. FRED W. SICK

(SEAL)

City Clerk of the City of San Diego, California By AUGUST M. WADSTROM

Deputy.

RESOLUTION NO. 71348 RESOLUTION DIRECTING THE ASSESSMENT TO BE MADE AND SIGNED BY THE CITY ENGINEER - ALLEY IN BLOCK F, Mc FADDEN AND BUXTON'S NORTH PARK AND ALLEY IN BLOCK 33, PARK VILLAS.

WHEREAS, the Council of the City of San Diego, did on the 26th day of March, 1940, pass Resolution of Intention No. 71062, ordering certain work and improvements to be made in pursuance of proceedings takem under the "Improvement Act of 1911" and which are described in said Resolution of Intention, reference to said Resolution being hereby expressly made for further particulars; and

WHEREAS, said Council desires that the assessment hereafter to be made in the proceeding shall be made and signed by the City Engineer; NOW, THEREFORE

BE IT RESOLVED by the Council of the City of San Diego, as follows:

That the assessment hereafter to be made, covering cost and expenses of the work to be done and improvement to be made, as described in said Resolution of Intention No. 71062, shall be made and signed by the City Engineer instead of by the Superintendent of Streets of said City.

Passed and adopted by the said Council of the said City of San Diego, California,

this 8th day of May, 1940, by the following vote, to-wit:

YEAS-Councilmen: Simpson, Weggenman, Housh, Fish, Knox, Flowers and Mayor Benbough

NAYS-Councilmen: None ABSENT-Councilmen: None

> ATTEST: P.J.BENBOUGH Mayor of the City of San Diego, California FRED W. SICK

(SEAL)

City Clerk of the City of San Diego, California By AUGUST M. WADSTROM

Deputy. I HEREBY CERTIFY that the above and foregoing resolution was passed by the Council of the said City of San Diego, at the time and by the vote, above stated.

(SEAL)

FRED W. SICK City Clerk of the City of San Diego, California By AUGUST M. WADSTROM

Deputy.

RESOLUTION NO. 71349 A RESOLUTION DETERMINING AND DECLARING THAT THE PUBLIC INTEREST. CONVENIENCE AND NECESSITY OF THE CITY OF SAN DIEGO, CALIFORNIA, AND THE INHABITANTS THEREOF, REQUIRE THE ACQUISITION OF CERTAIN LANDS DESCRIBED HEREIN, TO BE USED FOR RESERVOIR PURPOSES, AND THAT THE PUBLIC INTER-EST, CONVENIENCE AND NECESSITY DEMAND THE ACQUISITION OF SAID LANDS. TO BE USED FOR RESERVOIR PURPOSES: AND DECLARING THE INTENTION OF THE CITY OF SAN DIEGO TO AC-QUIRE SAID LANDS UNDER EMINENT DOMAIN PROCEEDINGS, AND DIRECTING THE CITY ATTORNEY OF THE CITY OF SAN DIEGO TO COMMENCE AN ACTION IN THE SUPERIOR COURT OF THE STATE OF CALIFORNIA, INMAND FOR THE COUNTY OF SAN DIEGO, TO CONDEMN AND ACQUIRE SAID LANDS FOR SAID PURPOSE.

BE IT RESOLVED, by the Council of the City of San Diego, as follows: Section 1. That the public interest, convenience and necessity of the City of San Diego, State of California, and the inhabitants thereof, require the lands hereinafter described, to be used for reservoir purposes.

Section 2. That the public interest, convenience and necessity of said The City of San Diego, and the inhabitants thereof, demand the acquisition and taking of said lands

to be used for said reservoir purposes.

Section 3. Said lands are described as follows, to-wit:

All that real property situated in the County of San Diego, State of California,

bounded and described as follows:

Beginning at a point on the north line of Section 31, T. 14 S., R. 1 E., S.B.M. which point is S 75° 33' E 2090.7 feet from the northwest corner of said section and is the northeast corner of Lot 1 of said section and running thence N 75° 33' W 149.5 feet, thence S 0° 21' W 335.55 feet to the northerly line of County Highway Commission Route 6, Division 1, then following said northerly line north 89° 18' E 18.2 feet, thence N 76° 20' E 93.7 feet, thence on a curve to the left with a radius of 123.44 feet for a distance of 38.9 feet, thence N 20° 21' E 261 2 feet to the place of beginning containing one (1) acre more or less thence N 0° 21' E 261.2 feet to the place of beginning, containing one (1) acre more or less.

Section 4. That the taking and acquiring by said The City of San Diego of said lands hereinbefore described, and any and all improvements thereon, is deemed necessary for the purpose hereinbefore set out by the City of San Diego, and the inhabitants thereof, for municipal purposes, to-wit: to be used for reservoir purposes; that such use is a public use, and that for such public use it is necessary that said The City of San Diego condemn and ac quire the said lands and properties hereinbefore described.

Section 5. That the City Attorney of said The City of San Diego be, and he is hereby authorized and directed to commence an action in the Superior Court of the State of California, in and for the County of San Diego, in the name and on behalf of said The City of San Diego, against all owners and claimants of the above described lands, for the purpose of condemning and acquiring said lands and properties for the use of said City, as hereinbefore set forth.

Section 6. That the public necessity and convenience require, and it is hereby ordered that the plaintiff in said condemnation action, to-wit, The City of San Diego, take immediate possession and use of all, or any portion, of the property sought to be condemned therein, upon complying with the requirements of the law applicable thereto.

Approved as to form by: JAMES J. BRECKENRIDGE

Passed and adopted by the said Council of the said City of San Diego, California, this 8th day of May, 1940, by the following vote, to-wit:

YEAS-Councilmen: Simpson, Weggenman, Housh, Fish, Knox, Flowers and Mayor Benbough

NAYS-Councilmen: None ABSENT-Councilmen: None

> ATTEST: P.J.BENBOUGH Mayor of the City of San Diego, California. FRED W. SICK City Clerk of the City of San Diego, California

(SEAL)

By AUGUST M. WADSTROM

I HEREBY CERTIFY that the above and foregoing resolution was passed by the Council of the said City of San Diego, at the time and by the vote, above stated.

FRED W. SICK

(SEAL) City Clerk of the City of San Diego, California By AUGUST M. WADSTROM

Deputy.

RESOLUTION NO. 71350

BE IT RESOLVED by the Council of the City of San Diego, as follows: That the deed of Elizabeth Hamilton, as Executrix of the Estate of Henry Grey, executed in favor of the City of San Diego, bearing date April 30, 1940, conveying to said City an easement and right of way for street purposes through, along and across a portion of Pueblo Lot 1119 of the Pueblo Lands of San Diego, according to the Map thereof made by James Pascoe in the year 1870, filed as Miscellaneous Map No. 36 in the office of the County Recorder of San Diego County, California, be, and the same is hereby accepted on the conditions therein expressed; and the land therein conveyed is hereby set aside and dedicated to the public use as and for a public street, and the same is hereby named CAMINO DEL RIO;

And the City Clerk of said City is hereby authorized and directed to file the said deed of record in the office of the County Recorder of San Diego County, California, together with a certified copy of this resolution.

RESOLUTION NO. 71351

BE IT RESOLVED by the Council of the City of San Diego, as follows:
That the deed of The M. Hall Company, executed in favor of the City of San Diego, bearing date April 18, 1940, conveying to said City an easement and right of way for street purposes through, along and across portions of Lot 2, Block 508, Old San Diego, according to the map thereof by James Pascoe in 1870, on file in the office of the City Engineer of said City; also, that portion of the southeasterly half of Arista Street adjoining said Lot 2 on the northwest, as vacated and closed to public use January 10, 1916 by Resolution No. 20941 of the Common Council of said City, be, and the same is hereby accepted on the conditions therein expressed; and the lands therein conveyed are hereby set aside and dedicated to the public use as and for a public street, and the same is hereby named JUAN STREET;
And the City Clerk of said City is hereby authorized and directed to file the said deed of record in the office of the County Recorder of San Diego County, California, together with a certified copy of this resolution.

·

RESOLVED by the Council of the City of San Diego, as follows:

That the deed of Kate H. Hoover, executed in favor of the City of San Diego, bearing date April 24, 1940, conveying to said City an easement and right of way for sewer purposes through, along and across the east 1/2 of Lots 23 and 24, Block 34of Fairmount Addition to City Heights, according to Map No. 1035 filed in the office of the County Recorder of San Diego County, California, be, and the same is hereby accepted on the conditions therein expressed;

And the City Clerk of said City is hereby authorized and directed to file the said deed of record in the office of the County Recorder of San Diego County, California,

together with a certified copy of this resolution.

RESOLUTION NO. 71353

BE IT RESOLVED by the Council of the City of San Diego, as follows:

That the deed of Miriam Lindberg Lykins, Phebe Ann Lindberg, Rhoda Lindberg and Rachel Lindberg Miller, executed in favor of The City of San Diego, bearing date May 3,1940, conveying to said City for street purposes portions of Lots 16 and 17, Block 9, Estudillo and Capron's Addition, according to Map thereof No. 650, filed in the office of the County Recorder of San Diego County, California, be, and the same is hereby accepted on the conditions therein expressed; and the lands therein conveyed are hereby set aside and dedicated to the public use as and for a public street, and the same are hereby named WASHINGTON STREET;

And the City Clerk of said City is hereby authorized and directed to file the said deed of record in the office of the County Recorder of San Diego County, California,

together with a certified copy of this resolution.

RESOLVED by the Council of the City of San Diego, as follows:
That the deed of B.J.Filippi, executed in favor of the City of San Diego, bearing date May 1, 1940, conveying to said City an easement and right of way for sewer purposes through, along and across Lot 12, Block 57 of Middletown, according to the Partition Map thereof made by J.E.Jackson, on file in the office of the County Clerk of San Diego County, California, be, and the same is hereby accepted on the conditions therein expressed;
And the City Clerk of said City is hereby authorized and directed to file the said deed of record in the office of the County Recorder of San Diego County, California, together with a certified copy of this resolution.

RESOLVED by the Council of the City of San Diego, as follows:
That the deed of Thomas O. Burger, executed in favor of the City of San Diego
bearing date April 11, 1940, conveying to said City an easement and right of way for sewer
purposes through, along and across Lots G and H, Block 258, Horton's Addition, according to
map filed in Deed Book 13, page 522, in the office of the County Recorder of San Diego County, California, be, and the same is hereby accepted on the conditions therein expressed;
And the City Clerk of said City is hereby authorized and directed to file the
said deed of record in the office of the County Recorder of San Diego County, California,
together with a certified copy of this resolution.

RESOLVED by the Council of the City of San Diego, as follows:
That the bill submitted by the San Diego Senior High School in the sum of \$53.96, covering portion of the expense incurred in sending the San Diego High School Orchestra to the National Music Convention in Los Angeles, whichwas held March 30th to April 5th, 1940, be and the said bill is hereby approved for payment, as recommended by the City Manager under date of April 30th. 1940; and

der date of April 30th, 1940; and

BE IT FURTHER RESOLVED that requisition be and it is hereby authorized to be drawn on the Advertising and Publicity Fund of the City of San Diego for said amount.

RESOLUTION NO.71357
BE IT RESOLVED by the Council of the City of San Diego, as follows:
That the bills submitted by the San Diego City and County Convention Bureau, in the sum of \$326.62, be and they are hereby approved for payment, as recommended by the City Manager under date of May 2nd, 1940; and

BE IT FURTHER RESOLVED, that a requisition be and it is hereby authorized to be drawn on the Advertising and Publicity Fund of the City of San Diego for said amount.

RESOLUTION NO. 71358

BE OT RESOLVED by the Council of the City of San Diego, as follows:

Permission is hereby granted to Max Saul to conduct a second-hand clothing and furniture business at 3231 National Avenue.

The interested departments are hereby authorized and directed to issue a license to Max Saul for the conduct of said business.

RESOLUTION NO. 71359

BE IT RESOLVED by the Council of the City of San Diego, as follows: The City Purchasing Agent is hereby authorized to prepare and submit the necessary papers authorizing the advertising for bids on the improvement of Mission and Monroe Avenues, to consist of the following:

> 86 cu. yds. of excavation " embankment 12,439 sq. ft. sub-grade

to, be, and the same is hereby adopted as a whole.

12,439 " " asphaltic concrete pavement, 4" thick

3,750 " " surfacing on safety islands 111 lin. " curb around safety islands.

RESOLUTION NO. 71360 BE IT RESOLVED by the Council of the City of San Diego, as follows: Permission is hereby granted to Marie L. Patterson, 989 Scott Street, Walter C. Rogers, 980 Scott Street and Tom J. Allen, 969 Scott Street, to extend the sewer main in Scott Street northerly from Station 3407.27, as indicated on the City Engineer's improvement plan No. 5687-L, to City specifications and grades, at private contract and at their own expense.

I HEREBY CERTIFY that the above and foregoing is a full, true and correct copy of Resolutions Nos. 71315 to 71360 inclusive of the Resolutions of the City of San Diego, Cali fornia, as passed and adopted by the Council of said City on the 8th day of May, 1940. FRED W. SICK

City Clerk of the City of San Diego, California

By /felen m. Welling Deputy.

R E S O L U T I O N NO. 71361 BE IT RESOLVED by the Council of the City of San Diego, as follows: That the protest of Mrs. Edna M. Murphy, et al, filed in the office of the City Clerk May 8, 1940 under Document No. 320130, the protest of Elizabeth Montney, filed in the office of the City Clerk May 8, 1940 under Document No. 320129, the protest of Mrs. Hazel F. Tulley, the protest of Mrs. Florence Sneed, the protest of James E. and Edna M. Murphy, the protest of Homer C. and Mildred K. Skipper, the protest of Fred G. and Vera L. Armstrong, the protest of Martha Ann Davidson, and the verbal protests of Lawrence H. Gerwig and Mrs. Edna M. Murphy, against the proposed work of improving the East and West Alley in Block 43, W.P. Herbert's Subdivision, be and they are hereby sustained.

BE IT FURTHER RESOLVED that the proceedings for said proposed work be, and they

are hereby abandoned.

RESOLUTION NO. 71362 LOMA PORTAL LIGHTING DISTRICT NO.1.

BE IT RESOLVED by the Council of the City of San Diego, as follows: That the proposed assessment of the total amount of the costs and expenses of the work or improvement of furnishing electric current for the lighting of LOCUST STREET, EVER-GREEN STREET, WILLOW STREET, PLUM STREET, CLOVE STREET, DUMAS STREET, ELLIOTT STREET, FREE-MAN STREET, GOLDSMITH STREET, CHATSWORTH BOULEVARD, LYTTON STREET, ROSECRANS STREET, POIN-SETTIA DRIVE, JONQUIL DRIVE, NARCISSUS DRIVE, HYACINTH DRIVE, AZALEA DRIVE, WISTERIA DRIVE, LOTUS DRIVE, PLUMOSA DRIVE and AMARYLLIS DRIVE, within the limits and as particularly described in Resolution of Intention No. 71075, adopted March 26, 1940, made and filed with the Clerk of said Council by the City Engineer of said City of San Diego, and which said proposed assessment is contained in the document entitled, "Engineer's Report and Assessment for Loma Portal Lighting District No. 1," filed in the office of said City Clerk April 12, 1940, be, and the same is hereby confirmed. BE IT FURTHER RESOLVED that the report of said City Engineer, heretofore made and

RESOLUTION NO. 71363 BE IT RESOLVED by the Council of the City of San Diego, as follows: Permission is hereby granted to Gunnar Johnson and Mrs. Enda G. Hill, 3841 Kettner Boulevard, to erect a house or duplex on Lots 21 and 22, a residence and duplex on Lots 23 and 24 Block 23 Middletown Addition, not closer to the property line on Linwood Street than ten feet, on the condition that the house or houses be only one story high above linwood Street.

filed with the Clerk of said Council, being contained in said document hereinabove referred

The provisions of Setback Ordinance No. 12321 be and they are hereby suspended on the property mentioned, subject to the condition specified herein.

RESOLUTION NOT, 71364 BE IT RESOLVED by the Council of the City of San Diego, as follows: Permission is hereby granted to Mrs. Ida B. Marshall, by Maude L. Marshall, 3311 Date Street, to erect a residence and garage on the northerly 50 feet of Lots 25,26, 27 and the east ten feet of Lot 28 Block 220 University Heights, not closer to the property line on Myrtle Avenue than 15 feet (17 feet from the nearest edge of the sidewalk), provided the set back is maintained on Richmond Street in line with the adjoining residence.

The provisions of setback ordinance No. 12321 be and they are hereby suspended on the property mentioned above.

 $$\rm R$ E S O L U T I O N NO. 71365 BE IT RESOLVED by the Council of the City of San Diego, as follows: The City Attorney is hereby authorized and directed to prepare an ordinance establishing a setback line on the east side of Union Street, between Thorn and Sassafrass Streets, Lots 1 to 6 Block 137 Middletown, to permit the construction of buildings adjacent to the front property line.

RESOLUTION NO. 71366

BE IT RESOLVED by the Council of the City of San Diego, as follows:
Permission is hereby granted to Mrs. W. W. Scruggs, 7850 Ivanhoe, La Jolla, by
T. Shepherd, to erect a residence, garage and guest room over garage on Lots 2 and 4 Block
4 First Addition to South La Jolla, not closer to the front property line on Belvedere
Street than 12 feet, with a side yard of 4 feet, a rear yard of 4 feet and with a lot coverage of 50 per cent.

Variance to the restrictions of Section 8a of Ordinance No. 8924 as amended is hereby granted, and the provisions of Setback Ordinance No. 12321 are hereby suspended, on

the property mentioned above.

RESOLUTION NO. 71367

BE IT RESOLVED by the Council of the City of San Diego, as follows:

The petition of Mary M. Glover, 1075 Lincoln Avenue, for variance to the restrictions of Section 8a of Ordinance 8924 as amended, to permit the erection of a private garage 25 feet from the front line of Lots 15 and 16 Block 181, University Heights, with a side yard of 1.0 foot, a rear yard of 15 feet and a lot coverage of 40 per cent, be and it is hereby denied.

RESOLVED by the Council of the City of San Diego, as follows:

Permission is hereby granted to J.L.Hicklin, 3235 Marlton Drive, to erect an addition (storeroom) to an existing garage on Lot 13 Hawthorn Terrace, with a side yard of 0 feet, a rear yard of 6 feet and a lot coverage of less than 40 percent.

Variance to the restrictions of Section 8a of Ordinance No. 8924, as amended, be and it is hereby granted on the property mentioned above.

R E S O L U T I O N NO. 71369

BE IT RESOLVED by the Council of the City of San Diego, as follows:

The petition of Louis Miller, 4043 - 48th Street, for variance to the restrictions of Ordinance No. 13057, to permit the erection of a grocery and real estate office on the west 35 feet of Lots 1 to 4 Block A Swan's Subdivision, be and it is hereby denied.

RESOLVED by the Council of the City of San Diego, as follows:

Permission is hereby granted to Gutierrez Show, by N.S.Elkins, business manager, to operate a small Spanish vaudeville-puppet tent show for three days - May 31, June 1, June 2, 1940 - on Crosby Street between National Avenue and Logan Avenue, paying the regular license fee therefor; the tent to have a seating capacity of three hundred. Permission is granted for use of the show's own lighting equipment. It is hereby provided that the erection and maintenance shall be in a safe, legal manner, subject to subsequent inspection and approval.

RESOLVED by the Council of the City of San Diego, as follows:

Permission is hereby granted to Daniel A. Deacon, to install one 2" \(\frac{1}{4}\)-bend and one

4" \(\frac{1}{4}\)-bend in a waste line to accommodate two toilets and baths located over a living room at 2676 Chatsworth Boulevard, under permit number 2711.

RESOLUTION NO. 71372

BE IT RESOLVED by the Council of the City of San Diego, as follows: a particle house.

The petition for paving the Alley in Block 6 Hartley's North Park, contained in Document No. 320036, be and it is hereby granted. Type of pavement to be 6" cement concrete. The City Engineer is hereby authorized and directed to prepare and submit a plat of the district to be assessed for this improvement.

RESOLVED by the Council of the City of San Diego, as follows:

Permission is hereby granted to James H. Wells, 2445 San Marcos Avenue, to grade a portion of the Alley in Block 5 Chester Park at private contract, as follows: Beginning at El Cajon Boulevard and running south 200 feet, more or less, to the grade designated by the City Engineer.

RESOLVED by the Council of the City of San Diego, as follows:
The petition for closing approximately 50 feet at the end of Remley Place, within the boundaries of Lot 1 Block "D" La Jolla Country Club Heights, be and it is hereby granted.
The City Engineer is hereby authorized and directed to furnish a description of the lands to be closed, and a description of the district of lands to be assessed for the proposed closing.

R E S O L U T I O N NO. 71375

BE IT RESOLVED by the Council of the City of San Diego, as follows:

The bids submitted to the Purchasing Agent for ornamental lighting standards with cast iron base and composite cast iron and pipe brackets, anchor and tie-rods and luminaires, for Market Street between the east line of Pacific Highway and the southerly prolongation of the east line of State Street, be and they are hereby rejected.

The matter of standards for lighting the above-mentioned street is hereby referred to the City Manager for further report and recommendation.

R E S O L U T I O N NO. 71376

BE IT RESOLVED by the Council of the City of San Diego, as follows:

The City Attorney is hereby authorized and directed to prepare the necessary papers to prohibit left hand turns into Sixth Street Extension and right hand turns into Sixth Avenue, at the junction of Sixth Street Extension and Sixth Avenue north of Unitersity Avenue.

R E.S. O L U T I O N NO. 71377
BE IT RESOLVED by the Council of the City of San Diego, as follows: The taxi driver's license heretofore granted to Julius Joseph DeKeyser, 309 19th Street, be and said license is hereby revoked.

RESOLUTION NO. 71378
BE IT RESOLVED by the Council of the City of San Diego, as follows:
That the claim of Mrs. Mayme L. West, 2043 Fourth Avenue, San Diego, filed with the City of San Diego on March 22, 1940, against The City of San Diego in the amount of \$12.55, alleged to be due on account of property damage caused when claimant fell over markers in the south parking lot of the Civic Center on or about the 2nd day of February, 1940, be, and the same is hereby allowed.

BE IT FURTHER RESOLVED, that the City Auditor and Comptroller be, and he is hereby authorized and directed to make payment from the Small Claims Payment Fund of the sum of \$12.55, in full settlement of said claim, upon the delivery to said City Auditor and Comp + toller of a duly executed release, the form of which shall be approved by the City Attorney

RESOLUTION NO. 71379

BE IT RESOLVED by the Council of the City of San Diego, as follows: That the bid of the Acme Pipe Company to furnish the City of San Diego with 11,000 feet of 2" standard weight black steel pipe for the sum of \$1562.25 be, and the same is hereby accepted; and the contract for furnishing same is hereby awarded to said Acme Pipe Company.

BE IT FURTHER RESOLVED that the City Manager of the City of San Diego is hereby authorized and instructed to enter into and execute on behalf of the City of San Diego, a contract with said Acme Pipe Company for furnishing of said steel pipe, pursuant to the plans and specifications therefor on file in the office of the City Clerk.

That the City Clerk feturn all bid checks submitted herewith, with the exception

of checks submitted by the low and the second low bidder.

Approved as to form: H.B.DANIEL CERTIFICATE OF CITY AUDITOR AND COMPTROLLER. I HEREBY CERTIFY that the indebtedness and obligation to be incurred by the contract or agreement authorized by the hereto attached resolution, can be incurred without the violation of any of the provisions of the Charter of the City of San Diego; and I do hereby further certify, in conformity with the requirements of Section 80 of the Charter of the City of San Diego, that sufficient moneys to meet the obligations of said contract are actually in the Treasury, or are anticipated to come into the Treasury, to the credit of the appropriation from which the same are to be drawn, and that the said moneys now actually in the Treasury, together with the moneys anticipated to come into the Treasury, to the credit of said appropriation are otherwise

Dated May 13, 1940.

unencumbered.

G.F.WATERBURY Auditor and Comptroller of the City of San Diego, California By J.S.BARBER,

Ch. Deputy.

To be paid out of FAB ORD. 1831 - \$1562.25.

R E S O L U T I O N NO. 71380 BE IT RESOLVED by the Council of the City of San Diego, as follows: The permit heretofore granted to the Hillcrest Women's Club for the installation of a Zeon-illuminated sign bearing the word HILLCREST over University Avenue between 4th and 5th Avenues, is hereby revoked if the supporting poles now in place are not removed and replaced by poles acceptable to the City Manager within sixty days from the date of this resolution.

RESOLUTION NO.-71381

BE IT RESOLVED by the Council of the City of San Diego, as follows: The City Attorney is hereby authorized to prepare the necessary papers for an application to be made by the City of San Diego for a sewer outfall line across the property of the U.S.Destroyer Base.

> RESOLUTION OF AWARD NO. 71382 MISSION BEACH LIGHTING DISTRICT NO.1

RESOLVED that the Council of the City of San Diego, California, having in open session on the 8th day of May, 1940, opened, examined and publicly declared all sealed pro-

posals or bids offered for doing the following work, to-wit;

The furnishing of electric current for the lighting of the street lamps on bracket arms attached to the poles between the street railway tracks on MISSION BOULEVARD, between the southerly line of Ventura Place and the southerly line of Pacific Beach Drive, in the City of San Diego, California; together with the maintenance of said bracket arms, wires and lamps on said Mission Boulevard, within the limits above mentioned. Such furnishing of electric current and such maintenance of appliances shall be for a period of one year from and including May 15, 1940, to-wit, to and including May 14, 1941.

All of said work shall be done strictly in accordance with the plans and specifi-

cations contained in the report of the City Engineer of said City, being document entitled, "Engineer's Report and Assessment for Mission Beach Lighting District No. 1," filed Febru-

ary 28, 1940, in the office of the City Clerk of said City.

Said Council hereby rejects all of said proposals or bids, except the next herein mentioned, and hereby awards the contract for said work to the lowest responsible bidder. to-wit: To SAN DIEGO CONSOLIDATED GAS & ELECTRIC COMPANY, at the prices specified in its bid for said work, on file in the office of the Clerk of said City of San Diego, to-wit: TWO THOUSAND THREE HUNDRED FIFTY-TWO DOLLARS (\$2,352.00).

And said Council does hereby require and fix the sum of FIVE HUNDRED EIGHTY-EIGHT DOLLARS (\$588.00) as the penal sum of the undertaking to be given for the faithful perform-

ance of the contract for the doing of said work.

The Clerk of said City of San Diego is hereby directed to serve written notice upon the said SAN DIEGO CONSOLIDATED GAS & ELECTRIC COMPANY, the bidder depositing the said lowest responsible bid, that the contract has been awarded to said bidder, for the doing of

AND BE IT FURTHER RESOLVED, that a majority of the members of the Council of said City of San Diego be, and they are, authorized and directed to enter into said contract with said SAN DIEGO CONSOLIDATED GAS & ELECTRIC COMPANY on behalf of said City of San Diego.

Passed and adopted by the said Council of the said City of San Diego, California, this 14th day of May, 1940, by the following vote, to-wit:

YEAS-Councilmen: Simpson, Weggenman, Housh, Fish, Knox, Flowers and Mayor Benbough

NAYS-Councilmen: None ABSENT-Councilmen: None

ATTEST: P.J.BENBOUGH

Mayor of the City of San Diego, California

FRED W. SICK

(SEAL)

City Clerk of the City of San Diego, California
By AUGUST M. WADSTROM

Deputy. I HEREBY CERTIFY that the above and foregoing resolution was passed by the Council of the said City of San Diego, at the time and by the vote, above stated.

(SEAL)

FRED W. SICK City Clerk of the City of San Diego, California
By AUGUST M. WADSTROM

Deputy.

RESOLUTION OF AWARD NO. 71383
ALLEY BLOCK 152, MISSION BEACH.
RESOLVED, that the Council of the City of San Diego, California, having in open session on the 8th day of May, 1940, opened, examined and publicly declared all sealed proposals or bids for the following work to be done and improvement to be made in said City, to-wit:

All the street work and improvement described in Resolution of Intention No.70962, adopted by the Council on March 12, 1940, and on file in the office of the City Clerk of said City for the grading, paving and otherwise improving of the ALLEY IN BLOCK 152, MISSION BEACH, in the City of San Diego, California, within the limits and as particularly described in said Resolution of Intention.

For a particular description of the work reference is hereby made to said Resolu-

tion of Intention.

The costs and expenses of said work and improvement are to be assessed upon the district which is more particularly described in said Resolution of Intention.

The said Council determined that serial bonds extending over a period ending nine years from the second day of January next succeeding the fifteenth day of the next October following their date, bearing interest at the rate of six per cent. per annum, shall be issued to represent assessments of twenty-five dollars or more for the expenses of said work and improvement, as provided by the Improvement Act of 1911, and amendments thereto.

For further particulars, reference is hereby made to said Resolution of Intention. Said Council hereby rejects all of said proposals or bids, except the next herein mentioned, and hereby awards the contract for said work or improvement to the lowest, regular responsible bidder, to-wit: To CAUDELL & JOHNSON, a co-partnership composed of Arthur S. Johnson and J.H. Caudell, at the prices named in its bid, for said work, on file in the office of the Clerk of said City of San Diego, to-wit:

to be published twice in the San Diego Union, a daily newspaper published and circulated in said City, and hereby designated for that purpose by said Council.

Passed and adopted by the said Council of the said City of San Diego, California,

this 14th day of May, 1940, by the following vote, to-wit:

YEAS-Councilmen: Simpson, Weggenman, Housh, Fish, Knox, Flowers, and Mayor Benbough

NAYS-Councilmen: None

ATTEST: P.J.BENBOUGH

ABSENT-Councilmen: None

Mayor of the City of San Diego, California FRED W. SICK City Clerk of the City of San Diego, California By AUGUST M. WADSTROM

(SEAL)

Deputy. I HEREBY CERTIFY that the above and foregoing resolution was passed by the Counof the said City of San Diego, at the time and by the vote, above stated. FRED W. SICK

(SEAL)

City Clerk of the City of San Diego, California By AUGUST M. WADSTROM

Deputy.

RESOLUTION ORDERING WORK NO. 71384 ALLEY IN BLOCK 152, UNIVERSITY HEIGHTS, AND A PORTION

OF POLK AVENUE. RESOLVED, by the Council of the City of San Diego, California, that the public interest and convenience require the work hereinafter described to be done, and therefore the said Council hereby orders the following work to be done and improvement to be made in said City, to-wit:

All the street work and improvement described in Resolution of Intention No.71109, adopted by the Council on April 2, 1940, and on file in the office of the City Clerk of said City for the grading, paving and otherwise improving of the ALLEY IN BLOCK 152, UNIVERSITY HEIGHTS and POLK AVENUE, in the City of San Diego, California, within the limits and as particularly described in said Resolution of Intention.

For a particular description of the work reference is hereby made to said Resolution of Intention.

The costs and expenses of said work and improvement are to be assessed upon the district which is more particularly described in said Resolution of Intention.

The said Council determined that serial bonds extending over a period ending nine years from the second day of January next succeeding the fifteenth day of the next October following their date, bearing interest at the rate of six per cent per annum, shall be issued to represent assessments of twenty-five dollars or more for the expenses of said work and improvement. as provided by the Improvement Act of 1911, and amendments thereto.

For further particulars, reference is hereby made to said Resolution of Intention. The City Clerk of said City is hereby directed to post conspicuously for five (5) days, on or near the Council chamber door of the said Council, in the manner and form required by law, a notice, with specifications, together with a copy of the prevailing wage adopted by Resolution No. 71014, adopted on the 19th day of March, 1940, all of which is more particularly set forth in the Resolution of Intention, inviting sealed proposals or

bids for doing the work ordered; and said Clerk is hereby directed to publish twice in the San Diego Union, a daily newspaper published and circulated in said City, and hereby desig nated for that purpose by said Council a notice inviting such proposals for doing the said work, and referring to the specifications and prevailing wage schedule posted or on file. Passed and adopted by the said Council of the said City of San Diego, California,

this 14th day of May, 1940, by the following vote, to-wit:

YEAS-Councilmen: Simpson, Weggenman, Housh, Fish, Knox, Flowers and Mayor Benbough

NAYS-Councilmen: None ABSENT-Councilmen: None

ATTEST: P.J. BEN BOUGH

Mayor of the City of San Diego, California

FRED W. SICK

City Clerk of the City of San Diego, California

By AUGUST M. WADSTROM

Deputy. I HEREBY CERTIFY that the above and foregoing resolution was passed by the Council of the said City of San Diego, at the time and by the vote, above stated. FRED W. SICK

(SEAL)

(SEAL)

City Clerk of the City of San Diego, California By AUGUST M. WADSTROM

Deputy.

RESOLUTION ORDERING WORK NO. 71385

22nd STREET

RESOLVED, by the Council of the City of San Diego, California, that the public interest and convenience of said City require the work hereinafter described to be done, and the time prescribed during which objections to said work and improvement might be made having expired, and no objection thereto having been made, and said Council hereby finding that no assessment is necessary therefor:

NOW, THEREFORE, the said Council hereby orders the following work to be done in

said City, to-wit:

The closing of the west 30 feet of 22ND STREET, between the north line of A Street as it now exists, and the south line of Russ Boulevard; also, the east 30 feet of 22nd Street, between the said north line of A Street and the south line of Russ Boulevard;

And the said portions of said street are hereby closed. Passed and adopted by the said Council of the said City of San Diego, California,

this 14th day of May, 1940, by the following vote, to-wit:

YEAS-Councilmen: Simpson, Weggenman, Housh, Fish, Knox, Flowers and Mayor Benbough

NAYS-Councilmen: None ABSENT-Councilmen: None

ATTEST: P.J.BENBOUGH

Mayor of the City of San Diego, California

FRED W. SICK

City Clerk of the City of San Diego, California By AUGUST M. WADSTROM

I HEREBY CERTIFY that the above and foregoing resolution was passed by the Coun-

cil of the said City of San Diego, at the time and by the vote, above stated.

FRED W. SICK

(SEAL)

(SEAL)

City Clerk of the City of San Diego, California By AUGUST M. WADSTROM

Deputy.

RESOLUTION OF INTENTION NO. 71386

UNIVERSITY AVENUE LIGHTING DISTRICT NUMBER THREE

RESOLVED that it is the intention of the Council of the City of San Diego, California, pursuant to the provisions of the "Lighting District Ordinance of 1938", to order the following work to be done and improvement to be made in said City, to-wit:

The furnishing of electric current for the lighting of the ornamental street lights

located on the following streets, in the City of San Diego, California, to-wit:

UNIVERSITY AVENUE between Boundary Street and Euclid Avenue; 34TH STREET between the westerly prolongation of the north line of University Ave nue and the westerly prolongation of the south line of Lot 4, Block 192, Amended Map of City Heights; and

43RD STREET between the south line of University Avenue and a line parallel to and

distant 150 feet south of the south line of University Avenue.

Such furnishing of electric current shall be for a period of one year from and in cluding August 7, 1940, to-wit, to and including August 6, 1941.

. Said work of improvement shall be done in all respects according to, at the places shown by, and of the materials provided for, in the plans and specifications therefor to be hereafter prepared by the City Engineer of said City, and furnished to this Council, as hereafter set forth.

That the exterior boundaries of the district in said City of San Diego to be benëfited by said improvement, and to be assessed to pay the costs and expenses thereof, and to

be known as the assessment district, are hereby specified as follows, to-wit:

Beginning at a point on the northeasterly line of Boundary Street distant 31.4 feet southeasterly from the southeasterly line of University Avenue; thence northwesterly along the northeasterly line of Boundary Street to a point distant 25 feet northwesterly from the northwesterly line of University Avenue; thence northeasterly along a line paralle to and distant 25 feet northwesterly from the northwesterly line of University Avenue, and its northeasterly prolongation to the southwesterly line of Wabash Avenue; thence northerly in a direct line to the northwesterly corner of the unnamed park lying between Wabash Avenuë, 34th Street, Lincoln Avenue and University Avenue; thence northeasterly in a direct line to a point on the east line of 34th Street distant 25 feet north of the north line of University Avenue; thence east along a line parallel to and distant 25 feet north of the north line of University Avenue to the west line of Euclid Avenue; thence south along the west line of Euclid Avenue to a point distant 25 feet south of the south line of University Avenue; thence west along a line parallel to and distant 25 feet south of the south line of University Avenue to a point distant 125 feet east of the east line of 43rd Street; thence south along a line parallel to and distant 125 feet east of the east line of 43rd Street a distance of 125 feet to a point; thence west along a line parallel to and distant 150 feet south of the south line of University Avenue to a point distant 140 feet west of the west line of 43 to Street; thence north along a line parallel to and distant 140 feet west of the west line of 43rd Street a distance of 125 feet to a point; thence west along a line parallel to and distant 25 feet south of the south line of University Avenue to the northeast corner of Lot 2, Block 192, Amended Map of City Heights; thence south along the east lines of Lots 2,3 and 4, in said Block 192, to the southeast corner of said Lot 4; thence west along the south line of said Lot 4 to the southwest corner thereof; thence southwesterly in a direct line to a

point on the southwesterly line of Wabash Avenue distant 31.4 feet southeasterly from the southeasterly line of University Avenue; thence southwesterly along a line parallel to and distant 31.4 feet southeasterly from the southeasterly line of University Avenue to the point or place of beginning; excepting therefrom all public streets, roads, alleys, avenues and highways.

Said Council does hereby order that the entire amount of the costs and expenses of

saidimprovement shall be assessed upon the district above described.

That the proposed improvement is hereby referred to the City Engineer of said City, and said City Engineer is hereby directed to make and file, with the Clerk of said Council, a report, in writing, presenting the following:

1. Plans and specifications for the work required in order to make said improvements;

2. An estimate of the cost of said improvement and of the incidental expenses in connection therewith;

3. A diagram showing the district referred to, and also the boundaries and dimensions of the respective subdivisions of the land within said district, each of which subdi-

visions shall be given a separate number in red ink upon said diagram.

4. A proposed assessment of the total amount of the costs and expenses of the proposed improvement upon the several subdivisions of land in said district in proportion to the estimated benefits to be received by such subdivisions, respectively, from said improvement. Said assessment shall refer to such subdivisions upon said diagram by the respective red ink numbers thereof, and shall shows the names of the owners, if known, otherwise designating them as unknown. No mistake in the name of the owner of any parcel of land shall affect the validity of the assessment thereon.

5. BE IT FURTHER RESOLVED, that this Council by virtue of authority vested in it by provisions of "Lighting District Ordinance of 1938" does hereby determine to exercise the right, to the exclusion of all other bidders, to acquire in the name of the City of San Diego, California, at the sale for any delinquency arising from the non-payment of any assessment which shall be made and levied in these proceedings, any lien which shall accrue, or any property which is required to be sold, under the provisions of said ordinance appertaining to said proceedings, for the non-payment of any such assessment or any delinquency

incurred by the non-payment thereof.

6. That the Auditor and Comptroller of the City of San Diego, California, be, and he is hereby designated for the purpose and is hereby directed to attend at any sale of property to be made for any delinquency of any assessment to be made and levied in this proceeding and at such sale he is hereby empowered to bid in and acquire, in the name of the City of San Diego, California, to the exclusion of other bidders, all liens and delinquent property at such delinquent sales.

This proceeding shall be designated as University Avenue Lighting District Number

Three. Passed and adopted by the said Council of the said City of San Diego, California,

this 14th day of May, 1940, by the following vote to-wit:

YEAS-Councilmen: Simpson, Weggenman, Housh, Fish, Flowers and Mayor Benbough

NAYS-Councilmen: None ABSENT-Councilmen: None

ATTEST: P.J.BENBOUGH Mayor of the City of San Diego, California FRED W. SICK City Clerk of the City of San Diego, California By AUGUST M. WADSTROM

(SEAL)

I HEREBY CERTIFY that the above and foregoing resolution was passed by the Council of the said City of San Diego, at the time and by the vote, above stated. FRED W. SICK

(SEAL)

City Clerk of the City of San Diego, California By AUGUST M. WADSTROM Deputy.

RESOLUTION OF INTENTION NO. 71387 FIVE POINTS LIGHTING DISTRICT NUMBER ONE.

RESOLVED, that it is the intention of the Council of the City of San Diego, California, pursuant to the provisions of the "Lighting District Ordinance of 1938" to order the following work to be done and improvement to be made in said City, to-wit:

The furnishing of electric current for the lighting of the ornamental street lights located on the following streets, in the City of San Diego, California, to-wit:

INDIA STREET between Andrews Street and Chalmers Street;

KETTNER BOULEVARD between Winder Street and Chalmers Street; CALIFORNIA STREET between the southwesterly prolongation of the northwesterly line of Pringle Street and the southwesterly prolongation of the northwesterly line of Winder Street;

MOORE STREET between Noell Street and California Street; HANCOCK STREET between Harasthy Street and Chalmers Street; HARASTHY STREET between Pacific Highway and California Street; ANDREWS STREET between California Street and India Street; and WINDER STREET between Hancock Street and Kettner Boulevard.

Such furnishing of electric current shall be for a period of one year from and in-

cluding August 5, 1940, to and including August 4, 1941.

Said work of improvements shall be done in all respects according to, at the places shown by, and of the materials provided for in the plans and specifications therefor to be hereafter prepared by the City Engineer of said City, and furnished to this Council, as hereinafter set forth.

That the exterior boundaries of the district in said City of San Diego to be bene-

fited by said improvement, and to be assessed to pay the costs and expenses thereof, and to be known as the assessment district, are hereby specified as follows, to-wit:

Beginning at the intersection of the northeasterly line of India Street with the southeasterly line of Andrews Street; thence northeasterly along the southeasterly line of Andrews Street a distance of 100 feet to a point; thence southeasterly along a line parallel to and distant 100 feet northeasterly from the northeasterly line of India Street to the northwesterly line of Chalmers Street; thence southwesterly along the northwesterly line of Chalmers Street to a point distant 100 feet southwesterly from the southwesterly line of India Street; thence northwesterly along a line parallel to and distant 100 feet southwesterly from the southwesterly line of India Street to the most easterly corner of Lot 1, Block 175, Middletown; thence southwesterly along a line parallel to and distant 50 feet southeasterly from the southeasterly line of Andrews Street to the most easterly corner of Lot 1, Block 174, Middletown; thence southeasterly along a line parallel to and distant 100 feet northeasterly from the northeasterly line of California Street to the most easterly corner of Lot 6, Block 174, Middletown; thence northeasterly along a line parallel to and distant 50 feet northwesterly from the northwesterly line of Winder Street to the northeasterly line of Kettner Boulevard; thence southeasterly along the northeasterly line of Kettner Boulevard to

the northwesterly line of Chalmers Street; thence southwesterly along the northwesterly line of Chalmers Street to a point distant 58.54 feet southwesterly from the southwesterly line of Hancock Street; thence northwesterly in a direct line to a point on the southwesterly line of Lot 7, Block 168, Middletown, distant 26.41 feet southeasterly from the most westerly corner of said Lot 7; thence northwesterly along the southwesterly lines of Lots 7 and 8, Block 168, Middletown, to the most westerly corner of said Lot 8; thence southwesterly along the southeasterly line of Lot 4, Block 168, Middletown a distance of 46.52 feet to a point; thence northwesterly along a line parallel to and distant 50 feet southwesterly from the southwesterly line of Hancock Street to the northeasterly line of California Street; thence northwesterly along the northeasterly line of California Street to the southwesterly line of Hancock Street; thence westerly in a direct line to the most easterly corner of Lot 7, Block 172, Middletown; thence southwesterly along the southeasterly line of said Lot 7 to the most southerly corner thereof; thence northwesterly along a line parallel to and distant 100 feet southwesterly from the southwesterly line of Hancock Street to the most easterly corner of Lot 1, Block 172, Middletown; thence southwesterly along a line parallel to and distant 50 feet southeasterly from the southeasterly line of Harasthy Street to the northeasterly line of Pacific Highway; thence northwesterly along the northeasterly line of Pacific Highway to a point distant 50 feet northwesterly from the northwesterly line of Harasthy Street; thence northeasterly along a line parallel to and distant 50 feet northwesterly from the northwesterly line of Harasthy Street to the most northerly corner of Lot 6, Block 181, Middletown; thence northwesterly along a line parallel to and distant 100 feet southwesterly from the southwesterly line of Moore Street to the southeasterly line of Noell Street; thence northeasterly along the southeasterly line of Noell Street to the most northerly corner of Lot 1, Block 194, Middletown; thence southeasterly along a line parallel to and distant 100 feet northeasterly from the northeasterly line of Moore Street to the most westerly corner of Lot 7, Block 187, Middletown; thence northeasterly along the northwesterly line of said Lot 7 to the most northerly corner thereof; thence northeasterly in a direct line to the most northerly corner of Lot 1, Block 188, Middletown; thence southeasterly along a line parallel to and distant 100 feet northeasterly from the northeasterly line of California Street to the most easterly corner of Lot 5, Block 179, Middletown; thence northeasterly along a line parallel to and distant 50 feet northwesterly from the northwesterly line of Andrews Street to the southwesterly line of India Street; thence southeasterly in a direct line to the point or place of beginning; excepting therefrom all public streets, avenues, alleys, highways and roads.

Said Council does hereby order that the entire amount of the costs and expenses

of said improvement shall be assessed upon the district above described.

That the proposed improvement is hereby referred to the City Engineer of said City, and said City Engineer is hereby directed to make and file, with the Clerk of said Council, a report, in writing, presenting the following:

1. Plans and specifications for the work required in order to make said improvements;

2. An estimate of the cost of said improvement and of the incidental expenses in

connection therewith; 3. A diagram showing the district referred to, and also the boundaries and dimen-

sions of the respective subdivisions of the land within said district, each of which subdi-

visions shall be given a separate number in red ink upon said diagram.

4. A proposed assessment of the total amount of the costs and expenses of the proposed improvement upon the several subdivisions of land in said district in proportion to the estimated benefits to be received by such subdivisions, respectively, from said improvement. Said assessment shall refer to such subdivisions upon said diagram by the respective red ink numbers thereof, and shall show the names of the owners, if known, otherwise designating them as unknown. No mistake in the name of the owner of any parcel of land shall affect the validity of the assessment thereon.

5. BE IT FURTHER RESOLVED, that this Council by virtue of authority vested in it by provisions of "Lighting District Ordinance of 1938" does hereby determine to exercise the right, to the exclusion of all other bidders, to acquire in the name of the City of San Diego, California, at the sale for any delinquency arising from the non-payment of any assessment which shall be made and levied in these proceedings, any lien which shall accrue, or any property which is required to be sold, under the provisions of said ordinance appertaining to said proceedings, for the non-payment of any such assessment or any delinquency incurred

by the non-payment thereof.

6. That the Auditor and Comptroller of the City of San Diego, California, be, and he is hereby designated for the purpose and is hereby directed to attend at any sale of property to be made for any delinquency of any assessment to be made and levied in this proceeding and at such sale he is hereby empowered to bid in and acquire, in the name of the City of San Diego, California, to the exclusion of other bidders, all liens and delinquent property at such delinquent sales.

This proceeding shall be designated as Five Points Lighting District Number One. Passed and adopted by the said Council of the said City of San Diego, California,

this 14th day of May, 1940, by the following vote, to-wit:

YEAS-Councilmen: Simpson, Weggenman, Housh, Fish, Knox, Flowers and Mayor Benbough NAYS-Councilmen: None

ABSENT-Councilmen: None

ATTEST: P.J.BENBOUGH Mayor of the City of San Diego, California FRED W. SICK City Clerk of the City of San Diego, California By AUGUST M. WADSTROM

(SEAL)

Deputy. I HEREBY CERTIFY that the above and foregoing resolution was passed by the Council of the said City of San Diego, at the time and by the vote, above stated.

(SEAL)

FRED W. SICK City Clerk of the City of San Diego, California By AUGUST M. WADSTROM

Deputy.

RESOLUTION OF INTENTION NO. 71388

UNIVERSITY AVENUE LIGHTING DISTRICT NUMBER ONE. RESOLVED, that it is the intention of the Council of the City of San Diego, California, pursuant to the provisions of the "Lighting District Ordinance of 1938" to order the

following work to be done and improvement to be made in said City, to wit: The furnishing of electric current for the lighting of the ornamental street lights located on the following streets, in the City of San Diego, California, to-wit:

UNIVERSITY AVENUE between the northerly prolongation of the east line of Texas Street and the southerly prolongation of the east line of the alley in Block 209, University Heights; and

30TH STREET between Lincoln Avenue and Wightman Street. Such furnishing of electric current shall be for a period of one year from and including August 7, 1940, to-wit, to and including August 6, 1941.

Said work of improvement shall be done in all respects according to, at the places shown by, and of the materials provided for, in the plans and specifications therefor, to be hereafter prepared by the City Engineer of said City, and furnished to this Council, as hereinafter set forth.

That the exterior boundaries of the district in said City of San Diego to be benefited by said improvement, and to be assessed to pay the costs and expenses thereof, and to

be known as the assessment district, are hereby specified as follows, to-wit:

Beginning at the point of intersection of the south line of University Avenue with the east line of Texas Street; thence northeasterly in a direct line to a point on the east line of Texas Street distant 25 feet north of the north line of University Avenue; thence east along a line parallel to and distant 25 feet north of the north line of University Ave nue to a point distant 140 feet west of the west line of 30th Street; thence north along a line parallel to and distant 140 feet west of the west line of 30th Street to the south line of Lincoln Avenue; thence east along the south line of Lincoln Avenue to a point distant 140 feet east of the east line of 30th Street; thence south along a line parallel to and distant 140 feet east of the east line of 30th Street to a point distant 25 feet north of the north line of University Avenue; thence east along a line parallel to and distant 25 feet north of the north line of University Avenue to the northeast corner of Lot 24, Block 209, University Heights; thence southeasterly in a direct line to the northeast corner of Lot 9, Block 3, Hartley's North Park; thence south along the east line of said Lot 9, to the southeast corner thereof; thence westerly along the southerly line of Lots 9 and 10, Block 3, Hartley's North Park to the southwest corner of said Lot 10; thence westerly in a direct line to a point on the west line of 31st Street distant 100 feet south of the south line of University Avenue; thence west along a line parallel to and distant 100 feet south of the south line of University Avenue to the east line of Ray Street; thence northwesterly in a direct line to the southeast corner of Lot 1, Block 1, West End; thence west along the south line of said Lot 1, to the southwest corner thereof; thence south along a line parallel to and distant 100 feet east of the east line of 30th Street to the north line of Wightman Street; thence west along the north line of Wightman Street to a point distant 100 feet west of the west line of 30th Street; thence north along a line parallel to and distant 100 feet west of the west line of 30th Street to a point distant 50 feet south of the south line of University Avenue; thence west along a line parallel to and distant 50 feet south of the south line of University Avenue to the east line of 28th Street; thence northwesterly in a direct line to a point on the west line of 28th Street distant 25 feet south of the south line of University Avenue; thence west along a line parallel to and distant 25 feet south of the south line of University Avenue to the east line of Texas Street; thence north along the east line of Texas Street to the point or place of beginning; excepting therefrom all public streets, roads, alleys, avenues and highways.

Said Council does hereby order that the entire amount of the costs and expenses of

said improvement shall be assessed upon the district above described.

That the proposed improvement is hereby referred to the City Engineer of said City, and said City Engineer is hereby directed to make and file, with the Clerk of said Council, a report, in writing, presenting the following:

1. Plans and specifications for the work required in order to make said improve-

ments;

2. An estimate of the cost of said improvement and of the incidental expenses in connection therewith;

3. A diagram showing the district referred to, and also the boundaries and dimensions of the respective subdivisions of the land within said district, each of which subdi-

visions shall be given a separate number in red ink upon said diagram.

4. A proposed assessment of the total amount of the costs and expenses of the proposed improvement upon the several subdivisions of land in said district in proportion to the estimated benefits to be received by such subdivisions, respectively, from said improvement. Said assessment shall refer to such subdivisions upon said diagram by the respective red ink numbers thereof, and shall show the names of the owners, if known, otherwise designating them as unknown. No mistake in the name of the owner of any parcel of land shall affect the validity of the assessment thereon.

5. BE IT FURTHER RESOLVED, that this Council by virtue of authority vested in it by provisions of "Lighting District Ordinance of 1938" does hereby determine to exercise the right, to the exclusion of all other bidders, to acquire in the name of the City of San Diego, California, at the sale for any delinquency arising from the non-payment of any assessment which shall be made and levied in these proceedings, any lien which shall accrue, or any property which is required to be sold, under the provisions of said ordinance appertaining to said proceedings, for the non-payment of any such assessment or any delinquency incurred by

6. That the Auditor and Comptroller of the City of San Diego, California, be, and he is hereby designated for the purpose and is hereby directed to attend at any sale of property to be made for any delinquency of any assessment to be made and levied in this proceeding and at such sale he is hereby empowered to bid in and acquire, in the name of the City of San Diego, California, to the exclusion of other bidders, all liens and delinquent pro-

perty at such delinquent sales.

This proceeding shall be designated as University Avenue Lighting District Number

One.

Passed and adopted by the said Council of the said City of San Diego, California, this 14th day of May, 1940, by the following vote, to-wit: YEAS-Councilmen: Simpson, Weggenman, Housh, Fish, Knox, Flowers and Mayor Benbough NAYS-Councilmen: None ABSENT-Councilmen: None

ATTEST: P.J.BENBOUGH

Mayor of the City of San Diego, California

FRED W. SICK

City Clerk of the City of San Diego, California

By AUGUST M. WADSTROM

(SEAL)

I HEREBY CERTIFY that the above and foregoing resolution was passed by the Council of the said City of San Diego, at the time and by the vote, above stated.

FRED W. SICK

(SEAL)

City Clerk of the City of San Diego, California.

By AUGUST M. WADSTROM

Deputy.

RESOLUTION OF INTENTION NO. 71389 OCEAN BEACH LIGHTING DISTRICT NUMBER ONE.

RESOLVED that it is the intention of the Council of the City of San Diego, California, pursuant to the provisions of the "Lighting District Ordinance of 1938" to order the following work to be done and improvement to be made in said City, to-wit:

The furnishing of electric current for the lighting of the ornamental street street lights located on the following streets, in the City of San Diego, California, to-wit:

ABBOTT STREET between Newport Avenue and West Point Loma Boulevard;
NEWPORT AVENUE between Abbott Street and Sunset Cliffs Boulevard;
SANTA MONICA AVENUE between Abbott Street and Bacon Street;
BACON STREET between Newport Avenue and Santa Monica Avenue; and
VOLTAIRE STREET between Abbott Street and Froude Street.
Such furnishing of electric current shall be for the period of one year, from and

including August 14, 1940, to wit, to and including August 13, 1941.

Said work of improvement shall be done in all respects according to, at the places shown by and of the materials provided for, in the plans and specifications therefor to be hereafter prepared by the City Engineer and furnished to this Council, as hereinafter set

forth. That the exterior boundaries of the district in said City of San Diego to be benefited by said improvement, and to be assessed to pay the costs and expenses thereof, and to be known as the assessment district, are hereby specified as follows, to-wit:

Beginning at the intersection of the northeasterly line of Santa Monica Avenue with the northwesterly line of Bacon Street; thence southeasterly in a direct line to a point on the southwesterly line of Santa Monica Avenue distant 25 feet southeasterly from the southeasterly line of Bacon Street Street; thence southwesterly along a line parallel to and distant 25 feet southeasterly from the southeasterly line of Bacon Street to a point dis tant 140 feet northeasterly from the northeasterly line of Newport Avenue; thence southeast erly along a line parallel to and distant 140 feet northeasterly from the northeasterly line of Newport Avenue to the northwesterly line of Sunset Cliffs Boulevard; thence southwesterly along the northwesterly line of Sunset Cliffs Boulevard to a point distant 140 feet southwesterly from the southwesterly line of Newport Avenue; thence northwesterly along a line parallel to and distant 140 feet southwesterly from the southwesterly line of Newport Avenue to the most westerly corner of Lot 46, Block 72, Ocean Beach; thence northeasterly in a direct line to the most southerly corner of Lot 1, Block 72, Ocean Beach; thence northwesterly along the southwesterly line of said Lot 1, and its northwesterly prolongation, to an intersection with the southwesterly prolongation of the northwesterly line of Abbott Street; thence northeasterly in a direct line to the most southerly corner of Block 80, Ocean Beach; thence northeasterly along the southwesterly line of said Block 80 to the northwesterly corner thereof; thence easterly in a direct line to the most westerly corner of Lot 14, Block 79, Ocean Beach; thence northeasterly along a line parallel to and distant 25 feet northwesterly from the northwesterly line of Abbott Street to the southwesterly line of Brighton Avenue; thence northeasterly in a direct line to the most westerly corner of Lot 17, Block,85, Ocean Beach Extension; thence northeasterly along a line parallel to and distant 40 feet northwesterly from the northwesterly line of Abbott Street to the southwesterly line of Ocean Bay Beach; thence northwesterly along the southwesterly line of Ocean Bay Beach to the most westerly corner of Lot 19, Block 91, Ocean Bay Beach; thence northeasterly along a line parallel to and distant 100 feet northwesterly from the northwesterly line of Abbott Street to the southwesterly line of the alley in Block 96, Ocean Bay Beach; thence southeasterly in a direct line to the most westerly corner of Lot 18, Block 96, Ocean Bay Beach; thence northeasterly along a line parallel to and distant 25 feet northwesterly from the northwesterly line of Abbott Street to the southwesterly line of Lot 14, Block 105, Wonderland Beach; thence northwesterly along the southwesterly line of said Lot 14, to the most westerly corner thereof; thence northeasterly along a line parallel to and distant 75 feet northwesterly from the northwesterly line of Abbott Street to the southerly line of West Point Loma Boulevard; thence easterly along the southerly line of West Point Loma Boulevard to an intersection with the northwesterly prolongation of the northeasterly line of Lot 5, Block 102, Ocean Bay Beach; thence southeasterly in a direct line to the northeasterly corner of said Lot 5; thence southerly along the easterly line of said Lot 5 to the most southerly corner thereof thence southwesterly along a line parallel to and distant 100 feet southeasterly from the southeasterly line of Abbott Street to the most easterly corner of Lot 4, Block 98, Ocean Bay Beach; thence southeasterly along a line parallel to and distant 100 feet northeasterly from the northeasterly line of Voltaire Street to the northwesterly line of Froude Street; thence southwesterly along the northwesterly line of Froude Street to the northeasterly line of the Alley in Block 14, Ocean Beach Park; thence northwesterly along the northeasterly line of said alley and its northwesterly prolongation to the northwesterly line of Ocean Beach Park; thence northeasterly along the northwesterly line of Ocean Beach Park to the most southerly corner of Lot 8, Block, 94, Ocean Bay Beach; thence northwesterly along the southwesterly line of said Lot 8, to the most westerly corner thereof; thence southwesterly in a direct line to the most southerly corner of Lot 25, Block 95, Ocean Bay Beach; thence northwesterly along a line parallel to and distant 100 feet southwesterly from the southwesterly line of Voltaire Street to a point distant 100 feet southeasterly from the south easterly line of Abbott Street; thence southwesterly along a line parallel to and distant 100 feet southeasterly from the southeasterly line of Abbott Street to the southwesterly line of Ocean Bay Beach; thence northwesterly along the southwesterly line of Ocean Bay Beach to the most easterly corner of Lot 1, Block 87, Ocean Beach Extension No. 2; thence southwesterly along a line parallel to and distant 40 feet southeasterly from the southeasterly line of Abbott Street to the northeasterly line of Brighton Avenue; thence southwesterly in a direct line to the most easterly corner of Lot 48, Block 76, Ocean Beach; thence southwesterly along a line parallel to and distant 25 feet southeasterly from the southeasterly line of Abbott Street to the most easterly corner of Lot 1, Block 74, Ocean Beach; thence southeasterly along a line parallel to and distant 140 feet northeasterly from the northeasterly line of Santa Monica Avenue to the northwesterly line of Bacon Street; thence southwesterly along the northwesterly line of Bacon Street to the northeasterly line of Santa Monica Avenue, which is the place of beginning; excepting therefrom all public streets, roads, alleys, avenues and highways.

Said Council does hereby order that the entire amount of the costs and expenses

of said improvement shall be assessed upon the district above described.

That the proposed improvement is hereby referred to the City Engineer of said City, and said City Engineer is hereby directed to make and file, with the Clerk of said Council, a report, in writing, presenting the following:

l. Plans and specifications for the work required in order to make said improvements:

2. An estimate of the cost of said improvement and of the incidental expenses in connection therewith;

3. A diagram showing the district referred to, and also the boundaries and dimensions of the respective subdivisions of the land within said district, each of which subdivisions shall be given a separate number in red ink upon said diagram.

4. A proposed assessment of the total amount of the costs and expenses of the proposed improvement upon the several subdivisions of land in said district in proportion to the estimated benefits to be received by such subdivisions, respectively, from said improvement. Said assessment shall refer to such subdivisions upon said diagram by the respective red ink numbers thereof, and shall show the names of the owners, if known, otherwise designating them as unknown. No mistake in the name of the owner of any parcel of land shall affect the validity of the assessment thereon.

shall affect the validity of the assessment thereon.

5. BE IT FURTHER RESOLVED, that this Council by virtue of authority vested in it by provisions of "Lighting District Ordinance of 1938" does hereby determine to exercise the right, to the exclusion of all other bidders, to acquire in the name of the City of San Diego,

California, at the sale for any delinquency arising from the non-payment of any assessment which shall be made and levied in these proceedings, any lien which shall accrue, or any property which is required to be sold, under the provisions of said Ordinance appertaining to said proceedings, for the non-payment of any such assessment or any delinquency incurred

by the non-payment thereof.

6. That the Auditor and Comptroller of the City of San Diego, California, be, and he is hereby designated for the purpose and is hereby directed to attend at any sale of property to be made for any delinquency of any assessment to be made and levied in this proceeding and at such sale he is hereby empowered to bid in and acquire, in the name of the City of San Diego, California, to the exclusion of other bidders, all liens and delinquent property at such delinquent sales.

This proceeding shall be designated as Ocean Beach Lighting District Number One. Passed and adopted by the said Council of the said City of San Diego, California,

this 14th day of May, 1940, by the following vote, to-wit:

YEAS-Councilmen: Simpson, Weggenman, Housh, Fish, Knox, Flowers and Mayor Benbough

NAYS-Councilmen: None ABSENT-Councilmen: None

ATTEST: P.J.BENBOUGH
Mayor of the City of San Diego, California
FRED W. SICK
City Clerk of the City of San Diego, California

(SEAL)

By AUGUST M. WADSTROM

Deputy.

I HEREBY CERTIFY that the above and foregoing resolution was passed by the Council of the said City of San Diego, at the time and by the vote, above stated.

(SEAL)

FRED W. SICK
City Clerk of the City of San Diego, California
By AUGUST M. WADSTROM

Deputy.

RESOLUTION OF INTENTION NO. 71390
MISSION BEACH LIGHTING DISTRICT NUMBER TWO

RESOLVED, that it is the intention of the Council of the City of San Diego, California, pursuant to the provisions of the "Lighting District Ordinance of 1938" to order the

following work to be done and improvement to be made, in said City, to-wit:

The furnishing of electric current for the lighting of the street lamps on mast arms attached to the poles located in MISSION BOULEVARD between the southerly extremity of said Mission Boulevard and the southerly line of San Fernando Place, in Mission Beach, in the City of San Diego, California, together with the maintenance of said mast arms, wires and lamps on said Mission Boulevard, between the limits above mentioned. Such furnishing of electric current and such maintenance of appliances shall be for a period of one year from and including August 17, 1940, to-wit, to and including August 16, 1941.

Said work of improvement shall be done in all respects according to, at the places shown by, and of the materials provided for, in the plans and specifications therefor to be hereafter prepared by the City Engineer of said City, and furnished to this Council, as here

inafter set forth.

That the exterior boundaries of the district in said City of San Diego to be benefited by said improvement, and to be assessed to pay the costs and expenses thereof, and to be known as the assessment district, are hereby specified as follows, to-wit:

Beginning at the most southerly corner of Lot D, Block 7, Mission Beach; thence northwesterly and northerly along the northeasterly and easterly lines of Ocean Front Walk and its northerly prolongation to the northerly line of San Fernando Place; thence easterly along the northerly line of San Fernando Place and its easterly prolongation to the westerly line of Bayside Walk; thence in a general southerly direction along the westerly line of Bay side Walk to a point distant 14.51 feet northeasterly from the most southerly corner of Lot D, Block 1, Mission Beach; thence southwesterly in a direct line to the intersection of the southeasterly line of San Diego Place with the northeasterly line of Mission Boulevard; thence southeasterly along the northeasterly line of Mission Boulevard to the southerly extremity of said Mission Boulevard; thence south 78 degrees 59 minutes and 41 seconds west to a point distant 10 feet southwesterly from the southwesterly line of Mission Boulevard; thence northwesterly on a line parallel to and distant 10 feet southwesterly from the southwesterly line of Mission Boulevard to an intersection with a line parallel to and distant 10 feet southwesterly from the southwesterly line of Ocean Front Walk; thence northwesterly along a line parallel to and distant 10 feet southwesterly from the southwesterly line of Ocean Front Walk to an intersection with the southwesterly prolongation of the southeasterly line of Lot D, Block 7, Mission Beach; thence northeasterly in a direct line to the point or place of

beginning; excepting therefrom all public streets, avenues, alleys, highways or roads.

Said Council does hereby order that four-fifths of the costs and expenses of said improvement shall be assessed upon the district above described, and one fifth of the costs and expenses of said improvement shall be paid out of the Treasury of said City, from the

Street Light Fund of said City.

That the proposed improvement is hereby referred to the City Engineer of said City and said City Engineer is hereby directed to make and file, with the Clerk of said Council, a report, in writing, presenting the following:

l. Plans and specifications for the work required in order to make said improvements;

2. An estimate of the cost of said improvement and of the incidental expenses in

connection therewith;
3. A diagram showing the district referred to, and also the boundaries and dimen-

sions of the respective subdivisions of the land within said district, each of which subdivisions shall be given a separate number in red ink upon said diagram.

4. A proposed assessment of the total amount of the costs and expenses of the proposed improvement upon the several subdivisions of land in said district in proportion to the estimated benefits to be received by such subdivisions, respectively, from said improvement. Said assessment shall refer to such subdivisions upon said diagram by the respective red ink numbers thereof, and shall show the names of the owners, if known, otherwise designating them as unknown. No mistake in the name of the owner of any parcel of land shall affect the validity of the assessment thereon.

5. BE IT FURTHER RESOLVED, that this Council by virtue of authority vested in it by provisions of "Lighting District Ordinance of 1938" does hereby determine to exercise the right, to the exclusion of all other bidders, to acquire in the name of the City of San Diego, California, at the sale for any delinquency arising from the non-payment of any assessment which shall be made and levied in these proceedings, any lien which shall accrue, or any property which is required to be sold, under the provisions of said ordinance appertaining to said proceedings, for the non-payment of any such assessment or any delinquency incurred by the non-payment thereof.

6. That the Auditor and Comptroller of the City of San Diego, California, be, and he is hereby designated for the purpose and is hereby directed to attend at any sale of property to be made for any delinquency of any assessment to be made and levied in this proceed

ing and at such sale he is hereby empowered to bid in and acquire, in the name of the City of San Diego, California, to the exclusion of other bidders, all liens and delinquent property at such delinquent sales.

This proceeding shall be designated as Mission Beach Lighting District Number Two. Passed and adopted by the said Council of the said City of San Diego, California,

this 14th day of May, 1940, by the following vote, to-wit:

YEAS-Councilmen: Simpson, Weggenman, Housh, Fish, Knox, Flowers and Mayor Benbough

NAYS-Councilmen: None

ABSENT-Councilmen: None

ATTEST: P.J.BENBOUGH

Mayor of the City of San Diego, California FRED W. SICK

City Clerk of the City of San Diego, California

(SEAL)

By AUGUST M. WADSTROM Deputy.

I HEREBY CERTIFY that the above and foregoing resolution was passed by the Council of the said City of San Diego, at the time and by the vote, above stated.

(SEAL)

FRED W. SICK City Clerk of the City of San Diego, California By AUGUST M. WADSTROM

Deputy.

RESOLUTION NO. 71391 APPROVING ENGINEER'S REPORT AND FIXING TIME AND PLACE FOR HEARING THEREON - PORTION OF DATE STREET.

WHEREAS, the City Engineer of the City of San Diego, California, having made and filed on the 8th day of May, 1940, with the Clerk of the Council of said City of San Diego, a report in writing, on the proposed improvement of DATE STREET, between the southerly prohongation of the east line of Granada Avenue and the west line of Dale Street, in the City of San Diego, California, in conformity with the provisions of the Special Assessment. Inves tigation, Limitation and Majority Protest Act of 1931; and

> WHEREAS, this Council has duly considered said report; NOW, THEREFORE BE IT RESOLVED, by the Council of the City of San Diego, as follows:

That said report of the City Engineer be, and the same is hereby approved by this

Council.

BE IT FURTHER RESOLVED, that Tuesday, the 18th day of June, 1940, at 10:00 o'clock in the fore noon of said day and the Council Chamber on the second floor of the City Hall, in said City of San Diego, be, and the same hereby are appointed as the time and place for hearing on said report; that it be, and it is hereby ordered that such hearing shall be held before the Council of said City; and that the City Clerk of said City be, and he is hereby authorized and directed to mail notice, with postage thereon prepaid, to each person to whom land in the proposed assessment district is assessed on the last equalized assessment County assessment roll, at his address as shown on said roll, and to any person, whether owner in fee or having a lien upon or legal or equitable interest in any land within the proposed district, who has filed his name and address and a designation of the lands in which he is interested with said Clerk; said notice to be mailed at least thirty (30) days prior to the date of said hearing.

Passed and adopted by the said Council of the said City of San Diego, California,

this 14th day of May, 1940, by the following vote, to-wit:

YEAS-Councilmen: Simpson, Weggenman, Housh, Fish, Knox, Flowers and Mayor Benbough

NAYS-Councilmen: None ABSENT-Councilmen: None

ATTEST: P.J.BENBOUGH

Mayor of the City of San Diego, California FRED W. SICK

City Clerk of the City of San Diego, California By AUGUST M. WADSTROM Deputy.

I HEREBY CERTIFY that the above and foregoing resolution was passed by the Council of the said City of San Diego, at the time and by the vote, above stated. FRED W. SICK

(SEAL)

(SEAL)

City Clerk of the City of San Diego, California By AUGUST M. WADSTROM

Deputy.

RESOLUTION NO. 71392 APPROVING ENGINEER'S REPORT AND FIXING TIME AND PLACE FOR HEARING THEREON - PORTIONS OF SIESTA DRIVE, MADIE SON AVENUE AND CAJON WAY.

WHEREAS. the City Engineer of the City of San Diego, California, having made and filed on the 8th day of May, 1940, with the Clerk of the Council of said City of San Diego. a report in writing, on the proposed improvement of SIESTA DRIVE, between the west line of 55th Street and its westerly termination in Cajon Terrace; MADISÓN AVENUE, between the west line of 55th Street and its westerly termination in Cajon Terrace; and CAJON WAY, between the northerly line of Madison Avenue and the southerly line of Siesta Drive, in the City of San Diego, California, in conformity with the provisions of the Special Assessment, Investigation, Limitation and Majority Protest Act of 1931; and

WHEREAS, this Council has duly considered said report; NOW, THEREFORE, BE IT RESOLVED by the Council of the City of San Diego, as follows:

That said report of the City Engineer be, and the same is hereby approved by this Council.

BE IT FURTHER RESOLVED that Tuesday, the 18th day of June, 1940, at 10:00 o'clock in the fore noon of said day and the Council Chamber on the third floor of the City Hall, in said City of San Diego, be, and the same hereby are appointed as the time and place for hearing on said report; that it be, and it is hereby ordered that such hearing shall be held before the Council of said City; and that the City Clerk of said City be, and he is hereby authorized and directed to mail notice, with postage thereon prepaid, to each person to whom land in the proposed assessment district is assessed on the last equalized assessment County assessment roll, at his address as shown on said roll, and to any person, whether owner in fee or having a lien upon or legal or equitable interest in any land within the proposed district, who has filed his name and address and a designation of the lands in which he is interested with said Clerk; said notice to be mailed at least thirty (30) days prior to the date of said hearing.

Passed and adopted by the said Council of the said City of San Diego, California, this 14th day of May, 1940, by the following vote, to-wit: YEAS-Councilmen: Simpson, Weggenman, Housh, Fish, Knox, Flowers and Mayor Benbough

NAYS-Councilmen: None ABSENT-Councilmen: None

P.J.BENBOUGH

(SEAL)

FRED W. SICK

City Clerk of the City of San Diego, California By AUGUST M. WADSTROM

Deputy. I HEREBY CERTIFY that the above and foregoing resolution was passed by the Council of the said City of San Diego, at the time and by the vote, above stated.

(SEAL)

FRED W. SICK City Clerk of the City of San Diego, California By AUGUST M. WADSTROM

Deputy.

RESOLUTION NO. 71393 APPROVING ENGINEER'S REPORT AND FIXING TIME AND PLACE FOR HEARING THEREON - ALLEY IN BLOCK 27, RESUBDIVISION OF BLOCKS K AND L, TERALTA.

WHEREAS, the City Engineer of the City of San Diego, California, having made and filed on the 4th day of May, 1940, with the Clerk of the Council of said City of San Diego, a report in writing, on the proposed improvement of the ALLEY IN BLOCK 27, RESUBDIVISION OF BLOCKS"K AND L, TERALTA, between the north line of Orange Avenue and the south line of El Cajon Boulevard, in the City of San Diego, California, in conformity with the provisions of the Special Assessment, Investigation, Limitation and Majority Protest Act of 1931; and

WHEREAS, this Council has duly considered said report; NOW, THEREFORE, BE IT RESOLVED by the Council of the City of San Diego, as follows:

That said report of the City Engineer be, and the same is hereby approved by this

Council.

BE IT FURTHER RESOLVED, that Tuesday, the 18th day of June, 1940, at 10:00 o'clock in the fore noon of said day and the Council Chamber on the third floor of the City Hall, in said City of San Diego, be, and the same hereby are appointed as the time and place for hearing on said report; that it be, and it is hereby ordered that such hearing shall be held before the Council of said City; and that the City Clerk of said City be, and he is hereby authorized and directed to mail notice, with postage thereon prepaid, to each person to whom land in the proposed assessment district is assessed on the last equalized assessment County assessment roll, at his address as shown on said roll, and to any person, whether owner in fee or having a lien upon or legal or equitable interest in any land within the proposed district, who has filed his name and address and a designation of the lands in which he is interested with said Clerk; said notice to be mailed at least thirty (30) days prior to the date of said hearing.

Passed and adopted by the said Council of the said City of San Diego, California,

this 14th day of May, 1940, by the following vote, to-wit:

YEAS-Councilmen: Simpson, Weggenman, Housh, Fish, Knox, Flowers and Mayor Benbough

NAYS-Councilmen: None ABSENT-Councilmen: None

> ATTEST: P.J.BENBOUGH Mayor of the City of San Diego, California FRED W. SICK City Clerk of the City of San Diego, California By AUGUST M. WADSTROM

(SEAL)

Deputy. I HEREBY CERTIFY that the above and foregoing resolution was passed by the Council of the said City of San Diego, at the time and by the vote, above stated.

(SEAL) 🎋

FRED W. SICK City Clerk of the City of San Diego, California. By AUGUST M. WADSTROM

Deputy.

RESOLUTION NO. 71394 SPECIAL ASSESSMENT PROCEEDINGS FOR THE IMPROVEMENT OF THE ALLEY IN BLOCK 35, CITY HEIGHTS.

WHEREAS, this Council did by its Resolution No. 71077, do and determine all the things required by Sections 2 and 13 of the "Special Assessment Investigation, Limitation and Majority Protest Act of 1931"; and

WHEREAS, the owners of more than fifteen per cent of the area of the proposed assessment district, as described in said Resolution No. 71077, did by their return post cards demand the investigation provided for by said Act; NOW, THEREFORE,

BE IT RESOLVED by this Council that it be, and it is hereby determined that the owners of more than fifteen per cent of the area of said assessment district by their return post cards did demand the making of the investigation as provided by said Act.

BE IT FURTHER RESOLVED, that the City Engineer of said City be, and he is hereby

authorized and directed to prepare a written report upon the proposed improvement of the ALLEY IN BLOCK 35, CITY HEIGHTS, between the north line of University Avenue and the south line of Polk Avenue, in the City of San Diego, California, which report shall contain, in addition to the matters mentioned in Section 2 of said Act, the following information, to-wit:

A. Map, plat or diagram showing:

1. The nature, location and extent of the improvement. 2. Each separate lot or parcel of land to be assessed.

B. The total estimated improvement cost:

1. Incidental expenses to be separately shown.

- 2. Cost of each class of construction must be separately shown.
- C. Assessed value as per latest equalized County Assessment Roll.

1. Of each parcel to be assessed.

- 2. The total assessed value of lands to be assessed.
- D. The total assessed value of improvements within the district. E. Total true value of all lands to be assessed, determined as per Section 2 of

said Act.

- F. The true value of each parcel of the lands to be assessed.
- G. The per parcel, and the total outstanding special assessments (exclusive of interest and penalties); showing:
 - 1. Direct special assessments (as under 1911 Street Act).
- 2. Unpaid, levied advalorem special assessments. H. Unlevied advalorem special assessments which will be levied upon each parcel of land to be assessed to pay principal of bonds theretofore issued.
- 1. Estimated on each parcel of land to be assessed. 2. Total estimated amount of such special assessments upon all the lands to be assessed. Said estimates to be proportioned according to the assessed value on said last equalized assessment roll, and also proportioned according to zones (if any), and the percentages of such zones.
- I. Estimated direct and advalorem special assessments in all proceedings in which a resolution ordering work has been adopted, but assessment unlevied, showing:

1. Such estimates against each parcel of land to be assessed.

2. Total upon all the parcels of land to be assessed. The advalorem assessments to be computed in the manner provided in paragraph (i) of Section 3 of said Limitation Act. J. Estimated assessments to be levied in this proceeding as follows:

1. Estimated assessments upon each parcel of land to be assessed. 2. Total assessment to be levied upon all the lands to be assessed. K. Serial bonds to be issued to represent assessments of \$25.00 or over.

1. Number of years to run. 2. Actual rate of interest.

The full report to be made in conformity with the provisions of the "Special Assessment Investigation, Limitation and Majority Protest Act of 1931," and particularly with Section 3 thereof, and delivered to the Council.

Passed and adopted by the said Council of the said City of San Diego, California, this 14th day of May, 1940, by the following vote, to-wit:

YEAS-Councilmen: Simpson, Weggenman, Housh, Fish, Knox, Flowers and Mayor Benbough NAYS-Councilmen: None

ABSENT-Councilmen: None

ATTEST: P.J.BENBOUGH Mayor of the City of San Diego, California

FRED W. SICK City Clerk of the City of San Diego, California . By AUGUST M. WADSTROM

Deputy. I HEREBY CERTIFY that the above and foregoing resolution was passed by the Council of the said City of San Diego, at the time and by the vote, above stated.

FRED W. SICK

(SEAL)

(SEAL)

City Clerk of the City of San Diego, California By AUGUST M. WADSTROM

Deputy.

RESOLUTION NO. 71395 SPECIAL ASSESSMENT PROCEEDINGS FOR THE IMPROVEMENT OF THE ALLEY IN BLOCK K, ALTADENA.

WHEREAS, this Council did by its Resolution No. 71080, do and determine all the things required by Sections 2 and 13 of the "Special Assessment Investigation, Limitation and Majority Protest Act of 1931"; and

WHEREAS, the owners of more than fifteen per cent of the area of the proposed assessment district, as described in said Resolution No. 71080, did by their return post cards demand the investigation provided for by said Act; NOW, THEREFORE,

BE IT RESOLVED by this Council that it be, and it is hereby determined that the owners of more than fifteen per cent of the area of said assessment district by their re-

turn post cards did demand the making of the investigation as provided by said Act.

BE IT FURTHER RESOLVED, that the City Engineer of said City be, and he is hereby authorized and directed to prepare a written report upon the proposed improvement of the ALLEY IN BLOCK K, ALTADENA, between the north line of Redwood Street and the south line of Thorn Street, in the City of San Diego, California, which report shall contain, in addition to the matters mentioned in Section 2 of said Act, the following information, to-wit:

A. Map, plat or diagram showing:

1. The nature, location and extent of the improvement. - 2. Each separate lot or parcel of land to be assessed.

B. The total estimated improvement cost:

1. Incidental expenses to be separately shown.

2. Cost of each class of construction must be separately shown.

C. Assessed value as per latest equalized County Assessment Roll.

1. Of each parcel to be assessed.

2. The total assessed value of lands to be assessed.

D. The total assessed value of improvements within the district.

E. Total true value of all lands to be assessed, determined as per Section 2 of said Act.

F. The true value of each parcel of the lands to be assessed.

G. The per parcel, and the total outstanding special assessments (exclusive of interest and penalties); showing:

1. Direct special assessments (as under 1911 Street Act). 2. Unpaid, levied advalorem special assessments.

H. Unlevied advalorem special assessments which will be levied upon each parcel of land to be assessed to pay principal of bonds theretofore issued. 1. Estimated on each parcel of land to be assessed.

2. Total estimated amount of such special assessments upon all the lands to be assessed. Said estimates to be proportioned according to the assessed value on said last equalized assessment roll, and also proportioned according to zones (if any), and the percentages of such zones.

I. Estimated direct and advalorem special assessments in all proceedings in which a resolution ordering work has been adopted, but assessment unlevied, showing:

1. Such estimates against each parcel of land to be assessed.

2. Total upon all the parcels of land to be assessed. The advalorem assessments to be computed in the manner provided in paragraph (i) of Section 3 of said Limitation Act.

J. Estimated assessments to be levied in this proceeding as follows:

1. Estimated assessments upon each parcel of land to be assessed. 2. Total assessment to be levied upon all the lands to be assessed. K. Serial bonds to be issued to represent assessments of \$25.00 or over.

1. Number of years to run. 2. Actual rate of interest.

The full report to be made in conformity with the provisions of the "Special Assessment Investigation, Limitation and Majority Protest Act of 1931," and particularly with Section 3 thereof, and delivered to the Council.

Passed and adopted by the said Council of the said City of San Diego, California, this 14th day of May, 1940, by the following vote, to-wit:
YEAS-Councilmen: Simpson, Weggenman, Housh, Fish, Knox, Flowers and Mayor Benbough NAYS-Councilmen: None

ABSENT-Councilmen: None

ATTEST: P.J.BENBOUGH Mayor of the City of San Diego, California FRED W. SICK City Clerk of the City of San Diego, California By AUGUST M. WADSTROM

(SEAL)

Deputy.

I HEREBY CERTIFY that the above and foregoing resolution was passed by the Council of the said City of San Diego, at the time and by the vote, above stated.

(SEAL)

FRED W. SICK City Clerk of the City of San Diego, California By AUGUST M. WADSTROM

Deputy.

R E S O L U T I O N NO. 71396 SPECIAL ASSESSMENT PROCEEDINGS FOR THE IMPROVEMENT OF THE ALLEY IN BLOCK 1, CARMEL HEIGHTS.

WHEREAS, this Council did by its Resolution No. 71078, do and determine all the things required by Sections 2 and 13 of the "Special Assessment Investigation, Limitation and Majority Protest Act of 1931"; and

WHEREAS, the owners of more than fifteen per cent of the area of the proposed assessment district, as described in said Resolution No. 71078, did by their return post cards demand the investigation provided for by said Act; NOW, THEREFORE,

BE IT RESOLVED by this Council that it be, and it is hereby determined that the owners of more than fifteen per cent of the area of said assessment district by their return post cards did demand the making of the investigation as provided by said Act. BE IT FURTHER RESOLVED that the City Engineer of said City be, and he is hereby

authorized and directed to prepare a written report upon the proposed improvement of the ALLEY IN BLOCK 1, CARMEL HEIGHTS, between the north line of Palm Street and the south line of Redwood Street, in the City of San Diego, California, which report shall contain, in addition to the matters mentioned in Section 2 of said Act, the following information, to-wit:

A. Map, plat or diagram showing:

1. The nature, location and extent of the improvement. 2. Each separate lot or parcel of land to be assessed.

B. The total estimated improvement cost:

1. Incidental expenses to be separately shown.

- Cost of each class of construction must be separately shown.
- C. Assessed value as per latest equalized County Assessment Roll.

1. Of each parcel to be assessed.

The total assessed value of lands to be assessed.

D. The total assessed value of improvements within the district.

E. Total true value of all lands to be assessed, determined as per Section 2 of said Act. F. The true value of each parcel of the lands to be assessed.

G. The per parcel, and the total outstanding special assessments (exclusive of interest and penalties); showing:

1. Direct special assessments (as under 1911 Street Act).

Unpaid, levied advalorem special assessments.

H. Unlevied advalorem special assessments which will be levied upon each parcel of land to be assessed to pay principal of bonds theretofore issued.

1. Estimated on each parcel of land to be assessed.

2. Total estimated amount of such special assessments upon all the lands to be assessed. Said estimates to be proportioned according to the assessed value on said last equalized assessment roll, and also proportioned according to zones (if any), and the percentages of such zones.

I. Estimated direct and advalorem special assessments in all proceedings in which

a resolution ordering work has been adopted, but assessment unlevied, showing:

1. Such estimates against each parcel of land to be assessed. 2. Total upon all the parcels of land to be assessed. The advalorem assessments to be computed in the manner provided in paragraph (i) of Section 3 of said Limitation Act.

J. Estimated assessments to be levied in this proceeding as follows:

1. Estimated assessments upon each parcel of land to be assessed. 2. Total assessment to be levied upon all the lands to be assessed.

K. Serial bonds to be issued to represent assessments of \$25.00 or over.

1. Number of years to run.

2. Actual rate of interest. The full report to be made in conformity with the provisions of the "Special Assessment Investigation, Limitation and Majority Protest Act of 1931", and particularly

with Section 3 thereof, and delivered to the Council. Passed and adopted by the said Council of the said City of San Diego, California, this 14th day of May, 1940, by the following vote, to-wit:

YEAS-Councilmen: Simpson, Weggenman, Housh, Fish, Knox, Flowers and Mayor Benbough

NAYS-Councilmen: None ABSENT-Councilmen: None

> ATTEST: P.J.BENBOUGH Mayor of the City of San Diego, California FRED W. SICK City Clerk of the City of San Diego, California By AUGUST M. WADSTROM

(SEAL)

Deputy. I HEREBY CERTIFY that the above and foregoing resolution was passed by the Council of the said City of San Diego, at the time and by the vote, above stated. FRED W. SICK

(SEAL)

City Clerk of the City of San Diego, California By AUGUST M. WADSTROM

Deputy.

RESOLUTION NO. 71397 SPECIAL ASSESSMENT PROCEEDINGS FOR THE IMPROVEMENT OF THE ALLEY IN BLOCK A, ALTADENA.

WHEREAS, this Council did by its Resolution No. 71079, do and determine all the things required by Sections 2 and 13 of the "Special Assessment Investigation, Limitation and Majority Protest Act of 1931"; and

WHEREAS, the owners of more than fifteen per cent of the area of the proposed assessment district, as described in said Resolution No. 71079, did by their return post cards demand the investigation provided for by said Act; NOW, THEREFORE,

BE IT RESOLVED by this Council that it be, and it is hereby determined that the owners of more than fifteen per cent of the area of said assessment district by their return post cards did demand the making of the investigation as provided by said Act.

BE IT FURTHER RESOLVED, that the City Engineer of said City be, and he is hereby authorized and directed to prepare a written report upon the proposed improvement of the ALLEY IN BLOCK A, ALTADENA, between the north line of Thorn Street and the south line of Upas Street, in the City of San Diego, California, which report shall contain, in addition to the matters mentioned in Section 2 of said Act, the following information, to-wit:

A. Map, plat or diagram showing:

1. The nature, location and extent of the improvement. 2. Each separate lot or parcel of land to be assessed.

B. The total estimated improvement cost:

1. Incidental expenses to be separately shown.

Cost of each class of construction must be separately shown. C. Assessed falue as per latest equalized County Assessment Roll.

1. Of each parcel to be assessed.

The total assessed value of lands to be assessed. D. The total assessed value of improvements within the district.

E. Total true value of all lands to be assessed, determined as per Section 2 of said Act.

F. The true value of each parcel of the lands to be assessed.

G. The per parcel, and the total outstanding special assessments (exclusive of interest and penalties); showing:

1. Direct special assessments (as under 1911 Street Act).

2. Unpaid, levied advalorem special assessments.

H. Unlevied advalorem special assessments which will be levied upon each parcel of land to be assessed to pay principal of bonds theretofore issued.

1. Estimated on each parcel of land to be assessed. 2. Total estimated amount of such special assessments upon all the lands to be assessed. Said estimates to be proportioned according to the assessed value on said last equalized assessment roll, and also proportioned according to zones (if any), and the percentages of such zones.

I. Estimated direct and advalorem special assessments in all proceedings in which

a resolution ordering work has been adopted, but assessment unlevied, showing: 1. Such estimates against each parcel of land to be assessed.

2. Total upon all the parcels of land to be assessed. The advalorem assess ments to be computed in the manner provided in paragraph (i) of Section 3 of said Limitation Act.

J. Estimated assessments to be levied in this proceeding as follows:

 Estimated assessments upon each parcel of land to be assessed. 2. Total assessment to be levied upon all the lands to be assessed. K. Serial bonds to be issued to represent assessments of \$25.00 or over.

1. Number of years to run. 2. Actual rate of interest.

The full report to be made in conformity with the provisions of the "Special Assessment Investigation, Limitation and Majority Protest Act of 1931," and particularly with Section 3 thereof, and delivered to the Council.

Passed and adopted by the said Council of the said City of San Diego, California this 14th day of May, 1940, by the following vote, to-wit: YEAS-Councilmen: Simpson, Weggenman, Housh, Fish, Knox, Flowers and Mayor Benbough

NAYS-Councilmen: None ABSENT-Councilmen: None

> ATTEST: P.J.BENBOUGH Mayor of the City of San Diego, California FRED W. SICK City Clerk of the City of San Diego, California By AUGUST M. WADSTROM

(SEAL)

Deputy. I HEREBY CERTIFY that the above and foregoing resolution was passed by the Council of the said City of San Diego, at the time and by the vote, above stated. FRED W. SICK

(SEAL)

City Clerk of the City of San Diego, California By AUGUST M. WADSTROM

Deputy.

RESOLUTION NO. 71398 RESOLUTION DETERMINING THAT THE PROPOSED ASSESSMENT FOR THE IMPROVEMENT OF THE ALLEY IN BLOCK "B", ALTADENA, AND A PORTION OF THORN STREET, IN THE CITY OF SAN DIEGO, WILL NOT EXCEED THE LIMITATIONS OF THE SPECIAL ASSESSMENT IN-VESTIGATION, LIMITATION AND MAJORITY PROTEST ACT OF 1931 AND AMENDMENTS THERETO.

WHEREAS, the City Engineer of the City of San Diego, California, did on the 26th day of March, 1940, file with the Clerk of the Council of said City a written report on the proposed improvement of the ALLEY IN BLOCK "B", ALTADENA, and THORN STREET, within the limits and as particularly described in Resolution No. 70528, adopted by the Council of said City December 26, 1939, in conformity with the provisions of the Special Assessment Investigation, Limitation and Majority Protest Act of 1931 and amendments thereto; and

WHEREAS, all investigations and reports provided for by said Act in connection

with the said proposed improvement have been completed; NOW, THEREFORE,

BE IT RESOLVED, by the Council of the City of San Diego, as follows: That the proposed assessment for the improvement of the ALLEY IN BLOCK "B", ALTA-DENA, and THORN STREET, within the limits and as particularly described in said Resolution No. 70528, will not exceed the limitations of the Special Assessment Investigation, Limitation and Majority Protest Act of 1931 and amendments thereto.

BE IT FURTHER RESOLVED, that the City Engineer is hereby authorized and directed to prepare the necessary plans and specifications for the grading, paving and construction of curb on the ALLEY IN BLOCK "B", ALTADENA and THORN STREET, within the limits and as par-

ticularly described in said Resolution No. 70528. Passed and adopted by the said Council of the said City of San Diego, California, this 14th day of May, 1940, by the following vote, to-wit:

YEAS-Councilmen: Simpson, Weggenman, Housh, Fish, Knox, Flowers and Mayor Benbough NAYS-Councilmen: None

ABSENT-Councilmen: None

ATTEST: P.J.BENBOUGH Mayor of the City of San Diego, California FRED W. SICK City Clerk of the City of San Diego, California By AUGUST M. WADSTROM

(SEAL)

Deputy. I HEREBY CERTIFY that the above and foregoing resolution was passed by the Coun-

cil of the said City of San Diego, at the time and by the vote, above stated. FRED W. SICK (SEAL) City Clerk of the City of San Diego, California

By AUGUST M. WADSTROM Deputy.

R E S O L U T I O N. NO.71399 RESOLUTION DETERMINING THAT THE PROPOSED ASSESSMENT FOR THE IMPROVEMENT OF A PORTION OF STRANDWAY, IN THE CITY OF SAN DIEGO, WILL NOT EXCEED THE LIMITATIONS OF THE SPECIAL ASSESSMENT INVESTIGATION, LIMI-TATION AND MAJORITY PROTEST ACT OF 1931 AND AMEND-MENTS THERETO.

WHEREAS, the City Engineer of the City of San Diego, California, did on the 11th day of March, 1940, file with the Clerk of the Council of said City a written report on the proposed improvement of STRANDWAY, within the limits and as particularly described in Resolution No. 70103, adopted by the Council of said City October 10, 1939, in conformity with the provisions of the Special Assessment Investigation, Limitation and Majority Protest Act of 1931 and amendments thereto; and

WHEREAS, all investigations and reports provided for by said Act in connection

with the said proposed improvement have been completed; NOW, THEREFORE,

BE IT RESOLVED by the Council of the City of San Diego, as follows: That the proposed assessment for the improvement of STRANDWAY, within the limits and as particularly described in said Resolution No. 70103, will not exceed the limitations of the Special Assessment Investigation, Limitation and Majority Protest Act of 1931 and am amendments thereto.

BE IT FURTHER RESOLVED, that the City Engineer is hereby authorized and directed to prepare the necessary plans and specifications for the grading and paving of STRANDWAY, in said City, within the limits and as particularly described in said Resolution No. 70103.

Passed and adopted by the said Council of the said City of San Diego, California,

this 14th day of May, 1940, by the following vote, to-wit:

YEAS-Councilmen: Simpson, Weggenman, Housh, Fish, Knox, Flowers and Mayor Benbough

NAYS-Councilmen: None ABSENT-Councilmen: None

ATTEST: P.J.BENBOUGH Mayor of the City of San Diego, California FRED W. SICK (SEAL) City Clerk of the City of San Diego, California By AUGUST M. WADSTROM

I HEREBY CERTIFY that the above and foregoing resolution was passed by the Council of the said City of San Diego, at the time and by the vote, above stated.

(SEAL)

FRED W. SICK City Clerk of the City of San Diego, California By AUGUST M. WADSTROM

Deputy.

RESOLUTION NO. 71400 PORTIONS OF GARRISON STREET AND EVERGREEN STREET.

WHEREAS, the Council of the City of San Diego proposes to adopt a resolution of intention under the Improvement Act of 1911, Stat. 1911, p. 730, and amendments thereto, for the grading, paving and otherwise improving of GARRISON STREET, between the northwesterly line of Rosecrans Street and the southeasterly line of Willow Street; and EVERGREEN STREET, between the northeasterly line of Garrison Street and the southwesterly line of Hugo Street, in said City; and

WHEREAS, the Council of the City of San Diego, pursuant to the authority vested in them by the provisions of the Improvement Act of 1911, and amendments thereto, will invite sealed proposals or bids for doing all of the work hereinbefore described, within said above

described limits; NOW, THEREFORE, BE IT RESOLVED by the Council of the City of San Diego, as follows: That in connection with said work and in accordance with the provisions of Art. XII of the Charter of the City of San Diego, this Council does hereby ascertain and declare that the prevailing rate of per diem wages paid by private employers in the City of San Diego for the same quality of service for a day of eight (8) hours for each craft, laborer, type of workman or mechanic needed to execute said work is as follows:

	Per 8 hour day	Per hour
Asphalt raker	\$ 5.00	\$ 0.625
Asphalt spreader	5.00	0.625
Auto mechanic	6.00	0.75
Backfill machine operator	6.00	0.75
Blacksmith	6.00	0.75 0.75
Blademan	6.00	0.75
Bricklayer	12.00	1.50
Bricklayer tender	7.00	0.875
Bulldozer operator	6.00	0.75
Bulldozer operator over 50 HP	10.00	1.25
Carpenter	8.00	1.00
Caulker	6.00	0.75
Cement finisher	10.00	i.25
Clerk	6.00	0.75
Compressor operator	10.00	1.25
Concrete mixerman	7.00	0.875
Concrete spreader	5₊00	0.625
Concrete tamper	5.00 5.00	0.625
Crane operator	. 9 . 00	1.125
Driller	7.00	0.875
Drill sharpener	6.00	0.75
Electrician	10.00	1.25
Engineer, hoisting	10.00	1.25
Engineer, asphalt plant	10.00	1.25
Finish machine operator	6.00	0.75
Form setter	6.00	0.75
ackhammer man	7.00	0.875
Kettleman, asphalt or lead	6.00	0.75
Laborer, common	5.00	0.625
Materialman	6.00	0.75
Pipelayer	6.00	0.75
Plumber	10.00	1.25
Powderman	6.00	0.75
Pumpman Pointonaina ataal wankan	6.00	0.75
Reinforcing steel worker	10.00	1.25
Road grader operator	6.00	0.7 5
Roller operator	10.00	1.25
Shovel operator, 1 yard and over	10.00	1.25
Shovel operator, less than 1 yard	8.00	1.00

```
0.875
                                               7.00
Shovel fireman and watchman
                                                          0.75
Shovel oiler
                                               6.00
                                                          0.625
Teamster
                                               5.00
Tractor operator, over 50 HP
                                              10.00
                                                          1.25
Tractor operator, 50 HP and under
                                               6.00
                                                         0.75
Time keeper
                                               6.00
                                              10.00
Trenching machine operator
                                               5.44
Truck driver, 15,500 lbs and under
                                               6.00
Truck driver, over 15,500 lbs
Watchman
                                               5.00
Welder
                                              11.00
                                                         1.00
Skilled labor not above listed
                                               8.00
```

Legal holidays, including Sundays and Saturdays where crafts work a five day week, and other overtime when permitted by law, to be paid for at the rate of time and one half. The foregoing schedule of prevailing rates of per diem wages and rates for overtime and legal holidays, is based, unless otherwise specified, upon a working day of eight hours. In the event that laborers, workmen and mechanics are employed less than eight hours per day, or other basis specified, the per diem wages shall be deemed to be that fraction of the foregoing rates that the number of hours of employment bears to eight hours, or other basis specified.

Passed and adopted by the said Council of the said City of San Diego, California,

this 14th day of May, 1940, by the following vote, to-wit:

YEAS-Councilmen: Simpson, Weggenman, Housh, Fish, Knox, Flowers mand Mayor Benbough

NAYS-Councilmen: None ABSENT-Councilmen: None

(SEAL)

ATTEST: P.J.BENBOUGH

Mayor of the City of San Diego, California

FRED W. SICK

City Clerk of the City of San Diego, California

By AUGUST M. WADSTROM

Deputy

I HEREBY CERTIFY that the above and foregoing resolution was passed by the Coun-

cil of the said City of San Diego, at the time and by the vote, above stated. FRED W. SICK

(SEAL) City Clerk of the City of San Diego, California By AUGUST M. WADSTROM

Deputy.

RESOLUTION NO. 71401 RESOLUTION DIRECTING THE ASSESSMENT TO BE MADE AND SIGNED BY THE CITY ENGINEER - ALLEY IN BLOCK 152, UNIVERSITY HEIGHTS, AND A PORTION OF POLK AVENUE.

WHEREAS, the Council of the City of San Diego, did on the 2nd day of April, 1940, pass Resolution of Intention No. 71109, ordering certain work and improvements to be made in pursuance of proceedings taken under the "Improvement Act of 1911" and which are described in said Resolution of Intention, reference to said Resolution being hereby expressly made for further particulars; and

WHEREAS, said Council desires that the assessment hereafter to be made in the pro-

ceeding shall be made and signed by the City Engineer; NOW, THEREFORE, BE IT RESOLVED by the Council of the City of San Diego, as follows:

That the assessment hereafter to be made, covering cost and expenses of the work to be done and improvement to be made, as described in said Resolution of Intention No.71109 shall be made and signed by the City Engineer instead of by the Superintendent of Streets of said City.

Passed and adopted by the said Council of the said City of San Diego, California,

this 14th day of May, 1940, by the following vote, to-wit: YEAS-Councilmen: Simpson, Weggenman, Housh, Fish, Knox, Flowers and Mayor Benbough

NAYS-Councilmen: None ABSENT-Councilmen: None

(SEAL)

ATTEST: P.J.BENBOUGH

Mayor of the City of San Diego, California

FRED W. SICK

City Clerk of the City of San Diego, California

By AUGUST M. WADSTROM

I HEREBY CERTIFY that the above and foregoing resolution was passed by the Council of the said City of San Diego, at the time and by the vote, above stated.

FRED W. SICK

City Clerk of the City of San Diego, California (SEAL) By AUGUST M. WADSTROM

Deputy.

RESOLUTION NO. 71402 RESOLUTION DIRECTING THE WORK TO BE DONE UNDER THE DIRECTION OF THE CITY ENGINEER - ALLEY IN BLOCK 152, UNIVERSITY HEIGHTS, AND A PORTION OF POLK AVENUE.

WHEREAS, the Council of the City of San Diego did, on the 2nd day of April, 1940, pass its Resolution of Intention No. 71109, to order certain work to be done and improvement to be made in the ALLEY IN BLOCK 152, UNIVERSITY HEIGHTS, between the north line of Polk Ave nue and the south line of Howard Avenue; and POLK AVENUE, between the southerly prolongation of the west line of the Alley in Block 152, University Heights, which Resolution of Intention is hereby expressly referred to for further particulars, and said Council did thereafter on the 14th day of May, 1940, duly pass its Resolution Ordering Work No. 71384, ordering said work to be done and said improvement to be made in said Alley in Block 152, University Heights, and a portion of Polk Avenue, which said Resolution Ordering Work is also hereby referred to for further particulars; and .

WHEREAS, said Council desires that said work be done under the direction of the

City Engineer of said City; NOW, THEREFORE,

BE IT RESOLVED, by the Council of the City of San Diego, as follows: That said Council does hereby direct that the aforesaid work shall be done under the direction of the City Engineer of said City, and the materials used shall comply with said specifications and be to the satisfaction of said City Engineer, instead of the Superintendent of Streets of said City.

Passed and adopted by the said Council of the said City of San Diego, California,

this 14th day of May, 1940, by the following vote, to-wit:

YEAS-Councilmen: Simpson, Weggenman, Housh, Fish, Knox, Flowers and Mayor Benbough NAYS-Councilmen: None

ABSENT-Councilmen: None

ATTEST: P.J.BENBOUGH Mayor of the City of San Diego, California. (SEAL)

FRED W. SICK

City Clerk of the City of San Diego, California
By AUGUST M. WADSTROM

Deputy.

I HEREBY CERTIFY that the above and foregoing resolution was passed by the Council of the said City of San Diego, at the time and by the vote, above stated.

(SEAL)

FRED W. SICK
City Clerk of the City of San Diego, California
By AUGUST M. WADSTROM

Deputy.

RESOLUTION NO: 71403

BE IT RESOLVED by the Council of the City of San Diego, as follows:

That the Diagram of the property affected or benefited by the work of improvement to be done on The Alleys in Blocks 3 and 4, Hartley's North Park, in said City of San Diego, as described in Resolution of Intention No. 70673, and to be assessed to pay the expenses thereof, which said diagram has been made by the City Engineer of the City of San Diego, California, pursuant to directions from this Council, and which said diagram is dated May 11th, 1940, be, and the same is hereby approved.

And the Clerk of said City is directed at the same time of this approval, to certify the fact and date thereof, and to immediately deliver said diagram so certified to the

City Engineer of said City.

RESOLUTION NO. 71404

BE IT RESOLVED by the Council of the City of San Diego, as follows:
That the City Engineer is hereby directed to furnish the Council with a diagram of the property affected and benefited by the work and improvement on NILE STREET, as particularly described in Resolution of Intention No. 70748 and to be assessed to pay the expenses thereof.

RESOLUTION NO. 71405 ADOPTING MAP OF JUAN STREET ADDITION, AND ACCEPTING THE EASEMENTS THEREIN.

BE IT RESOLVED by the Council of the City of San Diego, as follows: Said Council hereby finds that that certain map, entitled: "JUAN STREET ADDITION, a resubdivision of all of Lot 3 and those portions of Lots 1,2 and 4 of Block 378, of Old San Diego, in the City of San Diego, County of San Diego, State of California, according to map thereof made by James Pascoe in 1870 and filed as Miscellaneous Map No. 40 in the office of the County Recorder of San Diego County, and of the southeasterly half of Gaines Street and of the northeasterly half of Calhoun Street, vacated and closed to public use December 20, 1926 by Resolution No. 40016 of the Common Council of said City, lying easterly of the easterly line of the Atchison, Topeka and Santa FerRailway Company's right-of-way, and described as a whole as follows: Beginning at the most easterly corner of said Block 378 of Old San Diego, said corner being at the point of intersection of the northwesterly line of Rosecrans Street with the southwesterly line of Juan Street; thence north 53° 52' 25" West along said southwesterly line of Juan Street, 325.05 feet to the original center line of Gaines Street now closed to public use; thence South 36° 53' 38" west along said original center line of Gaines Street 10.83 feet to the easterly line of the right-of-way of the Atchison, Topeka and Santa Fe Railway Company; thence South 17° 30' 25" East along said easterly line of said right-of-way 404.01 feet to the northwesterly line of Rosecrans Street; thence North 36° 06' 05" East along said northwesterly line of Rosecrans Street 250.39 feet to the point of beginning," is made in the manner and form prescribed by law, and conforms to the surrounding surveys; and that said map and the subdivision of land shown thereon is hereby allowed; and said Council hereby accepts on behalf of the public the easements shown thereon for public purposes; and said easements are hereby declared to be public easements, and dedicated to the public use.

The Clerk of said City is hereby authorized and directed to endorse upon said map, as and for the act of this Council, that said easements are accepted on behalf of the public as hereinbefore stated; and said City Clerk is hereby directed to transmit said map to the Clerk of the Board of Supervisors of the County of San Diego, California.

Approved as to form by: H.B.DANIEL

Passed and adopted by the said Council of the said City of San Diego, California, this 14th day of May, 1940, by the following vote, to-wit:

YEAS-Councilmen: Simpson, Weggenman, Housh, Fish, Knox, Flowers and Mayor Benbough

NAYS-Councilmen: None ABSENT-Councilmen: None

ATTEST: P.J.BENBOUGH
Mayor of the City of San Diego, California
FRED W. SICK
City Clerk of the City of San Diego, California

(SEAL)

(SEAL)

By AUGUST M. WADSTROM
Deputy.

I HEREBY CERTIFY that the above and foregoing resolution was passed by the Coun-

cil of the said City of San Diego, at the time and by the vote, above stated. FRED W. SICK

City Clerk of the City of San Diego, California
By AUGUST M. WADSTROM

Deputy.

RESOLUTION NO. 71406

BE IT RESOLVED by the Council of the City of San Diego, as follows:

That any liability under the bond of Louis F. Weggenman executed by the said Louis
F. Weggenman and the Pacific Indemnity Company to the City of San Diego, dated April 28, 1939,
for any acts of said Louis F. Weggenman in the performance of his duty as Councilman, on and
after May 8, 1940, be considered as not covered by the terms of said bond; and that from and
after said date of May 8, 1940, said Pacific Indemnity Company as surety, be released from
future liability for any act committed by the said Louis F. Weggenman subsequent to said date.
Approved as to form: 5-10-40
J.H.McKINNEY. Deputy City Atty.

RESOLUTION NO. 71407

BE IT RESOLVED by the Council of the City of San Diego, as follows:
That any liability under the bond of Percy J. Benbough executed by the said Percy
J. Benbough and the Pacific Indemnity Company to the City of San Diego, dated April 28, 1939
for any acts of said Percy J. Benbough in the performance of his duty as Mayor the City of

San Diego, on and after May 8, 1940, be considered as not covered by the terms of said bond; and that from and after said date of May 8, 1940, said Pacific Indemnity Company as surety, be released from future liability for any act committed by the said Percy J. Benbough subsequent to said date.

Approved as to form: 5-10-40
J.H.McKINNEY, Deputy City Atty.

RESOLUTION NO. 71408

BE IT RESOLVED by the Council of the City of San Diego, as follows:

That any liability under the bond of J.T.Peterson, executed by the said J.T.

Peterson and the Great American Indemnity Company, to the City of San Diego, dated July 18, 1939, for any acts of said J.T.Peterson on and after March 21, 1940, be considered as not covered by the terms of said bond; and that from and after said date of March 21, 1940, said Great American Indemnity Company, as surety, be released from future liability for any acts committed by the said J.T.Peterson subsequent to said date.

Approved as to form: HARRY S. CLARK, Deputy City Atty.

RESOLUTION NO. 71409

BE IT RESOLVED by the Council of the City of San Diego, as follows:

That the City Manager be, and he is hereby authorized and empowered to prepare and sign a letter directed to the Director of the U.S.Geological Survey, for the continuance of the work of maintaining and repairing certain gauging stations for the year ending June 30, 1941, in accordance with paragraph 3(c) of the agreement between the United States Geological Survey and the City of San Diego, dated July 1, 1938, and as recommended by the Hydraulic Engineer of said City under Document No. 320308, on file in the office of the City Clerk of said City.

Approved as to form by: D.L.AULT

RESOLUTION NO. 71410
BE IT RESOLVED by the Council of the City of San Diego, as follows:
That the agreement signed by Miriam Lindberg Lykins, Phebe Ann Lindberg, Rhoda
Lindberg, Rachel Lindberg Miller, bearing date May 4, 1940, wherein said parties agree to
remove structures and improvements from those portions of Lots 16 and 17, Block 9, Estudillo
and Capron's Addition, according to Map thereof No. 650 filed in the office of the County
Recorder of San Diego County, California, purchased from said parties by The City of San
Diego for street purposes and that said purchase price includes certain interests, damages,
etc., therein set forth, be, and the said agreement is hereby accepted on the conditions
therein expressed;

And the City Clerk of said City is hereby authorized and directed to file the said agreement of record in the office of the County Recorder of San Diego County, California, together with a certified copy of this resolution.

RESOLVED by the Council of the City of San Diego, as follows:

That the deed of Byrdina R. Clay, Marcia E. Clay and Harry O. Sweiven, executed in favor of the City of San Diego, bearing date December 6, 1939, conveying to said City an easement and right of way for street purposes through, along and across a portion of Pueblo Lot 1120 of the Pueblo Lands of San Diego, according to the map thereof made by James Pascoe in the year 1870, a copy of which map is filed as Miscellaneous Map No. 36; in the office of the County Recorder of San Diego County, California, be, and the same is hereby accepted on the conditions therein expressed; and the land therein conveyed is hereby set aside and dedicated to the public use as and for a public street, and the same is hereby named CAMINO DEL RIO;

And the City Clerk of said City is hereby authorized and directed to file the said deed of record in the office of the County Recorder of San Diego County, California, together with a certified copy of this resolution.

RESOLVED by the Council of the City of San Diego, as follows:
That the deed of Fred Vallejo, executed in favor of the City of San Diego, bearing date May 2, 1940, conveying to said City an easement and right of way for sewer purposes through, along and across the southerly 4 feet of Lot 47, Block 223, San Diego Land and Town Addition, according to Map No. 379, filed in the office of the County Recorder of San Diego County, California, be, and the same is hereby accepted on the conditions therein expressed;
And the City Clerk of said City is hereby authorized and directed to file the said deed of record in the office of the County Recorder of San Diego County, California, together with a certified copy of this resolution.

RESOLUTION NO. 71413
BE IT RESOLVED by the Council of the City of San Diego, as follows:
That the deed of F.L.McMechen and C. Bell McMechen, executed in favor of the City of San Diego, bearing date May 4, 1940, conveying to said City an easement and right of way for sewer purposes through, along and across the north 5 feet of the east 52 feet of Lot 28, in Block 188 of City Heights, according to Map No. 1007 filed in the office of the County Recorder of San Diego County, California, be, and the same is hereby accepted on the conditions therein expressed;

And the City Clerk of said City is hereby authorized and directed to file the said deed of record in the office of the County Recorder of San Diego County, California, together with a certified copy of this resolution.

RESOLVED by the Council of the City of San Diego, as follows:

That Resolution No. 70303 entitled, "Relating to Proposed Assessment for Improvements in Alley in Block 72, Ocean Beach; and Newport Avenue", adopted November 14, 1939, be, and the said resolution is hereby repealed and all proceedings subsequently had thereunder are hereby abandoned.

BE IT FURTHER RESOLVED, that the City Engineer is hereby directed to furnish this Council with a description of the assessment district, and a plat showing the exterior boundaries of the district or lands in said City to be affected and benefited by and to be assessed to pay the costs, damages and expenses of the proposed improvement petitioned for under Document No. 316324, on file in the office of the City Clerk of said City.

 $\tt R$ E S O L U T I O N NO. 71415 BE IT RESOLVED by the Council of the City of San Diego, as follows: Permission is hereby granted to the American Legion and to the Veterans of Foreign Wars to sell poppies on the streets of San Diego on Friday, May 24 and Saturday, May 25,1940 in connection with their annual poppy sale. It is hereby provided that this permit is issued on the understanding that the organizations mentioned will comply with the provisions of Ordinance No. 111 New Series.

RESOLUTION NO. 71416 BE IT RESOLVED by the Council of the City of San Diego, as follows: B.D. Phelps, assistant City Engineer, be and he is hereby authorized to represent the City of San Diego at the California Sewer Association conference at Catalina, May 19, 20,21, and to incur the necessary expense therefor.

RESOLUTION NO. 71417

THAT WHEREAS, the Council of the City of San Diego finds it to be to the best interests of the City to lease and let to Wayne W. Dailard, Warren Worcester and Curtis Coleman, as lessees, portions of Mission Beach Amusement Center for the period of one (1) year, with an option for an additional year, upon terms and conditions heretofore tentatively agreed upon between the City Manager and Mr. Dailard, and more particularly set forth in a form of lease contained in Document No. 320312, on file in the office of the City Clerk of said City, and herein referred to for further particulars; NOW, THEREFORE,

BE IT RESOLVED by the Council of the City of San Diego, as follows: That the City Manager be, and he is hereby authorized and instructed to make and execute, for and on behalf of the City of San Diego, the form of lease above referred to.

Presented by: F.A.RHODES Approved as to form by: D.L.AULT

Passed and adopted by the said Council of the said City of San Diego, California,

this 14th day of May, 1940, by the following vote, to-wit: YEAS-Councilmen: Simpson, Weggenman, Housh, Fish, Knox, Flowers and Mayor Benbough

NAYS-Councilmen: None ABSENT-Councilmen: None

ATTEST: P.J.BENBOUGH Mayor of the City of San Diego, California FRED W. SICK

(SEAL)

City Clerk of the City of San Diego, California 🦠 By AUGUST M. WADSTROM

I HEREBY CERTIFY that the above and foregoing resolution was passed by the Council of the said City of San Diego, at the time and by the vote, above stated.

(SEAL)

FRED W. SICK City Clerk of the City of San Diego, California By AUGUST M. WADSTROM Deputy.

RESOLUTION NO. 71418

BE IT RESOLVED by the Council of the City of San Diego, as follows: The thanks of this Council is hereby expressed to the Women's Democratic Club of San Diego County for the picture of President Franklin Delano Roosevelt, which was presented by that organization to the City of San Diego, and is now hung in the Council Chamber.

> RESOLUTION NO. 71419 DIRECTING NOTICE OF FILING OF ASSESSMENT AND OF THE TIME AND PLACE OF HEARING THEREOF.

RESOLVED, by the Council of the City of San Diego, California: That the City Clerk of said City be, and he is hereby, authorized and directed to give notice of the filing of the City Engineer of said City of his assessment No. 1689 made to cover the costs and expenses of the work done upon The Alley in Block 53, University Heights, in said City, under Resolution of Intention No. 69806, adopted August 15th; 1939, by said Council and also of the time and the place, to be therein fixed by said Clerk, when all persons interested in said work or assessment will be heard by said Council, by posting, mailing and publishing such notice in manner and form required by law, requiring all persons interested therein and feeling aggrieved thereby, to file in writing their appeals therefrom, prior to the day fixed for said hearing. Such notice shall be published twice in the San Diego Union, a newspaper published and circulated daily in said City (except-Sunday) and hereby designated for that purpose. The first publication of such notice shall be not less than fifteen (15) days before the time fixed for such hearing.

> R E S O L U T I O N NO. 71420 DIRECTING NOTICE OF FILING OF ASSESSMENT AND OF THE TIME AND PLACE OF HEARING THEREOF.

RESOLVED, by the Council of the City of San Diego, California:

That the City Clerk of said City be, and he is hereby, authorized and directed to give notice of the filing by the City Engineer of said City of his assessment No. 1690, made to cover the costs and expenses of the work done upon The Alley in Block 174, University Heights, and Lincoln Avenue, in said City, under Resolution of Intention No. 70111, adopted October 10th, 1939, by said Council and also of the time and the place, to be therein fixed by said Clerk, when all persons interested in said work or assessment will be heard by said Council, by posting, mailing and publishing such notice in manner and form required by law, requiring all persons interested therein and feeling aggrieved thereby, to file in writing their appeals therefrom, prior to the day fixed for said hearing. Such notice shall be published twice in the San Diego Union, a newspaper published and circulated daily in said City and hereby designated for that purpose. The first publication of such notice shall be not less than fifteen (15) days before the time fixed for such hearing.

I HEREBY CERTIFY that the above and foregoing is a full, true and correct copy of Resolutions Nos. 71361 to 71420 inclusive of the Resolutions of the City of San Diego, California, as passed and adopted by the Council of said City on the 14th day of May, 1940. FRED W. SICK

City Clerk of the City of San Diego, California.

Ву	Helen	m. Willia	Deputy

RESOLUTION NO. 71421

BE IT RESOLVED by the Council of the City of San Diego, as follows: That the protest of Veterans' Welfare Board, filed in the office of the City Clerk April 3, 1940, under Document No. 319421, the protest of Etta Medigovich, filed in the office of the City Clerk May 6, 1940, under Document No. 320079, and the verbal protest of Marvin J. Hiatt, against the work of improving Orange Avenue, under Resolution of Intention No. 71163, adopted by the Council April 9, 1940, be, and the said protests are hereby overruled and denied, and all other protests are hereby overruled and denied.

R E S O L U T I O N NO. 71422

BE IT RESOLVED by the Council of the City of San Diego, as follows:

Permission is hereby granted to Myrtle B. Bodlovich, 3024 E Street, to operate a convalescent home with ten bed patients on Lots 30, 31 and west half of Lot 32 Block 95, E.

W. Morse's Subdivision for a period of three years, provided there are no bed-ridden patients, no alcoholic, mental or contagious disease cases.

Variance to the restrictions of Ordinance No. 12795 be, and they are hereby granted

on the property mentioned above.

RESOLVED by the Council of the City of San Diego, as follows: The petition of Joseph Rucci, 4911 Orchard Avenue, for variance to the restrictions of Ordinance No. 12793, to permit the operation of a public dining room at the address mentioned, on Lots 1,2,3,4 Block 672 Ocean Beach, be and it is hereby denied.

RESOLUTION NO. 71424

BE IT RESOLVED by the Council of the City of San Diego, as follows: Resolution No. 71281, adopted April 30, 1940, denying the petition of E.E. Nettleton and Harriet M. Nettleton for permission to construct an addition to a garage and the alteration of an existing building on the west 85 feet of the north 35.15 feet of Lot 1 Block 19 Bovyers Subdivision to the front property line of 35th Street, be and it is hereby

The request of said E. E. and Harriet M. Nettleton for re-hearing is hereby referred to the City Phanning Commission.

RESOLVED by the Council of the City of San Diego, as follows:

Permission is hereby granted to First Church of Christ, Scientist, 2442 Second

Avenue, by Neil Nettleship, President, to erect and operate a Sunday School on Lot I Block
278 Horton's Addition, with a lot coverage of 85 per cent. provided that a clear space of 4
feet is maintained on the south side of the lot, and a 5-foot space at the rear.

Variance to the restrictions of Section 8a of Ordinance No. 8924, as amended, is

hereby granted on the property mentioned above.

RESOLUTION NO. 71426

BE IT RESOLVED by the Council of the City of San Diego, as follows: Permission is hereby granted to Norman Urquhart, 1269 - 4th Avenue, to construct a single-family residence on Lot 1 Block 2 Bayside Country Club Estates, with a side yard of 5 feet, a rear yard of $5\frac{1}{2}$ feet and with a lot coverage of 50 per cent.

Variance to the restrictions of Section 8a of Ordinance No. 8924, as amended, be

and it is hereby granted on the property mentioned above.

RESOLUTION NO. 71427

BE IT RESOLVED by the Council of the City of San Diego, as follows: Permission is hereby granted to Ethel R. Gholson, by B.H.Gholson, 4096 - 1st Avenue, to install pump islands and flood lights in a service station on the westerly 90 feet of Lots 15 to 18 Block 5 Crittenden's Addition, to the property lines of University and 6th Avenues. This permit is granted on the understanding that an agreement be signed to remove the appurtenances from the setback areas when the City of San Diego widens said avenues, after five years from the date of this resolution.

The provisions of Setback Ordinances Nos. 12097 and 1212 New Series, be and they

are hereby suspended on the property mentioned above.

RESOLUTION NO. 71428

BE IT RESOLVED by the Council of the City of San Diego, as follows: Permission is hereby granted to Peniel Mission, 720 Fifth Avenue, by Eleanor Benneft, to hold street meetings, Tuesday, Thursday, Friday and Sunday evenings at the southwest corner of 5th Avenue and G Street, on the G Street side, for approximately a half hour.

RESOLUTION NO. 71429

BE IT RESOLVED by the Council of the City of San Diego, as follows: A permit is hereby granted to R. T. Blair, 954 - 3rd Avenue, to operate a taxicab, under the name of Checker Cab Co ; color scheme and rates to be in accordance with application on file in the office of the City Clerk, bearing Document No. 320426.

RESOLVED by the Council of the City of San Diego, as follows: Resolution No. 71370, granting to Gutierrez Show, by N.S.Elkins, a permit to operate a small Spanish vaudeville-puppet show for three days - May 31, June 1, June 2, on Crosby Street be, and it is hereby amended regarding the dates for the show, to read "Two or three days! starting May 22, 1940."

RESOLUTION NO. 71431

BE IT RESOLVED by the Council of the City of San Diego, as follows: Permission is hereby granted to Capt. Melville Thibault, by Chas. A. Cosgrove, Jenkins Construction Co., 3540 El Cajon Blvd. to install and use a 4" cast iron soil line on the north four feet of Lot 40 Block 26 University Heights. Said work to be done by San Diego Plumbing Company.

The City of San Diego shall be relieved from all responsibility for any damages

resulting from this installation.

RESOLUTION NO. 71432

BE IT RESOLVED by the Council of the City of San Diego, as follows: The City Engineer is hereby authorized and directed to present a resolution of intention to create a lighting district on Midway Drive - formerly Ingraham Street - between Rosecrans Street and the northwesterly line of Pueblo Lot 240.

RESOLUTION NO. 71433
BE IT RESOLVED by the Council of the City of San Diego, as follows:
Permission is hereby granted to A.B.Wright, 3840 Fairmount Avenue, to construct a 6-inch sewer line from the east line of 28th Street to the existing 8-inch sewer line located approximately 60 feet west of the east line of 28th Street, to serve Block 21, L.P.Delano Tract, at private contract.

R E S O L U T I O N NO. 71434 BE IT RESOLVED by the Council of the City of San Diego, as follows: Permission is hereby granted to San Diego Lodge No. 168, B.P.O. Elks, by Clifford S. Maher, Exalted Ruler, to light their building at Second Avenue and Broadway, using temporary wiring, on June 6,7 and 8, 1940, during the celebration of the 50th anniversary of said lodge.

The City Manager is hereby authorized to decorate Broadway for the occasion, using City-owned flags, and banners which are to be furnished by the Lodge's decoration

The above permit is granted subject to the checking and approval of the Inspection Department.

RESOLUTION NO. 71435
BE IT RESOLVED by the Council of the City of San Diego, as follows: The petition for paving the Alley in Block 3 Eastgate, contained in Document No. 320128, is hereby granted. The type of pavement to be 4" asphalt concrete.

The City Engineer is hereby authorized and directed to prepare and submit a plat of the district to be assessed for this proposed improvement.

RESOLVED by the Council of the City of San Diego, as follows: That the bid of the United States Pipe & Foundry Company to furnish the City of San Diego with 3600 feet of 6" standard bell and spigot cast iron pipe, for the sum of \$2966.40 be, and the same is hereby accepted; and the contract for furnishing same is hereby awarded to said United States Pipe & Foundry Company.

BE IT FURTHER RESOLVED that the City Manager of the City of San Diego is hereby authorized and instructed to enter into and execute on behalf of the City of San Diego, a contract with said United States Pipe & Foundry Company, for furnishing of said cast iron pipe pursuant to the plans and specifications therefor on file in the office of the City Clerk.

That the City Clerk return all bid checks submitted herewith, with the exception of checks submitted by the low and the second low bidder.

Approved as to form: HARRY S. CLARK

CERTIFICATE OF CITY AUDITOR AND COMPTROLLER. I HEREBY CERTIFY that the indebtedness and obligation to be incurred by the contract or agreement authorized by the hereto attached resolution, can be incurred without the violation of any of the provisions of the Charter of the City of San Diego; and I do hereby further certify, in conformity with the requirements of Section 80 of the Charter of the City of San Diego, that sufficient moneys to meet the obligations of said contract are actually in the Treasury, or are anticipated to come into the Treasury, to the credit of the appropriation from which the same are to be drawn, and that the said moneys now actually in the Treasury, together with the moneys anticipated to come into the Treasury, to the credit of said appropriation, are otherwise unencumbered. Dated May 13, 1940.

G.F.WATERBURY Auditor and Comptroller of the City of San Diego, California By J.S.BARBER, Ch. Deputy.

To be paid out of FAB 1831 - \$2,966.40.

R E S O L U T I O N NO. 71437
BE IT RESOLVED by the Council of the City of San Diego, as follows: City Manager F.A.Rhodes and Councilman A.E.Flowers are hereby authorized to attend the meeting of the California Highway Commission at the Fairmont Hotel, San Francisco, May 24, to urge the construction and re-location of a road leading around the west side of San Vicente Reservoir Basin. They are hereby authorized to incur the necessary expenses in connection with said trip.

RESOLUTION NO. 71438 BE IT RESOLVED by the Council of the City of San Diego, as follows: The City Manager is hereby authorized to execute a sponsor's project for a band under W.P.A.; the City to furnish no cash, but suitable buildings for rehearsals, band stand trucks for transportation, public address system, etc.

RESOLUTION NO. 71439 BE IT RESOLVED by the Council of the City of San Diego, as follows: The City Attorney is hereby authorized and directed to prepare the proper papers for formal application to the State Railroad Commission for permission to install a grade crossing on the branch line of the San Diego, Arizona and Eastern Railroad, at Fifty-fourth

RESOLUTION NO. 71440 WHEREAS, it appearing to the Council of the City of San Diego that there is not at the present time a Board of State Harbor Commissioners for the Bay of San Diego, which board was re-established and created pursuant to the provisions of Section 2610 of the Political Code of the State of California; and,
WHEREAS, it is vitally necessary that a Board of State Harbor Commissioners be appointed in order that leases of State-owned property bordering on San Diego Bay may be

considered and acted upon; NOW, THEREFORE, BE IT RESOLVED by the Council of the City of San Diego, as follows:

That His excellency, Governor Culbert L. Olson, be, and he is hereby urged to appoint the members of the Harbor Commission of the City of San Diego, as members of the Board of State Harbor Commission for the Bay of San Diego, pursuant to the provisions of said section 2610 of the Political Code of the State of California.

BE IT FURTHER RESOLVED, that the City Clerk of said City be, and he is hereby authorized and directed to forward a certified copy of this Resolution to His Excellency,

Governor Culbert L. Olson, Sacramento, California.

Passed and adopted by the said Council of the said City of San Diego, California, this 21st day of May, 1940, by the following vote, to-wit: YEAS-Councilmen; Simpson, Weggenman, Housh, Fish, Knox, Flowers and Mayor Benbough NAYS-Councilmen: None

ABSENT-Councilmen: None

ATTEST: P.J.BENBOUGH Mayor of the City of San Diego, California FRED W. SICK

(SEAL)

City Clerk of the City of San Diego, California By AUGUST M. WADSTROM

Deputy. I HEREBY CERTIFY that the above and foregoing resolution was passed by the Coun-

cil of the said City of San Diego, at the time and by the vote, above stated. FRED W. SICK

(SEAL)

City Clerk of the City of San Diego, California By AUGUST M. WADSTROM

Deputy:

RESOLUTION OF AWARD NO. 71441

ALLEY IN BLOCK 1, CITY HEIGHTS ANNEX NO.1. RESOLVED, that the Council of the City of San Diego, California, having in open session on the 14th day of May, 1940, opened, examined and publicly declared all sealed proposals or bids for the following work to be done and improvement to be made in said City. to-wit:

All the street work and improvement described in Resolution of Intention No.70966 adopted by the Council on March 12, 1940, and on file in the office of the City Clerk of said City for the grading, paving and otherwise improving of the ALLEY IN BLOCK 1, CITY HEIGHTS ANNEX NO. 1, in the City of San Diego, California, within the limits and as particular larly described in said Resolution of Intention.

For a particular description of the work reference is hereby made to said Resolu-

tion of Intention.

The costs and expenses of said work and improvement are to be assessed upon the

district which is more particularly described in said Resolution of Intention.

The said Council determined that serial bonds extending over a period ending nine years from the second day of January next succeeding the fifteenth day of the next October following their date, bearing interest at the rate of six per cent. per annum, shall be issued to represent assessments of twenty-five dollars or more for the expenses of said work and improvement, as provided by the Improvement Act of 1911, and amendments thereto.

For further particulars, reference is hereby made to said Resolution of Intention Said Council hereby rejects all of said proposals or bids, except the next herein mentioned, and hereby awards the contract for said work or improvement to the lowest, regular responsible bidder, to-wit: To GRIFFITH COMPANY at the prices named in its bid, for said work, on file in the office of the Clerk of said City of San Diego. to-wit:

Excavation, per cubic yard, \$ 0.40 Embankment, per cubic yard, / \$ 0.50 Preparation of subgrade, per square foot, . . . \$ 0.01 Pavement, per square foot, 6" cast iron water main, with fittings,

connections and appurtenances, laid,

per lineal foot,

6" cast iron gate valve, with box and cover, as shown on the plans, complete for the

sum of, . . \$35.00 The City Clerk of said City is hereby directed to cause a notice of this award to be published twice in the San Diego Union, a daily newspaper published and circulated in said City, and hereby designated for that purpose by said Council.

Passed and adopted by the said Council of the said City of San Diego, California,

this 21st day of May, 1940, by the following vote, to-wit:

YEAS-Councilmen: Simpson, Weggenman, Housh, Fish, Knox, Flowers and Mayor Benbough

NAYS-Councilmen: None ABSENT-Councilmen: None

ATTEST: P.J.BENBOUGH Mayor of the City of San Diego, California FRED W. SICK City Clerk of the City of San Diego, California By AUGUST M. WADSTROM

(SEAL)

I HEREBY CERTIFY that the above and foregoing resolution was passed by the Council of the said City of San Diego, at the time and by the vote, above stated.

FRED W. SICK (SEAL)

City Clerk of the City of San Diego, California By AUGUST M. WADSTROM

Deputy.

RESOLUTION NO. 71442

BE IT RESOLVED by the Council of the City of San Diego, as follows: The City Manager is hereby requested to bring in an estimate of cost for changing over the present wood poles supporting the HILLCREST sign on University Avenue, between Fourth and Fifth Avenues, to steel poles. The City Manager is requested to contact the sign company which erected the sign, and see of they will be willing to assist in defraying the cost of making the change over to new poles.

RESOLUTION OF AWARD NO. 71443

ALLEY IN BLOCK 25, RESUBDIVISION OF BLOCKS K AND L, TERALTA RESOLVED, that the Council of the City of San Diego, California, having in open session on the 14th day of May, 1940, opened, examined and publicly declared all sealed pro posals or bids for the following work to be done and improvement to be made in said City, to-wit:

All the street work and improvement described in Resolution of Intention No.71007! adopted by the Council March 19, 1940, and on file in the office of the City Clerk of said

```
City for the grading, paving and otherwise improving of the ALLEY IN BLOCK 25, RESUBDIVISION
OF BLOCKS K AND L, TERALTA, in the City of San Diego, California, within the limits and as
particularly described in said Resolution of Intention.
          For a particular description of the work reference is hereby made to said Resolu-
tion of Intention.
          The costs and expenses of said work and improvement are to be assessed upon the
district which is more particularly described in said Resolution of Intention.
          The said Council determined that serial bonds extending over a period ending nine
years from the second day of January next succeeding the fifteenth day of the next October
following their date, bearing interest at the rate of six per cent. per annum, shall be
issued to represent assessments of twenty-five dollars, or more for the expenses of said
work and improvement, as provided by the Improvement Act of 1911, and amendments thereto.
          For further particulars, reference is hereby made to said Resolution of Intention
          Said Council hereby rejects all of said proposals or bids, except the next herein
mentioned, and hereby awards the contract for said work or improvement to the lowest, regu-
lar responsible bidder, to-wit: To GRIFFITH COMPANY at the prices named in its bid, for
said work, on file in the office of the Clerk of said City of San Diego, to-wit:
          Excavation, per cubic yard, . . . . . . . . . . . $ 0.60 Preparation of subgrade, per square foot, . . . $ 0.01
          Pavement, per square foot, . . . . . .
          4" cast iron water main, with fittings,
               connections and appurtenances, laid,
               4" sewer laterals, installed, EACH, . . . . . . $20.00
          The City Clerk of said City is hereby directed to cause a notice of this award to
be published twice in the San Diego Union, a daily newspaper published and circulated in
said City, and hereby designated for that purpose by said Council.
          Passed and adopted by the said Council of the said City of San Diego, California,
this 21st day of May, 1940, by the following vote, to-wit:
YEAS-Councilmen: Simpson, Weggenman, Housh, Fish, Knox, Flowers and Mayor Benbough
NAYS-Councilmen: None
ABSENT-Councilmen: None
                                                         ATTEST: P.J.BENBOUGH
                                            Mayor of the City of San Diego, California
                                                         FRED W. SICK
                                         City Clerk of the City of San Diego, California
(SEAL)
                                                         By AUGUST M. WADSTROM
          I HEREBY CERTIFY that the above and foregoing resolution was passed by the Coun-
cil of the said City of San Diego, at the time and by the vote, above stated.
                                                         FRED W. SICK
(SEAL)
                                         City Clerk of the City of San Diego, California
                                                         By AUGUST M. WADSTROM
                                                                               Deputy.
                               RESOLUTION ORDERING IMPROVEMENT NO. 71444
                                LOMA PORTAL LIGHTING DISTRICT NO. 1.
          RESOLVED, by the Council of the City of San Diego, California, that the public in-
terest and convenience of said City require that the following improvement be made within
said City, and therefore the said Council hereby orders the said following improvement to
          The furnishing of electric current for the lighting of the ornamental street
lights located on the following streets, in the City of San Diego, California, to-wit:

At the intersection of LOCUST STREET with Curtis Street, Dumas Street, Elliott
Street, Freeman Street, Goldsmith Street, Homer Street, Ibsen Street, James Street and
Kingsley Street;
          At the intersection of EVERGREEN STREET with Curtis Street, Dumas Street, Elliott
Street, Freeman Street, Goldsmith Street, Homer Street, Ibsen Stteet, James Street and
Kingsley Street;
          At the intersection of WILLOW STREET with Curtis Street, Dumas Street, Elliott
Street:, and Freeman Street:
          At the intersection of PLUM STREET with Curtis Street;
          At the intersection of CLOVE STREET with Curtis Street, Dumas Street and Elliott
Street;
          On DUMAS STREET, between Clove Street and Willow Street;
          On ELLIOTT STREET, between Willow Street and the northwesterly line of Plumosa
Park:
          On FREEMAN STREET, between Chatsworth Boulevard and Willow Street;
          On GOLDSMITH STREET, between Chatsworth Boulevard and Evergreen Street;
          On CHATSWORTH BOULEVARD, between the southwesterly line of Curtis Street produced
northwesterly and its termination in Lytton Street;
          On LYTTON STREET, between its termination in Chatsworth Boulevard and Rosecrans
Street (excepting the northeasterly side of said Lytton Street between Evergreen Street and
          On the northwesterly side of ROSECRANS STREET, between the northeasterly line of
Curtis Street produced southeasterly and Lytton Street;
          On POINSETTIA DRIVE, between Elliott Street and Amaryllis Drive;
          On JONQUIL DRIVE, between Elliott Street and Lotus Drive;
          On NARCISSUS DRIVE, between Elliott Street and Lotus Drive;
          On HYACINTH DRIVE, between the northerly line of Wing Street produced westerly and
the northeasterly line of Plumosa Park;
          On AZALEA DRIVE, between Hyacinth Drive and the northeasterly line of Plumosa Park
          On WISTERIA DRIVE, between Azalea Drive and the northeasterly line of Plumosa Park
          On LOTUS DRIVE, between Poinsettia Drive and Hyacinth Drive;
          On PLUMOSA DRIVE, between Hyacinth Drive and Chatsworth Boulevard; and
          On AMARYLLIS DRIVE, hetween Poinsettia Drive and Lotus Drive.
Such furnishing of electric current shall be for a period of one year from and in-
cluding June 28, 1940, to-wit, to and including June 27, 1941.

All of said work shall be done strictly in accordance with the plans and specifi-
cations contained in the report of the City Engineer of said City, being document entitled,
"Engineer's Report and Assessment for Loma Portal Lighting District No. 1," filed April 12,
1940, in the office of the City Clerk of said City.
          AND BE IT FURTHER RESOLVED that said Council declares, and said Council does here-
by declare, that on the 14th day of May, 1940, said Council did by Resolution No. 71362, con
firm the proposed assessment of the total amount of the costs and expenses of said proposed
improvement, heretofore made and filed with the Clerk of said Council by the City Engineer of
said City, and which said proposed assessment is contained in document entitled, "Engineer's
Report and Assessment for Loma Portal Lighting District No. 1," on file in the office of sai
City Clerk; and adopted as a whole the report of said City Engineer, as contained in said docu-
```

AND BE IT FURTHER RESOLVED that the said assessment is hereby levied upon the respective subdivisions of land in the assessment district, more particularly described in said assessment and report, and the diagram attached thereto, and made a part thereof. That the Clerk of said City of San Diego is hereby directed to transmit to the

Treasurer of the said City of San Diego, the diagram and assessment contained in said report of said City Engineer.

Passed and adopted by the said Council of the said City of San Diego, California,

this 21st day of May, 1940, by the following vote, to-wit: YEAS-Councilmen: Simpson, Weggenman, Housh, Fish, Flowers and Mayor Benbough

NAYS-Councilmen: None

ABSENT-Councilman: Knox

ATTEST: P.J.BENBOUGH Mayor of the City of San Diego, California FRED W. SICK

(SEAL)

City Clerk of the City of San Diego, California By AUGUST M. WADSTROM

Deputy. I HEREBY CERTIFY that the above and foregoing resolution was passed by the Council of the said City of San Diego, at the time and by the vote above stated.

(SEAL)

FRED W. SICK City Clerk of the City of San Diego, California By AUGUST M. WADSTROM

Deputy.

RESOLUTION NO. 71445 APPROVING ENGINEER'S REPORT AND FIXING TIME AND PLACE FOR HEARING THEREON - PORTION OF E STREET

WHEREAS, the City Engineer of the City of San Diego, California, having made and filed on the 17th day of May, 1940, with the Clerk of the Council of said City of San Diego, a report in writing, on the proposed improvement of E STREET, between the east line of 27th Street and the west line of 28th Street, in the City of San Diego, California, in conformity with the provisions of the Special Assessment, Investigation, Limitation and Majority Protest Act of 1931; and

WHEREAS, this Council has duly considered said report; NOW, THEREFORE, BE IT RÉSOLVED by the Council of the City of San Diego, as follows:

That said report of the City Engineer be, and the same is hereby approved by this

Council.

BE IT FURTHER RESOLVED, that Tuesday, the 25th day of June, 1940, at 10:00 o'clock in the fore noon of said day and the Council Chamber on the "third floor of the City Hall, in said City of San Diego, be, and the same hereby are appointed as the time and place for hearing on said report; that it be, and it is hereby ordered that such hearing shall be held before the Council of said City; and that the City Clerk of said City be, and he is hereby authorized and directed to mail notice, with postage thereon prepaid, to each person to whom land in the proposed assessment district is assessed on the last equalized assessment County assessment roll, at his address as shown on said roll, and to any person, whether owner in fee or having a lien upon or legal or equitable interest in any land within the proposed district, who has filed his name and address and a designation of the lands in which he is interested with said Clerk; said notice to be mailed at least thirty (30) days prior to the date of said hearing.

Passed and adopted by the said Council of the said City of San Diego, California, this 21st day of May, 1940, by the following vote, to-wit:

MEAS-Councilmen: Simpson, Weggenman, Housh, Fish, Flowers and Mayor Benbough

NAYS-Councilmen: None ABSENT-Councilman: Knox

> ATTEST: P.J.BENBOUGH Mayor of the City of San Diego, California FRED WI SICK City Clerk of the City of San Diego, California By AUGUST M. WADSTROM

(SEAL)

Deputy. I HEREBY CERTIFY that the above and foregoing ressolution was passed by the Council of the said City of San Diego, at the time and by the vote, above stated. FRED W. SICK

(SEAL)

City Clerk of the City of San Diego, California By AUGUST M. WADSTROM Deputy.

RESOLUTION NO. 71446 APPROVING ENGINEER'S REPORT AND FIXING TIME AND PLACE FOR HEARING THEREON - ALLEY IN BLOCK 18, SUBDIVISION

OF LOTS 20 to 50, BLOCK N, TERALTA. WHEREAS, the City Engineer of the City of San Diego, California, having made and filed on the 18th day of May, 1940, with the Clerk of the Council of said City of San Diego, a report in writing, on the proposed improvement of the ALLEY IN BLOCK 18, SUBDIVISION OF LOTS 20 TO 50, BLOCK N, TERALTA, between the north line of Polk Avenue and the south line of Orange Avenue, in the City of San Diego, California, in conformity with the provisions of the Special Assessment, Investigation, Limitation and Majority Protest Act of 1931; and

WHEREAS, this Council has duly considered said report; NOW, THEREFORE, BE IT RESOLVED by the Council of the City of San Diego; as follows:

That said report of the City Engineer be, and the same is hereby approved by this Council. BE FURTHER RESOLVED, that Tuesday, the 25th day of June, 1940, at 10:00 o'clock in

the fore noon of said day and the Council Chamber on the Sthird floor of the City Hall, in said City of San Diego, be, and the same hereby are appointed as the time and place for hear ing on said report; that it be, and it is hereby ordered that such hearing shall be held before the Council of said City; and that the City Clerk of said City be, and he is hereby authorized and directed to mail notice, with postage thereon prepaid, to each person to whom land in the proposed assessment district is assessed on the last equalized assessment County assessment roll, at his address as shown on said roll, and to any person, whether owner in fee or having a lien upon or legal or equitable interest in any land within the proposed dis trict, who has filed his name and address and a designation of the lands in which he is interested with said Clerk; said notice to be mailed at least thirty (30) days prior to the date of said hearing.

Passed and adopted by the said Council of the said City of San Diego, California, this 21st day of May, 1940, by the following vote, to-wit: YEAS-Councilmen: Simpson, Weggenman, Housh, Fish, Flowers and Mayor Benbough

NAYS-Councilmen: None ABSENT-Councilman: Know

ATTEST:-P.J.BENBOUCH

(SEAL)

FRED W. SICK

City Clerk of the City of San Diego, California By AUGUST M. WADSTROM

Deputy. I HEREBY CERTIFY that the above and foregoing resolution was passed by the Council of the said City of San Diego, at the time and by the vote, above stated.

(SEAL)

FRED W. SICK City Clerk of the City of San Diego, California By AUGUST M. WADSTROM

Deputy.

RESOLUTION NO. 71447 SPECIAL ASSESSMENT PROCEEDINGS FOR THE IMPROVEMENT OF THE ALLEY IN BLOCK 164, MISSION BEACH.

WHEREAS, this Council did by its Resolution No. 71117, do and determine all the things required by Sections 2 and 13 of the "Special Assessment Investigation, Limitation and Majority Protest Act of 1931"; and

WHEREAS, the owners of more than fifteen per cent of the area of the proposed assessment district, as described in said Resolution No. 71117, did by their return post cards demand the investigation provided for by said Act; NOW, THEREFORE,

BE IT RESOLVED by this Council that it be, and it is hereby determined that the owners of more than fifteen per cent of the area of said assessment district by their return

post cards did demand the making of the investigation as provided by said Act.

BE IT FURTHER RESOLVED, that the City Engineer of said City be, and he is hereby authorized and directed to prepare a written report upon the proposed improvement of the ALLEY IN BLOCK 164, MISSION BEACH, between the easterly line of Strandway and the westerly line of Mission Boulevard, in the City of San Diego, California, which report shall contain, in addition to the matters mentioned in Section 2 of said Act, the following information, to-wit:

A. Map, plat or diagram showing:

1. The nature, location and extent of the improvement. 2. Each separate lot or parcel of land to be assessed.

B. The total estimated improvement cost:

1. Incidental expenses to be separately shown.

2. Cost of each class of construction must be separately shown.

C. Assessed value as per latest equalized County Assessment Roll.

1. Of each parcel to be assessed.

2. The total assessed value of lands to be assessed.

D. The total assessed value of improvements within the district.

E. Total true value of all lands to be assessed, determined as per Section 2 of

said Act.

F. The true value of each parcel of the lands to be assessed.

G. The per parcel, and the total outstanding special assessments (exclusive of interest and penalties); showing:

1. Direct special assessments (as under 1911 Street Act): 2. Unpaid, levied advalorem special assessments.

H. Unlevied advalorem special assessments which will be levied upon each parcel of land to be assessed to pay principal of bonds theretofore issued.

1. Estimated on each parcel of land to be assessed.

2. Total estimated amount of such special assessments upon all the lands to be assessed. Said estimates to be proportioned according to the assessed value on said last equalized assessment roll, and also proportioned according to zones (if any), and the percen tages of such zones.

I. Estimated direct and advalorem special assessments in all proceedings in which a resolution ordering work has been adopted, but assessment unlevied, showing:

1. Such estimates against each parcel of land to be assessed.

.2. Total upon all the parcels of land to be assessed. The advalorem assessments to be computed in the manner provided in paragraph (i) of Section 3 of said Limitation Act.

J. Estimated assessments to be levied in this proceeding as follows:

1. Estimated assessments upon each parcel of land to be assessed. 2. Total assessment to be levied upon all the lands to be assessed. K. Serial bonds to be issued to represent assessments of \$25.00 or over.

1. Number of years to run. 2. Actual rate of interest.

The full report to be made in conformity with the provisions of the "Special Assessment Investigation, Limitation and Majority Protest Act of 1931", and particularly with Section 3 thereof, and delivered to the Council.

Passed and adopted by the said Council of the said City of San Diego, California,

this 21st day of May, 1940, by the following vote, to-wit: YEAS-Councilmen: Simpson, Weggenman, Housh, Fish, Flowers and Mayor Benbough

NAYS-Councilmen: None ABSENT-Councilman: Knox

> ATTEST: P.J.BENBOUGH Mayor of the City of San Diego, California FRED W. SICK

(SEAL)

City Clerk of the City of San Diego, California By AUGUST M. WADSTROM

Deputy. I HEREBY CERTIFY that the above and foregoing resolution was passed by the Coun-

cil of the said City of San Diego, at the time and by the vote, above stated. FRED W. SICK . (SEAL)

City Clerk of the City of San Diego, California By AUGUST M. WADSTROM

Deputy.

RESOLUTION NO. 71448 SPECIAL ASSESSMENT PROCEEDINGS FOR THE IMPROVEMENT OF A PORTION OF 44TH STREET.

WHEREAS, this Council did by its Resolution No. 71118, do and determine all the things required by Sections 2 and 13 of the "Special Assessment Investigation, Limitation and Majority Protest Act of 1931"; and

WHEREAS, the owners of more than fifteen per cent of the area of the proposed assessment district, as described in said Resolution No. 71118, did by their return post cards demand the investigation provided for by said Act; NOW, THEREFORE,

BE IT RESOLVED by this Council that it be, and it is hereby determined that the owners of more than fifteen per cent of the area of said assessment district by their return post cards did demand the making of the investigation as provided by said Act.

BE IT-RESOLVED, that the City Engineer of said City be, and he is hereby authorized and directed to prepare a written report upon the proposed improvement of 44TH STREET, between the north line of El Cajon Boulevard and the north line of Orangewood, according to Map No. 1293, filed in the office of the Recorder of San Diego County, California, in the City of San Diego, California, which report shall contain, in addition to the matters mentioned in Section 2 of said Act, the following information, to-wit:

A. Map, plat or diagram showing:

1. The nature, location and extent of the improvement. 2. Each separate lot or parcel of land to be assessed.

B. The total estimated improvement cost:

1. Incidental expenses to be separately shown.

2. Cost of each class of construction must be separately shown. C. Assessed value as per latest equalized County Assessment Roll.

1. Of each parcel to be assessed.

2. The total assessed value of lands to be assessed.

D. The total assessed value of improvements within the district.

E. Total true value of all lands to be assessed, determined as per Section 2 of said Act.

F. The true value of each parcel of the lands to be assessed.

G. The per parcel, and the total outstanding special assessments (exclusive of interest and penalties); showing:

1. Direct special assessments (as under 1911 Street Act).

2. Unpaid, levied advalorem special assessments.

H. Unlevied advalorem special assessments which will be levied upon each parcel of land to be assessed to pay principal of bonds theretofore issued.

1. Estimated on each parcel of land to be assessed.

2. Total estimated amount of such special assessments upon all the lands to be assessed. Said estimates to be proportioned according to the assessed value on said last equalized assessment roll, and also proportioned according to zones (if any), and the percentages of such zones.

I. Estimated direct and advalorem special assessments in all proceedings in which

a resolution ordering work has been adopted, but assessment unlevied, showing:

1. Such estimates against each parcel of land to be assessed.

2. Total upon all the parcels of land to be assessed. The advalorem assessments to be computed in the manner provided in paragraph (i) of Section 3 of said Limitation Act.

J. Estimated assessments to be levied in this proceeding as follows;

1. Estimated assessments upon each parcel of land to be assessed. 2. Total assessment to be levied upon all the lands to be assessed.

K. Serial bonds to be issued to represent assessments of \$25.00 or over.

1. Number of years to run. 2. Actual rate of interest.

The full report to be made in conformity with the provisions of the "Special Assessment Investigation, Limitation and Majority Protest Act of 1931," and particularly with Section 3 thereof, and delivered to the Council.

Passed and adopted by the said Council of the said City of San Diego, California,

this 21st day of May, 1940, by the following vote, to-wit: YEAS-Councilmen: Simpson, Weggenman, Housh, Fish, Flowers and Mayor Benbough

NAYS-Councilmen: None ABSENT2Councilman: Knox

ATTEST: P.J.BENBOUGH Mayor of the City of San Diego, California FRED W. SICK City Clerk of the City of San Diego, California

(SEAL)

I HEREBY CERTIFY that the above and foregoing resolution was passed by the Council of the said City of San Diego, at the time and by the vote, above stated.

By AUGUST M. WADSTROM

(SEAL)

FRED W. SICK City Clerk of the City of San Diego, California By AUGUST M. WADSTROM

Deputy.

RESOLUTION NO. 71449 RESOLUTION DETERMINING THAT THE PROPOSED ASSESSMENT FOR THE IMPROVEMENT OF A PORTION OF ESTUDILLO STREET, IN THE CITY OF SAN DIEGO, WILL NOT EXCEED THE LIMITATIONS OF THE SPECIAL ASSESSMENT INVESTIGATION, LIMITATION AND MAJORITY PROTEST ACT OF 1931 AND AMENDMENTS THERETO.

WHEREAS, The City Engineer of the City of San Diego, California, did on the 1st day of April, 1940, file with the Clerk of the Council of said City a written report on the proposed improvement of ESTUDILLO STREET, within the limits and as particularly described in Resolution No. 70259, adopted by the Council of said City November 8, 1939, in conformity with the provisions of the Special Assessment Investigation, Limitation and Majority Protest Act of 1931 and amendments thereto; and

WHEREAS, all investigations and reports provided for by said Act in connection

with the said proposed improvement have been completed; NOW, THEREFORE,

BE IT RESOLVED by the Council of the City of San Diego, as follows:

That the proposed assessment for the improvement of ESTUDILLO STREET, within the limits and as particularly described in said Resolution No. 70259, will not exceed the limitations of the Special Assessment Investigation, Limitation and Majority Protest Act of 1931 and amendments thereto.

BE IT FURTHER RESOLVED, that the City Engineer is hereby authorized and directed to prepare the necessary plans and specifications for the grading of ESTUDILLO STREET, in said City, within the limits and as particularly described in said Resolution No. 70259.

Passed and adopted by the said Council of the said City of San Diego, California,

this 21st day of May, 1940, by the following vote, to-wit: YEAS-Councilmen: Simpson, Weggenman, Housh, Fish, Flowers and Mayor Benbough

NAYS-Councilmen: None

ABSENT-Councilman: Knox

ATTEST: P.J.BENBOUGH Mayor of the City of San Diego, California FRED W. SICK City Clerk of the City of San Diego, California By AUGUST M. WADSTROM

(SEAL)

I HEREBY CERTIFY that the above and foregoing resolution was passed by the Council of the said City of San Diego, at the time and by the vote, above stated. FRED W. SICK

(SEAL) City-Clerk-of-the-City-of-San-Diego,-California By AUGUST M. WADSTROM,

Deputy.

RESOLUTION NO. 71450

ALLEY IN BLOCK 169, UNIVERSITY HEIGHTS.
WHEREAS, the Council of the City of San Diego proposes to adopt a resolution of intention under the Improvement Act of 1911, Stat. 1911, p. 730, and amendments thereto, for the grading and paving of the ALLEY IN BLOCK 169, UNIVERSITY HEIGHTS, between the north line of Lincoln Avenue and the south line of Polk Avenue, in said City; and

WHEREAS, the Council of the City of San Diego, pursuant to the authority vested in them by the provisions of the Improvement Act of 1911, and amendments thereto, will invite sealed proposals or bids for doing all of the work hereinbefore described, within said

above described limits; NOW, THEREFORE,

BE IT RESOLVED by the Council of the City of San Diego, as follows:

That in connection with said work and in accordance with the provisions of Art. XII of the Charter of the City of San Diego, this Council does hereby ascertain and declare that the prevailing rate of per diem wages paid by private employers in the City of San Diego for the same quality of service for a day of eight (8) hours for each craft, laborer, type of workman or mechanic needed to execute said work is as follows:

	Per 8 hour day	Per hour
Asphalt raker	\$ 5.00	\$ 0.625
Asphalt spreader	5.00	0.625
Auto mechanic	6.00	0.75
Backfill machine operator	6.00	0.75
Blacksmith	6.00	0.75
Blademan	6.00	0.75
Bricklayer	12.00	1.50
Bricklayer tender	7.00	ō.875
Bulldozer operator	6.00	0.75
Bulldozer operator over 50 HP	10.00	1.25
Carpenter	8.00	1.00
Caulker	6.00	0.75
Cement finisher	10.00	
Clerk	6.00	1.25
Compressor operator		0.75
Concrete mixerman	10.00	1.25
	7.00	0.875
Concrete spreader	5.00	0.625
Concrete tamper	5.00	0.625
Crane operator Driller	9.00	1.125
	7.00	0.875
Drill sharpener	6.00	0.75
Electrician	10.00	1.25
Engineer, hoisting	10.00	1.25
Engineer, asphalt plant	10.00	1.25
Finish machine operator	6.00	0.75
Form setter	6.00	0.75
Jackhammer man	7.00	0.875
Kettleman, asphalt or lead	6.00	0.75
Laborer, common	5.00	0.625
Materialman	6.00	0 • <u>7 5</u>
Pipelayer	6.00	9. 75
Plumber	10.00	1.25
Powderman	6.00	0.75
Pumpman	6.00	0.75
Reinforcing steel worker	10.00	1.25
Road grader operator	6.00	9. 75
Roller operator	10.00	1.25
Shovel operator, 1 yard and over	10.00	1.25
Shovel operator, less than 1 yard	8.00	1.00
Shovel fireman and watchman	7.00	0.875
Shovel oiler	6.00	0.75_
Teamster	5.00	0.625
Tractor operator, over 50 HP	10.00	1.25
Tractor operator, 50 HP and under	6.00	0 . 75
Time keeper	6.00	9.75
Trenching machine operator	10.00	1.25
Truck driver, 15,500 lbs and under	5.44	0:68
Truck driver, over 15,500 lbs	6.00	0.75
Watchman	5.00	0.625
Welder	11.00	1.375
Skilled labor not above listed	8.00	1.00
Legalholidays, including Sundays and	Saturdays where crafts	work a five day

Legalholidays, including Sundays and Saturdays where crafts work a five day week, and other overtime when permitted by law, to be paid for at the rate of time and one half.

The foregoing schedule of prevailing rates of per diem wages and rates for overtime and legal holidays, is based, unless otherwise specified, upon a working day of eight hours. In the event that laborers, workmen and mechanics are employed less than eight hours per day, or other basis specified, the per diem wages shall be deemed to be that fraction of the foregoing rates that the number of hours of employment bears to eight hours, or other basis specified.

Passed and adopted by the said Council of the said City of San Diego, California, this 21st day of May, 1940, by the following vote, to-wit:

YEAS-Councilmen: Simpson, Weggenman, Housh, Fish, Flowers and Mayor Benbough NAYS-Councilmen: None

ABSENT-Councilman: Knox

ATTEST: P.J.BENBOUGH
Mayor of the City of San Diego, California
FRED W. SICK

(SEAL)

City Clerk of the City of San Diego, California

By AUGUST M. WADSTROM

Deputy.

I HEREBY CERTIFY that the above and foregoing resolution was passed by the Council of the said City of San Diego, at the time and by the vote, above stated.

FRED W. SICK

(SEAL)

City Clerk of the City of San Diego, California
By AUGUST M. WADSTROM

DEPUTY.

RESOLUTION NO. 71451

STRANDWAY.

WHEREAS, the Council of the City of San Diego proposes to adopt a resolution of intention under the Improvement Act of 1911, Stat. 1911, p. 730, and amendments thereto, for the grading, paving and otherwise improving of STRANDWAY, between the northerly line of Ven-

tura Place and the southerly line of San Jose Place, in the City of San Diego, California;

WHEREAS, the Council of the City of San Diego, pursuant to the authority vested in them by the provisions of the Improvement Act of 1911, and amendments thereto, will invite sealed proposals or bids for doing all of the work hereinbefore described, within said above described limits; NOW, THEREFORE,

BE IT RESOLVED by the Council of the City of San Diego, as follows:

That in connection with said work and in accordance with the provisions of Art.

XII of the Charter of the City of San Diego, this Council does hereby ascertain and declare that the prevailing rate of per diem wages paid by private employers in the City of San Diego for the same quality of service for a day of eight (8) hours for each craft, laborer, type of workman or mechanic, needed to execute said work is as follows:

•	Per 8 hour day	Per hour
Asphalt raker	\$ 5.00	\$ 0.625
Asphalt spreader	5.00	0.625
Auto mechanic	6. 00	0.75
Backfill machine operator	6.00	0.75
Blacksmith	6.00	0.75
Blademan .	6.00	0.75
Bricklayer	12.00	1.50
Bricklayer tender	7.00	
Bulldozer operator	6.00	0.875
Bulldozer operator over 50 HP	10.00	9.75
Carpenter	8 00	1.25
	8.00	1.00
Caulker	6.00	0.75
Cement finisher	10.00	1.25
Clerk	6.00	0.75
Compressor operator	10.00	1.25
Concrete mixerman	7.00	0.875
Concrete spreader	5.00	0.625
Concrete tamper	5.00	0.625
Crane operator	9.00	1.125
Driller	7.00	0.875
Drill sharpener	6.00	0.75
Electrician	10.00	1.25
Engineer, hoisting	10.00	1.25
Engineer, asphalt plant	10.00	1.25
Finish machine operator	6.00	0.75
Form setter .	6.00	0.75
Jackhammer man	7.00	0.875
Kettleman, asphalt or lead	6.00	
Laborer, common	5.00	0.75 0.625
Materialman	6.00	
Pipelayer		0.75
Plumber	6.00	9.75
	10.00	1.25
Powderman	6.00	0. <u>7</u> 5
Pumpman	6.00	9.75
Reinforcing steel worker	10.00	1.25
Road grader operator	6.00	o • 75
Roller operator	10.00	1.25
Shovel operator, 1 yard and over	10.00	1.25
Shovel operator, less than 1 yard	8.00	1.00
Shovel fireman and watchman	7.00	0.875
Shovel oiler	6.00	0.75
Teamster	5 . 00 ·	0.625
Tractor operator, over 50 HP	10.00	1.25
Tractor operator, 50 HP and under	6.00	0.75
Time keeper	6.00	0.75
Trenching machine operator	10.00	1.25
Truck driver, 15,500 lbs and under	5. 44	0.68
Truck driver, over 15,500 lbs	6.00	0.75
Watchman	5.00	0.625
Welder	11.00	1.375
Skilled laborenot above listed	8.00	1.00
Legal holidays, including Sundays and		k a five d

Legal holidays, including Sundays and Saturdays where crafts work a five day week, and other overtime when permitted by law, to be paid for at the rate of time and one half.

The foregoing schedule of prevailing rates of per diem wages and rates for overtime and legal holidays, is based, unless otherwise specified, upon a working day of eight hours. In the event that laborers, workment mechanics are employed less than eight hours per day, or other basis specified, the per diem wages shall be deemed to be that fraction of the foregoing rates that the number of hours of employment bears to eight hours, or other basis specified

Passed and adopted by the said Council of the said City of San Diego, California, this 21st day of May, 1940, by the following vote, to-wit: YEAS-Councilmen: Simpson, Weggenman, Housh, Fish, Flowers and Mayor Benbough NAYS-Councilmen: None

ABSENT-Councilman: Knox

ATTEST: P.J.BENBOUGH
Mayor of the City of San Diego, California
FRED W. SICK
City Clerk of the City of San Diego, California
By AUGUST M. WADSTROM

(SEAL)

I HEREBY CERTIFY that the above and foregoing resolution was passed by the Council of the said City of San Diego, at the time and by the vote, above stated.

cil of the said City of San Diego, at the time and by the vote, above stated FRED W. SICK (SEAL)

City Clerk of the City of San Diego, California
By AUGUST M. WADSTROM

Deputy.

RESOLUTION NO. 71452

BE IT RESOLVED by the Council of the City of San Diego, as follows:

That the City Engineer is hereby directed to furnish the Council with a diagram of the property affected and benefited by the work and improvement on The Alley in Block 26, Ocean Beach as particularly described in Resolution of Intention No. 70828 and to be assessed to pay the expenses thereof.

RESOLUTION NO. 71453
BE IT RESOLVED by the Council of the City of San Diego, as follows: That the City Engineer is hereby directed to furnish the Council with a diagram of the property affected and benefited by the work and improvement on Monroe Avenue and Mission Avenue as particularly described in Resolution of Intention No. 70876 and to be assessed to pay the expenses thereof.

RESOLUTION NO. 71454

BE IT RESOLVED by the Council of the City of San Diego, as follows: That the City Engineer is hereby directed to furnish the Council with a diagram of the property affected and benefited by the work and improvement on Hawthorn Street, between 28th and Dale Streets, as particularly described in Resolution of Intention No.70830 and to be assessed to pay the expenses thereof.

RESOLUTION NO. 71455

BE IT RESOLVED by the Council of the City of San Diego, as follows: That the Diagram of the property affected or benefited by the work of improvement to be done on The Alley in Block 111, University Heights, in said City of San Diego, as described in Resolution of Intention No. 70526, and to be assessed to pay the expenses thereoff, which said diagram has been made by the City Engineer of the City of San Diego, California, pursuant to directions from this Council, and which said diagram is dated May 20th, 1940, be, and the same is hereby approved.

And the Clerk of said City is directed at the same time of this approval, to certify the fact and date thereof, and to immediately deliver said diagram so certified to the

City Engineer of said City.

RESOLUTION NO. 71456

BE IT RESOLVED by the Council of the City of San Diego, as follows: That the Diagram of the property affected or benefited by the work of improvement to be done on the Alley in Block 6, Frary Heights and portion of Thorn Street, in said City of San Diego, as described in Resolution of Intention No. 70508, and to be assessed to pay the expenses thereof, which said diagram has been made by the City Engineer of the City of San Diego, California, pursuant to directions from this Council, and which said diagram is dated May 20th, 1940, be, and the same is hereby approved.

And the Clerk of said City is directed at the same time of this approval, to certify the fact and date thereof, and to immediately deliver said diagram so certified to the

City Engineer of said City.

RESOLUTION NO. 71457

BE IT RESOLVED by the Council of the City of San Diego, as follows: That the Diagram of the property affected or benefited by the work of improvement to be done on 47th Street, in said City of San Diego, as described in Resolution of Intention No. 70713, and to be assessed to pay the expenses thereof, which said diagram has been made by the City Engineer of the City of San Diego, California, pursuant to directions from this Council, and which said diagram is dated May 20th, 1940, be, and the same is hereby approved And the Clerk of said City is directed at the same time of this approval. to certify the fact and date thereof, and to immediately deliver said diagram so certified to the City Engineer of said City.

RESOLVED by the Council of the City of San Diego, as follows: That the City Manager be, and he is hereby authorized and empowered to execute, for and on behalf of the City of San Diego, a concession agreement granting to George Friege a license or permit to operate a Skooter Ride (sometimes known as a Dodgem Ride) in a space immediately south of the Bathhouse in the Mission Beach Amusement Center, for the period beginning on the 29th day of May, 1940, and ending on the 1st day of October, 1942, upon the terms and conditions set forth in said concession agreement.

RESOLUTION NO. 71459
BE IT RESOLVED by the Council of the City of San Diego, as follows:
That the deed of Olive C. Lathrop, executed in favor of the City of San Diego, bearing date May 3, 1940, conveying to said City an easement and right of way for drain pipe purposes through, along and across a portion of Lot 39, Block 72, Ocean Beach, according to the Map thereof No. 279, filed for record in the office of the County Recorder of San Diego County, California, be, and the same is hereby accepted on the conditions therein expressed; And the City Clerk of said City is hereby authorized and directed to file the said deed of record in the office of the County Recorder of San Diego County, California, together with a certified copy of this resolution.

RESOLUTION NO. 71460
BE IT RESOLVED by the Council of the City of San Diego, as follows:
That the deed of Marguerite Berry, executed in favor of the City of San Diego,
bearing date May 13, 1940, conveying to said City an easement and right of way for sewer pur
poses through, along and across the north 30 feet of Lots 25 and 26, in Block 419, of Duncan's
Addition, as per Map thereof No. 403 filed in the office of the County Recorder of San Diego County, California, be, and the same is hereby accepted on the conditions therein expressed;
And the City Clerk of said City is hereby authorized and directed to file the said deed of record in the office of the County Recorder of San Diego County, California, together with a certified copy of this resolution.

RESOLUTION NO. 71461 BE IT RESOLVED by the Council of the City of San Diego, as follows: That the deed of the M. Hall Company, executed in favor of the City of San Diego, bearing date May 10, 1940, conveying to said City an easement and right of way for sewer pur poses through, along and across a portion of a strip of land 10 feet in width in Pueblo Lot 1151, according to the Map of the Pueblo Lands of San Diego made by James Pascoe in the year 1870, a copy of which map is filed as Miscellaneous Map No. 36 in the office of the County Recorder of San Diego County, California, lying contiguous to and adjoining the northwesterly line of Lots 53 to 57, both inclusive, in Block 1, the Dells Park, according to the Map thereof No. 1172 filed in the office of the County Recorder of said County, between the northerly line of the alley in said Block I and certain land therein particularly described, be, and the same is hereby accepted on the conditions therein expressed;

And the City Clerk of said City is hereby authorized and directed to file the said deed of record in the office of the County Recorder of San Diego County, California, together with a certified copy of this resolution.

RESOLUTION NO. 71462

BE IT RESOLVED by the Council of the City of San Diego, as follows: That the Consent to Easement executed by the Federal Land Bank of Berkeley, bearing date March 25, 1940, consenting to the granting of a right of way for highway purposes to the City of San Diego through, along and across portions of Pueblo lot 1118 of the Pueblo Lands of San Diego, according to the Map thereof made by James Pascoe in the year 1870, a copy of which map is filed as Miscellaneous Map No. 36, in the office of the County Recorder of San Diego County, California; also, portions of Lots 4 and 5, in Pueblo Lot 1105, according to Partition Map of Pueblo Lots 1104 and 1105, filed in the office of the County Clerk of said County of San Diego, in Civil Action No. 1029 of the Superior Court of the State of California, in and for the County of San Diego. Be and the same is hereby accepted in the condifornia, in and for the County of San Diego, Be, and the same is hereby accepted on the condi tions therein expressed;

And the City Clerk of said City is hereby authorized and directed to file the said Consent to Easement of record in the office of the County Recorder of San Diego County, Cali

fornia, together with a certified copy of this resolution.

RESOLVED by the Council of the City of San Diego, as follows: That the deed of Sam A. Claggett, Tax Collector of the County of San Diego, State of California, executed in favor of the City of San Diego, bearing date April 22, 1940 conveying to said City an undivided one-half of Lot "C" in Referee's Partition of Part of Lot 70, Rancho Ex-Mission Partition, be, and the same is hereby accepted on the conditions there in expressed;

And the City Clerk of said City is hereby authorized and directed to file the said deed of record in the office of the County Recorder of San Diego County, California, togeth-

er with a certified copy of this resolution.

R E S O L U T I O N NO. 71464
BE IT RESOLVED by the Council of the City of San Diego, as follows: The City Engineer is hereby authorized and directed to prepare and submit a plat of the district to be assessed for the improvement of Vine Street, between Kettner Boulevard and the line of Mean High Tide.

RESOLUTION NO. 71465

BE IT RESOLVED by the Council of the City of San Diego, as follows: The City Engineer is hereby authorized and directed to prepare and submit a plat of the district to be assessed for the improvement of Palm Street, between Kettner Boulevard and the line of Mean High Tide.

RESOLUTION NO. 71466

BE IT RESOLVED by the Council of the City of San Diego, as follows: The City Attorney is hereby authorized and directed to take the necessary steps to appeal case No. 92424, entitled, "San Diego Hog Producers Association, a co-partnership, v. The City of San Diego".

RESOLUTION NO. 71467

BE IT RESOLVED by the Council of the City of San Diego, as follows: Permission is hereby granted to T.N. Faulconer, to improve at his own expense rolltype curbing on the northeasterly line of Bessemer Street from the southeasterly line of Rosecrans Street to join the roll-type curbing now extending from the northeasterly line of Scott Street along the arc of the curve that forms the northwesterly corner of Scott and Bessemer Streets. Also to pave at his own expense the northeasterly half of Bessemer Street from Scott Street to Rosecrans Street. The above work to be done under private contract, in accordance with plans and specifications to be submitted to the City Engineer for approval, and to be done under the supervision of said City Engineer.

I HEREBY CERTIFY that the above and foregoing is a full, true and correct copy of Resolutions Nos. 71421 to 71467 inclusive of the Resolutions of the City of San Diego. California, as passed and adopted by the Council of said City on the 21st day of May, 1940. FRED W. SICK

City Clerk of the City of San Diego, California

Helen m. Willig

RESOLUTION NO. 71468 SAN DIEGO LIGHTING DISTRICT NO. 1.

BE IT RESOLVED by the Council of the City of San Diego, as follows: That the proposed assessment of the total amount of the costs and expenses of the work or improvement of furnishing electric current for the lighting of INDIA STREET, COLUM-BIA STREET, STATE STREET, UNION STREET, FRONT STREET, FIRST AVENUE, SECOND AVENUE, THIRD AVENUE, FOURTH AVENUE, FIFTH AVENUE, SIXTH AVENUE, SEVENTH AVENUE, EIGHTH AVENUE, NINTH AVENUE, TENTH AVENUE, ELEVENTH AVENUE, TWELFTH AVENUE, SIXTEENTH STREET, ASH STREET, A STREET, B STREET, C STREET, BROADWAY, E STREET, F STREET, MARKET STREET, IMPERIAL AVENUE and NATIONAL AVENUE, within the limits and as particularly described in Resolution of Intention No. 71119 adopted by the Council on April 2, 1940, made and filed with the Clerk of said Council by the City Engineer of said City of San Diego, and which said proposed assessment is contained in the document entitled, "Engineer's Report and Assessment for San Diego Lighting District No. 1," filed in the office of said City Clerk April 22, 1940, be, and the same is hereby confirmed.

BE IT FURTHER RESOLVED that the report of said City Engineer, heretofore made and filed with the Clerk of said Council, being contained in said document hereinabove referred to, be, and the same is hereby adopted as a whole.

RESOLUTION NO. 71469

BE IT RESOLVED by the Council of the Gity of San Diego, as follows: Permission is hereby granted to J. Ward and Audrey Watson, 3768 - 4th Avenue, to erect and operate a beauty shop on Lot 18 Block 2 Brookes Addition, provided (1) that the

building be located on the north half of the lot, (2) that the setback be twelve feet from 4th Avenue, (3) that the second story, if built, have a setback of twenty-two feet, (4) that the building shall be subject to architectural approval of the City Planning Department.

Variance to the restrictions of Ordinance No. 12988 be and it is hereby granted on the property mentioned above.

RESOLVED by the Council of the City of San Diego, as follows:

Permission is hereby granted to E. E. Nettleton and Harriet M. Nettleton, to remodel the existing store building on the west 85 feet of the north 35.15 feet of Lot 1 Block 19 Bovyers Subdivision, at Orange Avenue and 35th Street, into a partments, not closer to the property line on 35th Street than six feet. The remodeling shall be in accordance with the drawings submitted to the Planning Commission.

The provisions of Setback Ordinance No. 12321 be and they are hereby suspended on the property mentioned above.

RESOLVED by the Council of the City of San Diego, as follows:

The petition for changing from Zone R-1 to Zone R-4, that portion of Lot 21 L.P.

Delano Tract, shown as Lot 1 on a tentative map of resubdivision filed in the office of the City Planning Commission on April 29, 1940, by Albert B. Wright, be, and said petition is hereby denied.

R E S O L U T I O N NO. 71472

BE IT RESOLVED by the Council of the City of San Diego, as follows:

The peition for changing from Zone C and Zone M-1 to Zone R-4, of the following property: All of Blocks 201, 206 and 213, also Lots 1 to 6, Blocks 202, 205 and 214; also Lots 7 to 12 Blocks 200,207 and 212 in Middletown, be and it is hereby granted.

The City Attorney is hereby authorized and directed to prepare and submit to the Council an ordinance changing the zoning on the above mentioned property to Zone R-4.

R E S O L U T I O N NO. 71473

BE IT RESOLVED by the Council of the City of San Diego, as follows:

The application of E. J. Hornung, 605 G Street, for permit to operate three additional taxicabs, under the name of Lo Fare Cab Co., be and said application is hereby denied.

RESOLUTION NO. 71474

BE IT RESOLVED by the Council of the City of San Diego, as follows:

The petition of North San Diego Chamber of Commerce, by R.H.Young, executive chairman, Old Town Historical Fiesta, to conduct the fourth annual fiesta on June 14, 15 and 16, and for various permits in connection therewith, is hereby referred to the City Manager with power to act.

RESOLVED by the Council of the City of San Diego, as follows:
The claim of H.D.Lynn, 30th and Upas Streets, filed in the office of the City
Auditor & Comptroller, on May 16, 1940, against the City of San Diego in the amount of
\$24.86; said sum claimed to be due on account of property damage caused by Fire Department
apparatus, be, and it is hereby granted.
The Auditor & Comptroller is hereby authorized to pay said claim from the "Small
Claims Payment Fund".

RESOLUTION NO. 71476
BE IT RESOLVED by the Council of the City of San Diego, as follows:
The petition of M.V. Enstead, 3823 - 29th Street, for a loading zone in front of his dining room and eating place at the address mentioned, be, and it is hereby denied.

R E S O L U T I O N NO. 71477

BE IT RESOLVED by the Council of the City of San Diego, as follows:

The City Manager is hereby authorized and directed to cause to have painted a twenty seven foot-loading zone on the west side of Euclid Avenue starting at a point forty eight feet north of the north property line of El Cajon Boulevard.

R E S O L U T I O N NO. 71478

BE IT RESOLVED by the Council of the City of San Diego, as follows:

The license of Harry M. Dort to operate for-hire cars in the City of San Diego,
be and it is hereby temporarily suspended, until such time as Mr. Dort shall provide proper
insurance to cover the cars heretofore licensed.

R E S O L U T I O N NO. 71479

ALLEY IN BLOCK 169, UNIVERSITY HEIGHTS.

BE IT RESOLVED, by the Council of the City of San Diego, as follows:

That the plans, drawings, typical cross-sections, profiles and specifications for the grading and paving of a portion of the ALLEY IN BLOCK 169, UNIVERSITY HEIGHTS, in said City, between the north line of Lincoln Avenue and the south line of Polk Avenue, as prepared by the City Engineer of the City of San Diego and filed in the office of the City Clerk of said City on May 18, 1940, under Document No. 320378, be, and the same are hereby approved and adopted as the official plans, drawings, typical cross-sections, profiles and specifications for said work and improvement.

BE IT FURTHER RESOLVED that that certain Plat No. 1782, showing the exterior boundaries of the district to be included in the assessment for the work and improvement upon the said alley hereinabove mentioned, be, and the same is hereby approved; and the City Clerk of said City is hereby directed to file said plat in the office of the City Engineer of said City.

RESOLUTION NO. 71480 STRANDWAY

BE IT RESOLVED, by the Council of the City of San Diego, as follows: That the plans, drawings, typical cross-sections, profile's and specifications for

the grading, paving and otherwise improving of STRANDWAY, in said City, between the norther ly line of Ventura Place and the southerly line of San Jose Place, as prepared by the City Engineer of the City of San Diego and filed in the office of the City Clerk of said City on May 21, 1940, under Document No. 320438, be, and the same are hereby approved and adopted as the official plans, drawings, typical cross-sections profiles and specifications for said work and improvement.

BE IT FURTHER RESOLVED, that that certain Plat No. 1763, showing the exterior boundaries of the district to be included in the assessment for the work and improvement up on the said street hereinabove mentioned, be, and the same is hereby approved; and the City Clerk of said City is hereby directed to file said plat in the office of the City Engineer

of said City.

RESOLUTION OF AWARD NO. 71481 ALLEY IN BLOCK 133, UNIVERSITY HEIGHTS, AND PORTION OF TYLER AVENUE

RESOLVED, that the Council of the City of San Diego, California, having in open session on the 21st day of May, 1940, opened, examined and publicly declared all sealed pro posals or bids for the following work to be done and improvement to be made in said City, to-wit:

All the street work described in Resolution of Intention No. 71005, adopted by the Council March 19, 1940, and on file in the office of the City Clerk of said City for the grading and paving of the ALLEY IN BLOCK 133, UNIVERSITY HEIGHTS, and a portion of TYLER AVENUE, in the City of San Diego, California, within the limits and as particularly describ ed in said Resolution of Intention.

For a particular description of the work reference is hereby made to said Resolu

tion of Intention.

The costs and expenses of said work and improvement are to be assessed upon the

district which is more particularly described in said Resolution of Intention.

The said Council determined that serial bonds extending over a period ending nine years from the second day of January next succeeding the fifteenth day of the next October following their date, bearing interest at the rate of six per cent. per annum, shall be issued to represent assessments of twenty-five dollars or more for the expenses of said work and improvement, as provided by the Improvement Act of 1911, and amendments thereto.

For further particulars, reference is hereby made to said Resolution of Intention Said Council hereby rejects all of said proposals or bids, except the next herein mentioned, and hereby awards the contract for said work or improvement to the lowest, regular responsible bidder, to-wit: To GRIFFITH COMPANY, a corporation, at the prices named in its bid, for said work, on file in the office of the Clerk of said City of San Diego. to wit:

\$ 0.20 \$ 0.015 \$ 0.118 Preparation of subgrade, per square foot,

The City Clerk of said City is hereby directed to cause a notice of this award to be published twice in the San Diego Union, a daily newspaper published and circulated in said City, and hereby designated for that purpose by said Council.

Passed and adopted by the said Council of the said City of San Diego, California, this 28th day of May, 1940, by the following vote, to-wit:

YEAS-Councilmen: Simpson, Weggenman, Housh, Fish, Knox, Flowers and Mayor Benbough

NAYS-Councilmen: None ABSENT-Councilmen: None

ATTEST: P.J.BENBOUGH Mayor of the City of San Diego, California · FRED W. SICK

(SEAL)

City Clerk of the City of San Diego, California By AUGUST M. WADSTROM

Deputy. I HEREBY CERTIFY that the above and foregoing resolution was passed by the Council of the said City of San Diego, at the time and by the fote, above stated.

(SEAL)

FRED W.SICK City Clerk of the City of San Diego, California By AUGUST M. WADSTROM

Deputy.

RESOLUTION ORDERING WORK NO. 71482 ORANGE AVENUE

RESOLVED by the Council of the City of San Diego, California, that the public in terest and convenience require the work hereinafter described to be done, and therefore the said Council hereby orders the following work to be done and improvement to be made in said

All the street work described in Resolution of Intention No. 71163, adopted by the Council April 9, 1940, and on file in the office of the City Clerk of said City for the grading, paving and otherwise improving of ORANGE AVENUE, in the City of San Diego, Califor

nia, within the limits and as particularly described in said Resolution of Intention.

For a particular description of the work reference is hereby made to said Resolution of Intention.

The costs and expenses of said work and improvement are to be assessed upon the district which is more particularly described in said Resolution of Intention.

The said Council determined that serial bonds extending over a period ending nine years from the second day of January next succeeding the fifteenth day of the next October following their date, bearing interest at the rate of six per cent per annum, shall be issued to represent assessments of twenty-five dollars or more for the expenses of said work and improvement, as provided by the Improvement Act of 1911, and amenments thereto.

For further particulars, reference is hereby made to said Resolution of Intention. The City Clerk of said City is hereby directed to post conspicuously for five (5) days, on or near the Council chamber door of the said Council, in the manner and form required by law, a notice, with specifications, together with a copy of the prevailing wage adopted by Resolution No. 71116, adopted on the 2nd day of April, 1940, all of which is more particularly set forth in the Resolution of Intention, inviting sealed proposals or bids for doing the work ordered; and said Clerk is hereby directed to publish twice in the San Diego Union a daily newspaper published and circulated in said City, and hereby designated for that purpose by said Council a notice inviting such proposals for doing the said work, and referring to the specifications and prevailing wage schedule posted or on file.

Passed and adopted by the said Council of the said City of San Diego, California, this 28th day of May, 1940, by the following vote, to-wit:

YEAS-Councilmen: Simpson, Weggenman, Housh, Fish, Knox, Flowers and Mayor Benbough NAYS-Councilmen: None ABSENT-Councilmen: None

ATTEST: P.J. BENBOUGH

(SEAL)

FRED W. SICK
City Clerk of the City of San Diego, California
By AUGUST M. WADSTROM

Deputy.

I HEREBY CERTIFY that the above and foregoing resolution was passed by the Council of the said City of San Diego, at the time and by the vote, above stated.

(SEAL)

FRED W. SICK
City Clerk of the City of San Diego, California
By AUGUST M. WADSTROM

Deputy.

RESOLUTION OF INTENTION NO. 71483 STRANDWAY.

RESOLVED, that it is the intention of the Council of the City of San Diego, California, to order the following work to be done and improvement to be made in said City, towit:

That portions of STRANDWAY, in said City, between the northerly line of Ventura Place and the southerly line of San Jose Place, be graded, and the subgrade prepared and paved with a Portland cement concrete pavement; and that cement concrete sewer laterals and appurtenances and copper water service connections and appurtenances be constructed therein.

All of the said work hereinbefore generally described shall be constructed in the manner, at the locations, within the limits, of the materials, and of the dimensions as shown upon and in accordance with the plans, profiles, drawings, typical cross-sections and specifications therefor contained in Document No. 320438, on file in the office of the City Clerk of said City, and copies of which are on file in the office of the City Engineer of said City, and by this reference thereto all said plans, profiles, drawings, typical cross-sections and specifications are made a part hereof.

The said Council hereby determines and declares that serial bonds shall be issued to represent each assessment of twenty-five dollars or more remaining unpaid after the full expiration of thirty days from the date of the warrant, to represent the expenses of said work and improvement. Said serial bonds shall extend over a period ending nine years from the second day of January next succeeding the fifteenth day of the next October following their date, and an even annual proportion of the principal sum thereof shall be payable by coupon on the second day of January every year after the fifteenth day of the next October following their date until the whole is paid. Said bonds shall bear interest at the rate of six per cent per annum, interest payable semi-annually by coupon, on all sums unpaid until the whole of said principal and interest are paid. Said bonds shall be issued and the principal and interest thereof shall be paid under and in pursuance of the Improvement Act of 1911, and amendments thereto.

That the contemplated work and improvement hereinbefore mentioned is in the opinion of said Council of more than local and ordinary public benefit, and the expenses of such work and improvement are made chargeable upon the district hereinafter described, and said Council does hereby declare said district to be the district benefited by said work and improvement, and to be assessed to pay the costs and expenses thereof. Said district is described as follows, to-wit: All that real property in the said City of San Diego included within the exterior boundary lines of said district, as shown upon that certain plat No.1763, indicating the exterior boundary lines of such district, which plat, approved by the Council, is on file in the office of the City Engineer of said City; excepting therefrom all public streets, roads, alleys, avenue and highways. Reference is hereby made to said plat for a particular description of such district.

The Council in accordance with the provisions of Art. XII of the Charter of said City, have ascertained and declared by the adoption of Resolution No. 71451, adopted on the 21st day of May, 1940, that the prevailing rate of per diem wages paid by private employers in the said City of San Diego, for the same quality of service for a day of eight (8) hours for each craft, labor, type of workman or mechanic needed to execute said work, is as follows:

, , , , , , , , , , , , , , , , , , , ,	Per 8 hour day	Per hour
Asphalt raker	\$ 5.00	\$ 0.625
Asphalt spreader	5.00	0.625
Auto mechanic	6 . 00	0.75
Backfill machine operator	6 .0 0	0 . 75
Blacksmith	6.00	0. <u>7</u> 5
Blademan	6.00	o•75
Bricklayer	12.00	1.50
Bricklayer tender	7.00	0.875
Bulldozer operator	₫.00	0.75
Bulldozer operator over 50 HP	10.00	1.25
Carpenter	8.00	1.00
Caulker	6.00	0.75
Cement finisher	10.00	1 . 25
Clerk	6.00	0.75
Compressor operator	10.00	0.75 1.25
Concrete mixerman	7.00	0.875
Concrete spreader	5. 00	0.625
Concrete tamper	5.00	0.625
Crane operator	9.00	1.125
Driller	· 7.00	0.875
Drill sharpenër:	6,00	0.75
Electrician	10;00	1.25
Engineer, hoisting	10.00	1.25
Engineer, asphalt plant	10.00	1.25
Finish machine operator	6.00	0.75
Form setter	6.00	0.75
Jackhammer man	7.00	0.875
Kettleman, asphalt or lead	6.00	0.75
Laborer, common	5.00	0.625
Materialman	6.00	0.75
Pipelayer	6.00	0.75
Plumber	10.00	1.25
Powderman	6.00	0.75
Pumpman	6.00	0.75
Reinforcing steel worker	10.00	1.25
Road grader operator	6.00	0.75
Roller operator	10.00	1.25
Shovel operator, 1 yard and over	10.00	1.25
Shovel operator, less than 1 yard	8.00	1.00
Shovel fireman and watchman	7.00	0.875
Shovel oiler	6.00	0.75
Teamster	5.00	0.625
Tractor operator, over 50 HP	10.00	1.25
		`

6.00 Tractor operator, 50 HP and under 0.75 6.00 Time keeper Trenching machine operator 10.00 5.44 0.68 Truck driver, 15,500 lbs and under 6.00 Truck driver, over 15,500 lbs 5.00 Watchman 11.00 Welder 1.00 Skilled labor not above listed 8.00

Legal holidays, including Sundays and Saturdays where crafts work a five day week, and other overtime when permitted by law, to be paid for at the rate of time and one half.

NOTICE IS HEREBY GIVEN, that on Tuesday, the 2nd day of July, 1940, at 10:00 o'clock A.M., in the Council Chamber of the City Hall of said The City of San Diego, any and all per sons having objections to the proposed work or improvement, to the grade at which said work is to be done, or to the extent of the district to be assessed to pay the costs and expenses of said proposed work or improvement, may appear before said Council and show cause why said

That the Clerk of said City be, and he is hereby directed to cause this Resolution of Intention to be published twice in the San Diego Union, a daily newspaper published and

circulated in said City, and hereby designated for that purpose by the Council.

proposed improvement should not be carried out in accordance with this Resolution.

That the Clerk of said City be, and is hereby directed to mail notice of the adoption of this Resolution of Intention, postage prepaid, to all persons owning real property proposed to be assessed, whose names and addresses appear on the last equalized County Assessment Roll, at his address as shown upon such roll, and to any person, whether owner in fee or having a lien upon, or legal or equitable interest in any land within said proposed district, who has filed his name and address and the designation of the land in which he is interested with the Clerk of said City, all in the time, form and manner required by law.

The Clerk of said City shall, upon completion of the mailing of said notices, file with the City Council an affidavit setting forth time and manner of the compliance with the

above requirements for mailing such notices.

That the City Engineer of said City shall, after the adoption of this Resolution of Intention, cause to be conspicuously posted along the line of said contemplated work or improvement, at not more than three hundred feet in distance apart, but not less than three in all, notices of the passage of this Resolution of Intention, and when the work to be done is only upon an entire crossing or intersection, or any part thereof, he shall cause such notices to be conspicuously posted in front of each quarter block or irregular block liable to be assessed, and when the work is chargeable upon a district, he shall cause such notices to be conspicuously posted upon all open streets within such district at not more than three hundred feet in distance apart on each street so posted; all in the time, form and manner re quired by law; and thereupon saidCity Engineer shall cause to be filed in the office of the City Clerk of said City, an affidavit showing the posting of said notices of improvement.

All of the herein proposed work shall be done in pursuance of an Act of the Legislature of the State of California, designated as the "Improvement Act of 1911," approved

April 7, 1911, and amendments thereto.

Passed and adopted by the said Council of the said City of San Diego, California,

this 28th day of May, 1940, by the following vote, to-wit:

YEAS-Councilmen: Simpson, Weggenman, Housh, Fish, Knox, Flowers and Mayor Benbough

NAYS-Councilmen: None ABSENT-Councilmen: None

> ATTEST: P.J.BENBOUGH Mayor of the City of San Diego, California FRED W. SICK City Clerk of the City of San Diego, California

(SEAL)

By AUGUST M. WADSTROM

I HEREBY CERTIFY that the above and foregoing resolution was passed by the Council of the said City of San Diego, at the time and by the vote, above stated. FRED W. SICK

(SEAL)

City Clerk of the City of San Diego, California By AUGUST M. WADSTROM

Deputy.

RESOLUTION OF INTENTION NO. 71484 ALLEY IN BLOCK 169, UNIVERSITY HEIGHTS.

RESOLVED, that it is the intention of the Council of the City of San Diego, California, to order the following work to be done and improvement to be made in said City, to-wit: That a portion of the ALLEY IN BLOCK 169, UNIVERSITY HEIGHTS, in said City, between the north line of Lincoln Avenue and the south line of Polk Avenue, be graded, and the subgrade prepared and paved with a one and one-half inch asphalt concrete wearing surface laid upon a two and one-half inch asphalt concrete base.

All of the said work hereinbefore generally described shall be constructed in the manner, at the locations, within the limits, of the materials, and of the dimensions as shown upon and in accordance with the plans, profiles, drawings, typical cross-sections and specifications therefor contained in Document No. 320378, on file in the office of the City Clerk of said City, and copies of which are on file in the office of the City Engineer of said City, and by this reference thereto all said plans, profiles, drawings, typical cross-sections and

specifications are made a part hereof.

The said Council hereby determines and declares that serial bonds shall be issued to represent each assessment of twenty-five dollars or more remaining unpaid after the full expiration of thirty days from the date of the warrant, to represent the expenses of said work and improvement. Said serial bonds shall extend over a period ending nine years from the second day of January next succeeding the fifteenth day of the next October following their date, and an even annual proportion of the principal sum thereof shall be payable by coupon on the second day of January every year after the fifteenth day of the next October following their date until the whole is paid. Said bonds shall bear interest at the rate of six per cent per annum, interest payable semi-annually by coupon, on all sums unpaid until the whole of said principal and interest are paid. Said bonds shall be issued and the principal and interest thereof shall be paid under and in pursuance of the Improvement Act of 1911, and amendments thereto.

That the contemplated work and improvement hereinbefore mentioned is in the opinion of said Council of more than local and ordinary public benefit, and the expenses of such work and improvement are made chargeable upon the district hereinafter described, and said Council does hereby declare said district to be the district benefited by said work and improvement, and to be assessed to pay the costs and expenses thereof. Said district is described as follows, to-wit: All that real property in the said City of San Diego included within the exterior boundary lines of said district, as shown upon that certain plat No. 1782, indicating the exterior boundary lines of such district, which plat, approved by the Council, is on file in the office of the City Engineer of said City; excepting therefrom all public streets, roads, alleys, avenue and highways. Reference is hereby made to said plat for a particular descrip!

tion of such district.

The Council in accordance with the provisions of Art. XII of the Charter of said City, have ascertained and declared by the adoption of Resolution No. 71450, adopted on the 21st day of May, 1940, that the prevailing rate of per diem wages paid by private employers in the said City of San Diego, for the same quality of service for a day of eight (8) hours for each craft, labor, typesof workman or mechanic needed to execute said work, is as follows:

oraro, rabor, opposor workman or moor	Per 8 hour day	Per hour
Asphalt raker	\$ 5.00	\$ 0.625
Asphalt spreader	5.00	" 0 . 625
Auto mechanic	6.00	0.75
Backfill machine operator	6.00	0.75
Blacksmith	6.00	o•75
Blademan	6.00	0 . 75
Bricklayer	12.00	1.50
Bricklayer tender	7.00	0.875
Bulldozer operator	6.00	0.75
Bulldozer operator over 50 HP	10.00	1.25
Carpenter	8.00	1.00
Caulker	6.00	0.75
Cement finisher	10:00	1.25
Clerk	6.00	0.75
Compressor operator	10.00	1.25
Concrete mixerman	7.00	0.875
Concrete spreader	5.00	0.625
Concrete tamper	5. 00	0.625
Crane operator	9. 00	1.125
Driller	7.00	0.875
Drill sharpener	6.00	0.75
Electrician	10.00	1.25
Engineer, hoisting	10.00	1.25
Engineer, asphalt plant	10.00	1.25
Finish machine operator	6.00	0 . 75
Form setter	6.00	0.75
Jackhammer man	7.00	0.875
Kettleman, asphalt or lead	6.00	0.75
Laborer, common	5.00	0.625
Materialman	6.00	0.75
Pipelayer	6.00	0.75
Plumber	10.00	1.25
Powderman	. 6. 00	0.75
Pumpman	6.00	0.75 0.75
Reinforcing steel workers	10.00 .	1.25
Road grader operator	6.00	0.75
Roller operator	10.00	1.25
Shovel operator, 1 yard and over	10.00	1.25
Shovel operator, less than 1 yard	8.00	1.00
Shovel fireman and watchman	7 • 00	0.875
Shovel oiler	6.00	0.75
Teamster	5.00	0.625
Tractor operator, over 50 HP	10.00	1.25
Tractor operator, 50 HP and under	6.00	0.75
Time keeper	6.00	0.75 1.25
Trenching machine operator	10.00	1.25
Truck driver, 15,500 lbs and under	5· ⁴⁴	0.68
Truck driver, over 15,500 lbs	6.00	0.75_
Watchman	5.00	0.625
Welder	11.00	1.375
Skilled labor not above listed	8.00	1.00
Togol holidaya ingluding Sundaya ay	nd Saturdays where crafts w	tonk a fitte de

Legal holidays, including Sundays and Saturdays where crafts work a five day week, and other overtime when permitted by law, to be paid for at the rate of time and one half.

NOTICE IS HEREBY GIVEN, that on Tuesday, the 25th day of June, 1940, at 10:00 o'clock A.M., in the Council Chamber of the City Hall of said The City of San Diego, any and all persons having any objections to the proposed work or improvement, to the grade at which said work is to be done, or to the extent of the district to be assessed to pay the costs and expenses of said proposed work or improvement, may appear before said Council and show cause why said proposed improvement should not be carried out in accordance with this Resolution.

That the Clerk of said City be, and he is hereby directed to cause this Resolution of Intention to be published twice in the San Diego Union, a daily newspaper published and circulated in said City, and hereby designated for that purpose by the Council.

That the Clerk of said City be, and is hereby directed to mail notice of the adoption of this Resolution of Intention, postage prepaid, to all persons owning real property proposed to be assessed, whose names and addresses appear on the last equalized County Assessment Roll, at his address as shown upon such roll, and to any person, whether owner in fee or having a lien upon, or legal or equitable interest in any land within said proposed district, who has filed his name and address and the designation of the land in which he is interested with the Clerk of said City, all in the time, form and manner required by law.

with the Clerk of said City, all in the time, form and manner required by law.

The Clerk of said City shall, upon completion of the mailing of said notices, file with the City Council an affidavit setting forth time and manner of the compliance with the above requirements for mailing such notices.

That the City Engineer of said City shall, after the adoption of this Resolution of Intention, cause to be conspicuously posted along the line of said contemplated work or improvement, at not more than three hundred feet in distance apart, but not less than three in all, notices of the passage of this Resolution of Intention, and when the work to be done is only upon an entire crossing or intersection, or any part thereof, he shall cause such notices to be conspicuously posted in front of each quarter block or irregular block liable to be assessed, and when the work is chargeable upon a district, he shall cause such notices to be conspicuously posted upon all open streets within such district at not more than three

quired by law; and thereupon said City Engineer shall cause to be filed in the office of the City Clerk of said City, an affidavit showing the posting of said notices of improvement.

All of the herein proposed work shall be done in pursuance of an Act of the Legislature of the State of California, designated as the "Improvement Act of 1911," approved April 7, 1911, and amendments thereto.

hundred feet in distance apart on each street so posted; all in the time, form and manner re-

Passed and adopted by the said Council of the said City of San Diego, California, this 28th day of May, 1940, by the following vote, to-wit:

YEAS-Councilmen: Simpson, Weggenman, Housh, Fish, Knox, Flowers and Mayor Benbough

NAYS-Councilmen: None ABSENT-Councilmen: None

ATTEST: P.J.BENBOUGH
Mayor of the City of San Diego, California

(SEAL)

FRED W. SICK

City Clerk of the City of San Diego, California By AUGUST M. WADSTROM

Deputy.

I HEREBY CERTIFY that the above and foregoing resolution was passed by the Council of the said City of San Diego, at the time and by the vote, above stated.

FRED W.SICK

(SEAL)

City Clerk of the City of San Diego, California By AUGUST M. WADSTROM

Deputy.

RESOLUTION NO. 71485 DIRECTING NOTICE INVITING SEALED PROPOSALS. LOMA PORTAL LIGHTING DISTRICT NO. 1.

BE. IT RESOLVED by the Council of the City of San Diego, California, as follows: That the City Clerk of the City of San Diego, California, be, and he hereby is, directed to publish for two days, in the newspaper hereinafter designated, in the manner and form required by law, notice inviting sealed proposals or bids for doing all of the following work, to-wit:

The furnishing of electric current for the lighting of the ornamental street light\$ located on the following streets, in the City of San Diego, California, to-wit: At the intersection of LOCUST STREET with Curtis Street, Dumas Street, Elliott Street, Freeman Street, Goldsmith Street, Homer Street, Ibsen Street, James Street and

Kingsley Street; At the intersection of EVERGREEN STREET with Curtis Street, Dumas Street, Elliott Street, Freeman Street, Goldsmith Street, Homer Street, Ibsen Street, James Street and

Kingsley Street; At the intersection of WILLOW STREET with Curtis Street, Dumas Street, Elliott

Street and Freeman Street: At the intersection of PLUM STREET with Curtis Street;

At the intersection of CLOVE STREET with Curtis Street, Dumas Street and Elliott

Street;

On DUMAS STREET, between Clove Street and Willow Street;

On ELLIOTT STREET, between Willow Street and the northwesterly line of Plumosa

Park;

On FREEMAN STREET, between Chatsworth Boulevard and Willow Street;

On GOLDSMITH STREET, between Chatsworth Boulevard and Evergreen Street; On CHATSWORTH BOULEVARD, between the southwesterly line of Curtis Street produced

northwesterly and its termination in Lytton Street;

On LYTTON STREET, between its termination in Chatsworth Boulevard and Rosecrans Street (excepting the northeasterly side of said Lytton Street between Evergreen Street and Rosecrans Street;

On the northwesterly side of ROSECRANS STREET, between the northeasterly line of Curtis Street produced southeasterly and Lytton Street;

On POINSETTIA DRIVE, between Elliott Street and Amaryllis Drive;

On JONQUIL DRIVE, between Elliott Street and Lotus Drive; On NARCISSUS DRIVE, between Elliott Street and Lotus Drive;

On HYACINTH DRIVE, between the northerly line of Wing Street produced westerly and

the northeasterly line of Plumosa Park;

On AZALEA DRIVE, between Hyacinth Drive and the northeasterly line of Plumosa Park; On WISTERIA DRIVE, between Azalea Drive and the northeasterly line of Plumosa Park; On LOTUS DRIVE, between Poinsettia Drive and Hyacinth Drive;

On PLUMOSA DRIVE, between Hyacinth Drive and Chatsworth Boulevard; and

On AMARYLLIS DRIVE, between Poinsettia Drive and Lotus Drive. Such furnishing of electric current shall be for a period of one year from and in-

cluding June 28, 1940, to-wit, to and including June 27, 1941.

All of said work shall be done strictly in accordance with the plans and specifica tions contained in the report of the City Engineer of said City, being document entitled, "En gineer's Report and Assessment for Loma Portal Lighting District No. 1," filed April 12,1940, in the office of the City Clerk of said City.

That the SAN DIEGO UNION, a daily newspaper, published and circulated and of general circulation in said City of San Diego, is hereby designated as the newspaper in which said notice inviting sealed proposals for doing the said work, shall be published, in the manner and form, and by the persons required by law.

Passed and adopted by the said Council of the said City of San Diego, California,

this 28th day of May, 1940, by the following vote, to-wit: YEAS-Councilmen: Simpson, Weggenman, Housh, Fish, Knox, Flowers and Mayor Benbough

NAYS-Councilmen: None ABSENT-Councilmen: None

> ATTEST: P.J.BENBOUGH Mayor of the City of San Diego, California FRED W. SICK City Clerk of the City of San Diego, California By AUGUST M. WADSTROM

(SEAL)

Deputy. I HEREBY CERTIFY that the above and foregoing resolution was passed by the Council of the said City of San Diego, at the time and by the vote above stated.

FRED W. SICK

(SEAL) City Clerk of the City of San Diego, California

By AUGUST M. WADSTROM Deputy.

RESOLUTION NO. 71486 RELATING TO DEMAND OF PROPERTY OWNERS FOR REPORT UNDER THE SPECIAL ASSESSMENT INVESTIGATION, LIMITATION AND MAJORITY PROTEST ACT OF 1931 - PORTIONS OF 41ST STREET

AND BROADWAY. It appearing to the Council that more than thirty (30) days have elapsed since the postcard notices have been served on the property owners in the proposed district to be assessed to pay the costs and expenses of the installation of a water main and appurtenances and fire hydrant and appurtenances in 41ST STREET, between the south line of Hilltop Drive and the south line of Broadway; And BROADWAY, between the west line of 41st Street and the west line of 42nd Street, in the City of San Diego, California; and that no return postcards of such property owners demanding an investigation and report under said Act have been by this Council received; NOW, THEREFORE,

BE IT RESOLVED, and it is hereby ordered and determined that the owners of 15% of

the area of the proposed district have not demanded such investigation and report.

BE IT FURTHER RESOLVED, that the City Engineer is hereby authorized and directed to prepare the necessary plans and specifications for the installation of a water main and appurtenances and fire hydrant and appurtenances in 41ST STREET and BROADWAY, within the above described limits.

Passed and adopted by the said Council of the said City of San Diego, Califronia,

this 28th day of May, 1940, by the following vote, to-wit:

YEAS-Councilmen: Simpson, Weggenman, Housh, Fish, Knox, Flowers and Mayor Benbough NAYS-Councilmen: None

ABSENT-Councilmen: None

ATTEST: P.J.BENBOUGH Mayor of the City of San Diego, California FRED W. SICK

(SEAL)

City Clerk of the City of San Diego, California By AUGUST M. WADSTROM

Deputy. I. HEREBY CERTIFY that the above and foregoing resolution was passed by the Council of the said City of San Diego, at the time and by the vote, above stated.

(SEAL)

FRED W. SICK City Clerk of the City of San Diego, California By AUGUST M. WADSTROM

Deputy.

RESOLUTION NO. 71487 SPECIAL ASSESSMENT PROCEEDINGS FOR THE IMPROVEMENT OF A PORTION OF STRANDWAY.

WHEREAS, this Council did by its Resolution No. 71171, do and determine all the things required by Sections 2 and 13 of the "Special Assessment Investigation, Limitation and Majority Protest Act of 1931"; and

WHEREAS, the owners of more than fifteen per cent of the area of the proposed assessment district, as described in said Resolution No. 71171, did by their return post

cards demand the investigation provided for by saidAct; NOW, THEREFORE,

BE IT RESOLVED by this Council that it be, and it is hereby determined that the owners of more than fifteen per cent of the area of said assessment district by their return post cards did demand the making of the investigation as provided by said Act.

BE IT FURTHER RESOLVED, that the City Engineer of said City be, and he is hereby authorized and directed to prepare a written report upon the proposed improvement of STRAND-WAY, between the southerly line of San Jose Place and the southerly line of Santa Rita Place, in the City of San Diego, California, which report shall contain, in addition to the matters mentioned in Section 2 of said Act, the following information, to-wit:

A. Map, plat or diagram showing:

1. The nature, location and extent of the improvement. 2. Each separate lot or parcel of land to be assessed.

B. The total estimated improvement cost:

- 1. Incidental expenses to be separately shown. 2. Cost of each class of construction must be separately shown.
- C. Assessed value as per latest equalized County Assessment Roll.

1. Of each parcel to be assessed.

2. The total assessed value of lands to be assessed.

D. The total assessed value of improvements within the district. E. Total true value of all lands to be assessed, determined as per Section 2 of

said Act. F. The true value of each parcel of the lands to be assessed.

G. The per parcel, and the total outstanding special assessments (exclusive of interest and penalties); showing:

1. Direct special assessments (as under 1911 Street Act.)

2. Unpaid, levied advalorem special assessments. H. Unlevied advalorem special assessments which will be levied upon each parcel of land to be assessed to pay principal of bonds theretofore issued.

1. Estimated on each parcel of land to be assessed.

2. Total estimated amount of such special assessments upon all the lands to be assessed. Said estimates to be proportioned according to the assessed value on said last equalized assessment roll, and also proportioned according to zones (if any), and the percentages of such zones.

I. Estimated direct and advalorem special assessments in all proceedings in which a resolution ordering work has been adopted, but assessment unlevied, showing:

1. Such estimates against each parcel of land to be assessed. 2. Total upon all the parcels of land to be assessed. The advalorem assessments to be computed in the manner provided in paragraph (i) of Section 3 of said Limitation Act.

> J. Estimated assessments to be levied in this proceeding as follows: 1. Estimated assessments upon each parcel of land to be assessed.

2. Total assessment to be levied upon all the lands to be assessed. K. Serial bonds to be issued to represent assessments of \$25.00 or over.

1. Number of years to run.

2. Actual rate of interest. The full report to be made in conformity with the provisions of the "Special Assessment Investigation, Limitation and Majority Protest Act of 1931," and particularly with Section 3 thereof, and delivered to the Council.

Passed and adopted by the said Council of the said City of San Diego, California, this 28th day of May, 1940, by the following vote, to-wit: YEAS-Councilmen: Simpson, Weggenman, Housh, Fish, Knox, Flowers and Mayor Benbough

NAYS-Councilmen: None ABSENT-Councilmen: None

> ATTEST: P.J.BENBOUGH Mayor of the City of San Diego, California FRED W. SICK City Clerk of the City of San Diego, California By AUGUST M. WADSTROM

(SEAL)

Deputy. I HEREBY CERTIFY that the above and foregoing resolution was passed by the Council of the said City of San Diego, at the time and by the vote, above stated.

FRED W. SICK (SEAL) City Clerk of the City of San Diego, California By AUGUST M. WADSTROM

Deputy.

RESOLUTION NO. 71488

RESOLUTION DETERMINING THAT THE PROPOSED ASSESSMENT FOR THE IMPROVEMENT OF A PORTION OF ESTUDILLO STREET, IN THE CITY OF SAN DIEGO, WILL NOT EXCEED THE LIMITATIONS OF THE SPECIAL ASSESSMENT INVESTIGATION, LIMITATION AND MAJORTY PROTEST ACT OF 1931 AND AMENDMENTS THERETO.

WHEREAS, the City Engineer of the City of San Diego, California, did on the 1st day of April, 1940, file with the Clerk of the Council of said City a written report on the proposed improvement of ESTUDILLO STREET, within the limits and as particularly described in Resolution No. 70259, adopted by the Council of said City November 8, 1939, in conformity with the provisions of the Special Assessment Investigation, Limitation and Majority Protest Act of 1931 and amendments thereto; and

WHEREAS, all investigations and reports provided for by said Act in connection with the said proposed improvement have been completed. NOW THEREFORE

with the said proposed improvement have been completed; NOW, THEREFORE, BE IT RESOLVED, by the Council of the City of San Diego, as follows:

That the proposed assessment for the improvement of ESTUDILLO STREET, within the limits and as particularly described in said Resolution No. 70259, will not exceed the limitations of the Special Assessment Investigation, Limitation and Majority Protest Act of 1931 and amendments thereto.

BE IT FURTHER RESOLVED that the City Engineer is hereby authorized and directed to prepare the necessary plans and specifications for the grading of ESTUDILLO STREET, in said City, within the limits and as particularly described in said Resolution No. 70259.

Passed and adopted by the said Council of the said City of San Diego, California,

this 28th day of May, 1940, by the following vote, to-wit: YEAS-Councilmen: Simpson, Weggenman, Housh. Fish, Knox, Flowers and Mayor Benbough

NAYS-Councilmen: None ABSENT-Councilmen: None

ATTEST: P.J.BENBOUGH

Mayor of the City of San Diego, California

FRED W. SICK

ty Clerk of the City of San Diego, California

(SEAL)

City Clerk of the City of San Diego, California
By AUGUST M. WADSTROM

Deputy.

I HEREBY CERTIFY that the above and foregoing resolution was passed by the Council of the said City of San Diego, at the time and by the vote, above stated.

(SEAL)

FRED W. SICK
City Clerk of the City of San Diego, California
By AUGUST M. WADSTROM

Deputy.

R ESOLUTION NO. 71489
RELATING TO PROPOSED ASSESSMENT FOR IMPROVEMENTS IN
PORTIONS OF THE ALLEY IN BLOCK 72, OCEAN BEACH: NEWPORT AVENUE, AND PUBLIC RIGHT OF WAY.

BE IT RESOLVED by the Council of the City of San Diego, California, that it contemplates the passage of a resolution of intention to make certain improvements for which an assessment will be levied, and that it is hereby determined as follows:

l. That the proposed improvement consists of the grading, paving and otherwise improving of the southeasterly and northwesterly ALLEY IN BLOCK 72, OCEAN BEACH, between the northwesterly line of Bacon Street and the southeasterly line of the northeasterly and southwesterly alley in said Block 72; NEWPORT AVENUE, between the northeasterly prolongation of the northwesterly line of Lot 38 and the northeasterly prolongation of the northwesterly line of Lot 40, said Block 72; and PUBLIC RIGHT OF WAY over Lot 39, Block 72, Ocean Beach, in the City of San Diego, California.

2. That the boundary of the proposed district of lands to be assessed to pay the costs and expenses of said contemplated improvement is shown upon that certain plat on file in the office of the City Clerk of said City under Document No. 320459. Reference is hereby

made to said plat for a particular description of such district.

3. That said proposed improvement and said proposed assessment is to be done and made under the provisions of that certain act of the legislature of California commonly known and designated as the "Improvement Act of 1911" (Statutes of 1911, p. 730), and amend

4. That, after considering the preliminary report of the City Engineer thereon and having determined the above matters, the initial view of this Council is that the said contemplated improvement is one in which the probable assessments will not exceed the limitations set up by the "Special Assessment, Investigation, Limitation and Majority Protest Act of 1931".

BE IT FURTHER RESOLVED, that the City Clerk of said City of San Diego be, and he is hereby authorized and directed to mail, prepaid, post cards, each with an addressed reply post card attached thereto, with the return postage thereon guaranteed, giving notice of said contemplated action, by addressing and mailing said cards to each person to whom land in the proposed assessment district is assessed on the last equalized County Assessment Roll at his address as shown upon such roll, and to any person, whether owner in fee or having a lien upon, or legal or equitable interest in any land within said proposed district, who has filed his name and address and the designation of the land in which he is interested with the said City Clerk. Said return post card as sent out shall be addressed to the City Clerk of San Diego; said Clerk shall file his affidavit of mailing such notices and must include therein a list of the names and addresses to whom such notices were sent, all in manner and form as provided by law.

Passed and adopted by the said Council of the said City of San Diego, California,

this 28th day of May, 1940, by the following vote, to wit:

YEAS-Councilmen: Simpson, Weggenman, Housh, Fish, Knox, Flowers and Mayor Benbough NAYS-Councilmen: None

ABSENT-Councilmen: None

ATTEST: P.J.BENBOUGH

Mayor of the City of San Diego, California

FRED W. SICK

City Clerk of the City of San Diego, California

By AUGUST M. WADSTROM

(SEAL)

I HEREBY CERTIFY that the above and foregoing resolution was passed by the Council of the said City of San Diego, at the time and by the vote, above stated.

FRED W. SICK (SEAL) City Clerk of the City of San Diego, California

By AUGUST M. WADSTROM

RESOLUTION NO. 71490 RESOLUTION DIRECTING THE WORK TO BE DONE UNDER THE DIRECTION OF THE CITY ENGINEER - ORANGE AVENUE.

WHEREAS, the Council of the City of San Diego did, on the 9th day of April, 1940, pass its Resolution of Intention No. 71163 to order certain work to be done and improvement to be made in ORANGE AVENUE, which Resolution of Intention is hereby expressly referred to for further particulars, and said Council did thereafter on the 28th day of May, 1940; duly pass its Resolution Ordering Work No. 71482 ordering said work to be done and said improvement to be made in said Orange Avenue, which said Resolution Ordering Work is also hereby referred to for further particulars; and
WHEREAS, said Council desires that said work be done under the direction of the

City Engineer of said City; NOW, THEREFORE,

BE IT RESOLVED by the Council of the City of San Diego, as follows: That said Council does hereby direct that the aforesaid work shall be done under the direction of the City Engineer of said City, and the materials used shall comply with said specifications and be to the satisfaction of said City Engineer, instead of the Superintendent of Streets of said City.

Passed and adopted by the said Council of the said City of San Diego, California, this 28th day of May, 1940, by the following vote, to-wit:

YEAS-Councilmen: Simpson, Weggenman, Housh, Fish, Knox, Flowers and Mayor Benbough

NAYS-Councilmen: None ABSENT-Councilmen: None

ATTEST: P.J.BENBOUGH Mayor of the City of San Diego, California FRED W. SICK (SEAL) City Clerk of the City of San Diego, California BYAUGUST M. WADSTROM

I HEREBY CERTIFY that the above and foregoing resolution was passed by the Council of the said City of San Diego, at the time and by the vote, above stated.

(SEAL)

FRED W. SICK City Clerk of the City of San Diego, California By AUGUST M. WADSTROM

Deputy.

RESOLUTION NO. 71491 RESOLUTION DIRECTING THE ASSESSMENT TO BE MADE AND SIGNED BY THE CITY ENGINEER - ORANGE AVENUE.

WHEREAS, the Council of the City of San Diego, did on the 9th day of April, 1940, pass Resolution of Intention No. 71163, ordering certain work and improvements to be made in pursuance of proceedings taken under the "Improvement Act of 1911" and which are described in said Resolution of Intention, reference to said Resolution being hereby expressly made for further particulars; and

WHEREAS, said Council desires that the assessment hereafter to be made in the pro-

ceeding shall be made and signed by the City Engineer; NOW, THEREFORE,

BE IT RESOLVED by the Council of the City of San Diego, as follows: That the assessment hereafter to be made, covering cost and expenses of the work to be done and improvement to be made, as described in said Resolution of Intention No.71163 shall be made and signed by the City Engineer instead of by the Superintendent of Streets of

said City. Passed and adopted by the said Council of the said City of San Diego, California, this 28th day of May 1, 1940, by the following vote, to-wit: YEAS-Councilmen: Simpson, Weggenman, Housh, Fish, Knox, Flowers and Mayor Benbough NAYS-Councilmen: None

ABSENT-Councilmen: None

ATTEST: P.J.BENBOUGH Mayor of the City of San Diego, California FRED W. SICK City Clerk of the City of San Diego, California By AUGUST M. WADSTROM

(SEAL)

I HEREBY CERTIFY that the above and foregoing resolution was passed by the Council of the said City of San Diego, at the time and by the vote, above stated. FRED W. SICK

(SEAL)

City Clerk of the City of San Diego, California By AUGUST M. WADSTROM

Deputy.

RESOLUTION NO. 71492 BE IT RESOLVED by the Council of the City of San Diego, as follows: That the City Engineer is hereby directed to furnish the Council with a diagram of the property affected and benefited by the work and improvement on The Alley in Block 55, University Heights, as particularly described in Resolution of Intention No. 70635 and to be assessed to pay the expenses thereof.

RESOLUTION NO. 71493 ALLEY IN BLOCK B, ALTADENA AND A PORTION OF THORN STREET. WHEREAS, the Council of the City of San Diego proposes to adopt a resolution of intention under the improvement Act of 1911, Stat. 1911, p. 730, and amendments thereto, for the grading, paving and construction of curb on the ALLEY IN BLOCK "B" ALTADENA, between the north line of Thorn Street and the south line of Upas Street; and THORN STREET, between a line parallel to and distant 5 feet westerly from the southerly prolongation of the west line of said Alley in Block B, and a line parallel to and distant 5 feet easterly from the southerly prolongation of the east line of said Alley in Block B, in the City of San Diego, California; and

WHEREAS, the Council of the City of San Diego, pursuant to the authority vested in them by the provisions of the Improvement Act of 1911, and amendments thereto, will invite sealed proposals or bids for doing all of the work hereinbefore described, within said above

described limits; NOW, THEREFORE,

BE IT RÉSOLVÉD by the Council of the City of San Diego, as follows: That in connection with said work and in accordance with the provisions of Art. XII of the Charter of the City of San Diego, this Council does hereby ascertain and declare that the prevailing rate of per diem wages paid by private employers in the City of San Diego for the same quality of service for a day of eight (8) hours for each craft, laborer, type of workman or mechanic needed to execute said work is as follows:

		
	Per 8 hour day	Per hour
Asphalt raker	\$ 5.00	\$ 0.625
Asphalt spreader	5. 00	0.625
Auto mechanic	6.00	0.75
**		0.75
Backfill machine operator	6.00	0.75
Blacksmith	6.00	°•75
Blademan	6.00	0.75
Bricklayer	12.00	1.50 0.875
Bricklayer tender	7.00	0.875
Bulldozer operator	6.00	0.75
Bulldozer operator over 50 HP	10.00	1.25
Carpenter	, 8 .00	1.00
Caulker	6.00	0.75
Cement finisher	10.00	1.25
Clerk	6.00	o . 75
Compressor operator	10.00	1.25
Concrete mixerman	7.00	0.875
Concrete spreader	5.00	0.625
Concrete tamper	5.00	0.625
Crane operator	9.00	1.125
Driller	7.00	0.875
	6.00	
Drill sharpener		0.75
Electrician	10.00	1.25
Engineer, hoisting	10.00	1.25
Engineer, asphalt plant	10.00	1.25
Finish machine operator	6.00	°•75
Form setter	6.00	0.75
Jackhammer man	7.00	0.875
Kettleman, asphalt or lead	6.00	0.75
Laborer, common	, 5 . 00	0.625
Materialman	6.00	0.75
Pipelayer	6.00	0.75
Plumber	10.00	1.25
Powderman	6.00	0.75
Pumpman	6.00	0.75
Reinforcing steel worker	10.00	1.25
Road grader operator	6.00	0.75
Roller operator	10.00	1.25
Shovel operator, 1 yard and over	10.00	1.25
Shovel operator, less than 1 yard	8.00	1.00
Shovel fireman and watchman	7.00	0.875
Shovel oiler	6.00	0.75
Teamster		
	5.00 10.00	0.625
Tractor operator, over 50 HP		1.25
Tractor operator, 50 HP and under	6.00	0.75
Timekeeper	6.00	9.75
Trenching machine operator	10.00	1.25
Truck driver, 15,500 lbs and under	5·44 ·	0.68
Truck driver, over 15,500 lbs	. 6.00	0.75
Watchman	5.00	0.625
Welder	11.00	1.375
Skilled labor not above listed	8.00	1.00
Legal holidays including Sundays an	d Saturdays where crafts work	ra five da

Legal holidays, including Sundays and Saturdays where crafts work a five day week and other overtime when permitted by law, to be paid for at the rate of time and one half.

The foregoing schedule of prevailing rates of per diem wages and rates for overtime and legal holidays, is based, unless otherwise specified, upon a working day of eight hours. In the exent that laborers, workmen and mechanics are employed less than eight hours per day, or other basis specified, the per diem wages shall be deemed to be that fraction of the foregoing rates that the number of hours of employement bears to eight hours, or other basis specified.

Passed and adopted by the said Council of the said City of San Diego, California, this 28th day of May, 1940, by the following vote, to-wit:

NAYS-Councilmen: None ABSENT-Councilmen: None

ATTEST: P.J.BENBOUGH

Mayor of the City of San Diego, California

FRED W. SICK

(SEAL) City Clerk of the City of San Diego, California

YEAS-Councilmen: Simpson, Weggenman, Housh, Fish, Knox, Flowers and Wayor Benbough

By AUGUST M. WADSTROM

Deputy.

I HEREBY CERTIFY that the above and foregoing resolution was passed by the Council of the said City of San Diego, at the time and by the vote, above stated.

(SEAL) FRED W. SICK

City Clerk of the City of San Diego, California By AUGUST M. WADSTROM

Deputy.

RESOLUTION NO. 71494

BE IT RESOLVED by the Council of the City of San Diego, as follows:

That the deed of S.I.Mellinger, executed in favor of the City of San Diego, bearing date May 21, 1940, conveying to said City an easement and right of way for sewer purposes through, along and across the westerly 4 feet of Lot 27, in Block 2 of Logan Heights, according to the Map thereof No. 1116, filed in the office of the County Recorder of San Diego County, California, be, and the same is hereby accepted on the conditions therein expressed;

And the City Clerk of said City is hereby authorized and directed to file the said deed of record in the office of the County Recorder of San Diego County, California, together with a certified copy of this resolution.

R E S O L U T I O N NO. 71495 SPECIAL ASSESSMENT PROCEEDINGS FOR THE IMPROVEMENT OF PORTIONS OF ELIZABETH STREET AND OCEAN VIEW BOULEVARD.

WHEREAS, this Council did by its Resolution No. 71170, do and determine all the things required by Sections 2 and 13 of the "Special Assessment Investigation, Limitation and Majority Protest Act of 1931"; and

WHEREAS, the owners of more than fifteen per cent of the area of the proposed assessment district, as described in said Resolution No. 71170, did by their return post cards demand the investigation provided for by said Act; NOW, THEREFORE,

BE IT RESOLVED by this Council that it be, and it is hereby determined that the owners of more than fifteen per cent of the area of said assessment district by their return

post cards did demand the making of the investigation as provided by said Act.

BE IT FURTHER RESOLVED that the City Engineer of said City be, and he is hereby authorized and directed to prepare a written report upon the proposed improvement of ELIZA-BETH STREET, between the north line of T Street and the south line of Ocean View Boulevard; and OCEAN VIEW BOULEVARD, between the northerly prolongation of the east line and west line of Elizabeth Street, in the City of San Diego, California, which report shall contain, in addition to the matters mentioned in Section 2 of said Act, the following information, to-

A. Map, plat or diagram showing:

1. The nature, location and extent of the improvement. Each separate lot or parcel of land to be assessed.

B. The total estimated improvement cost:

1. Incidental expenses to be separately shown.

2. Cost of each class of construction must be separately shown. C. Assessed value as per latest equalized County Assessment Roll.

1. Of each parcel to be assessed.

The total assessed value of lands to be assessed.

D. The total assessed value of improvements within the district.

said Act. F. The true value of each parcel of the lands to be assessed. G. The per parcel, and the total outstanding special assessments (exclusive of

E. Total true value of all lands to be assessed, determined as per Section 2 of

interest and penalties); showing: 1. Direct special assessments (as under 1911 Street Act).

2. Unpaid, levied advalorem special assessments. H. Unlevied advalorem special assessments which will be levied upon each parcel of land to be assessed to pay principal of bonds theretofore issued.

1. Estimated on each parcel of land to be assessed. 2. Total estimated amount of such special assessments upon all the lands to be assessed. Said estimates to be proportioned according to the assessed value on said last equalized assessment roll, and also proportioned according to zones (if any), and the per-

centages of such zones. I. Estimated direct and advalorem special assessments in all proceedings in which

a resolution ordering work has been adopted, but assessment unlevied, showing: 1. Such estimates against each parcel of land to be assessed.

2. Total upon all the parcels of land to be assessed. The advalorem assessments to be computed in the manner provided in paragraph (i) of Section 3 of said Limitation Act.

> J. Estimated assessments to be levied in this proceeding as follows: 1. Estimated assessments upon each parcel of land to be assessed.

2. Total assessment to be levied upon all the lands to be assessed. K. Serial bonds to be issued to represent assessments of \$25.00 or over.

1. Number of years to run. 2. Actual rate of interest.

The full report to be made in conformity with the provisions of the "Special Assessment Investigation, Limitation and Majority Protest Act of 1931," and particularly with

Section 3 thereof, and delivered to the Council. Passed and adopted by the said Council of the said City of San Diego, California, this 28th day of May, 1940, by the following vote, to-wit:

YEAS-Councilmen: Simpson, Weggenman, Housh, Fish, Knox, Flowers and Mayor Benbough

NAYS-Councilmen: None ABSENT-Councilmen: None

ATTEST: P.J.BENBOUGH Mayor of the City of San Diego, California FRED W. SICK

(SEAL)

City Clerk of the City of San Diego, California By AUGUST M. WADSTROM Deputy.

I HEREBY CERTIFY that the above and foregoing resolution was passed by the Council of the said City of San Diego, at the time and by the vote, above stated. FRED W. SICK

(SEAL)

Chty Clerk of the City of San Diego, California By AUGUST M. WADSTROM

Deputy.

RESOLUTION NO. 71496

BE IT RESOLVED by the Council of the City of San Diego, as follows: That a majority of the members of the Chty Council be, and they are hereby authorized to execute for and on behalf of the City of San Diego that certain right of way agreement for a County highway for the relocation or realignment of certain portions of County Road A-35, Road Survey 814, across certain lands owned by The City of San Diego below elevation 395 U.S.G.S., which is the City's Hodges Reservoir, contour 195, a copy of which said right of way agreement is on file in the office of the City Clerk bearing Document No.320526. Approved as to form by: H.B.DANIEL

R E S O L U T I O N NO. 71497

BE IT RESOLVED by the Council of the City of San Diego, as follows:

That a majority of the members of the City Council be, and they are hereby authorized to execute for and on behalf of the City of San Diego that certain agreement, a copy of which is on file in the office of the City Clerk bearing Document No. 320527, whereby the County of San Diego is granted the right to go upon certain land owned by the City of San Diego located below elevation 395 U.S.G.S., which is Hodges Reservoir, contour 195, in connection with the widening, straightening and deepening of the creek channel passing under highway bridge 155 located at Engineers Station 195 to of the Relocation of San Diego County Highway Commission Route 3, Division 1, for purposes of flood control and protection of abut ments of said highway bridge. Approved as to form by: H.B.DANIEL

RESOLUTION NO. 71498 BE IT RESOLVED by the Council of the City of San Diego, as follows: That the Purchasing Agent of the City of San Diego be, and he is hereby authorized and directed to advertise for sealed proposals or bids for furnishing The City of San Diego with 600 Tons (more or less) rock for concrete aggregate passing 22" ring and retained

on la" ring.

```
450 Tons (more or less) rock for concrete aggregate passing la" ring and retained
on 3/4" ring.
          3\overline{3}0 Tons (more or less) rock passing 3/4" ring and retained on 3 mesh sieve.
          850 Tons (more or less) rock passing 3 mesh sieve.
in accordance with Notice to Bidders, Specifications, Bidding Instructions and Requirements,
on file in the office of the City Clerk bearing Document No. 320587.
Approved as to form: H.B.DANIEL
                              RESOLUTION NO. 71499
          BE IT RESOLVED by the Council of the City of San Diego, as follows:
          That the Purchasing Agent of the City of San Diego be, and he is hereby authorized
and directed to advertise for sealed proposals or bids for furnishing the City of San Diego
with
          25 Tons 1" square bars - 30 to 40 foot lengths
                 1" round bars - standard lengths as ordered
          25 " 3/4" round bars - 30 to 40 foot lengths
in accordance with specifications and Notice to Bidders on file in the office of the City
Clerk, and bearing Document No. 320590.
Approved as to form: H.B.DANIEL
                              RESOLUTION
                                                    NO. 71500
          WHEREAS, the property commonly known as "U.S.Grant's Hill", in the City of San
Diego, at the northeast corner of Twenty-sixth and "J" Streets, legally described as follows,
to-wit:
          Lots A,N and T, in Block 40, of U.S.Grant's Hill Subdivision, according
          to Map thereof No. 1020, filed in the office of the County Recorder of
          San Diego County, December 22, 1906,
is considered one of the outstanding view points in the City of San Diego; and
          WHEREAS, it is the desire of the City of San Diego to acquire said property for
dedication as a public park for the use and benefit of all the inhabitants of the City of
San Diego; and
          WHEREAS, the owners thereof have given said City an option to purchase the same
for the sum of Twenty-five Hundred Dollars ($2,500.00) net to said owners, which option must
be exercised on or before the 15th day of July, 1940, and which option is on file in the office of the City Clerk as Document No. 320510, reference to which is hereby made for fur-
ther particulars; and
          WHEREAS, the assessed valuation of said property, as determined by the County
Auditor and Controller of the County of San Diego is in excess of said sum of Twenty-five
Hundred Dollars ($2,500.00); and
          WHEREAS, the City Manager recommends the acceptance of said option and the purchase
of said property in accordance with the terms therein; NOW, THEREFORE,
          BE IT RESOLVED by the Council of the City of San Diego, as follows:
          That the City Manager be, and he is hereby authorized and directed to accept said
option on behalf of the City of San Diego, and to make provision for the purchase of said
property by said City in accordance with the terms therein.
Presented by: F.A.RHODES
Approved as to form by: JAMES J. BRECKENRIDGE
          Passed and adopted by the said Council of the said City of San Diego, California,
this 28th day of May, 1940, by the following vote, to-wit:
YEAS-Councilmen: Simpson, Weggenman, Housh, Knox, Flowers and Mayor Benbough
NAYS-Councilman: Fish
ABSENT-Councilmen: None
                                                        ATTEST: P.J.BENBOUGH
                                             Mayor of the City of San Diego, California
                                                        FRED W. SICK
(SEAL)
                                         City Clerk of the City of San Diego, California
                                                        By AUGUST M. WADSTROM
                                                                              Deputy.
          I HEREBY CERTIFY that the above and foregoing resolution was passed by the Coun-
cil of the said City of San Diego, at the time and by the vote, above stated.
                                                        FRED W. SICK
(SEAL)
                                         City Clerk of the City of San Diego, California
                                                        By AUGUST M. WADSTROM
                                                                              Deputy.
                              RESOLUTION NO. 71501
          WHEREAS, the City Employees' Retirement Fund of the City of San Diego is the owner
of 1915 7% Street Improvement Bonds of the City of Oceanside, California, designated as
Series Numbers N, O, R and S, and that on or about the 1st day of January, 193
                                                                                  , the City
of Oceanside failed, refused and neglected to make further payments of any of the interest
due on said bonds, and has ever since said date failed, refused and neglected to appropriate
sufficient moneys with which to retire the said bonds on their maturity date; that the ass-
essed valuation of the lands on which said bonds are a lien is as follows:
                               $90,145.00;
          Series N -
                                14,210.00;
16,500.00;
7,180.00;
          Series 0 -
          Series R -
          Series S -
that the liens outstanding and unpaid against the parcels of land within said series, in-
cluding taxes, amount to the following sums:
                               $115,684.00;
          Series N -
                                 11,516.38;
          Series 0 -
          Series R -
                                 19,970.80;
                                  4,957.50;
          Series S -
that a number of the parcels of land obligated for the payment of said bonds are impressed
```

Series 0 - 11,516.38;
Series R - 19,970.80;
Series S - 4,957.50;
that a number of the parcels of land obligated for the payment of said bonds are impressed with overlapping assessments, and that the City of Oceanside has never maintained sufficient moneys in each of said series to liquidate the outstanding matured bonds, together with interest thereon now held by the City Employees' Retirement Fund; that in order to secure the return or sale of said bonds to the City of Oceanside, the City of Oceanside has agreed to pay to the City Employees' Retirement Fund the sum of 23 cents on each dollars worth of bonds in Series N; 31 cents on each dollars worth of bonds in Series R; and 50 cents on each dollars worth of bonds in Series S; and WHEREAS, this Council is of the opinion that it is to the best interests of the City Employees' Retirement Fund to dispose of all of the above described bonds now held by it to the City of Oceanside, for the amounts of said offer above set forth; NOW, THEREFORE, BE IT RESOLVED by the Council of the City of San Diego, as follows:

That the Board of Administration of the City Employees' Retirement Fund of the City of San Diego be and they are hereby authorized and empowered to convey to the said

```
City of Oceanside the above described bonds for the amounts hereinabove set forth.
          Passed and adopted by the said Council of the said City of San Diego, California,
this 28th day of May, 1940, by the following vote, to-wit:
YEAS-Councilmen: Simpson, Weggenman, Housh, Fish, Knox, Flowers and Mayor Benbough
MAYS-Councilmen: None
ABSENT-Councilmen: None
                                                        ATTEST: P.J.BENBOUGH
                                              Mayor of the City of San Diego, California FRED W. SICK
(SEAL)
                                         City Clerk of the City of San Diego, California
                                                        By AUGUST M. WADSTROM
                                                                              Deputy.
          I HEREBY CERTIFY that the above and foregoing resolution was passed by the Coun-
cil of the said City of San Diego, at the time and by the vote, above stated.
```

FRED W. SICK (SEAL) City Clerk of the City of San Diego, California

essed valuation of the lands on which said bonds are a lien is as follows:

By AUGUST M. WADSTROM

Deputy.

RESOLUTION NO. 71502 THAT WHEREAS, the Police Relief and Pension Fund of the City of San Diego is the owner of 1915 7% Street Improvement Bonds of the City of Oceanside, California, designated as Series Numbers T and W, and that on or about the 1st day of January, 1938, the City of Oceanside failed, refused and neglected to make further payments of any of the interest due on said bonds, and has ever since said date failed, refused and neglected to appropriate sufficient moneys with which to retire the said bonds on their maturity date; that the ass-

> \$ 55,425.00; 26,850.00; Series T -Series W -

that the liens outstanding and unpaid against the parcels of land within said series, including taxes, amount to the following sums:

Series T - \$118,424.75;

Series W -61,012.13;

that a number of the parcels of land obligated for the payment of said bonds are impressed with overlapping assessments, and that the City of Oceanside has never maintained sufficient moneys in each of said series to liquidate the outstanding matured bonds, together with interest thereon now held by the Police Relief and Pension Fund; that in order to secure the return or sale of said bonds to the City of Oceanside, the City of Oceanside has agreed to pay to the Police Relief and Pension Fund the sum of 25 cents on each dollars worth of bonds in Series T and 18.7 cents on each dollars worth of bonds in Series W; and

WHEREAS, this Council is of the opinion that it is to the best interests of the Police Relief and Pension Fund to dispose of all of the above described bonds now held by it to the City of Oceanside, for the amounts of said offer above set forth; NOW, THEREFORE, BE IT RESOLVED by the Council of the City of San Diego, as follows:

That the Board of Trustees of the Police Relief and Pension Fund of the City of

San Diego be, and they are hereby authorized and empowered to convey to the said City of Oceanside the above described bonds for the amounts hereinabove set forth.

Passed and adopted by the said Council of the said City of San Diego, California, this 28th day of May, 1940, by the following vote, to-wit:

YEAS-Councilmen: Simpson, Weggenman, Housh, Fish, Knox, Flowers and Mayor Benbough NAYS-Councilmen: None

ABSENT-Councilmen: None

ATTEST: P.J.BENBOUGH Mayor of the City of San Diego, California FRED W. SICK City Clerk of the City of San Diego, California By AUGUST M. WADSTROM

(SEAL)

Deputy. I HEREBY CERTIFY that the above and foregoing resolution was passed by the Council of the said City of San Diego, at the time and by the vote, above stated.

(SEAL)

FRED W. SICK City Clerk of the City of San Diego, California By AUGUST M. WADSTROM

Deputy.

RESOLUTION NO. 71503 WHEREAS, in connection with the plans being formulated by the Army Engineers for

the location of the flood control channel of the San Diego River from the vicinity of Presidio Hill to the ocean it is desirable for the City to acquire at this time the title to taxdeeded lands required for said channel; NOW, THEREFORE, BE IT RESOLVED by the Council of the City of San Diego, as follows:

That the City Manager be, and he is hereby authorized to negotiate for and acquire tax deeds to 281 lots of subdivided lands, 357 acres of unsubdivided land, and 62 fractional acre parcels of land needed for the purpose hereinabove stated, provided the same can be secured at a total cost of approximately \$1000.00.

BE IT FURTHER RESOLVED, that the Funds necessary for such purchase shall be taken out of the funds heretofore provided by Ordinance No. 1775 (New Series) of the ordinances of The City of San Diego.

Approved as to form by: H.B.DANIEL

Passed and adopted by the said Council of the said City of San Diego, California, this 28th day of May, 1940, by the following vote, to-wit: YEAS-Councilmen: Simpson, Weggenman, Housh, Fish, Knox, Flowers and Mayor Benbough

NAYS-Councilmen: None ABSENT-Councilmen: None

> ATTEST: P.J.BENBOUGH Mayor of the City of San Diego, California FRED W. SICK City Clerk of the City of San Diego, California By AUGUST M. WADSTROM

(SEAL)

Deputy. I HEREBY CERTIFY that the above and foregoing resolution was passed by the Council of the said City of San Diego, at the time and by the vote, above stated.

FRED W. SICK

City Clerk of the City of San Diego, California (SEAL) By AUGUST M. WADSTROM

Deputy.

I HEREBY CERTIFY that the above and foregoing is a full, true and correct copy of Resolutions Nos. 71468 to 71503 inclusive of the Resolutions of the City of San Diego, California, as passed and adopted by the Council of said Cityon the 28th day of May, 1940.

FRED W. SICK

City Clerk of the City of San Diego, California

By Kelen M. Willig Deputy.

RESOLUT ION NO. 71504

BE IT RESOLVED by the Council of the City of San Diego, as follows:

The recommendation of the Civil Service Commission on the schedule of compensation in the classified service for the fiscal year 1940-1941, filed as Document No.320571, be and it is hereby adopted. The City Attorney is hereby authorized and directed to prepare an ordinance establishing a schedule of compensation in accordance with said recommendation.

RESOLUTION NO. 71505
BE IT RESOLVED by the Council of the City of San Diego, as follows:
The City Attorney is hereby authorized and directed to prepare an ordinance establishing a schedule of compensation in the unclassified service for the fiscal year 1940-1941, covering the same employees and the same minimum and maximum salaries as Ordinance No. 1607 New Series; except that the Budget Officer shall have a minimum of \$150.00 per month and a maximum of \$200.00 per month.

RESOLUTION NO. 71506
BE IT RESOLVED by the Council of the City of San Diego, as follows:
The City Attorney is hereby authorized and directed to prepare an ordinance establishing a schedule of compensation in the unclassified service for the fiscal year 1940-1941, covering the same employees and the same minimum and maximum salaries as Ordinance No. 1605 New Series and Ordinance No. 1606 New Series.

RESOLVED by the Council of the City of San Diego, as follows:

The general budget estimate for the fiscal year 1940-1941, is hereby referred back to the City Manager to make the suggested cuts in operating expenses that he can.

The City Manager is requested to present to the Council a budget summary, showing salaries, maintenance & support and outlay items in comparison with 1939-40; also showing the salary increases due to automatic increases, reclassifications, new personnel, and decreases in salary.

I HEREBY CERTIFY that the above and foregoing is a full, true and correct copy of Resolutions Nos. 71504 to 71507 inclusive of the Resolutions of the City of San Diego, California, as passed and adopted by the Council of said City on the 31st day of May, 1940.

FRED W. SICK

(SEAL)

City Clerk of the City of San Diego, California

By Melan M. Willia Deputy.

RESOLUTION NO. 71508

BE IT RESOLVED by the Council of the City of San Diego, as follows:
That the protest of Mrs. Elizabeth Eichler filed in the office of the City Clerk on May 21, 1940 under Document No. 320447, the protest of Martha C. Potter filed in the office of the City Clerk on May 28, 1940 under Document No. 320595, the protest of S. Long filed in the office of the City Clerk on May 31, 1940, under Document No. 320656, and the verbal protest of Angus W. Boyd, against the Engineer's estimate on the cost for the proposed work of improving Monroe Avenue between the east line of 30th Street and the west line of Ohio Street, and Ohio Street between the south line of Madison Avenue and the westerly prolongation of the south line of Tract 3, Partition Map of the East Half. of Pueblo Lot G, be and they are hereby denied, and all other protests are hereby denied.

R E S O L U T I O N NO. 71509

BE IT RESOLVED by the Council of the City of San Diego, as follows:

That the verbal protest of Marion L. Gillett, against the Engineer's estimate on the cost for the proposed work of improving the alley in Block 8 Subdivision of Lots 20 to 50, Block N Teralta, between the north line of Polk Avenue and the south line of Orange Avenue, be and it is hereby denied, and all other protests are hereby denied.

R E S O L U T I O N NO. 71510 CONFIRMING THE CITY ENGINEER'S ASSESSMENT NO. 1689 FOR WORK UPON THE ALLEY IN BLOCK 53, UNIVERSITY HEIGHTS IN THE CITY OF SAN DIEGO, CALIFORNIA, UNDER RESOLUTION OF INTENTION NO. 69806.

Notice of the time and place fixed for the hearing of appeals in the matter of Assessment No. 1689, made by the City Engineer of said City to cover the cost and expenses of the work done upon the Alley in Block 53, University Heights in said City, under Resolution of Intention No. 69806, adopted by the Council on the 15th day of August, 1939, having been duly given and made in the manner required by law, and the legal time for filing such appeals and the time fixed for hearing thereon having passed and elapsed, and no appeals in the matter of said assessment having been filed, and the Council being satisfied with the correctness of said assessment; NOW, THEREFORE,

BE IT RESOLVED by the Council of the City of San Diego, that the said Assessment No. 1689 of the said City Engineer made to cover the cost and expenses of the work done upon the Alley in Block 53, University Heights within the limits as described in said Resolution of Intention No. 69806, be, and the same is hereby approved and confirmed, and the City Engineer is hereby authorized to attach his warrant thereto and record the same in the manner and form required by law. Said warrant shall bear date of this order.

R E S O L U T I O N NO. 71511

BE IT RESOLVED by the Council of the City of San Diego, as follows:

That the appeal of Kathrien C. Fensky, filed in the office of the City Clerk June
4, 1940, under Document No. 320722, from the City Engineer's Assessment No. 1690, made to
cover the work done upon the Alley in Block 174 University Heights and Lincoln Avenue, in

said City, under Resolution of Intention No. 70111, adopted by the Council October 10,1939, be, and the said appeal, and all other appeals, is hereby overruled and denied;

And the City Engineer's said Assessment No. 1690 is hereby confirmed and approved and the City Engineer of said City is hereby authorized and directed to attach his warrant thereto and record and issue the same in the manner and form provided by law. Said warrant shall bear date of this order.

RESOLVED by the Council of the City of San Diego, as follows:

Permission is hereby granted to Clarence W. Benson, 4423 Alabama Street, to erect a single-family residence on Lot 8 Crown Point, with a side yard of five feet, a rear yard of sixteen feet and a lot coverage of 40 per cent.

Variance to the restrictions of Section 8a of Ordinance No. 8924, as amended, be and it is hereby granted on the property mentioned above.

RESOLVED by the Council of the City of San Diego, as follows:

Permission is hereby granted to Russell B. Wolfe, 4141 El Cajon Boulevard, to construct a garage on the north forty feet of the south eighty feet of Lot 22 Granada Tract, with a side yard of one foot, and ten feet from the rear of the residence, with a lot coverage of fifty per cent.

Wariance to the restrictions of Section 8a of Ordinance No. 8924 as amended, be and it is hereby granted on the property mentioned above.

R E S O L U T I O N NO. 71514

BE IT RESOLVED by the Council of the City of San Diego, as follows:

The petition of Emma Miller, 4630 Mission Avenue, for permission to conduct a 6unit auto court on Lots 15 & 16 Block 155, University Heights, contained in Document No.
320672, be and it is hereby denied.

RESOLUTION NO. 71515

BE IT RESOLVED by the Council of the City of San Diego, as follows:

Permission is hereby granted to M.O.Medina, 438 Rosecrans Street, to erect a single family residence on the south half of Lot 1 Block 166, La Playa, not closer to the property line on San Elijo Street than thirteen feet.

The provisions of Setback ordinance No. 12321 be and they are hereby suspended on the property mentioned above.

R E S O L U T I O N NO. 71516

BE IT RESOLVED by the Council of the City of San Diego, as follows:
The petition for construction of sewers in Blocks J,K and M, Alta Vista Suburb
No. 2 be and it is hereby granted.
The City Engineer is hereby authorized and directed to submit a plat of the district to be assessed for this proposed improvement.

RESOLVED by the Council of the City of San Diego, as follows:

Permission is hereby granted to North Park Seventh-Day Adventist Church, by Floyd C. Corrier, 4433 - 34th Street, to erect a tent, with a seating capacity of about 500, on University Avenue between Boundary and Bancroft Streets, using open type wiring to be installed by a licensed electrician. This permit, covering the period between July 7 and September 7, 1940, is granted on the following conditions: 1. The closing hour shall be 9 o'clock P.M. 2. No loud, disturbing noises shall exist. 3. There shall be no community solicitation. 4. It shall be subject to checking and approval by the Inspection department after erection.

RESOLVED by the Council of the City of San Diego, as follows:
That the City Manager be, and he is hereby authorized and requested to arrange for a one page ad in each, The San Diego Union and The Evening Tribune-Sun annual vacation edition, to be published Wednesday, June 12th, 1940, for the total sum of \$604.80; and authorizing the drawing of a requisition on the Newspaper Item of the Advertising and Publicity Fund of the City of San Diego for the fiscal year 1939-40 upon the presentation of the proper bills.

 $$\rm R$ E S O L U T I O N NO. 71519 BE IT RESOLVED by the Council of the City of San Diego, as follows: The following claims, attached to Transmittal No. 42, of the Administration Building and Grounds Department, are hereby approved and allowed: Claim Date Order Number Net Amount of Claim Claim Number 5/9/40 0495 0496 23.18 28.92 Klauber Wagenheim Company 0446 Sears, Roebuck and Co. 0447 11 0504-0527 33.68 115.50 2.37 Melvin J. Schrock 0448 Otis Elevator Company Hazard Gould Co. Crane Company 0506 0449 0508 0450 0515 36.63 0523 5.15 .57 74.94 Fred C. Silverthorn & Sons, Inc. 0524 Brunswig Drug Company 0525 0526 San Diego Janitor Supply Pacific Chemical Company 0528 Whitney & Company Don Shira - Kelite Products 26.24 W.P.Fuller & Co.

R E S O L U T I O N NO. 71520

BE IT RESOLVED by the Council of the City of San Diego, as follows:
The following claims, attached to Transmittal No. 43, of the Administration Building and Grounds Department, are hereby approved and allowed:

Claim Date Order Number

Net Amount of Claim Claim Number

5/10/40 0494 Jacobson Sign Studio 8.80 0459
" 0498 Western Lumber Company 6.39 0460

.5/10/40	0503	Brunswig Drug Co.	6.16	0461
11	0511	Christopher's Window Shade Co	. 24.23	0462
11	0521	Auto Gear & Supply Co.	1.97	0463 0464
††		Coast Electric Company	1.52	0464
11	0522 0538	S.D.Consolidated Gas &		
		Electric Co.	<u>692.53</u>	0465
		•	\$741.60	•

RESOLUTION NO. 71521 BE IT RESOLVED by the Council of the City of San Diego, as follows: The following claims, attached to Transmittal No. 44 of the Administration Building and Grounds Department, are hereby approved and allowed:

Claim Date	Order Number	N	et Amount of Claim	ı Claim Number
5/29/40	0493-0531-0540-0543-	Western Metal Supply Company	34 . 83	o1+66
11	0509	California Electric Works	1.55	0467
††	0512	Lane Stamp Company	6 . 9į́	0468
ff '	0520	Engineer's Service Company	2.06	0469
11	0529-0539	Fred C. Silverthorn & Sons, In		0476
ff	0530	Crane Company	c. 3.17 9.60	0471
11	0532	San Diego Janitor Supply	3.03	0472
††	0534	Mission Pipe & Supply Co.	12.44	0473
. 11	0535	Electric Supplies Distributing	g	
		Co.	9.58 2.47	0474
77	0541	Harris Seed Co.	2 . 47	0475
††	0542	Pacific Lawn Mower Works	14.32	0476
TT	0544	Otis Elevator Company	115.50	0477
11	0546	San Diego County Garage	4.80	0478
tt	0547	W.E.Rôberts	25.00	0479
!!	0548	County of San Diego -	•	
•		Stores Division	18.54	0480
††	0549	Hercules Oil Company	143.51	0481
<u>11</u> 11	0550	W.P.Fuller & Co.	5.05	0482
	• •		\$412.26	· •

RESOLUTION NO. 71522

BE IT RESOLVED by the Council of the City of San Diego, as follows: Mr. George Stephan is hereby appointed to succeed himself as a member of the City Planning Commission.

R E S O L U T I O N NO. 71523
BE IT RESOLVED by the Council of the City of San Diego, as follows: The City Manager is hereby authorized to have an appraisal made of proposed right of way over property owned by Harry Warburton, for the proposed extension of College Avenue south of El Cajon Boulevard.

R E S O L U T I O N NO. 7152^{14} BE IT RESOLVED by the Council of the City of San Diego, as follows: Councilman Harley E. Knox is hereby appointed as the City's representative to confer with Supervisor Harry Warner, representing the County, in the selection of paintings executed by Charles Reiffel and Charles Fries, heretofore purchased by the City of San Diego and the County of San Diego.

RESOLUTION NO. 71525

BE IT RESOLVED by the Council of the City of San Diego, as follows: That the sum of \$50.00 be and the same is hereby allocated from the Council's Entertainment Item of the Advertising and Publicity Fund of the City of San Diego for the fiscal year 1939-40, for the purpose of aiding in the advertising of the "Birthplace of California" thru the annual Old Town Historical Fiesta to be held June 14th, 15th and 16th, 1940.

RESOLUTION NO. 71526

BE IT RESOLVED by the Council of the City of San Diego, as follows: The City Manager is hereby authorized and requested to make a study of the income derived from the recreational facilities provided on the City's Reservoirs, and a study of methods for improving said facilities.

RESOLUTION NO. 71527

BE IT RESOLVED by the Council of the City of San Diego, as follows: Mayor P.J. Benbough is hereby requested to send a telegram to Mr. Herbert C. Legg! State Administrator of the Works Progress Administration, urging reconsideration of his action on the discontinuance of the W.P.A. music project, sponsored by the San Diego Zoological Society, which was to have presented a series of light operas in the Weggeforth Bowl starting June 19.

> RESOLUTION OF AWARD NO. 71528 ALLEY IN BLOCK F, McFADDEN AND BUXTON'S NORTH PARK AND

ALLEY IN BLOCK 33, PARK VILLAS.

RESOLVED, that the Council of the City of San Diego, California, having in open session on the 28th day of May, 1940, opened, examined and publicly declared all sealed proposals or bids for the following work to be done and improvement to be made in said City. to-wit:

All the street work described in Resolution of Intention No. 71062, adopted by the Council on March 26, 1940, and on file in the office of the City Clerk of said City for the grading and paving of the ALLEY IN BLOCK F, McFADDEN AND BUXTON'S NORTH PARK and ALLEY IN BLOCK 33, PARK VILLAS, in the City of San Diego, California, within the limits and as particularly described in said Resolution of Intention.

For a particular description of the work reference is hereby made to said Resolution of Intention.

The costs and expenses of said work and improvement are to be assessed upon the district which is more particularly described in said Resolution of Intention.

The said Council determined that serial bonds extending over a period ending ning years from the second day of January next succeeding the fifteenth day of the next October

following their date, bearing interest at the rate of six per cent. per annum, shall be issued to represent assessments of twenty-five dollars or more for the expenses of said work and improvement, as provided by the Improvement Act of 1911, and amendments thereto.

For further particulars, reference is hereby made to said Resolution of Intention Said Council hereby rejects all of said proposals or bids, except the next herein mentioned, and hereby awards the contract for said work or improvement to the lowest, regular responsible bidder, to-wit: To V.R.DENNIS, an-individual-doing-business-under-the-firmreme-and-style-of-V-R-DENNIS, an individual doing business under the firm name and style of V-R-DENNIS CONSTRUCTION COMPANY, at the prices named in his bid, for said work, on file in the office of the Clerk of said City of San Diego, to-wit:

Excavation, per cubic yard, \$ 0.60 Preparation of subgrade, per square foot, . . . \$ 0.01
Pavement, per square foot, \$ 0.129
The City Clerk of said City is hereby directed to cause a notice of this award to

be published twice in the San Diego Union, a daily newspaper published and circulated in

said City, and hereby designated for that purpose by said Council.

Passed and adopted by the said Council of the said City of San Diego, California,

this 4th day of June, 1940, by the following vote, to-wit: YEAS-Councilmen: Simpson, Weggenman, Housh, Fish, Knox, Flowers and Mayor Benbough

NAYS-Councilmen: None ABSENT-Councilmen: None

(SEAL)

ATTEST: P.J. BENBOUGH Mayor of the City of San Diego, California FRED W. SICK City Clerk of the City of San Diego, California By AUGUST M. WADSTROM

Deputy. I HEREBY CERTIFY that the above and foregoing resolution was passed by the Coun-

cil of the said City of San Diego, at the time and by the vote, above stated. FRED W. SICK

(SEAL)

City Clerk of the City of San Diego, California By AUGUST M. WADSTROM

Deputy.

RESOLUTION ORDERING WORK NO. 71529 ALLEY IN BLOCK 147, MISSION BEACH.

RESOLVED, by the Council of the City of San Diego, California, that the public in terest and convenience require the work hereinafter described to be done, and therefore the said Council hereby orders the following work to be done and improvement to be made in said City, to-wit:

All the street work and improvement described in Resolution of Intention No.71296, adopted by the Council on April 30, 1940, and on file in the office of the City Clerk of said City for the grading, paving and otherwise improving of the ALLEY IN BLOCK 147, MISSION BEACH, in the City of San Diego, California, within the limits and as particularly described in said Resolution of Intention.

For a particular description of the work reference is hereby made to said

Resolution of Intention.

The costs and expenses of said work and improvement are to be assessed upon the district which is more particularly described in said Resolution of Intention.

The said Council determined that serial bonds extending over a period ending nine years from the second day of January next succeeding the fifteenth day of the next October following their date, bearing interest at the rate of six per cent per annum, shall be issued to represent assessments of twenty-five dollars or more for the expenses of said work and improvement, as provided by the Improvement Act of 1911, and amendments thereto.

For further particulars, reference is hereby made to said Resolution of Intention. The City Clerk of said City is hereby directed to post conspicuously for five (5) days, on or near the Council chamber door of the said Council, in the manner and form required by law, a notice, with specifications, together with a copy of the prevailing wage adopted by Resolution No. 71263, adopted on the 23rd day of April, 1940, all of which is more particularly set forth in the Resolution of Intention, inviting sealed proposals or bids for doing the work ordered; and said Clerk is hereby directed to publish twice in the San Diego Union, a daily newspaper published and circulated in said City, and hereby designated for that purpose by said Council a notice inviting such proposals for doing the said work, and referring to the specifications and prevailing wage schedule posted or on file.

Passed and adopted by the said Council of the said City of San Diego, California,

this 4th day of June, 1940, by the following vote, to-wit:

YEAS-Councilmen: Simpson, Weggenman, Housh, Fish, Knox, Flowers and Mayor Benbough

NAYS-Councilmen: None ABSENT-Councilmen: None

ATTEST: P.J.BENBOUGH Mayor of the City of San Diego, California FRED W. SICK (SEAL) City Clerk of the City of San Diego, California By AUGUST M. WADSTROM

Deputy. I HEREBY CERTIFY that the above and foregoing resolution was passed by the Coun-

cil of the said City of San Diego, at the time and by the vote, above stated. FRED W. SICK (SEAL)

City Člerk of the City of San Diego, California By AUGUST M. WADSTROM Deputy.

RESOLUTION ORDERING WORK NO. 71530

ALLEY IN BLOCK 6, WILSHIRE PLACE. RESOLVED, by the Council of the City of San Diego, California, that the public interest and convenience require the work hereinafter described to be done, and therefore the said Council hereby orders the following work to be done and improvement to be made in said City, to-wit:

All the street work described in Resolution of Intention No. 71252, adopted by the Council April 23, 1940, and on file in the office of the City Clerk of said City for the grading, paving and otherwise improving of the ALLEY IN BLOCK 6, WILSHIRE PLACE, in the City of San Diego, California, within the limits and as particularly described in said Resolution of Intention.

For a particular description of the work reference is hereby made to said Resolution of Intention.

The costs and expenses of said work and improvement are to be assessed upon the district which is more particularly described in said Resolution of Intention.

The said Council determined that serial bonds extending over a period ending nine years from the second day of January next succeeding the fifteenth day of the next October following their date, bearing interest at the rate of six per cent per annum, shall be issued to represent assessments of twenty-five dollars or more for the expenses of said work and improvement, as provided by the Improvement Act of 1911, and amendments thereto.

For further particulars, reference is hereby made to said Resolution of Intention. The City Clerk of said City is hereby directed to post conspicuously for five (5) days, on or near the Council chamber door of the said Council, in the manner and form required by law, a notice, with specifications, together with a copy of the prevailing wage adopted by Resolution No. 71207, adopted on the 16th day of April, 1940, all of which is more particularly set forth in the Resolution of Intention, inviting sealed proposals or bids for doing the work ordered; and said Clerk is hereby directed to publish twice in the San Diego Union a daily newspaper published and circulated in said City, and hereby designated for that purpose by said Council a notice inviting such proposals for doing the said work, and referring to the specifications and prevailing wage schedule posted or on file.

Passed and adopted by the said Council of the said City of San Diego, California,

this 4th day of June, 1940, by the following vote, to-wit:

YEAS-Councilmen: Simpson, Weggenman, Housh, Fish, Knox, Flowers and Mayor Benbough

NAYS-Councilmen: None ABSENT-Councilmen: None

ATTEST: P.J.BENBOUGH

Mayor of the City of San Diego, California

FRED W. SICK

City Clerk of the City of San Diego, California

By AUGUST M. WADSTROM

(SEAL)

I HEREBY CERTIFY that the above and foregoing resolution was passed by the Council of the said City of San Diego, at the time and by the vote, above stated.

(SEAL)

FRED W. SICK
City Clerk of the City of San Diego, California
By AUGUST M. WADSTROM

Deputy:

R E S O L U T I O N NO. 71531

ALLEY IN BLOCK B, ALTADENA, AND PORTION OF THORN STREET

BE IT RESOLVED by the Council of the City of San Diego, as follows:

That the plans, drawings, typical cross-sections, profiles and specifications for the grading and paving of the ALLEY IN BLOCK B, ALTADENA, between the north line of Thorn

That the plans, drawings, typical cross-sections, profiles and specifications for the grading and paving of the ALLEY IN BLOCK B, ALTADENA, between the north line of Thorn Street and the south line of Upas Street; and THORN STREET, between a line parallel to and distant 5.00 feet westerly from the southerly prolongation of the west line of the Alley in Block B, Altadena, and a line parallel to and distant 5.00 feet easterly from the southerly prolongation of the east line of said alley, in said City, as prepared by the City Engineer of the City of San Diego and filed in the office of the City Clerk of said City on May 21, 1940, under Document No. 320437, be, and the same are hereby approved and adopted as the official plans, drawings, typical cross-sections, profiles and specifications for said work and improvement.

BE IT FURTHER RESOLVED that that certain Plat No. 1788 showing the exterior boundaries of the district to be included in the assessment for the work and improvement upon the said alley hereinabove mentioned, be, and the same is hereby approved; and the City Clerk of said City is hereby directed to file said plat in the office of the City Engineer

of said City.

RESOLUTION OF INTENTION NO. 71532

ALLEY IN BLOCK B, ALTADENA, AND PORTION OF THORN STREET.

RESOLVED, that it is the intention of the Council of the City of San Diego, California, to order the following work to be done and improvement to be made in said City, to-

wit:

That the ALLEY IN BLOCK B, ALTADENA, in said City, between the north line of Thorn

That the ALIEY IN BLOCK B, ALTADENA, in said City, between the north line of Thorn Street and the south line of Upas Street, be graded, and the subgrade prepared and paved with a six inch pavement consisting of a three inch crushed stone sub-base, two inch asphalt concrete base and a one inch asphalt concrete wearing surface.

That Portland cement concrete curb be constructed in a portion of THORN STREET, in said City, between a line parallel to and distant 5.00 feet westerly from the southerly prolongation of the west line of the Alley in Block B, Altadena, and a line parallel to and distant 5.00 feet easterly from the southerly prolongation of the east line of said Alley.

All of the said work hereinbefore generally described shall be constructed in the manner, at the locations, within the limits, of the materials, and of the dimensions as shown upon and in accordance with the plans, profiles, drawings, typical cross-sections and specifications therefor contained in Document No. 320437, on file in the office of the City Clerk of said City, and copies of which are on file in the office of the City Engineer of said City, and by this reference thereto all said plans, profiles, drawings, typical cross-sections and specifications are made a part hereof.

The said Council hereby determines and declares that serial bonds shall be issued to represent each assessment of twenty-five dollars or more remaining unpaid after the full expiration of thirty days from the date of the warrant, to represent the expenses of said work and improvement. Said serial bonds shall extend over a period ending nine years from the second day of January next succeeding the fifteenth day of the next October following their date, and an even annual proportion of the principal sum thereof shall be payable by coupon on the second day of January every year after the fifteenth day of the next October following their date until the whole is paid. Said bonds shall bear interest at the rate of six per cent per annum, interest payable semi-annually by coupon, on all sums unpaid until the whole of said principal and interest are paid. Said bonds shall be issued and the principal and interest thereof shall be paid under and in pursuance of the Improvement Act of 1911, and amendments thereto.

That the contemplated work and improvement hereinbefore mentioned is in the opinion of said Council of more than local and ordinary public benefit, and the expenses of such work and improvement are made chargeable upon the district hereinafter described, and said Council does hereby declare said district to be the district benefited by said work and improvement, and to be assessed to pay the costs and expenses thereof. Said district is described as follows, to wit: All that real property in the said City of San Diego included within the exterior boundary lines of said district, as shown upon that certain plat No. 1788, indicating the exterior boundary lines of such district, which plat, approved by the Council, is on file in the office of the City Engineer of said City; excepting therefrom all public streets, roads, alleys, avenue and highways. Reference is hereby made to said plat for a particular description of such district:

The Council in accordance with the provisions of Art. XII of the Charter of said City, have ascertained and declared by the adoption of Resolution No. 71493, adopted on the 28th day of May, 1940, that the prevailing rate of per diem wages paid by private employers

in the said City of San Diego, for the same quality of service for a day of eight (8) hours for each craft, labor, type of workman or mechanic needed to execute said work, is as follows:

(crait, labor, type of workman or mecha	anic need	ed to exe	sute said		5
	A grada a 1 ± mada an	· ·	Per 8 hou:	r day	Per hour	
	Asphalt raker		\$ 5.00		\$0.625	
	Asphalt spreader		5.00		0.625	
	Auto mechanic		6.00		0.75	
	Backfill machine operator		6.00		0.75	
	Blacksmith		6.00		0.75	
	Blademan		6.00		0.75	
	Bricklayer		12.00		1.50	
	Bricklayer tender		7.00		0;875	
	Bulldozer operator		6.00		0.75	
	Bulldozer operator over 50 HP		10.00		1.25 '	
	Carpenter		8,00		1.00	
	Caulker		6.00	•	0.75	
	Cement finisher		10.00		1.25	
	Clerk		6.00		0.75	
	Compressor operator		10.00		1.25	
	Concrete mixerman		7.00		0.875	
	Concrete spreader		5.00		0.625	
	Concrete tamper		5.00		0.625	
	Crane operator		9.00		1.125	
	Driller		7.00		0.875	
	Drill sharpener		6.00		0.75	
	Electrician		10.00		1.25	
	Engineer, hoisting		10.00		1.25	
	Engineer, asphalt plant		10.00		1.25	
	Finish machine operator		6.00		0.75	
	Form setter		6.00		0.75	
	Jackhammer man	`	7.00	(0.875	
	Kettleman, asphalt or lead		6.00		0.75	
	Laborer, common		5.00		0.625	
	Materialman	•	6.00		0.75	
	Pipelayer		6.00		0.75	
	Plumber		10.00		1.25	
	Powderman		. 6.00		0. <u>7</u> 5	
	Pumpman		6.00		0.75	
	Reinforcing steel worker		10.00	•	1.25	
	Road grader operator	•	6.00		0.75	
	Roller operator		10.00		1.25	
	Shovel operator, 1 yard and over		10.00		1.25	
	Shovel operator, less than 1 yard		8.00		1.00	
	Shovel fireman and watchman	•	7 • 00		0.875	
	Shovel oiler		6. 00,		0.75	
	Teamster constant over 50 HP		5.00		0.625	
	Tractor operator, over 50 HP		10.00		1.25	
	Tractor operator, 50 HP and under Timekeeper		6.00		0.75	
			6.00		0.75	
	Trenching machine operator Truck driver 15 500 lbs and under		10.00 5.44 6.00		1.25 0.68	
	Truck driver, 15,500 lbs and under Truck driver, over 15,500 lbs		5.44	•		
	Watchman	•	E 00	•	0.75	
	Welder		5.00 11.00		0.625	
	Skilled labor not above listed		8.00		1.375 1.00	
	Legal holidays, including Sundays and	Saturdat				۵
		. ~~~~~~~~~~~~~~~~~~~~~~~~~~~~~~~~~~~~~	antion to t	ונוטט נגנו ניבייבי	in a live ur	_,,

Legal holidays, including Sundays and Saturdays where crafts work a five day week, and other overtime when permitted by law, to be paid for at the rate of time and one half.

NOTICE IS HEREBY GIVEN, that on Tuesday, the 2nd day of July, 1940, at 10:00 o'clock A.M., in the Council Chamber of the City Hall of said The City of San Diego, any and all persons having any objections to the proposed work or improvement, to the grade at which said work is to be done, or to the extent of the district to be assessed to pay the costs and expenses of said proposed work or improvement, may appear before said Council and show cause why said proposed improvement should not be carried out in accordance with this Resolution.

That the Clerk of said City be, and he is hereby directed to cause this Resolution of Intention to be published twice in the San Diego Union, a daily newspaper published and circulated in said City and hereby designated for that purpose by the Council

circulated in said City, and hereby designated for that purpose by the Council.

That the Clerk of said City be, and is hereby directed to mail notice of the adoption of this Resolution of Intention, postage prepaid, to all persons owning real property proposed to be assessed, whose names and addresses appear on the last equalized County Assessment Roll, at his address as shown upon such roll, and to any person, whether owner in fee or having a lien upon, or legal or equitable interest in any land within said proposed district, who has filed his name and address and the designation of the land in which he is interested with the Clerk of said City, all in the time, form and manner required by law.

The Clerk of said City shall, upon completion of the mailing of said notices, file with the City Council an affidavit setting forth time and manner of the compliance with the above requirements for mailing such notices.

That the City Engineer of said City shall, after the adoption of this Resolution of Intention, cause to be conspicuously posted along the line of said contemplated work or improvement, at not more than three hundred feet in distance apart, but not less than three in all, notices of the passage of this Resolution of Intention, and when the work to be done is only upon an entire crossing or intersection, or any part thereof, he shall cause such notices to be conspicuously posted in front of each quarter block or irregular block liable to be assessed, and when the work is chargeagle upon a district, he shall cause such notices to be conspicuously posted upon all open streets within such district at not more than three hundred feet in distance apart on each street so posted; all in the time, form and manner required by law; and thereupon said City Engineer shall cause to be filed in the office of the City Clerk of said City; an affidavit showing the posting of said notices of improvement.

All of the herein proposed work shall be done in pursuance of an Act of the Legislature of the State of California, designated as the "Improvement Act of 1911," approved April 7, 1911, and amendments thereto.

Passed and adopted by the said Council of the said City of San Diego, California, this 4th day of June, 1940, by the following vote, to-wit:

YEAS-Councilmen: Simpson, Weggenman, Housh, Fish, Knox, Flowers and Mayor Benbough NAYS-Councilmen: None

NAYS-Councilmen: None ABSENT-Councilmen: None

ATTEST: P.J.BENBOUGH

Mayor of the City of San Diego; California

FRED W. SICK

City Clerk of the City of San Diego, California

By AUGUST M. WADSTROM

Deputy.

(SEAL)

I HEREBY CERTIFY that the above and foregoing resolution was passed by the Council of the said City of San Diego, at the time and by the vote, above stated.

(SEAL)

FRED W. SICK City Clerk of the City of San Diego, California By AUGUST M. WADSTROM

Deputy.

RESOLUTION NO. 71533 APPOINTING TIME AND PLACE FOR HEARING PROTESTS, AND DIR-ECTING CLERK TO GIVE NOTICE OF SAID HEARING. FIVE POINTS LIGHTING DISTRICT NO. 1.

WHEREAS, the City Engineer of the City of San Diego, California, having made and filed on the 27th day of May, 1940, with the Clerk of the Council of said City of San Diego a report, in writing, as required by Resolution of Intention No. 71387, adopted by said Council on the 14th day of May, 1940, and on file in the office of the City Clerk of said City, and said Clerk having presented the said report to said Council for consideration, and said report appearing in all particulars to be in the form and substance required by law, NOW, THEREFORE,

BE IT RESOLVED by the Council of the City of San Diego, as follows:

That Tuesday, the 2nd day of July, 1940, at 10:00 o'clock in the fore noon of said day, and the Council Chamber on the third floor of the City Hall, in said City of San Diego, be, and the same hereby are appointed as the time and place for hearing protests in relation to the following proposed improvement, to-wit:

The furnishing of electric current for the lighting of the ornamental street lights located on the following streets, in the City of San Diego, California, to-wit:

INDIA STREET, between Andrews Street and Chalmers Street;

KETTNER BOULEVARD, between Winder Street and Chalmers Street; CALIFORNIA STREET, between the southwesterly prolongation of the northwesterly line of Pringle Street and the southwesterly prolongation of the northwesterly line of Win-

der Street; MOORE STREET, between Noell Street and California Street; HANCOCK STREET, between Harasthy Street and Chalmers Street; HARASTHY STREET, between Pacific Highway and California Street; ANDREWS STREET, between California Street and India Street; and

WINDER STREET, between Hancock Street and Kettner Boulevard. Such furnishing of electric current shall be for a period of one year from and in-

cluding August 5, 1940, to and including August 4, 1941.

And said Clerk of said Council is hereby directed to cause to be conspicuously posted along all streets and parts of streets and other public places and rights of way owned or held by said City where any work or improvement described in said Resolution of Intention is to be done or made, notices of the passage of said Resolution of Intention and of the filing of said report, in the manner and in the form required by law, and shall also cause a notice similar in substance to be published by two consecutive insertions in The San Diego Union, a daily newspaper published and circulated in the City of San Diego, said news! paper being hereby designated by said Council for that purpose.

And said Clerk is hereby further directed to post and publish the said notice, as above provided, at least ten days before the date set for the hearing of said protests. Passed and adopted by the said Council of the said City of San Diego, California.

this 4th day of June, 1940, by the following vote, to-wit:

YEAS-Councilmen: Simpson, Weggenman, Housh, Fish, Knox, Flowers and Mayor Benbough

NAYS-Councilmen: None ABSENT-Councilmen: None

> ATTEST: P.J. BENBOUGH Mayor of the City of San Diego, California FRED W. SICK

(SEAL)

City Clerk of the City of San Diego, California By AUGUST M. WADSTROM

Deputy. I HEREBY CERTIFY that the above and foregoing resolution was passed by the Council of the said City of San Diego, at the time and by the vote, above stated.

(SEAL)

FRED W. SICK City Clerk of the City of San Diego, California By AUGUST M. WADSTROM

Deputy.

RESOLUTION NO. 71534 APPOINTING TIME AND PLACE FOR HEARING PROTESTS, AND DIR-ECTING CLERK TO GIVE NOTICE OF SAID HEARING. UNIVERSITY AVENUE LIGHTING DISTRICT NO. 1.

WHEREAS, the City Engineer of the City of San Diego, California, having made and filed on the 27th day of May, 1940, with the Clerk of the Council of said City of San Diego, a report, in writing, as required by Resolution of Intention No. 71388, adopted by said Council on the 14th day of May, 1940, and on file in the office of the City Clerk of said City, and said Clerk having presented the said report to said Council for consideration, and said report appearing in all particulars to be in the form and substance required by law, NOW, THEREFORE,

BE IT RESOLVED by the Council of the City of San Diego, as follows: That Tuesday, the 2nd day of July, 1940, at 10:00 o'clock in the fore noon of said day, and the Council Chamber on the third floor of the City Hall, in said City of San Diego, be, and the same hereby are appointed as the time and place for hearing protests in relation to the following proposed improvement, to-wit:

The furnishing of electric current for the lighting of the ornamental street lights located on the following streets, in the City of San Diego, California, to-wit:

UNIVERSITY AVENUE, between the northerly prolongation of the east line of Texas Street and the southerly prolongation of the east line of the Alley in Block 209, University Heights; and

30TH STREET, between Lincoln Avenue and Wightman Street.

Such furnishing of electric current shall be for a period of one year from and in-

cluding August 7, 1940, to-wit, to and including August 63, 1941.

And said Clerk of said Council is hereby directed to cause to be conspicuously posted along all streets and parts of streets and other public places and rights of way owned or held by said City where any work or improvement described in said Resolution of Intention is to be done or made, notices of the passage of said Resolution of Intention and of the filing of said report, in the manner and in the form required by law, and shall also cause a notice similar in substance to be published by two consecutive insertions in The San Diego Union, a daily newspaper published and circulated in the City of San Diego, said newspaper being hereby designated by said Council for that purpose.

And said Clerk is hereby further directed to post and publish the said notice, as above provided, at least ten days before the date set for the hearing of said protests. Passed and adopted by the said Council of the said City of San Diego, California,

this 4th day of June, 1940, by the following vote, to-wit:

YEAS-Councilmen: Simpson, Weggenman, Housh, Fish, Knox, Flowers and Mayor Benbough

NAYS-Councilmen: None

ABSENT-Councilmen: None

ATTEST: P.J.BENBOUGH Mayor of the City of San Diego, California FRED W. SICK

(SEAL)

City Clerk of the City of San Diego, California By AUGUST M. WADSTROM

I HEREBY CERTIFY that the above and foregoing resolution was passed by the Council of the said City of San Diego, at the time and by the vote, above stated.

(SEAL)

FRED W. SICK City Clerk of the City of San Diego, California By AUGUST M. WADSTROM

Deputy.

RESOLUTION NO. 71535 APPOINTING TIME AND PLACE FOR HEARING PROTESTS. AND DIR-ECTING CLERK TO GIVE NOTICE OF SAID HEARING. UNIVERSITY AVENUE LIGHTING DISTRICT NO. 3.

WHEREAS, the City Engineer of the City of San Diego, California, having made and filed on the 27th day of May, 1940, with the Clerk of the Council of said City of San Diego, a report, in writing, as required by Resolution of Intention No. 71386, adopted by said Council on the 14th day of May, 1940, and on file in the office of the City Clerk of said City, and said Clerk having presented the said report to said Council for consideration, and said report appearing in all particulars to be in the form and substance required by law, NOW, THEREFORE,

BE IT RESOLVED by the Council of the City of San Diego, as follows: That Tuesday, the 2nd day of July, 1940, at 10:00 o'clock in the fore noon of said day, and the Council Chamber on the third floor of the City Hall, in said City of San Diego, be, and the same hereby are, appointed as the time and place for hearing protests in relation to the following proposed improvement, to-wit:

The furnishing of electric current for the lighting of the ornamental street lights located on the following streets, in the City of San Diego, California, to-wit:

UNIVERSITY AVENUE, between Boundary Street and Euclid Avenue; 34TH STREET, between the westerly prolongation of the north line of University Avenue and the westerly prolongation of the south line of Lot 4, Block 192, Amended Map of City Heights; and

43RD STREET, between the south line of University Avenue and a line parallel to and distant 150 feet south of the south line of University Avenue.

Such furnishing of electric current shall be for a period of one year from and including August 7, 1940, to-wit, to and including August 6, 1941.

And said Clerk of said Council is hereby directed to cause to be conspicuously

posted along all streets and parts of streets and other public places and rights of way owned or held by said City where any work or improvment described in said Resolution of Intention is to be done or made, notices of the passage of said Resolution of Intention and of the filing of said report, in the manner and in the form required by law, and shall also cause a notice similar in substance to be published by two consecutive insertions in The San Diego Union, a daily newspaper published and circulated in the City of San Diego, said newspaper being hereby designated by said Council for that purpose.

And said Clerk is hereby further directed to post and publish the said notice, as above provided, at least ten days before the date set for the hearing of said protests. Passed and adopted by the said Council of the said City of San Diego, California,

this 4th day of June, 1940, by the following vote, to-wit: YEAS-Councilmen: Simpson, Weggenman, Housh, Fish, Knox, Flowers and Mayor Benbough

NAYS-Councilmen: None ABSENT-Councilmen: None

ATTEST: P.J.BENBOUGH Mayor of the City of San Diego, California FRED W. SICK City Clerk of the City of San Diego, California By AUGUST M. WADSTROM

(SEAL)

I HEREBY CERTIFY that the above and foregoing resolution was passed by the Council of the said City of San Diego, at the time and by the vote, above stated.

FRED W. SICK Clerk of the City of San Diego, California (SEAL)

By AUGUST M. WADSTROM Deputy.

RESOLUTION NO. 71536 DIRECTING NOTICE OF FILING OF ASSESSMENT AND OF THE TIME AND PLACE OF HEARING THEREOF. ALLEY IN BLOCK 55, UNIVERSITY HEIGHTS.

RESOLVED by the Council of the City of San Diego, California: That the City Clerk of said City be, and he is hereby, authorized and directed to give notice of the filing by the City Engineer of said City of his assessment No. 1691 made to cover the costs and expenses of the work done upon the alley in Block 55, University Heights in said City, under Resolution of Intention No. 70635, adopted January 16th, 1940, by said Council and also of the time and the place, to be therein fixed by said Clerk, when all persons interested in said work or assessment will be heard by said Council, by posting, mailing and publishing such notice in manner and form required by law, requiring all persons interested therein and feeling aggrieved thereby, to file in writing their appeals therefrom prior to the day fixed for said hearing. Such notice shall be published twice in the San Diego Union, a newspaper published and circulated daily in said City and hereby designated for that purpose. The first publication of such notice shall be not less than fifteen (15) days before the time fixed for such hearing.

> RESOLUTION NO. 71537 RELATING TO PROPOSED ASSESSMENT FOR IMPROVEMENTS IN PORTIONS OF VINE STREET AND CALIFORNIA STREET.

BE IT RESOLVED by the Council of the City of San Diego, California, that it contemplates the passage of a resolution of intention to make certain improvements for which an assessment will be levied, and that it is hereby determined as follows:

1. That the proposed improvement consists of the grading, paving and otherwise improving of VINE STREET, between the southwesterly line of Kettner Boulevard and the Mean High Tide Line of the Bay of San Diego; and CALIFORNIA STREET, between the southwesterly prolongation of the northwesterly line of Lot 6, Block 156, Middletown and the southwesterly prolongation of the southeasterly line of Lot 2, Block 145, said Middletown, in the City of San Diego, California.

2. That the boundary of the proposed district of lands to be assessed to pay the costs and expenses of said contemplated improvement is shown upon that certain plat on file in the office of the City Clerk of said City under Document No. 320601. Reference is hereby

made to said plat for a particular description of such district.

3. That said proposed improvement and said proposed assessment is to be done and made under the provisions of that certain act of the legislature of California commonly known and designated as the "Improvement Act of 1911" (Statutes of 1911, p. 730), and amendments thereto.

4. That, after considering the preliminary report of the City Engineer thereon and having determined the above matters, the initial view of this Council is that the said contemplated improvement is one in which the probable assessments will not exceed the limitations set up by the "Special Assessment, Investigation, Limitation and Majority Protest Act

of 1931."

BE IT FURTHER RESOLVED, that the City Clerk of said City of San Diego be, and he is hereby authorized and directed to mail, prepaid, post cards, each with an addressed reply post card attached thereto, with the return postage thereon guaranteed, giving notice of said contemplated action, by addressing and mailing said cards to each person to whom land in the proposed assessment district is assessed on the last equalized County Assessment Roll, at his address as shown upon such roll, and to any person, whether owner in fee or having a lien upon, or legal or equitable interest in any land within said proposed district, who has filed his name and address and the designation of the land in which he is kinterested with the said City Clerk. Said return post card as sent out shall be addressed to the City Clerk of San Diego; said Clerk shall file his affidavit of mailing such notices and must include therein a list of the names and addresses to whom such notices were sent, all in the manner and form as provided by law.

Passed and adopted by the said Council of the said City of San Diego, California,

this 4th day of June, 1940, by the following vote, to-wit:

YEAS-Councilmen: Simpson, Weggenman, Housh, Fish, Knox, Flowers and Mayor Benbough

NAYS-Councilmen: None ABSENT-Councilmen: None

ATTEST: P.J.BENBOUGH Mayor of the City of San Diego, California FRED W. SICK City Clerk of the City of San Diego, California By AUGUST M. WADSTROM

(SEAL)

Deputy. I HEREBY CERTIFY that the above and foregoing resolution was passed by the Council of the said City of San Diego, at the time and by the vote, above stated.

FRED W. SICK

(SEAL)

City Clerk of the City of San Diego, California By AUGUST M. WADSTROM

Deputy.

RESOLUTION NO. 71538 RELATING TO PROPOSED ASSESSMENT FOR IMPROVEMENTS IN PORTIONS OF PALM STREET AND CALIFORNIA STREET.

BE IT RESOLVED by the Council of the City of San Diego, California, that it contemplates the passage of a resolution of intention to make certain improvements for which an assessment will be levied, and that it is hereby determined as follows:

1. That the proposed improvement consists of the grading, paving and otherwise improving of PALM STREET, between the northeasterly line of Kettner Boulevard and the Mean High Tide Line of the Bay of San Diego; and CALIFORNIA STREET, between a line parallel to and distant 15 feet northwesterly from the northwesterly line of Palm Street and a line parallel to and distant 15 feet southeasterly from the southeasterly line of Palm Street, in the City of San Diego, California.
2. That the boundary of the proposed district of lands to be assessed to pay the

costs and expenses of said contemplated improvement is shown upon that certain plat on file in the office of the City Clerk of said City under Document No. 320600. Reference is hereby

made to said plat for a particular description of such district.

3. That said proposed improvement and said proposed assessment is to be done and made under the provisions of that certain act of the legislature of California commonly known and designated as the "Improvement Act of 1911" (Statutes of 1911, p. 730), and amendments thereto.

4. That, after considering the preliminary report of the City Engineer thereon and having determined the above matters, the initial view of this Council is that the said contemplated improvement is one in which the probable assessments will not exceed the limitaltions set up by the "Special Assessment, Investigation, Limitation and Majority Protest Act

of 1931."

BE IT FURTHER RESOLVED, that the City Clerk of said City of San Diego be, and he is hereby authorized and directed to mail, prepaid, post cards, each with an addressed reply post card attached thereto, with the return postage thereon guaranteed, giving notice of said contemplated action, by addressing and mailing said cards to each person to whom land in the proposed assessment district is assessed on the last equalized County Assessment Roll, at his address as shown upon such roll, and to any person, whether owner in fee or having a lien upon, or legal or equitable interest in any land within said proposed district, who has filed his name and address and the designation of the land in which he is interested with the said City Clerk. Said return post card as sent out shall be addressed to the City Clerk of San Diego; said Clerk shall file his affidavit of mailing such notices and must include therein a list of the names and addresses to whom such notices were sent, all in manner and form as provided by law.

Passed and adopted by the said Council of the said City of San Diego, California,

this 4th day of June, 1940, by the following vote, to-wit:

YEAS-Councilmen: Simpson, Weggenman, Housh, Fish, Knox, Flowers and Mayor Benbough

NAYS-Councilmen: None ABSENT-Councilmen: None

ATTEST: P.J.BENBOUGH
Mayor of the City of San Diego, California FRED W. SICK City Clerk of the City of San Diego, California By AUGUST M. WADSTROM

Deputy.

(SEAL)

```
I HEREBY CERTIFY that the above and foregoing resolution was passed by the Coun-
cil of the said City of San Diego, at the time and by the vote, above stated.
                                                            FRED W. SICK
(SEAL)
                                           City Clerk of the City of San Diego, California
                                                            By AUGUST M. WADSTROM
                                                                                   Deputy.
                                RESOLUTION ORDERING IMPROVEMENT NO. 71539
                                  SAN DIEGO LIGHTING DISTRICT NO. 1.
           RESOLVED, by the Council of the City of San Diego, California, that the public in-
terest and convenience of said City require that the following improvement be made within
said City, and therefore the said Council hereby orders the said following improvement to be
made, to-wit:
           The furnishing of electric current for the lighting of the ornamental street
lights located on the following streets, in the City of San Diego, California, to-wit:
           INDIA STREET, between Ivy Street and Broadway;
           COLUMBIA STREET, between Beech Street and Broadway;
           STATE STREET, between Elm Street and Broadway;
           UNION STREET, between B Street and Broadway;
          FRONT STREET, between B Street and Broadway;
FIRST AVENUE, between Beech Street and Broadway;
SECOND AVENUE, between B Street and Broadway;
THIRD AVENUE, between A Street and Market Street;
FOURTH AVENUE, between Ivy Street and Market Street;
           FIFTH AVENUE, between Laurel Street and K Street; SIXTH AVENUE, between A Street and Island Avenue;
           SEVENTH AVENUE, between Beech Street and F Street;
           EIGHTH AVENUE, between Beech Street and Market Street;
          NINTH AVENUE, between B Street and Market Street; TENTH AVENUE, between B Street and Market Street;
           ELEVENTH AVENUE, between B Street and Market Street;
           TWELFTH AVENUE, between Russ Boulevard and Imperial Avenue;
           SIXTEENTH STREET, between C Street and the south line of Sherman's Addition;
           ASH STREET, between Seventh Avenue and Eighth Avenue;
           A STREET, between India Street and Eighth Avenue;
          B STREET, between Kettner Boulevard and Twelfth Avenue;
           C STREET, between Kettner Boulevard and Twelfth Avenue;
           BROADWAY, between Pacific Highway and Sixteenth Street;
           E STREET, between India Street and Sixteenth Street;
          F STREET, between Columbia Street and Sixteenth Street;
          MARKET STREET, between the east line of State Street produced south and Sixteenth
Street;
          IMPERIAL AVENUE, between National Avenue and Thirteenth Street; and
          NATIONAL AVENUE, between Twelfth Avenue and Sixteenth Street.
          Such furnishing of electric current shall be for the period of one year from and
including July 1, 1940, to-wit: to and including June 30, 1941.
           All of said work shall be done strictly in accordance with the plans and specifi-
cations contained in the report of the City Engineer of said City, being document entitled,
"Engineer's Report and Assessment for San Diego Lighting District No. 1," filed April 22,
1940, in the office of the City Clerk of said City.
          AND BE IT FURTHER RESOLVED that said Council declares, and said Council does here-
by declare, that on the 28th day of May, 1940, said Council did by Resolution No. 71468 con-
firm the proposed assessment of the total amount of the costs and expenses of said proposed
improvement, heretofore made and filed with the Clerk of said Council by the City Engineer
of said City, and which said proposed assessment is contained in document entitled, "Engineer's
Report and Assessment for San Diego Lighting District No. 1, " on file in the office of said
City Clerk; and adopted as a whole the report of said City Engineer, as contained in said
document.
           AND BE IT FURTHER RESOLVED that the said assessment is hereby levied upon the
respective subdivisions of land in the assessment district, more particularly described in
          That the Clerk of said City of San Diego is hereby directed to transmit to the
Treasurer of the said City of San Diego, the diagram and assessment contained in said report
          Passed and adopted by the said Council of the said City of San Diego, California,
ABSENT-Councilmen: None
                                                           ATTEST: P.J.BENBOUGH
```

said assessment and report, and the diagram attached thereto, and made a part thereof. of said City Engineer.

this 4th day of June, 1940, by the following vote, to-wit: YEAS-Councilmen: Simpson, Weggenman, Housh, Fish, Knox, Flowers and Mayor Benbough NAYS-Councilmen: None

Mayor of the City of San Diego, California FRED W. SICK City Clerk of the City of San Diego, California By AUGUST M. WADSTROM

(SEAL)

Deputy. I HEREBY CERTIFY that the above and foregoing resolution was passed by the Council of the said City of San Diego, at the time and by the vote above stated. FRED W. SICK

(SEAL)

City Clerk of the City of San Diego, California By AUGUST M. WADSTROM

Deputy.

RESOLUTION OF INTENTION NO. 71540 ADAMS AVENUE LIGHTING DISTRICT NUMBER ONE.

RESOLVED, that it is the intention of the Council of the City of San Diego, California, pursuant to the provisions of the "Lighting District Ordinance of 1938" to order the following work to be done and improvement to be made in said City, to-wit:

The furnishing of electric current for the lighting of the ornamental street lights located on ADAMS AVENUE between Boundary Street and 36th Street, in the City of San Diego, California; such furnishing of electric current shall be for a period of one year from and

including August 28, 1940, to-wit, to and including August 27, 1941.

Said work of improvement shall be done in all respects according to, at the places shown by, and of the materials provided for in the plans and specifications therefor to be hereafter prepared by the City Engineer of said City, and furnished to this Council, as here inafter set forth.

That the exterior boundaries of the district in said City of San Diego to be benefited by said improvement, and to be assessed to pay the costs and expenses thereof, and to be known as the assessment district, are hereby specified as follows:

Beginning at a point on the easterly line of Boundary Street distant 25 feet northerly from the northerly line of Adams Avenue; thence easterly in a direct line to a point on the southwesterly line of Suncrest Drive distant 25 feet northwesterly from the northwesterly line of Adams Avenue; thence northeasterly in a direct line to the most westerly corner of Lot 6, Block A, Resubdivision of Villa Lots 1 to 11, Normal Heights; thence northeasterly along the northwesterly line of said Lot 6, to the most northerly corner thereof; thence southeasterly along the northeasterly line of said Lot 6 to the most easterly conner thereof; thence easterly on a direct line to the point of intersection of the southeasterly line of Mountain View Drive with a line parallel to and distant 25 feet north of the north line of Adams Avenue; thence east on a line parallel to and distant 25 feet north of the north line of Adams Avenue to the west line of 36th Street; thence south along the west line of 36th Street to a point distant 25 feet south of the south line of Adams Avenue; thence west along a line parallel to and distant 25 feet south of the south line of Adams Avenue to the west line of Iowa Street; thence southwesterly on a direct line to a point on the east line of 31st Street distant 25 feet south of the southeasterly line of Adams Avenue; thence southwesterly on a direct line to a point on the west line of 31st Street distant 50 feet south of the southeasterly line of Adams Avenue; thence westerly on a direct line to a point on the easterly line of Boundary Street distant 50 feet southerly from the southerly line of Adams Avenue; thence northerly along the easterly line of Boundary Street to the point or place of beginning; excepting therefrom all public streets, roads, alleys, avenues and highways.

Said Council does hereby order that the entire amount of the costs and expenses

of said improvement shall be assessed upon the district above described.

That the proposed improvement is hereby referred to the City Engineer of said City, and said City Engineer is hereby directed to make and file, with the Clerk of said Council, a report, in writing, presenting the following:

1. Plans and specifications for the work required in order to make said improve-

ments;

2. An estimate of the cost of said improvement and of the incidental expenses in connection therewith;

3. A diagram showing the district referred to, and also the boundaries and dimensions of the respective subdivisions of the land within said district, each of which subdi-

visions shall be given a separate number in red ink upon said diagram.

4. A proposed assessment of the total amount of the costs and expenses of the proposed improvement upon the several subdivisions of land in said district in proportion to the estimated benefits to be received by such subdivisions, respectively, from said improvement. Said assessment shall refer to such subdivisions upon said diagram by the respective red ink numbers thereof, and shall show the names of the owners, if known, otherwise designating them as unknown. No mistake in the name of the owner of any parcel of land shall affect the validity of the assessment thereon.

5. BE IT FURTHER RESOLVED, that this Council by virtue of authority vested in it by provisions of "Lighting District Ordinance of 1938" does hereby determine to exercise the right, to the exclusion of all other bidders, to acquire in the name of the City of San Diego, California, at the sale for any delinquency arising from the non-payment of any assessment which shall be made and levied in these proceedings, any lien which shall accrue, or any property which is required to be sold, under the provisions of said ordinance appertaining to said proceedings, for the non-payment of any such assessment or any delinquency incurred by the non-payment thereof.

6. That the Auditor and Comptroller of the City of San Diego, California, be, and he is hereby designated for the purpose and is hereby directed to attend at any sale of property to be made for any delinquency of any assessment to be made and levied in this proceeding and at such sale he is hereby empowered to bid in and acquire, in the name of the City of San Diego, California, to the exclusion of other bidders, all liens and delinquent

property at such delinquent sales.

This proceeding shall be designated as Adams Avenue Lighting District Number One. Passed and adopted by the said Council of the said City of San Diego, California,

this 4th day of June, 1940, by the following vote, to-wit:

YEAS-Councilmen: Simpson, Weggenman, Housh, Fish, Knox, Flowers and Mayor Benbough

NAYS-Councilmen: None ABSENT-Councilmen: None

ATTEST: P.J.BENBOUGH Mayor of the City of San Diego, California FRED W. SICK

(SEAL)

City Clerk of the City of San Diego, California By AUGUST M. WADSTROM

I HEREBY CERTIFY that the above and foregoing resolution was passed by the Council of the said City of San Diego, at the time and by the vote, above stated.

(SEAL)

FRED W. SICK City Clerk of the City of San Diego, California By AUGUST M. WADSTROM

RESOLUTION NO. 71541 RESOLUTION DIRECTING THE WORK TO BE DONE UNDER THE DIRECTION OF THE CITY ENGINEER - ALLEY IN BLOCK 6, WILSHIRE PLACE.

WHEREAS, the Council of the City of San Diego did, on the 23rd day of April, 1940, pass its Resolution of Intention No. 71252 to order certain work to be done and improvement to be made in the ALLEY IN BLOCK 6, WILSHIRE PLACE, which Resolution of Intention is hereby expressly referred to for further particulars, and said Council did thereafter on the 28th day of May, 1940, duly pass its Resolution Ordering Work No. 71530, ordering said work to be done and said improvement to be made in said Alley in Block 6, Wilshire Place, which said Resolution Ordering Work is also hereby referred to for further particulars; and

WHEREAS, said Council desires that said work be done under the direction of the

City Engineer of said City; NOW, THEREFORE,

BE IT RESOLVED by the Council of the City of San Diego, as follows: That said Council does hereby direct that the aforesaid work shall be done under the direction of the City Engineer of said City, and the materials used shall comply with said specifications and be to the satisfaction of said City Engineer, instead of the Superintendent of Streets of said City.

Passed and adopted by the said Council of the said City of San Diego, California, this 4th day of June, 1940, by the following vote, to-wit: YEAS-Councilmen: Simpson, Weggenman, Housh, Fishl, Knox, Flowers and Mayor Benbough

NAYS-Councilmen: None ABSENT-Councilmen: None

ATTEST: P.J.BENBOUGH Mayor of the City of San Diego, California (SEAL)

FRED W. SICK City Clerk of the City of San Diego, California By AUGUST M. WADSTROM

Deputy.

I HEREBY CERTIFY that the above and foregoing resolution was passed by the Council of the said City of San Diego, at the time and by the vote, above stated.

(SEAL)

FRED W. SICK City Clerk of the City of San Diego, California By AUGUST M. WADSTROM

Deputy.

RESOLUTION NO. 71542 RESOLUTION DIRECTING THE ASSESSMENT TO BE MADE AND SIGNED BY THE CITY ENGINEER - ALLEY IN BLOCK 6, WIL-SHIRE PLACE.

WHEREAS, the Council of the City of San Diego, did on the 23rd day of April, 1940, pass Resolution of Intention No. 71252, ordering certain work and improvements to be made in pursuance of proceedings taken under the "Improvement Act of 1911" and which are described in said Resolution of Intention, reference to said Resolution being hereby expressly made for further particulars; and

WHEREAS, said Council desires that the assessment hereafter to be made in the proceeding shall be made and signed by the City Engineer; NOW, THEREFORE, BE IT RESOLVED by the Council of the City of San Diego, as follows:

That the assessment hereafter to be made, covering cost and expenses of the work to be done and improvement to be made, as described in said Resolution of Intention No.

71252, shall be made and signed by the City Engineer instead of by the Superintendent of Streets of said City.

Passed and adopted by the said Council of the said City of San Diego, California, this 4th day of June, 1940, by the following vote, to-wit:

YEAS-Councilmen: Simpson, Weggenman, Housh, Fish, Knox, Flowers and Mayor Benbough

NAYS-Councilmen: None ABSENT-Councilmen: None

ATTEST: P.J.BENBOUGH

Mayor of the City of San Diego, California

FRED W. SICK

(SEAL)

City Clerk of the City of San Diego, California By AUGUST M. WADSTROM

Deputy. I HEREBY CERTIFY that the above and foregoing resolution was passed by the Council of the said City of San Diego, at the time and by the vote, above stated.

FRED W. SICK (SEAL)

City Clerk of the City of San Diego, California By AUGUST M. WADSTROM

Deputy.

RESOLUTION NO. 71543 RESOLUTION DIRECTING THE WORK TO BE DONE UNDER THE DIRECTION OF THE CITY ENGINEER - ALLEY IN BLOCK 147, MISSION BEACH.

WHEREAS, the Council of the City of San Diego did, on the 30th day of April,1940, pass its Resolution of Intention No. 71296 to order certain work to be done and improvement to be made in the ALLEY IN BLOCK 147, MISSION BEACH, which Resolution of Intention is hereby expressly referred to for further particulars, and said Council did thereafter on the 4th day of June, 1940, duly pass its Resolution Ordering Work No. 71529, ordering said work to be done and said improvement to be made in said Alley in Block 147, Mission Beach, which said Resolution Ordering Work is also hereby referred to for further particulars; and

WHEREAS, said Council desires that said work be done under the direction of the

City Engineer of said City; NOW, THEREFORE,

BE IT RESOLVED by the Council of the City of San Diego, as follows:

That said Council does hereby direct that the aforesaid work shall be done under the direction of the City Engineer of said City, and the materials used shall comply with said specifications and be to the satisfaction of said City Engineer, instead of the Superintendent of Streets of said City.

Passed and adopted by the said Council of the said City of San Diego, California,

this 4th day of June, 1940, by the following vote, to-wit:

YEAS-Councilmen: Simpson, Weggenman, Housh, Fish, Knox, Flowers and Mayor Benbough

NAYS-Councilmen: None

ABSENT-Councilmen: None

ATTEST: P.J.BENBOUGH Mayor of the City of San Diego, California FRED W. SICK

(SEAL)

City Clerk of the City of San Diego, California By AUGUST M. WADSTROM Deputy.

I HEREBY CERTIFY that the above and foregoing resolution was passed by the Council of the said City of San Diego, at the time and by the vote, above stated.

(SEAL)

FRED W. SICK City Clerk of the City of San Diego, California By AUGUST M. WADSTROM

· Deputy.

RESOLUTION NO. 71544 RESOLUTION DIRECTING THE ASSESSMENT TO BE MADE AND SIGNED BY THE CITY ENGINEER - ALLEY IN BLOCK 147,

MISSION BEACH. WHEREAS, the Council of the City of San Diego, did on the 30th day of April, 1940, pass Resolution of Intention No. 71296, ordering certain work and improvements to be made in pursuance of proceedings taken under the "Improvement Act of 1911" and which are described in said Resolution of Intention, reference to said Resolution being hereby expressly made for further particulars; and

WHEREAS, said Council desires that the assessment hereafter to be made in the proceeding shall be made and signed by the City Engineer; NOW, THEREFORE,

BE IT RESOLVED by the Council of the City of San Diego, as follows: That the assessment hereafter to be made, covering cost and expenses of the work to be done and improvement to be made, as described in said Resolution of Intention No. 71296, shall be made and signed by the City Engineer instead of by the Superintendent of Streets of said City.

Passed and adopted by the said Council of the said City of San Diego, California, this 4th day of June, 1940, by the following vote, to-wit:

YEAS-Councilmen: Simpson, Weggenman, Housh, Fish, Knox, Flowers and Mayor Benbough

NAYS-Councilmen: None

ABSENT-Councilmen: None

ATTEST: P.J.BENBOUGH

Mayor of the City of San Diego, California

FRED W. SICK

City Clerk of the City of San Diego, California By AUGUST M. WADSTROM

Deputy: I HEREBY CERTIFY that the above and foregoing resolution was passed by the Council of the said City of San Diego, at the time and by the vote, above stated. FRED W. SICK

(SEAL)

(SEAL)

City Clerk of the City of San Diego, California By AUGUST M. WADSTROM

Deputy.

RESOLUTION NO. 71545 RESOLUTION DETERMINING THAT THE PROPOSED ASSESSMENT FOR THE IMPROVEMENT OF A PORTION OF MENLO AVENUE, IN THE CITY OF SAN DIEGO, WILL NOT EXCEED THE LIMITATIONS OF THE SPE-CIAL ASSESSMENT INVESTIGATION, LIMITATION AND MAJORITY PROTEST ACT OF 1931 AND AMENDMENTS THERETO.

WHEREAS, the City Engineer of the City of San Diego, California, did on the 15th day of April, 1940, file with the Clerk of the Council of said City a written report on the proposed improvement of MENLO AVENUE, within the limits and as particularly described in Resolution No. 70325, adopted by the Council of said City, November 21, 1939, in conformity with the provisions of the Special Assessment Investigation, Limitation and Majority Protest Act of 1931 and amendments thereto; and

WHEREAS, all investigations and reports provided for by said Act in connection

with the said proposed improvement have been completed; NOW, THEREFORE,

BE IT RESOLVED by the Council of the City of San Diego, as follows: That the proposed assessment for the improvement of MENLO AVENUE, within the limits and as particularly described in said Resolution No. 70325, will not exceed the limitations of the Special Assessment Investigation, Limitation and Majority Protest Act of 1931 and amendments thereto.

BE IT FURTHER RESOLVED that the City Engineer is hereby authorized and directed to prepare the necessary plans and specifications for the grading, paving and otherwise improving of MENLO AVENUE, in said City, within the limits and as particularly described in said Resolution No. 70325.

Passed and adopted by the said Council of the said City of San Diego, California, this 4th day of June, 1940, by the following vote, to-wit: YEAS-Councilmen: Simpson, Weggenman, Housh, Fish, Knox, Flowers and Mayor Benbough NAYS-Councilmen: None

> ATTEST: P.J.BENBOUGH Mayor of the City of San Diego, California FRED W. SICK City Clerk of the City of San Diego, California By AUGUST M. WADSTROM

(SEAL)

ABSENT-Councilmen: None

Deputy. I HEREBY CERTIFY that the above and foregoing resolution was passed by the Coun-

cil of the said City of San Diego, at the time and by the vote, above stated. FRED W. SICK

(SEAL)

City Clerk of the City of San Diego, California By AUGUST M. WADSTROM

Deputy.

RESOLUTION NO. 71546 SPECIAL ASSESSMENT PROCEEDINGS FOR THE IMPROVEMENT OF

THE ALLEY IN BLOCK 37, AMENDED MAP OF CITY HEIGHTS.

WHEREAS, this Council did by its Resolution No. 71203, do and determine all the things required by Sections 2 and 13 of the "Special Assessment Investigation, Limitation

and Majority Protest Act of 1931"; and
WHEREAS, the owners of more than fifteen per cent of the area of the proposed assessment district, as described in said Resolution No. 71203, did by their return post cards demand the investigation provided for by said Act; NOW, THEREFORE,

BE IT RESOLVED by this Council that it be, and it is hereby determined that the owners of more than fifteen per cent of the area of said assessment district by their retu post cards did demand the making of the investigation as provided by said Act.

BE IT FURTHER RESOLVED, that the City Engineer of said City be, and he is hereby authorized and directed to prepare a written report upon the proposed improvement of the ALLEY IN BLOCK 37, AMENDED MAP OF CITY HEIGHTS, between the north line of University Avenue and the south line of Polk Avenue, in the City of San Diego, California, which report shall contain, in addition to the matters mentioned in Section 2 of said Act, the following information, to-wit:

A. Map, plat or diagram showing:

1. The nature, location and extent of the improvement. 2. Each separate lot or parcel of land to be assessed.

B. The total estimated improvement cost:

- 1. Incidental expenses to be separately shown. 2. Cost of each class of construction must be separately shown.
- C. Assessed value as per latest equalized County Assessment Roll.

1. Of each parcel to be assessed.

- 2. The total assessed value of lands to be assessed.
- D. The total assessed value of improvements within the district.
- E. Total true value of all lands to be assessed, determined as per Section 2 of said Act.

F. The true value of each parcel of the lands to be assessed.

G. The per parcel, and the total outstanding special assessments (exclusive of interest and penalties); showing:

1. Direct special assessments (as under 1911 Street Act).

- 2. Unpaid, Aevied advalorem special assessments. H. Unlevied advalorem special assessments which will be levied upon each parcel of land to be assessed to pay principal of bonds theretofore issued.
 - 1. Estimated on each parcel of land to be assessed. 2. Total estimated amount of such special assessments upon all the lands to

be assessed. Said estimates to be proportioned according to the assessed value on said last equalized assessment roll, and also proportioned according to zones (if any), and the percentages of such zones.

I. Estimated direct and advalorem special assessments in all proceedings in which

a resolution ordering work has been adopted, but assessment unlevied, showing:

1. Such estimates against each parcel of land to be assessed.

2. Total upon all the parcels of land to be assessed. The advalorem assessments to be computed in the manner provided in paragraph (i) of Section 3 of said Limitation Act.

J. Estimated assessments to be levied in this proceeding as follows:

Estimated assessments upon each parcel of land to be assessed.
 Total assessment to be levied upon all the lands to be assessed.

K. Serial bonds to be issued to represent assessments of \$25.00 or over.

1. Number of years to run.

2. Actual rate of interest.

The full report to be made in conformity with the provisions of the "Special Assessment Investigation, Limitation and Majority Protest Act of 1931", and particularly with Section 3 thereof, and delivered to the Council.

Passed and adopted by the said Council of the said City of San Diego, California,

this 4th day of June, 1940, by the following vote, to-wit:

YEAS-Councilmen: Simpson, Weggenman, Housh, Fish, Knox, Flowers and Mayor Benbough

NAYS-Councilmen: None

ABSENT-Councilmen: None

ATTEST: P.J.BENBOUGH

Mayor of the City of San Diego, California

FRED W. SICK

City Clerk of the City of San Diego, California

By AUGUST M. WADSTROM

(SEAL)

I HEREBY CERTIFY that the above and foregoing resolution was passed by the Council of the said City of San Diego, at the time and by the vote, above stated.

FRED W. SICK

(SEAL)

City Clerk of the City of San Diego, California
By AUGUST M. WADSTROM

Deputy.

RESOLUTION NO. 71547 SPECIAL ASSESSMENT PROCEEDINGS FOR THE IMPROVEMENT OF THE ALLEY IN BLOCK 12, SUBDIVISION OF LOTS 20 TO 50, BLOCK N. TERALTA.

WHEREAS, this Council did by its Resolution No. 71202, do and determine all the things by Sections 2 and 13 of the "Special Assessment Investigation, Limitation and Majority Protest Act of 1931"; and

WHEREAS, the owners of more than fifteen per cent of the area of the proposed assessment district, as described in said Resolution No. 71202, did by their return post cards demand the investigation provided for by said Act; NOW, THEREFORE,

BE IT RESOLVED by this Council that it be, and it is hereby determined that the owners of more than fifteen per cent of the area of said assessment district by their return post cards did demand the making of the investigation as provided by said Act.

BE IT FURTHER RESOLVED, that the City Engineer of said City be, and he is hereby authorized and directed to prepare a written report upon the proposed improvement of the ALLEY IN BLOCK 12, SUBDIVISION OF LOTS 20 TO 50, BLOCK N, TERALTA, between the north line of Polk Avenue and the south line of Orange Avenue, in the City of San Diego, California, which report shall contain, in addition to the matters mentioned in Section 2cof said Act, the following information, to-wit:

A. Map, plat or diagram showing:

1. The nature, location and extent of the improvement.
2. Each separate lot or parcel of land to be assessed.

B. The total estimated improvement cost:

1. Incidental expenses to be separately shown.

2. Cost of each class of construction must be separately shown. C. Assessed value as per latest equalized County Assessment Roll.

1. Of each parcel to be assessed.

2. The total assessed value of lands to be assessed.

D. The total assessed value of improvements within the district.

E. Total true value of all lands to be assessed, determined as per Section 2 of said Act.

F. The true value of each parcel of the lands to be assessed.

G. The per parcel, and the total outstanding special assessments (exclusive of interest and penalties); showing:

1. Direct special assessments (as under 1911 Street Act). 2. Unpaid, levied advalorem special assessments.

H. Unlevied advalorem special assessments which will be levied upon each parcel of land to be assessed to pay principal of bonds theretofore issued.

1. Estimated on each parcel of land to be assessed.
2. Total estimated amount of such special assessments upon all the lands to be assessed. Said estimates to be proportioned according to the assessed value on said last equalized assessment roll, and also proportioned according to zones (if any), and the per-

I. Estimated direct and advalorem special assessments in all proceedings in which a resolution ordering work has been adopted, but assessment unlevied, showing:

1. Such estimates against each parcel of land to be assessed.

2. Total upon all the parcels of land to be assessed! The advalorem assess-

ments to be computed in the manner provided in paragraph (i) of Section 3 of said Limitation Act.

J. Estimated assessments to be levied in this proceeding as follows:

1. Estimated assessments upon each parcel of land to be assessed.
2. Total assessment to be levied upon all the lands to be assessed.
K. Serial bonds to be issued to represent assessments of \$25.00 or over.

erial bonds to be issued to represent assessments of \$25.00 or over l. Number of years to run.

2. Actual rate of interest.

The full report to be made in conformity with the provisions of the "Special Assessment Investigation, Limitation and Majority Protest Act of 1931," and particularly with Section 3 thereof, and delivered to the Council.

Passed and adopted by the said Council of the said City of San Diego, California, this 4th day of June, 1940, by the following vote, to-wit:

YEAS-Councinmen: Simpson, Weggenman, Housh, Fish, Knox, Flowers and Mayor Benbough

NAYS-Councilmen: None ABSENT-Councilmen: None

ATTEST: P.J.BENBOUGH

Mayor of the City of San Diego, California.

FRED W. SICK

City Clerk of the City of San Diego, California

(SEAL)

By AUGUST M. WADSTROM Deputy. I HEREBY CERTIFY that the above and foregoing resolution was passed by the Council of the said City of San Diego, at the time and by the vote, above stated.

(SEAL)

FRED W. SICK

City Clerk of the City of San Diego, California By AUGUST M. WADSTROM

· Deputy.

RESOLUTION NO. 71548 APPROVING ENGINEER'S REPORT AND FIXING TIME AND PLACE FOR HEARING THEREON - PORTION OF ARTHUR AVENUE.

WHEREAS, the City Engineer of the City of San Diego, California, having made and filed on the 28th day of May, 1940, with the Clerk of the Council of said City of San Diego, a report in writing, on the proposed improvement of ARTHUR AVENUE, between the easterly line of North Mountain View Drive and the west line of 35th Street, in the City of San Diego, California, in conformity with the provisions of the Special Assessment, Investigation, Limi tation and Majority Protest Act of 1931; and

WHEREAS, this Council has duly considered said report; NOW, THEREFORE, BE IT RESOLVED by the Council of the City of San Diego, as follows:

That said report of the City Engineer be, and the same is hereby approved by this

Council.

BE IT FURTHER RESOLVED, that Tuesday, the 9th day of July, 1940, at 10:00 o'clock in the fore noon of said day and the Council Chamber on the second floor of the City Hall, in said City of San Diego, be, and the same hereby are appointed as the time and place for hearing on said report; that it be, and it is hereby ordered that such hearing shall be held before the Council of said City; and that the City Clerk of said City be, and he is hereby authorized and directed to mail notice, with postage thereon prepaid, to each person to whom land in the proposed assessment district is assessed on the last equalized assessment County assessment roll, at his address as shown on said roll, and to any person, whether owner in fee or having a lien upon or legal or equitable interest in any land within the proposed dis trict, who has filed his name and address and a designation of the lands in which he is interested with said Clerk; said notice to be mailed at least thirty (30) days prior to the date of said hearing.

Passed and adopted by the said Council of the said City of San Diego, California,

this 4th day of June, 1940, by the following vote, to-wit:

YEAS-Councilmen: Simpson, Weggenman, Housh, Fish, Knox, Flowers and Mayor Benbough

NAYS-Councilmen: None ABSENT-Councilmen: None

> ATTEST: P.J.BENBOUGH Mayor of the City of San Diego, California FRED W. SICK City Clerk of the City of San Diego, California By AUGUST M. WADSTROM

Deputy. I HEREBY CERTIFY that the above and foregoing resolution was passed by the Council of the said City of San Diego, at the time and by the vote, above stated.

(SEAL)

(SEAL)

FRED W. SICK City Clerk of the City of San Diego, California By AUGUST M. WADSTROM

Deputy.

RESOLUTION NO. 71549 SPECIAL ASSESSMENT PROCEEDINGS FOR THE IMPROVEMENT OF A PORTION OF BOSTON AVENUE.

WHEREAS, this Council did by its Resolution No. 71204, do and determine all the things required by Sections 2 and 13 of the "Special Assessment Investigation, Limitation and Majority Protest Act of 1931"; and

WHEREAS, the owners of more than fifteen per cent of the area of the proposed assessment district, as described in said Resolution No. 71204, did by their return post cards demand the investigation provided for by said Act; NOW, THEREFORE,

BE IT RESOLVED by this Council that it be, and it is hereby determined that the

owners of more than fifteen per cent of the area of said assessment district by their return post cards did demand the making of the investigation as provided by said Act. BE IT FURTHER RESOLVED, that the City Engineer of said City be, and he is hereby

authorized and directed to prepare a written report upon the proposed improvement of BOSTON AVENUE, between the east line of 28th Street and the west line of 30th Street, in the City of San Diego, California, which report shall contain, in addition to the matters mentioned in Section 2 of said Act, the following information, to-wit:
A. Map, plat or diagram showing:

1. The nature, location and extent of the improvement. 2. Each separate lot or parcel of land to be assessed.

B. The total estimated improvement cost:

1. Incidental expenses to be separately shown.

2. Cost of each class of constructionmust be separately shown. C. Assessed value as per latest equalized County Assessment Roll.

1. Of each parcel to be assessed.

2. The total assessed value of lands to be assessed.

D. The total assessed value of improvements within the district.

E. Total true value of all lands to be assessed, determined as per Section 2 of said Act.

F. The true value of each parcel of the lands to be assessed.

G. The per parcel, and the total outstanding special assessments (exclusive of interest and penalties); showing:

1. Direct special assessments (as under 1911 Street Act). 2. Unpaid, levied advalorem special assessments.

H. Unlevied advalorem special assessments which will be levied upon each parcel of land to be assessed to pay principal of bonds theretofore issued.

1. Estimated on each parcel of land to be assessed.

2. Total estimated amount of such special assessments upon all the lands to be Said estimates to be proportioned according to the assessed value on said last equalized assessment roll, and also proportioned according to zones (if any), and the percentages of such zones.

I. Estimated direct and advalorem special assessments in all proceedings in which a

resolution ordering work has been adopted, but assessment unlevied, showing:

1. Such estimates against each parcel of land to be assessed. 2. Total upon all the parcels of land to be assessed. The advalorem assessments to be computed in the manner provided in paragraph (i) of Section 3 of said Limitation Act.

J. Estimated assessments to be levied in this proceeding as follows:

1. Estimated assessments upon each parcel of land to be assessed. 2. Total assessment to be levied upon all the lands to be assessed. K. Serial bonds to be issued to represent assessments of \$25.000 or over.

1. Number of years to run. 2. Actual rate of interest.

The full report to be made in conformity with the provisions of the "Special Assessment Investigation, Limitation and Majority Protest Act of 1931", and particularly with Section 3 thereof, and delivered to the Council.

Passed and adopted by the said Council of the said City of San Diego, California, this 4th day of June, 1940, by the following vote, to-wit:

NAYS-Councilmen: None

YEAS-Councilmen: Simpson, Weggenman, Housh, Fish, Knox, Flowers and Mayor Benbough ABSENT-Councilmen: None

> ATTEST: P.J.BENBOUGH Mayor of the City of San Diego, California FRED W. SICK

(SEAL)

City Clerk of the City of San Diego, California By AUGUST M. WADSTROM

Deputy. I HEREBY CERTIFY that the above and foregoing resolution was passed by the Council of the said City of San Diego, at the time and by the vote, above stated.

(SEAL)

FRED W. SICK City Clerk of the City of San Diego, California By AUGUST M. WADSTROM

Deputy.

RESOLUTION NO. 71550

ESTUDILLO STREET

WHEREAS, the Council of the City of San Diego proposes to adopt a resolution of intention under the Improvement Act of 1911, Stat. 1911, p. 730, and amendments thereto, for the grading of ESTUDILLO STREET, between the northeasterly line of Pacific Highway and the southwesterly line of Moore Street, in the City of San Diego, California; and

WHEREAS, the Council of the City of San Diego, pursuant to the authority vested in them by the provisions of the Improvement Act of 1911, and amendments thereto, will invite sealed proposals or bids for doing all of the work hereinbefore described, within said above described limits; NOW, THEREFORE,

BE IT RESOLVED by the Council of the City of San Diego, as follows:

That in connection with said work and in accordance with the provisions of Art. XII of the Charter of the City of San Diego, this Council does hereby ascertain and declare that the prevailing rate of per diem wages paid by private employers in the City of San Diego for the same quality of service for a day of eight (8) hours for each craft, laborer, type of workman or mechanic needed to execute said work is as follows:

	Per	8 hour day	Per hour
Asphalt raker		\$ 5.00	\$0.625
Asphalt spreader		5.00	0.625
Auto mechanic		6.00	0.75
Backfill machine operator		6.00	0.75
Blacksmith		6.00	0.75
Blademan		6.00	0.75
Bricklayer		12.00	1.50
Bricklayer tender		7.00	0.875
Bülldozer operator	4	6.00	0.75
Bulldozer operator over 50 HP	. يستخب	10.00	1.25
Carpenter		8.00	1.00
Caulker		6.00	0.75
Cement finisher		10.00	1.25
Clerk		6.00	0.75
Compressor operator	•	10.00	1.25
Concrete mixerman		7:00	0.875
Concrete spreader		5.00	0.625
Concrete tamper		5.00	0.625
Crane operator		9.00	1.125
Driller		7.00	· 0.875
Drill sharpener		6.00	0.75
Electrician		10.00	1.25
Engineer, hoisting		10.00	1.25
Engineer, asphalt plant		10.00	1.25
Finish machine operator		6.00	0.75
Form setter		6.00	0.75
Jackhammer man		7.00	0.875
Kettleman, asphalt or lead		6.00	0.75
Laborer, common	*	5.00	0.625
Materialman		5.00	0.75
Pipelayer		6.00	0.75
Plumber		10.00	1.25
Powderman		6.00	0.75
Pumpman		6.00	0.75
Reinforcing steel worker		10.00	1.25
Road grader operator		6.00	0.75 1.25
Roller operator		10.00	1.25
Shovel operator, 1 yard and over	•	10.00	1.25
Shovel operator, less than 1 yard		8.00	1.00
Shovel fireman and watchman		7.00	0.875
Shovel oiler		6.00	0.75
Teamster 50 HD	,	5.00	0.625
Tractor operator, over 50 HP		10.00	1.25
Tractor operator, 50 HP and under		6.00	0. <u>75</u>
Time kéeper		6.00	9.75
Trenching machine operator		10.00	1.25
Truck driver, 15,500 lbs and under		5.44	0.68
Truck driver, over 15,500 lbs Watchman	-	6.00	0.75
Welder		.5.00	0.625
MOTAGI		11.00	1.375

8.00 1.00 Skilled labor not above listed

Legal holidays, including Sundays and Saturdays where crafts work a five day week and other overtime when permitted by law, to be paid for at the rate of time and one-half. The foregoing schedule of prevailing rates of per diem wages and rates for overtime and legal holidays, is based, unless otherwise specified, upon a working day of eight hours. In the event that laborers, workmen and mechanics are employed less than eight hours per day, or other basis specified, the per diem wages shall be deemed to be that fraction of the foregoing rates that the number of hours of employment hears to eight hours, or other basis specified.

Passed and adopted by the said Council of the said City of San Diego, California,

this 4th day of June, 1940, by the following vote, to-wit:

YEAS-Councilmen: Simpson, Weggenman, Housh, Fish, Knox, Flowers and Mayor Benbough

NAYS-Councilmen: None

ABSENT-Councilmen: None

(SEAL)

ATTEST: P.J.BENBOUGH

Mayor of the City of San Diego, California FRED W. SICK

City Clerk of the City of San Diego, California

By AUGUST M. WADSTROM

Deputy. I HEREBY CERTIFY that the above and foregoing resolution was passed by the Council of the said City of San Diego, at the time and by the vote, above stated.

FRED W. SICK (SEAL)

City Clerk of the City of San Diego, California By AUGUST M. WADSTROM

Deputy.

RESOLUTION NO. 71551

BE IT RESOLVED by the Council of the City of San Diego, as follows: That the Diagram of the property affected or benefited by the work of improvement to be done on The Alley in Block 26, Ocean Beach, in said City of San Diego, as described in Resolution of Intention No. 70828, and to be assessed to pay the expenses thereof, which said diagram has been made by the City Engineer of the City of San Diego, California, pursu ant to directions from this Council, and which said diagram is dated June 3rd, 1940, be, and the same is hereby approved.

And the Clerk of said City is directed at the same time of this approval, to certify the fact and date thereof, and to immediately deliver said diagram so certified to the

City Engineer of said City.

RESOLUTION NO. 71552

BE IT RESOLVED by the Council of the City of San Diego, as follows: That the agreement entered into on May 29, 1940, between F.A.Rhodes, City Manager on behalf of the City of San Diego, and Nate Barnet, second party, wherein certain concessions were granted to second party in connection with the use of the City Stadium, including automobile parking concession at said Stadium, be, and the same is hereby ratified. Approved as to form by: JAMES J. BRECKENRIDGE

RESOLUTION NO. 71553

BE IT RESOLVED by the Council of the City of San Diego, as follows: That the agreement entered into on May 29, 1940, between F.A.Rhodes, City Manager on behalf of the City of San Diego, and Frank J. Guthrie and Tom H. Haynes, second party, wherein certain concessions were granted to second party in connection with the use of the City Stadium, including midget auto, motorcycle and bicycle races at said Stadium, be, and the same is hereby ratified.

RESOLUTION NO. 71554

BE IT RESOLVED by the Council of the City of San Diego, as follows: That the City Manager be, and he is hereby authorized and instructed to make and execute on behalf of the City, that certain agreement for assignment of relief workers, dated May 28, 1940, between The City of San Diego and State Relief Administration, for the employment of laborers to clean weeds from City-owned parking area and lots, between the 1st day of June, 1940, and the 1st day of November, 1940, for one hundred sixty (160) maximum number of man-hours per day, at the rate of fifty cents (\$0.50) per man-hour; the City's contribution to the Three Hundred Twenty Dollars (\$320.00) as against a sum to be made avail able by the State Relief Administration not to exceed One Thousand Nine Hundred Twenty Dollars (\$1,920.00); work to be performed under the supervision of T.T. Baines, of the Public Works Department of the City of San Diego. Presented by: F.A.RHODES

Approved as to form by: D.L.AULT Passed and adopted by the said Council of the said City of San Diego, California, this 4th day of June, 1940, by the following vote, to-wit:

YEAS-Councilmen: Simpson Weggenman, Housh, Fish, Knox, Flowers and Mayor Benbough

NAYS-Councilmen: None ABSENT-Councilmen: None

> ATTEST: P.J.BENBOUGH Mayor of the City of San Diego, California, FRED W. SICK City Clerk of the City of San Diego, California

(SEAL)

By AUGUST M. WADSTROM I HEREBY CERTIFY that the above and foregoing resolution was passed by the Council

of the said City of San Diego, at the time and by the vote, above stated. FRED W. SICK

(SEAL)

City Clerk of the City of San Diego, California By AUGUST M. WADSTROM

Deputy.

RESOLUTION NO. 71555

BE IT RESOLVED by the Council of the City of San Diego, as follows: The bills submitted by the City and County Convention Bureau covering bills for the expenditure of \$671.66, be and the request for payment thereof from the Advertising and Publicity Fund of the City of San Diego be, and it is hereby denied.

I HEREBY CERTIFY that the above and foregoing is a full, true and correct copy of Resolutions Nos. 71508 to 71555 inclusive of the Resolutions of the City of San Diego, Cali fornia, as passed and adopted by the Council of said City on the 4th day of June, 1940. FRED W. SICK

City Clerk of the City of San Diego, California

Helen in Willia Deputy.

 $\tt R$ ESOLUTION NO. 71556 BE IT RESOLVED by the Council of the City of San Diego, as follows: The matter of safeguarding the City's water systems is hereby continued with the committee consisting of the Mayor and City Manager, with power to act.

R E S O L U T I O N NO. 71557
BE IT RESOLVED by the Council of the City of San Diego, as follows: The Mayor and City Manager are hereby authorized to attend a meeting in Los Angeles on June 11, to confer with Mr. Herbert C. Legg, State Administrator of the Works Projects Administration regarding projects of interest to the City of San Diego. They are authorized to incur the necessary expense in connection with said trip.

RESOLVED by the Council of the City of San Diego, as follows: The City Attorney is hereby authorized and directed to draft the proper resolution, stating the City Council agrees to purchase approximately seven and one half acres in Mission Beach, south of the amusement center, offered by the Spreckels interests, for \$10,000. The east border is to front on the new allignment of Mission Boulevard.

RESOLUTION NO. 71559

BE IT RESOLVED by the Council of the City of San Diego, as follows: The City Council hereby goes on record as favoring the sale of property owned by t the City of San Diego, which will not be used for public purposes, in order to get said property on the tax rolls.

I HEREBY CERTIFY that the above and foregoing is a full, true and correct copy of Resolutions Nos. 71556 to 71559 inclusive of the Resolutions of the City of San Diego, California, as passed and adopted by the Council of said City on the 10th day of June, 1940. FRED W. SICK

City Clerk of the City of San Diego, California

By Klen in Willia Deputy.

R E S O L U T I O N NO. 71560

BE IT RESOLVED by the Council of the City of San Diego, as follows:

The protest of Oscar H. Gruner, et al, filed in the office of the City Clerk on

June 4, 1940, under Document No. 320720, against the Engineer's estimate on the cost for the

proposed work of improving 36th Street between Adams Avenue and Mt. View Drive, be and it is hereby denied, and all other protests are hereby denied.

RESOLVED by the Council of the City of San Diego, as follows: Permission is hereby granted to Herbert W. Sharman, 1902 - 31st Street, to erect a residence on Lots 16 and 17 Block 1 Roseville Heights, with a side yard of 4 feet, a rear yard of 14.0 feet and a lot coverage of 40 per cent.

Variance to the restrictions of Section 8a of Ordinance No. 8924, as amended, be,

and it is hereby granted on the property mentioned above.

RESOLUTION NO. 71562
BE IT RESOLVED by the Council of the City of San Diego, as follows:
Permission is hereby granted to Gordon K. Crosby, 1471 Union Street, to erect two single-family residences on Lots 1,2,3,4 Block 66 Pacific Beach, each residence to be on a parcel 62½ feet x 100 feet, facing Lamont Street.

Variance to the restrictions of Ordinance No. 119 New Series, is hereby granted

on the property mentioned above.

RESOLUTION NO. 71563
BE IT RESOLVED by the Council of the City of San Diego, as follows:
Permission is hereby granted to Peter Jorgensen, 4487 - 47th Street to erect a bungalow court on Lot 35 Granada Tract, not closer to the property line of 47th Street than fifteen feet.

The provisions of Setback Ordinance No. 12321 be and they are hereby suspended in so far as they relate to the property/mentioned above.

RESOLUTION NO. 71564

BE IT RESOLVED by the Council of the City of San Diego, as follows: An extension of ninety days time is hereby granted to J.W.Anderson, 3281 Wightman Street, from June 9, 1940, to erect three single-family residences on Lots 27 and 28 Tract 1353 Normal Heights, as petitioned for by Kenneth L. Mark and Elmer Warnes, 244 San Diego Trust & Savings Building, owners.

Variance to the restrictions of Ordinance No. 12989, as granted by Resolution

70574, is hereby granted for ninety days time from June 9, 1940.

RESO LUTION NO. 71565

BE IT RESOLVED by the Council of the City of San Diego, as follows: An extension of ninety days time is hereby granted to Herbert W. Sharman, 1902 -31st Street, from June 26, 1940, to construct a residence and garage in Zone R-1 on Lots 18 and 19 Block 1 Roseville Heights, with a side yard of 4 feet, a rear yard of 14 feet and a lot coverage of 40 per cent.

Variance to the restrictions of Section 8a of Ordinance No. 8924, as amended, as granted by Resolution 71036, is hereby granted for ninety days time from June 26, 1940.

RESOLUTION NO. 71566

BE IT RESOLVED by the Council of the City of San Diego, as follows: The petition of John Nonzeta, 4555 Fisher for a free license to collect and sell junk for a period of thirty days, be and it is hereby denied.

RESOLUTION NO. 71567

BE IT RESOLVED by the Council of the City of San Diego, as follows: The San Diego Consolidated Gas and Electric Company is hereby authorized and directed to light the following ornamental street lights in the Sunset Cliffs district:

The intersection of Santa Barbara & Moana Drive The intersection of Santa Barbara & Trieste Drive The intersection of Froude & Alhambra Street The intersection of Froude & Granger Street The intersection of Froude & Tivoli Street

The intersection of Guizot and Alhambra Street The intersection of Guizot and Granger Street The intersection of Novara and Terrace Street

The intersection of Novara and Granger Street The intersection of Hill Street and Devonshire Drive The intersection of Hill Street and Alexandria Drive The intersection of Algeciras Street and Cornish Drive

The San Diego Consolidated Gas and Electric Company is herebynauthorized and directed to install a 400 c.p. overhead lamp on Catalina Boulevard at Santa Barbara Street, and authorized and directed to discontinue the lamp now operating in the standard on Sunset Cliffs Boulevard at Guizot Street.

RESOLUTION NO. 71568

BE IT RESOLVED by the Council of the City of San Diego, as follows: An extension of sixty days from June 22, 1940, is hereby granted to V.R.Dennis, an individual, doing business as the V.R.Dennis Construction Company, in which to complete his contract for improving the Alley in Block 174 University Heights, as more particularly described in Resolution of Intention No. 70111.

RESOLUTION NO. 71569

BE IT RESOLVED by the Council of the City of San Diego, as follows: The petition for paving the Alley in Block 173 University Heights, contained in Document No. 320508, be and it is hereby granted. Type of pavement to be 4" asphalt concrete. The City Engineer is hereby authorized and directed to prepare and submit a plat of the district to be assessed for the proposed improvement.

RESOLUTION NO. 71570

BE IT RESOLVED by the Council of the City of San Diego, as follows: The offer of Mr. H.W.Merkley, 3655 Fifth Avenue, to donate a bronze tablet to be placed on the Ford Building in Balboa Park, bearing the inscription "The Citizens of San Diego appreciate the gift of this building by Henry and Edsel Ford 1935" be and it is here-

BE IT FURTHER RESOLVED that the Council thanks Mr. Merkley for his kind offer to provide a marker for the Ford Building erected for the California Pacific International Expo-

sition.

RESOLUTION NO. 71571

BE IT RESOLVED by the Council of the City of San Diego, as follows: Suspension of the provisions of Subdivision Ordinance No. 1025 New Series, requiring lots to be at least 125 feet deep facing a major street is hereby granted on a proposed subdivision of portion of Lot 12 Lemon Villa, to be known as PALMETTO TRACT.

RESOLUTION NO. 71572

BE IT RESOLVED by the Council of the City of San Diego, as follows: The tentative map of a proposed subdivision of portion of Lot 12 Lemon Villa, to be known as PALMETTO TRACT, is hereby approved, subject to the following condition: Before approval of the final map, a water main shall be laid to serve all the lots of the tract, the size and location to be as determined by the water department.

RESOLUTION NO. 71573

BE IT RESULVED by the Council of the City of San Diego, as follows: That the Purchasing Agent of the City of San Diego be, and he is hereby authorized and directed to advertise for sealed proposals or bids for furnishing the City of San Diego with subscriptions to magazines and newspapers in accordance with Notice to Bidders, Specifications, Bidding Instructions and Requirements on file in the office of the City Clerk and bearing Document No. 320903.

RESOLUTION NO. 71574 BE IT RESOLVED by the Council of the City of San Diego, as follows: That the Purchasing Agent of the City of San Diego be, and he is hereby authorized and directed to advertise for sealed proposals or bids for furnishing the City of San Diego with its requirements of Mazda incandescent lamps for a period of one year beginning July 15 1940, in accordance with Notice to Bidders, Specifications, Bidding Instructions and Require ments, on file in the office of the City Clerk bearing Document No. 320870. Approved as to form by: J.H.McKINNEY.

RESOLUTION NO. 71575

BE IT RESOLVED by the Council of the City of San Diego, as follows: The claim of Thomas R. Packer, 3963 Franklin Avenue, filed in the office of the City Auditor and Comptroller of said City on May 24, 1940, against the City of San Diego in the amount of \$10.00, claimed to be due on account of property damage when his automobile struck a hold in the street at or near National Avenue and 35th Street, be, and the same is hereby allowed.

BE IT FURTHER RESOLVED, that the City Auditor and Comptroller be, and he is hereby authorized and directed to make payment from the Small Claims Payment Fund of the sum of \$10.00, in full settlement of said claim, upon the delivery to said City Auditor and Comptroller of a duly executed release, the form of which shall be approved by the City Attorney R. E. S. O. L. U. T. I.O. N. NO. 71576

BE IT RESOLVED by the Council of the City of San Diego, as follows:

The claim of Ernest L. Smith, 1208 - 16th Street, filed in the office of the City
Auditor and Comptroller of said City on May 22, 1940, against the City of San Diego in the
amount of \$14.80, claimed to be due on account of property damage caused when his automobile
was struck by a City-owned pick-up truck; said accident occurring at the intersection of
Pacific Highway and Laurel Street, be, and the same is hereby allowed.

BE IT FURTHER RESOLVED that the City Auditor and Comptroller be, and he is hereby authorized and directed to make payment from the Small Claims Payment Fund of the sum of \$14.80, in full settlement of said claim, upon the delivery to said City Auditor and Comps troller of a duly executed release, the form of which shall be approved by the City Attorney.

RESOLUTION NO. 71577

BE IT RESOLVED by the Council of the City of San Diego, as follows:

Dr. Alex M. Lesem, Director of Health of the City of San Diego, be, and he is hereby authorized and empowered to attend the annual meeting of the Western Branch, American Public Health Association, to be held in Denver, Colorado, June 24th to June 27th, inclusive, 1940, for the purpose of securing information on public health matters of interest and importance to the City of San Diego and its inhabitants; and to incur expenses not to exceed \$50.00 in making said trip and attending said meeting. The expenses shall be paid from the funds of the Health Department of said City.

RESOLUTION NO. 71578

WHEREAS, the following Road Improvement Districts in the County of San Diego have unexpended balances remaining after all the bonds of the district have been retired:

AND WHEREAS, all the lands in said Road Improvement Districts have been annexed

to the City of San Diego; and

WHEREAS, the provisions of Section 26 of Chapter 232, Statutes of 1921, provides that all money remaining in the improvement interest and sinking fund after all bonds have been retired, shall be transferred to the General Fund of the City for the sole purpose of repairing and maintaining any road within the district; NOW, THEREFORE,

BE IT RESOLVED by the Council of the City of San Diego, as follows:

That the Board of Supervisors are hereby requested, pursuant to the provisions of Section 26 of Chapter 232, Statutes of 1921, to transfer the unexpended money remaining in the above-mentioned Road Improvement Districts to the General Fund of the City of San Diego, to be used for the sole purpose of repairing and maintaining any road in said districts.

Presented by: LOUIS F. WEGGENMAN

Approved as to form by: H.B.DANIEL

Passed and adopted by the said Council of the said City of San Diego, California,

this 11th day of June, 1940, by the following vote, to-wit:

YEAS-Councilmen: Simpson, Weggenman, Housh, Fish, Knox, and Flowers

NAYS-Councilmen: None ABSENT-Mayor Benbough

ATTEST: A.E.FLOWERS

Vice Mayor of the City of San Diego, California

FRED W. SICK

City Clerk of the City of San Diego, California

By AUGUST M. WADSTROM

(SEAL)

I HEREBY CERTIFY that the above and foregoing resolution was passed by the Council of the said City of San Diego, at the time and by the vote, above stated.

FRED W. SICK

(SEAL)

City Clerk of the City of San Diego, California
By AUGUST M. WADSTROM

Deputy.

RESOLUTION NO. 71579 GARRISON STREET AND EVERGREEN STREET.

BE IT RESOLVED by the Council of the City of San Diego, as follows:
That the plans, drawings, typical cross-sections, profiles and specifications for
the grading, paving and otherwise improving of GARRISON STREET, between the northwesterly
line of Rosecrans Street and the southeasterly line of Willow Street; and EVERGREEN STREET,
between the northeasterly line of Garrison Street and the southwesterly line of Hugo Street,
in the City of San Diego, California, as prepared by the City Engineer of the City of San
Diego and filed in the office of the City Clerk of said City on May 29, 1940, under Document
No. 320634, be, and the same are hereby approved and adopted as the official plans, drawings
typical cross-sections, profiles and specifications for said work and improvement.

typical cross-sections, profiles and specifications for said work and improvement.

BE IT FURTHER RESOLVED, that that certain Plat No. 1772, showing the exterior boundaries of the district to be included in the assessment for the work and improvement upon the said streets hereinabove mentioned, be, and the same is hereby approved; and the City Clerk of saidCity is hereby directed to file said plat in the office of the City Engineer of

said City.

RESOLUTION OF AWARD NO. 71580
ALLEY IN BLOCK 152, UNIVERSITY HEIGHTS, AND A PORTION OF POLK AVENUE.

RESOLVED, that the Council of the City of San Diego, California, having in open session on the 4th day of June, 1940, opened, examined and publicly declared all sealed proposals or bids for the following work to be done and improvement to be made in said City, towit:

All the street work and improvement described in Resolution of Intention No.71109, adopted by the Council on April 2, 1940, and on file in the office of the City Clerk of said City for the grading, paving and otherwise improving of the ALLEY IN BLOCK 152, UNIVERSITY

HEIGHTS, and POLK AVENUE, in the City of San Diego, California, within the limits and as particularly described in said Resolution of Intention. For a particular description of the work reference is hereby made to said Resolution of Intention. The costs and expenses of said work and improvement are to be assessed upon the district which is more particularly described in said Resolution of Intention. The said Council determined that serial bonds extending over a period ending nine years from the second day of January next succeeding the fifteenth day of the next October following their date, bearing interest at the rate of six per cent. per annum, shall be issued to represent assessments of twenty-five dollars or more for the expenses of said work and improvement, as provided by the Improvement Act of 1911, and amendments thereto. For further particulars, reference is hereby made to said Resolution of Intention Said Council hereby rejects all of said proposals or bids, except the next herein mentioned, and hereby awards the contract for said work or improvement to the lowest, regular responsible bidder, to-wit: To GRIFFITH COMPANY at the prices named in its bid, for said work, on file in the office of the Clerk of said City of San Diego, to-wit: 4" single concrete tile drain, in place, as shown on the plans, per lineal foot, \$ 0.45 4" double concrete tile drain, in place, as shown on the plans, per lineal foot, \$ 0.70 4" single cast iron pipe drain, in place, as shown on the plans, per lineal foot, \$ 0.90 4" double cast iron pipe drain, in place, as shown on the plans, per lineal foot, \$ 1.70 The City Clerk of said City is hereby directed to cause a notice of this award to be published twice in the San Diego Union, a daily newspaper published and circulated in said City, and hereby designated for that purpose by said Council. Passed and adopted by the said Council of the said City of San Diego, California, this 11th day of June, 1940, by the following vote, to-wit: YEAS-Councilmen: Simpson, Weggenman, Housh, Fish, Knox and Flowers NAYS - Councilmen: None ABSENT-Mayor Benbough ATTEST: A.E.FLOWERS Vice Mayor of the City of San Diego, California FRED W. SICK City Clerk of the City of San Diego, California (SEAL) By AUGUST M. WADSTROM Deputy. I HEREBY CERTIFY that the above and foregoing resolution was passed by the Council of the said City of San Diego, at the time and by the vote, above stated. FRED W. SICK (SEAL) City Clerk of the City of San Diego, California By AUGUST M. WADSTROM Deputy. RESOLUTION ORDERING WORK NO. 71581

ALLEY IN BLOCK C, ALTADENA, AND A PORTION OF THORN STREET. RESOLVED, by the Council of the City of San Diego, California, that the public interest and convenience require the work hereinafter described to be done, and therefore the said Council hereby orders the following work to be done and improvement to be made in said City, to-wit:

All the street work and improvement described in Resolution of Intention No.71344. adopted by the Council May 8, 1940, and on file in the office of the City Clerk of said City for the grading, paving and otherwise improving of the ALLEY IN BLOCK C, ALTADENA, and THORN STREET, in the City of San Diego, California, within the limits and as particularly described in said Resolution of Intention.

For a particular description of the work reference is hereby made to said Resolution of Intention.

The costs and expenses of said work and improvement are to be assessed upon the district which is more particularly described in said Resolution of Intention.

The said Council determined that serial bonds extending over a period ending nine years from the second day of January next succeeding the fifteenth day of the next October following their date, bearing interest at the rate of six per cent per annum, shall be issued to represent assessments of twenty-five dollars or more for the expenses of said work and im provement, as provided by the Improvement Act of 1911, and amendments thereto.

For further particulars, reference is hereby made to said Resolution of Intention. The City Clerk of said City is hereby directed to post conspicuously for five (5) days, on or near the Council chamber door of the said Council, in the manner and form required by law, a notice, with specifications, together with a copy of the prevailing wage adopted by Resolution No. 71306, adopted on the 30th day of April, 1940, all of which is more particularly set forth in the Resolution of Intention, inviting sealed proposals or bids for doing the work ordered; and said Clerk is hereby directed to publish twice in the San Diego Union a daily newspaper published and circulated in said City, and hereby designated for that purpose by said Council a notice inviting such proposals for doing the said work, and referring to the specifications and prevailing wage schedule posted or on file.

Passed and adopted by the said Council of the said City of San Diego, California, this 11th day of June, 1940, by the following vote, to-wit:

YEAS-Councilmen: Simpson, Weggenman, Housh, Fish, Knox and Flowers

NAYS-Councilmen: None ABSENT-Mayor Benbough

> ATTEST: A.E.FLOWERS Vice Mayor of the City of San Diegok California. FRED W. SICK City Clerk of the City of San Diego. California By AUGUST M. WADSTROM

(SEAL)

I HEREBY CERTIFY that the above and foregoing resolution was passed by the Council of the said City of San Diego, at the time and by the vote, above stated. FRED W. SICK

City Clerk of the City of San Diego, California (SEAL) By AUGUST M. WADSTROM

Deputy.

RESOLUTION OF INTENTION NO. 71582 GARRISON STREET AND EVERGREEN STREET.

RESOLVED, that it is the intention of the Council of the City of San Diego, California, to order the following work to be done and improvement to be made in said City, towit:

That portions of GARRISON STREET, in said City, between the northwesterly line of Rosecrans Street and the southeasterly line of Willow Street, be graded, and the subgrade prepared and paved with a two inch asphalt concrete wearing surface laid upon a four inch asphalt concrete base; and that existing gutters be surfaced with a two inch asphalt concrete wearing surface, and that Portland cement concrete sidewalk, cement concrete sewer laterals and appurtenances, and copper water service connections and appurtenances be constructed therein; and that certain existing culverts and wing walls therein be removed.

That the said work hereinabove described on GARRISON STREET, between a line parallel to and twenty-five feet southeasterly from the southeasterly line of Locust Street and the southeasterly line of Willow Street, shall be done to the modified grade shown and indicated upon the plans and profiles on file in the office of the City Clerk of said City, and hereinafter referred to; and reference is hereby made to said plans and profiles for the description of the grade at which the work is to be done.

That portions of EVERGREEN STREET, in said City, between the northeasterly line of Garrison Street and the southwesterly line of Hugo Street be graded, and the subgrade prepared and paved with a two inch asphalt concrete wearing surface laid upon a four inch as-

phalt concrete base.

That the said work hereinabove described on EVERGREEN STREET, between the north-easterly line of Garrison Street and the southwesterly line of Hugo Street, shall be done to the modified grade shown and indicated upon the plans and profiles on file in the office of the City Clerk of said City, and hereinafter referred to; and reference is hereby made to said plans and profiles for the description of the grade at which the work is to be done.

All of the said work hereinbefore generally described shall be constructed in the manner, at the locations, within the limits, of the materials, and of the dimensions as shown upon and in accordance with the plans, profiles, drawings, typical cross-sections and specifications therefor contained in Document No. 320634, on file in the office of the City Clerk of said City, and copies of which are on file in the office of the City Engineer of said City, and by this reference thereto all said plans, profiles, drawings, typical cross-

sections and specifications are made a part hereof.

The said Council hereby determines and declares that serial bonds shall be issued to represent each assessment of twenty-five dollars or more remaining unpaid after the full expiration of thirty days from the date of the warrant, to represent the expenses of said work and improvement. Said serial bonds shall extend over a period ending nine years from the second day of January next succeeding the fifteenth day of the next October following their date, and an even annual proportion of the principal sum thereof shall be payable by coupon on the second day of January every year after the fifteenth day of the next October following their date until the whole is paid. Said bonds shall bear interest at the rate of six per cent per annum, interest payable semi-annually by coupon on all sums unpaid until the whole of said principal and interest are paid. Said bonds shall be issued and the principal and interest thereof shall be paid under and in pursuance of the Improvement Act of 1911, and amendments thereto.

That the contemplated work and improvement hereinbefore mentioned is in the opinion of said Council of more than local and ordinary public benefit, and the expenses of such work and improvement are made chargeable upon the district hereinafter described, and said Council does hereby declare said district to be the district benefited by said work and improvement, and to be assessed to pay the costs and expenses thereof. Said district is described as follows, to-wit: All that real property in the said City of San Diego included within the exterior boundary lines of said district, as shown upon that certain plat No.1772, indicating the exterior boundary lines of such district, which plat, approved by the Council, is on file in the office of the City Engineer of said City; excepting therefrom all public streets, roads, alleys, avenue and highways. Reference is hereby made to said plat for a particular description of such district.

The Council in accordance with the provisions of Art. XII of the Charter of said City, have ascertained and declared by the adoption of Resolution No. 71400, adopted on the 14th day of May, 1940, that the prevailing rate of per diem wages paid by private employers in the said City of San Diego, for the same quality of service for a day of eight (8) hours for each craft, labor, type of workman or mechanic needed to execute said work, is as follows:

Per 8 hour day

Per hour

	Per 8 hour day	Per hour
Asphalt raker	\$ 5.00	\$0.625
Asphalt spreader	5.00	0.625
Auto mechanic	6. 00	0.75
Backfill machine operator	6.00	0 . 75
Blacksmith	6.00	0.75
Blademan	6.00	0 . 75
Bricklayer	12.00.	1.50
Bricklayer tender	7.00	0.875
Bulldozer operator	6.00	0.75
Bulldozer operator over 50 HP	10.00	1.25
Carpenter	. 8.00	1.00
Caulker	6.00	0.75
Cement finisher	10.00	1.25
Clerk	6.00	o. , 75
Compressor operator	10.00	1.25
Concrete mixerman	7.00	0.875
Concrete spreader	5∙00	0.625
Concrete tamper	· 5.00	0.625
Crane operator	9.00	1.125
Driller	7. 00	0.875
Drill sharpener	6.00	0.75
Electrician	10.00	1.25
Engineer, hoisting	10.00	1.25
Engineer, asphalt plant	10.00	1.25
Finish machine operator	6.00	0.75
Form setter	6.00	0.75
Jackhammer mane	7.00	0.875
Kettleman, asphalt or lead	6.00	0.75
Laborer, common	5.00	0.625
Materialman	6.00	0.75
Pipelayer	6.00	0.75
Plumber	10.00	1.25
Powderman	6.00	0.75
Pumpman	6.00	0.75
Reinforcing steel worker	10.00	1.25
Road grader operator	6.00	0.75
Roller operator	10.00	1.25

```
Shovel operator, 1 yard and over
                                                  10.00
                                                              1.25
                                                   8.00
Shovel operator, less than 1 yard
                                                              1.00
                                                   7.00
6.00
                                                              0.875
Shovel fireman and watchman
                                                              0.75
Shovel oiler
                                                              0.625
Teamster
                                                   5.00
                                                              1.25
0.75
0.75
1.25
0.68
Tractor operator, over 50 HP Tractor operator, 50 HP and under
                                                  10.00
                                                   6.00
                                                   6.00
Time keeper
Trenching machine operator
                                                 10.00
                                                   5.44
Truck driver, 15,500 lbs and under
                                                              0.75
Truck driver, over 15,500 lbs
                                                   5.00
Watchman
                                                  11.00
Welder
                                                              1.00
                                                   8.00
Skilled labor not above listed
Legal holidays, including Sundays and Saturdays where crafts work a five day week,
```

and other overtime when permitted by law, to be paid for at the rate of time and one half.
NOTICE IS HEREBY GIVEN, that on Tuesday, the 9th day of July, 1940, at 10:00 o'clock A.M., in the Council Chamber of the City Hall of said The City of San Diego, any and

all persons having any objections to the proposed work or improvement, to the grade at which said work is to be done, or to the extent of the district to be assessed to pay the costs and expenses of said proposed work or improvement, may appear before said Council and show cause why said proposed improvement should not be carried out in accordance with this Resolution.

That the Clerk of said City be, and he is hereby directed to cause this Resolution of Intention to be published twice in the San Diego Union, a daily newspaper published and

circulated in said City, and hereby designated for that purpose by the Council. That the Clerk of said City be, and is hereby directed to mail notice of the

adoption of this Resolution of Intention, postage prepaid, to all persons owning real property proposed to be assessed, whose names and addresses appear on the last equalized County Assessment Roll, at his address as shown upon such roll, and to any person, whether owner in fee or having a lien upon, or legal or equitable interest in any land within said proposed district, who has filed his name and address and the designation of the land in which he is interested with the Clerk of said City, all in the time, form and manner required by law.

The Clerk of said City shall, upon completion of the mailing of said notices, file

with the City Council an affidavit setting forth time and manner of the compliance with the

above requirements for mailing such notices.

That the City Engineer of said City shall, after the adoption of this Resolution of Intention, cause to be conspicuously posted along the line of said contemplated work or improvement, at not more than three hundred feet in distance apart, but not less than three in all, notices of the passage of this Resolution of Intention, and when the work to be done is only upon an entire crossing or intersection, or any part thereof, he shall cause such notices to be conspicuously posted in front of each quarter block or irregular block liable to be assessed, and when the work is chargeable upon a district, he shall cause such notices to be conspicuously posted upon all open streets within such district at not more than three hundred feet in distance apart on each street so posted; all in the time, form and manner required by law; and thereupon said City Engineer shall cause to be filed in the office of the City Clerk of said City, an affidavit showing the posting of said notices of improvement.

All of the herein proposed work shall be done in pursuance of an Act of the Legislature of the State of California, designated as the "Improvement Act of 1911," approved

April 7, 1911, and amendments thereto.

Passed and adopted by the said Council of the said City of San Diego, California, this 11th day of June, 1940, by the following vote, to-wit:

YEAS-Councilmen: Simpson, Weggenman, Housh, Fish, Knox and Flowers

NAYS-Councilmen: None ABSENT-Mayor Benbough

ATTEST: A.E.FLOWERS Vice Mayor of the City of San Diego, California FRED W. SICK City Clerk of the City of San Diego, California By AUGUST M. WADSTROM

(SEAL)

I HEREBY CERTIFY that the above and foregoing resolution was passed by the Council of the said City of San Diego, at the time and by the vote, above stated. FRED W. SICK

(SEAL)

City Clerk of the City of San Diego, California By AUGUST M. WADSTROM

Deputy.

RESOLUTION NO. 71583 DIRECTING NOTICE INVITING SEALED PROPOSALS. SAN DIEGO LIGHTING DISTRICT NO. 1.

BE IT RESOLVED by the Council of the City of San Diego, California, as follows: That the City Clerk of the City of San Diego, California, be, and he hereby is, directed to publish for two days, in the newspaper hereinafter designated, in the manner and form required by law, notice inviting sealed proposals or bids for doing all of the following work, to-wit:

The furnishing of electric current for the lighting of the ornamental street lights located on the following streets, in the City of San Diego, California, to-wit:

> INDIA STREET, between Ivy Street and Broadway; COLUMBIA STREET, between Beech Street and Broadway; STATE STREET, between Elm Street and Broadway; UNION STREET, between B Street and Broadway; FRONT STREET, between B Street and Broadway; FERST AVENUE, between Beech Street and Broadway; SECOND AVENUE, between B Street and Broadway; THIRD AVENUE, between A Street and Market Street; FOURTH AVENUE, between Ivy Street and Market Street; FIFTH AVENUE, between Laurel Street and K Street; SIXTH AVENUE, between A Street and Island Avenue; SEVENTH AVENUE, between Beech Street and F Street; EIGHTH AVENUE, between Beech Street and Market Street; NINTH AVENUE, between B Street and Market Street; TENTH AVENUE, between B Street and Market Street; ELEVENTH AVENUE, between B Street and Market Street; TWELFTH AVENUE, between Russ Boulevard and Imperial Avenue; SIXTEENTH STREET, between C Street and the south line of Sherman's Addition; ASH STREET, between Seventh Avenue and Eighth Avenue; A STREET, between India Street and Eighth Avenue; B STREET, between Kettner Boulevard and Twelfth Avenue; C STREET, between Kettner Boulevard and Twelfth Avenue;

BROADWAY, between Pacific Highway and Sixteenth Street; E STREET, between India Street and Sixteenth Street; F STREET, between Columbia Street and Sixteenth Street;

MARKET STREET, between the east line of State Street produced south and Sixteenth

Street;

IMPERIAL AVENUE, between National Avenue and Thirteenth Street; and

NATIONAL AVENUE, between Twelfth Avenue and Sixteenth Street.

Such furnishing of electric current shall be for the period of one year from and

including July 1, 1940, to-wit, to and including June 30, 1941.

All of said work shall be done strictly in accordance with the plans and specifications contained in the report of the City Engineer of said City, being document entitled, "Engineer's Reportand Assessment for San Diego Lighting District No. 1," filed April 22,1940, in the office of the City Clerk of said City.

That the SAN DIEGO UNION, a daily newspaper, published and circulated and of general circulation on said City of San Diego, is hereby designated as the newspaper in which said notice inviting sealed proposals for doing the said work, shall be published, in the

manner and form, and by the persons required by law.

Passed and adopted by the said Council of the said City of San Diego, California,

this 11th day of June, 1940, by the following vote, to-wit: YEAS-Councilmen: Simpson, Weggenman, Housh, Fish and Flowers

NAYS-Councilmen: None ABSENT-Mayor Benbough

ATTEST: A.E.FLOWERS

Vice Mayor of the City of San Diego, California FRED W. SICK

City Clerk of the City of San Diego, California
By AUGUST M. WADSTROM

y Augusi M. Wabsikum Deputy

I HEREBY CERTIFY that the above and foregoing resolution was passed by the Council of the said City of San Diego, at the time and by the vote above stated.

(SEAL)

(SEAL)

FRED W. SICK
City Clerk of the City of San Diego, California
By AUGUST M. WADSTROM

Deputy.

R E S O L U T I O N NO. 71584
APPOINTING TIME AND PLACE FOR HEARING PROTESTS, AND
DIRECTING CLERK TO GIVE NOTICE OF SAID HEARING.
MISSION BEACH LIGHTING DISTRICT NO. 2.

WHEREAS, the City Engineer of the City of San Diego, California, having made and filed on the 29th day of May, 1940, with the Clerk of the Council of said City of San Diego, a report, in writing, as required by Resolution of Intention No. 71390, adopted by said Council on the 14th day of May, 1940, and on file in the office of the City Clerk of said City, and said Clerk having presented the said report to said Council for consideration, and said report appearing in all particulars to be in the form and substance required by law, NOW, THEREFORE,

BE IT RESOLVED by the Council of the City of San Diego, as follows:
That Tuesday the 9th day of July, 1940, at 10:00 o'clock in the fore noon of said day, and the Council Chamber on the third floor of the City Hall, in said City of San Diego, be, and the same hereby are, appointed as the time and place for hearing protests in relation to the following proposed improvement, to-wit:

The furnishing of electric current for the lighting of the street lamps on mast arms attached to the poles located in MISSION BOULEVARD, between the southerly extremity of said Mission Boulevard and the southerly line of San Fernando Place, in Mission Beach, in the City of San Diego, California, together with the maintenance of said mast arms, wires and lamps on said Mission Boulevard, between the limits above mentioned. Such furnishing of electric current and such maintenance of appliances shall be for a period of one year from and including August 17, 1940, to-wit, to and including August 16, 1941.

And said Clerk of said Council is hereby directed to cause to be conspicuously posted along all streets and parts of streets and other public places and rights of way owned or held by said City where any work or improvement described in said Resolution of Intention is to be done or made, notices of the passage of said Resolution of Intention and of the filing of said report, in the manner and in the form required by law, and shall also cause a notice similar in substance to be published by two consecutive insertions in the San Diego Union, a daily newspaper published and circulated in the City of San Diego, said newspaper being hereby designated by said Council for that purpose.

And said Clerk is hereby further directed to post and publish the said notice, as above provided, at least ten days before the date set for the hearing of said protests.

Passed and adopted by the said Council of the said City of San Diego, California,

this 11th day of June, 1940, by the following vote, to-wit: YEAS-Councilmen: Simpson, Weggenman, Housh, Fish, Knox and Flowers NAYS-Councilmen: None

ABSENT-Mayor Benbough

ATTEST: A.E.FLOWERS
Vice Mayor of the City of San Diego, California
RRED W. SICK
City Clerk of the City of San Diego, California
By AUGUST M. WADSTROM

(SEAL)

I HEREBY CERTIFY that the above and foregoing resolution was passed by the Council of the said City of San Diego, at the time and by the vote, above stated.

(SEAL)

FRED W. SICK
City Clerk of the City of San Diego, California
By AUGUST M. WADSTROM

Deputy.

RESOLUTION NO. 71585
APPOINTING TIME AND PLACE FOR HEARING PROTESTS, AND DIRECTING CLERK TO GIVE NOTICE OF SAID HEARING. OCEAN BEACH LIGHTING DISTRICT NO. 1.

WHEREAS, the City Engineer of the City of San Diego, California, having made and filed on the 29th day of May, 1940, with the Clerk of the Council of said City of San Diego, a report, in writing, as required by Resolution of Intention No. 71389, adopted by said Council on the 14th day of May, 1940, and on file in the office of the City Clerk of said City, and said Clerk having presented the said report to said Council for consideration, and said report apearing in all particulars to be in the form and substance required by law, NOW, THEREFORE.

BE IT RESOLVED by the Council of the City of San Diego, as follows:

That Tuesday, the 9th day of July, 1940, at 10:00 o'clock in the fore noon of said day, and the Council Chamber on the third floor of the City Hall, in said City of San Diego, be, and the same hereby are, appointed as the time and place for hearing protests in relation to the following proposed improvement, to-wit:

The furnishing of electric current for the lighting of the ornamental street lights located on the following streets, in the City of San Diego, California, to-wit: ABBOTT STREET, between Newport Avenue and West Point Loma Boulevard; NEWPORT AVENUE, between Abbott Street and Sunset Cliffs Boulevard;

NEWPORT AVENUE, between Abbott Street and Sunset Cliffs Boulevard; SANTA MONICA AVENUE, between Abbott Street and Bacon Street; BACON STREET, between Newport Avenue and Santa Monica Avenue; and VOLTAIRE STREET, between Abbott Street and Froude Street.

Such furnishing of electric current shall be for the period of one year, from neluding August 14 1940 to-wit to and including August 13 1941

and including August 14, 1940, to-wit, to and including August 13, 1941.

And said Clerk of said Council is hereby directed to cause to be conspicuously posted along all streets and parts of streets and other public places and rights of way owned or held by said City where any work or improvement described in said Resolution of Intention is to be done or made, notices of the passage of said Resolution of Intention and of the filing of said report, in the manner and in the form required by law, and shall also cause a notice similar in substance to be published by two consecutive insertions in the San Diego Union, a daily newspaper published and circulated in the City of San Diego, said newspaper being hereby designated by said Council for that purpose.

And said Clerk is hereby further directed to post and publish the said notice, as above provided, at least ten days before the date set for the hearing of said protests.

Passed and adopted by the said Council of the said City of San Diego, California,

this 11th day of June, 1940, by the following vote, to-wit: YEAS-Councilmen: Simpson, Weggenman, Housh, Fish, Knox and Flowers

NAYS-Councilmen: None ABSENT-Mayor Benbough

ATTEST: A.E.FLOWERS

Vice Mayor of the City of San Diego, California

FRED W. SICK

(SEAL)

City Clerk of the City of San Diego, California

By AUGUST M. WADSTROM

I HEREBY CERTIFY that the above and foregoing resolution was passed by the Council of the said City of San Diego, at the time and by the vote, above stated.

FRED W. SICK

(SEAL)

City Clerk of the City of San Diego, California.

By AUGUST M. WADSTROM

Deputy.

RESOLUTION NO. 71586
APPROVING ENGINEER'S REPORT AND FIXING TIME AND PLACE
FOR HEARING THEREON - PORTION OF MAIN STREET.

WHEREAS, the City Engineer of the City of San Diego, California, having made and filed on the 29th day of May, 1940, with the Clerk of the Council of said City of San Diego, a report in writing, on the proposed improvement of MAIN STREET, between the southeasterly boundary line of the City of San Diego and the east line of 32nd Street, in the City of San Diego, California, in conformity with the provisions of the Special Assessment, Investigation, Limitation and Majority Protest Act of 1931; and

WHEREAS, this Council has duly considered said report; NOW, THEREFORE, BE IT RESOLVED by the Council of the City of San Diego, as follows:

That said report of the City Engineer be, and the same is hereby approved by

BE IT FURTHER RESOLVED, that Tuesday, the 16th day of July, 1940, at 10:00 o'clock in the fore noon of said day and the Council Chamber on the second floor of the City Hall, in said City of San Diego, be, and the same hereby are appointed as the time and place for hearing on said report; that it be, and it is hereby ordered that such hearing shall be held before the Council of said City; and that the City Clerk of said City be, and he is hereby authorized and directed to mail notice, with postage thereon prepaid, to each person to whom land in the proposed assessment district is assessed on the last equalized assessment County assessment roll, at his address as shown on said roll, and to any person, whether owner in fee or having a lien upon or legal or equitable interest in any land within the proposed district, who has filed his name and address and a designation of the lands in which he is interested with said Clerk; said notice to be mailed at least thirty (30) days prior to the date of said hearing.

Passed and adopted by the said Council of the said City of San Diego, California, this 11th day of June, 1940, by the following vote, to-wit:

YEAS-Councilmen: Simpson, Weggenman, Housh, Fish, Knox and Flowers NAYS-Councilmen: None

ABSENT-Mayor Benbough

ATTEST: A.E.FLOWERS

Vice Mayor of the City of San Diego, California
FRED W. SICK

CCity Clerk of the City of San Diego, California
By AUGUST M. WADSTROM

(SEAL)

I HEREBY CERTIFY that the above and foregoing resolution was passed by the Council of the said City of San Diego, at the time and by the vote, above stated.

cil of the said City of San Diego, at the time and by the vote, above stated FRED W. SICK (SEAL) City Clerk of the City of San Diego.

City Clerk of the City of San Diego, California
By AUGUST M. WADSTROM
Deputy.

R E S O L U T I O N NO, 71587 APPROVING ENGINEER'S REPORT AND FIXING TIME AND PLACE FOR HEARING THEREON - ALLEY IN BLOCK 1, CARMEL HEIGHTS.

WHEREAS, the City Engineer of the City of San Diego, California, having made and filed on the 31st day of May, 1940, with the Clerk of the Council of said City of San Diego, a report in writing, on the proposed improvement of the ALLEY IN BLOCK 1, CARMEL HEIGHTS, between the north line of Palm Street and the south line of Redwood Street, in the City of San Diego, California, in conformity with the provisions of the Special Assessment, Investigation, Limitation and Majority Protest Act of 1931; and

gation, Limitation and Majority Protest Act of 1931; and
WHEREAS, this Council has duly considered said report; NOW, THEREFORE,
BE IT RESOLVED by the Council of the City of San Diego, as follows:
That said report of the City Engineer be, and the same is hereby approved by this

Council.

BE IT FURTHER RESOLVED, that Tuesday the 16th day of July, 1940, at 10:00 o'clock

in the fore noon of said day and the Council Chamber on the second floor of the City Hall, in said City of San Diego, be, and the same hereby are appointed as the time and place for hearing on said report; that it be, and it is hereby ordered that such hearing shall be held before the Council of said City; and that the City Clerk of saidCity be, and he is hereby authorized and directed to mail notice, with postage thereon prepaid, to each person to whom land in the proposed assessment district is assessed on the last equalized assessment County assessment roll, at his address as shown on said roll, and to any person, whether owner in fee or having a lien upon or legal or equitable interest in any land within the proposed district, who has filed his name and address and a designation of the lands in which he is interested with said Clerk; said notice to be mailed at least thirty (30) days prior to the date of said hearing.

Passed and adopted by the said Council of the said City of San Diego, California, this 11th day of June, 1940, by the following vote, to-wit: YEAS-Councilmen: Simpson, Weggenman, Housh, Fish, Knox and Flowers

NAYS-Councilmen: None ABSENT-Mayor Benbough

ATTEST: A.E.FLOWERS

Vice Mayor of the City of San Diego, California
FRED W. SICK

City Clerk of the City of San Diego, California
By AUGUST M. WADSTROM

(SEAL)

Deputy.

I HEREBY CERTIFY that the above and foregoing resolution was passed by the Council of the said City of San Diego, at the time and by the vote, above stated.

(SEAL)

FRED W. SICK
City Clerk of the City of San Diego, California
By AUGUST M. WADSTROM

Deputy.

RESOLUTION NO. 71588
SPECIAL ASSESSMENT PROCEEDINGS FOR THE IMPROVEMENT
OF A PORTION OF IBSEN STREET.

WHEREAS, this Council did by its Resolution No. 71257, do and determine all the things required by Sections 2 and 13 of the "Special Assessment Investigation, Limitation and Majority Protest Act of 1931"; and

WHEREAS, the owners of more than fifteen per cent of the area of the proposed assessment district, as described in said Resolution No. 71257, did by their return post cards demand the investigation provided for by said Act; NOW, THEREFORE,

BE IT RESOLVED by this Council that it be, and it is hereby determined that the owners of more than fifteen per cent of the area of said assessment district by their return post cards did demand the making of the investigation as provided by said Act.

BE IT FURTHER RESOLVED, that the City Engineer of said City be, and he is hereby authorized and directed to prepare a written report upon the proposed improvement of IBSEN STREET, between the northwesterly line of Rosecrans Street and the southeasterly line of Evergreen Street, in the City of San Diego, California, which report shall contain, in addition to the matters mentioned in Section 2 of said Act, the following information, to-wit:

A. Map, plat or diagram showing:

1. The nature, location and extent of the improvement.
2. Each separate lot or parcel of land to be assessed.

B. The total estimated improvement cost:

1. Incidental expenses to be separately shown.

2. Cost of each class of construction must be separately shown.

C. Assessed value as per latest equalized County Assessment Roll.

1. Of each parcel to be assessed.

2. The total assessed value of lands to be assessed.

D. The total assessed value of improvements within the district.

E. Total true value of all lands to be assessed, determined as per Section 2 of

said Act.

F. The true value of each parcel of the lands to be assessed.

G. The per parcel, and the total outstanding special assessment (exclusive of interest and penalties); showing:

1. Direct special assessments (as under 1911 Street Act).

2. Unpaid, levied advalorem special assessments.

H. Unlevied advalorem special assessments which will be levied upon each parcel of land to be assessed to pay principal of bonds theretofore issued.

1. Estimated on each parcel of land to be assessed.

2. Total estimated amount of such special assessments upon all the lands to be assessed. Said estimates to be proportioned according to the assessed value on said last equalized assessment roll, and also proportioned according to zones (if any), and the percentages of such zones.

I. Estimated direct and advalorem special assessments in all proceedings in which a resolution ordering work has been adopted, but assessment unlevied, showing:

1. Such estimates against each parcel of land to be assessed.

2. Total upon all the parcels of land to be assessed. The advalorem assessments to be computed in the manner provided in paragraph (i) of Section 3 of said Limitation Act.

J. Estimated assessments to be levied in this proceeding as follows:

1. Estimated assessments upon each parcel of land to be assessed.

2. Total assessment to be levied upon all the lands to be assessed. K. Serial bonds to be issued to represent assessments of \$25.00 or over.

1. Number of years to run.

2. Actual rate of interest.

The full report to be made in conformity with the provisions of the "Special Assessment Investigation, Limitation and Majority Protest Act of 1931," and particularly with Section 3 thereof, and delivered to the Council.

Passed and adopted by the said Council.

Passed and adopted by the said Council of the said City of San Diego, California, this 11th day of June, 1940, by the following vote, to-wit:

YEAS-Councilmen: Simpson, Weggenman, Housh, Fish, Knox and Flowers

NAYS-Councilmen: None ABSENT-Mayor Benbough

ATTEST: A.E.FLOWERS

Vice Mayor of the City of San Diego, California
FRED W. SICK

City Clerk of the City of San Diego, California
By AUGUST M. WADSTROM

(SEAL)

I HEREBY CERTIFY that the above and foregoing resolution was passed by the Council of the said City of San Diego, at the time and by the vote, above stated.

FRED W. SICK

City Clerk of the City of San Diego, California
By AUGUST M. WADSTROM, Deputy

R E S O L U T I O NE NO.71589 RESOLUTION DETERMINING THAT THE PROPOSED ASSESSMENT FOR THE IMPROVEMENT OF THE ALLEY IN BLOCK 8, SUBDIVISION OF LOTS 20 TO 50, BLOCK N, TERALTA, IN THE CITY OF SAN DIEGO, WILL NOT EXCEED THE LIMITATIONS OF THE SPECIAL ASSESSMENT INVESTIGATION, LIMITATION AND MAJORITY PROTEST ACT OF 1931 AND AMENDMENTS THERETO.

WHEREAS, the City Engineer of the City of San Diego, California, did on the 22nd day of April, 1940, file with the Clerk of the Council of said City a written report on the proposed improvement of the ALLEY IN BLOCK 8, SUBDIVISION OF LOTS 20 TO 50, BLOCK N, TERALTA within the limits and as particularly described in Resolution No. 70598, adopted by the Coun cil of said City January 9, 1940, in conformity with the provisions of the Special Assessment Investigation, Limitation and Majority Protest Act of 1931 and amendments thereto; and WHEREAS, all investigations and reports provided for by said Act in connection

with the said proposed improvement have been completed; NOW, THEREFORE BE IT RESOLVED by the Council of the City of San Diego, as follows:

That the proposed assessment for the improvement of the ALLEY IN BLOCK 8, SUBDIVI SION OF LOTS 20 TO 50, BLOCK N, TERALTA, within the limits and as particularly described in said Resolution No. 70598, will not exceed the limitations of the Special Assessment Investigation, Limitation and Majority Protest Act of 1931 and amendments thereto.

BE IT FURTHER RESOLVED that the City Engineer is hereby authorized and directed to prepare the necessary plans and specifications for the grading, paving and otherwise improving of the ALLEY IN BLOCK 8, Subdivision of Lots 20 to 50, BLOCK N, TERALTA, within the limits and as particularly described in said Resolution No. 70598.

Passed and adopted by the said Council of the said City of San Diego, California, this 11th day of June, 1940, by the following vote, to-wit:

YEAS-Councilmen: Simpson, Weggenman, Housh, Fish, Knox and Flowers

NAYS-Councilmen: None ABSENT-Mayor Benbough

(SEAL)

ATTEST: A.E.FLOWERS Vice Mayor of the City of San Diego, California FRED W. SICK City Clerk of the City of San Diego, California By AUGUST M. WADSTROM

Deputy.

I HEREBY CERTIFY that the above and foregoing resolution was passed by the Council of the said City of San Diego, at the time and by the vote, above stated. FRED W. SICK

(SEAL)

City Clerk of the City of San Diego, California By AUGUST M. WADSTROM

Deputy.

RESOLUTION NO. 71590
RELATING TO DEMAND OF PROPERTY OWNERS FOR REPORT UNDER THE SPECIAL ASSESSMENT INVESTIGATION, LIMITATION AND MAJORITY PROTEST ACT OF 1931--PORTIONS OF DICKENS STREET AND EMERSON STREET.

It appearing to the Council that more than thirty (30) days have elapsed since the postcard notices have been served on the property owners in the proposed district to be assessed to pay the costs and expenses of grading, paving and otherwise improving DICKENS STREET, between the southeasterly line of Evergreen Street and the northeasterly prolongation of the southeasterly line of Lot 10, Block 29, Roseville; and EMERSON STREET, between the southeasterly line of Rosecrans Street and the northwesterly line of Scott Street, in the City of San Diego, California; and that the return postcards of such property owners demanding an investigation and report under said Act have been by this Council fully considered and computed; NOW, THEREFORE,

BE IT RESOLVED, and it is hereby ordered and determined that the owners of 15% of the area of the proposed district have not demanded such investigation and report.

BE IT FURTHER RESOLVED that the City Engineer is hereby authorized and directed to prepare the necessary plans and specifications for the grading, paving and otherwise improving DICKENS STREET and EMERSON STREET, within the limits hereinabove described. Passed and adopted by the said Council of the said City of San Diego, California,

this 11th day of June, 1940, by the following vote, to-wit: YEAS-Councilmen: Simpson, Weggenman, Housh, Fish, Knox and Flowers

NAYS-Councilmen: None ABSENT-Mayor Benbough

ATTEST: A.E.FLOWERS. Vice Mayor of the City of San Diego, California FRED W. SICK City Clerk of the City of San Diego, California By AUGUST M. WADSTROM

(SEAL)

I HEREBY CERTIFY that the above and foregoing resolution was passed by the Council of the said City of San Diego, at the time and by the vote, above stated.

FRED W. SICK (SEAL)

City Clerk of the City of San Diego, California. By AUGUST M. WADSTROM . Deputy.

RESOLUTION NO. 71591

WHEREAS, the City Engineer of the City of San Diego, California, in accordance with the provisions of the "Special Assessment Investigation, Limitation and Majority Protest Act of 1931" and amendments thereto, and as directed by Resolution No. 70426 of the Council of said City, has prepared and filed in the office of the City Clerk of said City, under Document No. 319645, a report upon the proposed improvement of MONROE AVENUE, between the east line of 30th Street and the west line of Ohio Street; and OHIO STREET, between the south line of Madison Avenue and the westerly prolongation of the south line of Tract 3, Partition Map of the East Half of Pueblo Lot G, in the City of San Diego, California; and WHEREAS, said report of the City Engineer shows that the estimated total cost of

the improvements is less than one-half of the true value of all lands to be assessed, but that in the case of each of 29 parcels the proposed assessment will exceed one-half of the true value of that parcel; and

WHEREAS. this Council has considered the said report of the City Engineer; NOW, THEREFORE,

BE IT RESOLVED by the Council of the City of San Diego, as follows: That the proposed improvement of MONROE AVENUE and OHIO STREET, within the limits hereinabove particularly described, is hereby determined to be feasible and that the lands to be assessed therefor will be able to carry the burden of such proposed assessment.

BE IT FURTHER RESOLVED that the City Engineer is hereby authorized and directed to prepare the necessary plans and specifications for the grading, paving and otherwise improving of MONROE AVENUE and OHIO STREET, in said City, within the limits hereinabove particularly described.

Passed and adopted by the said Council of the said City of San Diego, California this 11th day of June, 1940, by the following vote, to-wit:

YEAS-Councilmen: Simpson, Weggenman, Housh, Fish, Knox and Flowers

NAYS-Councilmen: None ABSENT-Mayor Benbough

ATTEST: A.E.FLOWERS

Vice Mayor of the City of San Diego, California

(SEAL)

FRED W. SICK City Clerk of the City of San Diego, California By AUGUST M. WADSTROM

Deputy. I HEREBY CERTIFY that the above and foregoing resolution was passed by the Council of the said City of San Diego, at the time and by the vote, above stated.

(SEAL)

FRED W. SICK City Clerk of the City of San Diego, California By AUGUST M. WADSTROM

Deputy.

RESOLUTION NO. 71592 RESOLUTION DIRECTING THE WORK TO BE DONE UNDER THE DIRECTION OF THE CITY ENGINEER - ALLEY IN BLOCK C,

ALTADENA, AND A PORTION OF THORN STREET. WHEREAS, the Council of the City of San Diego did, on the 8th day of May, 1940, pass its Resolution of Intention No. 71344 to order certain work to be done and improvement to be made in the ALLEY IN BLOCK C, ALTADENA, and a portion of THORN STREET, which Resolution of Intention is hereby expressly referred to for further particulars, and said Council did thereafter on the 11th day of June, 1940, duly pass its Resolution Ordering Work No. 71581, ordering said work to be done and said improvement to be made in said Alley in Block C, Altadena, and a portion of Thorn Street, which said Resolution Ordering Work is also hereby referred to for further particulars; and

WHEREAS, said Council desires that said work be done under the direction of the

City Engineer of said City; NOW, THEREFORE,

BE IT RESOLVED by the Council of the City of San Diego, as follows: That said Council does hereby direct that the aforesaid work shall be done under the direction of the City Engineer of said City, and the materials used shall comply with said specifications and be to the satisfaction of said City Engineer, instead of the Superintendent of Streets of said City.

Passed and adopted by the said Council of the said City of San Diego, California,

this 11th day of June, 1940, by the following vote, to-wit:

YEAS-Councilmen: Simpson, Weggenman, Housh, Fish, Knox and Flowers

NAYS-Councilmen: None ABSENT-Mayor Benbough

ATTEST: A.E.FLOWERS

Vice Mayor of the City of San Diego, California FRED W. SICK

City Clerk of the City of San Diego, California

By AUGUST M. WADSTROM

I HEREBY CERTIFY that the above and foregoing resolution was passed by the Council of the said City of San Diego, at the time and by the vote, above stated.

(SEAL)

(SEAL)

FRED W. SICK City Clerk of the City of San Diego, California By AUGUST M. WADSTROM

Deputy.

RESOLUTION NO. 71593 RESOLUTION DIRECTING THE ASSESSMENT TO BE MADE AND SIGNED BY THE CITY ENGINEER - ALLEY IN BLOCK C, ALTAS DENA, AND A PORTION OF THORN STREET.

WHEREAS, the Council of the City of San Diego, did on the 8th day of May, 1940, pass Resolution of Intention No. 71344, ordering certain work and improvements to be made in pursuance of proceedings taken under the "Improvement Act of 1911" and which are described in said Resolution of Intention, reference to said Resolution being hereby expressly made for further particulars; and

WHEREAS, said Council desires that the assessment hereafter to be made in the proceeding shall be made and signed by the City Engineer; NOW, THEREFORE,

BE IT RESOLVED, by the Council of the City of San Diego, as follows:

That the assessment hereafter to be made, covering cost and expenses of the work to be done and improvement to be made, as described in said Resolution of Intention No.71344, shall be made and signed by the City Engineer instead of by the Superintendent of Streets

Passed and adopted by the said Council of the said City of San Diego, California, this 11th day of June, 1940, by the following vote, to-wit: YEAS-Councilmen: Simpson, Weggenman, Housh, Fish, Knox and Flowers

NAYS-Councilmen: None ABSENT-Mayor Benbough

> ATTEST: A.E.FLOWERS Vice Mayor of the City of San Diego, California FRED W. SICK City Clerk of the City of San Diego, California
> By AUGUST M. WADSTROM

(SEAL)

Deputy. I HEREBY CERTIFY that the above and foregoing resolution was passed by the Coun-

cil of the said City of San Diego, at the time and by the vote, above stated.

FRED W. SICK (SEAL)

City Clerk of the City of San Diego, California By AUGUST M. WADSTROM Deputy.

RESOLUTION NO. 71594 BE IT RESOLVED by the Council of the City of San Diego, as follows: That the City Engineer is hereby directed to furnish the Council with a diagram of the property affected and benefited by the work and improvement on The Alley in Block 152,

Mission Beach, as particularly described in Resolution of Intention No. 70962 and to be assessed to pay the expenses thereof.

R E S O L U T I O N NO. 71595
BE IT RESOLVED by the Council of the City of San Diego, as follows: That the Diagram of the property affected or benefited by the work of improvement to be done on HAWTHORN STREET in said City of San Diego, as described in Resolution of Intertion No. 70830, and to be assessed to pay the expenses thereof, which said diagram has been made by the City Engineer of the City of San Diego, California, pursuant to directions from this Council, and which said diagram is dated June 6th, 1940, be, and the same is hereby approved.

And the Clerk of said City is directed at the same time of this approval, to certify the fact and date thereof, and to immediately deliver said diagram so certified to the

City Engineer of said City.

 $$\rm R$ E S O L U T I O N NO. 71596 BE IT RESOLVED by the Council of the City of San Diego, as follows: That the Diagram of the property affected or benefited by the work of improvement to be done on NILE STREET, in said City of San Diego, as described in Resolution of Intention No. 70748, and to be assessed to pay the expenses thereof, which said diagram has been made by the City Engineer of the City of San Diego, Califôrnia, pursuant to directions from this Council, and which said diagram is dated June 8th, 1940, be, and the same is hereby approved.

And the Clerk of said City is directed at the same time of this approval, to certify the fact and date thereof, and to immediately deliver said diagram so certified to the

City Engineer of said City.

RESOLVED by the Council of the City of San Diego, as follows: That the City Manager be, and he is hereby authorized and instructed to make and execute on behalf of the City of San Diego, that certain agreement for assignment of relief workers, dated the 4th day of June, 1940, between the City of San Diego (Park Department) and State Relief Administration, for the employment of laborers to clean streets in Pacific Beach area, between June 15, 1940, and September 15, 1940, at the rate of fifty cents (\$0.50) per man-hour; work to be supervised by W.F.Bishop, of the City Park Department; City's contribution not to exceed One Hundred Two Pollans (\$12.00) tribution not to exceed One Hundred Twelve Dollars (\$112.00). Presented by: F.A.RHODES

Approved as to form by: D.L.AULT Passed and adopted by the said Council of the said City of San Diego, California, this 11th day of June, 1940, by the following vote, to-wit:

YEAS-Councilmen: Simpson, Weggenman, Housh, Fish, Knox and Flowers

NAYS-Councilmen: None ABSENT-Mayor Benbough

ATTEST: A.E.FLOWERS

Vice Mayor of the City of San Diego, California FRED W. SICK

City Clerk of the City of San Diego, California

By AUGUST M. WADSTROM

I HEREBY CERTIFY that the above and foregoing resolution was passed by the Council of the said City of San Diego, at the time and by the vote, above stated.

FRED W. SICK

(SEAL)

(SEAL)

City Clerk of the City of San Diego, California

By AUGUST M. WADSTROM

Deputy.

RESOLUTION NO. 71598

WHEREAS, an agreement was entered into on the 29th day of May, 1940, by and between The City of San Diego, acting by and through its City Manager, and Nate Barnet as the second party, filed with the City Clerk June 3, 1940, as Document No. 320712, reference to which is hereby made for further particulars: and

WHEREAS, it is the desire of both parties to said agreement to cancel the same and

to cover the subject matter thereof in two separate agreements; and

WHEREAS, by reason thereof, two separate agreements have been entered into between said parties; one for the concession for the sale of merchandise at the Municipal Stadium. under the supervision of the Director of Recreation; and one for the automobile parking concession in that certain area in Balboa Park immediately adjacent to said Stadium, under the supervision of the Park Director of said City; NOW, THEREFORE,

BE IT RESOLVED by the Council of the City of San Diego, as follows:

That the said agreement, entered into on the 29th day of May, 1940, by and between the City of San Diego and Nate Barnet, filed as Document No. 320712 aforesaid, be, and the same is hereby canceled.

Presented by: F.A.RHODES

Approved as to form by: JAMES J. BRECKENRIDGE

Passed and adopted by the said Council of the said City of San Diego, California, this 11th day of June, 1940, by the following vote, to-wit:

YEAS-Councilmen: Simpson, Weggenman, Housh, Fish, Knox and Flowers NAYS-Councilmen: None

ABSENT-Mayor Benbough

ATTEST; A.E.FLOWERS

Vice Mayor of the City of San Diego, California FRED W. SICK

City Clerk of the City of San Diego, California By AUGUST M. WADSTROM

I HEREBY CERTIFY that the above and foregoing resolution was passed by the Council of the said City of San Diego, at the time and by the vote, above stated.

(SEAL)

FRED W. SICK City Clerk of the City of San Diego, California By AUGUST M. WADSTROM

(SEAL)

RESOLUTION NO. 71599

BE IT RESOLVED by the Council of the City of San Diego, as follows: That the City Manager of said City be, and he is hereby authorized and empowered to execute for and on behalf of the City of San Diego an agreement granting a concession for the sale of refreshments, including food, candy, confectionery, cigars, cigarettes, tobacco, non-alcoholic beverages, souvenirs, programs and such other articles of merchandise as are commonly or usually sold in amusement parks and recreational centers, at the Municipal Stadium, in Balboa Park, for a period beginning with the execution of said agreement and terminating on September 20, 1943, in consideration of the payment of 15% of gross amount of sales and 5% of gross amount from sales of programs, and upon the further terms and agreements particularly set forth in said agreement. Approved as to form by: JAMES J. BRECKENRIDGE F.A.RHODES

RESOLLUTION NO. 71600 BE IT RESOLVED by the Council of the City of San Diego, as follows: That the City Manager of said City be, and he is hereby authorized and empowered to execute for and on behalf of the City of San Diego an agreement granting an automobile parking concession to Nate Barnet in the vicinity of the Municipal Stadium in Balboa Park, for a period beginning with the execution of said agreement and terminating on September 20, 1943, in consideration of the payment of 30% of the gross receipts of said parking concession, and upon the further terms and agreements particularly set forth in said agreement. Presented by: F.A.RHODES Approved as to form by: JAMES J. BRECKENRIDGE

R E S O L U T I O N NO. 71601 BE IT RESOLVED by the Council of the City of San Diego, as follows: That the City Manager be, and he is hereby authorized and directed to enter into an agreement on behalf of the City of San Diego, with NATE BARNET, for a concession to sell merchandise at the recreational center in the Swim Pool area in Balboa Park, for a duration from the date thereof to the 31st day of May, 1943, which concession shall be limited to the sale of such merchandise as is commonly sold in amusement parks and recreational areas. Presented by: F.A.RHODES Approved as to form by: JAMES J. BRECKENRIDGE

RESOLUTION NO. 71602 BE IT RESOLVED by the Council of the City of San Diego, as follows: That the deed of the San Diego Corporation, executed in favor of the City of San Diego, bearing date June 6, 1940, conveying to said City an easement and right of way for sewer purposes through, along and across the southeasterly 6 feet of Lot 7, in Block A, and the southeasterly 6 feet of that portion of Lot 45 of Block A lying north of a line that is parallel with and distant 50 feet at right angles northerly from the dividing line between Lots 44 and 45, in said Block, and the easterly extension thereof, all being in Cabrillo Terrace, according to Map thereof No. 1448, filed in the office of the County Recorder of San Diego County June 6, 1912, be, and the same is hereby accepted on the conditions there-

in expressed; And the City Clerk of said City is hereby authorized and directed to file the said deed of record in the office of the County Recorder of San Diego County, California, together with a certified copy of this resolution.

RESOLUTION NO. 71603 BE IT RESOLVED by the Council of the City of San Diego, as follows: That the bill submitted by the Hotel San Diego in the sum of \$47.65 covering the dinner and entertainment rendered to the California State Highway Commission by the San Diego City Council on June 5th, 1940, be and the same is hereby approved for payment; and BE IT FURTHER RESOLVED that a requistion be and it is hereby authorized to be drawn on the Council's Entertainment Item of the Advertising and Publicity Fund of the City of San Diego in payment thereof.

RESOLUTION NO. 71604 WHEREAS, the Spreckels' interests have offered to sell to the City of San Diego approximately seven and one-half (7-1/2) acres lying south of the Amusement Center in Mission Beach, the easterly boundary of which said lands abuts upon the new proposed alignment of Mission Boulevard through said area, for the sum of \$10,000.00; and WHEREAS, the acquisition by the City of said land is desirable and in furtherance of the public interest; NOW, THEREFORE,

BE IT RESOLVED by the Council of the City of San Diego, as follows: That said offer of the Spreckels Company to sell to The City of San Diego the land hereinabove referred to for the sum of \$10,000.00 be, and the same is hereby accepted. BE IT FURTHER RESOLVED that the sum of \$10,000.00 be made available at the time of the passage of the Annual Appropriation Ordinance for the fiscal year 1940-41 for the purpose of consummating said purchase.

Approved as to form by: H.B.DANIEL Passed and adopted by the said Council of the said City of San Diego, California, this 11th day of June, 1940, by the following vote, to-wit: YEAS-Councilmen: Simpson, Weggenman, Housh, Fish, Knox and Flowers

NAYS-Councilmen: None ABSENT-Mayor Benbough

> ATTEST: A.E.FLOWERS Vice Mayor of the City of San Diego, California FRED W. SICK City Clerk of the City of San Diego, California ByAUGUST M. WADSTROM

(SEAL)

I HEREBY CERTIFY that the above and foregoing resolution was passed by the Council of the said City of San Diego, at the time and by the vote, above stated. FRED W. SICK

(SEAL) City Clerk of the City of San Diego, California By AUGUST M. WADSTROM

Deputy.

I HEREBY CERTIFY that the above and foregoing is a full, true and correct copy of Resolutions Nos. 71560 to 71604 inclusive of the Resolutions of the City of San Diego, California, as passed and adopted by the Council of said City on the 11th day of June, 1940. FRED W. SICK

City Clerk of the City of San Diego, California

By Welen M. Willia Deputy.

RESOLUTION NO. 71605

BE IT RESOLVED by the Council of the City of San Diego, as follows: Alex M. Lesem, M.D., Director of Health of the City of San Diego, is hereby authorized to extend, on behalf of the Mayor and City Council, an invitation to the Western Branch, American Public Health Association, to hold its next annual meeting in San Diego. The City Clerk is hereby authorized and directed to send a certified copy of this resolution to Mr. W. Ford Higbee, 45 - 42nd Street, San Francisco, secretary of the Western Branch, American Public Health Association, and to W.P. Shepard, M.D. Metropolitan Life Insurance Company, President-elect of said association.

RESOLUTION NO. 71606 BE IT RESOLVED by the Council of the City of San Diego, as follows: That the City Manager of said City be, and he is hereby authorized and empowered to execute, for and on behalf of the City of San Diego, that certain lease between The City of San Diego and the United States of America for the period from July 1, 1940, to and including June 30, 1941, covering approximately 15,240 square feet of space in the southeast wing of the Police Headquarters Building, to be used as a Naval Reserve Armory, for an annual rental of \$1740.00, together with an option for two additional years to June 30, 1943.

RESOLUTION NO. 71607

THAT WHEREAS, at the time of the annexation of the City of East San Diego to The City of San Diego there were issued and outstanding street improvement bonds under the Street Improvement Act of 1915, on lands included within the annexed portions of the City of East San Diego, which bonds had not matured at the date of said annexation; and

WHEREAS, on or about August 11, 1936, all of said bonds then issued and outstanding were due, payable and unpaid, together with accrued interest thereon, at which time there were certain moneys in Series A,B,C,D,E,F and G, for the purpose of retiring any and all issues of outstanding delinquent bonds; that on said date there was deposited in Series A,B,D and E the total sum of \$7,424.54 available for liquidation of said matured bonds, together with interest; that thereafter, to-wit, on or about July 28, 1938, there was appropriated from General Appropriations the sum of \$18,860.00, which, together with moneys remaining in said series, was sufficient to liquidate all of said outstanding and issued delinquent bonds; and

WHEREAS, in conformity with a decree and writ of mandate issued out of the Superior Court of the County of San Diego, State of California, in the case, entitled, "Mrs. Rose De Parcq, Plaintiff and Petitioner, vs. The City of San Diego, et al., Defendants and Respondents, No. 85909, there was made available in said series the total sum of \$25,966.43 and that all of said money was used to liquidate and retire said bonds, together with interest then outstanding, and that since the liquidation of all of said bonds, as above set forth, there has come into all of said series, to-wit, A to G, inclusive, the total sum of \$15,356.05, which sum is now available and may be deposited in the General Fund for the purpose of reducing the tax rate for the year 1940-41; NOW, THEREFORE,

BE IT RESOLVED by the Council of the City of San Diego, as follows: That the City Treasurer be, and he is hereby authorized and instructed to transfer the sum of \$15,356.05 from the above designated series to the General Fund of the City of San Diego.

Presented by: LOUIS F. WEGGENMAN Approved as to form by: D.L.AULT

Passed and adopted by the said Council of the said City of San Diego, California, this 12th day of June, 1940, by the following vote, to-wit: YEAS-Councilmen: Simpson, Weggenman, Housh, Fish, Knox, Edowers and Mayor Benbough

NAYS-Councilmen: None ABSENT-Councilmen: None

ATTEST: P.J.BENBOUGH Mayor of the City of San Diego, California FRED W. SICK City Clerk of the City of San Diego, California By AUGUST M. WADSTROM

(SEAL)

Deputy. I HEREBY CERTIFY that the above and foregoing resolution was passed by the Counthe said City of San Diego, at the time and by the vote, above FRED W. SICK

(SEAL)

. City Clerk of the City of San Diego, California By AUGUST M. WADSTROM

 $\tt R$ E S O L U T I O N NO. 71608 BE IT RESOLVED by the Council of the City of San Diego, as follows: The City Attorney is hereby authorized and directed to prepare a resolution regarding the entering into of a cooperative agreement between the State of California, the County of San Diego and the City of San Diego, for alignment of the road around the San Vicente Reservoir Basin, as outlined verbally by the City Manager at today's Council meeting.

I HEREBY CERTIFY that the above and foregoing is a full, true and correct copy of Resolutions Nos. 71605 to 71608 inclusive of the Resolutions of the City of San Diego, California, as passed and adopted by the Council of said City on the 12th day of June, 1940. FRED W. SICK

City Clerk of the City of San Diego, California

RESOLUTION NO. 71609
BE IT RESOLVED by the Council of the City of San Diego, as follows: Permission is hereby granted to Dorothy Schindler, 3506 Curlew Street, to continue the operation of an auto trailer camp on Lots 19, 20, 21 Block 411 El Paso Tract for one year from June 21, 1940. The camp shall be maintained in accordance with requirements of the Health Department.

RESOLUTION NO. 71610 BE IT RESOLVED by the Council of the City of San Diego, as follows: Permission is hereby granted to Jules Laneres, 2287 La Jolla Avenue, to construct and operate three three units in connection with the existing auto court on Lot 3 Block 539

Old San Diego, provided the buildings are similar to the existing units in appearance.

RESOLUTION NO. 71611

BE IT RESOLVED by the Council of the City of San Diego, as follows: Permission is hereby granted to R.H.Beck, 3714 - 4th Avenue, to operate a branch real estate office in an existing building on Lot 11 Block 2 Brookes Addition for a period of two years, on condition that no objectionable signs be erected on the premises. Variance to the restrictions of Ordinance No. 12988 be and it is hereby granted on the property mentioned above, for a period of two years from the date of this resolution.

This permit shall be revocable by the Council at any time.

RESOLUTION NO. 71612

BE IT RESOLVED by the Council of the City of San Diego, as follows: Permission is hereby granted to Wilhelmine Schaffnet and Otilla C. Buchler, 1470 8th Avenue, to operate an open air parking lot on Lots 11 and 12 Block 11 Bay View Homestead, at the southwest corner of 8th Avenue and Beech Street, in connection with the garage in the basement of El Cortez Hotel.

... Variance to the restrictions of Ordinance No. 12987 be and it is hereby granted on the property mentioned above.

RESOLUTION NO. 71613 BE IT RESOLVED by the Council of the City of San Diego, as follows: Permission is hereby granted to Andrew N. Ekern, 648 San Diego Trust Building, to erect a duplex on an unnumbered strip of land and a portion of Alabama Street closed in University Heights, being a parcel of land 482 feet x 64 feet at the northwest corner of Cypress

and Alabama Streets. Variance to the restrictions of Ordinance No. 12889, be and it is hereby granted

on the property mentioned above.

RESOLUTION NO. 71614

BE IT RESOLVED by the Council of the City of San Diego, as follows: Permission is hereby granted to Marjorie E. Annin and Jean B. Grimshaw. 2515 Second Avenue, by Arthur Loring, Jr., to erect a residence and garage on a portion of Lot 21 Presidio Ridge, with a side yard of 3 feet on the south side, a side yard of 4 feet on the north side, a rear yard of 25 feet and a lot coverage of 40 per cent, and with a 2-foot setback from the front property line.

Variance to the restrictions of Section 8a of Ordinance No. 8924 as amended is hereby granted, and the provisions of Setback Ordinance No. 12321 are hereby suspended on

the property mentioned above.

RESOLUTION NO. 71615

BE IT RESOLVED by the Council of the City of San Diego, as follows: Permission is hereby granted to Mrs. F. E. Ozenne, 2014 Granada Avenue, to erect a residence and garage on the west 50 feet of the north 10 feet of Lot 2 and the west 50 feet of Lot 1 Bancroft Terrace, not closer to the front property line on Bancroft Street than eight feet, provided the setback of existing dwellingsis maintained on Ivy Street. The provisions of Setback Ordinance No. 12321 be and they are hereby suspended on

the property mentioned above.

RESOLUTION NO. 71616

BE IT RESOLVED by the Council of the City of San Diego, as follows: The petition for paying the north and south Alley in Block 107 University Heights, contained in Document No. 320646, be and it is hereby granted. Type of payement to be 4" asphalt concrete.

The City Engineer is hereby authorized and directed to prepare and submit a plat of the district to be assessed for the proposed improvement.

RESOLUTION NO. 71617

BE IT RESOLVED by the Council of the City of San Diego, as follows: Permission is hereby granted to The Dennstedt Co., et al, to grade Lewis Street be tween Front and Albatross Streets, at private contract and at their own expense, The work shall be done in accordance with plan attached to petition, bearing Document No. 321015.

 $$\rm R$ E S O L U T I O N NO. 71618 BE IT RESOLVED by the Council of the City of San Diego, as follows: The City Manager is hereby authorized and directed to remove the wood poles supporting the Hillcrest Sign on University Avenue between Fourth and Fifth Avenues, and replace said poles with metal poles designed by the Electrical Division, Department of Public Works.

The City Manager is hereby requested to place \$320.00 in the 1940-41 budget to cover this work.

RESOLUTION NO. 71619 WHEREAS, The President of the United States on September 22, 1939, declared that a state of limited national emergency exists, and WHEREAS, World events are moving so swiftly that this limited emergency might de-

velop into a national one, and

WHEREAS, a number of employees of the City of San Diego are and have been members of long standing in the National Guard of the United States, the Reserve Corps of the United States and the Naval Reserves, and

WHEREAS, employees of business firms both large and small in the City of San Diego are also found to hold memberships in organizations which would necessitate the assumption of active military duty in case of a national emergency, NOW, THEREFORE,

BE IT RESOLVED, that The City Council of the City of San Diego encourages member-ship in military organizations which prepare their personnel for National defense, and here by directs the Civil Service Commission of the City of San Diego to so modify its rules in order that field training before mobilization in excess of the customary fifteen (15) day period will in no way jeopardize the standing of such employees in respect to the positions that they now hold and will in no way jeopardize their rate of compensation during such field training period and

field training period, and

BE IT FURTHER RESOLVED, In the event of mobilization, the City employees will not be in jeopardy of reinstatement to the positions they now hold, in the event of the return of such employees not disabled to carry on their duties as heretofore, and

BE IT FURTHER RESOLVED, That this Council hereby urges employers in San Diego to adopt similar policies in regard to their employees who are in military service.

Passed and adopted by the said Council of the said City of San Diego, California, this 18th day of June, 1940, by the following vote, to-wit:

YEAS-Councilmen: Simpson, Weggenman, Housh, Knox, Flowers and Mayor Benbough

NAYS-Councilmen: None ABSENT-Councilman: Fish

(SEAL)

ATTEST: P.J.BENBOUGH
Mayor of the City of San Diego, California
FRED W. SICK
City Clerk of the City of San Diego, California
By AUGUST M. WADSTROM

I HEREBY CERTIFY that the above and foregoing resolution was passed by the Council of the said City of San Diego, at the time and by the vote, above stated.

(SEAL)

FRED W. SICK
City Clerk of the City of San Diego, California
By AUGUST M. WADSTROM

Deputy.

R E S O L U T I O N NO. 71620
BE IT RESOLVED by the Council of the City of San Diego, as follows:
The petition for installation of a traffic control light at the intersection of University and Arnold Avenues be and it is hereby denied.

RESOLVED by the Council of the City of San Diego, as follows:

Permission is hereby granted to Griffith Company, Box G, Hillcrest Station, by R.A.Preston, to remove 117 lineal feet of curbing at the southwest corner of Fifteenth Street and Imperial Avenue, to provide a commercial approach to the unloading platform of the San Diego Mill Supply Corporation.

RESOLVED by the Council of the City of San Diego, as follows:
The claim of Philip Y. Pendleton, Jr., attorney, 1004 Ocean Center Bldg., 110 W.
Ocean Blvd. Long Beach, California, in subrogation of a claim of John and Florence Johnson, filed on or about May 17, 1940, for damages alleged to have been done to an automobile driven by Florence Johnson on or about April 9, 1940, at the intersection of Juniper Street and Third Avenue, in a collision with rubbish truck No. 383, be, and said claim in the sum of fifty-four and 75/100 dollars (\$54.75), is hereby denied.

RESOLUTION NO. 71623

BE IT RESOLVED by the Council of the City of San Diego, as follows:

Proceedings heretofore taken for the improvement of FRONT STREET, between Palm and Quince Streets be and they are hereby abandoned.

R ESOLUTION NO. 71624

BE IT RESOLVED by the Council of the City of San Diego, as follows:

The City Engineer is hereby authorized and directed to prepare and submit a plat of the district to be assessed for the proposed improvement of FRONT STREET, between Palm and Quince Streets.

RESOLUTION NO. 71625

BE IT RESOLVED by the Council of the City of San Diego, as follows:

The City Engineer is hereby authorized and directed to furnish a description of the lands to be closed on the unnamed road adjoining Lot 3 of the Partition Map of the East 1/2 of Pueblo Lot G, Map No. 796, and a description of the district of lands to be assessed for the proposed closing.

RESOLUTION NO. 71626

BE IT RESOLVED by the Council of the City of San Diego, as follows:

The Historical Records Survey Project, San Diego District, Work Projects Administration, is hereby authorized to move, transport and re-locate records found by said Project in places other than the correct place of custody. The City Clerk is hereby designated as the final authority for moving any such records.

RESOLVED by the Council of the City of San Diego, as follows:
That the bid of Caudell & Johnson to furnish the City of San Diego with 2230 tons of concrete aggregates for the sum of \$3364.90 be, and the same is hereby accepted; and the contract for furnishing same is hereby awarded to said Caudell & Johnson.

BE IT FURTHER RESOLVED that the City Manager of the City of San Diego is hereby authorized and instructed to enter into and execute on behalf of the City of San Diego, a contract with said Caudell & Johnson, for furnishing of said concrete aggregates, pursuant to the plans and specifications therefor on file in the office of the City Clerk.

That the City Clerk return all bid checks submitted, with the exception of checks submitted by the low and the second low bidder.

Approved as to form: H.B.DANIEL

RESOLUTION NO. 71628

BE IT RESOLVED by the Council of the City of San Diego, as follows: That the bid of the Western Metal Supply Company to furnish the City of San Diego with 55 tons of reinforcing steel, for the sum of \$2389.20 be, and the same is hereby accept ed; and the contract for furnishing same is hereby awarded to said Western Metal Supply Company.

BE IT FURTHER RESOLVED that the City Manager of the City of San Diego is hereby authorized and instructed to enter into and execute on behalf of the City of San Diego, a contract with said Western Metal Supply Company, for furnishing of said reinforcing steel, pursuant to the plans and specifications therefor on file in the office of the City Clerk.

That the City Clerk return all bid checks submitted herewith, with the exception of checks submitted by the low and the second low bidder.

Approved as to form: H.B.DANIEL

RESOLUTION NO. 71629

BE IT RESOLVED by the Council of the City of San Diego, as follows: That the Board of Supervisors of the County of San Diego be, and they are hereby respectfully requested to order the improvement of the following named streets, by the application of road oil mixed with earth; The City of San Diego to purchase and furnish the necessary road oil therefor, as recommended by the City Manager:

> Fourth Street from Harbison Drive east to Mariposa Street Mariposa Street from Fourth Street north to its termination

Acacia Street from Vesta Street to Woden Street Epsilon Street from Woden Street to Highland Avenue

Fortieth Street from Epsilon Street to the south line of Cottonwood Street. BE IT FURTHER RESOLVED that the City Clerk be, and he is hereby authorized and directed to furnish a certified copy of this resolution to the Clerk of Board of Supervisors of the said County of San Diego.

 $\tt R$ E S 0 L U T I 0 N No. 71630 BE IT RESOLVED by the Council of the City of San Diego, as follows: That, pursuant to the provisions of Section 71 of the City Charter, the Council of the City of San Diego will hold public hearings in the Council Chamber, Administration Building, Civic Center, on Wednesday the 26th day of June, 1940 at 10:00 o'clock A.M., and on Thursday, the 27th day of June, 1940, at 10:00 o'clock A.M., for the purpose of affording the public opportunity to be present, and there express themselves, if they so desire, with reference to the Annual Appropriation Ordinance proposed to be adopted for the fiscal year 1940-1941. Said ordinance will not be adopted until after said public hearings have been held.

RESOLUTION NO. 71631

WHEREAS, Pete Ferrari is desirous of leasing certain lands owned by the City of San Diego, hereinafter described, for stock grazing and agricultural purposes; and

WHEREAS, the lands proposed to be leased are described as follows: Lot 35, Ex Mission Partition; the northerly 700 feet of Lots 2 to 6, inclusive, and the southerly 341.3 feet of the northerly 699.3 feet of Lot 1, Zschockelt's Subdivision of Ex Mission Lot 32; being 170 acres of land, more or less; and

WHEREAS, said lands are not at present being put to any productive use by the City, and the leasing of the same will provide some revenue not otherwise obtainable therefrom; and

WHEREAS, the Auditor and Comptroller of said City has appraised the value of said lands at the sum of \$4000.00; NOW THEREFORE,

BE IT RESOLVED by the Council of the City of San Diego, as follows: That the City Manager of said City be, and he is hereby authorized and empowered to execute a lease with Pete Ferrari for said above-described lands for a period of five years, commencing on the 1st day of June, 1940 and ending on the 31st day of May, 1945, at a rental of One Hundred Fifty Dollars (\$150.00) per year, payable yearly in advance; the form of which said lease is attached hereto, marked "Exhibit A" and made a part of this resolution.

Presented by: F.A.RHODES

Approved as to form by: J.H.McKINNEY

EXHIBIT "A" LEASE

THIS AGREEMENT, made and entered into this _ day of June, 1940, by and between THE CITY OF SAN DIEGO, a municipal corporation of the County of San Diego, State of California, hereinafter designated as the City, and PETE FERRARI, hereinafter called the Lessee, WITNESSETH:

That the City, for and in consideration of the payment of the rent to be paid by the Lessee, as hereinafter set forth, and in consideration of the covenants of the Lessee hereinafter set out and their faithful performance by such Lessee, and upon and subject to the terms, conditions and reservations herein set forth, does by these presents lease, demise and let unto the said Lessee the following described property, situate in the County of San Diego, State of California, to-wit:

Lot 35, Ex Mission Partition; the northerly 700 feet of Lots 2 to 6, inclusive, and the southerly 341.3 feet of the northerly 699.3 feet of Lot 1, Zschockelt's Subdivision of Ex Mission Lot 32; being 170 acres of land, more or less.

For a term of five (5) years, beginning on the 1st day of June, 1940, and ending on on the 31st day of May, 1945, at the following rentals: One Hundred Fifty Dollars (\$150.00) per year, payable in advance at the office of the Lessor yearly during said term.

In consideration of the covenants herein contained the parties hereto agree as

follows:

First: That the above described premises are leased to said lessee for stock grazing and agricultural purposes only, and for no other purpose or purposes.

Second. That this lease shall not be assigned or transferred, nor shall the said lessee have the right to sublet the leased premises, or any part thereof, without the consent in writing of the Council of said City.

Third. That the City reserves all gas, oil and mineral rights in and on said premises herein leased, with the right to go upon said property and prospect or drill for oil, gas and minerals.

Fourth. That the lessee shall keep and maintain said premises in as good repair and condition as he may receive them at his own expense (ordinary wear and tear and the acts of God excepted) and the said City shall not be called upon to make any expenditures or repairs on said premises.

Fifth. The City reserves and shall always have the right to enter said premises for the purpose of viewing and ascertaining the condition of same, and/or for the purpose of drilling, operating and maintaining wells and pipelines on said premises, and for the purpose of making repairs to or developing the water system of said City; but the City shall not be required to furnish any water on said premises, except for domestic purposes, where mains

and connections are installed, and then only according to the terms of Ordinance No. 8410 and amendments thereto.

Sixth. That the said lessee, paying the said rent and performing the covenants and agreements aforesaid, shall and may at all times during the said term, peaceably and quietly have, hold and enjoy the said premises for the term aforesaid.

Seventh. Said lessee agrees that on the last day of said term, or other sooner termination of this lease, the said lessee shall and will peaceably and quietly leave, surrender and yield up unto said City the said premises, in as good state and condition as the same are now in or may be put into, reasonable use and wear thereof and damage by the

elements excepted.

Eighth. It is understood and agreed by the said parties that the said City may terminate this lease at any time by giving sixty (60) days' notice of such termination to the lessee, and by tendering to said lessee a proportionate part of any rentals paid in advance by said lessee.

Ninth. It is further agreed by and between the parties hereto that in case of the violation by the lessee of any of the terms and conditions of this lease, the City may either terminate this lease upon notice and take possession of the premises, or may enter and possess the same as the agent of the lessee and for its account.

Tenth. That the City reserves all sand, gravel and timber rights in and on said

premises herein leased.

It is understood and agreed that a waiver by the City of any default hereunder shall not be considered, nor held to be, a waiver of any subsequent or other default, and also that consent to the subletting of said premises or any part thereof, or to the assignment of this lease, shall not be construed or considered as a consent to any other or subsequent subletting or assignment.

It is further understood and agreed that if the Lessee shall make default in the performance of any of the terms, conditions or covenants of this lease by the Lessee to be kept, observed or performed, Lessee will in such case pay to the City the expenses and costs incurred by the City in any action which may be commenced by the City based on, or arising out of, any such default, including a reasonable attorney's fee.

IN WITNESS WHEREOF, this greeement is executed by the City of San Diego, acting by and through the City Manager of said City, under and pursuant to Resolution No. _____ of the Council, authorizing such execution, and said Lessee has hereunto subscribed his name, the day and year first hereinabove written.

THE CITY OF SAN DIEGO, Lessor,
By _____City Manager

.

Passed and adopted by the said Council of the said City of San Diego, California, this 18th day of June, 1940, by the following vote, to-wit:
YEAS-Councilmen: Simpson, Weggenman, Housh, Knox, Flowers and Mayor Benbough

NAYS-Councilmen: None ABSENT-Councilman: Fish

ATTEST: P.J.BENBOUGH

Mayor of the City of San Diego, California

FRED W. SICK

City Clerk of the City of San Diego, California

By AUGUST M. WADSTROM

(SEAL)

Deputy.

I HEREBY CERTIFY that the above and foregoing resolution was passed by the Council of the said City of San Diego, at the time and by the vote, above stated.

(SEAL)

FRED W. SICK
City Clerk of the City of San Diego, California
By AUGUST M. WADSTROM

Deputy.

RESOLUTION NO. 71632

WHEREAS, Honor Willan, East San Diego, General Delivery, is desirous of leasing certain lands owned by the City of San Diego, hereinafter described, for stock grazing and pasturage purposes; and

WHEREAS, the lands proposed to be leased are described as follows:
The south 600 feet of the north 100 acres and the east 800 feet of the north 1050
feet of the north 100 acres of Ex Mission Lot 13, in Section 35, Twp. 16 South, Range 2 West,
S.B.B.& M., in the County of San Diego, California, being 56.00 acres of land, more or less;
and

WHEREAS, said lands are not at present being put to any productive use by the City, and the leasing of the same will provide some revenue not otherwise obtainable therefrom; and WHEREAS, the Auditor and Comptroller of said City has appraised the value of said lands at the sum of \$8000.00; NOW THEREFORE,

BE IT RESOLVED by the Council of the City of San Diego, as follows:
That the City Manager of said City be, and he is hereby authorized and empowered to execute a lease with Honor Willan for said above-described lands for a period of five years, commencing on the execution of said lease, at a rental of Thirty-five Dollars (\$35.00) per year, payable yearly in advance; the form of which said lease is attached hereto, marked "Exhibit A" and made a part of this resolution.

Presented by: F.A.RHODES

Approved as to form by: J:H.McKINNEY

EXHIBIT A L E A S E

THIS AGREEMENT, made and entered into this ____ day of June, 1940, by and between THE CITY OF SAN DIEGO, a municipal corporation of the County of San Diego, State of California, hereinafter designated as the City, and HONOR WILLAN, hereinafter called the Lessee, WITNESSETH:

That the City, for and in consideration of the payment of the rent to be paid by the Lessee, as hereinafter set forth, and in consideration of the covenants of the Lessee hereinafter set out and their faithful performance by such Lessee, and upon and subject to the terms, conditions and reservations herein set forth, does by these presents lease, demise and let unto the said Lessee the following described property, situate in the County of San Diego. State of California. to-wit:

San Diego, State of California, to-wit:

The south 600 feet of the north 100 acres and the east 800 feet of the north 1050 feet of the north 100 acres of Ex Mission Lot 13, in Section 35, Twp. 16 South, Range 2 West, S.B.B.& M., being 56.00 acres of land, more or less.

For a perm of five (5) years, beginning on the _____ day of June, 1940, and ending on the _____ day of June, 1945, at the following rentals: Thirty-five Dollars (\$35.00) per year, payable in advance at the office of the Lessor yearly during said term.

In consideration of the covenants herein contained the parties hereto agree as

follows:

First. That the above described premises are leased to said lessee for stock grazing and pasturage purposes only, and for no other purpose or purposes.

Second. That this lease shall not be assigned or transferred, nor shall the said lessee have the right to sublet the leased premises, or any part thereof, without the consent in writing of the Council of said City.

Third. That the City reserves all gas, oil and mineral rights in and on said premises herein leased, with the right to go upon said property and prospect or drill for

oil, gas and minerals.

Fourth. That the lessee shall keep and maintain said premises in as good repair and condition as he may receive them at his own expense (ordinary wear and tear and the acts of God excepted) and the said City shall not be called upon to make any expenditures or repairs on said premises.

Fifth. The City reserves and shall always have the right to enter said premises for the purpose of viewing and ascertaining the condition of same, and/or for the purpose of drilling, operating and maintaining wells and pipelines on said premises, and for the purpose of making repairs to or developing the water system of said City; but the City shall not be required to furnish any water on said premises, except for domestic purposes, where mains and connections are installed, and then only according to the terms of Ordinance No. 8410 and amendments thereto.

Sixth. That the said lessee, paying the said rent and performing the covenants and agreements aforesaid, shall and may at all times during the said term, peaceably and quietly have, hold and enjoy the said premises for the term aforesaid.

Seventh. Said lessee agrees that on the last day of said term, or other sooner termination of this lease, the said lessee shall and will peaceably and quietly leave, surrender and yield up unto said City the said premises, in as good state and condition as the same are now in or may be put into, reasonable use and wear thereof and damage by the elements excepted.

Eighth. It is understood and agreed by the said parties that the said City may terminate this lease at any time by giving sixty (60) days' notice of such termination to the lessee, and by tendering to said lessee a proportionate part of any rentals paid in ad-

vance by said lessee.

Ninth. It is further agreed by and between the parties hereto that in case of the violation by the lessee of any of the terms and conditions of this lease, the City may either terminate this lease upon notice and take possession of the premises, or may enter and possess the same as the agent of the lessee and for its account.

Tenth. Said Lessee agrees to construct a substantial stock proof fence, at his own expense, between the lands herein leased and the Chollas Heights reservoir, said fence to have three strands of barbed wire if horses are pastured on the land exclusively and four strands of barbed wire if cattle are pastured thereon, to be strung on posts not more than sixteen feet apart; provided, however, that all fences constructed by said lessee shall become the unencumbered property of the City upon the termination of this lease.

It is understood and agreed that a waiver by the City of any default hereunder shall not be considered, nor held to be, a waiver of any subsequent or other default, and also that consent to the subletting of said premises or any part thereof, or to the assignment of this lease, shall not be construed or considered as a consent to any other or subse-

quent subletting or assignment.

It is further understood and agreed that if the Lessee shall make default in the performance of any of the terms, conditions or covenants of this lease by the Lessee to be kept, observed or performed, Lessee will in such case pay to the City the expenses and costs incurred by the City in any action which may be commenced by the City based on, or arising out of, any such default, including a reasonable attorney's fee.

IN WITNESS WHEREOF, this agreement is executed by the City of San Diego, acting by and through the City Manager of said City, under and pursuant to Resolution No. of the Council, authorizing such execution, and said Lessee has hereunto subscribed his

name, the day and year first hereinabove written.

THE CITY OF SAN DIEGO, Lessor,
By _____City Manager

I HEREBY APPROVE the form of the foregoing Lease this _____ day of June, 1940.

D.L.AULT, City Attorney

By Deputy City Attorney

Passed and adopted by the said Council of the said City of San Diego, California, this 18th day of June, 1940, by the following vote, to-wit:

YEAS-Councilmen: Simpson, Weggenman, Housh, Knox, Flowers and Mayor Benbough NAYS-Councilmen: None

ABSENT-Councilman: Fish

ATTEST: P.J.BENBOUGH

Mayor of the City of San Diego, California

FRED W. SICK

City Clerk of the City of San Diego, California

By AUGUST M. WADSTROM

(SEAL)

I HEREBY CERTIFY that the above and foregoing resolution was passed by the Council of the said City of San Diego, at the time and by the vote, above stated.

FRED W. SICK

City Clerk of the City of San Diego, California

By AUGUST M. WADSTROM

Deputy.

RESOLUTION NO. 71633

WHEREAS, the State Highway Commission and the City of San Diego have entered into a First Supplemental Memorandum of Agreement, a copy of which is filed in the office of the City Clerk of said City under Document No. 317297, filed December 13, 1939, covering work to be done on State Highways within the City limits, in accordance with the provisions of Chapter 767, Statutes of 1933; and

WHEREAS, Project 26(a) of the above mentioned agreement provides for the channelization of Pacific Highway and Barnett Avenue, in the City of San Diego; and

WHEREAS, the City Manager has recommended the purchase of the following described

real property for the following price, to-wit:

Lot 1, West Atlantic Street Addition, in the City of San Diego, County of San Diego, State of California, according to the Map thereof No. 2070, filed in the office of the County Recorder of San Diego County, California, for the sum of \$1500.00; NOW, THEREFORE,

BE IT RESOLVED by the Council of the City of San Diego, as follows:

That the City Manager be, and he is hereby authorized to purchase the real property hereinabove described, at and for the price hereinabove set forth, for the channelization of Pacific Highway and Barnett Avenue, in accordance with the provisions of Project 26(a) of the agreement hereinafter mentioned; and said City Manager is hereby authorized to draw requisitions on the Rights of Way Trust and Revolving Fund, in the amount hereinabove set forth.

That the City Manager be, and he is hereby further authorized to expend the sum of

Fifty Dollars (\$50.00), or any portion thereof, necessary for the payment of any escrow charges or incidental expenses in connection with the acquisition of the real property here inabove described, said funds to be withdrawn, by requisition of the Manager, from said Rights of Way Trust and Revolving Fund.

Passed and adopted by the said Council of the said City of San Diego, California, this 18th day of June, 1940, by the following vote, to-wit:

YEAS-Councilmen: Simpson, Weggenman, Housh, Knox, Flowers and Mayor Benbough

NAYS-Councilmen: None ABSENT-Councilman: Fish

ATTEST: P.J.BENBOUGH

Mayor of the City of San Diego, California

FRED W. SICK

City Clerk of the City of San Diego, California

By AUGUST M. WADSTROM

Deputy. I HEREBY CERTIFY that the above and foregoing resolution was passed by the Council of the said City of San Diego, at the time and by the vote, above stated.

(SEAL)

(SEAL)

FRED W. SICK City Clerk of the City of San Diego, California
By AUGUST M. WADSTROM

· Deputy.

R E S O L U T I O N NO. 71634
BE IT RESOLVED by the Council of the City of San Diego, as follows: That the City Manager be, and he is hereby authorized and directed, for and on be half of the City of San Diego, to make application to the Board of Supervisors of the County of San Diego, State of California, for the granting by said Board of Supervisors of an option to purchase approximately 295.25 acres and 355 lots of land, heretofore deeded for delinquent taxes and/or assessments to the State of California, under and pursuant to the terms and conditions of Section 3897d of the Political Code of the State of California; the purchase price of said lands not to exceed the sum of \$1.00 per acre or lot. Approved as to form by: H.B.DANIEL

RESOLVED by the Council of the City of San Diego, as follows: That the City Manager be, and he is hereby authorized and instructed to execute for and on behalf of the City of San Diego that certain agreement dated June 11, 1940, for assignment of relief workers, between The City of San Diego and the State Relief Administration, for "cleaning of Park ways of La Jolla," for a maximum number of twenty-four (24) man hours per day, at the rate of fifty cents (\$0.50) per hour, wherein The City of San Diego agrees to contribute not to exceed Forty-eight Dollars (\$48.00) in any thirty-day period, and not to exceed Ninety-six Dollars (\$96.00) during the entire period thereof, as against the contribution by said Administration of said relief workers, between the 26th day of June, 1940, and the 26th day of August, 1940. Presented by: F.A.RHODES

Approved as to form by: D.L.AULT

Passed and adopted by the said Council of the said City of San Diego, California, this 18th day of June, 1940, by the following vote, to-wit:

YEAS-Councilmen: Simpson, Weggenman, Housh, Flowers and Mayor Benbough

NAYS-Councilmen: None

ABSENT-Councilmen: Fish and Knox

ATTEST: P.J.BENBOUGH

Mayor of the City of San Diego, California

FRED W. SICK

City Clerk of the City of San Diego, California

By AUGUST M. WADSTROM

Deputy. I HEREBY CERTIFY that the above and foregoing resolution was passed by the Council of the said City of San Diego, at the time and by the vote, above stated.

(SEAL)

(SEAL)

FRED W. SICK City Clerk of the City of San Diego, California By AUGUST M. WADSTROM

Deputy

RESOLUTION NO. 71636

BE IT RESOLVED by the Council of the City of San Diego, as follows: That the City Manager be, and he is hereby authorized and empowered to execute, for and on behalf of the City of San Diego, a concession agreement granting to Tom LaMarr a license or permit to operate a care and soda fountain, together with the right and permission to sell and dispense light wines and beer, sandwiches, hamburgers, hot dog sandwiches, light lunches and soft drinks in the space particularly described as the Harding Place, at the northwest corner of the Bathhouse in the Mission Beach Amusement Center, for the period beginning May 29, 1940, and ending January 1, 1944, upon the terms and conditions set forth in said concession agreement; provided, however, that the Licensee shall discontinue the sale of light wines and beer after Octiber 1, 1940.

R E S O L U T I O N NO. 71637
BE IT RESOLVED by the Council of the City of San Diego, as follows: That the City Manager be, and he is hereby authorized and empowered to execute, for and on behalf of the City of San Diego, a concession agreement granting to Tom La Marr a license or permit to operate a bar serving light wines and beer, hamburgers, hot dog sand wiches and soda fountain drinks, together with the right and permission to sell novelties and beach wear at Stores numbered 10 and 19 at the southeast corner of the Bathhouse in the Mission Beach Amusement Center, for the period beginning May 29, 1940, and ending October 1, 1944, upon the terms and conditions set forth in said concession agreement; provided, however, that the licensee shall discontinue the sale of light wines and beer after October 1, 1940.

> RESOLUTION NO. 71638 DIRECTING NOTICE OF FILING OF ASSESSMENT AND OF THE TIME AND PLACE OF HEARING THEREOF. HAWTHORN STREET. RESOLVED, by the Council of the City of San Diego, California:

That the City Clerk of said City be, and he is hereby, authorized and directed to give notice of the filing by the City Engineer of said City of his assessment No. 1692 made to cover the costs and expenses of the work done upon HAWTHORN STREET, in said City, under

Resolution of Intention No. 70830, adopted February 29th, 1940, by said Council and also of the time and the place, to be therein fixed by said Clerk, when all persons interested in said work or assessment will be heard by said Council, by posting, mailing and publishing such notice in manner and form required by law, requiring all persons interested therein and feeling aggrieved thereby, to file in writing their appeals therefrom, prior to the day fixed for said hearing. Such notice shall be published twice in the San Diego Union, a newspaper published and circulated daily in said City and hereby designated for that purpose. The first publication of such notice shall be not less than fifteen (15) days before the timefaxed for such hearing.

RESOLUTION NO. 71639 DIRECTING NOTICE OF FILING OF ASSESSMENT AND OF THE TIME AND PLACE OF HEARING THEREOF. ALLEYS IN BLOCK 111, UNIVERSITY HEIGHTS.

RESOLVED by the Council of the City of San Diego, California:

That the City Clerk of said City be, and he is hereby authorized and directed to give notice of the filing by the City Engineer of said City of his assessment No. 1693 made to cover the costs and expenses of the work done upon The Alleys in Block 111, University Heights, in said City, under Resolution of Intention No.70526, adopted December 26th, 1939, by said Council and also of the time and the place, to be therein fixed by said Clerk, when all persons interested in said work or assessment will be heard by said Council, byposting, mailing and publishing such notice in manner and form required by law, requiring all persons interested therein and feeling aggrieved thereby, to file in writing their appeals therefrom, prior to the day fixed for said hearing. Such notice shall be published twice in the San Diego Union, a newspaper published and circulated daily in said City and hereby designated for that purpose. The first publication of such notice shall be not less than fifteen (15) days before the time fixed for such hearing.

R E S O L U T I O N NO. 71640
DIRECTING NOTICE OF FILING OF ASSESSMENT AND OF THE
TIME AND PLACE OF HEARING THEREOF. ALLEY IN BLOCK
6, FRARY HEIGHTS

RESOLVED, by the Council of the City of San Diego, California:

That the City Clerk of said City be, and he is hereby, authorized and directed to give notice of the filing by the City Engineer of said City of his assessment No. 1694 made to cover the costs and expenses of the work done upon The Alley in Block 6, Frary Heights, and portion of Thorn Street, in said City, under Resolution of Intention No. 70508, adopted December 19, 1939, by said Council and also of the time and the place, to be therein fixed by said Clerk, when all persons interested in said work or assessment will be heard by said Council, by posting, mailing and publishing such notice in manner and form required by law, requiring all persons interested therein and feeling aggrieved thereby, to file in writing their appeals therefrom, prior to the day fixed for said hearing. Such notice shall be published twice in the San Diego Union, a newspaper published and circultated daily in said City and hereby designated for that purpose. The first publication of such notice shall be not less than fifteen (15) days before the time fixed for such hearing.

RESOLVED by the Council of the City of San Diego, as follows:
That the City Engineer is hereby directed to furnish the Council with a diagram of the property affected and benefited by the work and improvement on The Alley in Block 1, City Heights Annex No. 1 as particularly described in Resolution of Intention No. 70966 and to be assessed to pay the expenses thereof.

RESOLVED by the Council of the City of San Diego, as follows:
That the City Engineer is hereby directed to furnish the Council with a diagram of the property affected and benefited by the work and improvement on The Alley in Block 25, Resubdivision of Blocks K and L, Teralta, as particularly described in Resolution of Intention No. 71007 and to be assessed to pay the expenses thereof.

RESOLVED by the Council of the City of San Diego, as follows:
That the bill submitted by the San Diego City and County Convention Bureau, in the sum of \$48.66, be, and the same is hereby approved for payment, as recommended by the City Manager under date of June 13th, 1940; and
BE IT FURTHER RESOLVED that a requisition be and it is hereby authorized to be drawn on the Advertising and Publicity Fund for the City of San Diego for said amount.

RESOLUTION NO. 71644

BE IT RESOLVED by the Council of the City of San Diego, as follows:
That Resolution No. 71547, adopted by said Council on June 4, 1940, be, and the same is hereby repealed.

R E S O L U T I O N NO. 71645
RELATING TO DEMAND OF PROPERTY OWNERS FOR REPORT UNDER
THE SPECIAL ASSESSMENT INVESTIGATION, LIMITATION AND
MAJORITY PROTEST ACT OF 1931--ALLEY IN BLOCK 12, SUB-

DIVISION OF LOTS 20 TO 50, BLOCK N, TERALTA.

It appearing to the Council that more than thirty (30) days have elapsed since the postcard notices have been served on the property owners in the proposed district to be assessed to pay the costs and expenses of grading, paving and otherwise improving the ALLEY IN BLOCK 12, SUBDIVISION OF LOTS 29 TO 50, BLOCK N, TERALTA, in the City of San Diego, California, between the north line of Polk Avenue and the south line of Orange Avenue; and that the return postcards of such property owners demanding an investigation and report under said Act have been by this Council fully considered and computed; NOW, THEREFORE,

BE IT RESOLVED and it is hereby ordered and determined that the owners of 15% of the area of the proposed district have not demanded such investigation and report.

BE IT FURTHER RESOLVED that the City Engineer is hereby authorized and directed to prepare the necessary plans and specifications for the grading, paving and otherwise improving of said ALLEY IN BLOCK 12, SUBDIVISION OF LOTS 20 TO 50, BLOCK N, TERALTA, within the

above described limits.

Passed and adopted by the said Council of the said City of San Diego, California,

this 18th day of June, 1940, by the following vote, to-wit:

YEAS-Councilmen: Simpson, Weggenman, Housh, Flowers and Mayor Benbough

NAYS-Councilmen: None

ABSENT-Councilmen: Fish and Knox

ATTEST: P.J.BENBOUGH

Mayor of the City of San Diego, California FRED W. SICK

City Clerk of the City of San Diego, California

By AUGUST M. WADSTROM

Deputy. I HEREBY CERTIFY that the above and foregoing resolution was passed by the Council of the said City of San Diego, at the time and by the vote, above stated.

(SEAL)

(SEAL)

ERED W. SICK City Clerk of the City of San Diego, California By AUGUST M. WADSTROM

Deputy.

RESOLUTION NO. 71646 SPECIAL ASSESSMENT PROCEEDINGS FOR THE IMPROVEMENT OF THE ALLEY IN BLOCK 190, SAN DIEGO LAND AND TOWN COMPANY'S ADDITION.

WHEREAS, this Council did by its Resolution No. 71012, do and determine all the things required by Sections 2 and 13 of the "Special Assessment Investigation, Limitation and Majority Protest Act of 1931"; and

WHEREAS, the owners of more than fifteen per cent of the area of the proposed assessment district, as described in said Resolution No. 71012, did by their return post cards demand the investigation provided for by said Act; NOW, THEREFORE,

BE IT RESOLVED by this Council that it be, and it is hereby determined that the owners of more than fifteen per cent of the area of said assessment district by their return post cards did demand the making of the investigation as provided by said Act.

BE IT FURTHER RESOLVED, that the City Engineer of said City be, and he is hereby authorized and directed to prepare a written report upon the proposed improvement of the ALLEY IN BLOCK 190, SAN DIEGO LAND AND TOWN COMPANY'S ADDITION, between the northwesterly line of Sampson Street and the southeasterly line of Evans Street, in the City of San Diego, California, which report shall contain, in addition to the matters mentioned in Section 2 of said Act, the following information, to-wit:

A. Map, plat or diagram showing:

1. The nature, location and extent of the improvement. 2. Each separate lot or parcel of land to be assessed.

B. The total estimated improvement cost:

1. Incidental expenses to be separately shown.

2. Cost of each class of construction must be separately shown.

C. Assessed value as per latest equalized County Assessment Roll.

Of each parcel to be assessed.

2. The total assessed value of lands to be assessed.

D. The total assessed value of improvements within the district. E. Total true value of all lands to be assessed, determined as per Section 2 of

said Act. F. The true value of each parcel of the lands to be assessed.

G. The per parcel, and the total outstanding special assessments (exclusive of

interest and penalties); showing: 1. Direct special assessments (as under 1911 Street Act). 2. Unpaid, levied advalorem special assessments.

H. Unlevied advalorem special assessments which will be levied upon each parcel of land to be assessed to pay principal of bonds theretofore issued.

1. Estimated on each parcel of land to be assessed. 2. Total estimated amount of such special assessments upon all the lands to be assessed. Said estimates to be proportioned according to the assessed value on said last equalized assessment roll, and also proportioned according to zones (if any), and the

I. Estimated direct and advalorem special assessments in all proceedings in which

a resolution ordering work has been adopted, but assessment unlevied, showing:

1. Such estimates against each parcel of land to be assessed. 2. Total upon all the parcels of land to be assessed. The advalorem assessments to be computed in the manner provided in paragraph (i) of Section 3 of said Limitation Act.

> J. Estimated assessments to be levied in this proceeding as follows: 1. Estimated assessments upon each parcel of land to be assessed. 2. Total assessment to be levied upon all the lands to be assessed.

> K. Serial bonds to be issued to represent assessments of \$25.00 or over.

1. Number of years to run. 2. Actual rate of interest.

The full report to be made in conformity with the provisions of the "Special Assessment Investigation, Limitation and Majority Protest Act of 1931," and particularly

with Section 3 thereof, and delivered to the Council. Passed and adopted by the said Council of the said City of San Diego, California, this 18th day of June, 1940, by the following vote, to-wit: YEAS-Councilmen: Simpson, Weggenman, Housh, Flowers and Mayor Benbough

NAYS-Councilmen: None

percentages of such zones.

ABSENT-Councilmen. Fish and Knox

ATTEST: P.J.BENBOUGH Mayor of the City of San Diego, California FRED W. SICK City Clerk of the City of San Diego, California By AUGUST M. WADSTROM

(SEAL)

(SEAL)

Deputy. I HEREBY CERTIFY that the above and foregoing resolution was passed by the Council of the said City of San Diego, at the time and by the vote, above stated.

FRED W. SICK

City Clerk of the City of San Diego, California By AUGUST M. WADSTROM

Deputy.

RESOLUTION NO. 71647 SPECIAL ASSESSMENT PROCEEDINGS FOR THE IMPROVEMENT OF A PORTION OF FLORENCE STREET.

WHEREAS, this Council did by its Resolution Non 71304, do and determine all the things required by Sections 2 and 13 of the "Special Assessment Investigation, Limitation and Majority Protest Act of 1931"; and

WHEREAS, the owners of more than fifteen per cent of the area of the proposed assessment district, as described in said Resolution No. 71304, did by their return post cards demand the investigation provided for by said Act; NOW, THEREFORE,

BE IT RESOLVED by this Council that it be, and it is hereby determined that the owners of more than fifteen per cent of the area of said assessment district by their return post cards did demand the making of the investigation as provided by said Act.

BE IT FURTHER RESOLVED, that the City Engineer of said City be, and he is hereby authorized and directed to prepare a written report upon the proposed improvement of FLORENCE STREET, between the east line of 37th Street and the west line of 38th Street, in the City of San Diego, California, which report shall contain, in addition to the matters mentioned in Section 2 of said Act, the following information, to-wit:

A. Map, plat or diagram showing:

1. The nature, location and extent of the improvement.
2. Each separate lot or parcel of land to be assessed.

B. The total estimated improvement cost:

1. Incidental expenses to be separately shown.

2. Cost of each class of construction must be separately shown.

C. Assessed value as per latest equalized County Assessment Roll.

1. Of each parcel to be assessed.

2. The total assessed value of lands to be assessed.

D. The total assessed value of improvements within the district.

E. Total true value of all lands to be assessed, determined as per Section 2 of said Act.

F. The true value of each parcel of the lands to be assessed.

G. The per parcel, and the total outstanding special assessment (exclusive of interest and penalties); showing:

1. Direct special assessments (as under 1911 Street Act).

2. Unpaid, levied advalorem special assessments.
H. Unlevied advalorem special assessments which will be levied upon each parcel

of land to be assessed to pay principal of bonds theretofore issued.

1. Estimated on each parcel of land to be assessed.
2. Total estimated amount of such special assessments upon all the lands to be assessed. Said estimates to be proportioned according to the assessed value on said last equalized assessment roll, and also proportioned according to zones (if any), and the percentages of such zones.

I. Estimated direct and advalorem special assessments in all proceedings in which

a resolution ordering work has been adopted, but assessment unlevied, showing:

1. Such estimates against each parcel of land to be assessed.

2. Total upon all the parcels of land to be assessed. The advalorem assessments to be computed in the manner provided in paragraph (i) of Section 3 of said Limitation Act.

J. Estimated assessments to be levied in this proceeding as follows:

Estimated assessments upon each parcel of land to be assessed.
 Total assessment to be levied upon all the lands to be assessed.
 Serial bonds to be issued to represent assessments of \$25.00 or over.

1. Number of years to run.

2. Actual rate of interest.

The full report to be made in conformity with the provisions of the "Special Assessment Investigation, Limitation and Majority Protest Act of 1931," and particularly with Section 3 thereof, and delivered to the Council.

Passed and adopted by the said Council of the said City of San Diego, California, this 18th day of June, 1940, by the following vote, to-wit:

YEAS-Councilmen: Simpson, Weggenman, Housh, Flowers and Mayor Benbough

NAYS-Councilmen: None

ABSENT-Councilmen: Fish and Knox

ATTEST: P.J.BENBOUGH
Mayor of the City of San Diego, California
FRED W. SICK

(SEAL)

City Clerk of the City of San Diego, California By AUGUST M. WADSTROM

Deputy.
I HEREBY CERTIFY that the above and foregoing resolution was passed by the Council of the said City of San Diego, at the time and by the vote, above stated.
FRED W. SICK

(SEAL)

City Clerk of the City of San Diego, California
By AUGUST M. WADSTROM

Deputy.

RESOLUTION NO. 71648
SPECIAL ASSESSMENT PROCEEDINGS FOR THE IMPROVEMENT
OF A PORTION OF IVY STREET.

WHEREAS, this Council did by its Resolution No. 71305, do and determine all the things required by Sections 2 and 13 of the "Special Assessment Investigation, Limitation and Majority Protest Act of 1931"; and

WHEREAS, the owners of more than fifteen per cent of the area of the proposed assessment district, as described in said Resolution No. 71305, did by their return post cards demand the investigation provided for by said Act; NOW, THEREFORE,

BE IT RESOLVED by this Council that it be, and it is hereby determined that the owners of more than fifteen per cent of the area of said assessment district by their return post cards did demand the making of the investigation as provided by said Act.

BE IT FURTHER RESOLVED, that the City Engineer of said City be, and he is hereby authorized and directed to prepare a written report upon the proposed improvement of IVY STREET, between the west line of Bancroft Street and the west line of 33rd Street, in the City of San Diego, California, which report shall contain, in addition to the matters mentioned in Section 2 of said Act, the following information, to-wit:

A. Map, plat or diagram showing:

1. The nature, location and extent of the improvement.
2. Each separate lot or parcel of land to be assessed.

B. The total estimated improvement cost:

1. Incidental expenses to be separately shown.

2. Cost of each class of construction must be separately shown. C. Assessed value as per latest equalized County Assessment Roll.

1. Of each parcel to be assessed.

2. The total assessed value of lands to be assessed.

D. The total assessed value of improvements within the district.

E. Total true value of all lands to be assessed, determined as per Section 2 of said Act.

F. The true value of each parcel of the lands to be assessed.

G. The per parcel, and the total outstanding special assessments (exclusive of interest and penalties); showing:

1. Direct special assessments (as under 1911 Street Act). 2. Unpaid, levied advalorem special assessments.

H. Unlevied advalorem special assessments which will be levied upon each parcel of land to be assessed to pay principal of bonds theretofore issued.

1. Estimated on each parcel of land to be assessed.

2. Total estimated amount of such special assessments upon all the lands to be assessed. Said estimates to be proportioned according to the assessed value on said last equalized assessment roll, and also proportioned according to zones (if any), and the percentages of such zones.

I. Estimated direct and advalorem special assessments in all proceedings in which

a resolution ordering work has been adopted, but assessment unlevied, showing:

1. Such estimates against each parcel of land to be assessed.

2. Total upon all the parcels of land to be assessed. The advalorem assessments to be computed in the manner provided in paragraph (i) of Section 3 of said Limitation Act.

J. Estimated assessments to be levied in this proceeding as follows:

l. Estimated assessments upon each parcel of land to be assessed.
2. Total assessment to be levied upon all the lands to be assessed.

K. Serial bonds to be issued to represent assessments of \$25.00 or over.

1. Number of years to run.

2. Actual rate of interest.

The full report to be made in conformity with the provisions of the "Special Assessment Investigation, Limitation and Majority Protest Act of 1931", and particularly with Section 3 thereof, and delivered to the Council.

Passed and adopted by the said Council of the said City of San Diego, California, this 18th day of June, 1940, by the following vote, to-wit:

YEAS-Councilmen: Simpson, Weggenman, Housh, Flowers and Mayor Benbough

NAYS-Councilmen: None

ABSENT-Councilmen: Fish and Knox

ATTEST: P.J.BENBOUGH
Mayor of the City of San Diego, California
FRED W. SICK
City Clerk of the City of San Diego, California

(SEAL)

By AUGUST M. WADSTROM
Deputy.
Ove and foregoing resolution was passed by the Coun

I HEREBY CERTIFY that the above and foregoing resolution was passed by the Council of the said City of San Diego, at the time and by the vote, above stated.

FRED W. SICK

(SEAL)

City Clerk of the City of San Diego, California
By AUGUST M. WADSTROM

Deputy.

RESOLUTION NO. 71649 MENLO AVENUE

WHEREAS, the Council of the City of San Diego proposes to adopt a resolution of intention under the Improvement Act of 1911, Stat. 1911, p. 730, and amendments thereto, for the grading, paving and otherwise improving of MENLO AVENUE, between the northerly line of El Cajon Boulevard and the north line of the Granada Tract, in the City of San Diego, California; and

WHEREAS, the Council of the City of San Diego, pursuant to the authority vested in them by the provisions of the Improvement Act of 1911, and amendments thereto, will invite sealed proposals or bids for doing all of the work hereinbefore described, within said

above described limits; NOW, THEREFORE,

BE IT RESOLVED by the Council of the City of San Diego, as follows:

That in connection with said work and in accordance with the provisions of Art.

XII of the Charter of the City of San Diego, this Council does hereby ascertain and declare that the prevailing rate of per diem wages paid by private employers in the City of San Diego for the same quality of service for a day of eight (8) hours for each craft, laborer, type of workman or mechanic needed to execute said work is as follows:

r mechanic needed to execute said wo	ork is	as		
·			Per 8 hour day	Per hour
Asphalt raker			\$ 5.00	\$ 0.625
Asphalt spreader			5. 00	0.625
Auto mechanic			6.00	0.75
Backfill machine operator		1	6.00	0.75
Blacksmith			6.0 <u>0</u>	0.75
Blademan			6.00	0•75 0•75
Bricklayer			12.00	1.50
Bricklayer tender	•		7.00	0.875
Bulldozer operator	*		6.00	0.75
Bulldozer operator over 50 HP	•		10.00	1.25
Carpenter			8.00	1.00
Caulker			6.00	0.75
Cement finisher			10.00	1.25
Clerk			6.00	0 . 75
Compressor operator			10.00	1.25
Concrete mixerman			7.00	0.875
Concrete spreader			5 . 00	0.625
Concrete tamper			5.00	0.625
Crane operator			9. 00	1.125
Driller			ʕ00	0.875
Drill sharpener	*		6 . 00	0.75
Electrician			10.00	1.25
Engineer, hoisting			10.00	1.25
Engineer, asphalt plant		•	10.00	1.25
Finish machine operator			6.00	0 . 75
Form setter			6.00	0 . 75
Jackhammer man	•		7.00	0.875
Kettleman, asphalt or lead			6.00	0.75
Laborer, common			5.00	· 0.625
Materialman			6. 00	0.75
Pipelayer		1	6.00	0 . 75
Plumber			10.00	1.25

Powderman	6.00	0.75
Pumpman	6.00	0.75
Reinforcing steel worker	10.00	1.25
Road grader operator	6.00	0.75
Roller operator	10.00	1.25
Shovel operator, 1 yard and over	10.00	1.25
Shovel operator, less than 1 yard	8.00	1.00
Shovel fireman and watchman	7.00	0.875
Shovel oiler	6.00	0.75
Teamster	5.00	0.625
Tractor operator, over 50 HP	10.00	1.25
Tractor operator, 50 HP and under	6.00	0.75
Time keeper	6.00	0.75
Trenching machine operator	10.00	1.25
Truck driver, 15,500 lbs and under	5.44	ō.68
Truck driver, over 15,500 lbs	6.00	0.75
Watchman	5.00	0.625
Welder	11.00	1.375
Skilled laborer not above listed	8.00	1.00

Legal holidays, including Sundays and Saturdays where crafts work a five day week, and other overtime when permitted by law, to be paid for at the rate of time and one half. The foregoing schedule of prevailing rates of per diem wages and rates for overtime and legal holidays, is based, unless otherwise specified, upon a working day of eight hours. In the event that laborers, workmen and mechanics are employed less than eight hours per day, or other basis specified, the per diem wages shall be deemed to be that fraction of the foregoing rates that the number of hours of employment bears to eight hours, or other basis specified.

Passed and adopted by the said Council of the said City of San Diego, California,

this 18th day of June, 1940, by the following vote, to-wit:

YEAS-Councilmen: Simpson, Weggenman, Housh, Flowers and Mayor Benbough

NAYS-Councilmen: None

ABSENT-Councilmen: Fish and Knox

ATTEST: P.J.BENBOUGH Mayor of the City of San Diego, California

FRED W. SICK

(SEAL) City Clerk of the City of San Diego, California By AUGUST M. WADSTROM

I HEREBY CERTIFY that the above and foregoing resolution was passed by the Council of the said City of SanDiego, at the time and by the vote, above stated. FRED W. SICK

(SEAL)

City Clerk of the City of San Diego, California By AUGUST M. WADSTROM

Deputy.

RESOLUTION NO. 71650 ALLEY IN BLOCK 8, SUBDIVISION OF LOTS 20 TO 50, BLOCK

N, TERALTA.
WHEREAS, the Council of the City of San Diego proposes to adopt a resolution of intention under the Improvement Act of 1911, Stat. 1911, p. 730, and amendments thereto, for the grading, paving and otherwise improving of the ALLEY IN BLOCK 8, SUBSIVISION OF LOTS 20 TO 50, BLOCK N, TERALTA, between the north line of Polk Avenue and the south line of Orange Avenue, in the City of San Diego, California; and

WHEREAS, the Council of the City of San Diego, pursuant to the authority vested in them by the provisions of the Improvement Act of 1911, and amendments thereto, will invite

sealed proposals or bids for doing all of the work hereinbefore described, within said above

described limits; NOW, THEREFORE,

BE IT RESOLVED by the Council of the City of San Diego, as follows: That in connection with said work and in accordance with the provisions of Art. XII of the Charter of the City of San Diego, this Council does hereby ascertain and declare that the prevailing rate of per diem wages paid by private employers in the City of San Diego for the same quality of service for a day of eight (8) hours for each craft, laborer, type of workman or mechanic needed to execute said work is as follows:

Asphalt raker Asphalt syreader Auto mechanic Backfill machine operator Blacksmith Blademan Blademan Bricklayer Bricklayer Bricklayer Bricklayer Bricklayer Bulldozer operator Bulldozer		Per 8 hour day	Per hour
Asphalt spreader Auto mechanic Backfill machine operator Blacksmith Blacksmith Blademan Bricklayer Bulldozer tender Bulldozer operator Bulldozer o	Asphalt raker	\$ 5.00	
Auto mechanic 6.00 0.75 Backfill machine operator 6.00 0.75 Blacksmith 6.00 0.75 Blademan 6.00 0.75 Bricklayer 12.00 1.50 Bricklayer tender 7.00 0.875 Bulldozer operator 6.00 0.75 Bulldozer operator over 50 HP 10.00 1.25 Carpenter 8.00 1.00 Caulker 6.00 0.75 Cement finisher 10.00 1.25 Clerk 6.00 0.75 Compressor operator 10.00 1.25 Concrete mixerman 7.00 0.875 Concrete spreader 5.00 0.625 Concrete tamper 5.00 0.625 Concrete tamper 5.00 0.625 Crane operator 9.00 1.125 Driller 7.00 0.875 Driller hoisting 10.00 1.25 Engineer, hoisting 10.00 1.25 Engin			0.625
Backfill machine operator 6.00 0.75 Blacksmith 6.00 0.75 Blademan 6.00 0.75 Bricklayer tender 12.00 1.50 Bricklayer tender 7.00 0.875 Bulldozer operator 6.00 0.75 Bulldozer operator over 50 HP 10.00 1.25 Carpenter 8.00 1.00 Caulker 6.00 0.75 Cement finisher 10.00 1.25 Clerk 6.00 0.75 Compressor operator 10.00 1.25 Concrete mixerman 7.00 0.875 Concrete spreader 5.00 0.625 Concrete tamper 5.00 0.625 Concrete tamper 5.00 0.625 Concrete tamper 5.00 0.625 Concrete tamper 5.00 0.625 Crane operator 7.00 0.875 Driller 7.00 0.875 Engineer, hoisting 10.00 1.25			0.75
Blacksmith 6.00 0.75 Blademan 6.00 0.75 Bricklayer 12.00 1.50 Bricklayer tender 7.00 0.875 Bulldozer operator 6.00 0.75 Bulldozer operator over 50 HP 10.00 11.25 Carpenter 8.00 1.00 Caulker 6.00 0.75 Cement finisher 10.00 1.25 Clerk 6.00 0.75 Compressor operator 10.00 1.25 Concrete mixerman 7.00 0.875 Concrete spreader 5.00 0.625 Concrete tamper 5.00 0.625 Concrete tamper 5.00 0.625 Crane operator 9.00 1.125 Driller 7.00 0.875 Driller 7.00 0.875 Drill sharpener 6.00 0.75 Electrician 10.00 1.25 Engineer, hoisting 10.00 1.25 Finish machine operator<			0.75
Blademan 6.00 0.75 Bricklayer tender 12.00 1.50 Bricklayer tender 7.00 0.875 Bulldozer operator 6.00 0.75 Bulldozer operator over 50 HP 10.00 1125 Carpenter 8.00 1.00 Caulker 6.00 0.75 Cement finisher 10.00 1.25 Cement finisher 10.00 1.25 Compressor operator 10.00 1.25 Concrete mixerman 7.00 0.875 Concrete spreader 5.00 0.625 Concrete tamper 5.00 0.625 Concrete tamper 7.00 0.875 Concrete tamper 7.00 0.875 Driller 7.00 0.875 Driller 7.00 0.875 Drill sharpener 6.00 0.75 Electrician 10.00 1.25 Engineer, hoisting 10.00 1.25 Engineer, asphalt plant 10.00 1.25 Form setter 6.00 0.75 Jackhammer man 7.00 0.875 Kettleman, asphalt or lead 6.00 0.75 Laborer, common 5.00 0.625 Materialman 6.00 0.75 Plumber 6.00 0.75 Pumpman 7.00 0.75			0.75
Bricklayer 12.00 1.50 Bricklayer tender 7.00 0.875 Bulldozer operator 6.00 0.75 Bulldozer operator over 50 HP 10.00 1.25 Carpenter 8.00 1.00 Caulker 6.00 0.75 Cement finisher 10.00 1.25 Clerk 6.00 0.75 Compressor operator 10.00 1.25 Concrete mixerman 7.00 0.875 Concrete spreader 5.00 0.625 Concrete tamper 5.00 0.625 Concrete tamper 9.00 1.125 Crane operator 9.00 1.125 Driller 7.00 0.875 Drills sharpener 6.00 0.75 Electrician 10.00 1.25 Engineer, hoisting 10.00 1.25 Engineer, asphalt plant 10.00 1.25 Form setter 6.00 0.75 Jackhammer man 7.00 0.875 Kettleman, asphalt or lead 6.00 0.75 Laborer, common<			0.75
Bricklayer tender 7.00 0.875 Bulldozer operator 6.00 0.75 Bulldozer operator over 50 HP 10.00 1125 Carpenter 8.00 1.00 Caulker 6.00 0.75 Cement finisher 10.00 1.25 Clerk 6.00 0.75 Compressor operator 10.00 1.25 Concrete mixerman 7.00 0.875 Concrete spreader 5.00 0.625 Concrete tamper 5.00 0.625 Concrete tamper 9.00 1.125 Crane operator 9.00 1.125 Driller 7.00 0.875 Driller 7.00 0.875 Drill sharpener 6.00 0.75 Electrician 10.00 1.25 Engineer, hoisting 10.00 1.25 Engineer, asphalt plant 10.00 1.25 Finish machine operator 6.00 0.75 Form setter 6.00 0.75 Jackhammer man 7.00 0.875 Kettleman, asphalt or le			
Bulldozer operator 6.00 0.75 Bulldozer operator over 50 HP 10.00 1125 Carpenter 8.00 1.00 Caulker 6.00 0.75 Cement finisher 10.00 1.25 Clerk 6.00 0.75 Compressor operator 10.00 1.25 Concrete mixerman 7.00 0.875 Concrete spreader 5.00 0.625 Concrete tamper 5.00 0.625 Crane operator 9.00 1.125 Driller 7.00 0.875 Drill sharpener 6.00 0.75 Electrician 10.00 1.25 Engineer, hoisting 10.00 1.25 Engineer, asphalt plant 10.00 1.25 Finish machine operator 6.00 0.75 Form setter 6.00 0.75 Jackhammer man 7.00 0.875 Kettleman, asphalt or lead 6.00 0.75 Laborer, common 5.00 0.625 Materialman 6.00 0.75 Plumber	•		
Bulldozer operator over 50 HP 10.00 1125 Carpenter 8.00 1.00 Caulker 6.00 0.75 Cement finisher 10.00 1.25 Clerk 6.00 0.75 Compressor operator 10.00 1.25 Concrete mixerman 7.00 0.875 Concrete spreader 5.00 0.625 Concrete tamper 5.00 0.625 Crane operator 9.00 1.125 Driller 7.00 0.875 Drill sharpener 6.00 0.75 Electrician 10.00 1.25 Engineer, hoisting 10.00 1.25 Engineer, asphalt plant 10.00 1.25 Finish machine operator 6.00 0.75 Form setter 6.00 0.75 Jackhammer man 7.00 0.875 Kettleman, asphalt or lead 6.00 0.75 Laborer, common 5.00 0.625 Materialman 6.00 0.75 Plumber 10.00 1.25 Powderman <t< td=""><td></td><td></td><td></td></t<>			
Carpenter 8.00 1.00 Caulker 6.00 0.75 Cement finisher 10.00 1.25 Clerk 6.00 0.75 Compressor operator 10.00 1.25 Concrete mixerman 7.00 0.875 Concrete spreader 5.00 0.625 Concrete tamper 5.00 0.625 Concrete tamper 9.00 1.125 Crane operator 9.00 1.125 Driller 7.00 0.875 Driller 7.00 0.875 Driller 10.00 1.25 Electrician 10.00 1.25 Engineer, hoisting 10.00 1.25 Engineer, asphalt plant 10.00 1.25 Finish machine operator 6.00 0.75 Form setter 6.00 0.75 Jackhammer man 7.00 0.875 Kettleman, asphalt or lead 6.00 0.75 Laborer, common 5.00 0.625 Materialman 6.00 0.75 Plumber 10.00			1125
Caulker 6.00 0.75 Cement finisher 10.00 1.25 Clerk 6.00 0.75 Compressor operator 10.00 1.25 Concrete mixerman 7.00 0.875 Concrete spreader 5.00 0.625 Concrete tamper 5.00 0.625 Concrete tamper 9.00 1.125 Driller 7.00 0.875 Driller 7.00 0.875 Drill sharpener 6.00 0.75 Electrician 10.00 1.25 Engineer, hoisting 10.00 1.25 Engineer, asphalt plant 10.00 1.25 Finish machine operator 6.00 0.75 Form setter 6.00 0.75 Jackhammer man 7.00 0.875 Kettleman, asphalt or lead 6.00 0.75 Laborer, common 5.00 0.625 Materialman 6.00 0.75 Pipelayer 6.00 0.75 Pumpman 6.00 0.75 Pumpman 6.00 0.			
Cement finisher 10.00 1.25 Clerk 6.00 0.75 Compressor operator 10.00 1.25 Concrete mixerman 7.00 0.875 Concrete spreader 5.00 0.625 Concrete tamper 5.00 0.625 Crane operator 9.00 1.125 Driller 7.00 0.875 Drill sharpener 6.00 0.75 Electrician 10.00 1.25 Engineer, hoisting 10.00 1.25 Engineer, asphalt plant 10.00 1.25 Finish machine operator 6.00 0.75 Form setter 6.00 0.75 Jackhammer man 7.00 0.875 Kettleman, asphalt or lead 6.00 0.75 Laborer, common 5.00 0.625 Materialman 6.00 0.75 Plumber 6.00 0.75 Powderman 6.00 0.75 Pumpman 6.00 0.75			
Clerk 6.00 0.75 Compressor operator 10.00 1.25 Concrete mixerman 7.00 0.875 Concrete spreader 5.00 0.625 Concrete tamper 5.00 0.625 Crane operator 9.00 1.125 Driller 7.00 0.875 Drill sharpener 6.00 0.75 Electrician 10.00 1.25 Engineer, hoisting 10.00 1.25 Engineer, asphalt plant 10.00 1.25 Finish machine operator 6.00 0.75 Form setter 6.00 0.75 Jackhammer man 7.00 0.875 Kettleman, asphalt or lead 6.00 0.75 Laborer, common 5.00 0.625 Materialman 6.00 0.75 Plumber 6.00 0.75 Powderman 6.00 0.75 Pumpman 6.00 0.75			0.72
Compressor operator 10.00 1.25 Concrete mixerman 7.00 0.875 Concrete spreader 5.00 0.625 Concrete tamper 5.00 0.625 Crane operator 9.00 1.125 Driller 7.00 0.875 Drill sharpener 6.00 0.75 Electrician 10.00 1.25 Engineer, hoisting 10.00 1.25 Engineer, asphalt plant 10.00 1.25 Finish machine operator 6.00 0.75 Form setter 6.00 0.75 Jackhammer man 7.00 0.875 Kettleman, asphalt or lead 6.00 0.75 Laborer, common 5.00 0.625 Materialman 6.00 0.75 Plumber 6.00 0.75 Plumber 10.00 1.25 Powderman 6.00 0.75 Pumpman 6.00 0.75			
Concrete mixerman 7.00 0.875 Concrete spreader 5.00 0.625 Concrete tamper 5.00 0.625 Crane operator 9.00 1.125 Driller 7.00 0.875 Drill sharpener 6.00 0.75 Electrician 10.00 1.25 Engineer, hoisting 10.00 1.25 Engineer, asphalt plant 10.00 1.25 Finish machine operator 6.00 0.75 Form setter 6.00 0.75 Jackhammer man 7.00 0.875 Kettleman, asphalt or lead 6.00 0.75 Laborer, common 5.00 0.625 Materialman 6.00 0.75 Plumber 10.00 1.25 Powderman 6.00 0.75 Pumpman 6.00 0.75			
Concrete spreader 5.00 0.625 Concrete tamper 5.00 0.625 Crane operator 9.00 1.125 Driller 7.00 0.875 Drill sharpener 6.00 0.75 Electrician 10.00 1.25 Engineer, hoisting 10.00 1.25 Engineer, asphalt plant 10.00 1.25 Finish machine operator 6.00 0.75 Form setter 6.00 0.75 Jackhammer man 7.00 0.875 Kettleman, asphalt or lead 6.00 0.75 Laborer, common 5.00 0.625 Materialman 6.00 0.75 Plumber 10.00 1.25 Powderman 6.00 0.75 Pumpman 6.00 0.75			1.55
Crane operator 9.00 1.125 Driller 7.00 0.875 Drill sharpener 6.00 0.75 Electrician 10.00 1.25 Engineer, hoisting 10.00 1.25 Engineer, asphalt plant 10.00 1.25 Finish machine operator 6.00 0.75 Form setter 6.00 0.75 Jackhammer man 7.00 0.875 Kettleman, asphalt or lead 6.00 0.75 Laborer, common 5.00 0.625 Materialman 6.00 0.75 Plumber 10.00 1.25 Powderman 6.00 0.75 Pumpman 6.00 0.75			
Crane operator 9.00 1.125 Driller 7.00 0.875 Drill sharpener 6.00 0.75 Electrician 10.00 1.25 Engineer, hoisting 10.00 1.25 Engineer, asphalt plant 10.00 1.25 Finish machine operator 6.00 0.75 Form setter 6.00 0.75 Jackhammer man 7.00 0.875 Kettleman, asphalt or lead 6.00 0.75 Laborer, common 5.00 0.625 Materialman 6.00 0.75 Plumber 10.00 1.25 Powderman 6.00 0.75 Pumpman 6.00 0.75		5.00	
Driller 7.00 0.875 Drill sharpener 6.00 0.75 Electrician 10.00 1.25 Engineer, hoisting 10.00 1.25 Engineer, asphalt plant 10.00 1.25 Finish machine operator 6.00 0.75 Form setter 6.00 0.75 Jackhammer man 7.00 0.875 Kettleman, asphalt or lead 6.00 0.75 Laborer, common 5.00 0.625 Materialman 6.00 0.75 Plumber 10.00 1.25 Powderman 6.00 0.75 Pumpman 6.00 0.75			
Drill sharpener 6.00 0.75 Electrician 10.00 1.25 Engineer, hoisting 10.00 1.25 Engineer, asphalt plant 10.00 1.25 Finish machine operator 6.00 0.75 Form setter 6.00 0.75 Jackhammer man 7.00 0.875 Kettleman, asphalt or lead 6.00 0.75 Laborer, common 5.00 0.625 Materialman 6.00 0.75 Plumber 10.00 1.25 Powderman 6.00 0.75 Pumpman 6.00 0.75			
Electrician 10.00 1.25 Engineer, hoisting 10.00 1.25 Engineer, asphalt plant 10.00 1.25 Finish machine operator 6.00 0.75 Form setter 6.00 0.75 Jackhammer man 7.00 0.875 Kettleman, asphalt or lead 6.00 0.75 Laborer, common 5.00 0.625 Materialman 6.00 0.75 Pipelayer 6.00 0.75 Plumber 10.00 1.25 Powderman 6.00 0.75 Pumpman 6.00 0.75			0.875
Engineer, hoisting 10.00 1.25 Engineer, asphalt plant 10.00 1.25 Finish machine operator 6.00 0.75 Form setter 6.00 0.75 Jackhammer man 7.00 0.875 Kettleman, asphalt or lead 6.00 0.75 Laborer, common 5.00 0.625 Materialman 6.00 0.75 Pipelayer 6.00 0.75 Plumber 10.00 1.25 Powderman 6.00 0.75 Pumpman 6.00 0.75			°•75
Engineer, asphalt plant Finish machine operator Form setter Form s			1.25
Finish machine operator/ Form setter 6.00 0.75 Jackhammer man 7.00 0.875 Kettleman, asphalt or lead 6.00 0:75 Laborer, common 5.00 0.625 Materialman 6.00 0.75 Pipelayer 6.00 0.75 Plumber 10.00 1.25 Powderman 6.00 0.75 Pumpman 6.00 0.75			1.25
Form setter 6.00 0.75 Jackhammer man 7.00 0.875 Kettleman, asphalt or lead 6.00 0:75 Laborer, common 5.00 0.625 Materialman 6.00 0.75 Pipelayer 6.00 0.75 Plumber 10.00 1.25 Powderman 6.00 0.75 Pumpman 6.00 0.75			1.25
Jackhammer man 7.00 0.875 Kettleman, asphalt or lead 6.00 0:75 Laborer, common 5.00 0.625 Materialman 6.00 0.75 Pipelayer 6.00 0.75 Plumber 10.00 1.25 Powderman 6.00 0.75 Pumpman 6.00 0.75			0.75
Kettleman, asphalt or lead 6.00 0;75 Laborer, common 5.00 0.625 Materialman 6.00 0.75 Pipelayer 6.00 0.75 Plumber 10.00 1.25 Powderman 6.00 0.75 Pumpman 6.00 0.75			.0.75
Laborer, common 5.00 0.625 Materialman 6.00 0.75 Pipelayer 6.00 0.75 Plumber 10.00 1.25 Powderman 6.00 0.75 Pumpman 6.00 0.75			0.875
Laborer, common 5.00 0.625 Materialman 6.00 0.75 Pipelayer 6.00 0.75 Plumber 10.00 1.25 Powderman 6.00 0.75 Pumpman 6.00 0.75	Kettleman, asphalt or lead		0;75
Materialman 6.00 0.75 Pipelayer 6.00 0.75 Plumber 10.00 1.25 Powderman 6.00 0.75 Pumpman 6.00 0.75	Laborer, common		
Pipelayer 6.00 0.75 Plumber 10.00 1.25 Powderman 6.00 0.75 Pumpman 6.00 0.75		6.00 ⋅	0.75
Plumber 10.00 1.25 Powderman 6.00 0.75 Pumpman 6.00 0.75	Pipelayer	6.00	
Powderman 6.00 0.75 Pumpman 6.00 0.75	Plumber	10.00	
Pumpman 6.00 0.75	Powderman	6.00	
	Pumpman		0.75

Road grader operator .	6.00	0.75
Roller operator .	10.00 10.00	1.25 1.25
Shovel operator, 1 yard and over Shovel operator, less than 1 yard	8.00	1.00
Shovel fireman and watchman	7.00	0.875
Shovel oiler	6.00	0.75
Teamster	5.00	0.625
Tractor operator, over 50 HP	10.00	1,25
Tractor operator, 50 HP and under	6.00	0;75
Time keeper	6.00	0.75
Trenching machine operator	10.00	1.25
Truck driver, 15,500 lbs and under	5· ⁴⁴	0.68
Truck driver, over 15,500 lbs	5. 00	0.75
Watchman	5.00	0.625
Welder	11.00	1.375
Skilled laborernot above listed	8.00	1.00

Legal holidays, including Sundays and Saturdays where crafts work a five day week, and other overtime when permitted by law, to be paid for at the rate of time and one half.

The foregoing schedule of prevailing rates of per diem wages and rates for overtime and legal holidays, is based, unless otherwise specified, upon a working day of eight hours. In the event that laborers, workmen and mechanics are employed less than eight hours per day, or other basis specified, the per diem wages shall be deemed to be that fraction of the foregoing rates that the number of hours of employment bears to eight hours, or other basis specified.

Passed and adopted by the said Council of the said City of San Diego, California, this 18th day of June, 1940, by the following vote, to-wit:

YEAS-Councilmen: Simpson, Weggenman, Housh, Flowers and Mayor Benbough

NAYS-Councilmen: None

ABSENT-Councilmen: Fish and Knox

ATTEST: P.J. BENBOUGH

Mayor of the City of San Diego, California

FRED W. SICK

City Clerk of the City of San Diego, California

By AUGUST M. WADSTROM

Deputy.

I HEREBY CERTIFY that the above and foregoing resolution was passed by the Council of the said City of San Diego, at the time and by the vote, above stated.

(SEAL)

(SEAL)

FRED W. SICK
City Clerk of the City of San Diego, California
By AUGUST M. WADSTROM

Deputy.

RESOLUTION NO. 71651

BE IT RESOLVED by the Council of the City of San Diego, as follows:
That Resolution No. 71517, adopted on June 4, 1940, granting to North Park Seventh-Day Adventist Church, by Floyd C. Carrier, 4433 - 34th Street, a permit to erect a tent on University Avenue between Boundary and Bancroft Streets, is hereby referred to the City Planning Commission for recommendation on the request for permission to locate the tent at Ohio Street and Lincoln Avenue, instead of on University Avenue, as presented verbally by Councilman Addison E. Housh, at today's Council meeting.

RESOLUTION NO. 71652

BE IT RESOLVED by the Council of the City of San Diego, as follows:

Permission is hereby granted to John Bernhard, 1123 C Street, to remove curbing and install a 45-foot driveway on the west side of 17th Street, being a northerly extension of the present driveway serving the Bernhard wholesale flower store at the northwest corner of 17th and C Streets; the installation of said driveway to be subject to the approval of the City Manager.

I HEREBY CERTIFY that the above and foregoing is a full, true and correct copy of Resolutions Nos. 71609 to 71652 inclusive of the Resolutions of the City of San Diego, California, as passed and adopted by the Council of said City on the 18th day of June, 1940.

FRED W. SICK

City Clerk of the City of San Diego, California

By Helen in Williag Deputy.

RESOLUTION NO. 71653
ALLEY IN BLOCK 55, UNIVERSITY HEIGHTS
CONFIRMING THE CITY ENGINEER'S ASSESSMENT NO. 1691 FOR WORK
UPON THE ALLEY IN BLOCK 55, UNIVERSITY HEIGHTS IN THE CITY
OF SAN DIEGO, CALIFORNIA, UNDER RESOLUTION OF INTENTION NO.
70635.

Notice of the time and place fixed for the hearing of appeals in the matter of Assessment No. 1691, made by the City Engineer of said City to cover the cost and expenses of the work done upon The Alley in Block 55, University Heights in said City, under Resolution of Intention No. 70635, adopted by the Council on the 16th day of January, 1940, having been duly given and made in the manner required by law, and the legal time for filing such appeals and the time fixed for hearing thereon having passed and elapsed, and no appeals in the matter of said assessment having been filed, and the Council being satisfied with the correctness of said assessment; NOW, THEREFORE,

BE IT RESOLVED by the Council of the City of San Diego, that the said Assessment No.

BE IT RESOLVED by the Council of the City of San Diego, that the said Assessment No. 1691 of the said City Engineer made to cover the cost and expenses of the work done upon The Alley in Block 55, University Heights, within the limits as described in said Resolution of Intention No. 70635, be, and the same is hereby approved and confirmed, and the City Engineer is hereby authorized to attach his warrant thereto and record the same in the manner and form required by law. Said warrant shall bear date of this order.

RESOLUTION NO. 71654

BE IT RESOLVED by the Council of the City of San Diego, as follows:

Permission is hereby granted to Chester C. Hayes, 5606 Dolphin Place, to remodel an existing garage to provide servants' quarters on the second floor, on Lot 11 Block J, Bird Rock City by the Sea, not closer to the property line on Chelsea Place than 3.0 feet.

The provisions of Setback Ordinance No. 12321 be and they are suspended on the property mentioned above.

RESCOLUTION NO. 71655

BE IT RESOLVED by the Council of the City of San Diego, as follows:
Permission is hereby granted to Joe Vella, 2042 Union Street, to construct a
duplex on Lot 10 Block 48 Middletown, not closer to the property line on Union Street than
7.0 feet.

The provisions of Setback Ordinance No. 12321 be and they are hereby suspended on the property mentioned above.

RESOLVED by the Council of the City of San Diego, as follows:

Permission is hereby granted to F. E. Toomey, M.D. 233 A Street, to operate a contractor's office on portion of Lot 1 Block 1 Bay View Homestead. There shall be no storage of materials or supplies, or parking of trucks in connection with the office. All advertising shall be subject to the approval of the City Planning Commission.

Variance to the restrictions of Ordinance No. 12987 is hereby granted on the property mentioned above.

RESOLVED by the Council of the City of San Diego, as follows:

Permission is hereby granted to North Park Seventh-Day Adventist Church, by F.A. Carrier, 4433 - 34th Street, to erect a tent, with a seating capacity of about 500, at Lincoln Avenue and Ohio Street, using open type wiring to be installed by a licensed electrician. This permit, covering the period between July 7 and September 7, 1940, is granted on the following conditions:

1. The closing hour shall be 9 o'clock P.M. 2. No loud, disturbing noises shall exist. 3. There shall be no community solicitation. 4. The tent shall be subject to checking and approval by the Inspection department after erection.

Resolution No. 71517, granting a similar period for erection of the tent on University Avenue between Boundary and Bancroft Streets, is hereby repealed.

RESOLUTION NO. 71658

BE IT RESOLVED by the Council of the City of San Diego, as follows:

The City Manager is hereby authorized to decorate the streets with flags beginning
July 1, 1940, in connection with the Del Mar Turf Club meeting, and leave the flags in place
during the period of time that he deems such decoration to be advisable.

R E S O L U T I O N NO. 71659

BE IT RESOLVED by the Council of the City of San Diego, as follows:

The petition for paving Maple Street between 32nd Street and 33rd Street, contained in Document No. 321035, be and it is hereby granted. Type of pavement to be 4" asphalt concrete.

The City Engineer is hereby authorized and directed to prepare and submit a plat

The City Engineer is hereby authorized and directed to prepare and submit a plat of the district to be assessed for the proposed improvement.

RESOLVED by the Council of the City of San Diego, as follows:
City Planning Engineer Glenn A. Rick is hereby authorized to represent the City of San Diego at the meeting of the Shoreline Planning Association of California, Inc., on Wednesday, June 26, at the Bel Aire Bay Club, 16901 Malibu Road, Pacific Palisades. He is authorized to incur the necessary expenses in connection with said trip.

RESOLVED by the Council of the City of San Diego, as follows:

That the Purchasing Agent of the City of San Diego be, and he is hereby authorized and directed to advertise for sealed proposals or bids for furnishing The City of San Diego with its requirements of gasoline for the period beginning July 15, 1940, and ending June 30, 1941, in accordance with Notice to Bidders, Specifications, Bidding Instructions and Requirements, on file in the office of the City Clerk bearing Document No. 321161.

RESOLVED by the Council of the City of San Diego, as follows:
That the Purchasing Agent of the City of San Diego be, and he is hereby authorized and directed to advertise for sealed proposals or bids for furnishing the City of San Diego with 20,000 feet 3/4" copper pipe or tubing, and 2,000 feet 1" copper pipe or tubing, in accordance with Notice to Bidders, Specifications, Bidding Instructions and Requirements, on file in the office of the City Clerk bearing Document No. 321203.

Approved as to form: H.B.DANIEL

RESOLVED by the Council of the City of San Diego, as follows:
That the Purchasing Agent of the City of San Diego be, and he is hereby authorized and directed to advertise for sealed proposals or bids for furnishing The City of San Diego with 7500 linear feet 6" Class 150, and 3000 linear feet 6" Class 250 bell and spigot cast iron pipe, in accordance with Notice to Bidders, Specifications, Bidding Instructions and Requirements, on file in the office of the City Clerk bearing Document No. 321204.

Approved as to form: H.B.DANIEL

R E S O L U T I O N NO. 71664

BE IT RESOLVED by the Council of the City of San Diego, as follows:

That the Purchasing Agent of the City of San Diego be, and he is hereby authorized and directed to advertise for sealed proposals or bids for furnishing The City of San Diego with 4000 feet 3/4", and 8000 feet 2" standard weight black pipe, in accordance with Notice to Bidders, Specifications, Bidding Instructions and Requirements, on file in the office of the City Clerk bearing Document No. 321205.

Approved as to form: H.B.DANIEL

RESOLUTION NO. 71665

BE IT RESOLVED by the Council of the City of San Diego, as follows:

The City Attorney is hereby authorized and directed to prepare an ordinance abolishing the Police Merit System and placing the Police Department in the classified Civil Service system.

RESOLUTION NO. 71666

THAT WHEREAS, The City of San Diego intends to and is making preparations for the construction of a flood control and storage dame at the foot of the San Vicente Reservoir Basin in the County of San Diego, California, and has secured either the storage rights or fee title to all lands in said basin below the 190 foot contour line; and

WHEREAS, the San Diego-Ramona highway traverses a portion of said basin below said contour line a distance of approximately three miles, which highway is of concrete construction,

and will upon construction of said dam be destroyed and of no further use; and

WHEREAS, it is the desire of the State Highway Commission of California, the County of San Diego and the City of San Diego that a new road or portion of said highway be constructed around said basin in lieu and instead of that portion of said highway to be destroyed; and that it is the desire of said agencies that a co-operative agreement be entered into between the State, the County and the City for alignment of said contemplated road around said basin, whereby each of said agencies will contribute its assistance to said plan as may be provided in said agreement; NOW, THEREFORE,

BE IT RESOLVED by the Council of the City of San Diego, as follows:

That the City Manager of the City of San Diego be, and he is hereby authorized and empowered to promote said co-operative agreement and make and execute the same for and on behalf of the City.

Presented by: F.A.RHODES

Approved as to form by: D.L.AULT

Passed and adopted by the said Council of the said City of San Diego, California, this 25th day of June, 1940, by the following vote, to-wit:

YEAS-Councilmen: Simpson, Weggenman, Housh, Fish, Knox, Flowers and Mayor Benbough

NAYS-Councilmen: None ABSENT-Councilmen: None

ATTEST: P.J.BENBOUGH

Mayor of the City of San Diego, California

FRED W. SICK

(SEAL)

City Clerk of the City of San Diego, California
By AUGUST M. WADSTROM

I HEREBY CERTIFY that the above and foregoing resolution was passed by the Council of the said City of San Diego, at the time and by the vote, above stated.

(SEAL)

FRED W. SICK
City Clerk of the City of San Diego, California
By AUGUST M. WADSTROM

Deputy.

RESOLUTION NO. 71667

WHEREAS, the City of San Diego is a member of the American Planning and Civic Association, and the American Society of Planning Officials, and active participation in the work of said Association by the officials of the City is importantly beneficial to the interests of the City; and

WHEREAS, the annual conference of said Association is to be held in the City of San Francisco, beginning July 7, 1940, meeting as the National Planning Conference; and WHEREAS, during said conference problems of municipal planning engineering will be discussed and considered, together with municipal administration generally, including zoning, architectural and roadside control; highways and transportation; tax abandoned lands, and other planning matters; and

WHEREAS, the Council of the City of San Diego and various officials thereof have now before them questions and problems belonging to the several categories before mentioned, upon which information is desired and may be obtained during the course of said National

Planning Conference; NOW, THEREFORE,

BE IT RESOLVED by the Council of the City of San Diego, as follows:
That for the purposes and reasons recited in the preamble of this resolution,
Councilman Fish and the City Planning Engineer be, and they are hereby authorized to attend
the annual National Planning Conference, to be held in San Francisco from July 7, 1940, to
July 11, 1940, and to incur the necessary expenses for transportation and maintenance for
said purpose.

Passed and adopted by the said Council of the said City of San Diego, California,

this 25th day of June, 1940, by the following vote, to-wit:

YEAS-Councilmen: Simpson, Weggenman, Housh, Fish, Knox, Flowers and Mayor Benbough NAYS-Councilmen: None

,

ABSENT-Councilmen: None

ATTEST: P.J.BENBOUGH
Mayor of the City of San Diego, California
FRED W. SICK
ity Clerk of the City of San Diego. California

(SEAL)

City Clerk of the City of San Diego, California
By AUGUST M. WADSTROM

I HEREBY CERTIFY that the above and foregoing resolution was passed by the Council of the said City of San Diego, at the time and by the vote, above stated.

(SEAL)

FRED W. SICK
City Clerk of the City of San Diego, California
By AUGUST M. WADSTROM

Deputy.

RESOLUTION OF AWARD NO. 71668 ORANGE AVENUE

RESOLVED, that the Council of the City of San Diego, California, having in open session on the 18th day of June, 1940, opened, examined and publicly declared all sealed proposals or bids for the following work to be done and improvement to be made in said City, to-wit:

All the street work described in Resolution of Intention No. 71163, adopted by the Council April 9, 1940, and on file in the office of the City Clerk of said City for the grading, paving and otherwise improving of ORANGE AVENUE, in the City of San Diego, California, within the limits and as particularly described in said Resolution of Intention.

For a particular description of the work reference is hereby made to said Resolution of Intention.

tion of Intention.

The costs and expenses of said work and improvement are to be assessed upon the district which is more particularly described in said Resolution of Intention.

The said Council determined that serial bonds extending over a period ending nine years from the second day of January next succeeding the fifteenth day of the next October following their date, bearing interest at the rate of six per cent. per annum, shall be issued to represent assessments of twenty-five dollars or more for the expenses of said work and improvement, as provided by the Improvement Act of 1911, and amendments thereto.

For further particulars, reference is hereby made to said Resolution of Intention.

```
Said Council hereby rejects all of said proposals or bids, except the next herein
mentioned, and hereby awards the contract for said work or improvement to the lowest, regu-
lar responsible bidder, to-wit: To V.R.DENNIS, an individual doing business under the firm
name and style of V.R.DENNIS CONSTRUCTION COMPANY, at the prices named in his bid, for said
work, on file in the office of the Clerk of said City of San Diego, to-wit:
          The City Clerk of said City is hereby directed to cause a notice of this award to
be published twice in the San Diego Union, a daily newspaper published and circulated in
said City, and hereby designated for that purpose by said Council.
          Passed and adopted by the said Council of the said City of San Diego, California,
this 25th day of June, 1940, by the following vote, to-wit:
YEAS-Councilmen: Simpson, Weggenman, Housh, Fish, Knox, Flowers and Mayor Benbough
NAYS-Councilmen: None
ABSENT-Councilmen: None
                                                         ATTEST: P.J. BENBOUGH
                                             Mayor of the City of San Diego, California
                                                         FRED W. SICK
(SEAL)
                                         City Clerk of the City of San Diego, California
                                                        By AUGUST M. WADSTROM
                                                                             Deputy.
          I HEREBY CERTIFY that the above and foregoing resolution was passed by the Coun-
cil of the said City of San Diego, at the time and by the vote, above stated.
                                                         FRED W. SICK
(SEAL)
                                         City Clerk of the City of San Diego, California
                                                          By AUGUST M. WADSTROM
                                                                               Deputy.
                               RESOLUTION OF AWARD NO. 71669
                                LOMA PORTAL LIGHTING DISTRICT NO.1.
          RESOLVED that the Council of the City of San Diego, California, having in open
session on the 18th day of June, 1940, bpened, examined and publicly declared all sealed
proposals orbids offered for doing the following work, to-wit:
          THE FURNISHING of electric current for the lighting of the ornamental street
lights located on the following streets, in the City of San Diego, California, to-wit:
          At the intersection of LOCUST STREET with Curtis Street, Dumas Street, Elliott
Street, Freeman Street, Goldsmith Street, Homer Street, Ibsen Street, James Street and
Kingsley Street;
          At the intersection of EVERGREEN STREET with Curtis Street, Dumas Street, Elliott
Street, Freeman Street, Goldsmith Street, Homer Street, Ibsen Street, James Street and
Kingsley Street;
          At the intersection of WILLOW STREET with Curtis Street, Dumas Street, Elliott
Street and Freeman Street;
          At the intersection of PLUM STREET with Curtis Street;
          At the intersection of CLOVE STREET with Curtis Street, Dumas Street and Elliott
Street;
          On DUMAS STREET between Clove Street and Willow Street;
          On ELLIOTT STREET between Willow Street and the northwesterly line of Plumosa
Park;
          On FREEMAN STREET between Chatsworth Boulevard and Willow Street;
          On GOLDSMITH STREET between Chatsworth Boulevard and Evergreen Street;
          On CHATSWORTH BOULEVARD between the southwesterly line of Curtis Street produced
northwesterly and its termination in Lytton Street;
          On LYTTON STREET between its termination in Chatsworth Boulevard and Rosecrans
Street (excepting the northeasterly side of said Lytton Street between Evergreen Street and
Rosecrans Street;
          On the northwesterly side of ROSECRANS STREET between the northeasterly line of
Curtis Street produced southeasterly and Lytton Street;
          On POINSETTIA DRIVE between Elliott Street and Amaryllis Drive;
          On JONQUIL DRIVE between Elliott Street and Lotus Drive;
          On NARCISSUS DRIVE between Elliott Street and Lotus Drive;
          On MYACINTH DRIVE between the northerly line of Wing Street produced westerly and
the northeasterly line of Plumosa Park;
          On AZALEA DRIVE between Hyacinth Drive and the northeasterly line of Plumosa Park;
          On WISTERIA DRIVE between Azalea Drive and the northeasterly line of Plumosa Park;
          On LOTUS DRIVE between Poinsettia Drive and Hyacinth Drive;
On PLUMOSA DRIVE, between Hyacinth Drive and Chatsworth Boulevard; and
          On AMARYLLIS DRIVE between Poinsettia Drive and Lotus Drive.
Such furnishing of electric current shall be for a period of one year from and including June 28, 1940, to-wit, to and including June 27, 1941.

All of said work shall be done strictly in accordance with the plans and specifi-
cations contained in the report of the City Engineer of said City, being document entitled,
"Engineer's Report and Assessment for Loma Portal Lighting District No. 1," filed April 12,
1940, in the office of the City Clerk of said City.
          Said Council hereby rejects all of said proposals or bids, except the next herein
mentioned, and hereby awards the contract for said work to the lowest responsible bidder, to
wit: To SAN DIEGO CONSOLIDATED GAS & ELECTRIC COMPANY, at the prices specified in its bid
for said work, on file in the office of the Clerk of said City of San Diego, to-wit: ONE THOUSAND SEVEN HUNDRED NINETY-THREE AND 40/100 DOLLARS ($1,793.40).
          And said Council does hereby require and fix the sum of FOUR HUNDRED FORTY-NINE
DOLLARS ($449.00) as the penal sum of the undertaking to be given for the faithful perform-
ance of the contract for the doing of said work.
          The Clerk of said City of San Diego is hereby directed to serve written notice up-
on the said SAN DIEGO CONSOLIDATED GAS & ELECTRIC COMPANY, the bidder deposting the said low-
est responsible bid, that the contract has been awarded to said bidder, for the doing of
said work.
          AND BE IT FURTHER RESOLVED, that a majority of the members of the Council of said
City of San Diego be, and they are, authorized and directed to enter into said contract with
said SAN DIEGO CONSOLIDATED GAS & ELECTRIC COMPANY on behalf of said City of San Diego.
        Passed and adopted by the said Council of the said City of San Diego, California,
this 25th day of June, 1940, by the following vote, to-wit:
YEAS-Councilmen: Simpson, Weggenman, Housh, Fish, Knox, Flowers and Mayor Benbough
NAYS-Councilmen: None
ABSENT-Councilmen: None
```

ATTEST: P.J.BENBOUGH
Mayor of the City of San Diego, California

(SEAL)

FRED W. SICK

City Clerk of the City of San Diego, California By AUGUST M. WADSTROM

I HEREBY CERTIFY that the above and foregoing resolution was passed by the Council of the said City of San Diego, at the time and by the vote, above stated.

(SEAL)

FRED W. SICK City Clerk of the City of San Diego, California By AUGUST M. WADSTROM

Deputy.

R E S O L U T I O N NO. 71670 APPROVING ENGINEER'S REPORT AND FIXING TIME AND PLACE FOR HEARING THEREON - PORTIONS OF ELIZABETH STREET AND OCEAN VIEW BOULEVARD.

WHEREAS, the City Engineer of the City of San Diego, California, having made and filed on the 17th day of June, 1940, with the Clerk of the Council of said City of San Diego, a report in writing, on the proposed improvement of ELIZABETH STREET, between the north line of T Street and the south line of Ocean View Boulevard; and OCEAN VIEW BOULEVARD, between the northerly prolongation of the east line and west line of Elizabeth Street, in said City, in conformity with the provisions of the Special Assessment, Investigation, Limitation and Majority Protest Act of 1931; and

WHEREAS, this Council has duly considered said report; NOW, THEREFORE, BE IT RESOLVED by the Council of the City of San Diego, as follows:

That said report of the City Engineer be, and the same is hereby approved by this

Council.

BE IT FURTHER RESOLVED, that Tuesday, the 30th day of July, 1940, at 10:00 occlock in the fore noon of said day and the Council Chamber on the sthird floor of the City Hall, in said City of San Diego, be, and the same hereby are appointed as the time and place for hearing on said report; that it be, and it is hereby ordered that such hearing shall be held before the Council of said City; and that the City Clerk of said City be, and he is hereby authorized and directed to mail notice, with postage thereon prepaid, to each person to whom land in the proposed assessment district is assessed on the last equalized assessment County assessment roll, at his address as shown on said roll, and to any person, whether owner in fee or having a lien upon or legal or equitable interest in any land within the proposed dis trict, who has filed his name and address and a designation of the lands in which he is interested with said Clerk; said notice to be mailed at least thirty (30) days prior to the date of said hearing.

Passed and adopted by the said Council of the said City of San Diego, California,

this 25th day of June, 1940, by the following vote, to-wit:

YEAS-Councilmen: Simpson, Weggenman, Housh, Fish, Knox, Flowers and Mayor Benbough

NAYS-Councilmen: None ABSENT-Councilmen: None

ATTEST: P.J.BENBOUGH

Mayor of the City of San Diego, California FRED W. SICK

City Clerk of the City of San Diego, California By AUGUST M. WADSTROM

I HEREBY CERTIFY that the above and foregoing resolution was passed by the Council of the of the said City of San Diego, at the time and by the vote, above stated.

(SEAL)

(SEAL)

FRED W. SICK City Clerk of the City of San Diego, California By AUGUST M. WADSTROM

Deputy.

RESOLUTION NO. 71671 APPROVING ENGINEER'S REPORT AND FIXING TIME AND PLACE FOR HEARING THEREON - ALLEY IN BLOCK 35, CITY HEIGHTS.

WHEREAS, the City Engineer of the City of San Diego, California, having made and filed on the 21st day of June, 1940, with the Clerk of the Council of said City of San Diego a report in writing, on the proposed improvements of the ALLEY IN BLOCK 35, CITY HEIGHTS, in said City, between the north line of University Avenue and the south line of Polk Avenue, in conformity with the provisions of the Special Assessment, Investigation, Limitation and Majority Protest Act of 1931; and

That said report of the City Engineer be, and the same is hereby approved by this

WHEREAS, this Council has duly considered said report; NOW, THEREFORE, BE IT RESOLVED, by the Council of the City of San Diego, as follows:

Council.

BE IT FURTHER RESOLVED, that Thesday, the 30th day of July, 1940, at 10:00 o'clock in the fore noon of said day and the Council Chamber on the sthird floor of the City Hall, in said City of San Diego, be, and the same hereby are appointed as the time and place for hear ing on said report; that it be, and it is hereby ordered that such hearing shall be held before the Council of said City; and that the City Clerk of said City be, and he is hereby authorized and directed to mail notice, with postage thereon prepaid, to each person to whom land in the proposed assessment district is assessed on the last equalized assessment County assessment roll, at his address as shown on said roll, and to any person, whether owner in fee of having a lien upon or legal or equitable interest in any land within the proposed dis trict, who has filed his name and address and a designation of the lands in which he is interested with said Clerk; said notice to be mailed at least thirty (30) days prior to the date of said hearing.

Passed and adopted by the said Council of the said City of San Diego, California, this 25th day of June, 1940, by the following vote, to-wit:

YEAS-Councilmen: Simpson, Weggenman, Housh, Fish, Knox, Flowers and Mayor Benbough

NAYS-Councilmen: None ABSENT-Councilmen: None

> ATTEST: P.J.BENBOUGH Mayor of the City of San Diego, California FRED W.SICK

(SEAL)

City Clerk of the City of San Diego, California By AUGUST M. WADSTROM

Deputy. I HEREBY CERTIFY that the above and foregoing resolution was passed by the Council of the said City of San Diego, at the time and by the vote, above stated.

(SEAL)

FRED W. SICK City Clerk of the City of San Diego, California By AUGUST M. WADSTROM

Deputy.

RESOLUTION NO. 71672 RELATING TO PROPOSED ASSESSMENT FOR MIMPROVEMENTS IN A PORTION OF FENELON STREET.

BE IT RESOLVED by the Council of the City of San Diego, California, that it contemplates the passage of a resolution of intention to make certain improvements for which an assessment will be levied, and that it is hereby determined as follows:

1. That the proposed improvement consists of the grading, paving and otherwise improving of FENELON STREET, between the northwesterly line of Rosecrans Street and the southeasterly line of Willow Street, in the City of San Diego, California.

2. That the boundary of the proposed district of lands to be assessed to pay the costs and expenses of said contemplated improvement is shown upon that certain plat on file in the office of the City Clerk of said City under Document No. 321008. Reference is hereby made to said plat for a particular description of such district.

3. That said proposed improvement and said proposed assessment is to be done and made under the provisions of that certain act of the legislature of California commonly known and designated as the "Improvement Act of 1911" (Statutes of 1911, p. 730), and amendments thereto.

4. That, after considering the preliminary report of the City Engineer thereon and having determined the above matters, the initial view of this Council is that the said contemplated improvement is one in which the probable assessments will not exceed the limitations set up by the "Special Assessment, Investigation, Limitation and Majority Protest Act of 1931."

BE IT FURTHER RESOLVED, that the City Clerk of said City of San Diego be, and he is hereby authorized and directed to mail, prepaid, post cards, each with an addressed reply post card attached thereto, with the return postage thereon guaranteed, giving notice of saild contemplated action, by addressing and mailing said cards to each person to whom land in the proposed assessment district is assessed on the last equalized County Assessment Roll, at his address as shown upon such roll, and to any person, whether owner in fee or having a lien upon, or legal or equitable interest in any land within said proposed district, who has filed his name and address and the designation of the land in which he is interested with the said City Clerk. Said return post card as sent out shall be addressed to the City Clerk of San Diego; said Clerk shall file his affidavit of mailing such notices and must include therein a list of the names and addresses to whom such notices were sent, all in manner and form as provided by law.

Passed and adopted by the said Council of the said City of San Diego, California,

this 25th day of June, 1940, by the following vote, to wit:

YEAS-Councilmen: Simpson, Weggenman, Housh, Fish, Knox, Flowers and Mayor Benbough

NAYS-Councilmen: None ABSENT-Councilmen: None

> ATTEST: P.J.BENBOUGH Mayor of the City of San Diego, California FRED W. SICK City Clerk of the City of San Diego, California By AUGUST M. WADSTROM

(SEAL)

Deputy. I HEREBY CERTIFY that the above and foregoing resolution was passed by the Council of the said City of San Diego, at the time and by the vote, above stated.

FRED W. SICK

(SEAL)

City Clerk of the City of San Diego, California By AUGUST M. WADSTROM

Deputy.

RESOLUTION NO. 71673 RESOLUTION DETERMINING THAT THE PROPOSED ASSESSMENT FOR THE IMPROVEMENT OF A PORTION OF DATE STREET, IN THE CITY OF SAN DIEGO, WILL NOT EXCEED THE LIMITA-TIONS OF THE SPECIAL ASSESSMENT INVESTIGATION, LIMI-TATION AND MAJORITY PROTEST ACT OF 1931 AND AMEND-MENTS THERETO.

WHEREAS, the City Engineer of the City of San Diego, California, did on the 8th day of May, 1940, file with the Clerk of the Council of said City a written report on the proposed improvement of Date Street, within the limits and as particularly described in Resolution No. 70479, adopted by the Council of said City December 12, 1939, in conformity with the provisions of the Special Assessment Investigation, Limitation and Majority Protest Act of 1931 and amendments thereto; and

WHEREAS, all investigations and reports provided for by said Act in connection with the said proposed improvement have been completed; NOW, THEREFORE,

BE IT RESOLVED by the Council of the City of San Diego, as follows: That the proposed assessment for the improvement of DATE STREET, within the limits and as particularly described in said Resolution No. 70479, will not exceed the limitations of the Special Assessment Investigation, Limitation and Majority Protest Act of 1931 and amendments thereto.

BE IT FURTHER RESOLVED, that the City Engineer is hereby authorized and directed to prepare the necessary plans and specifications for the grading, paving and otherwise improving of DATE STREET, in said City; within the limits and as particularly described in said Resolution No. 70479.

Passed and adopted by the said Council of the said City of San Diego, California,

this 25th day of June, 1940, by the following vote, to-wit: YEAS-Councilmen: Simpson, Weggenman, Housh, Fish, Knox, Flowers and Mayor Benbough

NAYS-Councilmen: None ABSENT-Councilmen: None

> ATTEST: P.J.BENBOUGH Mayor of the City of San Diego, California FRED W. SICK City Clerk of the City of San Diego, California By AUGUST M. WADSTROM

(SEAL)

DEPUTY. I HEREBY CERTIFY that the above and foregoing resolution was passed by the Coun-

cil of the said City of San Diego, at the time and by the vote, above stated. FRED W. SICK

City Clerk of the City of San Diego, California (SEAL) By AUGUST M. WADSTROM

Deputy.

RESOLUTION NO. 71674 RESOLUTION DETERMINING THAT THE PROPOSED ASSESSMENT FOR THE IMPROVEMENT OF. THE ALLEY IN BLOCK 27, RESUB-DIVISION OF BLOCKS K AND L, TERALTA, IN THE CITY OF SAN DIEGO, WILL NOT EXCEED THE LIMITATIONS OF THE SPECIAL ASSESSMENT INVESTIGATION, LIMITATION AND MAJORITY PROTEST ACT OF 1931 AND AMENDMENTS THERETO.

WHEREAS, the City Engineer of the City of San Diego, California, did on the 4th day of May, 1940, file with the Clerk of the Council of said City a written report on the proposed improvement of the ALLEY IN BLOCK 27, RESUBDIVISION OF BLOCKS K AND L, TERALTA, within the limits and as particularly described in Resolution No. 70563, adopted by the Council of said City January 2, 1940, in conformity with the provisions of the Special Assessment Investigation, Limitation and Majority Protest Act of 1931 and amendments thereto;

WHEREAS, all investigations and reports provided for by said Act in connection

with the said proposed improvement have been completed; NOW, THEREFORE, BE IT RESOLVED by the Council of the City of San Diego, as follows:

That the proposed assessm ent for the improvement of the ALLEY IN BLOCK 27, RESUB DIVISION OF BLOCKS K AND L, TERALTA, within the limits and as particularly described in said Resolution No. 70563, will not exceed the limitations of the Special Assessment Investigation, Limitation and Majority Protest Act of 1931 and amendments thereto.

BE IT FURTHER RESOLVED, that the City Engineer is hereby authorized and directed to prepare the necessary plans and specifications for the grading, paving and otherwise improving of the ALLEY IN BLOCK 27, RESUBDIVISION OF BLOCKS K AND L, TERALTA, in said City, within the limits and as particularly described in said Resolution No. 70563.

Passed and adopted by the said Council of the said City of San Diego, California,

this 25th day of June, 1940, by the following vote, to-wit:

YEAS-Councilmen: Simpson, Weggenman, Housh, Fish, Knox, Flowers and Mayor Benbough

NAYS-Councilmen: None ABSENT-Councilmen: None

(SEAL)

ATTEST: P.J.BENBOUGH Mayor of the City of San Diego, California FRED W. SICK

City Clerk of the City of San Diego, California By AUGUST M. WADSTROM

I HEREBY CERTIFY that the above and foregoing resolution was passed by the Council of the said City of San Diego, at the time and by the vote, above stated. FRED W. SICK

(SEAL)

City Clerk of the City of San Diego, California By AUGUST M. WADSTROM

Deputy.

RESOLUTION NO. 71675.

WHEREAS, the City Engineer of the City of San Diego, California, in accordance with the provisions of the "Special Assessment Investigation, Limitation and Majority Protest Act of 1931" and amendments thereto, and as directed by Resolution No. 70599 of the Council of said City, has prepared and filed in the office of the City Clerk of said City, under Document No. 320160, a report upon the proposed improvement of SIESTA DRIVE, between the west line of 55th Street and its westerly termination in Cajon Terrace; MADISON AVENUE, between the west line of 55th Street and its westerly termination in Cajon Terrace; and CAJON WAY, between the northerly line of Madison Avenue and the southerly line of Siesta Drive; and

WHEREAS, said report of the City Engineer shows that the estimated total cost of the improvements is less than one-half of the true value of all lands to be assessed, but that in the case of each of ten parcels the proposed assessment will exceed one-half of the true value of that parcel; and

WHEREAS, this Council has considered the said report of the City Engineer; NOW,

THEREFORE,

BE IT RESOLVED by the Council of the City of San Diego, as follows: That the proposed improvement of SIESTA DRIVE, MADISON AVENUE AND CAJON WAY, with in the limits hereinabove described, is hereby determined to be feasible and that the lands to be assessed therefor will be able to carry the burden of such proposed assessment.

BE IT FURTHER RESOLVED that the City Engineer is hereby authorized and directed to prepare the necessary plans and specifications for the grading, paving and otherwise improving of said SIESTA DRIVE, MADISON AVENUE and CAJON WAY, within the limits hereinabove

Passed and adopted by the said Council of the said City of San Diego, California, this 25th day of June, 1940, by the following vote, to-wit:

YEAS-Councilmen: Simpson, Weggenman, Housh, Fish, Knox, Flowers and Mayor Benbough

NAYS-Councilmen: None ABSENT-Councilmen: None

> ATTEST: P.J.BENBOUGH Mayor of the City of San Diego, California FRED W. SICK City Clerk of the City of San Diego, California

(SEAL)

(SEAL)

By AUGUST M. WADSTROM I HEREBY CERTIFY that the above and foregoing resolution was passed by the Coun-

cil of the said City of San Diego, at the time and by the vote, above stated. FRED W. SICK

City Clerk of the City of Dan Diego, California By AUGUST M. WADSTROM

Deputy.

RESOLUTION NO. 71676 RESOLUTION DETERMINING THAT THE PROPOSED ASSESSMENT FOR THE IMPROVEMENT OF A PORTION OF 36TH STREET, IN THE CITY OF SAN DIEGO, WILL NOT EXCEED THE LIMITATIONS OF THE SPECIAL ASSESSMENT INVESTIGATION, LIMITATION AND MAJORITY PROTEST ACT OF 1931 AND AMENDMENTS THERETO.

WHEREAS, the City Engineer of the City of San Diego, California, did on the 23rd day of April, 1940, file with the Clerk of the Council of said City a written report on the proposed improvement of 36TH STREET, within the limits and as particularly described in Resolution No. 70427, adopted by the Council of said City December 5, 1939, in conformity with the provisions of the Special Assessment Investigation, Limitation and Majority Protest Act of 1931 and amendments thereto; and

WHEREAS, all investigations and reports provided for by said Act in connection with the said proposed improvement have been completed; NOW, THEREFORE,

BE IT RESOLVED, by the Council of the City of San Diego, as follows:

That the proposed assessment for the improvement of 36TH STREET, within the limits and as particularly described in said Resolution No. 70427, will not exceed the limitations of the Special Assessment Investigation, Limitation and Majority Protest Act of 1931 and amendments thereto.

BE IT FURTHER RESOLVED, that the City Engineer is hereby authorized and directed to prepare the necessary plans and specifications for the grading, paving and curbing of 36TH STREET, in said City, within the limits and as particularly described in said Resolu-

tionNo. 70427.

Passed and adopted by the said Council of the said City of Sab Diego, California this 25th day of June, 1940, by the following vote, to-wit:

YEAS-Councilmen: Simpson, Weggenman, Housh, Fish, Knox, Flowers and Mayor Benbough NAYS-Councilmen: None

ABSENT-Councilmen: None

ATTEST: P.J.BENBOUGH Mayor of the City of San Diego, California FRED W. SICK City Clerk of the City of San Diego, California By AUGUST M. WADSTROM

(SEAL)

Deputy. I HEREBY CERTIFY that the above and foregoing resolution was passed by the Council of the said City of San Diego, at the time and by the vote, above stated.

(SEAL)

FRED W. SICK City Clerk of the City of San Diego, California By AUGUST M. WADSTROM

Deputy.

RESOLUTION OF INTENTION NO. 71677
MIDWAY DRIVE LIGHTING DISTRICT NUMBER ONE
RESOLVED that it is the intention of the Council of the City of San Diego, California, pursuant to the provisions of the "Lighting District Ordinance of 1938", to order the following work to be done and improvement to be made in said City, to-wit:

The furnishing of electric current for the lighting of the ornamental street lights located on MIDWAY DRIVE between Rosecrans Street and the northwesterly line of Pueblo Lot 240 produced southwesterly to its intersection with the southwesterly line of Midway Drive, in the City of San Diego, California; such furnishing of electric current shall be for a period of one year from and including October 1, 1940 to -wit, to and including September 30, 1941.

Said work of improvement shall be done in all respects according to, at the places shown by and of the materials provided for in the plans and specifications therefor to be hereafter prepared by the City Engineer of said City and furnished to this Council, as hereinafter set forth.

That the exterior boundaries of the district in said City of San Diego to be benefited by said improvement, and to be assessed to pay the costs and expenses thereof, and to be known as the assessment district are hereby specified as follows;

Beginning at a point on the northwesterly line of Rosecrans Street distant 50 feet northeasterly from the northeasterly line of Midway Drive; thence northwesterly and westerly on a line parallel to and distant 50 feet northerly from the northerly line of Midway Drive to the point of intersection with the northwesterly line of Pueblo Lot 240; thence southwesterly on a direct line to the point of intersection with a line parallel to and distant 50 feet southwesterly from the southwesterly line of Midway Drive; thence southeasterly and easterly on a line parallel to and distant 50 feet southwesterly and southerly from the southwesterly and southerly line of Midway Drive to the point of intersection with the northwesterly line of Rosecrans Street; thence northeasterly along the northwesterly line of Rosecrans Street to the point or place of beginning; excepting therefrom all public streets, roads, alleys, avenues and highways.

Said Council does hereby order that the entire amount of the costs and expenses of

said improvement shall be assessed upon the district above described.

That the proposed improvement is hereby referred to the City Engineer of said City and said City Engineer is hereby directed to make and file, with the Clerk of said Council, a report, in writing, presenting the following: 1. Plans and specifications for the work required in order to make said improve-

ments;

2. An estimate of the cost of said improvement and of the incidental expenses in connection therewith;

3. A diagram showing the district referred to, and also the boundaries and dimensions of the respective subdivisions of the land within said district, each of which subdivisions shall be given a separate number in red ink upon said diagram.

4. A proposed assessment of the total amount of the costs and expenses of the proposed improvement upon the several subdivisions of land in said district in proportion to the estimated benefits to be received by such subdivisions, respectively, from said improvement. Said assessment shall refer to such subdivisions upon said diagram by the respective red ink numbers thereof, and shall show the names of the owners, if known, otherwise designating them as unknown. No mistake in the name of the owner of any parcel of land shall affect the validity of the assessment thereon.

5. BE IT FURTHER RESOLVED, that this Council by virtue of authority vested in it by provisions of "Lighting District Ordinance of 1938" does hereby determine to exercise the right, to the exclusion of all other bidders, to acquire in the name of the City of San Diego, California, at the sale for any delinquency arising from the non-payment of any assessment which shall be made and levied in these proceedings, any lien which shall accrue, or any property which is required to be sold, under the provisions of said ordinance appertaining to said proceedings, for the non-payment of any such assessment or any delinquency incurred by

the non-payment thereof. 6. That the Auditor and Comptroller of the City of San Diego, California, be, and he is hereby designated for the purpose and is hereby directed to attend at any sale of property to be made for any delinquency of any assessment to be made and levied in this proceeding and at such sale he is hereby empowered to bid in and acquire, in the name of the City of San Diego, California, to the exclusion of other bidders, all liens and delinquent property

at such delinquent sales. This proceeding shall be designated as Midway Drive Lighting District Number One. Passed and adopted by the said Council of the said City of San Diego, California. this 25th day of June, 1940, by the following vote, to-wit:

YEAS-Councilmen: Simpson, Weggenman, Housh, Fish, Knox, Flowers and Mayor Benbough

NAYS-Councilmen: None ABSENT-Councilmen: None

ATTEST: P.J.BENBOUGH Mayor of the City of San Diego, California. (SEAL)

(SEAL)

FRED W. SICK City Clerk of the City of San Diego, California

By AUGUST M. WADSTROM

Deputy. I HEREBY CERTIFY that the above and foregoing resolution was passed by the Council of the said City of San Diego, at the time and by the vote, above stated.

FRED W. SICK City Clerk of the City of San Diego, California By AUGUST M: WADSTROM

Deputy.

RESOLUTION NO. 71678

BE IT RESOLVED by the Council of the City of San Diego, as follows: That the City Engineer is hereby directed to furnish the Council with a diagram of the property affected and benefited by the work and improvement on The Alley in Block 133, University Heights and portion of Tyler Avenue, as particularly described in Resolution of Intention No. 71005 and to be assessed to pay the expenses thereof.

RESOLUTION NO. 71679

BE IT RESOLVED by the Council of the City of San Diego, as follows: That the deed of W.C.Cole, Ellen A. Cole and George T. DeHaven, executed in favor of the City of San Diego, bearing date June 13, 1940, conveying to said City an easement and right of way for sewer purposes through, along and across the north 1 feet of Lot 25, and the south 1 foot of Lot 27, in Block 7 of City Heights Annex No. 2, according to map thereof No. 1028 on file in the office of the County Recorder of San Diego County, California, be, and the same is hereby accepted on the conditions therein expressed;

And the City Clerk of said City is hereby authorized and directed to file the said deed of record in the office of the County Recorder of San Diego County, California, togeth-

er with a certified copy of this resolution.

RESOLUTION NO. 71680

BE IT RESOLVED by the Council of the City of San Diego, as follows: That the deed of H.L. Welch and Margaret A. Welch, executed in favor of the City of San Diego, bearing date June 17, 1940, conveying to said City an easement and right of way for street purposes through, along and across portions of Lots 21 and 22, Caruthers' Addition, according to the Map thereof No. 27, filed in the office of the County Recorder of San Diego County, California, be, and the same is hereby accepted on the conditions therein expressed; and the lands therein conveyed are hereby dedicated to the public use as and for public streets; and the lands therein designated as PARCEL 1 are hereby named 43RD STREET; and the lands therein designated as PARCEL 2 are hereby named NEWTON AVENUE;

And the City Clerk of said City is hereby authorized and directed to file the said deed of record in the office of the County Recorder of San Diego County, California, togeth-

er with a certified copy of this resolution.

RESOLUTION NO. 71681

WHEREAS, the City Council, on the 2d day of April, 1940, adopted Resolution No. 71120, authorizing the Mayor and the City Clerk to execute and acknowledge for and on behalf of the City a deed granting to the County of San Diego an easement for a public highway through, over and across that portion of Rancho Janal, in the County of San Diego, State of California, more particularly described therein, to which resolution reference is hereby made for further particulars; and

WHEREAS, by reason thereof the Mayor and the City Clerk, on the 3d day of April, 1940, executed and acknowledged a deed to the County of San Diego, granting said easement; and

WHEREAS, the County of San Diego has made a realignment of said right of way, as set out in the communication of the District Attorney of the County of San Diego, California by E.J.Kendall, deputy, dated the 14th day of June, 1940, addressed to the City Attorney and filed as Document No. 321211, to which is attached a copy of the new description of said pro posed highway, together with County Road Survey No. 831 blue prints consisting of sheets 1. 2 and 3, reference to all of which is hereby made for further particulars; and

WHEREAS, the Hydraulic Engineer of the City, in a communication addressed to the City Attorney, dated the 21st day of June, 1940, recommends the proposed changes in said highway, which communication is likewise attached to said Document No. 321211, and to which re-

ference is hereby made for further particulars; and

WHEREAS, the City Manager recommends said proposed changes as hereinbefore set

forth; NOW, THEREFORE

BE IT RESOLVED by the Council of the City of San Diego, as follows: That the Mayor of the City of San Diego and the City Clerk of said City be, and they are hereby authorized and directed to execute and acknowledge for and on behalf of, and as the act and deed of the City of San Diego, a municipal corporation in the County of San Diego, State of California, a deed conveying an easement for a right of way for a public highway through, over and across that portion of Rancho Janal, in the County of San Diego, State of California, according to the Map thereof No. 989, on file in the office of the County Recorder of said County of San Diego, said right of way to be 100.00 feet in width, 50.00 feet on each side of the following described center line:

Beginning at Station 612196.96 of that certain County Highway known as Road Survey No. 558, plat of which is on file in the office of the Surveyor of said County; thence N.79° 04' W. along the center line of said Road Survey 558, a distance of 593.08 feet to the True point of Beginning, said true point of beginning being the point of a tangent curve concave southwesterly having a radius of 850 feet; thence southeasterly along the arc of said curve a distance of 480.91 feet to a point of tangency; thence S. 46° 39' E. a distance of 757.54 feet to the point of a tangent curve concave westerly having a radius of 400 feet; thence southeasterly, southerly and southwesterly, along the arc of the last described curve a distance of 522.66 feet to a point of tangency; thence S. 28° 13' W. a distance of 345.06 feet to the point of a tangent curve concave northeasterly having a radius of 250 feet; thence southwesterly southerly and southeasterly along the arc of the last described curve a distance of 345.06 feet; thence southwesterly, southerly and southeasterly along the arc of the last described curve a distance of 438.95 feet to a point of tangency; thence S 72° 23' E. a distance of 106.98 feet to the point of a tangent curve concave southwesterly having a radius of 300 feet; thence southeasterly and southerly along the arc of the last described curve a distance of 361.45 feet to a point of tangency; thence S. 3° 21' E. a distance of 822.97 feet to the point of a tangent curve concave northwesterly having a radius of 300 feet; thence southwesterly along the arc of the last described curve a distance of 397.94 feet to a point of tangency; thence S. 72° 39' W. a distance of 391.80 feet to the point of a tangent curve concave easterly having a radius of 210 feet; thence southwesterly, southerly and southeasterly along the arc of the last described curve a distance of 524.24 feet to a point of tangency; thence S. 70° 23' E. a distance of 422.24 feet to the point of a tangent curve concave southwesterly having a radius of 400 feet; thence southeasterly and southerly along the arc of the last described curve a

distance of 420.51 feet to a point of tangency; thence S. 10° 09' E. a distance of 371.01 feet, to the point of a tangent curve concave northwesterly having a radius of 450 feet; thence southerly and southwesterly along the arc of the last described curve a distance of 538 feet to the point of tangency; thence S. 58° 21' W. a distance of 117.99 feet, to the point of a tangent curve concave easterly having a radius of 250 feet; thence southwesterly, southerly and southeasterly along the arc of the last described curve a distance of 473.13 feet to a point of tangency; thence S. 50° 05' E. a distance of 521.26 feet to the point of a tangent curve concave westerly having a radius of 400 feet; thence southeasterly, southerly and southwesterly along the arc of the last described curve a distance of 672.53 feet to a point of tangency; thence S. 46° 15° W. a distance of 200.01 feet to the point of a tangent curve concave northwesterly having a radius of 500 feet; thence southwesterly and westerly along the arc of the last described curve a distance of 499.16 feet to a point of tangency; thence N. 76° 33° W. a distance of 117.67 feet to the point of a tangent curve concave south easterly having a radius of 200 feet; thence southwesterly, southerly and southeasterly along the arc of the last described curve a distance of 494.86 feet to a point of tangency; thence S. 38° 19° E. a distance of 46.38 feet to the point of a tangent curve concave westerly having a radius of 350 feet; thence southeasterly, southerly and southwesterly along the arc of the last described curve a distance of 408.87 feet to a point of tangency; thence S. 28° 37 W. a distance of 620.13 feet to the point of a tangent curve concave easterly having a radius of 500 feet; thence southwesterly, southerly and southeasterly along the affic of the last described curve a distance of 544.54 feet to a point of tangency; thence S. 33° 47' E. a distance of 488.16 feet to the point of a tangent curve concave southwesterly having a radius of 1000 feet; thence southeasterly along the arc of the last described curve a distance of 499.74 feet to a point of tangency; thence S. 5° 09' E. a distance of 2180.13 feet to a point on the south line of said Rancho Janal distant thereon 282.30 feet S. 89° 22' 30" E. from Corner No. 2 thereof as shown on said Map No. 989.

BE IT FURTHER RESOLVED that said Resolution No. 71120, adopted by the Council on the 2d day of April, 1940, and the deed of the City dated the 3d day of April, 1940, conveying to the County of San Diego an easement for a right of way as aforesaid, be, and the same

are hereby repealed and cancelled.

Approved as to form by: JAMES J. BRECKENRIDGE

Passed and adopted by the said Council of the said City of San Diego, California,

this 25th day of June, 1940, by the following vote, to-wit:

YEAS-Councilmen: Simpson, Weggenman, Housh, Fish, Knox, Flowers and Mayor Benbough

NAYS-Councilmen: None ABSENT-Councilmen: None

ATTEST: P.J.BENBOUGH

Mayor of the City of San Diego, California

FRED W. SICK

City Clerk of the City of San Diego, California

By AUGUST M. WADSTROM

(SEAL)

I HEREBY CERTIFY that the above and foregoing resolution was passed by the Council of the said City of San Diego, at the time and by the vote, above stated.

(SEAL)

FRED W. SICK
City Clerk of the City of San Diego, California
By AUGUST M. WADSTROM

Deputy.

RESOLUTION NO. 71682

WHEREAS, the Harbor Commission of the City of San Diego, pursuant to the powers vested in said Commission by Section 54 of the Charter of said City, has entered into a lease of certain portions of the tidelands with Howard S. Wright, doing business under the name and style of Wright's Auto Park, for a period of five (5) years beginning on the 1st day of July, 1940, upon the terms and conditions contained in the form of lease, copy of which is hereto attached and made a part of this resolution; NOW, THEREFORE,

BE IT RESOLVED by the Council of the City of San Diego, as follows:

That said lease, copy of which is hereto attached, between the Harbor Commission and Howard S. Wright, doing business under the name and style of Wright's Auto Park, be, and the same is hereby in all respects ratified, confirmed and approved.

BE IT FURTHER RESOLVED that the City Clerk be, and he is hereby directed to cause certified copies of this resolution to be attached to the original and duplicate original of said lease.

Approved as to form by: H.B.DANIEL

THIS INDENTURE OF LEASE, made and entered into this _____ day of June, 1940, by and between THE CITY OF SAN DIEGO, a municipal corporation in the County of San Diego, State of California, acting by and through the Harbor Commission of said City, as Lessor, hereinafter sometimes called the City, and HOWARD S. WRIGHT, doing business under the name and style of WRIGHT'S AUTO PARK, as Lessee, WITNESSETH:

That the City, lessor as aforesaid, does by these presents demise and let unto the lessee, upon the terms and conditions, and for the purposes and uses hereinafter recited, and the lessee hereby hires and accepts from the City, upon the terms and conditions and for the uses and purposes hereinafter recited, all those lands bordering and extending into the Bay of San Diego, and being a portion of those lands conveyed to The City of San Diego by the State of California under the provisions of that certain Act of the Legislature, entitled, "An Act conveying certain tidelands and lands lying under inland navigable waters situated in the Bay of San Diego to the City of San Diego, in furtherance of navigation and commerce and the fisheries, and providing for the government, management and control thereof," approved on the first day of May, 1911, and as subsequently amended, more particularly described as follows, to-wit:

Beginning at a point 599.40 feet northerly from the north line of Broadway on the westerly line of Pacific Highway (formerly Atlantic Street), as said westerly line is shown upon Municipal Tideland Subdivision Tract No. 1, filed in the office of the City Clerk of the City of San Diego as Document No. 100007; thence northwesterly at right angles to said westerly line of Pacific Highway a distance of 102.02 feet to the true point or place of beginning; thence north 0° 01' 40" east a distance of 100.60 feet to a point; thence north 89° 58' 20" west a distance of 265.73 feet to a point; thence south 45° 01' 40" west a distance of 30.5 feet to a point; thence north 89° 58' 20" west a distance of 110.80 feet to a point; thence south 0° 01' 40" west a distance of 338.42 feet to a point; thence south 89° 58' 20" east a distance of 51.50 feet to a point; thence north 0° 01' 40" east a distance of 92.50 feet to a point; thence north 6° 46' 40" east a distance of 119.83 feet to a point; thence south 89° 58' 20" east a distance of 311.25 feet to a point; thence north 50° 08' 50" east a distance of 27.73 feet to a point; thence north 0° 01' 40" east a distance of 30.10 feet to the true point or place of beginning, containing an area of 68,032 square feet, or 1.56 acres.

The lands hereinabove described being shown on the map or plat attached hereto, marked Exhibit "A", and made a part of this lease.

TO HAVE AND TO HOLD the said premises and each and every part thereof unto the said lessee for the period of five (5) years beginning on the ____ day of ____, 1940, and ending on the ____ day of ____, 1945, unless sooner terminated as herein provided, at the following rentals: One hundred dollars (\$100.00) per month, payable in advance on the first day of each and every month during the term of this lease. On addition to the monthly rental hereinabove provided to be paid, the said lesse shall pay annually to the lessor a sum of money equal to fifteen per cent (15%) of the total gross receipts derived from parking, five per cent (5%) of the total gross receipts derived from service sales, three per cent (3%) of the total gross receipts derived from the sale of merchandise, and one per cent (1%) of the total gross receipts derived from the sale of use In this connection the lessee hereby covenants and agrees that he will at all times during the life of this lease keep true, accurate and complete records of all sales made by him at the leased premises, and at the close of each fiscal year he will render a statement to the lessor showing all sales made by him on said leased premises during the preceding year, together with the amount payable to the lessor as hereinabove provided, and will accompany the same with a remittance of the amount so shown to be due; provided, however, that the lessor shall, through its duly authorized agents or representatives, have the right at any and all reasonable times to examine and audit said records for the purpose of determining the accuracy thereof, and of the annual statements of sales hereinabove required to be Neither the whole, nor any part of this lease shall be assignable or transferable! nor shall the lessee have the right to sublet the leased premises, or any part thereof, without the consent of the Harbor Commission evidenced by resolution duly and regularly passed The Council of said City and the Harbor Commission of said City and the people of said City hereby reserve the right and privilege to annul, change or modify this lease in such manner as may seem proper, upon the payment to said lessee of reasonable compensation for damages occasioned by said annulment, change or modification. The reasonable compensation herein provided to be paid to the lessee shall be based upon and limited to compensation for the actual value of such buildings, structures and physical improvements placed up on the demised premises by the lessee as are required, authorized or permitted under the terms of this lease, and shall not be held to include compensation to said lessee for any damage to, interference with, or loss of business or franchise occasioned by any such annul ment, change or modification. In addition to the foregoing provisions, it is hereby agreed by the parties to this lease that the same is granted and accepted upon the further terms and conditions here inafter provided, to-wit: (1) That the demised premises shall be used for the purpose of conducting and maintaining thereon an auto park, including the business of selling used cars and parts, gasoline, oil and tires, and/or any other business in connection with the conduct and maintenance of an auto part not inconsistent with the laws under which the leased land is held by the City The lessee shall have the right to construct such buildings as may be necessary or convenient for conducting or carrying on the above-named business. (2) That said lessee shall at the expiration or termination of this lease have the right, and shall be required, to remove all improvements placed upon said premises by him. (3) That all plans for buildings and improvements to be erected or placed upon said leased premises shall comply with all the ordinances of the City of San Diego, and shall be subject to the approval of the Harbor Commission and the Planning Commission of said City (4) At no time during the life of this lease shall The City of San Diego be require ed to make any improvement on or for the benefit of the said leased lands hereinabove described. (5) In the event that the lessee shall fail to establish and maintain the business above provided for upon the said leased land, or shall fail to fulfill in any manner the uses and purposes for which the said premises are leased, as above stated, or shall fail or refuse to perform the obligations by him under this lease undertaken, then and in that event this lease shall terminate, and said lessee shall have no further rights hereunder, and the said lessee shall remove from said demised premises and shall have no further right or claim thereto, and the said City shall immediately thereupon, without recourse to the courts, have the right to take possession of said premises, and said lessee shall forfeit all rights and claims thereto and hereunder; and said lessee, in accepting this lease, hereby acknowledges the right of said City to take possession of said premises immediately upon the neglect or refusal of said lessee to comply with the terms and conditions hereinbefore mentioned. (6) Reference is hereby made to all laws as now existing or as hereafter amended or enacted, applicable to the leasing of tidelands by the City of San Diego, and by such reference all restrictions or conditions imposed, or reservations made thereto are made a part of this lease with like effect as though the same were expressly set forth herein. IN WITNESS WHEREOF, a majority of the members of the Harbor Commission of the City of San Diego have hereunto subscribed their names as and for the act of said City, and the said Lessee has hereunto subscribed his name, the day and year first hereinabove written. THE CITY OF SAN DIEGO, Lessor. Members of the Harbor Commission. Lessee. Doing business under the name and style of WRIGHT'S AUTO PARK. I hereby approve the form of the foregoing Lease this ____ day of June, 1940. _City Attorney Assistant City Attorney. Passed and adopted by the said Council of the said City of San Diego, California, this 25th day of June, 1940, by the following vote, to-wit: YEAS-Councilmen .: Simpson, Weggenman, Housh, Fish, Knox, Flowers and Mayor Benbough NAYS-Councilmen: None ABSENT-Councilmen: None ATTEST: P.J.BENBOUGH Mayor of the City of San Diego, California FRED W. SICK (SEAL) City Clerk of the City of San Diego, California

I HEREBY CERTIFY that the above and foregoing resolution was passed by the Council of the said City of San Diego, at the time and by the vote, above stated.

FRED W. SICK

(SEAL)

City Clerk of the City of San Diego, California
By AUGUST M. WADSTROM

By AUGUST M. WADSTROM

Deputy.

RESOLUTION NO. 71683

BE IT RESOLVED by the Council of the City of San Diego, as follows: That the City Manager of the City of San Diego be, and he is hereby authorized and empowered to execute a lease with Herbert C. Kelly for the following described property situate in the City of San Diego, County of San Diego, State of California, to-wit: Lots 1, 2, 39 and 40, Block 2; Lots 1 to 6 incl., and 33 to 40 incl., Block 3; Lots 1 to 8 incl., 39 and 40, Block 4; Lots 16 to 27 incl., and 30 to 39 incl., Block 14;

Lots 16 to 39 incl., Block 15; Lots 21 to 30 incl., Block 16; Lettered Lots D, E, F and G; all in Cable Road Addition to San Diego, according to the Map thereof No. 669, filed in the Office of the County Recorder of San Diego County, California;

for a period of ten (10) years, commencing with the date of execution of the lease, upon terms and conditions particularly set forth in Document No. 321112, filed on the 20th day of June, 1940, in the office of the City Clerk of said City.

Presented by: F.A.RHODES Approved as to form by: HARRY S. CLARK

Passed and adopted by the said Council of the said City of San Diego, California, this 25th day of June, 1940, by the following vote, to-wit:

YEAS-Councilmen: Simpson, Weggenman, Housh, Fish, Knox, Flowers and Mayor Benbough

NAYS-Councilmen: None ABSENT-Councilmen: None

(SEAL)

ATTEST: P.J.BENBOUGH

Mayor of the City of San Diego, California

FRED W. SICK

City Clerk of the City of San Diego, California By AUGUST M. WADSTROM

Deputy. I HEREBY CERTIFY that the above and foregoing resolution was passed by the Council of the said City of San Diego, at the time and by the vote, above stated.

(SEAL)

FRED W. SICK City Clerk of the City of San Diego, California By AUGUST M. WADSTROM

Deputy.

RESOLUTION NO. 71684

WHEREAS, the Charter of the City of San Diego, provides for the creation and maintenance of a revolving reserve fund, to be known as the General Reserve Account, to be used for the purpose of keeping the payment of the running expenses of the City on a cash basis, which said account shall be maintained in an amount sufficient to meet all legal demands against the treasury for the first four months or other necessary period of each fiscal year prior to the collection of taxes, and the Council is empowered to transfer from said General Reserve Account to any other account or fund any moneys that may be required for the purpose of placing such account or fund as nearly as possible on a cash basis; and

WHEREAS, the Bond Interest and Redemption Fund requires the transfer of moneys from said General Reserve Account, in order to meet requirements prior to the collection of

taxes for the current fiscal year; NOW, THEREFORE,

BE IT RESOLVED by the Council of the City of San Diego, as follows:

That the Auditor and Comptroller of the City of San Diego is hereby authorized and directed to transfer the sum of \$480,000.00 from the General Reserve Account of the City of San Diego to the Bond Interest and Redemption Fund.

BE IT FURTHER RESOLVED, in accordance with the provisions of Section 91 of the Charter of the City of San Diego, that the said sum hereinabove authorized and directed to be transferred shall, on or before the end of the fiscal year 1940-41, be, without further direction of this Council, returned to said General Reserve Account. Presented by: G.F.WATERBURY

Approved as to form by: H.B.DANIEL

Passed and adopted by the said Council of the said City of San Diego, California, this 25th day of June, 1940, by the following vote, to-wit: YEAS-Councilmen: Simpson, Weggenman, Housh, Fish, Knox, Flowers and Mayor Benbough

NAYS-Councilmen: None ABSENT-Councilmen: None

> ATTEST: P.J.BENBOUGH Mayor of the City of San Diego, California FRED W. SICK

City Clerk of the City of San Diego, California By AUGUST M. WADSTROM

Deputy. I HEREBY CERTIFY that the above and foregoing resolution was passed by the Council of the said City of San Diego, at the time and by the vote, above stated.

(SEAL)

(SEAL)

FRED W. SICK City Clerk of the City of San Diego, California By AUGUST M. WADSTROM

Deputy.

 $$\rm R$ E S O L U T I O N NO. 71685 BE IT RESOLVED by the Council of the City of San Diego, as follows: The Charter Committee is hereby requested to file a report with the Council setting forth the progress made to date.

I HEREBY CERTIFY that the above and foregoing is a full, true and correct copy of Resolutions Nos. 71653 to 71685 inclusive of the Resolutions of the City of San Diego, California, as passed and adopted by the Council of said City on the 25th day of June, 1940. FRED W. SICK

City Clerk of the City of San Diego, California

By Kelen M. Willia Deputy

RESOLUTION NO. 71686 WHEREAS, in the death of Mr. John G. Morley, for twenty-seven years Superintendent of Parks of the City of San Diego, and, since his retirement from active service on January 20, 1939, Park Consultant for the Park Board of said City, The City of San Diego has lost one of its foremost citizens, and one who has played a vital and important part in the development and beautification of the City; and

WHEREAS, due to Mr. Morley's great learning and long years of horticultural experience, and his untiring services in park administration and guidance, the park system of the City expanded to a total of more than 2600 acres, and San Diego's parks have become famous throughout the world for their beauty and planning; and

WHEREAS, this Council is of the opinion that by his great abilities and his long and untiring efforts on behalf of the City and its people, the late John Morley has left to The City of San Diego as a perpetual monument to his memory, the beautiful, world-famous Balboa Park; and

WHEREAS, in recognition of Mr. Morley's long devotion to public service in the interests of the City of San Diego, this Council wishes to express its sense of personal loss

and the loss to the community in the death of Mr. Morkey; NOW, THEREFORE,

That by this resolution this legislative body expresses its appreciation of the work of the late Mr. Morley, and its sincere regret for the loss this community has suffered; and directs that a certified copy of this resolution be sent to the family of Mr. Morley as an expression of its sympathy.

Passed and adopted by the said Council of the said City of San Diego, California,

this 26th day of June, 1940, by the following vote, to-wit: YEAS-Councilmen: Weggenman, Fish, Knox and Flowers

NAYS-Councilmen: None

ABSENT-Councilmen: Simpson, Housh and Mayor Benbough

ATTEST: ALBERT E. FLOWERS Vice Mayor of the City of San Diego, California

(SEAL)

FRED W. SICK City Clerk of the City of San Diego, California By AUGUST M. WADSTROM

Deputy. I HEREBY CERTIFY that the above and foregoing resolution was passed by the Council of the said City of San Diego, at the time and by the vote, above stated.

(SEAL)

FRED W. SICK City Clerk of the City of San Diego, California By AUGUST M. WADSTROM

Deputy.

I HEREBY CERTIFY that the above and foregoing is a full, true and correct copy of Resolution No. 71686 of the Resolutions of the City of San Diego, California, as passed and adopted by the Council of said City on the 26th day of June, 1940. FRED W. SICK

City Clerk of the City of San Diego, California

Deputy

RESOLUTION NO. 71687

BE IT RESOLVED by the Council of the City of San Diego, as follows: The City Clerk is hereby authorized to make a charge of fifty cents for each copy of the Supplement #1 to Ordinances of the City of San Diego - July , 1937 to April, 1940. The City Clerk is further authorized to issue, without charge, copies of said Supplement, to libraries, schools, municipalities, courts, etc.

RESOLUTION NO. 71688

BE IT RESOLVED by the Council of the City of San Diego, as follows: That Councilmen Albert E. Flowers, Fred W. Simpson and Louis F. Weggenman are hereby appointed as an advertising control committee of the Council to approve all advertising matter prior to publication and approve all bills, which are to be paid for in whole or in part from the Advertising and Publicity Fund of the City of San Diego for the fiscal year 1940-41.

Presented by: HERBERT E. FISH

RESOLUTION NO. 71689

BE IT RESOLVED by the Council of the City of San Diego, as follows: Permission is hereby granted to John F. Boyle, 1610 Myrtle Avenue, to construct a single-family residence (third living unit) on the south 48 feet of Lot 1 Block 12 Higgins, provided a setback of six feet is maintained on Myrtle Avenue and a setback of seven feet six inches is maintained on Herbert Street.

Variance to the restrictions of Ordinance No. 12988 be and it is hereby granted on

the property mentioned above.

RESOLUTION NO. 71690

BE IT RESOLVED by the Council of the City of San Diego, as follows: City Manager F.A. Rhodes, City Attorney Dayton L. Ault and Russel T. Bailey, Personnel Director, are hereby requested to meet with Richard Graves of the League of California Cities, regarding State legislation affecting members of the Police and Fire Departments who develop heart ailment and pneumonia while on duty in said departments. They are hereby requested to report their findings and make a recommendation to the City Council on the sub-

I HEREBY CERTIFY that the above and foregoing is a full, true and correct copy of Resolution Nos. 71687 to 71690 inclusive of the Resolutions of the City of San Diego, California, as passed and adopted by the Council of said City on the 28th day of June, 1940. FRED W. SICK

City Clerk of the City of San Diego, California

By Helen m. Willia Deputy.

 $$\rm R\ E\ S\ O\ L\ U\ T\ I\ O\ N\ NO.\ 71691}$ BE IT RESOLVED by the Council of the City of San Diego, as follows: The City Engineer is hereby authorized to change the plans and specifications for the improvement of the Alley in Block 83, City Heights, to provide for paving with 4" asphalt concrete, instead of 6" asphalt concrete, as originally specified.

 $$\rm R$ E S O L U T I O N NO. 71692 BE IT RESOLVED by the Council of the City of San Diego, as follows: The claim of John Johnson and Florence Johnson, filed in the office of the City Auditor and Comptroller on June 10, 1940, against the City of San Diego in the amount of \$85.00; said amount claimed to be due on account of property damage caused by collision of claimants' automobile with a City-owned truck, occurring at the intersection of Juniper Street and Third Avenue on May 9, 1940, be and said claim is hereby denied.

RESOLUTION NO. 71693

BE IT RESOLVED by the Council of the City of San Diego, as follows: That the deed of Hattie May Snyder, executed in favor of the City of San Diego, bearing date June 12, 1940, conveying to said City an easement and right of way for sewer purposes through, along and across the north 4 feet of Lot F, Block 78, Horton's Addition, according to map thereof made by L.L.Lockling, recorded in Deed Book 13, at page 522, in the office of the County Recorder of San Diego County, California, be, and the same is here# by accepted on the conditions therein expressed;

And the City Clerk of said City is hereby authorized and directed to file the said deed of record in the office of the County Recorder of San Diego County, California,

together with a certified copy of this resolution.

RESOLUTION NO. 71694

BE IT RESOLVED by the Council of the City of San Diego, as follows: The petition of Wayne W. Dailard, for permission to conduct a public display of fireworks on July 4, 1940, from 9 P.M. to 10 P.M. on the beach front at the Mission Beach amusement center; subject to Sections 12500-12513 of the Health and Safety Code, the rules and regulations of the State Fire Marshal and Ordinance No. 1313 New Series of the City of San Diego, as filed under Document No. 321308, be and it is hereby granted.

 $\tt R$ E S O L U T I O N NO. 71695 BE IT RESOLVED by the Council of the City of San Diego, as follows: The petition for closing of the northwesterly 10 feet and the southeasterly 10 feet of Bandini Street between California Street and La Jolla Avenue, as contained in Document No 321184, and as recommended by the City Engineer under date of June 19, 1940, and as recommended by the City Planning Engineer under date of June 21, 1940, is hereby granted.

The City Engineer is hereby authorized and directed to furnish a description of

the lands to be closed, and a description of the district of lands to be assessed for the

proposed closing.

RESOLUTION NO. 71696

BE IT RESOLVED by the Council of the City of San Diego, as follows: The Council hereby goes on record as commending Mr. Forrest L. Hieatt, Supervisor of Census for this district, for the efficient manner in which he handled the taking of the 1940 census.

I HEREBY CERTIFY that the above and foregoing is a full, true and correct copy of Resolutions Nos. 71691 to 71696 inclusive of the Resolutions of the City of San Diego, California, as passed and adopted by the Council of said City on the 1st day of July, 1940. FRED W. SICK

City Clerk of the City of San Diego, California

By Helen Millig Deputy.

RESOLUTION NO. 71697

BE IT RESOLVED by the Council of the City of San Diego, as follows: That the protest of Sarah E. Earhart, filed in the office of the City Clerk on June 6, 1940, under Document No. 320792, and the protest of Axel E. Larson, et al, filed in the office of the City Clerk on June 24, 1940, under Document No. 321152, against the Eng gineer's estimate on the cost for the proposed work of improving E Street between 27th and 28th Streets, be and they are hereby sustained.

BÉ IT FURTHER RESOLVED THAT the proceedings for said proposed work be, and they

are hereby abandoned.

RESOLUTION NO.71698

BE IT RESOLVED by the Council of the City of San Diego, as follows: The protest of Mr. and Mrs. Ewald O. Hertzberg, filed in the office of the City Clerk on June 25, 1940, under Document No. 321200, against the Engineer's estimate on the cost for the proposed work of improving the Alley in Block 18, Teralta, be and it is hereby denied, and all other protests are hereby denied.

RESOLUTION NO. 71699

BE IT RESOLVED by the Council of the City of San Diego, as follows: The protest of Edna A. Benson, filed in the office of the City Clerk on June 27, 1940, under Document No. 321262, against the proposed work of paving and otherwise improving Strandway, between the northerly line of Ventura Place and the southerly line of San Jose Place, be and said protest is hereby denied, and all other protests are hereby denied.

> RESOLUTION NO. 71700 FIVE POINTS LIGHTING DISTRICT NO.1.

BE IT RESOLVED by the Council of the City of San Diego, as follows: That the proposed assessment of the total amount of the costs and expenses of the work or improvement of furnishing electric current for the lighting of INDIA STREET, KETTNER BOULEVARD, CALIFORNIA STREET, MOORE STREET, HANCOCK STREET, HARASTHY STREET, ANDREWS STREET and WINDER STREET, within the limits and as particularly described in Resolution of Intention No. 71387, adopted by said Council on May 14, 1940, made and filed with the Clerk of said Council by the City Engineer of said City of San Diego, and which said proposed assessment is contained in the document entitled, "Engineer's Report and Assessment for Five Points Lighting District No. 1," filed in the office of said City Clerk May 27, 1940, be, and the same is hereby confirmed.

BE IT FURTHER RESOLVED, that the report of said City Engineer, heretofore made and filed with the Clerk of said Council, being contained in said document hereinabove referred

to, be, and the same is hereby adopted as a whole.

RESOLUTION NO. 71701 UNIVERSITY AVENUE LIGHTING DISTRICT NO.1.

BE IT RESOLVED by the Council of the City of San Diego, as follows: That the proposed assessment of the total amount of the costs and expenses of the work or improvement of furnishing electric current for the lighting of UNIVERSITY AVENUE, between the northerly prolongation of the east line of Texas Street and the southerly prolongation of the east line of the Alley in Block 209, University Heights; and 30TH STREET,

between Lincoln Avenue and Wightman Street, in the City of San Diego, California, made and filed with the Clerk of said Council by the City Engineer of said City of San Diego, and which said proposed assessment is contained in the document entitled, "Engineer's Report and Assessment for University Avenue Lighting District No. 1," filed in the office of said City Clerk May 27, 1940, be, and the same is hereby confirmed.

BE IT FURTHER RESOLVED that the report of said City Engineer, heretofore made and filed with the Clerk of said Council, being contained in said document hereinabove referred

to, be, and the same is hereby adopted as a whole.

RESOLUTION NO. 71702 UNIVERSITY AVENUE LIGHTING DISTRICT NO.3

BE IT RESOLVED by the Council of the City of San Diego, as follows: That the proposed assessment of the total amount of the costs and expenses of the work or improvement of furnishing electric current for the lighting of UNIVERSITY AVENUE, between Boundary Street and Euclid Avenue; 34TH STREET, between the westerly prolongation of the north line of University Avenue and the westerly prolongation of the south line of Lot 4, Block 192, Amended Map of City Heights; and 43RD STREET, between the south line of Univer sity Avenue and a line parallel to and distant 150 feet south of the south line of University Avenue, in the City of San Diego, California, made and filed with the Clerk of said Council by the City Engineer of said City of San Diego, and which said proposed assessment is contained in the document entitled, "Engineer's Report and Assessment for University Avenue Lighting District No. 3" filed in the office of said City Clerk May 27, 1940, be, and the same is hereby confirmed.

BE IT FURTHER RESOLVED that the report of said City Engineer, heretofore made and filed with the Clerk of said Council, being contained in said document hereinabove referred

to, be, and the same is hereby adopted as a whole.

RESOLUTION NO. 71703

BE IT RESOLVED by the Council of the City of San Diego, as follows: The petition of Irving Hayes, 3332 - 4th Avenue, for variance to the restrictions of Ordinance No. 12987, to permit the operation of a six-bed maternity hospital on Lot I Block 389 Horton's Addition, be and it is hereby denied.

R E S O L U T I O N NO. 71704
BE IT RESOLVED by the Council of the City of San Diego, as follows: The petition of H. H. Peterson, 3788 Pacific Highway, for variance to the restrictions of Ordinance No. 12990, to permit the operation of an auto wrecking yard on Lots 7 to 12 Block 183, Middletown and Middletown Right of Way Lots 151 to 154, be and it is hereby denied.

RESOLUTION NO. 71705

BE IT RESOLVED by the Council of the City of San Diego, as follows: Permission is hereby granted to Geo. P. Collins, 1776 Beryl Street, to remodel and add to the existing building on the rear of Lot 174 Congress Heights Addition and operate same as a guest house, with a side yard of 5 feet, a rear yard of 14 feet and a lot coverage of 40 per cent.

Variance to the restrictions of Section 8a of Ordinance No. 8924 as amended, be and

it is hereby granted on the property mentioned above.

RESOLUTION NO. 71706

BE IT RESOLVED by the Council of the City of San Diego, as follows: Permission is hereby granted to Mrs. Claire E. George, 1830 - 30th Street to erect a private garage on Lot 10 Block 13 Kensington Park Annex, one foot from the side lot line and not closer to the property line on 42nd Street than 3 feet. The provisions of Setback Ordinance No. 12321 be and they are hereby suspended on

the property mentioned above.

RESOLUTION NO. 71707

BE IT RESOLVED by the Council of the City of San Diego, as follows: Permission is hereby granted to F.A.Parmenter, 2725 San Diego Avenue, to erect a 6-unit auto court on the southeast 31-1/4 feet of Lot 2 and the northwest 11-1/4 feet of Lot 3 Block 436 Old San Diego, with garages on the first floor, and the 5 single-room units above.

RESOLUTION NO. 71708

BE IT RESOLVED by the Council of the City of San Diego, as follows: The petition of F.O.Albright, Hillcrest Roofing Co., 3670 El Cajon Blvd., et al., requesting the prohibition of the Ace Van and Storage Company trucks parking in the 3600 and 3700 blocks on El Cajon Boulevard, be and it is hereby denied.

R E S O L U T I O N NO. 71709 BE IT RESOLVED by the Council of the City of San Diego, as follows: The petition of Jordan Motor Sales Co., 1372 Kettner Blvd., et al, for "relief to the parking restriction" on Kettner Boulevard between B and Ash Streets, be and it is hereby denied.

RESOLUTION NO. 71710

BE IT RESOLVED by the Council of the City of San Diego, as follows: The petition of Mrs. Wallace Lanier, 4667 Niagara Avenue, Ocean Beach, for the installation of boulevard stops at the intersection of Ebers Street and Narragansett Street and at the intersection of Ebers Street and Niagarz Avenue, be and it is hereby denied.

RESOLUTION NO. 71711

BE IT RESOLVED by the Council of the City of San Diego, as follows: The petition of Wright Refrigeration Service, 1337 India Street, by R.A.Wright, for a loading zone in front of their place of business is hereby granted. The City Manager is hereby authorized and directed to cause a 27-foot loading zone to be painted in front of 1337 India Street.

R E S O L U T I O N NO. 71712
BE IT RESOLVED by the Council of the City of San Diego, as follows: A permit is hereby granted to Alan Wiley, 3978 Park Boulevard, to operate one automobile for hire, under the firm name of Lincoln Ambulance Service; rates to be in accordance with application on file in the office of the City Clerk, bearing Document No. 320772.

 $$\rm R$ E S O L U T I O N NO. 71713 BE IT RESOLVED by the Council of the City of San Diego, as follows: The petition for a boulevard stop at the intersection of 26th and C Streets is hereby denied.

R E S O L U T I O N NO. 71714
BE IT RESOLVED by the Council of the City of San Diego, as follows: The petiton of Mr. and Mrs. Glenn T. Williams, for a passenger zone at the St. Paul Hotel entrance, 605 - 13th Street, be and it is hereby denied.

RESOLUTION NO. 71715 BE IT RESOLVED by the Council of the City of San Diego, as follows: Permission is hereby granted to Harold E. Randall, 519 - 26th Street, to connect a residence to be constructed on the north 45 feet of the south 95 feet of Lots 25, 26, 27 Block 39 C. L. Carr's Subdivision, with the existing private sewer line on said property.

It is hereby provided that the City of San Diego shall not be responsible for any damage arising from the granting of this permit.

RESOLUTION NO. 71716 BE IT RESOLVED by the Council of the City of San Diego, as follows: Permission is hereby granted to Fifth Church of Christ Scientist, 3777 - 42nd Street, by Mrs. Jean A. Skidmore, Clerk, to place a sign at the intersection of Fairmount and University Avenues, giving the location of their reading room located at 3880 Fairmount Avenue. The size, design and location shall be subject to the approval of the City Manager!

RESOLUTION NO. 71717 BE IT RESOLVED by the Council of the City of San Diego, as follows: Permission is hereby granted to G.F. Evans, 3204 Island Avenue, to erect a tent, with a seating capacity of approximately 250, for religious purposes, at 31st Street and Commercial Street. The tent, approximately 35' x 50' to remain for a period of thirty days from the date of this resolution. Permission is granted to install open type wiring, by a licensed electrician. This permit is subject to checking by the inspection departments. This permit is granted on the following conditions:

1. Closing time shall be 9:30 P.M.
2. No wind instruments shall be used.

3. No public solicitation of funds whatsoever shall be permitted.

RESOLUTION NO. 71718 BE IT RESOLVED by the Council of the City of San Diego, as follows: The petition for discontinuance of La Playa Lighting District No. 1 is hereby granted, effective with the expiration of the present contract which expires November 25, 1940.

 $$\rm R$ E S O L U T I O N NO. 71719 BE IT RESOLVED by the Council of the City of San Diego, as follows: The petition for paving the north and south Alley in Block 46 W.P.Herbert's Subdivision, contained in Document No. 320611, be and it is hereby granted. Type of pavement to be 4" asphalt concrete pavement. The City Engineer is hereby authorized and directed to prepare and submit a plat

of the district to be assessed for the proposed improvement.

RESOLUTION NO. 71720 BE IT RESOLVED by the Council of the City of San Diego, as follows:

The demand of the Board of Supervisors of the County of San Diego that the City
of San Diego pay the County of San Diego the sum of \$28,000.00 toward the costs of maintaining the Municipal Courts, for the fiscal year ending June 30th, 1940, said demand filed as Document No. 321213, be and it is hereby denied.

 $$\rm R$ E S O L U T I O N NO. 71721 BE IT RESOLVED by the Council of the City of San Diego, as follows: The petition of Earl E. Dwiggens, 4058 - 43rd Street, for refund of \$5.00 inspection for food handling (candy and bottled soft drinks), at a stand 309 E Street, under Inspection receipt #4009 issued June 12, 1940, be and it is hereby denied.

RESOLUTION NO. 71722 BE IT RESOLVED by the Council of the City of San Diego, as follows: That all bids received by the Purchasing Agent on June 27, 1940, for Mazda incandescent lamps, are hereby rejected; and all checks received with bids be returned to bidders And that the Purchasing Agent be instructed to re-advertise for bids. Approved as to form: HARRY S. CLARK

RESOLUTION NO. 71723 BE IT RESOLVED by the Council of the City of San Diego, as follows: That the Purchasing Agent of the City of San Diego be, and he is hereby authorized and directed to advertise for sealed proposals or bids for furnishing the City of San Diego with its requirements of Mazda lamps for a period of one year beginning August 1, 1940, in accordance with Notice to Bidders, Specifications, Bidding Instructions and Requirements, on file in the office of the City Clerk bearing Document No. 321373. Approved as to form: D.L.AULT

RESOLUTION NO. 71724

BE IT RESOLVED by the Council of the City of San Diego, as follows: That the Purchasing Agent of the City of San Diego be, and he is hereby authorized and directed to advertise for sealed proposals or bids for furnishing the City of San with 4444 lineal feet of 24" Class 150 bell and spigot cast iron pipe; 1872 lineal feet of 24" Class 250 bell and spigot cast iron pipe; and various cast iron fittings, in accordance with Notice to Bidders, Specifications, Bidding Instructions and Requirements, on file in the office of the City Clerk bearing Document No. 321359. Approved as to form: HARRY S. CLARK

R E S O L U T I O N NO. 71725

BE IT RESOLVED by the Council of the City of San Diego, as follows:
That the Purchasing Agent of the City of San Diego be, and he is hereby authorized and directed to advertise for sealed proposals or bids for furnishing the City of San Diego with 3000 steel folding chairs, in accordance with Notice to Bidders, Specifications, Bidding Instructions and Requirements, on file in the office of the City Clerk bearing Document No. 321362.

R E S O L U T I O N NO. 71726
BE IT RESOLVED by the Council of the City of San Diego, as follows: WHEREAS, pursuant to Section 107 of the Charter of the City of San Diego, and Section 12.01 of Ordinance No. 258 (New Series) of the ordinances of said City, as amended, which said ordinance is commonly known and referred to as the Administrative Code, the City Council is required from time to time to determine the officers and employees of the City who shall give bonds for the faithful performance of their duties, and to fix the amount of such bonds; NOW, THEREFORE,

BE IT RESOLVED by the Council of the City of San Diego, as follows: That in addition to the officers and employees mentioned in Resolution No. 67722, and until the further action of this Council, the following named officers and employees of The City of San Diego shall give bonds for the faithful performance of their duties in the

Amount of bond \$1000.00 each.

penal sums set opposite the titles of said officers and employees, to-wit: Cashier - Swimming Pool

Approved as to form: D.L.AULT

RESOLUTION OF AWARD NO. 71727

ALLEY IN BLOCK 147, MISSION BEACH
RESOLVED that the Council of the City of San Diego, California, having in open session on the 25th day of June, 1940, opened, examined and publicly declared all sealed proposals or bids for the following work to be done and improvement to be made in said City, to-wit:

All the street work and improvement described in Resolution of Intention No.71296, adopted by the Council on April 30, 1940, and on file in the office of the City Clerk of said City for the grading, paving and otherwise improving of the ALLEY IN BLOCK 147, MISSION BEACH, in the City of San Diego, California, within the limits and as particularly described in said Resolution of Intention.

For a particular description of the work reference is hereby made to said Resolu-

tion of Intention.

The costs and expenses of said work and improvement are to be assessed upon the

district which is more particularly described in said Resolution of Intention.

The said Council determined that serial bonds extending over a period ending nine years from the second day of January next succeeding the fifteenth day of the next October following their date, bearing interest at the rate of six per cent. per annum, shall be issued to represent assessments of twenty-five dollars or more for the expenses of said work and improvement, as provided by the Improvement Act of 1911, and amendments thereto.

For further particulars, reference is hereby made to said Resolution of Intention. Said Council hereby rejects all of said proposals or bids, except the next herein mentioned, and hereby awards the contract for said work or improvement to the lowest, regular responsible bidder, to-wit: To W.V. HUTCHISON at the prices named in his bid, for said work, on file in the office of the Clerk of said City of San Diegol to-wit:

Excavation, per cubic yard, \$ 0.60 Preparation of subgrade, per square foot, . . . \$ 0.01 3/4" water services, installed, EACH, \$12.00

The City Clerk of said City is hereby directed to cause a notice of this award to be published twice in the San Diego Union, a daily newspaper published and circulated in said City, and hereby designated for that purpose by said Council.

Passed and adopted by the said Council of the said City of San Diego, California, this 2nd day of July, 1940, by the following vote, towit:

YEAS-Councilmen: Simpson, Weggenman, Fish, Flowers and Mayor Benbough

NAYS-Councilmen: None

ABSENT-Councilmen: Housh and Knox

ATTEST: P.J.BENBOUGH Mayor of the City of San Diego, California FRED W. SICK City Clerk of the City of San Diegok California By AUGUST M. WADSTROM

(SEAL)

Deputy. I HEREBY CERTIFY that the above and foregoing resolution was passed by the Council of the said City of San Diego, at the time and by the vote, above stated.

(SEAL)

FRED W. SICK City Clerk of the City of San Diego, California By AUGUST M. WADSTROM

Deputy.

RESOLUTION OF AWARD NO. 71728 ALLEY IN BLOCK 6, WILSHIRE PLACE.

RESOLVED that the Council of the City of San Diego, California, having in open session on the 25th day of June, 1940, opened, examined and publicly declared all sealed proposals or bids for the following work to be done and improvement to be made in said City, to-wit:

All the street work described in Resolution of Intention No. 71252, adopted by the Council April 23, 1940, and on file in the office of the City Clerk of said City for the grading, paving and otherwise improving of the ALLEY IN BLOCK 6, WILSHIRE PLACE, in the City of San Diego, California, within the limits and as particularly described in said Resolution

of Intention.

For a particular description of the work reference is hereby made to said Resolution of Intention.

The costs and expenses of said work and improvement are to be assessed upon the

district which is more particularly described in said Resolution of Intention.

The said Council determined that serial bonds extending over a period ending nine years from the second day of January next succeeding the fifteenth day of the next October following their date, bearing interest at the rate of six per cent. per annum, shall be issued to represent assessments of twenty-five dollars or more for the expenses of said work and improvement, as provided by the Improvement Act of 1911, and amendments thereto.

For further particulars, reference is hereby made to said Resolution of Intention Said Council hereby rejects all of said proposals or bids, except the next herein mentioned, and hereby awards the contract for said work or improvement to the lowest, regular responsible bidder, to-wit: To V.R.DENNIS, an individual doing business under the firm name and style of V.R.DENNIS CONSTRUCTION COMPANY, at the prices named in his bid, for said work, on file in the office of the Clerk of said City of San Diego, to-wit:

6" cast iron water main, with fittings,

connections and appurtenances, as shown on the plans, laid, per lineal foot, . . . \$ 1.10

The City Clerk of said City is hereby directed to cause a notice of this award to be published twice in the San Diego Union, a daily newspaper published and circulated in said City, and hereby designated for that purpose by said Council.

Passed and adopted by the said Council of the said City of San Diego, California, this 2nd day of July, 1940, by the following vote, to-wit:

YEAS-Councilmen: Simpson, Weggenman, Fish, Flowers and Mayor Benbough NAYS-Councilmen: None

ABSENT-Councilmen: Houshand Knox

ATTEST: P.J.BENBOUGH Mayor of the City of San Diego, California FRED W. SICK City Clerk of the City of San Diego, California By AUGUST M. WADSTROM

(SEAL)

I HEREBY CERTIFY that the above and foregoing resolution was passed by the Council of the said City of San Diego, at the time and by the vote, above stated.

(SEAL)

FRED W. SICK City Clerk of the City of San Diego, California By AUGUST M. WADSTROM

Deputy.

RESOLUTION NO. 71729 MENLO AVENUE

BE IT RESOLVED by the Council of the City of San Diego, as follows: That the plans, drawings, typical cross-sections, profiles and specifications for the grading, paving and otherwise improving of MENLO AVENUE, between the northerly line of El Cajon Boulevard and the north line of Granada Tract, in said City, as prepared by the City Engineer of the City of San Diego and filed in the office of the City Clerk of said City on June 10, 1940, under Document No. 320880, be, and the same are hereby approved and adopted as the official plans, drawings, typical cross-sections, profiles and specifications for said work and improvement.

BE IT FURTHER RESOLVED that that certain Plat No. 1781, showing the exterior boundaries of the district to be included in the assessment for the work and improvement upon the said street hereinabove mentioned, be, and the same is hereby approved; and the City Clerk of said City is hereby directed to file said plat in the office of the City En-

gineer of said City.

RÉSOLUTION OF INTENTION NO. 71730 MENLO AVENUE

RESOLVED, that it is the intention of the Council of the City of San Diego, California, to order the following work to be done and improvement to be made in said City, to-

wit: That portions of MENLO AVENUE, in said City, between the northerly line of El Cajon Boulevard and the north line of Granada Tract, be graded, and the subgrade prepared and paved with a two inch asphalt concrete wearing surface laid upon a four inch asphalt concrete base, and that cement concrete sewer laterals and appurtenances, cast iron water main, connections

fittings and appurtenances, and cast iron fire hydrant, connections, fittings and appurtenan ces, be constructed therein. All of the said work hereinbefore generally described shall be constructed in the manner, at the locations, within the limits, of the materials, and of the dimensions as shown upon and in accordance with the plans, profiles, drawings, typical cross-sections and specifications therefor contained in Document No. 320880, on file in the office of the City Clerk of said City, and copies of which are on file in the office of the City Engineer of said City,

and by this reference thereto all said plans, profiles, drawings, typical cross-sections and specifications are made a part hereof.

The said Council hereby determines and declares that serial bonds shall be issued to represent each assessment of twenty-five dollars or more remaining unpaid after the full expiration of thirty days from the date of the warrant, to represent the expenses of said work and improvement. Said serial bonds shall extend over a period ending nine years from the second day of January next succeeding the fifteenth day of the next October following their date, and an even annual proportion of the principal sum thereof shall be payable by coupon on the second day of January every year after the fifteenth day of the next October following their date until the whole is paid. Said bonds shall bear interest at the rate of six per cent per annum, interest payable semi-annually by coupon, on all sums unpaid until the whole of said principal and interest are paid. Said bonds shall be issued and the principal and interest thereof shall be paid under and in pursuance of the Improvement Act of 1911, and amendments thereto.

That the contemplated work and improvement hereinbefore mentioned is in the opinion of said Council of more than local and ordinary public benefit, and the expenses of such work and improvement are made chargeable upon the district hereinafter described, and said Council does hereby declare said district to be the district benefited by said work and improvement, and to be assessed to pay the costs and expenses thereof. Said district is described as follows, to-wit: All that real property in the said City of San Diego included within the exterior boundary lines of said district, as shown upon that certain plat No.1781 indicating the exterior boundary lines of such district, which plat, approved by the Council is on file in the office of the City Engineer of said City; excepting therefrom all public

streets, roads, alleys, avenue and highways. Reference is hereby made to said plat for a

particular description of such district.

The Council in accordance with the provisions of Art. XII of the Charter of said City, have ascertained and declared by the adoption of Resolution No. 71649, adopted on the 18th day of June, 1940, that the prevailing rate of per diem wages paid by private employers in the said City of San Diego, for the same quality of service for a day of eight (8) hours for each craft, labor, type of workman or mechanic needed to execute said work, is as follows:

crart, rabor, type or workman or meend	Pe	r 8 hour day	Per hour	•
Asphalt raker	===	\$ 5.00	\$0.625	•
Asphalt spreader	•*	5.00	0.625	
Auto mechanic		6.00	0.75	
Backfill machine operator		6.00	0.75	
Blacksmith	J	6.00	0.75	
Blademan		6.00	0 . 75	
Bricklayer		12.00	1.50	
Bricklayer tender		7.00	0.875	
Bulldozer operator		6.00	0.75	
Bulldozer operator over 50 HP.	,	10.00	1.25	
Carpenter		8 .0 0	1.00	
Caulker		6.00	0.75	
Cement finisher		10.00	1.25	
Clerk		6.00	0.75	
Compressor operator		10.00	1.25	
Concrete mixerman		7.00	0.875	
Concrete spreader		5.00	0.625	
Concrete tamper		5.00	0.625	
Crane operator	,	9.00	1.125	
Driller	•	7.00	0.875	
Drill sharpener		. 6.00	0.75	
Electrician		10.00	1.25	
Engineer, hoisting		10.00	1.25	
Engineer, asphalt plant		10.00	1.25	
Finish machine operator		6.00	0.75 0.75	
Form setter		6.00	0.75	
Jackhammer man	•	7.00	o ∙ 875	
Kettleman, asphalt or lead		6.00	0.75	
Laborer, common		5.00 6.00	0.625	
Materialman		6.00	0.75	
Pipelayer		10.00	0.75 1.25	
Plumber Powderman		6.00	0.75	
Pumpman		6.00	0.75	
Reinforcing steel worker		10.00	1.25	
Road grader operator		6.00	0.75	
Roller operator		10.00	1.25	
Shovel operator, 1 yard and over		10.00	1.25	
Shovel operator, less than 1 yard		8.00	1.00	
Shovel fireman and watchman	,	7.00 :	0.875	
Shovel oiler		6.00	0.75	
Teamster		5.00	0.625	
Tractor operator; over 50 HP		10.00	1.25	
Tractor operator, 50 HP and under	t	6.00	0.75	
Time keeper	t	6.00	0.75	
Trenching machine operator		10.00	1.25	
Truck driver, 15,500 lbs and under		5.44	0.68	
Truck driver, over 15,500 lbs		6.00	0.75	
Watchman		5.00	0.625	
Welder		11.00	1.375	
Skilled labor not above listed	Q = 4 · · · · · · · · ·	8.00	1.00	
Tegal holidays including Sundays and	Saturdavs	where cratts	WOLK BILING	(

Legal holidays, including Sundays and Saturdays where crafts work allfive day week and other overtime when permitted by law, to be paid for at the rate of time and one half.

NOTICE IS HEREBY GIVEN, that on Tuesday, the 30th day of July, 1940, at 10:00 o'clock A.M., in the Council Chamber of the City Hall of said The City of San Diego, any and all persons having any objections to the proposed work or improvement, to the grade at which said work is to be done, or to the extent of the district to be assessed to pay the costs and expenses of said proposed work or improvement, may appear before said Council and show cause why said proposed improvement should not be carried out in accordance with this Resolution.

That the Clerk of said City be, and he is hereby directed to cause this Resolution of Intention to be published twice in the San Diego Union, a daily newspaper published and circulated in said City, and hereby designated for that purpose by the Council.

That the Clerk of said City be, and is hereby directed to mail notice of the adoption of this Resolution of Intention, postage prepaid, to all persons owning real property proposed to be assessed, whose names and addresses appear on the last equalized County Assessment Roll, at his address as shown upon such roll, and to any person, whether owner in fee or having a lien upon, or legal or equitable interest in any land within said proposed district, who has filed his name and address and the designation of the land in which he is interested with the Clerk of said City, all in the time, form and manner required by law.

The Clerk of said City shall, upon completion of the mailing of said notices, file with the City Council an affidavit setting forth time and manner of the compliance with the

above requirements for mailing such notices.

That the City Engineer of said City shall, after the adoption of this Resolution of Intention, cause to be conspicuously posted along the line of said contemplated work or improvement, at not more than three hundred feet in distance apart, but not less than three in all, notices of the passage of this Resolution of Intention, and when the work to be done is only upon an entire crossing or intersection, or any part thereof, he shall cause such notices to be conspicuously posted in front of each quarter block or irregular block liable to be assessed, and when the work is chargeable upon a district, he shall cause such notices to be conspicuously posted upon all open streets within such district at not more than three hundred feet in distance apart on each street so posted; all in the time, form and manner required by law; and thereupon said City Engineer shall cause to be filed in the office of the City Clerk of said City, an affidavit showing the posting of said notices of improvement All of the herein proposed work shall be done in pursuance of an Act of the Legis

All of the herein proposed work shall be done in pursuance of an Act of the Legis lature of the State of California, designated as the "Improvement Act of 1911," approved April 7 1911 and amendments thereto.

April 7, 1911, and amendments thereto.

Passed and adopted by the said Council of the said City of San Diego, California.

this 2nd day of July, 1940, by the following vote, to-wit: YEAS-Councilmen: Simpson, Weggenman, Eish, Flowers and Mayor Benbough

NAYS-Councilmen: None

ABSENT-Councilmen: Housh and Knox

ATTEST: P.J.BENBOUGH

Mayor of the City of San Diego, California

FRED W. SICK

(SEAL)

City Clerk of the City of San Diego, California

By AUGUST M. WADSTROM

I HEREBY CERTIFY that the above and foregoing resolution was passed by the Council of the said City of San Diego, at the time and by the vote, above stated.

(SEAL)

FRED W. SICK

City Clerk of the City of San Diego, California By AUGUST M. WADSTROM

Deputy.

RESOLUTION ORDERING WORK NO. 71731

ALLEY IN BLOCK 169, UNIVERSITY HEIGHTS. RESOLVED, by the Council of the City of San Diego, California, that the public interest and convenience require the work hereinafter described to be done, and therefore the said Council hereby orders the following work to be done and improvement to be made in

said City, to-wit: All the street work described in Resolution of Intention No. 71484, adopted by the Council on May 28, 1940, and on file in the office of the City Clerk of said City for the grading and paving of the ALLEY IN BLOCK 169, UNIVERSITY HEIGHTS, in the City of San Diego, California, within the limits and as particularly described in said Resolution of Intention.

For a particular description of the work reference is hereby made to said Resolution of Intention.

The costs and expenses of said work and improvement are to be assessed upon the district which is more particularly described in said |Resolution of Intention.

The said Council determined that serial bonds extending over a period ending nine years from the second day of January next succeeding the fifteenth day of the next October following their date, bearing interest at the rate of six per cent per annum, shall be issued to represent assessments of twenty-five dollars or more for the expenses of said work and improvement, as provided by the Improvement Act of 1911, and amendments thereto.

For further particulars, reference is hereby made to said Resolution of Intention. The City Clerk of said City is hereby directed to post conspicuously for five (5) days, on or near the Council chamber door of the said Council, in the manner and form required by law, a notice, with specifications, together with a copy of the prevailing wage adopted by Resolution No. 71450, adopted on the 21st day of May, 1940, all of which is more particularly set forth in the Resolution of Intention, inviting sealed proposals or bids for doing the work ordered; and said Clerk is hereby directed to publish twice in the San Diego Union a daily newspaper published and circulated in said City, and hereby designated for that purpose by said Council a notice inviting such proposals for doing the said work, and referring to the specifications and prevailing wage schedule posted or on file.

Passed and adopted by the said Council of the said City of San Diego, California,

this 2nd day of July, 1940, by the following vote, to-wit:

YEAS-Councilmen: Simpson, Weggenman, Fish, Flowers and Mayor Benbough

NAYS-Councilmen: None

ABSENT-Councilmen: Housh and Knox

ATTEST: P.J.BENBOUGH

Mayor of the City of San Diego, California

FRED W. SICK

(SEAL)

City Clerk of the City of San Diego, California By AUGUST M. WADSTROM

I HEREBY CERTIFY that the above and foregoing resolution was passed by the Council of the said City of San Diego, at the time and by the vote, above stated.

(SEAL)

FRED W. SICK City Clerk of the City of San Diego, California

By AUGUST M. WADSTROM

Deputy.

RESOLUTION NO. 71732 DIRECTING NOTICE OF FILING OF ASSESSMENT AND OF THE TIME AND PLACE OF HEARING THEREOF. ALLEY IN BLOCK 46, PARK VILLAS.

RESOLVED, by the Council of the City of San Diego, California; That the City Clerk of said City be, and he is hereby, authorized and directed to give notice of the filing by the City Engineer of said City of his assessment No. 1695 made to cover the costs and expenses of the work done upon The Alley in Block 46, Park Villas, in said City, under Resolution of Intention No. 70294, adopted November 14th, 1939, by said Council and also of the time and the place, to be therein fixed by said Clerk, when all persons interested in said work or assessment will be heard by said Council, by posting, mailing and publishing such notice in manner and form required by law, requiring all persons interested therein and feeling aggrieved thereby, to file in writing their appeals therefrom, prior to the day fixed for said hearing. Such notice shall be published twice in the San Diego Union, a newspaper published and circulated daily in said City and hereby designated for that purpose. The first publication of such notice shall be not less than fifteen (15) days before the time fixed for such hearing.

> R E S O L U T I O N NO. 71733 APPOINTING TIME AND PLACE FOR HEARING PROTESTS, AND DIRECTING CLERK TO GIVE NOTICE OF SAID HEARING. ADAMS AVENUE LIGHTING DISTRICT NO. 11.

WHEREAS, the City Engineer of the City of San Diego, California, having made and filed on the 24th day of June, 1940, with the Clerk of the Council of said City of San Diego, a report, in writing, as required by Resolution of Intention No. 71540, adopted by said Council on the 4th day of June, 1940, and on file in the office of the City Clerk of said City, and said Clerk having presented the said report to said Council for consideration and said and said Clerk having presented the said report to said Council for consideration, and said report appearing in all particulars to be in the form and substance required by law, NOW, THEREFORE.

BE IT RESOLVED by the Council of the City of San Diego, as follows:

That Tuesday, the 30th day of July, 1940, at 10:00 o'clock in the forenoon of said day, and the Council Chamber on the third floor of the City Hall, in said City of San Diego, be, and the same hereby are, appointed as the time and place for hearing protests in relation to the following proposed improvement, to-wit:

The furnishing of electric current for the lighting of the ornamental street lights located on ADAMS AVENUE, between Boundary Street and 36th Street, in the City of San Diego, California. Such furnishing of electric current shall be for a period of one year

from and including August 28, 1940, to-wit, to and including August 27, 1941.

And said Clerk of said Council is hereby directed to cause to be conspicuously posted along all streets and parts of streets and other public places and rights of way owned or held by said City where any work or improvement described in said Resolution of Intention is to be done or made, notices of the passage of said Resolution of Intention and of the filing of said report, in the manner and in the form required by law, and shall also cause a notice similar in substance to be published by two consecutive insertions in The San Diego Union, a daily newspaper published and circulated in the City of San Diego, said newspaper being hereby designated by said Council for that purpose.

And said Clerk is hereby further directed to post and publish the said notice, as above provided, at least ten days before the date set for the hearing of said protests.

Passed and adopted by the said Council of the said City of San Diego, California,

this 2nd day of July, 1940, by the following vote, to-wit:

YEAS - Councilmen: Simpson, Weggenman, Fish, Flowers and Mayor Benbough

NAYS - Councilmen: None

ABSENT-Councilmen: Housh and Knox

ATTEST: P.J.BENBOUGH Mayor of The City of San Diego, California. FRED W. SICK City Clerk of The City of San Diego, California. By AUGUST M. WADSTROM

(SEAL)

Deputy

I HEREBY CERTIFY that the above and foregoing resolution was passed by the Council of the said City of San Diego, at the time and by the vote, above stated.

FRED W. SICK

(SEAL)

City Clerk of The City of San Diego, California. By AUGUST M. WADSTROM

Deputy.

RESOLUTION OF INTENTION NO. 71734 Portions of the Unnamed Road Lying Westerly of and Adjoining Lots 3 and 4 of the Partition Map of the East One-half of Pueblo Lot G (fractional).

BE IT RESOLVED, By the Council of The City of San Diego, that the public interest and convenience of said City require the closing up of a portion of the unnamed road herein-

after mentioned; and

BE IT FURTHER RESOLVED, that it is the intention of said Council to order the closing of all those portions of the unnamed road lying westerly of and adjoining Lots 3 and 4 of the Partition Map of the East One-half of Pueblo Lot G, (fractional), according to map thereof numbered 796, on file in the office of the County Recorder of San Diego County, California, particularly described as follows:

All that portion of said unnamed road lying between the north line of Monroe

Avenue and the westerly prolongation of the north line of said Lot 3; also

All that portion of said unnamed road lying between the south line of Monroe

Avenue and the north line of Meade Avenue; also

All that portion of said unnamed road lying between the south line of Meade Avenue and the north line of El Cajon Boulevard.

That it is not deemed necessary that any land be taken therefor.

That the exterior boundaries of the district of lands in said City to be affected by said work and improvement, and to be assessed to pay the damages, costs and expenses thereof, are described as follows:

Beginning at the point of intersection of the west line of Ohio Street with the north line of El Cajon Boulevard; thence westerly along the north line of El Cajon Boulevard a distance of 150 feet to a point; thence northerly along a line parallel with and distant 150 feet west of the west line of Ohio Street to an intersection with the westerly prolongation of the north line of Lot 3 of the Partition Map of the East One-half of Pueblo Lot G (fractional), according to map thereof number 796, on file in the office of the County Recorder of San Diego County, California; thence easterly along the westerly prolongation of the north line of said Lot 3, and along the north line of said Lot 3 to the west line of Ohio Street: thence southerly along the west line of Ohio Street to the point or place of beginning; excepting therefrom all public streets, roads, alleys, avenues and highways.

That THE SAN DIEGO UNION, a daily newspaper published and circulated, and of general circulation, in the said City of San Ciego, be, and it is hereby designated as the newspaper in which the City Manager and Director of Public Works of said City shall cause to be published, in the manner and form required by law, notice of the passage of this Resolution of Intention, and the said City Manager and Director of Public Works is hereby directed to cause notices of the passage of this resolution to be posted in the manner and form required by law, and to cause a notice similar in substance to be published in said newspaper for a period of ten days in the manner required by law.

Passed and adopted by the said Council of the said City of San Diego, California,

this 2nd day of July, 1940, by the following vote, to-wit: YEAS - Councilmen: Simpson, Weggenman, Fish, Flowers and Mayor Benbough

NAYS - Councilmen: None

ABSENT-Councilmen: Housh and Knox

ATTEST: P.J.BENBOUGH Mayor of the City of San Diego, California FRED W. SICK City Clerk of the City of San Diego, California

By AUGUST M. WADSTROM

I HEREBY CERTIFY that the above and foregoing resolution was passed by the Council of the said City of San Diego, at the time and by the vote, above stated. FRED W. SICK

(SEAL)

City Clerk of the City of San Diego, California By AUGUST M. WADSTROM

Deputy

Resolution Directing the Assessment to be Made and Signed by the City Engineer - Alley in Block 169, University Heights.

WHEREAS, the Council of The City of San Diego, did on the 28th day of May, 1940, pass Resolution of Intention No. 71484, ordering certain work and improvements to be made in pursuance of proceedings taken under the "Improvement Act of 1911" and which are described in said Resolution of Intention, reference to said Resolution being hereby expressly made for further particulars; and

WHEREAS, said Council desires that the assessment hereafter to be made in the

proceeding shall be made and signed by the City Engineer; NOW. THEREFORE.

BE IT RESOLVED, By the Council of The City of San Diego, as follows: That the assessment hereafter to be made, covering cost and expenses of the work to be done and improvement to be made, as described in said Resolution of Intention No. 71484, shall be made and signed by the City Engineer instead of by the Superintendent of Streets of said City.

Passed and adopted by the said Council of the said City of San Diego, California,

this 2nd day of July, 1940, by the following vote, to-wit: YEAS - Councilmen: Simpson, Weggenman, Fish, Flowers and Mayor Benbough

NAYS - Councilmen: None

ABSENT-Councilmen: Housh and Knox

(SEAL)

ATTEST: P.J.BENBOUGH Mayor of the City of San Diego, California

FRED W. SICK City Clerk of the City of San Diego, California

By AUGUST M. WADSTROM Deputy

I HEREBY CERTIFY that the above and foregoing resolution was passed by the Council of the said City of San Diego, at the time and by the vote, above stated.

(SEAL)

FRED W. SICK City Clerk of the City of San Diego, California By AUGUST M. WADSTROM

Deputy

RESOLUTION NO. 71736

Resolution directing the work to be done under the direction of the City Engineer-Alley in Block 169, University Heights.

WHEREAS, the Council of The City of San Diego did, on the 28th day of May, 1940, pass its Resolution of Intention No. 71484 to order certain work to be done and improvement to be made in the ALLEY IN BLOCK 169, UNIVERSITY HEIGHTS, which Resolution of Intention is hereby expressly referred to for further particulars, and said Council did thereafter on the 2nd day of July, 1940, duly pass its Resolution Ordering Work No. 71731, ordering said work to be done and said improvement to be made in said Alley in Block 169, University Heights, which said Resolution Ordering Work is also hereby referred to for further particulars; and

WHEREAS, said Council desires that said work be done under the direction of the

City Engineer of said City; NOW, THEREFORE,

BE IT RESOLVED, By the Council of The City of San Diego, as follows: That said Council does hereby direct that the aforesaid work shall be done under

the direction of the City Engineer of said City, and the materials used shall comply with said specifications and be to the satisfaction of said City Engineer, instead of the Superintendent of Streets of said City.

Passed and adopted by the said Council of the said City of San Diego, California,

this 2nd day of July, 1940, by the following vote, to-wit:
YEAS - Councilmen: Simpson, Weggenman, Fish, Flowers and Mayor Benbough

NAYS - Councilmen: None

ABSENT-Councilmen: Housh and Knox

ATTEST: P.J. BENBOUGH Mayor of the City of San Diego, California FRED W. SICK

(SEAL)

City Clerk of the City of San Diego, California By AUGUST M. WADSTROM

I HEREBY CERTIFY that the above and foregoing resolution was passed by the Council of the said City of San Diego, at the time and by the vote, above stated.

(SEAL)

FRED W. SICK City Clerk of the City of San Diego, California By AUGUST M. WADSTROM

Deputy

RESOLUTION NO. 71737

BE IT RESOLVED by the Council of the City of San Diego, as follows: That the City Engineer is hereby directed to furnish the Council with a diagram of the property affected and benefited by the work and improvement on The Alley in Block F. McFadden and Buxton's North Park and alley in Block 33, Park Villas, as particularly described in Resolution of Intention No. 71062 and to be assessed to pay the expenses thereof.

RESOLUTION NO. 71738

BE IT RESOLVED by the Council of the City of San Diego, as follows: That a majority of the members of the Council be, and they are hereby authorized and empowered to enter into a contract with the San Diego Consolidated Gas & Electric Company for the furnishing of all poles, wires, conduits, lamps, arms, and other appliances, and the electric current for the lighting of the streets, avenues, boulevards, places, drives and ways in The City of San Diego, together with the maintenance of such poles, wires conduits, lamps, arms and appliances, for a period of one year from and after the 1st day of July, 1940, to-wit: to and including the 30th day of June, 1941, for all lights that were installed and burning as of July 1, 1940, for the prices as in said contract specified, and in strict compliance with the terms and conditions of said contract and in accordance with the specifications contained in Document No. 321182, on file in the office of the City Clerk of said City, and as shown on the plans on file in the office of the City Engineer of said City; which said agreement shall be based upon said specifications contained in Document No. 321182; and schedule of rates of the Railroad Commission, a copy of which is filed in the office of said City Clerk under Document No. 321183. Approved as to form D.L.AULT

City Attorney

BE IT RESOLVED by the Council of the City of San Diego, as follows:
That the City Manager be, and he is hereby authorized and directed to execute
on behalf of The City of San Diego a certain Renewal of Lease between The City of San Diego
and the SMITH-EMERY COMPANY, a corporation, as per copy of said Renewal of Lease filed with
the City Clerk as Document No. 321404.
Approved as to form by JAMES J. BRECKENRIDGE

Deputy

R E S O L U T I O N NO. 71740

BE IT RESOLVED by the Council of the City of San Diego, as follows:
That the quitclaim deed of Walter Church, executed in favor of The City of San Diego, bearing date June 25, 1940, quitclaiming unto said City any and all right, title and interest said Walter Church may have by virtue of a certain lease entered into February 13, 1939, between the said Walter Church and Jane P. Clapp, as owner of Lots 1, 2, 3, 4, 5 and 6 of West Atlantic Street Addition, according to Map thereof No. 2070, filed in the office of the County Recorder of San Diego County, California, be, and the same is hereby accepted on the conditions therein expressed;

And the City Clerk of said City is hereby authorized and directed to file the said quitclaim deed of record in the office of the County Recorder of San Diego County,

California, together with a certified copy of this resolution.

R E S O L U T I O N NO. 71741

BE IT RESOLVED by the Council of the City of San Diego, as follows:

That the deed of Jane P. Clapp, executed in favor of The City of San Diego, bearing date June 22, 1940, conveying to said City Lot 1, in West Atlantic Street Addition, according to the Map thereof No. 2070, filed in the office of the County Recorder of San Diego County, California, be, and the same is hereby accepted on the conditions therein expressed; and the lane therein conveyed is hereby set aside and dedicated to the public use as and for a public street;

And the City Clerk of said City is hereby authorized and directed to file the said deed of record in the office of the County Recorder of San Diego County, California,

together with a certified copy of this resolution.

RESOLUTION NO. 71742

BE IT RESOLVED by the Council of the City of San Diego, as follows:

There is hereby referred to the City Manager the matter of selecting a site for the proposed Armory, for consultation with the Harbor Commission regarding the placing of said Armory on the tidelands.

RESOLUTION NO. 71743
BE IT RESOLVED, by the Council of the City of San Diego, as follows:
The following claims, attached to Transmittal No. 45 of the Administration
Building and Grounds Department, are hereby approved and allowed:

Claim Date	Order Number		Net Amount of Claim	Claim Number
6/27/40	0545	· ·	OI OI aim	MOTIOGI
0, 2, , 10	0572	Austin Safe and Desk Company	\$ 20.00	0483
11	0551	Blake Moffitt & Towne	93.37	0484
ú	0552 🤄	Motor Hardware & Equipment Co.	41.69	0485
ų	0553	W. P. Fuller and Co.	57.20	0486
11	0554	San Diego Bindery Co.	9.69	0487
	0556	Buel Town Company	6.46	0488
**	0557	Don Shira - Kelite Products Co.	68.73	0489
11	0559	W. P. Fuller and Co.	29.41	0490
**	0560	State Blind Shop	3.61	0491
n 5	0561	Joseph Barnise	36.74	0492
,,		→		
**	0563	Electric Supplies Distributing Co.	35.76	0493
" 	0565	Fred C. Silverthorn & Sons Inc.	123.60	0494
,,	0566	McKesson & Robbins, Inc.	8.02	0495
1	0567	Whiting Mead Company	9.11	0496
''	0570	City Water Department	392.86	0497
	. 05 71 °	Otis Elevator Company	115.50	0498
11	0573	County Stores Division	3.16	0499
11	0574	W. E. Roberts	25.00	0500
**	0576	San Diego Unified School District	10.01	0501
11	0577	Pacific Chemical Company	3.03	0502
**	0578	Whitney & Co.	27.47	0503
**	0579	Dohrmann Hotel Supply Co.	37.08	0504
11	0580	San Diego County Garage	1.20	0505
ú	0581	Hercules Oil Company	48.86	0506
		• "	A 3 00 5 6	

\$ 1,207.56

I HEREBY CERTIFY that the above and foregoing is a full, true and correct copy of Resolutions Nos. 71697 to 71743 inclusive of the Resolutions of the City of San Diego, California, as passed and adopted by the Council of said City on the 2d day of July, 1940.

FRED W. SICK

City Clerk of the City of San Diego, California

By Helen m. William Deputy

BE IT RESOLVED by the Council of the City of San Diego, as follows:
That the verbal protests of Arthur Payne, Dr. Martin J. Linderholm, Frank H.
Coulter, Silas M. Tyson, Ralph Eidelberger, Julia Higgins, against the Engineer's estimate on the cost for the proposed work of improving Arthur Avenue between the easterly line of North Mountain View Drive and the west line of 35th Street, be and they are hereby denied, and all other protests are hereby denied.

RESOLUTION NO. 71745 CONFIRMING THE CITY ENGINEER'S ASSESSMENT NO. 1692 FOR WORK UPON HAWTHORN STREET IN THE CITY OF SAN DIEGO, CALI-FORNIA, UNDER RESOLUTION OF INTENTION NO. 70830.

Notice of the time and place fixed for the hearing of appeals in the matter of Assessment No. 1692, made by the City Engineer of said City to cover the cost and expenses of the work done upon Hawthorn Street, between 29th Street and Dale Street, in said City, under Resolution of Intention No. 70830, adopted by the Council on the 20th day of February, 1940, having been duly given and made in the manner required by law, and the legal time for filing such appeals and the time fixed for hearing thereon having passed and elapsed, and no appeals in the matter of said assessment having been filed, and the Council being satisfied with the correctness of said assessment; NOW, THEREFORE,

BE IT RESOLVED by the Council of the City of San Diego, that the said Assessment No. 1692 of the said City Engineer made to cover the cost and expenses of the work done upon Hawthorn Street, between 29th Street and Dale Street, within the limits as described in said Resolution of Intention No. 70830, be, and the same is hereby approved and confirmed, and the City Engineer is hereby authorized to attach his warrant thereto and record the same in the manner and form required by law. Said warrant shall bear date of this order.

R ESOLUTION NO. 71746
CONFIRMING THE CITY ENGINEER'S ASSESSMENT NO. 1693 FOR
WORK UPON NORTH AND SOUTH ALLEY IN BLOCK 111, UNIVERSITY
HEIGHTS, AND THE EAST AND WEST ALLEY IN SAID BLOCK 111,
IN THE CITY OF SAN DIEGO, CALIFORNIA, UNDER RESOLUTION
OF INTENTION NO. 70526.

Notice of the time and place fixed for the hearing of appeals in the matter of Assessment No. 1693, made by the City Engineer of said City to cover the cost and expenses of the work done upon the North and South Alley in Block Ill, University Heights, and the East and West Alley in said Block Ill, in said City, under Resolution of Intention No.70526, adopted by the Council on the 26th day of December, 1939, having been duly given and made in the manner required by law, and the legal time for filing such appeals and the time fixed for hearing thereon having passed and elapsed, and no appeals in the matter of said assessment having been filed, and the Council being satisfied with the correctness of said assessment; NOW, THEREFORE,

BE IT RESOLVED by the Council of the City of San Diego, that the said Assessment No. 1693 of the said City Engineer made to cover the cost and expenses of the work done upon the North and South Alley in Block Ill, University Heights, and the East and West Alley in said Block Ill, within the limits as described in said Resolution of Intention No. 70526, be, and the same is hereby approved and confirmed, and the City Engineer is hereby authorized to attach his warrant thereto and record the same in the manner and form required by law. Said warrant shall bear date of this order.

R E S O L U T I O N NO. 71747 CONFIRMING THE CITY ENGINEER'S ASSESSMENT NO. 1694 FOR WORK UPON THE ALLEY IN BLOCK 6, FRARY HEIGHTS, AND A PORTION OF THORN STREET, IN THE CITY OF SAN DIEGO, CALI-FORNIA, UNDER RESOLUTION OF INTENTION NO. 70508.

Notice of the time and place fixed for the hearing of appeals in the matter of Assessment No. 1694, made by the City Engineer of said City to cover the cost and expenses of the work done upon the Alley in Block 6, Frary Heights, and a portion of Thorn Street, in said City, under Resolution of Intention No. 70508, adopted by the Council on the 19th day of December, 1939, having been duly given and made in the manner required by law, and the legal time for filing such appeals and the time fixed for hearing thereon having passed and elapsed, and no appeals in the matter of said assessment having been filed, and the Council being satisfied with the correctness of said assessment; NOW, THEREFORE,

BE IT RESOLVED by the Council of the City of San Diego, that the said Assessment No. 1694 of the said City Engineer made to cover the cost and expenses of the work done upon the Alley in Block 6, Frary Heights, and a portion of Thorn Street within the limits as described in said Resolution of Intention No. 70508, be, and the same is hereby approved and confirmed, and the City Engineer is hereby authorized to attach his warrant thereto and record the same in the manner and form required by law. Said warrant shall bear date of this order

RESOLUTION NO. 71748
MISSION BEACH LIGHTING DISTRICT NO. 2.

BE IT RESOLVED by the Council of the City of San Diego, as follows:

That the proposed assessment of four-fifths of the total amount of the costs and expenses of the work or improvement of furnishing electric current for the lighting of MISSION BOULEVARD, between the southerly extremity of said Mission Boulevard and the southerly line of San Fernando Place, in Mission Beach, in the City of San Diego, California, made and filed with the Clerk of said Council by the City Engineer of said City of San Diego, and which said proposed assessment is contained in the document entitled, "Engineer's Report and Assessment for Mission Beach Lighting District No. 2," filed in the office of said City Clerk May 29, 1940, be, and the same is hereby confirmed.

BE IT FURTHER RESOLVED that the report of said City Engineer, heretofore made and filed with the Clerk of said Council, being contained in said document hereinabove referred to, be, and the same is hereby adopted as a whole.

RESOLUTION NO. 71749 OCEAN BEACH LIGHTING DISTRICT NO. 1.

BE IT RESOLVED by the Council of the City of San Diego, as follows:

That the proposed assessment of the total amount of the costs and expenses of the work or improvement of furnishing electric current for the lighting of ABBOTT STREET, NEWPORT AVENUE, SANTA MONICA AVENUE, BACON STREET and VOLTAIRE STREET, within the limits and as particularly described in Resolution of Intention No. 71389, adopted by said Council May 14,1940, made and filed with the Clerk of said Council by the City Engineer of said City of San Diego, and which said proposed assessment is contained in the document entitled, "Engineer's Report

and Assessment for Ocean Beach Lighting District No. 1," filed in the office of said City Clerk May 29, 1940, be, and the same is hereby confirmed.

BE IT FURTHER RESOLVED that the report of said City Engineer, heretofore made and filed with the Clerk of said Council, being contained in said document hereinabove referred to, be, and the same is hereby adopted as a whole.

RESOLUTION NO. 71750 BE IT RESOLVED by the Council of the City of San Diego, as follows: Permission is hereby granted to Fred A. Heilbron, to run a 4" soil line five feet southeast of the northwest line of Pringle Street, from Titus Street to Linwood Street, between the side walk and curb in Block 23 Middletown Addition. It is hereby provided that the City of San Diego shall not be responsible for any

damage arising from the granting of this permit.

RESOLUTION NO. 71751 BE IT RESOLVED by the Council of the City of San Diego, as follows: The City Attorney is hereby authorized to prepare and present the necessary ordinance to change the present zoning of Lots 1 to 14, Block 24, Lots 1 to 14, Block 25, Lots 1 to 14 Block 26 Morena, from Zone C to Zone R-4.

R E S O L U T I O N NO. 71752 BE IT RESOLVED by the Council of the City of San Diego, as follows: Permission is hereby granted to Melvin Miller, General Delivery, San Diego, California, to conduct a 3-unit auto court and an 8-unit trailer camp on the south 94.30 feet of the north 317.18 feet of Pueblo Lot 242, west of the San Diego Electric Railway Company tracks, on Midway Drive.

RESOLUTION NO. 71753 BE IT RESOLVED by the Council of the City of San Diego, as follows: Permission is hereby granted to Elmer H. Hartman, 3787 - 29th Street, to pave the south 100 feet of the Alley in Block 5, Wilshire Place at private contract. The work shall be done to the grade and in accordance with specifications to meet the approval of the City Engineer.

RESOLUTION NO. 71754 BE IT RESOLVED by the Council of the City of San Diego, as follows: The protest of Oscar H. Gruner, et al, filed in the office of the City Clerk on June 28, 1940, under Document No. 321290, against the proposed paving of the Alley in Block 3, Eastgate, be and said protest is hereby sustained. BÉ IT FURTHER RESOLVED that the proceedings for said proposed work be, and they are hereby abandoned.

RESOLUTION NO. 71755 BE IT RESOLVED by the Council of the City of San Diego, as follows: It is hereby determined that the lighting standard to be used in connection with the lighting of Market Street, between Pacific Highway and State Street, in the City of San Diego, shall be Taper Tube Pole, with alternate luminaire.

RESOLUTION NO. 71756 BE IT RESOLVED by the Council of the City of San Diego, as follows: The appointment of O.W.Todd, Jr., by Mayor P.J.Benbough as a member of the Traffic Commission, to fill the vacancy created by the resignation of Captain E.S.Root, be and it is hereby confirmed.

RESOLVED by the Council of the City of San Diego, as follows: The City Attorney is hereby authorized and directed to prepare the necessary legal papers to notify the owners of the dance pavilion at Ocean Beach, located at the corner of Newport Avenue and Abbott Street, to remove said building due to its dangerous condition and its menace to the public who use the sidewalks and beach in front of the building.

RESOLUTION NO. 71758 BE IT RESOLVED by the Council of the City of San Diego, as follows: That the Purchasing Agent of the City of San Diego be, and he is hereby authorized and directed to advertise for sealed proposals or bids for furnishing The City of San Diego with its requirements of asphaltic base, asphalt wearing surface, and plant mixed surfacing for street patching and repairs, for the period beginning August 15, 1940 and ending August 15, 1941, in accordance with Notice to Bidders, Specifications, Bidding Instructions and Requirements on file in the office of the City Clerk bearing Document No. 321530. Approved as to form: HARRY S. CLARK

> RESOLUTION NO. 71759
> ALLEY IN BLOCK 8, SUBDIVISION OF LOTS 20 TO 50, BLOCK N, TERALTA.

BE IT RESOLVED by the Council of the City of San Diego, as follows: That the plans, drawings, typical cross-sections, profiles and specifications for the grading, paving and otherwise improving of the ALLEY IN BLOCK 8, SUBDIVISION OF LOTS 20 TO 50, BLOCK N, TERALTA, between the north line of Polk Avenue and the south line of Orange Avenue, in said City, as prepared by the City Engineer of the City of San Diego and filed in the office of the City Clerk of said City on June 15, 1940, under Document No. 320996, be, and the same are hereby approved and adopted as the official plans, drawings, typical crosssections, profiles and specifications for said work and improvement.

BE IT FURTHER RESOLVED that that certain Plat No. 1793, showing the exterior boundaries of the district to be included in the assessment for the work and improvement upon the said alley hereinabove mentioned, be, and the same is hereby approved; and the City Clerk of said City is hereby directed to file said plat in the office of the City Engineer of said

City.

RESOLUTION OF INTENTION NO. 71760.
ALLEY IN BLOCK 8, SUBDIVISION OF LOTS 20 TO 50, BLOCK N, TERALTA.

RESOLVED, that it is the intention of the Council of the City of San Diego, California, to order the following work to be done and improvement to be made in said City, towit:

That a portion of the ALLEY IN BLOCK 8, SUBDIVISION OF LOTS 20 TO 50, BLOCK N, TERALTA, in said City, between the north line of Polk Avenue and the south line of Orange Avenue, be graded, and the subgrade prepared and paved with a six inch pavement consisting of a three inch crushed stone sub-base, two inch asphalt concrete base and a one inch asphalt concrete wearing surface; and that cement concrete sewer laterals and appurtenances, copper water service connections and appurtenances and cast iron water main, connections, fittings and appurtenances, be constructed therein.

All of the said work hereinbefore generally described shall be constructed in the manner, at the locations, within the limits, of the materials, and of the dimensions as shown upon and in accordance with the plans, profiles, drawings, typical cross-sections and specifications, are made a part hereof. () From the control of the said Council hereby determines and declares that serial bonds shall be issued

The said Council hereby determines and declares that serial bonds shall be issued to represent each assessment of twenty-five dollars or more remaining unpaid after the full expiration of thirty days from the date of the warrant, to represent the expenses of said work and improvement. Said serial bonds shall extend over a period ending nine years from the second day of January next succeeding the fifteenth day of the next October following their date, and an even annual proportion of the principal sum thereof shall be payable by coupon on the second day of January every year after the fifteenth day of the next October following their date until the whole is paid. Said bonds shall bear interest at the rate of six per cent per annum, interest payable semi-annually by coupon, on all sums unpaid until the whole of said principal and interest are paid. Said bonds shall be issued and the principal and interest thereof shall be paid under and in pursuance of the Improvement Act of 1911, and amendments thereto.

That the contemplated work and improvement hereinbefore mentioned is in the opinion of said Council of more than local and ordinary public benefit, and the expenses of such work and improvement are made chargeable upon the district hereinafter described, and said Council does hereby declare said district tombe the district benefited by said work and improvement, and to be assessed to pay the costs and expenses thereof. Said district is described as follows, to-wit: All that real property in the said City of San Diego included within the exterior boundary lines of said district, as shown upon that certain plat No. 1793, indicating the exterior boundary lines of such district, which plat, approved by the Council, is on file in the office of the City Engineer of said City; excepting therefrom all public streets, roads, alleys, avenue and highways. Reference is hereby made to said plat for a particular description of such district.

The Council in accordance with the provisions of Art. XII of the Charter of said City, have ascertained and declared by the adoption of Resolution No. 71650, adopted on the 18th day of June, 1940, that the prevailing rate of per diem wages paid by private employers in the said City of San Diego, for the same quality of service for a day of eight (8) hours for each craft, labor, type of workman or mechanic needed to execute said work, is as follows:

Per 8 hour day

Per hour

		Per 8 hour day		Per hour
Asphalt raker		\$ 5.00		\$0.625
Asphalt spreader		5.00		0.625
Auto mechanic		6.00		0.75
Backfill machine operator		6.00		0.75
Blacksmith		6.00		o•75
Blademan		6.00		0.75
Bricklayer		12.00		1.50
Bricklayer tender		7.00		0.875
Bulldozer operator		6.00		0.75
Bulldozer operator over 50 HP		10.00		1.25
Carpenter		8.00		ī.0ó
Caulker		6.00		0.75
Cement finisher		10.00		1.25
Clerk		6.00		0.75
Compressor operator		10.00		1.25
Concrete mixerman		7.00		0.875
	45	5.00		0.625
Concrete spreader Concrete tamper	·	5.00		0.625
-			•	1.125
Crane operator		9.00 7.00		0.875
Drill sharperer				
Drill sharpener Electrician		6.00 10.00		9.75
				1.25
Engineer, hoisting	1	10.00		1.25
Engineer, asphalt plant		10.00		1.25
Finish machine operator Form setter		6.00 6.00		0.75
Jackhammer man		7.00		0.75 0.875
Kettleman, asphalt or lead		6.00		
		5.00		0.75
Laborer, common Materialman	•	6.00		0.625
Pipelayer		6.00		0.75
Plumber		10.00		0.75 1.25
Powderman		6.00		
Pumpman		6.00		0.75
		10.00		0.75
Reinforcing steel worker Road grader operator		6.00		1.25
Roller operator	•	10.00	٠.	0.75 1.25
Shovel operator, 1 yard and over		10.00		1.25
Shovel operator, less than 1 yard		8.00	٠.	1.00
Shovel fireman and watchman	,	7.00		0.875
Shovel oiler		6.00		0.75
Teamster		5.00		0.625
Tractor operator, over 50 HP		10.00		1.25
Tractor operator, 50 HP and under		6.00		0.75
Time keeper		6.00		0.75
Trenching machine operator		10.00		0.75 1.25
Truck driver, 15,500 lbs and under	`	5.44		0.68
Truck driver, over 15,500 lbs		6.00		0.75
Watchman		5.00		0.625
Welder		11.00		1.375
Skilled labor not above listed	. ,	8.00		1.00
Local holidays including Sundays as	od Sotund	_	wonl	. o eino d

Legal holidays, including Sundays and Saturdays where crafts work a five day week,

and other overtime when permitted by law, to be paid for at the rate of time and one half.

NOTICE IS HEREBY GIVEN, that on Tuesday, the 6th day of August, 1940, at 10:00 o'clock A.M., in the Council Chamber of the City Hall of said The City of San Diego, any and all persons having any objections to the proposed work or improvement, to the grade at which said work is to be done, or to the extent of the district to be assessed to pay the costs and expenses of said proposed work or improvement, may appear before said Council and show cause why said proposed improvement should not be carried out in accordance with this Reso-

That the Clerk of said City be, and he is hereby directed to cause this Resolution of Intention to be published twice in the San Diego Union, a daily newspaper published and

circulated in said City, and hereby designated for that purpose by the Council.

That the Clerk of said City be, and is hereby directed to mail notice of the adoption of this Resolution of Intention, postage prepaid, to all persons owning real property proposed to be assessed, whose names and addresses appear on the last equalized County Assessment Roll, at his address as shown upon such roll, and to any person, whether owner in fee or having a lien upon, or legal or equitable interest in any land within said proposed district, who has filed his name and address and the designation of the land in which he is interested with the Clerk of said City, all in the time, form and manner required by law.

The Clerk of said City shall, upon completion of the mailing of said notices, file with the City Council an affidavit setting forth time and manner of the compliance with the

above requirements for mailing such notices.

That the City Engineer of said City shall, after the adoption of this Resolution of Intention, cause to be conspicuously posted along the line of said contemplated work or improvement, at not more than three hundred feet in distance apart, but not less than three in all, notices of the passage of this Resolution of Intention, and when the work to be done is only upon an entire crossing or intersection, or any part thereof, he shall cause such notices to be conspicuously posted in front of each quarter block or irregular block liable to be assessed, and when the work is chargeable upon a district, he shall cause such notices to be conspicuously posted upon all open streets within such district at not more than three hundred feet in distance apart on each street so posted; all in the time, form and manner required by law; and thereupon said City Engineer shall cause to be filed in the office of the City Clerk of said City, an affidavit showing the posting of said notices of improvement.

All of the herein proposed work shall be done in pursuance of an Act of the Legislature of the State of California, designated as the "Improvement Act of 1911", approved

April 7, 1911, and amendments thereto.

Passed and adopted by the said Council of the said City of San Diego, California,

this 9th day of July, 1940, by the following vote, to-wit:

YEAS-Councilmen: Simpson, Weggenman, Housh, Flowers and Mayor Benbough

NAYS-Councilmen: None

ABSENT-Councilmen: Fish and Knox

ATTEST: P.J.BENBOUGH Mayor of the City of San Diego, California FRED W. SICK City Clerk of the City of San Diego, California By AUGUST M. WADSTROM

(SEAL)

Deputy. I HEREBY CERTIFY that the above and foregoing resolution was passed by the Council of the said City of San Diego, at the time and by the vote, above stated.

(SEAL)

FRED W. SICK City Clerk of the City of San Diego, California By AUGUST M. WADSTROM

Deputy.

RESOLUTION OF AWARD NO. 71761
ALLEY IN BLOCK C, ALTADENA, AND A PORTION OF THORN STREET
RESOLVED, that the Council of the City of San Diego, California, having in open session on the 2nd day of July, 1940, opened, examined and publicly declared all sealed proposals or bids for the following work to be done and improvement to be made in said City, to wit:

All the street work and improvement described in Resolution of Intention No.71344, adopted by the Council May 8, 1940, and on file in the office of the City Clerk of said City for the grading, paving and otherwise improving of the ALLEY IN BLOCK C, ALTADENA, and THORN STREET, in the City of San Diego, California, within the limits and as particularly described in said Resolution of Intention.

For a particular description of the work reference is hereby made to said Resolu-

tion of Intention.

The costs and expenses of said work and improvement are to be assessed upon the

district which is more particularly described in said Resolution of Intention.

The said Council determined that serial bonds extending over a period ending nine years from the second day of January next succeeding the fifteenth day of the next October following their date, bearing interest at the rate of six per cent. per annum, shall be issued to represent assessments of twenty-five dollars or more for the expenses of said work and im provement, as provided by the Improvement Act of 1911, and amendments thereto.

For further particulars, reference is hereby made to said Resolution of Intention. Said Council hereby rejects all of said proposals or bids, except the next herein mentioned, and hereby awards the contract for said work or improvement to the lowest, regular responsible bidder, to-wit: To V.R.DENNIS, an individual doing business under the firm name and style of V.R.DENNIS CONSTRUCTION COMPANY, at the prices named in his bid, for said work, on file in the office of the Clerk of said City of San Diego, to-wit:

Preparation of subgrade, per square foot, . . . \$ 0.01 Pavement, per square foot, \$ 0.129

The City Clerk of said City is hereby directed to cause a notice of this award to be published twice in the San Diego Union, a daily newspaper published and circulated in said City, and hereby designated for that purpose by said Council.

Passed and adopted by the said Council of the said City of San Diego, California, this 9th day of July, 1940, by the following vote, to-wit:

YEAS-Councilmen: Simpson, Weggenman, Housh, Flowers and Mayor Benbough

NAYS-Councilmen: None

ABSENT-Councilmen: Fish and Knox

ATTEST: P.J.BENBOUGH Mayor of the City of San Diego, California FRED W. SICK City Clerk of the City of San Diego, California

By AUGUST M. WADSTROM

Deputy:

(SEAL)

I HEREBY CERTIFY that the above and foregoing resolution was passed by the Council of the said City of San Diego, at the time and by the vote, above stated.

(SEAL)

FRED W. SICK City Clerk of the City of San Diego, California By AUGUST M. WADSTROM

Deputy.

RESOLUTION ORDERING WORK NO. 71762

ALLEY IN BLOCK B, ALTADENA, AND PORTION OF THORN STREET.
RESOLVED by the Council of the City of San Diego, California, that the public interest and convenience require the work hereinafter described to be done, and therefore the said Council hereby orders the following work to be done and improvement to be made in said City, to-wit:

All the street work described in Resolution of Intention No. 71532, adopted by the Council on June 4, 1940, and on file in the office of the City Clerk of said City for the grading and paving of the ALLEY IN BLOCK B, ALTADENA, and a portion of THORN STREET, in the City of San Diego, California, within the limits and as particularly described in said Resolution of Intention.

For a particular description of the work reference is hereby made to said Resolution of Intention.

The costs and expenses of said work and improvement are to be assessed upon the district which is more particularly described in said Resolution of Intention.

The said Council determined that serial bonds extending over a period ending nine years from the second day of January next succeeding the fifteenth day of the next October following their date, bearing interest at the rate of six per cent per annum, shall be issued to represent assessments of twenty-five dollars or more for the expenses of said work and improvement, as provided by the Improvement Act of 1911, and amendments thereto.

For further particulars, reference is hereby made to said Resolution of Intention. The City Clerk of said City is hereby directed to post conspicuously for five (5) days, on or near the Council chamber door of the said Council, in the manner and form required by law, a notice, with specifications, together with a copy of the prevailing wage adopted by Resolution No. 71493, adopted on the 28th day of May, 1940, all of which is more particularly set forth in the Resolution of Intention, inviting sealed proposals or bids for doing the work ordered; and said Clerk is hereby directed to publish twice in the San Diego Union a daily newspaper published and circulated in said City, and hereby designated for that purpose by said Council a notice inviting such proposals for doing the said work, and referring to the specifications and prevailing wage schedule posted or on file.

Passed and adopted by the said Council of the said City of San Diego, California,

this 9th day of July, 1940, by the following vote, to-wit:

YEAS-Councilmen: Simpson, Weggenman, Housh, Flowers and Mayor Benbough

NAYS-Councilmen: None

ABSENT-Councilmen: Fish and Knox

ATTEST: P.J.BENBOUGH Mayor of the City of San Diego, California FRED W. SICK City Clerk of the City of San Diego, California

(SEAL)

By AUGUST M: WADSTROM Deputy.

I HEREBY CERTIFY that the above and foregoing resolution was passed by the Council of the said City of San Diego, at the time and by the vote, above stated. FRED W. SICK

(SEAL)

City Clerk of the City of San Diego, California By AUGUST M. WADSTROM

Deputy.

RESOLUTION NO. 71763 APPOINTING TIME AND PLACE FOR HEARING PROTESTS, AND DIRECTING CLERK TO GIVE NOTICE OF SAID HEARING. MIDWAY DRIVE LIGHTING DISTRICT NO. 1.

WHEREAS, the City Engineer of the City of San Diego, California, having made and filed on the 2nd day of July, 1940, with the Clerk of the Council of said City of San Diego, a report, in writing, as required by Resolution of Intention No. 71677, adopted by said Council on the 24th day of June, 1940, and on file in the office of the City Clerk of said City, and said Clerk having presented the said report to said Council for consideration, and said report appearing in all particulars to be in the form and substance required by law, NOW, THEREFORE,

BE IT RESOLVED by the Council of the City of San Diego, as follows: That Tuesday, the 6th day of August, 1940, at 10:00 o'clock in the fore noon of said day, and the Council Chamber on the third floor of the City Hall, in said City of San Diego, be, and the same hereby are, appointed as the time and place for hearing protests in relation to the following proposed improvement, to-wit:

The furnishing of electric current for the lighting of the ornamental street lights located on MIDWAY DRIVE, between Rosecrans Street and the northwesterly line of Pueblo Lot 240 produced southwesterly to its intersection with the southwesterly line of Midway Drive, in the City of San Diego, California. Such furnishing of electric current shall be for a period of one year from and including October 1, 1940, to-wit: to and including September 30, 1941.

And said Clerk of said Council is hereby directed to cause to be conspicuously posted along all streets and parts of streets and other public places and rights of way owned or held by said City where any work or improvement described in said Resolution of Intention is to be done or made, notices of the passage of said Resolution of Intention and of the filing of said report, in the manner and in the form required by law, and shall also cause a notice similar in substance to be published by two consecutive insertions in the San Diego Union, a daily newspaper published and circulated in the City of San Diego, said newspaper being hereby designated by said Council for that purpose.

And said Clerk is hereby further directed to post and publish the said notice, as above provided, at least ten days before the date set for the hearing of said protests. Passed and adopted by the said Council of the said City of San Diego, California,

this 9th day of July, 1940, by the following vote, to-wit: YEAS-Councilmen: Simpson, Weggenman, Housh, Flowers and Mayor Benbough

NAYS-Councilmen: None

ABSENT-Councilmen: Fish and Knox

Attest: P.J.BENBOUGH Mayor of the City of San Diego, California FRED W. SICK City Clerk of the City of San Diego, California By AUGUST M. WADSTROM

(SEAL)

Deputy.

I HEREBY CERTIFY that the above and foregoing resolution was passed by the Council of the said City of San Diego, at the time and by the vote, above stated. FRED W. SICK

(SEAL)

City Clerk of the City of San Diego, California By AUGUST M. WADSTROM Deputy.

RESOLUTION NO. 71764 DIRECTING NOTICE OF FILING OF ASSESSMENT AND OF THE TIME AND PLACE OF HEARING THEREOF.

RESOLVED, By the Council of the City of San Diego, California: That the City Clerk of said City be, and he is hereby, authorized and directed to give notice of the filing by the City Engineer of said City of his assessment No. 1696 made to cover the costs and expenses of the work done upon 47th STREET, between the northerly line of El Cajon Boulevard and the northerly line of Granada Tract in said City, under Resolution of Intention No. 70713, adopted January 30, 1940, by said Council and also of the time and the place, to be therein fixed by said Clerk, when all persons interested in said work or assessment will be heard by said Council, by posting, mailing and publishing such notice in manner and form required by law, requiring all persons interested therein and feeling aggrieved thereby, to file in writing their appeals therefrom, prior to the day fixed for said hearing. Such notice shall be published twice in the San Diego Union, a newspaper published and circulated daily in said City (except Sunday) and hereby designated for that purpose. The first publication of such notice shall be not less than fifteen (15) days before the time fixed for such hearing.

> RESOLUTION ORDERING IMPROVEMENT NO. 71765 UNIVERSITY AVENUE LIGHTING DISTRICT NO. 1.

RESOLVED, by the Council of the City of San Diego, California, that the public interest and convenience of said City require that the following improvement be made within said City, and therefore the said Council hereby orders the said following improvement to be made, to-wit:

The furnishing of electric current for the lighting of the ornamental street lights located on the following streets, in the City of San Diego, California, to-wit: UNIVERSITY AVENUE, between the northerly prolongation of the east line of Texas Street and the southerly prolongation of the east line of the Alley in Block 209, University Heights; and

30TH STREET, between Lincoln Avenue and Wightman Street.

Such furnishing of electric current shall be for a period of one year from and including August 7, 1940, to-wit, to and including August 6, 1941.

All of said work shall be done strictly in accordance with the plans and specifi-

cations contained in the report of the City Engineer of said City, being document entitled, "Engineer's Report and Assessment for University Avenue Lighting District No. 1," filed May 27, 1940, in the office of the City Clerk of said City.

AND BE IT FURTHER RESOLVED that said Council declares, and said Council does here-

by declare, that on the 2nd day of July, 1940, said Council did by Resolution No. 71701 confirm the proposed assessment of the total amount of the costs and expenses of said proposed improvement, heretofore made and filed with the Clerk of said Council by the City Engineer of said City, and which said proposed assessment is contained in document entitled, "Engineer's Report and Assessment for University Avenue Lighting District No. 1," on file in the office of said City Clerk; and adopted as a whole the report of said City Engineer, as contained in said document.

AND BE IT FURTHER RESOLVED that the said assessment is hereby levied upon the respective subdivisions of land in the assessment district, more particularly described in said

assessment and report, and the diagram attached thereto, and made a part thereof.

That the Clerk of said City of San Diego is hereby directed to transmit to the Treasurer of the said City of San Diego, the diagram and assessment contained in said report of said City Engineer.

Passed and adopted by the said Council of the said City of San Diego, California, this 9th day of July, 1940, by the following vote, to-wit:

YEAS-Councilmen: Simpson, Weggenman, Housh, Flowers and Mayor Benbough

NAYS-Councilmen: None

ABSENT-Councilmen: Fish and Knox

ATTEST: P.J.BENBOUGH Mayor of the City of San Diego, California FRED W. SICK City Clerk of the City of San Diego, California

By AUGUST M. WADSTROM

(SEAL)

I HEREBY CERTIFY that the above and foregoing resolution was passed by the Council of the said City of San Diego, at the time and by the vote above stated. FRED W. SICK

(SEAL)

City Clerk of the City of San Diego, California By AUGUST M. WADSTROM

Deputy.

RESOLUTION ORDERING IMPROVEMENT NO. 71766 UNIVERSITY AVENUE LIGHTING DISTRICT NO. 3.

RESOLVED, by the Council of the City of San Diego, California, that the public interest and convenience of said City require that the following improvement be made within said City, and therefore the said Council hereby orders the said following improvement to be made, to-wit:

The furnishing of electric current for the lighting of the ornamental street lights located on the following streets, in the City of San Diego, California, to-wit:

UNIVERSITY AVENUE, between Boundary Street and Euclid Avenue; 34TH STREET, between the westerly prolongation of the north line of University Avenue and the westerly prolongation of the south line of Lot 4. Block 192, Amended Map of City Heights; and 43RD STREET between the south line of University Avenue and a line parallel Such furnishing of electric current shall be for a period of one year from and including August 7, 1940, to-wit, to and including August 6, 1941.

All of said work shall be done strictly in accordance with the plans and specifications contained in the report of the City Engineer of said City, being document entitled, MEngineer's Report and Assessment for University Avenue Lighting District No. 3," filed May

27, 1940, in the office of the City Clerk of said City.

AND BE IT FURTHER RESOLVED that said Council declares, and said Council does hereby declare, that on the 2nd day of July, 1940, said Council did by Resolution No. 71702 confirm the proposed assessment of the total amount of the costs and expenses of said proposed

improvement, heretofore made and filed with the Clerk of said Council by the City Engineer

of said City, and which said proposed assessment is contained in document entitled, "Engineer's Report and Assessment for University Avenue Lighting District No. 3", on file in the office of said City Clerk; and adopted as a whole the report of said City Engineer, as contained in said document.

AND BE IT FURTHER RESOLVED that the said assessment is hereby levied upon the respective subdivisions of land in the assessment district, more particularly described in

said assessment and report, and the diagram attached thereto, and made a part thereof.

That the Clerk of said City of San Diego is hereby directed to transmit to the Treasurer of the said City of San Diego, the diagram and assessment contained in said report of said City Engineer.

Passed and adopted by the said Council of the said City of San Diego, California, this 9th day of July, 1940, by the following vote, to-wit:

YEAS-Councilmen: Simpson, Weggenman, Housh, Flowers and Mayor Benbough

NAYS-Councilmen: None

ABSENT-Councilmen: Fish and Knox

ATTEST: P.J.BENBOUGH Mayor of the City of San Diego, California FRED W. SICK

(SEAL)

City Clerk of the City of San Diego, California By AUGUST M. WADSTROM

Deputy. I HEREBY CERTIFY that the above and foregoing resolution was passed by the Council of the said City of San Diego, at the time and by the vote above stated. FRED W. SICK

(SEAL)

City Clerk of the City of San Diego, California By AUGUST M. WADSTROM

Deputy.

RESOLUTION ORDERING IMPROVEMENT NO. 71767 FIVE POINTS LIGHTING DISTRICT NO.1.

RESOLVED, by the Council of the City of San Diego, California, that the public interest and convenience of said City require that the following improvement be made within said City, and therefore the said Council hereby orders the said following improvement to be made, to-wit:

The furnishing of electric current for the lighting of the ornamental street lights located on the following streets, in the City of San Diego, California, to-wit: INDIA STREET, between Andrews Street and Chalmers Street;

KETTNER BOULEVARD, between Winder Street and Chalmers Street;

CALIFORNIA STREET, between the southwesterly prolongation of the northwesterly line of Pringle Street and the southwesterly prolongation of the northwesterly line of Winder Street;

MOORE STREET, between Noell Street and California Street; HANCOCK STREET, between Harasthy Street and Chalmers Street; HARASTHY STREET, between Pacific Highway and California Street; ANDREWS STREET, between California Street and India Street; and WINDER STREET, between Hancock Street and Kettner Boulevard.

Such furnishing of electric current shall be for a period of one year from and

including August 5, 1940, to and including August 4, 1941.

All of said work shall be done strictly in accordance with the plans and specifications contained in the report of the City Engineer of said City, being document entitled, "Engineer's Report and Assessment for Five Points Lighting District No. 1," filed May 27, 1940, in the office of the City Clerk of said City.

AND BE IT FURTHER RESOLVED that said Council declares, and said Council does here # by declare, that on the 2nd day of July, 1940, said Council did by Resolution No. 71700 confirm the proposed assessment of the total amount of the costs and expenses of said proposed improvement, heretofore made and filed with the Clerk of said Council by the City Engineer of said City, and which said proposed assessment is contained in document entitled, "Engineer's Report and Assessment for Five Points Lighting District No. 1," on file in the office of said City Clerk; and adopted as a whole the report of said City Engineer, as contained in said document.

AND BE IT FURTHER RESOLVED that the said assessment is hereby levied upon the respective subdivisions of land in the assessment district, more particularly described in

said assessment and report, and the diagram attached thereto, and made a part thereof.

That the Clerk of said City of San Diego is hereby directed to transmit to the Treasurer of the said City of San Diego, the diagram and assessment contained in said report of said City Engineer.

Passed and adopted by the said Council of the said City of San Diego, California,

this 9th day of July, 1940, by the following vote, to-wit: YEAS-Councilmen: Simpson, Weggenman, Housh, Flowers and Mayor Benbough

NAYS-Councilmen: None

ABSENT-Councilmen: Fish and Knox

ATTEST: P.J.BENBOUGH Mayor of the City of San Diego, California FRED W. SICK City Clerk of the City of San Diego, California By AUGUST M. WADSTROM

(SEAL)

Deputy. I HEREBY CERTIFY that the above and foregoing resolution was passed by the Council of the said City of San Diego, at the time and by the vote above stated.

(SEAL)

FRED W. SICK City Clerk of the City of San Diego, California By AUGUST M. WADSTROM

Deputy.

RESOLUTION NO. 71768 RESOLUTION DIRECTING THE ASSESSMENT TO BE MADE AND SIGNED BY THE CITY ENGINEER - ALLEY IN BLOCK B, ALTADENA, AND PORTION OF THORN STREET.

WHEREAS, the Council of the City of San Diego, did on the 4th day of June, 1940, pass Resolution of Intention No. 71532, ordering certain work and improvements to be made in pursuance of proceedings taken under the "Improvement Act of 1911" and which are described in said Resolution of Intention, reference to said Resolution being hereby expressly made for further particulars; and

WHEREAS, said Council desires that the assessment hereafter to be made in the proceeding shall be made and signed by the City Engineer; NOW, THEREFORE,

BE IT RESOLVED by the Council of the City of San Diego, as follows:

That the assessment hereafter to be made, covering cost and expenses of the work to be done and improvement to be made, as described in said Resolution of Intention No.71532, shall be made and signed by the City Engineer instead of by the Superintendent of Streets of said City.

Passed and adopted by the said Council of the said City of San Diego, California, this 9th day of July, 1940, by the following vote, to-wit:

YEAS-Councilmen: Simpson, Weggenman, Flowers, Housh and Mayor Benbough

NAYS-Councilmen: None

ABSENT-Councilmen: Fish and Knox

ATTEST: P.J.BENBOUGH

Mayor of the City of San Diego, California FRED W. SICK

(SEAL)

City Clerk of the City of San Diego, California By AUGUST M. WADSTROM

Deputy I HEREBY CERTIFY that the above and foregoing resolution was passed by the Council of the said City of San Diego, at the time and by the vote, above stated.

(SEAL)

FRED W. SICK City Clerk of the City of San Diego, California By AUGUST M. WADSTROM

Deputy.

RESOLUTION DIRECTING THE WORK TO BE DONE UNDER THE DIRECTION OF THE CITY ENGINEER - ALLEY IN BLOCK B, ALTADENA, AND PORTION OF THORN STREET.

WHEREAS, the Council of the City of San Diego did, on the 4th day of June, 1940, pass its Resolution of Intention No. 71532 to order certain work to be done and improvement to be made in the ALLEY IN BLOCK B, ALTADENA, and a portion of THORN STREET, which Resolution of Intention is hereby expressly referred to for further particulars, and said Council did thereafter on the 9th day of July, 1940, duly pass its Resolution Ordering Work No.71762, ordering said work to be done and said improvement to be made in said Alley in Block B, Altadena, and a portion of Thorn Street, which said Resolution Ordering Work is also hereby referred to for further particulars; and

WHEREAS, said Council desires that said work be done under the direction of the City

Engineer of said City; NOW, THEREFORE,

BE IT RESOLVED by the Council of the City of San Diego, as follows:

That said Council does hereby direct that the aforesaid work shall be done under the direction of the City Engineer of said City, and the materials used shall comply with said specifications and be to the satisfaction of said City Engineer, instead of the Superintendent of Streets of said City.

Passed and adopted by the said Council of the said City of San Diego, California,

this 9th day of July, 1940, by the following vote, to-wit:

YEAS-Councilmen: Simpson, Weggenman, Housh, Flowers and Mayor Benbough

NAYS-Councilmen: None

ABSENT-Councilmen: Fish and Knox

ATTEST: P.J.BENBOUGH

Mayor of the City of San Diego, California

FRED W. SICK

City Clerk of the City of San Diego, California By AUGUST M. WADSTROM Deputy. I HEREBY CERTIFY that the above and foregoing resolution was passed by the Council

(SEAL)

(SEAL)

of the said City of San Diego, at the time and by the vote, above stated. FRED W. SICK City Clerk of the City of San Diego, California By AUGUST M. WADSTROM

Deputy.

RESOLUTION NO. 71770

WHEREAS, the City Engineer of the City of San Diego, California, in accordance with the provisions of the "Special Assessment Investigation, Limitation and Majority Protest Act of 1931" and amendments thereto, and as directed by Resolution No. 71082 of the Council of said City, has prepared and filed in the office of the City Clerk of said City, under Document No. 320375, a report upon the proposed improvement of the ALLEY IN BLOCK 18, SUBDIVISION OF LOTS 20 TO 50, BLOCK N, TERALTA, in said City, between the north line of Polk Avenue and the south line of Orange Avenue; and

WHEREAS, said report of the City Engineer shows that the estimated total cost of the improvements is less than one-half of the true value of all lands to be assessed, but that in the case of each of four parcels the proposed assessment will exceed one-half of the true

value of that parcel; and

WHEREAS, this Council has considered the said report of the City Engineer; NOW,

THEREFORE,

BE IT RESOLVED by the Council of the City of San Diego, as follows: That the proposed improvement of the ALLEY IN BLOCK 18, SUBDIVISION OF LOTS 20 TO 50, BLOCK N, TERALTA, within the above mentioned limits, is hereby determined to be feasible and that the lands to be assessed therefor will be able to carry the burden of such proposed assessment.

BE IT FURTHER RESOLVED that the City Engineer is hereby authorized and directed to prepare the necessary plans and specifications for the grading, paving and otherwise improving of the ALLEY IN BLOCK 18, SUBDIVISION OF LOTS 20 TO 50, BLOCK N, TERALTA, between the north line of Polk Avenue and the south line of Orange Avenue, in the City of San Diego, California.

Passed and adopted by the said Council of the said City of San Diego, California, this 9th day of July, 1940, by the following vote, to-wit: YEAS-Councilmen: Simpson, Weggenman, Housh, Flowers and Mayor Benbough NAYS-Councilmen: None

ABSENT-Councilmen: Fish and Knox

ATTEST: P.J. BENBOUGH Mayor of the City of San Diego, California FRED W. SICK

(SEAL)

City Clerk of the City of San Diego, California By AUGUST M. WADSTROM

Deputy1 I HEREBY CERTIFY that the above and foregoing resolution was passed by the Council of the said City of San Diego, at the time and by the vote, above stated.

FRED W. SICK (SEAL) City Clerk of the City of San Diego, California By AUGUST M. WADSTROM

Deputy.

BE IT RESOLVED by the Council of the City of San Diego, as follows: The verbal request of Alfred May and Walter Church, representing the Uptown Council, for a reduced license to show the Lakeside Rodeo at Monroe Field on August 3 and 4, instead of the circus license fee required for said showing by the license bureau, is hereby referred to the City Manager and City Attorney.

RESOLUTION NO. 71772
ALLEY IN BLOCK 27, RESUBDIVISION OF BLOCKS K AND L, TERALTA.
WHEREAS, the Council of the City of San Diego proposes to adopt a resolution of intention under the Improvement Act of 1911, Stat. 1911, p. 730, and amendments thereto, for the grading, paving and otherwise improving of the ALLEY IN BLOCK 27, RESUBDIVISION OF BLOCKS K AND L, TERALTA, between the north line of Orange Avenue and the south line of El Cajon Boulevard, in the City of San Diego, California; and

WHEREAS, the Council of the City of San Diego, pursuant to the authority vested in them by the provisions of the Improvement Act of 1911, and amendments thereto, will invite sealed proposals or bids for doing all of the work hereinbefore described, within said

above described limits; NOW, THEREFORE,

BE IT RESOLVED by the Council of the City of San Diego, as follows: That in connection with said work and in accordance with the provisions of Art. XII of the Charter of the City of San Diego, this Council does hereby ascertain and declare that the prevailing rate of per diem wages paid by private employers in the City of San Diego for the same quality of service for a day of eight (8) hours for each craft, laborer, type of workman or mechanic needed to execute said work is as follows:

orkman or mechanic needed to execute said		•
A	Per 8 hour day	Per hour
Asphalt raker	\$ 5.00	\$0.625
Asphalt spreader	5.00	0.625
Auto mechanic	6.00	0.75
Backfill machine operator	6.00	0.75
Blacksmith	6.00	0.75
B l ademan	6.00	0.75
Bricklayer	12.00	1.50
Bricklayer tender	₹.00	0.875
Bulldozer operator	6.00	0.75
Bulldozer operator over 50 HP	10.00	1.25
Carpenter	. 8.00	1.00
Caulker	6.00	0.75
Cement finisher	10.00	1.25
Clerk	6.00 {	0.75
Compressor operator.	10.00	1.25
Concrete mixerman	7.00	0.875
Concrete spreader	5.00	0.625
Concrete tamper	5.00	0.625
Crane operator	9.00	1.125
Driller	7.00	0.875
Drill sharpener	6.00	0.75
Electrician	10.00	1 25
Engineer, hoisting	10.00	1.25
Engineer, asphalt plant	10.00	1.25
Finish machine operator	6.00	0.75
Form setter	6.00	0.75
Jackhammer man	7.00	0.875
Kettleman, asphalt or lead	6.00	0.75
Laborer, common	5.00	0.625
Materialman	6.00	0.75
Pipelayer	6.00	0.75
Plumber	10.00	1.25
Powderman	6.00	0.75
Pumpman	6.00	0.75
Reinforcing steel worker	10.00	1.25
Road grader operator	6.00.	0.75
Roller operator	10.00	1.25
Shovel operator, 1 yard and over	10.00	1.25
Shovel operator, less than 1 yard	8.00	1.00
Shovel fireman and watchman	. 7.00	0.875
Shovel oiler	6.00	0.75
Teamster	5.00	9.625
Tractor operator, over 50 HP	10.00	1.25
Tractor operator, 50 HP and under	6.00	0.75
Time keeper	6.00	0.75
Trenching machine operator	10.00	1.25
Truck driver, 15,500 lbs and under	5.44	ō.68
Truck driver, over 15,500 lbs	6.00	0:75
Watchman	5.00	0.625
Welder	11.00	1.375
Skilled labor not above listed	8.00	1.00
Tanal helidama daaladdaa Gaadaaa aad Ga	A	

Legal holidays, including Sundays and Saturdays where crafts work a five day week, and other overtime when permitted by law, to be paid for at the rate of time and one half. The foregoing schedule of prevailing rates of per diem wages and rates for overtime and legal holidays, is based, unless otherwise specified, upon a working day of eight hours. In the event that laborers, workmen and mechanics are employed less than eight hours per day, or other basis specified, the per diem wages shall be deemed to be that fraction of the foregoing rates that the number of hours of employment bears to eight hours, or other basis specified.

Passed and adopted by the said Council of the said City of San Diego. California. this 9th day of July, 1940, by the following vote, to-wit:

YEAS-Councilmen: Simpson, Weggenman, Housh, Flowers and Mayor Benbough

NAYS-Councilmen: None

(SEAL)

ABSENT@Councilmen: Fish and Knox

ATTEST: P.J.BENBOUGH Mayor of the City of San Diego, California FRED W. SICK City Clerk of the City of San Diego, California By AUGUST M. WADSTROM

Deputy. I HEREBY CERTIFY that the above and foregoing resolution was passed by the Council of the said City of San Diego, at the time and by the vote, above stated. FRED W. SICK

City Clerk of the City of San Diego, California (SEAL)

By AUGUST M. WADSTROM

WHEREAS, the Council of the City of San Diego proposes to adopt a resolution of intention under the Improvement Act of 1911, Stat. 1911, p. 730, and amendments thereto, for the grading, paving and curbing of 36TH STREET, between the north line of Adams Avenue and the southwesterly line of East Mountain View Drive, in the City of San Diego, California; and

WHEREAS, the Council of the City of San Diego, pursuant to the authority vested in them by the provisions of the Improvement Act of 1911, and amendments thereto, will invite sealed proposals or bids for doing all of the work hereinbefore described, within said above described limits; NOW, THEREFORE,

BE IT RESOLVED by the Council of the City of San Diego, as follows:

That in connection with said work and in accordance with the provisions of Art.

XII of the Charter of the City of San Diego, this Council does hereby ascertain and declare that the prevailing rate of per diem wages paid by private employers in the City of San Diego for the same quality of service for a day of eight (8) hours for each craft, laborer, type of workman or mechanic needed to execute said work is as follows:

	Pe	r 8 hour day		Per hour
Asphalt raker		\$ 5.00		\$0.625
Asphalt spreader		5.00		0.625
Auto mechanic		∉6 . 00		0.75
Backfill machine operator		6.00		0.75
Blacksmith		6.00		0175
Blademan	•	6.00		0.75
Bricklayer		12.00		1.50
Bricklayer tender	•	7.00		0.875
Bulldozer operator		6.00		0.75
Bulldozer operator over 50 HP		10.00		1.25
Carpenter		8.00		1.00
Caulker		6.00		0.75
Cement finisher		10.00		1.25
Clerk		6.00		0.75
Compressor operator		10.00		1.25
Concrete mixerman		7.00		0.875
Concrete spreader		5.00		0.625
Concrete tamper		5.00		0.625
<u>-</u>		0.00		1.125
Crane operator . Driller		9.00 7.00		0.875
Drill sharpener		6.00		0.075
Electrician		10.00		0.75 1.25
Engineer, hoisting	•	10.00		1.25
Engineer, asphalt plant		10.00		1.25
Finish machine operator		6.00		0.75
Form setter		6.00		0.75
Jackhammer man		7.00		0.875
Kettleman, asphalt or lead		6.00		0.75
Laborer, common	•	5.00		0.625
Materialman		6.00		0.75
Pipelayer		6.00		0.75
Plumber		10.00	•	1.25
Powderman		6.00		0.75
Pumpman		6.00	,	0.75
Reinforcing steel worker	•	10.00		1.25
Road grader operator	,	6.00		0.75
Roller operator	,	10.00		1.25
Shovel operator, 1 yard and over	· ·	10.00	,	1.25
Shovel operator, less than 1 yard		8.00		1.00
Shovel fireman and watchman		7.00		0.875
Shovel oiler		6.00		0.75
Teamster		5.00		0.625
Tractor operator, over 50 HP		10.00		1.25
Tractor operator, 50 HP and under		6.00		0.75
Time keeper		6.00		0.75
Trenching machine operator	•	10.00	-	1.25
Truck driver, 15,500 lbs and under		5.44		ō.68
Truck driver, over 15,500 lbs		6.00		0.75
Watchman		5.00		0.625
Welder		11.00		1.375
Skilled labor not above listed		8.00 .		1.00
Legal holidays, including Sundays and	Saturdays	where crafts	work	a five d

Legal holidays, including Sundays and Saturdays where crafts work a five day week, and other overtime when permitted by law, to be paid for at the rate of time and one half.

The foregoing schedule of prevailing rates of per diem wages and rates for overtime and legal holidays, is based, unless otherwise specified, upon a working day of eight hours. In the event that laborers, workmen and mechanics are employed less than eight hours per day, or other basis specified, the per diem wages shall be deemed to be that fraction of the foregoing rates that the number of hours of employment bears to eight hours, or other basis specified.

Passed and adopted by the said Council of the said City of San Diego, California, this 9th day of July, 1940, by the following vote, to-wit: YEAS-Councilmen: Simpson, Weggenman, Housh, Flowers and Mayor Benbough

NAYS-Councilmen: None ABSENT-Councilmen: Fish and Knox

ATTEST: P.J.BENBOUGH
Mayor of the City of San Diego, California

FRED W. SICK City Clerk of the City of San Diego, California

(SEAL)

City Clerk of the City of San Diego, Califo

By AUGUST M. WADSTROM

Deputy.

I HEREBY CERTIFY that the above and foregoing resolution was passed by the Council of the said City of San Diego, at the time and by the vote, above stated.

FRED W. SICK

(SEAL) City Clerk of the City of San Diego, California
By AUGUST M. WADSTROM

Deputy.

WHEREAS, the agreement for the employment of Mr. Phil D. Swing as Special Water Counsel, as provided for in the City Charter, expired on the 30th day of June, 1940, and there is immediate need for the services of such Special Water Counsel who is familiar with all phases of the water problems of the City, its water legislation and pending water litigation, and one who will aid and assist the City Attorney and the office of Hydraulic Engineer in all legal matters concerning and having to do with the conservation, distribution, development and acquiring the water for and by The City of San Diego, including the trial of the case of Coronado Water Company vs. The City of San Diego, et al.; and

WHEREAS, the City Attorney has recommended the reappointment of Mr. Phil D. Swing to such position for the fiscal year commencing on the 1st day of July, 1940, at the rate of \$300.00 per month, which amount shall include the conduct of the trial of the case, entitled, The City of Coronado vs. The City of San Diego, et al. and the appeal thereof; plus \$25.00 per day for each and every day spent in Court in the actual trial of a case or cases for the City having to do with city water litigation (except the Coronado case), and plus such necessary expenses as may be incurred by such counsel while engaged in the actual trial of cases outside the County of San Diego, same to be paid out of the Special Water Counsel Fund made available for that purpose; NOW, THEREFORE,

BE IT RESOLVED by the Council of the City of San Diego, as follows:

That Phil D. Swing be, and he is hereby retained and employed by the City of San Diego for the fiscal year 1940-1941, to do and perform all things required of him as such Special Water Counsel, as provided in the City Charter, and that he be paid for such services at the rate of \$300.00 per month; the above compensation to include the appeal of the case, entitled, The City of Coronado v. The City of San Diego, et al., now pending in the Supreme Court of the State of California, plus \$25.00 per day for each and every day Mr. Swing is actually engaged in Court in the trial of any other case or cases for and on behalf of the City of San Diego, and plus his necessary expenses in the trial of cases outside of the County of San Diego.

BE IT FURTHER RESOLVED that the City Manager be, and he is hereby authorized and

empowered to enter into an agreement with Mr. Swing, pursuant to this resolution.

Approved as to form by: H.B.DANIEL Passed and adopted by the said Council of the said City of San Diego, California,

this 9th day of July, 1940, by the following vote, to-wit:

YEAS-Councilmen: Simpson, Weggenman, Housh, Flowers and Mayor Benbough

NAYS-Councilmen: None

ABSENT-Councilmen: Fish and Knox

ATTEST: P.J.BENBOUGH Mayor of the City of San Diego, California FRED W. SICK City Clerk of the City of San Diego, California By AUGUST M. WADSTROM

(SEAL)

Deputy. I HEREBY CERTIFY that the above and foregoing resolution was passed by the Council of the said City of San Diego, at the time and by the vote, above stated. FRED W. SICK

(SEAL)

City Clerk of the City of San Diego, California By AUGUST M. WADSTROM

Deputy:

RESOLUTION NO. 71775

BE IT RESOLVED by the Council of the City of San Diego, as follows:

WHEREAS, pursuant to Section 107 of the Charter of the City of San Diego, and
Section 12.01 of Ordinance No. 258 (New Series) of the ordinances of said City, as amended, which said ordinance is commonly known and referred to as the Administrative Code, the City Council is required from time to time to determine the officers and employees of the City who shall give bonds for the faithful performance of their duties, and to fix the amount of such bonds; NOW, THEREFORE,

BE IT RESOLVED by the Council of the City of San Diego, as follows: That in addition to the officers and employees mentioned in Resolution No. 67722, and until the further action of this Council, the following named officers and employees of The City of San Diego shall give bonds for the faithful performance of their duties in the penal sums set opposite the titles of said officers and employees, to-wit:

Manager of Golf Course Amount of bond \$2000.00 1

Approved as to form: H.B.DANIEL

APPROVED JUL 8 1940 F.A.RHODES, City Manager

RESOLUTION NO. 71776

BE IT RESOLVED by the Council of the City of San Diego, as follows: That the City Manager of said City be, and he is hereby authorized and empowered to enter into a contract with Leslie S. Everts and Carl M. Esenoff for an audit of the books of the City of San Diego for the period ending June 30, 1940, at a cost to the City of not to exceed the sum of \$1,700.00.

RESOLUTION NO. 71777

BE IT RESOLVED by the Council of the City of San Diego, as follows: That the Mayor of the City of SanDiego and the City Clerk of the City of San Diego be, and they are hereby authorized and directed to execute for and on behalf of, and as the act and deed of the City of San Diego, a municipal corporation in the County of San Diego, State of California, an indenture of deed granting and conveying to the United States of America all that real property situated in the City of San Diego, County of San Diego, State of California, bounded and described as follows, to-wit:

PARCEL NO. 1: Beginning at a point on the southerly line of Broadway distant 400 feet southeasterly from the U.S. Bulkhead Line, as said U.S. Bulkhead Line is now established for the Bay of San Diego, said point being the northeasterly corner of Block 14, according to Municipal Tidelands Subdivision Tract No. 1, filed in the office of the City Clerk of the City of San Diego, California, and numbered Document No. 100007; thence south 89° 58' 20" east along the southerlygline of Broadway to a point distant 680.16 feet southeasterly from the said U.S.Bulkhead Line; thence southwesterly on a line parallel to and distant 680.16 feet southeasterly from the said U.S.Bulkhead Line to a point distant 300.82 feet southwesterly from the southerly line of Broadway; thence northwesterly on a line parallel to and distant 300.82 feet southwesterly from the southerly line of Broadway to a point distant 400 feet southeasterly from the said U.S.Bulkhead Line; thence northeasterly on a line parallel to and distant 400 feet southeasterly from the said U.S.Bulkhead Line, a distance of 300.82 feet, more or less, to the point or place of beginning, containing 1.93475 acres of tidelands; excepting and reserving therefrom (a) the area held and occupied by the Sunset Sea Food Company under a lease that expires on July 20, 1951; and (b) the area held and occupied by the Star and Crescent Oil Company under a lease that expires April 30, 1942; PROVIDED, That the areas held under

said leases, upon expiration of the terms thereof, automatically become the property of the United States in fee simple.

PARCEL NO. 2:

PARCEL "A".

Beginning at the point of intersection of a line parallel to and distant 200 feet southeasterly from the U.S.Bulkhead Line, as said U.S.Bulkhead Line is now established for the Bay of San Diego, with a line parallel to and distant 375.82 feet southeasterly from the southerly line of Broadway; thence southeasterly on a line parallel to and distant 375.82 feet southwesterly from the southerly line of Broadway to a point distant 500 feet southeasterly from the said U.S.Bulkhead Line; thence southwesterly on a line parallel to and distant 500 feet southeasterly from the said U.S.Bulkhead Line to a point distant 675.75 feet southwesterly from the southerly line of Broadway; thence northwesterly on a line parallel to and dis tant 675.75 feet southwesterly from the southerly line of Broadway to a point distant 200 feet southeasterly from the said U.S.Bulkhead Line; thence northeasterly on a line parallel to and distant 200 feet southeasterly from the said U.S.Bulkhead Line to the point or place of beginning, containing 2.0656 acres of tidelands; excepting and reserving therefrom the area held and occupied by The Union Ice Company under a lease that expires on September 23, 1941; PROVIDED, That the area held under said lease, upon the expiration of the term thereof, automatically becomes the property of the United States in fee simple.

PARCEL NO. 3: Beginning at the point of intersection of a line parallel to and distant 400 feet southeasterly from the U.S.Bulkhead Line, as said U.S.Bulkhead Line is now established for the Bay of San Diego, with a line parallel to and distant 750.75 feet southwesterly from the southerly line of Broadway; thence southeasterly on a line parallel to and distant 750.75 feet southwesterly from the southerly line of Broadway to a point distant 500 feet southeast erly from the said U.S.Bulkhead Line; thence southwesterly on a line parallel to and distant 500 feet southeasterly from the said U.S.Bulkhead Line to a point distant 1050.90 feet south westerly from the southerly line of Broadway; thence southeasterly on a line parallel to and distant 1050.90 feet southwesterly from the southerly line of Broadway to a point distant 680.16 feet southeasterly from the said U.S.Bulkhead Line; thence southwesterly on a line parallel to and distant 680.16 feet southeasterly from the said U.S.Bulkhead Line to a point distant 1250.50 feet southwesterly from the southerly line of Broadway, said point being the point of tangency of a curve concave to the northwest and having a radius of 150 feet; thence southwesterly along the arc of said curve an arc distance of 235.62 feet to a point of tangency with a line parallel to and distant 1400.50 feet southwesterly from the southerly line of Broadway; thence northwesterly on a line parallel to and distant 1400.50 feet from the southerly line of Broadway a distance of 164.57 feet to a point of curve, said curve being concave to the northeast and having a radius of 150 feet; thence northwesterly along the arc of said curve an arc distance of 183.19 feet; thence tangent to said curve north 19° 59' 50" west a distance of 72.01 feet to a point, said point being 200 feet southeasterly from the said U.S.Bulkhead Line; thence northeasterly on a line parallel to and distant 200 feet southeasterly from the said U.S.Bulkhead Line to a point distant 1050.90 feet southwesterly from the southerly line of Broadway; thence southeasterly on a line parallel to and distant 1050.90 feet southwesterly from the southerly line of Broadway to a point distant 400 feet southeast erly from the said U.S.Bulkhead Line; thence northeasterly on a line parallel to and distant 400 feet southeasterly from the said U.S.Bulkhead Line to the point or place of beginning, containing 4.2625 acres of land; excepting and reserving therefrom (a) the area held and occupied by the Arrowhead Puritas Distributors, Incorporated, under a lease that expires on February 28, 1947; and (b) the area held and occupied by the General Petroleum Corporation under a lease that expires on March 31, 1948; PROVIDED, That the areas held under said leases, upon the expiration of the terms thereof, automatically become the property of the United States in fee simple.

PARCEL NO. 4: Beginning at the point of intersection of the U.S.Bulkhead Line, as said Bulkhead Line is now established for the Bay of San Diego, with the westerly prolongation of the southerly line of Broadway; thence south 0° 01' 40" west along the said U.S.Bulkhead Line a distance of 450.76 feet to the true point or place of beginning; thence continuing south 0° 01' 40" west along the said U.S.Bulkhead Line a distance of 130 feet to a point; thence north 899 58' 20" west at right angles to the said U.S.Bulkhead Line a distance of 60 feet to a point; thence north 0° 01' 40" east at right angles to the last described course a distance of 60 feet to a point; thence north 89° 58'20" west at right angles to the last described course a distance of 940 feet to a point on the U.S.Pierhead Line, as said U.S.Pierhead Line is now established for the Bay of San Diego; thence north 0° 01' 40" east along the said U.S.Pierhead Line a distance of 120 feet to a point; thence south 89° 58' 20" east at right angles to the said U.S.Pierhead Line a distance of 940 feet to a point; thence south 0° 01' 40" west at right angles to the last described course a distance of 50 feet to a point; thence south 89° 58° 20" east at right angles to the last described course, a distance of 60 feet to the true point or place of beginning, containing 120,600 square feet, or 2.7686 acres, of bay area.

RESERVING, HOWEVER, to The City of San Diego perpetual easements for the laying and

maintaining of underground public utilities, such as sewers, drains, water mains, gas, electric and power lines across any and all of said parcels wherever necessary or convenient.

IN EXCHANGE for the conveyance and reconveyance by the United States of America to the City of San Diego of the following described lots or parcels of land situate in The City of San Diego, to-wit:

That portion of the Marine Corps Base, San Diego, California, described as follows: Beginning at the intersection of the southeasterly line of Sutherland Street with the Mean High Tide Line of the Bay of San Diego, as said Mean High Tide Line was established by that certain Superior Court Action numbered 35473; thence southwesterly along the southwesterly prolongation of the southeasterly line of Sutherland Street, a distance of 748.13 feet to the true point or place of beginning; thence south 60° 35' 13" east a distance of 760.24 feet, more or less, to a point, said point being on the southwesterly prolongation of the southeasterly line of Harasthy Street; thence southwesterly along the southwesterly prolongation of the southeasterly line of Harasthy Street to an intersection with the combined pierhead and bulkhead line of the Bay of San Diego, as said combined pierhead and bulkhead line is now established or may hereafter be established for the Bay of San Diego; thence west erly along the said combined pierhead and bulkhead line, as now established or may hereafter be established, to an intersection with the southwesterly prolongation of the southeasterly line of Sutherland Street; thence northeasterly along the southwesterly prolongation of the southeasterly line of Sutherland Street to the true point or place of beginning, containing 61.722 acres, more or less, of tidelands.

PARCEL "B".

A triangular strip of land embraced within the Naval Supply Depot, San Diego, Cali-

fornia, bounded and described as follows:

Beginning at the point of intersection of a line parallel to and distant 680.16 feet southeasterly from the U.S.Bulkhead Line, as said U.S.Bulkhead Line is now established for the Bay of San Diego, with a line parallel to and distant 375.82 feet southwesterly from the southerly line of Broadway; thence southeasterly on a line parallel to and distant 375.82 feet southwesterly from the southerly line of Broadway to an intersection with the Mean High Tide Line of the Bay of San Diego, as said Mean High Tide Line was established by that certain Superior Court Action numbered 35473; thence southwesterly following along the said Mean High

Tide Line to an intersection with alline drawn parallel to and distant 680.16 feet southeasterly from the said U.S.Bulkhead Line; thence northeasterly on a line parallel to and distant 680.16 feet southeasterly from the said U.S.Bulkhead Line to the point or place of beginning, containing 619 square feet of land.

All that portion of the United States Government property, being a portion of the United States Naval Training Station property, contiguous to Rosecrans Street (formerly Main Street), and Lytton Street (formerly 38th Street), between Lytton Street and Lowell Street, in The City of San Diego, California, being all that portion of the southeasterly 20.00 feet of Rosecrans Street closed to public use by Resolution No. 25281 of the Common Council of the City of San Diego, February 18, 1920, and a portion of Lot 11, Block 311, Subdivision of Pueblo Lot 209 for Mannasse and Schiller, according to the map thereof No. 275, on file in the office of the County Recorder of San Diego County, California, described as follows:

Part 1. All that portion of the southeasterly 20.00 feet of said Rosecrans Street, closed to public use more particularly described as follows: The northwesterly 10.50 feet

closed to public use, more particularly described as follows: The northwesterly 10.50 feet of the southeasterly 20.00 feet of said Rosecrans Street, closed to public use, between the southwesterly line of Lytton Street and the northeasterly line of Lowell Street, containing 72,975 square feet, or 1.68 acres, more or less.

Part 2. All that portion of said Lot 11, Block 311, Subdivision of Pueblo Lot 209 for Mannasse and Schiller, together with a portion of said southeasterly 20.00 feet of Rosecrans Street, closed to public use, lying northwesterly from and contiguous to said Lot 11,

bounded and described as follows:

PARCEL "C".

Beginning at the most northerly corner of said Lot 11, as shown on said Map 275; thence northwesterly along the northwesterly prolongation of the northeasterly line of said Lot 11, being also along the southwesterly line of Lytton Street, a distance of 9.50 feet to a line parallel to and distant 10.50 feet southeasterly from the southeasterly line of Rose-crans Street; thence southwesterly along said parallel line a distance of 30.98 feet to the beginning of a tangent curve concaved southerly and having a radius of 33.50 feet; thence northeasterly along the arc of said curve a distance of 25.87 feet to a point on the northwesterly line of said Lot 11 distant thereon 7.63 feet southwesterly from the most northerly corner of said Lot 11; thence continuing northeasterly and easterly along the arc of said curve a distance of 13.72 feet to a point on the northeasterly line of said Lot 11, said point thereon 11.29 feet southwesterly from the most northerly corner of said Lot 11, said point being also on the southwesterly line of Lytton Street; thence northwesterly along the northeasterly line of said Lot 11, being also along the southwesterly line of said Lytton Street, a distance of 11.29 feet to the point or place of beginning; containing 177.80 square feet, or 0.004 acre, more or less.

PARCEL "D".

That portion of the Marine Corps Base, San Diego, California, lying to the north of the south side of Water Street extended easterly from Wright Street bounded and described as follows:

Beginning at a point designated by a concrete monument set by Mean High Tide Line Survey, Superior Court Map (35473), said monument being located on the southerly line of Water Street at the intersection of Wright Street and Water Street, thence following the Mean High Tide Line from Wright Street to a point located on the easterly line of Harasthy Street; thence S. 28° 49° 59" W. a distance of 136.56 feet to a point on the southerly line of Water Street, thence N. 31° 16° 10" W. a distance of 1930.00 feet to the point of beginning, containing an area of 4.25 acres, more or less.

PARCEL "E".

That portion of the Marine Corps Base, San Diego, California, embraced within

Pueblo Lots 320 and 321 of the Pueblo Lands of San Diego, according to the map thereof made

by James Pascoe, being Miscellaneous Map No. 36, on file in the office of the County Recorder

of San Diego County, California, bounded and described as follows:

Beginning at a point on the northeasterly line of Pueblo Lot 321 distant 79.76 feet southeasterly from the most northerly corner of said Pueblo Lot 321, said point being the intersection with the southeasterly line of Barnett Avenue; thence S. 53° 56' 40" E. along the northeasterly line of said Pueblo Lot 321, a distance of 267.84 feet to a point; thence N. 60° 44' 10" W. a distance of 171.67 feet to the beinning of a tangent curve, concave southerly, having a radius of 300 feet; thence northwesterly and westerly along the arc of said curve a distance of 237.76 feet to an intersection with the southeasterly line of said Barnett Avenue; thence No. 73° 51' 20" N. along the southeasterly line of said Barnett Avenue a distance of 170.00 feet to the point or place of beginning, containing an area of 0.25 of an acre, more or less.

RESERVING, HOWEVER, to The United States of America, perpetual easements for the laying and maintaining of underground public utilities, such as sewers, drains, water mains, gas, electric and power lines across any and all of said lands, wherever necessary or conven-

ient.

Said grant and conveyance was authorized and approved by vote of a majority of electors of said The City of San Diego, voting on the question of authorizing and approving said grant, at the regular Municipal Election held in said City on the 25th day of April, 1939, pursuant to the authorization of that certain Act of the Legislature of the State of California, entitled, "An Act authorizing and empowering any municipal corporation to which tidelands and submerged lands, situated within the limits thereof, have been, or may hereafter be granted by the State of California, to grant all or any portion of such lands to the United States for public or governmental (including military or naval) purposes, and validating and confirming grants of such lands made by such municipal corporations to the United States," approved June 14, 1929, in Stats. 1929, Chap. 808; and pursuant to the authorization of that certain Act of the Legislature of the State of California, entitled, "An Act to make available for the use of the United States government suitable places in this state for the public defense or customs and immigration offices, and for that purpose authorizing any county, city and county, municipal corporation now or hereafter organized to incur indebtedness, issue negotiable bonds, levy taxes to pay the principal and interest thereof, acquire by condemnation or otherwise land within the state whether within or without such county, city and county or municipal corporation, and in consideration of the benefits to be derived therefrom by such county, city and county or municipal corporation to convey the same to the United States; conferring on such counties, city and county and municipal corporations the power of eminent domain for the purposes of this act, and providing the procedure therefor; granting the consent of the state to such conveyance and ceding exclusive jurisdiction to the United States over the lands so conveyed," approved May 27, 1921 (Stats. 1921, Chap. 459, as amended). Approved as to form by: H.B.DANIEL

Passed and adopted by the said Council of the said City of San Diego, California, this 9th day of July, 1940, by the following vote, to-wit:

YEAS-Councilmen: Simpson, Weggenman, Housh, Flowers and Mayor Benbough

NAYS-Councilmen: None

ABSENT-Councilmen: Elowers and Knox

ATTEST: P.J.BENBOUGH
Mayor of the City of San Diego, California
FRED W. SICK
City Clerk of the City of San Diego, California
By AUGUST M. WADSTROM

220

I HEREBY CERTIFY that the above and foregoing resolution was passed by the Council of the said City of San Diego, at the time and by the vote, above stated.

(SEAL)

FRED W. SICK
City Clerk of the City of San Diego, California
By AUGUST M. WADSTROM
Deputy.

RESOLUTION NO. 71778

BE IT RESOLVED by the Council of the City of San Diego, as follows:

That the Mayor of the City of San Diego and the City Clerk of the City of San Diego be, and they are hereby authorized and directed to execute for and on behalf of, and as the act and deed of the City of San Diego, a municipal corporation in the County of San Diego, State of California, an indenture of deed granting and conveying to the United States of America all that real property situated in the City of San Diego, County of San Diego, State of California, bounded and described as follows, to-wit:

A strip of Municipal tidelands 430.48 feet in width lying northerly of and adjacent to the northerly line of the U.S.Destroyer Base, more particularly described as follows: Beginning at Station 300 on the U.S.Bulkhead Line, as said bulkhead line is now established for the Bay of San Diego; thence due east a distance of 85.61 feet to the true point or place of beginning, said point being on the northerly boundary line of the U.S. Destroyer Base; thence north 0° 32' 40" west on a line parallel to and distant 25 feet easterly from the southerly prolongation of the easterly line of 28th Street, a distance of 430.50 feet to a point; thence due east on a line parallel to and distant 430.48 feet northerly from the existing northerly boundary of the U.S.Destroyer Base a distance of 1108.14 feet to a point on a curve concave to the northeast and having a radius of 1550 feet, the center of which bears north 27° 23' 49" east; thence southeasterly along the arc of said curve an arc distance of 75.55 feet to a point; thence south 65° 23' 45" east a distance of 79.27 feet to the point of beginning of a 1450 foot radius curve concave to the southwest, the center of which bears south 24° 36' 15" west; thence southeasterly along the arc of said curve an arc distance of 371.63 feet to a point; thence south 50° 42' 40" east on a line parallel to and distant 150 feet southwesterly from the center line of the Atchison, Topeka & Santa Fe Rail way to an intersection with the Mean High Tide Line of the Bay of San Diego, as said Mean High Tide Line was established by that certain Court Action No. 35473; thence along said Mean High Tide Line south 19° 17' 10" east a distance of 19.20 feet to a point; thence south 68° 33' 30" west a distance of 29.89 feet to a point; thence south 1° 15' 25" east a distance of 41.99 feet to an intersection with the northerly boundary line of the said U.S.Destroyer Base; thence due west along the said northerly boundary line of the U.S.Destroyer Base a distance of 1656.78 feet to the true point or place of beginning, containing 632,180 square feet, or

RESERVING, HOWEVER, to the City of San Diego perpetual easements for the laying and maintaining of underground public utilities, such as sewers, drains, water mains, gas, electric and power lines across any and all of said parcels wherever necessary or convenient.

Said grant and conveyance was authorized and approved by vote of a majority of electors of said The City of San Diego, voting on the question of authorizing and approving said grant at the Special Municipal Election held in said City on the 28th day of March, 1939 pursuant to the authorization of that certain Act of the Legislature of the State of Califor nia, entitled, "An Act authorizing and empowering any municipal corporation to which tidelands and submerged lands, situated within the limits thereof, have been, or may hereafter be granted by the State of California, to grant all or any portion of such lands to the United States for public or governmental (including military or naval) purposes, and validating and confirming grants of such lands made by such municipal corporations to the United States," approved June 14, 1929, in Stats. 1929, Chap. 808; and pursuant to the authorization of that certain Act of the Legislature of the State of California, entitled, "An Act to make available for the use of the United States government suitable places in this state for the public defense or customs and immigration offices, and for that purpose authorizing any county, city and county, municipal corporation now or hereafter organized to incur indebtedness, issue negotiable bonds, levy taxes to pay the principal and interest thereof, acquire by condemnation or otherwise land within the state whether within or without such county, city and county or municipal corporation, and in consideration of the benefits to be derived therefrom by such county, city and county or municipal corporation to convey the same to the United States; conferring on such counties, city and county and municipal corporations the power of eminent domain for the purposes of this act, and providing the procedure therefor; granting the consent of the state to such conveyance and ceding exclusive jurisdiction to the United States over the lands so conveyed," approved May 27, 1921 (Stats. 1921, Chap. 459, as amended).

Said property above described to be granted to the United States Government in exchange for the conveyance to the City of San Diego by the United States Government of that portion of the Naval Destroyer Base, San Diego, California, described as follows:

Part 1.
Beginning at a point on the southerly line of partition Lot No. 12 of Pueblo Lot
No. 1166 distant thereon S. 89° 58' 15" W. 279.7 feet from the southeasterly corner of said
Lot No. 12 which said corner is also the northeasterly corner of Lot No. 13 and running thence
S. 89° 58' 15" W. 100 feet; thence N. 0° 01' 45" W. 245.2 feet to the South line of the right
of way of the Atchison, Topeka and Santa Fe Railway Company; thence along the said South line
of said right of way S. 50° 45' E. 129.2 feet; thence leaving said right of way S. 0° 01' 45"
E. 163.4 feet to the point of beginning, containing 0.47 acre.

Commencing at a point on the North line of Lot No. 13 of a partition of Pueblo Lot 1166 of the Pueblo Lands of San Diego, California, Sl 89° 16' W. 355 feet from the Northeast corner of said Lot 13 and running thence along the North line of said Lot No. 13 S. 89° 16' W. 50 feet; thence S. 0° 52' E. on line parallel with the center line of 32nd Street 140.1 feet to the northerly line of Bay Front Street; thence N. 89° 16' E. along the northerly line of Bay Front Street 50 feet; thence N. 0° 52' W. on a line parallel to the center line of 32nd Street 140.1 feet to the point of beginning; all courses being deflected from an observed meridian. All of the above described parcel being within the boundaries of said Lot 13 and containing 0.16 acre.

Part 3.
Commencing at the Northeast corner of Lot 13, of a partition of Pueblo Lot 1166 of the Pueblo Lands of San Diego, California; thence along the East. boundary line of Pueblo Lot 1166 and the center line of 32nd Street S. 0° 52' E. 170 feet; thence S. 89° 16' W. 330 feet to the point of beginning, said point being situated on the South line of Bay Front Street; thence continuing along said South line of Bay Front Street South 89° 16' West a distance of 92:04 feet to a point; thence South 0° 52' East, a distance of 107.43 feet to the beginning of a tangent curve, concave easterly, having a radius of 700 feet; thence southeasterly along the arc of said curve a distance of 364.95 feet to an intersection with the easterly boundary of the U.S.Destroyer Base; thence North 0° 52' West a distance of 458.64 feet along the said easterly boundary of the U.S.Destroyer Base to the true point or place of beginning, containing approximately 0.73 acre.

RESERVING, HOWEVER, to The United States of America, perpetual easements for the laying and maintaining of underground public utilities, such as sewers, drains, water mains,

gas, electric and power line across any and all of said lands wherever necessary or convenient.

Approved as to form by: H.B.DANIEL

Passed and adopted by the said Council of the said City of San Diego, California, this 9th day of July, 1940, by the following vote, to-wit:

YEAS-Councilmen: Simpson, Weggenman, Housh, Flowers and Mayor Benbough

NAYS-Councilmen: None

ABSENT-Councilmen: Fish and Knox

ATTEST: P.J.BENBOUGH Mayor of the City of San Diego, California FRED W. SICK City Clerk of the City of San Diego, California

(SEAL)

By AUGUST M. WADSTROM I HEREBY CERTIFY that the above and foregoing resolution was passed by the Coun-

cil of the said City of San Diego, at the time and by the vote, above stated.

FRED W. SICK

(SEAL)

City Clerk of the City of San Diego, California By AUGUST M. WADSTROM

Deputy.

 $$\rm R$ E S O L U T I O N NO, 71779 BE IT RESOLVED by the Council of the City of San Diego, as follows: That the Mayor of the City of San Diego and the City Clerk of the City of San Diego be, and they are hereby authorized and directed to execute for and on behalf of, and as the act and deed of the City of San Diego, a municipal corporation in the County of San Diego, State of California, an indenture of deed granting and conveying to the United States of America all that real property situated in the City of San Diego, County of San Diego, State of California, bounded and described as follows, to-wit:

All that portion of Balboa Park, in the City of San Diego, County of San Diego, State of California, located in Pueblo Lots 1136 and 1143 of the Pueblo Lands of the City

of San Diego, particularly bounded and described as follows:

Commencing at the corner common to Pueblo Lots 1143, 1144, 1147 and 1148 of the Pueblo Lands of San Diego, according to the map thereof made by James Pascoe in 1870, a certified copy of which is on file as Miscellaneous Map No. 36, in the office of the County Recorder of San Diego County, California; thence north 0° 01' 40" east along the west line of Pueblo Lot 1143 a distance of 1500.00 feet to a point; thence south 89° 58' 20" east a distance of 1377.50 feet to the southeast corner of that certain tract of land conveyed to the United States of America by the City of San Diego by deed dated September 3rd, 1919, and recorded in Book 867 of Deeds, at page 302, Records of said County Recorder, the TRUE POINT OF COMMENCEMENT, said point being also the northeast corner of that certain tract of land conveyed to the United States of America by the City of San Diego by deed dated February 27th, 1926, and recorded in Book 1332 of Deeds, at page 323, et seq., Records of said County Recorder; thence north 0° 01' 40" east along the east line of said tract of land conveyed to the United States of America by deed dated September 3rd, 1919, a distance of 478.23 feet to a point thereon distant 911.96 feet south 0° 01' 40" west from the northeasterly corner of said tract of land conveyed to the United States of America by deed dated September 3rd,1919; thence south 63° 41' 33" east a distance of 897.87 feet to the point of a tangent curve concaved southwesterly having a radius of 244.72 feet; thence southeasterly along the arc of said curve a distance of 259.84 feet to the point of a compound curve having a radius of 180.00 feet; thence southerly along the arc of said compound curve a distance of 101.00 feet to a point; thence south 29° 17' 40" west, tangent to said compound curve a distance of 156.77 feet to the point of a tangent curve concaved northwesterly having a radius of 500.00 feet; thence southwesterly along the arc of the last described curve a distance of 96.43 feet to a point; thence south 40° 20' 40" west, tangent to the last described curve, a distance of 986.94 feet to the point of a tangent curve concaved northerly having a radius of 200.00 feet; thence westerly along the arc of the last described curve a distance of 257.51 feet to a point; thence north 65° 53' 02" west, tangent to the last described curve, a distance of 229.38 feet to the point of a tangent curve concaved northeasterly having a radius of 200.00 feet; thence northwesterly along the arc of the last described curve a distance of 111.63 feet to a point; thence north 33° 54' 19" west, tangent to the last described curve a distance of 708.53 feet to the point of a tangent curve concaved northeasterly having a radius of 500.00 feet; thence northwesterly along the arc of the last described curve a distance of 87.34 feet to a point; thence north 23° 53' 50" west tangent to the last described curve a distance of 211.99 feet to the southwesterly corner of that certain tract of land leased to the United States of America by the City of San Diego by lease dated August 24th, 1937, and recorded in Book 10 of Leases, at page 38, Records of the City Clerk of The City of San Diego; thence south 62° 58' 10" east along the southwesterly line of said tract of land leased to the United States of America a distance of 391.00 feet to the southeasterly corner thereof; said corner being also the southwesterly corner of that certain tract of land heretofore mentioned and conveyed to the United States of America by said deed dated February 27th, 1926; thence southeasterly, easterly, northeasterly, and northerly along the boundary line of the last mentioned tract of land deeded to the United States of America to the north east corner thereof by the following described courses and distances; South 50° 51' 12" east, a distance of 284.80 feet to the point of a tangent curve, concaved northwesterly having a radius of 90.00 feet; thence southeasterly, easterly and northeasterly along the arc of the last described curve a distance of 191.27 feet to a point; thence north 7° 22' 46" east, tangent to the last described curve a distance of 122.56 feet to a point; thence north 19° 57' 27" east a distance of 190.44 feet to a point; thence north 39° 25' 13" east a distance of 169.23 feet to a point; thence north 0° 01' 40" east a distance of 90.00 feet to the true point of commencement, containing 32.93 acres, more or less.

Said grant and conveyance was authorized and approved by vote of two-thirds of the electors of said The City of San Diego, voting on the question of authorizing and approving said grant at the Special Municipal Election held in said City on the 28th day of March, 1939, pursuant to the authorization of that certain Act of the Legislature of the State of California, entitled, "An Act authorizing municipal corporations to discontinue the use of land for park purposes when the fee thereof is vested in the municipal corporation, and authorizing the sale or other disposition of such lands," approved May 12, 1927 (Stats.1927, page 718); and pursuant to the authorization of that certain Act of the Legislature of the State of California, entitled, "An Act to make available for the use of the United States government suitable places in this state for the public defense or customs and immigration offices, and for that purpose authorizing any county, city and county, municipal corporation now or hereafter organized to incur indebtedness, issue negotiable bonds, levy taxes to pay the principal and interest thereof, acquire by condemnation or otherwise land within the state whether within or without such county, city and county or municipal corporation, and in consideration of the benefits to be derived therefrom by such county, city and county or municipal corporation to convey the same to the United States; conferring on such counties, city and county and municipal corporations the power of eminent domain for the purposes of this act, and providing the procedure therefor; granting the consent of the state to such conveyance and ceding exclusive jurisdiction to the United States over the lands so conveyed," approved May 27, 1921 (Stats. 1921, Chap. 459, as amended).

Approved as to form: H.B.DANIEL

Passed and adopted by the said Council of the said City of San Diego, California, this 9th day of July, 1940, by the following vote, to-wit:

YEAS-Councilmen: Simpson, Weggenman, Housh, Flowers and Mayor Benbough

NAYS-Councilmen: None

ABSENT-Councilmen: Fish and Knox

ATTEST: P.J.BENBOUGH Mayor of the City of San Diego, California

(SEAL)

FRED W. SICK City Clerk of the City of San Diego, California By AUGUST M. WADSTROM

I HEREBY CERTIFY that the above and foregoing resolution was passed by the Council of the said City of San Diego, at the time and by the vote, above stated. FRED W. SICK

(SEAL)

City Clerk of the City of San Diego, California By AUGUST M. WADSTROM

Deputy.

RESOLUTION NO. 71780

BE IT RESOLVED by the Council of the City of San Diego, as follows: That the deed of Myrtle S. Langsett, executed in favor of The City of San Diego, bearing date July 1, 1940, conveying to said City an easement and right of way for sewer purposes through, along and across the north 4 feet of Lot 11, Block L, University Heights, according to Map No. 951 filed in the County Recorder's Office June 1, 1905, be, and the same is hereby accepted on the conditions therein expressed;

And the City Clerk of said City is hereby authorized and directed to file the said deed of record in the office of the County Recorder of San Diego County, California, togeth-

er with a certified copy of this resolution.

RESOLUTION NO. 71781

BE IT RESOLVED by the Council of the City of San Diego, as follows: That the deed of E.A.Sutton and Helen E. Sutton, executed in favor of the City of San Diego, bearing date June 19, 1940, conveying to said City an easement and right of way for street purposes through, along and across portions of Lot 11, Encanto, according to the Map thereof No. 749, filed in the office of the County Recorder of San Diego County, Califor nia, be, and the same is hereby accepted on the conditions therein expressed; and the lands therein conveyed are hereby set aside and dedicated to the public use as and for public streets; and the lands therein designated as PARCEL 1 are hereby named SKYLINE DRIVE; and the lands therein designated as PARCEL 2 are hereby named 66TH STREET:

And the City Clerk of said City is hereby authorized and directed to file the said deed of record in the office of the County Recorder of San Diego County, California, togeth-

er with a certified copy of this resolution.

 $$\rm R\ ESOLVED\ by\ the\ Council\ of\ the\ City\ of\ San\ Diego,\ as\ follows:$ Chief of Police Clifford E. Peterson is hereby commended for his comprehensive annual report for the fiscal year 1939-40 which was made to the City Manager, and is thanked for the copies thereof which he furnished to the members of the Council.

RESOLUTION NO. 71783

BE IT RESOLVED by the Council of the City of San Diego, as follows: The City Attorney is hereby authorized and directed to make an application to the Railroad Commission, for and on behalf of the City of San Diego, for a crossing over the Atchison, Topeka & Santa Fe Railway Company's tracks at Estudillo Street.

RESOLUTION NO. 71784

BE IT RESOLVED by the Council of the City of San Diego, as follows: The following claims, attached to Transmittal No. 46 of the Administration Building

		are hereby approved and allowed:		i i
	Order Number		Net Amount of	Claim. Claim Number
7/1/40	0555	San Diego Janitor Supply	25.44	0507
11	0562	Western Metal Supply Co.	18.21	0508
77	0568	Motor Hardware & Equipment Co.	1.48	0509
11	0569	Hazard Gould & Co.	1.31	0510
11	0575	Southern Equipment & Supply Co.	89.33	0511
11	0583	Electric Supplies Distributing Co.	45.17	0512
17	0585	Klauber Wagenheim Company	27.76	0513
11	0588	S.D.Consolidated Gas & Electric Co.	659.00	0514
17	0589	11 11 11 11	689.95	0515
11	0593	Edward Rohde	23.69	ŏ5 ī 6
' 11	0594	Blake Moffitt & Towne	4.22	0517
17	059 5 =	County Telephone Department	7.30	0518
	0596	City Water Department	231.30	0519
11	0598	County Stores Department	9.45	0520
TT .	o6óo	Hercules Oil Company	48.85	0521
		- ·	\$1.882.46	7
				i i i i i i i i i i i i i i i i i i i

RESOLUTION NO. 71785

BE IT RESOLVED by the Council of the City of San Diego, as follows: The following claims, attached to Transmittal No. 47 of the Administration Building

			, , , , , , , , , , , , , , , , , , , ,	the state of the s	A- 44 (*)
and Grounds	Department,	are hereby approved and allowed:	•	, to	Ĭ
Claim Date	Order Number	?	Net Amount of	Claim Claim Nur	nber
7/8/40	0558	Shell Oil Company	2.18	0522	1-
11	0.564	Caudell & Johnson	2.52	0523	
11	0582	Underwood Elliott Fisher Company	105.12	0524	
11	0584	Southern California Baking Company	5.56	0525	- 1
11	0586	National Sign & Advertising Co.	34.00	0526	
* 11	0587	Western Metal Supply Co.	34.61	0527	
11 ,	0590	Hazard Gould & Co.	77	0528	
11 .	0591	Pacific Lawn Mower Works	9.12	0529	
11	0592	W.P.Fuller & Co.	.26	0530	

7/8/40	0597	Austin Safe & Desk Company Ltd.	10.00	0531
11	0599	County Telephone Department	3. 65	0532
17	0601	San Diego County Garage	3.28	
17	0602	S.D.Consolidated Gas & Electric Company	3.65 3.28 676.51	0533 0534
11	0704	U.S.Post Office	10.00	0535
			\$897.58	

BE IT RESOLVED by the Council of the City of San Diego, as follows:

That the City Manager be, and he is hereby authorized and empowered to make and execute on behalf of the City of San Diego, that certain agreement for assignment of relief workers, dated July 15, 1940, between The City of San Diego and State Relief Administration for the employment of laborers for work in the Park-Mt. Hope Cemetery Department of said City, between the 15th day of July, 1940, and the 31st day of March, 1941, for not more than a total of 80 man-hours of work per day, at the rate of fifty cents (50¢) per man-hour; provided, that under no circumstances shall the City of San Diego be required to pay to the Administration more than the sum of \$150.00 in any thirty-day period during the term of said agreement, which agreement contemplates the maximum payment by said City to the Administration not to exceed the sum of \$1,000.00 during the entire period of said agreement; the work under said agreement to be performed under the supervision of Percy C. Broell, of the Park Department of the City of San Diego.

RESOLVED by the Council of the City of San Diego, as follows:
There is hereby referred to the City Manager the verbal statement of Harry Foster regarding the possibility of conducting a "black out" in San Diego during the American Legion convention. The City Manager is requested to bring in a report to the Council on the feasibility of the plan, for next Tuesday's meeting.

RESOLUTION NO. 71788

WHEREAS, the Commandant of the 11th Naval District has advised this Council of the existence of a present and immediate need for upwards of a thousand additional housing units in San Diego to provide for the requirements of the enlisted personnel of the Navy, whose in comes are not sufficient to enable them to secure decent or adequate housing facilities in San Diego; and

WHEREAS, said Commandant suggests that these additional housing units be built either by local housing authorities, the U.S.HAA., or directly by the Navy Department with

funds allocated to it from U.S.H.A.; and

WHEREAS, the Council Committee and the Citizens' Committee on Housing have been carefully studying the entire housing situation for some weeks, including the needs of the Navy, and feel that a low-cost program can and should be undertaken by local private capital to replace sub-standard dwellings, and provide housing for workers in the low-income brackets, but that it would be difficult if not impossible to finance by private capital a large number of low rental housing units exclusively for the use of the Navy personnel because of the fluctuating and uncertain character of such tenancies; and

WHEREAS, it is the desire of the 11th Naval District that such additional housing units for its personnel be concentrated in two areas, one adjacent to the Destroyer Base and

another adjacent to the Marine Base; and

WHEREAS, the City Council and Said Committees desire in every way legally possible to co-pperate with the Navy Department and aid it in solving its housing problem; NOW, THERE-FORE,

BE IT RESOLVED by the Council of the City of San Diego, as follows:

That of the three foregoing alternatives suggested by the Commandant of the 11th
Naval District, the Council does hereby choose as most feasible and therefore recommends the
alternative that the Navy secure an allotment of funds from the U.S.H.A., for the purpose of
itself constructing such number of low-cost housing units as may be required by it exclusive
ly for the housing of Navy personnel in San Diego, whose incomes are insufficient to enable
them to secure adequate and decent living quarters under present conditions.

BE IT FURTHER RESOLVED that the City Clerk be, and he is hereby directed to transmit a certified copy of this resolution to the Commandant of the 11th Naval District.

Approved as to form by: H.B.DANIEL

Passed and adopted by the said Council of the said City of San Diego, this 9th day of July, 1940, by the following vote, to-wit:

YEAS-Councilmen: Simpson, Weggenman, Housh, Flowers and Mayor Benbough

NAYS-Councilmen: None

ABSENT-Councilmen: Fish and Knox

ATTEST: P.J.BENBOUGH
Mayor of the City of San Diego, California
FRED W. SICK
City Clerk of the City of San Diego, Californi

(SEAL)

City Clerk of the City of San Diego, California
By AUGUST M. WADSTROM

I HEREBY CERTIFY that the above and foregoing resolution was passed by the Council of the said City of San Diego, at the time and by the vote, above stated.

FRED W. SICK

(SEAL)

City Clerk of the City of San Diego, California
By AUGUST M. WADSTROM

Deputy.

I HEREBY CERTIFY that the above and foregoing is a full, true and correct copy of Resolutions Nos. 71744 to 71788 inclusive of the Resolutions of the City of San Diego, California, as passed and adopted by the Council of said City on the 9th day of July, 1940.

FRED W. SICK

City Clerk of the City of San Diego, California

By <u>Helen in Willing</u> Deputy

BE IT RESOLVED by the Council of the City of San Diego, as follows: Permission is hereby granted to Electrical Products Corporation, 1702 Kettner Blvd. by Jack Graham, to change the existing sign at the present location, approximately 200 feet south of Rose Canyon and La Jolla highway junction, from the wording "LA JOLLA" and substitute the words "SAN DIEGO" "THRU LA JOLLA" "AND BEACHES" therefor, on three panels. The three sectional panels will be 18 feet x 2 feet, with 6 inches between the The sign shall be the same height above the roadway that it now is.

RESOLUTION NO. 71790

BE IT RESOLVED by the Council of the City of San Diego, as follows: The petition of Bradley's 5 and 10 for the establishment of a loading zone on the east side of Third Avenue, just north of the east and west alley in the block bounded by 3rd Avenue, 4th Avenue, E Street and the Plaza, is hereby granted. The City Manager is authorized to cause a 50-foot loading zone to be painted on the east side of 3rd Avenue adjoining their building.

RESOLUTION NO. 71791

BE IT RESOLVED by the Council of the City of San Diego, as follows: The petition of First Church of the Nazarene, 936 - 14th Street, by V.P.Drake, Chairman of the Church Board, for the establishment of diagonal parking on the west side of 14th Street between Broadway and E Street, be and it is hereby denied.

RESOLUTION NO. 71792

BE IT RESOLVED by the Council of the City of San Diego, as follows: Permission is hereby granted to Thos. Edward Dyer, 101 "C" Street, to conduct a floor show with paid entertainment at "Eddie's Cafe", at the address mentioned, where liquor is sold. This permit is granted subject to the regular license fee, Ordinance No. 507 New Series, and to compliance with existing regulations.

R E S O L U T I O N NO. 71793
BE IT RESOLVED by the Council of the City of San Diego, as follows: Permission is hereby granted to George W. Phillips, to run a soil line between the sidewalk and curb at 3447 - 44th Street - portion of Lots 1-4 Block 10 City Heights Addition Annex #2.

The City of San Diego shall not be liable for any damage that may result from

the installation of the soil line herein granted.

RESOLUTION NO. 71794

BE IT RESOLVED by the Council of the City of San Diego, as follows: The petition of Howard Watts, 3415 Richmond Street, for permission to paint house numbers with luminous paint on the curbs in front of residences, be, and it is hereby denied.

R E S O L U T I O N NO. 71795
BE IT RESOLVED by the Council of the City of San Diego, as follows:
Permission is hereby granted to Church of God in Christ, by Rev. E. H. Denny, 3051 - 38th Street, to erect a tent for religious services at the southwest corner of 32nd Street and Clay Avenue, using open wiring, which will be installed by a licensed electrician. The tent, approximately $20\frac{1}{2}$ x $40\frac{1}{2}$ feet in size, may be used for a period of 90 days. This permit is granted on the following conditions:

1. Services shall close not later than 10 P.M.

2. No wind instruments shall be used.

3. There shall be no solicitation of funds for whatsoever purposes in the community.

RESOLUTION NO. 71796

BE IT RESOLVED by the Council of the City of San Diego, as follows: That the Purchasing Agent of The City of San Diego be, and he is hereby authorized and directed to advertise for sealed proposals or bids for furnishing The City of San Diego with intermediate grade deformed reinforcing bars, as follows:

11,800 Ft. of 3/8" round steel 40' to 60' in length " 1/2" 401 " 601 " 11 ** 9,000 " " 5/8" 34,000 " 11 11 401 11 601 11 6,270 " Ħ 11 " 1" 401 11 601 11 4,000 " square !

In accordance with Notice to Bidders, Specifications, Bidding Instructions and Requirements on file in the office of the City Clerk bearing Document No. 321690. APPROVED AS TO FORM

HARRY S. CLARK Deputy City Attorney

RESOLUTION NO. 71797

BE IT RESOLVED by the Council of the City of San Diego, as follows: That the bid of Herman Goldberger Agency to furnish The City of San Diego with magazine and newspaper subscriptions for the San Diego Library for period beginning September 1, 1940 and ending August 31, 1941, for the sum of \$1358.95 be, and the same is hereby accepted; and the contract for furnishing same is hereby awarded to said Herman Goldberger Agency.

BE IT FURTHER RESOLVED that the City Manager of The City of San Diego is hereby authorized and instructed to enter into and execute on behalf of The City of San Diego, a contract with said Herman Goldberger Agency, for furnishing of said magazine and newspaper subscriptions, pursuant to the plans and specifications therefor on file in the office of

the City Clerk. APPROVED AS TO FORM

HARRY S. CLARK Deputy City Attorney

CERTIFICATE OF CITY AUDITOR AND COMPTROLLER I HEREBY CERTIFY that the indebtedness and obligation to be incurred by the contract or agreement authorized by the hereto attached resolution, can be incurred without the violation of any of the provisions of the Charter of The City of San Diego; and I do hereby further certify, in conformity with the requirements of Section 80 of the Charter of The City of San Diego, that sufficient moneys to meet the obligations of said contract are actually in the Treasury, or are anticipated to come into the Treasury, to the credit of the appropriation from which the same are to be drawn, and that the said moneys now actually in the Treasury, together with the moneys anticipated to come into the Treasury, to the credit of said appropriation, are otherwise unencumbered.

Dated July 15, 1940

G.F.WATERBURY

Auditor and Comptroller of the City of San Diego, California
LIMITED TO \$1,358.95

By J.S.BARBER

To be paid out of LIBRARY FD 353

RESOLUTION NO. 71798

BE IT RESOLVED by the Council of the City of San Diego, as follows:
That the bid of the United States Pipe & Foundry Company to furnish The City of
San Diego with 7500 feet of 6" Class 150, and 3000 feet of 6" Class 250 cast iron pipe, for
the sum of \$8111.25 be, and the same is hereby accepted; and the contract for furnishing same
is hereby awarded to said United States Pipe & Foundry Company.

BE IT FURTHER RESOLVED that the City Manager of The City of San Diego is hereby authorized and instructed to enter into and execute on behalf of The City of San Diego, a contract with said United States Pipe & Foundry Company for furnishing of said pipe, pursuant to the plans and specifications therefor on file in the office of the City Clerk.

That City Clerk return all bid checks submitted herewith, with the exception of checks submitted by the low and the second low bidder.

APPROVED as to form

HARRY S. CLARK Deputy City Attorney

I HEREBY CERTIFY that the indebtedness and obligation to be incurred by the contract or agreement authorized by the hereto attached resolution, can be incurred without the violation of any of the provisions of the Charter of The City of San Diego; and I do hereby further certify, in conformity with the requirements of Section 80 of the Charter of The City of San Diego, that sufficient moneys to meet the obligations of said contract are actually in the Treasury, or are anticipated to come into the Treasury, to the credit of the appropriation from which the same are to be drawn, and that the said moneys now actually in the Treasury, together with the moneys anticipated to come into the Treasury, to the credit of said appropriation, are otherwise unencumbered.

Dated July 15 1940.

G.F.WATERBURY

Auditor and Comptroller of the City of San Diego, California.

LIMITED TO \$8.111.25

By J.S.BARBER

LIMITED TO \$8,111.25
To be paid out of WATER DISTRIBUTION FUND

RESOLUTION NO. 71799

BE IT RESOLVED by the Council of the City of San Diego, as follows:
That the bid of the Mission Pipe & Supply Company to furnish The City of San Diego
with 20,000 feet of 3/4" and 2000 feet of 1" copper tubing, for the sum of \$2819.60 be, and
the same is hereby accepted; and the contract for furnishing same is hereby awarded to said
Mission Pipe & Supply Company.

BE IT FURTHER RESOLVED that the City Manager of The City of San Diego is hereby authorized and instructed to enter into and execute on behalf of The City of San Diego, a contract with said Mission Pipe & Supply Company for furnishing of said copper tubing, pursuant to the plans and specifications therefor on file in the office of the City Clerk.

That City Clerk return all bid checks submitted herewith, with the exception of

checks submitted by the low and the second low bidder. APPROVED as to form

HARRY S. CLARK Deputy City Attorney

I HEREBY CERTIFY that the indebtedness and obligation to be incurred by the contract or agreement authorized by the hereto attached resolution, can be incurred without the violation of any of the provisions of the Charter of The City of San Diego; and I do hereby further certify, in conformity with the requirements of Section 80 of the Charter of The City of San Diego, that sufficient moneys to meet the obligations of said contract are actually in the Treasury, or are anticipated to come into the Treasury, to the credit of the appropriation from which the same are to be drawn, and that the said moneys now actually in the Treasury, together with the moneys anticipated to come into the Treasury, to the credit of said appropriation, are otherwise unencumbered.

Dated July 15 1940.

G.F.WATERBURY

Auditor and Comptroller of the City of San Diego, California

By J.S.BARBER

To be paid out of WATER DEPT.

RESOLUTION NO. 71800

BE IT RESOLVED by the Council of the City of San Diego, as follows:
That the bid of the Motor Fuels Ltd. to furnish The City of San Diego's requirements of gasoline for the period beginning July 15, 1940 and ending June 30, 1941, at the following prices: \$0.124 for Ethyl or First Structure; \$0.104 for Second Structure; and \$0.10 for Third Structure be, and the same is hereby accepted; and the contract for furnishing same is hereby awarded to said Motor Fuels Ltd.

BE IT FURTHER RESOLVED that the City Manager of The City of San Diego is hereby authorized and instructed to enter into and execute on behalf of The City of San Diego, a contract with said Motor Fuels Ltd. for furnishing of said gasoline, pursuant to the plans and specifications therefor on file in the office of the City Clerk.

That the City Clerk return all bid checks submitted herewith, with the exception of checks submitted by the low and the second low bidder.

APPROVED as to form HARRY S. CLARK Deputy City Attorney

CERTIFICATE OF CITY AUDITOR AND COMPTROLLER

I HEREBY CERTIFY that the indebtedness and obligation to be incurred by the contract or agreement authorized by the hereto attached resolution, can be incurred without the violation of any of the provisions of the Charter of The City of San Diego; and I do hereby further certify, in conformity with the requirements of Section 80 of the Charter of The City of San Diego, that sufficient moneys to meet the obligations of said contract are actually in the Treasury, or are anticipated to come into the Treasury, to the credit of the appropriation from which the same are to be drawn, and that the said moneys now actually in the Treasury, together with the moneys anticipated to come into the Treasury to the credit of said appropriation are otherwise unencumbered.

Dated July 15 1940

G.F.WATERBURY

Auditor and Comptroller of the City of San Diego, California J.S.BARBER

J.S.BARBER
To be paid out of Public Works, Fire Dept. Police Dept. Water Dept. Harbor Dept. Etc.

RESOLUTION NO. 71801

BE IT RESOLVED by the Council of the City of San Diego, as follows:
That of the six bids received pursuant to the provisions of Resolution No. 71725,
for the furnishing of 3000 steel folding chairs, the bid of the Austin Safe and Desk Company
in the sum of \$5283.90 is hereby declared to be the lowest and best bid received; and that
a contract will be awarded to said Austin Safe and Desk Company to furnish said chairs, in
accordance with said bid, on the 23rd day of July, 1940.
Approved as to form by H.B.Daniel Acting City Attorney

RIESOLUTION NO. 71802

BE IT RESOLVED by the Council of the City of San Diego, as follows:

The recommendation of the City Manager and City Engineer that the proceedings for the improvement of Scott, Locust, Evergreen Streets, et al - Account 1930-100 - be abandoned, be and it is hereby adopted.

The proceedings for said improvement be and they are hereby abandoned.

RESOLUTION NO. 71803

BE IT RESOLVED by the Council of the City of San Diego, as follows:
The recommendation of the City Manager and City Engineer that the proceedings for
the improvement of Strandway, Ventura Place to Santa Barbara Place - Account 1937-15 - be
abandoned, be and it is hereby adopted.

The proceedings for said improvement be and they are hereby abandoned.

RESOLUTION NO. 71804

BE IT RESOLVED by the Council of the City of San Diego, as follows:

The recommendation of the City Manager and City Engineer that the proceedings for the improvement of Alley in Block 28 Fortuna Park - Account 1938-9 - be abandoned, be and it is hereby adopted.

The proceedings for said improvement be and they are hereby abandoned.

RESOLUTION NO. 71805

BE IT RESOLVED by the Council of the City of San Diego, as follows:
The recommendation of the City Manager and City Engineer that the proceedings for
the construction of Ocean Beach Sea Wall - Account 1939-6 - be abandoned, be and it is
hereby adopted.

The proceedings for said improvement be and they are hereby abandoned.

R E S O L U T I O N NO. 71806

BE IT RESOLVED by the Council of the City of San Diego, as follows:

The recommendation of the City Manager and City Engineer that the proceedings for the improvement of the Alley in Block 54 Fairmount Addition - Account 1939-19 - be abandoned, be and it is hereby adopted.

The proceedings for said improvement be and they are hereby abandoned.

RESOLUTION NO. 71807

BE IT RESOLVED by the Council of the City of San Diego, as follows:
The recommendation of the City Manager that no "blackout" be conducted in San
Diego is hereby adopted.
The City Clerk is hereby authorized to notify American Legion officers of this

decision.

RESOLUTION NO. 71808

BE IT RESOLVED by the Council of the City of San Diego, as follows:
That the bid of the Acme Pipe Company to furnish The City of San Diego with 4000
feet of 3/4" and 8000 feet of 2" standard weight black pipe, for the sum of \$1308.90 be, and
the same is hereby accepted; and the contract for furnishing same is hereby awarded to said
Acme Pipe Company.

BE IT FURTHER RESOLVED that the City Manager of The City of San Diego is hereby authorized and instructed to enter into and execute on behalf of The City of San Diego, a contract with said Acme Pipe Company for furnishing of said pipe, pursuant to the plans and specifications thereof on file in the office of the City Clerk.

That City Clerk return all bid checks submitted herewith, with the exception of

checks submitted by the low and the second low bidder.

I HEREBY CERTIFY that the indebtedness and obligation to be incurred by the contract or agreement authorized by the hereto attached resolution, can be incurred without the violation of any of the provisions of the Charter of The City of San Diego; and I do hereby further certify, in conformity with the requirements of Section 80 of the Charter of The City of San Diego, that sufficient moneys to meet the obligations of said contract are actually in the Treasury, or are anticipated to come into the Treasury; to the credit of the appropriation from which the same are to be drawn, and that the said moneys now actually in the Treasury, together with the moneys anticipated to come into the Treasury, to the credit of said appropriation, are otherwise unencumbered.

Dated July 15 1940

C. F. WATERBURY

Auditor and Comptroller of the City of San Diego, California.

By J.S.BARBER

To be paid out of WATER DISTRIBUTION

RESOLUTION NO. 71809

BE IT RESOLVED by the Council of the City of San Diego, as follows:

That the Purchasing Agent of The City of San Diego be, and he is hereby authorized and directed to advertise for sealed proposals or bids for furnishing The City of San Diego with valves required for Upas Street pipe line extension, in accordance with Notice

to Bidders, Specifications, Bidding Instructions and Requirements on file in the office of the City Clerk bearing Document No. 321696.
APPROVED as to form HARRY S. CLARK Deputy City Attorney.

RESOLUTION NO. 71810 36th Street

BE IT RESOLVED, by the Council of the City of San Diego, as follows:
That the plans, drawings, typical cross-sections, profiles and specifications
for the grading, paving and construction of curb on 36th Street, in said City, between the
north line of Adams Avenue and the southwesterly line of East Mountain View Drive, as prepared by the City Engineer of The City of San Diego and filed in the office of the City
Clerk of said City on July 2, 1940, under Document No. 321368, be, and the same are hereby
approved and adopted as the official plans, drawings, typical cross-sections, profiles and
specifications for said work and improvement.

BE IT FURTHER RESOLVED, that that certain Plat No. 1785, showing the exterior boundaries of the district to be included in the assessment for the work and improvement upon the said street hereinabove mentioned, be, and the same is hereby approved; and the City Clerk of said City is hereby directed to file said plat in the office of the City

Engineer of said City.

RESOLUTION OF INTENTION NO. 21811 36th Street

RESOLVED, that it is the intention of the Council of The City of San Diego, California, to order the following work to be done and improvement to be made in said City, to-wit:

That portions of 36th Street, in said City, between the north line of Adams Avenue and the southwesterly line of East Mountain View Drive, be graded, and the subgrade prepared and paved with a two inch asphalt concrete wearing surface laid upon a four inch asphalt concrete base, and that Portland cement concrete curb be constructed therein.

All of the said work hereinbefore generally described shall be constructed in the manner, at the locations, within the limits, of the materials, and of the dimensions as shown upon and in accordance with the plans, profiles, drawings, typical cross-sections and specifications therefor contained in Document No. 321368, on file in the office of the City Clerk of said City, and copies of which are on file in the office of the City Engineer of said City, and by this reference thereto all said plans, profiles, drawings, typical

cross-sections and specifications are made a part hereof.

The said Council hereby determines and declares that serial bonds shall be issued to represent each assessment of twanty-five dollars or more remaining unpaid after the full expiration of thirty days from the date of the warrant, to represent the expenses of said work and improvement. Said serial bonds shall extend over a period ending nine years from the second day of January next succeeding the fifteenth day of the next October following their date, and an even annual proportion of the principal sum thereof shall be payable by coupon on the second day of January every year after the fifteenth day of the next October following their date until the whole is paid. Said bonds shall bear interest at the rate of six per cent per annum, interest payable semi-annually by coupon, on all sums unpaid until the whole of said principal and interest are paid. Said bonds shall be issued and the principal and interest thereof shall be paid under and in pursuance of the improvement Act of 1911, and amendments thereto.

That the contemplated work and improvement hereinbefore mentioned is in the opinion of said Council of more than local and ordinary public benefit, and the expenses of such work and improvement are made chargeable upon the district hereinafter described, and said Council does hereby declare said district to be the district benefited by said work and improvement, and to be assessed to pay the costs and expenses thereof. Said district is described as follows, to-wit: All that real property in the said City of San Diego included within the exterior boundary lines of said district, as shown upon that certain plat No. 1785, indicating the exterior boundary lines of such district, which plat, approved by the Council, is on file in the office of the City Engineer of said City; excepting therefrom all public streets, roads, alleys, avenue and highways. Reference is hereby

made to said plat for a particular description of such district.

The Council in accordance with the provisions of Art. XII of the Charter of said City, have ascertained and declared by the adoption of Resolution No. 71773, adopted on the 9th day of July, 1940, that the prevailing rate of per diem wages paid by private employers in the said City of San Diego, for the same quality of service for a day of eight (8) hours for each craft, labor, type of workman or mechanic needed to execute said work,

is as follows: Per 8 hour day Per hour \$ 0.625 \$ 5.00 Asphalt raker 5.00 0.625 Asphalt spreader 0.75 6.00 Auto mechanic Backfill machine operator 6.00 0.75 0.75 6.00 Blacksmith 0.75 6.00 Blademan Bricklayer 12.00 1.50 Bricklayer tender 7.00 0.875 6.00 0.75 Bulldozer operator 1.25 Bulldozer operator over 50 HP 10.00 1.00 Carpenter 8.00 Caulker 6.00 0.75 1.25 Cement finisher 10.00 0.75 \mathtt{Clerk} 6.00 1.25 10.00 Compresor operator 7.00 0.875 Concrete mixerman Concrete spreader 5.00 0.625 0.625 Concrete tamper 5.00 1.125 Crane operator 9.00 7.00 0.875 Driller Drill sharpener 6.00 0.75 1.25 10.00 Electrician 10.00 1.25 Engineer, hoisting Engineer, asphalt plant 10.00 1.25 Finish machine operator 6.00 0.75 6.00 0.75 Form setter 0.875 7.00 Jackhammer man Kettleman, asphalt or lead 6.00 0.75 5.00 0.625 Laborer, common 6.00 0.75 Materialman

	Per 8 hour day		Per hour
Pipelayer	π 6.00	· ·	0.75
Plumber	10.00		1.25
Powderman	6.00		0.75
Pumpman	6.00	•	0.75
Reinforcing steel worker	10.00		1.25
Road grader operator	6.00		0.75
Roller operator	10.00		1.25
Shovel operator, 1 yard and over	10.00	•	1.25
Shovel operator, less than 1 yard	8.00	•	1.00
Shovel fireman and watchman	7.00		0.875
Shovel oiler	6.00		0.75
Teamster	5.00		0.625
Tractor operator, over 50 HP	10.00		1.25
Tractor operator, 50 HP and under	6.00		0.75
Time keeper	6.00		0.75
Trenching machine operator	10.00	• •	1.25
Truck driver, 15,500 lbs and under	5.44		0.68
Truck driver, over 15,500 lbs	6.00		0.75
Watchman	5.00		0.625
Welder	11.00		1.375
Skilled labor not above listed	8.00	٠.	1.00

Legal holidays, including Sundays and Saturdays where crafts work a five day week, and other overtime when permitted by law, to be paid for at the rate of time and one half.

NOTICE IS HEREBY GIVEN, that on Tuesday, the 13th day of August, 1940, at 10:00 o'clock A.M., in the Council Chamber of the City Hall of said The City of San Diego, any and all persons having any objections to the proposed work or improvement, to the grade at which said work is to be done, or to the extent of the district to be assessed to pay the costs and expenses of said proposed work or improvement, may appear before said Council and show cause why said proposed improvement should not be carried out in accordance with this Resolution.

That the Clerk of said City be, and he is hereby directed to cause this Resolution of Intention to be published twice in the San Diego Union, a daily newspaper published and circulated in said City, and hereby designated for that purpose by the Council.

That the Clerk of said City be, and is hereby directed to mail notice of the adoption of this Resolution of Intention, postage prepaid, to all persons owning real property proposed to be assessed, whose names and addresses appear on the last equilized County Assessment Roll, at his address as shown upon such roll, and to any person, whether owner in fee or having a lien upon, or legal or equitable interest in any land within said proposed district, who has filed his name and address and the designation of the land in which he is interested with the Clerk of said City, all in the time, form and manner required by law.

The Clerk of said City shall, upon completion of the mailing of said notices, file with the City Council an affidavit setting forth time and manner of the compliance

with the above requirements for mailing such notices.

That the City Engineer of said City shall, after the adoption of this Resolution of Intention, cause to be conspicuously posted along the line of said contemplated work or improvement, at not more than three hundred feet in distance apart, but not less than three in all, notices of the passage of this Resolution of Intention, and when the work to be done is only upon an entire crossing or intersection, or any part thereof, he shall cause such notices to be conspicuously posted in front of each quarter block or irregular block liable to be assessed, and when the work is chargeable upon a district, he shall cause such notices to be conspicuously posted upon all open streets within such district at not more than three hundred feet in distance apart on each street so posted; all in the time, form and manner required by law; and thereupon said City Engineer shall cause to be filed in the office of the City Clerk of said City, an affidavit showing the posting of said notices of improvement.

All of the herein proposed work shall be done in pursuance of an Act of the Legislature of the State of California, designated as the "Improvement Act of 1911,"

approved April 7, 1911, and amendments thereto.

Passed and adopted by the said Council of the said City of San Diego, California, this 16th day of July, 1940, by the following vote, to-wit:
YEAS - Councilmen: Simpson, Weggenman, Housh, Fish, Flowers and Mayor Benbough.

NAYS - Councilmen: None ABSENT-Councilman: Knox

(SEAL)

(SEAL)

ATTEST: P.J.BENBOUGH
Mayor of the City of San Diego, California
FRED W. SICK
City Clerk of the City of San Diego, California

By AUGUST M. WADSTROM

Deputy I HEREBY CERTIFY that the above and foregoing resolution was passed by the Council of the said City of San Diego, at the time and by the vote, above stated.

FRED W. SICK

City Clerk of the City of San Diego, California
By AUGUST M. WADSTROM

Deputy

RESOLUTION OF INTENTION NO. 71812 REMLEY PLACE

BE IT RESOLVED, By the Council of The City of San Diego, that the public interest and convenience of said City require the closing up of a portion of Remley Place hereinafter mentioned; and

BE IT FURTHER RESOLVED, that it is the intention of said Council to order the closing of all that portion of REMLEY PLACE lying within the boundaries of Lot 1, Block D, La Jolla CountryClub Heights, according to the Map thereof No. 1975, on file in the office of the County Recorder of San Diego County, California.

That it is not deemed necessary that any land be taken therefor.

That the exterior boundaries of the district of lands in said City to be affected by said work and improvement, and to be assessed to pay the damages, costs and expenses thereof, are described as follows:

Beginning at the northeasterly corner of Lot 1, Block D, La Jolla Country Club Heights, according to the map thereof No. 1975; on file in the office of the County

(to the westerly corner of said Lot 1; thence easterly along the southerly line thereof Recorder of San Diego County, California; thence westerly along the northerly line thereof, to the southeasterly corner of said Lot 1; thence northerly along the easterly line thereof to the point of beginning; excepting therefrom all public streets, roads, alleys, avenues and highways.

That the San Diego Union, a daily newspaper published and circulated, and of general circulation, in the said City of San Diego, be, and it is hereby designated as the newspaper in which the City Manager and Director of Public Works of said City shall cause to be published, in the manner and form required by law, notice of the passage of this Resolution of Intention, and the said City Manager and Director of Public Works is hereby directed to cause notices of the passage of this resolution to be posted in the manner and form required by law, and to cause a notice similar in substance to be published in said newspaper for a period of ten days in the manner required by law.

Passed and adopted by the said Council of the said City of San Diego, California,

this 16th day of July, 1940, by the following vote, to-wit: YEAS - Councilmen: Simpson, Weggerman, Housh, Fish, Flowers and Mayor Benbough

NAYS - Councilmen: None ABSENT-Councilmen: Knox

(SEAL)

- ATTEST: P.J.BENBOUGH Mayor of the City of San Diego, California FRED W. SICK

City Clerk of the City of San Diego, California By AUGUST M. WADSTROM

Deputy

I HEREBY CERTIFY that the above and foregoing resolution was passed by the Council of the said City of San Diego, at the time and by the vote, above stated.

(SEAL)

FRED W. SICK City Clerk of the City of San Diego, California By AUGUST M. WADSTROM

Deputy

RESOLUTION OF INTENTION NO. 71813 ROSEVILLE LIGHTING DISTRICT NUMBER ONE

RESOLVED that it is the intention of the Council of the City of San Diego. California, pursuant to the provisions of the "Lighting District Ordinance of 1938" to order the following work to be done and improvement to be made, in said City, to-wit:

The furnishing of electric current for the lighting of the ornamental street lights located on the following streets in the City of San Diego, California, to-wit: VOLTAIRE STREET between Clove Street and Plum Street; WHITTIER STREET between

Clove Street and Locust Street; XENOPHON STREET between Clove Street and Willow Street; YONGE STREET between Clove Street and Willow Street; EDITH LANE for its entire length; PLUM STREET between Voltaire Street and Yonge Street; WILLOW STREET between Voltaire Street and Whittier Street;

Such furnishing of electric energy shall be for a period of one year from and

including October 15, 1940, to-wit, to and including October 14, 1941.

Said work of improvement shall be done in all respects according to, at the places shown by, and of the materials provided for in the plans and specifications therefor to be hereafter prepared by the City Engineer of said City, and furnished to this Council, as hereinafter set forth.

That the exterior boundaries of the district in said City of San Diego to be benefited by said improvement, and to be assessed to pay the costs and expenses thereof, and to be known as the assessment district, are hereby specified as follows, to-wit:

Beginning at the most easterly corner of Lot 6, Block 208, Roseville; thence southwesterly along the northwesterly line of Willow Street to the most southerly corner of Lot 7, Block 195, Roseville; thence northwesterly along the southwesterly lines of Lots 7 to 11, inclusive, in said Block 195, to the most westerly corner of said Lot 11; thence southwesterly along a line parallel to and distant 50 feet southeasterly from the southeasterly line of Plum Street to a point distant 20 feet southwesterly from the northeasterly line of Whittier Street; thence southeasterly along a line parallel to and distant 20 feet southwesterly from the northeasterly line of Whittier Street to the southeasterly line of Willow Street; thence northeasterly along the southeasterly line of Willow Street to a point distant 100 feet northeasterly from the northeasterly line of Whittier Street; thence southeasterly along a line parallel to and distant 100 feet northeasterly from the northeasterly line of Whittier Street to the northwesterly line of Locust Street; thence southwesterly along the northwesterly line of Locust Street to the northeasterly line of Voltaire Street; thence northwesterly along the northeasterly line of Voltaire Street to the most westerly corner of Lot 19, West-Cliffe; thence northeasterly along the northwesterly line of said Lot 19 and its northeasterly production to the northeasterly line of Edith Lane; thence northwesterly and northerly along the northeasterly and easterly lines of Edith Lane to an intersection with the easterly production of the southerly line of Lot 13, Westcliffe; thence westerly in a direct line to the southwesterly corner of said Lot 13; thence southerly along the easterly lines of Lot 11 and Lot 10, Westcliffe to the most southerly corner of said Lot 10; thence northwesterly along the southwesterly line of said Lot 10 to the most westerly corner thereof; thence northwesterly in a direct line to the most westerly corner of Lot 6, Block 180, Roseville; thence northeasterly along a line parallel to and distant 50 feet northwesterly from the northwesterly line of Willow Street to a point distant 20 feet northeasterly from the southwesterly line of Whittier Street; thence northwesterly along a line parallel to and distant 20 feet northeasterly from the southwesterly line of Whittier Street to a point 50 feet southeasterly from the southeasterly line of Plum Street; thence southwesterly along a line parallel to and distant 50 feet southeasterly from the southeasterly line of Plum Street to a point distant 100 feet southwesterly from the southwesterly line of Voltair Street; thence northwesterly along a line parallel to and distant 100 feet southwesterly from the southwesterly line of Voltaire Street to the southeasterly line of Clove Street; thence northeasterly along the southeasterly line of Clove Street to a point distant 100 feet northeasterly from the northeasterly line of Voltaire Street; thence southeasterly along a line parallel to and distant 100 feet northeasterly from the northeasterly line of Voltaire Street to a point distant 150 feet northwesterly from the northwesterly line of Plum Street; thence northeasterly along a line parallel to and distant 150 feet northwesterly from the northwesterly line of Plum Street to the southwesterly line of Yonge Street; thence southeasterly along the southwesterly line of Yonge Street a distance of 100 feet to a point; thence northeasterly along a line parallel to and distant 50 feet northwesterly from the northwesterly line of Plum Street to a point distant 100 feet northeasterly from the northeasterly line of Yonge Street; thence southeasterly along a line parallel to and distant 100 feet northeasterly from the northeasterly line of Yonge Street to the point or place of beginning; excepting therefrom all public streets, roads, alleys, avenues and highways.

Said Council does hereby order that the entire amount of the costs and expenses

of said improvement shall be assessed upon the district above described.

That the proposed improvement is hereby referred to the City Engineer of Said City, and said City Engineer is hereby directed to make and file, with the Clerk of said Council, a report, in writing, presenting the following:

1. Plans and specifications for the work required in order to make said improvements.

2. An estimate of the cost of said improvement and of the incidental expenses in connection therewith;

3. A diagram showing the district referred to, and also the boundaries and

dimensions of the respective subdivisions of the land within said district, each of which subdivisions shall be given a separate number in red ink upon said diagram. 4. A proposed assessment of the total amount of the costs and expenses of the

proposed improvement upon the several subdivisions of land in said district in proportion to the estimated benefits to be received by such subdivisions, respectively, from said improvement. Said assessment shall refer to such subdivisions upon said diagrm by the respective red ink numbers thereof, and shall show the names of the owners, if known, other wise designating them as unknown. No mistake in the name of the owner of any parcel of land shall affect the validity of the assessment thereon.

5. BE IT FURTHER RESOLVED, that this Council by virtue of authority vested in it by provisions of "Lighting District Ordinance of 1938" does hereby determine to exercise the right, to the exclusion of all other bidders, to acquire in the name of the City of San Diego, California, at the sale for any delinquency arising from the non-payment of any assessment which shall be made and levied in these proceedings, any lien which shall accrue

or any property which is required to be sold, under the provisions of said ordinance appertaining to said proceedings, for the non-payment of any such assessment or any delinquency incurred by the non-payment thereof.

6. That the Auditor and Comptroller of the City of San Diego, California, be, and he is hereby designated for the purpose and is hereby directed to attend at any sale of property to be made for any delinquency of any assessment to be made and levied in this proceeding and at such sale he is hereby empowered to bid in and acquire, in the name of the City of San Diego, California, to the exclusion of other bidders, all liens and delinquent property at such delinquent sales.

This proceeding shall be designated as Roseville Lighting District Number One. Passed and adopted by the said Council of the said City of San Diego. California.

this 16th day of July, 1940, by the following vote, to-wit:

YEAS - Councilmen: Simpson, Weggenman, Housh, Fish, Flowers and Mayor Benbough

NAYS - Councilmen: None ABSENT-Councilman: Knox

(SEAL)

ATTEST: P.J. BENBOUGH Mayor of the City of San Diego, California ERED W. SICK City Clerk of the City of San Diego, California.

By AUGUST M. WADSTROM

I HEREBY CERTIFY that the above and foregoing resolution was passed by the Council of the said City of San Diego, at the time and by the vote, above stated.

(SEAL)

FRED W. SICK City Clerk of the City of San Diego, California By AUGUST M. WADSTROM Deputy.

RESOLUTION ORDERING WORK NO. 71814

Strandway

RESOLVED, By the Council of The City of San Diego, California, that the public interest and convenience require the work hereinafter described to be done, and therefore the said Council hereby orders the following work to be done and improvement to be made in said City, to-wit:

All the street work and improvement described in Resolution of Intention No. 71483, adopted by the Council on May 28, 1940, and on file in the office of the City Clerk of said City for the grading, paving and otherwise improving of STRANDWAY, in the City of San Diego, California, within the limits and as particularly described in said Resolution of Intention.

For a particular description of the work reference is hereby made to said Resolution of Intention.

The costs and expenses of said work and improvement are to be assessed upon the district which is more particularly described in said Resolution of Intention.

The said Council determined that serial bonds extending over a period ending nine years from the second day of January next succeeding the fifteenth day of the next October following their date, bearing interest at the rate of six per cent per annum, shall be issued to represent assessments of twenty-five dollars or more for the expenses of said work and improvement, as provided by the Improvement Act of 1911, and amendments thereto.

For further particulars, reference is hereby made to said Resolution of Intention. The City Clerk of said City is hereby directed to post conspicuously for five (5) days, on or near the Council chamber door of the said Council, in the manner and form required by law, a notice, with specifications, together with a copy of the prevailing wage adopted by Resolution No. 71451, adopted on the 21st day of May, 1940, all of which is more particularly set forth in the Resolution of Intention, inviting sealed proposals or bids for doing the work ordered; and said Clerk is hereby directed to publish twice in the San Diego Union, a daily newspaper published and circulated in said City, and hereby designated for that purpose by said Council a notice inviting such proposals for doing the said work, and

referring to the specifications and prevailing wage schedule posted or on file.

Passed and adopted by the said Council of the said City of San Diego, California,

this 16th day of July, 1940, by the following vote, to-wit: YEAS - Councilmen: Simpson, Weggenman, Housh, Fish, Flowers and Mayor Benbough

NAYS - Councilmen: None ABSENT-Councilman: Knox

> ATTEST: P.J.BENBOUGH Mayor of the City of San Diego, California FRED W. SICK City Clerk of the City of San Diego, California By AUGUST M. WADSTROM

(SEAL)

I HEREBY CERTIFY that the above and foregoing resolution was passed by the Council of the said City of San Diego, at the time and by the vote, above stated. FRED W. SICK

City Clerk of the City of San Diego, California By AUGUST M. WADSTROM

(SEAL)

Deputy

RESOLUTION ORDERING WORK NO. 71815 Garrison Street and Evergreen Street

RESOLVED, by the Council of The City of San Diego, California, that the public interest and convenience require the work hereinafter described to be done, and therefore the said Council hereby orders the following work to be done and improvement to be made in said City, to-wit:

All the street work and improvement described in Resolution of Intention No.71582, adopted by the Council on June 11, 1940, and on file in the office of the City Clerk of said City for the grading, paving and otherwise improving of GARRISON STREET and EVERGREEN STREET, in the City of San Diego, California, within the limits and as particularly described in said Resolution of Intention.

For a particular description of the work reference is hereby made to said Resolution of Intention.

The costs and expenses of said work and improvement are to be assessed upon the district which is more particularly described in said Resolution of Intention.

The said Council determined that serial bonds extending over a period ending nine years from the second day of January next succeeding the fifteenth day of the next October following their date, bearing interest at the rate of six per cent per annum, shall be issued to represent assessments of twenty-five dollars or more for the expenses of said work and improvement, as provided by the Improvement Act of 1911, and amendments thereto.

For further particulars, reference is hereby made to said Resolution of Intention. The City Clerk of said City is hereby directed to post conspicuously for five (5) days, on or near the Council chamber door of the said Council, in the manner and form required by law, a notice, with specifications, together with a copy of the prevailing wage adopted by Resolution No. 71400, adopted on the 14th day of May, 1940, all of which is more particularly set forth in the Resolution of Intention, inviting sealed proposals or bids for doing the work ordered; and said Clerk is hereby directed to publish twice in the San Diego Union, a daily newspaper published and circulated in said City, and hereby designated for that purpose by said Council a notice inviting such proposals for doing the said work, and referring to the specifications and prevailing wage schedule posted or on file.

Passed and adopted by the said Council of the said City of San Diego, California,

this 16th day of July, 1940, by the following vote, to-wit:

YEAS - Councilmen: Simpson, Weggenman, Housh, Fish, Flowers and Mayor Benbough.

NAYS - Councilmen: None ABSENT-Councilman: Knox

> ATTEST: P.J.BENBOUGH Mayor of the City of San Diego, California FRED W. SICK City Clerk of the City of San Diego, California By AUGUST M. WADSTROM

(SEAL) I HEREBY CERTIFY that the above and foregoing resolution was passed by the Council of the said City of San Diego, at the time and by the vote, above stated.

> FRED W. SICK City Clerk of the City of San Diego, California By AUGUST M. WADSTROM

(SEAL)

Deputy

RESOLUTION ORDERING IMPROVEMENT NO. 71816 Ocean Beach Lighting District No. 1

RESOLVED, by the Council of the City of San Diego, California, that the public interest and convenience of said City require that the following improvement be made within said City, and therefore the said Council hereby orders the said following improvement to be made, to-wit:

The furnishing of electric current for the lighting of the ornamental street lights located on the following streets, in the City of San Diego, California, to-wit: ABBOTT STREET, between Newport Avenue and West Point Loma Boulevard; NEWPORT AVENUE, between Abbott Street and Sunset Cliffs Boulevard; SANTA MONICA AVENUE, between Abbott Street and Bacon Street; BACON STREET, between Newport Avenue and Santa Monica Avenue; and VOLTAIRE STREET, between Abbott Street and Froude Street.

Such furnishing of electric current shall be for the period of one year, from and

including August 14, 1940, to-wit, to and including August 13, 1941.

All of said work shall be done strictly in accordance with the plans and specifications contained in the report of the City Engineer of said City, being document entitled, "Engineer's Report and Assessment for Ocean Beach Lighting District No. 1," filed May 29, 1940, in the office of the City Clerk of said City.

AND BE IT FURTHER RESOLVED that said Council declares, and said Council does hereby declare, that on the 9th day of July, 1940, said Council did by Resolution No. 71749 confirm the proposed assessment of the total amount of the costs and expenses of said pro posed improvement, heretofore made and filed with the Clerk of said Council by the City Engineer of said City, and which said proposed assessment is contained in document entitled, "Engineer's Report and Assessment for Ocean Beach Lighting District No. 1," on file in the office of said City Clerk; and adopted as a whole the report of said City Engineer, as contained in said document.

AND BE IT FURTHER RESOLVED that the said assessment is hereby levied upon the respective subdivisions of land in the assessment district, more particularly described in said assessment and report, and the diagram attached thereto, and made a part thereof. That the Clerk of said City of San Diego is hereby directed to transmit to the

Treasurer of the said City of San Diego, the diagram and assessment contained in said report of said City Engineer.

Passed and adopted by the said Council of the said City of San Diego, California, this 16th day of July, 1940, by the following vote, to-wit:

YEAS - Councilmen: Simpson, Weggenman, Housh, Fish, Flowers and Mayor Benbough NAYS - Councilmen: None

ABSENT-Councilman: Know

(SEAL)

ATTEST: P.J.BENBOUGH Mayor of The City of San Diego, California FRED W. SICK -City Clerk of The City of San Diego, California. By AUGUST M. WADSTROM

I HEREBY CERTIFY that the above and foregoing resolution was passed by the Council of the said City of San Diego, at the time and by the vote above stated. FRED W. SICK

(SEAL)

City Clerk of The City of San Diego, California. By AUGUST M. WADSTROM

Deputy.

RESOLUTION ORDERING IMPROVEMENT NO. 71817 Mission Beach Lighting District No. 2

RESOLVED, by the Council of the City of San Diego, California, that the public interest and convenience of said City require that the following improvement be made within said City, and therefore the said Council hereby orders the said following improvement to be made, to-wit:

The furnishing of electric current for the lighting of the street lamps on mast arms attached to the poles located in MISSION BOULEVARD, between the southerly extremity of said Mission Boulevard and the southerly line of San Fernando Place, in Mission Beach, in the City of San Diego, California, together with the maintenance of said mast arms, wires and lamps on said Mission Boulevard, between the limits above mentioned. Such furnishing of electric current and such maintenance of appliances shall be for a period of one year from and including August 17, 1940, to-wit, to and including August 16, 1941.

All of said work shall be done strictly in accordance with the plans and specifications contained in the report of the City Engineer of said City, being document entitled, "Engineer's Report and Assessment for Mission Beach Lighting District No. 2," filed May 29,

1940, in the office of the City Clerk of said City.

AND BE IT FURTHER RESOLVED that said Council declares, and said Council does hereby declare, that on the 9th day of July, 1940, said Council did by Resolution No.71748 confirm the proposed assessment of the total amount of the costs and expenses of said proposed improvement, heretofore made and filed with the Clerk of said Council by the City Engineer of said City, and which said proposed assessment is contained in document entitled "Engineer's Report and Assessment for Mission Beach Lighting District No. 2," on file in the office of said City Clerk; and adopted as a whole the report of said City Engineer, as contained in said document.

AND BE IT FURTHER RESOLVED that the said assessment is hereby levied upon the respective subdivisions of land in the assessment district, more particularly described in said assessment and report, and the diagram attached thereto, and made a part thereof.

That the Clerk of said City of San Diego is hereby directed to transmit to the Treasurer of the said City of San Diego, the diagram and assessment contained in said report of said City Engineer.

Passed and adopted by the said Council of the said City of San Diego, California,

this 16th day of July, 1940, by the following vote, to-wit:

YEAS - Councilmen: Simpson, Weggenman, Housh, Fish, Flowers and Mayor Benbough.

NAYS - Councilmen: None ABSENT-Councilman: Knox

(SEAL)

ATTEST: P.J.BENBOUGH Mayor of The City of San Diego, California FRED W. SICK

City Clerk of The City of San Diego, California. By AUGUST M. WADSTROM . Deputy

I HEREBY CERTIFY that the above and foregoing resolution was passed by the Council of the said City of San Diego, at the time and by the vote above stated.

(SEAL)

FRED W. SICK City Clerk of The City of San Diego, California By AUGUST M. WADSTROM

Deputy:

RESOLUTION OF AWARD NO. 71818 San Diego Lighting District No.1

Resolved, that the Council of the City of San Diego, California, having in open session on the 2nd day of July, 1940, opened, examined and publicly declared all sealed proposals or bids offered for doing the following work, to-wit:

The furnishing of electric current for the lighting of the ornamental street lights located on the following streets, in the City of San Diego, California, to-wit: India Street, between Ivy Street and Broadway; Columbia Street, between Beech Street and Broadway; State Street, between Elm Street and Broadway; Union Street, between B Street and Broadway; Front Street, between B Street and Broadway; First Avenue, between Beech Street and Broadway; Second Avenue, between B Street and Broadway; Third Avenue, between A Street and Market Street; Fourth Avenue, between Ivy Street and Market Street; Fifth Avenue, between Laurel Street and K Street; Sixth Avenue, between A Street and Island Avenue; Seventh Avenue, between Beech Street and F Street; Eighth Avenue, between Beech Street and Market Street; Ninth Avenue, between B Street and Market Street; Tenth Avenue, between B Street and Market Street; Eleventh Avenue, between B Street and Market Street; Twelfth Avenue, between Russ Boulevard and Imperial Avenue; Sixteenth Street, between C Street and the south line of Sherman's Addition; Ash Street, between Seventh Avenue and Eighth Avenue; A Street, between India Street and Eighth Avenue; B Street, between Kettner Boulevard and Twelfth Avenue; C Street, between Kettner Boulevard and Twelfth Avenue; Broadway, between Pacific Highway and Sixteenth Street; E Street, between India Street and Sixteenth Street; F Street, between Columbia Street and Sixteenth Street; Market Street, between the east line of State Street produced south and Sixteenth Street; Imperial Avenue, between National Avenue and Thirteenth Street; and National Avenue, between Twelfth Avenue and Sixteenth Street.

Such furnishing of electric current shall be for the period of one year from and

including July 1, 1940, to-wit, to and including June 30, 1941.

All of said work shall be done strictly in accordance with the plans and specifi cations contained in the report of the City Engineer of said City, being document entitled, "Engineer's Report and Assessment for San Diego Lighting District No. 1," filed April 22. 1940, in the office of the City Clerk of said City.

Said Council hereby rejects all of said proposals or bids, except the next herein mentioned, and hereby awards the contract for said work to the lowest responsible bidder, to-wit: To: SAN DIEGO CONSOLIDATED GAS & ELECTRIC COMPANY, at the prices specified in its bid for said work, on file in the office of the Clerk of said City of San Diego. to-wit: THIRTY-TWO THOUSAND TWENTY-TWO and 90/100 DOLLARS (\$32,022.90).

And said Council does hereby require and fix the sum of EIGHT THOUSAND SIX DOLLARS (\$8006.00) as the penal sum of the undertaking to be given for the faithful performance of

the contract for the doing of said work.

The Clerk of said City of San Diego is hereby directed to serve written notice upon the said San Diego Consolidated Gas & Electric Company, the bidder depositing the said lowest responsible bid, that the contract has been awarded to said bidder, for the doing of said work.

AND BE IT FURTHER RESOLVED, that a majority of the members of the Council of said City of San Diego be, and they are, authorized and directed to enter into said contract with said San Diego Consolidated Gas & Electric Company on behalf of said City of San Diego Passed and adopted by the said Council of the said City of San Diego, California,

this 16th day of July, 1940, by the following vote, to-wit:

YEAS - Councilmen: Simpson, Weggenman, Housh, Fish, Flowers and Mayor Benbough

NAYS - Councilmen: None

ABSENT-Councilman: Knox

ATTEST: P.J.BENBOUGH

Mayor of the City of San Diego, California

FRED W. SICK

City Clerk of the City of San Diego, California

By AUGUST M. WADSTROM

(SEAL)

Deputy I HEREBY CERTIFY that the above and foregoing resolution was passed by the Council of the said City of San Diego, at the time and by the vote, above stated.

FRED W. SICK

(SEAL)

City Clerk of the City of San Diego, California By AUGUST M. WADSTROM

Deputy

RESOLUTION NO. 71819 DIRECTING NOTICE OF FILING OF ASSESSMENT AND OF THE TIME AND PLACE OF HEARING THEREOF

RESOLVED, By the Council of The City of San Diego, California: That the City Clerk of said City be, and he is hereby, authorized and directed to give notice of the filing by the City Engineer of said City of his assessment No. 1697 made to cover the costs and expenses of the work done upon paving the North and South Alleys in Blocks 3 and 4, Hartley's North Park, in said City, under Resolution of Intention No. 70673, adopted January 23rd, 1940, by said Council and also of the time and the place, to be therein fixed by said Clerk, when all persons interested in said work or assessment will be heard by said Council, by posting, mailing and publishing such notice in manner and form required by law, requiring all persons interested therein and feeling aggrieved thereby, to file in writing their appeals therefrom, prior to the day fixed for said hearing. Such notice shall be published twice in the The San Diego Union, a newspaper published and circulated daily in said City and hereby designated for that purpose. The first publication of such notice shall be not less than fifteen (15) days before the time fixed for such hearing.

> RESOLUTION NO. 71820 DIRECTING NOTICE OF FILING OF ASSESSMENT AND OF THE TIME AND PLACE OF HEARING THEREOF

RESOLVED, By the Council of The City of San Diego, California: That the City Clerk of said City be, and he is hereby, authorized and directed to give notice of the filing by the City Engineer of said City of his assessment No. 1698 made to cover the costs and expenses of the work done upon ALLEY IN BLOCK 26 OCEAN BEACH in said City, under Resolution of Intention No. 70828, adopted February 20, 1940, by said Council and also of the time and the place, to be therein fixed by said Clerk, when all persons interested in said work or assessment will be heard by said Council, by posting, mailing and publishing such notice in manner and form required by law, requiring all persons interested therein and feeling aggrieved thereby, to file in writing their appeals therefrom, prior to the day fixed for said hearing. Such notice shall be published twice in the San Diego Union, a newspaper published and circulated daily in said City and hereby designated for that purpose. The first publication of such notice shall be not less than fifteen (15) days before the time fixed for such hearing.

RESOLUTION NO. 71821 BE IT RESOLVED by the Council of the City of San Diego, as follows: That the City Engineer is hereby directed to furnish the Council with a diagram of the property affected and benefited by the work and improvement on paving the Alley in Block 152, University Heights, as particularly described in Resolution of Intention No. 71109 and to be assessed to pay the expenses thereof.

> RESOLUTION NO. 71822 DIRECTING NOTICE INVITING SEALED PROPOSALS UNIVERSITY AVENUE LIGHTING DISTRICT NO. 1

BE IT RESOLVED By the Council of the City of San Diego, California, as follows: That the City Clerk of the City of San Diego, California, be, and he hereby is, directed to publish for two days; in the newspaper hereinafter designated, in the manner and form required by law, notice inviting sealed proposals or bids for doing all of the following work, to-wit:

The furnishing of electric current for the lighting of the ornamental street lights located on the following streets, in the City of San Diego, California, to-wit: University Avenue, between the northerly prolongation of the east line of Texas Street and the southerly prolongation of the east line of the Alley in Block 209, University Heights; and 30th Street, between Lincoln Avenue and Wightman Street.

Such furnishing of electric current shall be for a period of one year from and

including August 7, 1940, to-wit, to and including August 6, 1941.

All of said work shall be done strictly in accordance with the plans and specifications contained in the report of the City Engineer of said City, being document entitled, "Engineer's Report and Assessment for University Avenue Lighting District No. 1," filed May 27, 1940; in the office of the City Clerk of said City.

That The SAN DIEGO UNION, a daily newspaper, published and circulated and of general circulation in said City of San Diego, is hereby designated as the newspaper in which said notice inviting sealed proposals for doing the said work, shall be published, in the manner and form, and by the persons required by law.

Passed and adopted by the said Council of the said City of San Diego, California, this 16th day of July, 1940, by the following vote, to-wit:

YEAS - Councilmen: Simpson, Weggerman, Housh, Fish, Flowers and Mayor Benbough. NAYS - Councilmen: None

ABSENT-Councilman: Knox

ATTEST: P.J.BENBOUGH Mayor of The City of San Diego, California (SEAL) FRED W. SICK City Clerk of the City of San Diego, California By AUGUST M. WADSTROM

I HEREBY CERTIFY that the above and foregoing resolution was passed by the

this 16th day of July, 1940, by the following vote, to-wit:

YEAS - Councilmen: Simpson, Weggenman, Housh, Fish, Flowers and Mayor Benbough

NAYS - Councilmen: None ABSENT-Councilman: Knox

ATTEST: P.J.BENBOUGH

Mayor of the City of San Diego, California

FRED W. SICK

City Clerk of the City of San Diego, California

By AUGUST M. WADSTROM

I HEREBY CERTIFY that the above and foregoing resolution was passed by the Council of the said City of San Diego, at the time and by the vote, above stated.

(SEAL)

(SEAL)

FRED W. SICK City Clerk of the City of San Diego, California By AUGUST M. WADSTROM

Deputy

RESOLUTION NO. 71819 DIRECTING NOTICE OF FILING OF ASSESSMENT AND OF THE TIME AND PLACE OF HEARING THEREOF

RESOLVED, By the Council of The City of San Diego, California: That the City Clerk of said City be, and he is hereby, authorized and directed to give notice of the filing by the City Engineer of said City of his assessment No. 1697 made to cover the costs and expenses of the work done upon paving the North and South Alleys in Blocks 3 and 4, Hartley's North Park, in said City, under Resolution of Intention No. 70673, adopted January 23rd, 1940, by said Council and also of the time and the place, to be therein fixed by said Clerk, when all persons interested in said work or assessment will be heard by said Council, by posting, mailing and publishing such notice in manner and form required by law, requiring all persons interested therein and feeling aggrieved thereby, to file in writing their appeals therefrom, prior to the day fixed for said hearing. Such notice shall be published twice in the The San Diego Union, a newspaper published and circulated daily in said City and hereby designated for that purpose. The first publication of such notice shall be not less than fifteen (15) days before the time fixed for such hearing.

> RESOLUTION NO. 71820 DIRECTING NOTICE OF FILING OF ASSESSMENT AND OF THE TIME AND PLACE OF HEARING THEREOF

RESOLVED, By the Council of The City of San Diego, California: That the City Clerk of said City be, and he is hereby, authorized and directed to give notice of the filing by the City Engineer of said City of his assessment No. 1698 made to cover the costs and expenses of the work done upon ALLEY IN BLOCK 26 OCEAN BEACH in said City, under Resolution of Intention No. 70828, adopted February 20, 1940, by said Council and also of the time and the place, to be therein fixed by said Clerk, when all persons interested in said work or assessment will be heard by said Council, by posting, mailing and publishing such notice in manner and form required by law, requiring all persons interested therein and feeling aggrieved thereby, to file in writing their appeals therefrom, prior to the day fixed for said hearing. Such notice shall be published twice in the San Diego Union, a newspaper published and circulated daily in said City and hereby designated for that purpose. The first publication of such notice shall be not less than fifteen (15) days before the time fixed for such hearing.

RESOLUTION NO. 71821 BE IT RESOLVED by the Council of the City of San Diego, as follows: That the City Engineer is hereby directed to furnish the Council with a diagram of the property affected and benefited by the work and improvement on paving the Alley in Block 152, University Heights, as particularly described in Resolution of Intention No. 71109 and to be assessed to pay the expenses thereof.

> RESOLUTION NO. 7,1822 DIRECTING NOTICE INVITING SEALED PROPOSALS UNIVERSITY AVENUE LIGHTING DISTRICT NO. 1

BE IT RESOLVED By the Council of the City of San Diego, California, as follows: That the City Clerk of the City of San Diego, California, be, and he hereby is, directed to publish for two days; in the newspaper hereinafter designated, in the manner and form required by law, notice inviting sealed proposals or bids for doing all of the following work, to-wit:

The furnishing of electric current for the lighting of the ornamental street lights located on the following streets, in the City of San Diego, California, to-wit: University Avenue, between the northerly prolongation of the east line of Texas Street and the southerly prolongation of the east line of the Alley in Block 209, University Heights; and 30th Street, between Lincoln Avenue and Wightman Street.

Such furnishing of electric current shall be for a period of one year from and

including August 7, 1940, to-wit, to and including August 6, 1941.

All of said work shall be done strictly in accordance with the plans and specifications contained in the report of the City Engineer of said City, being document entitled, "Engineer's Report and Assessment for University Avenue Lighting District No. 1," filed May 27, 1940; in the office of the City Clerk of said City.

That The SAN DIEGO UNION, a daily newspaper, published and circulated and of general circulation in said City of San Diego, is hereby designated as the newspaper in which said notice inviting sealed proposals for doing the said work, shall be published, in the manner and form, and by the persons required by law.

Passed and adopted by the said Council of the said City of San Diego, California, this 16th day of July, 1940, by the following vote, to-wit: YEAS - Councilmen: Simpson, Weggerman, Housh, Fish, Flowers and Mayor Benbough.

NAYS - Councilmen: None ABSENT-Councilman: Knox

(SEAL)

ATTEST: P.J.BENBOUGH Mayor of The City of San Diego, California FRED W. SICK City Clerk of the City of San Diego, California By AUGUST M. WADSTROM

I HEREBY CERTIFY that the above and foregoing resolution was passed by the

Council of the said City of San Diego, at the time and by the vote above stated. FRED W. SICK

(SEAL) City Clerk of The City of San Diego, California By AUGUST M. WADSTROM

Deputy

RESOLUTION NO. 71823 DIRECTING NOTICE INVITING SEALED PROPOSALS UNIVERSITY AVENUE LIGHTING DISTRICT NO. 3

BE IT RESOLVED By the Council of the City of San Diego, California, as follows: That the City Clerk of the City of San Diego, California, be, and he hereby is directed to publish for two days, in the newspaper hereinafter designated, in the manner and form required by law, notice inviting sealed proposals or bids for doing all of the following work, to-wit:

The furnishing of electric current for the lighting of the ornamental street lights located on the following streets; in the City of San Diego, California, to-wit:

University Avenue, between Boundary Street and Euclid Avenue; 34th Street, between the westerly prolongation of the north line of University Avenue and the westerly prolongation of the south line of Lot 4, Block 192, Amended Map of City Heights; and

43rd Street, between the south line of University Avenue and a line parallel to

and distant 150 feet south of the south line of University Avenue.

Such furnishing of electric current shall be for a period of one year from and

including August 7, 1940, to-wit, to and including August 6, 1941.

All of said work shall be done strictly in accordance with the plans and specifications contained in the report of the City Engineer of said City, being document entitled,

"Engineer's Report and Assessment for University Avenue Lighting District No. 3," filed May 27, 1940, in the office of the City Clerk of said City.

That The SAN DIEGO UNION, a daily newspaper, published and circulated and of general circulation in said City of San Diego, is hereby designated as the newspaper in which said notice inviting sealed proposals for doing the said work, shall be published,

in the manner and form, and by the persons required by law.

Passed and adopted by the said Council of the said City of San Diego, California,

this 16th day of July, 1940, by the following vote, to-wit: YEAS - Councilmen: Simpson, Weggenman, Housh, Fish, Flowers and Mayor Benbough.

NAYS - Councilmen: None ABSENT-Councilman: Knox

(SEAL)

ATTEST: P.J.BENBOUGH Mayor of The City of San Diego, California FRED W. SICK City Clerk of The City of San Diego, California By AUGUST M. WADSTROM

I HEREBY CERTIFY that the above and foregoing resolution was passed by the Council of the said City of San Diego, at the time and by the vote above stated.

(SEAL)

FRED W. SICK City Clerk of The City of San Diego, California. By AUGUST M. WADSTROM

Deputy

RESOLUTION NO. 71824 DIRECTING NOTICE INVITING SEALED PROPOSALS FIVE POINTS LIGHTING DISTRICT NO. 1

BE IT RESOLVED By the Council of the City of San Diego, California, as follows: That the City Clerk of the City of San Diego, California, be, and he hereby is, directed to publish for two days, in the newspaper hereinafter designated, in the manner and form required by law, notice inviting sealed proposals or bids for doing all of the following work, to-wit:

The furnishing of electric current for the lighting of the ornamental street lights located on the following streets, in the City of San Diego, California, to-wit: India Street, between Andrews Street and Chalmers Street; Kettner Boulevard, between Winder Street and Chalmers Street; California Street, between the southwesterly prolongation of the northwesterly line of Pringle Street and the southwesterly prolongation of the northwesterly line of Winder Street; Moore Street, between Noell Street and Califor nia Street; Hancock Street, between Harasthy Street and Chalmers Street; Harasthy Street, between Pacific Highway and California Street; Andrews Street, between California Street and India Street; and Winder Street, between Hancock Street and Kettner Boulevard.

Such furnishing of electric current shall be for a period of one year from and

including August 5, 1940, to and including August 4, 1941.

All of said work shall be done strictly in accordance with the plans and specifications contained in the report of the City Engineer of said City, being document entitled, "Engineer's Report and Assessment for Five Points Lighting District No. 1," filed May 27, 1940, in the office of the City Clerk of said City.

That the SAN DIEGO UNION, a daily newspaper, published and circulated and of general circulation in said City of San Diego, is hereby designated as the newspaper in which said notice inviting sealed proposals for doing the said work, shall be published, in the manner and form, and by the persons required by law.

Passed and adopted by the said Council of the said City of San Diego, California,

this 16th day of July, 1940, by the following vote, to-wit: YEAS - Councilmen: Simpson, Weggenman, Housh, Fish, Flowers and Mayor Benbough

NAYS - Councilmen: None ABSENT-Councilman: Knox

(SEAL)

(SEAL)

ATTEST: P.J.BENBOUGH Mayor of The City of San Diego, California. FRED W. SICK

City Clerk of The City of San Diego, California. By AUGUST M. WADSTROM

Deputy I HEREBY CERTIFY that the above and foregoing resolution was passed by the Council of the said City of San Diego, at the time and by the vote above stated.

FRED W. SICK

City Clerk of the City of San Diego, California By AUGUST M. WADSTROM

Deputy

RESOLUTION NO. 71825 RELATING TO DEMAND OF PROPERTY OWNERS FOR REPORT UNDER THE SPECIAL ASSESSMENT INVESTIGATION, LIMITATION AND MAJORITY PROTEST ACT OF 1931 - PORTIONS OF ALLEY IN BLOCK 72, OCEAN

BEACH, NEWPORT AVENUE AND PUBLIC RIGHT OF WAY.

It appearing to the Council that more than thirty (30) days have elapsed since the postcard notices have been served on the property owners in the proposed district to be assessed to pay the costs and expenses of grading, paving and otherwise improving the southeasterly and northwesterly ALLEY IN BLOCK 72, OCEAN BEACH, between the northwesterly line of Bacon Street and the southeasterly line of the northeasterly and southwesterly alley in said Block 72; NEWPORT AVENUE, between the northeasterly prolongation of the northwesterly line of Lot 38 and the northeasterly prolongation of the northwesterly line of Lot 40, said Block 72; and PUBLIC RIGHT OF WAY over Lot 39, Block 72, Ocean Beach, in the City of San Diego, California; and that the return postcards of such property owners demanding an investigation and report under said Act have been by this Council fully considered and computed; NOW, THEREFORE,

BE IT RESOLVED, and it is hereby ordered and determined that the owners of 15% of

the area of the proposed district have not demanded such investigation and report.

BE IT FURTHER RESOLVED, that the City Engineer is hereby authorized and directed to prepare the necessary plans and specifications for the grading, paving and otherwise improving of the southeasterly and northwesterly ALLEY IN BLOCK 72, OCEAN BEACH, NEWPORT AVENUE and PUBLIC RIGHT OF WAY, within the above described limits.

Passed and adopted by the said Council of the said City of San Diego, California,

this 16th day of July, 1940, by the following vote, to-wit: YEAS - Councilmen: Simpson, Weggenman, Housh, Fish, Flowers and Mayor Benbough

NAYS - Councilmen: None ABSENT-Councilman: Knox

(SEAL)

ATTEST: P.J.BENBOUGH Mayor of the City of San Diego, California FRED W. SICK

City Clerk of the City of San Diego, California By AUGUST M. WADSTROM

I HEREBY CERTIFY that the above and foregoing resolution was passed by the Council of the said City of San Diego, at the time and by the vote, above stated.

(SEAL)

FRED W. SICK City Clerk of the City of San Diego, California By AUGUST M. WADSTROM

Deputy

RESOLUTION NO. 71826 RESOLUTION DETERMINING THAT THE PROPOSED ASSESSMENT FOR THE IMPROVEMENT OF A PORTION OF ARTHUR AVENUE, IN THE CITY OF SAN DIEGO, WILL NOT EXCEED THE LIMITATIONS OF THE SPECIAL ASSESSMENT INVESTIGATION, LIMITATION AND MAJORITY PROTEST ACT OF 1931 AND AMENDMENTS THERETO.

WHEREAS, the City Engineer of The City of San Diego, California, did on the 28th day of May, 1940, file with the Clerk of the Council of said City a written report on the proposed improvement of a portion of Arthur Avenue, within the limits and as particularly described in Resolution No. 70681, adopted by the Council of said City January 23, 1940, in conformity with the provisions of the Special Assessment Investigation, Limitation and Majority Protest Act of 1931 and amendments thereto; and

WHEREAS, all investigations and reports provided for by said Act in connection

with the said proposed improvement have been completed; NOW, THEREFORE,

BE IT RESOLVED, By the Council of The City of San Diego, as follows:

That the proposed assessment for the improvement of a portion of ARTHUR AVENUE, within the limits and as particularly described in said Resolution No. 70681, will not exceed the limitations of the Special Assessment Investigation, Limitation and Majority Protest Act of 1931 and amendments thereto.

BE IT FURTHER RESOLVED, that the City Engineer is hereby authorized and directed to prepare the necessary plans and specifications for the grading, paving and otherwise improving of said ARTHUR AVENUE, in said City, within the limits and as particularly described in said Resolution No. 70681.

Passed and adopted by the said Council of the said City of San Diego, California,

this 16th day of July, 1940, by the following vote, to-wit: YEAS - Councilmen: Simpson, Weggenman, Housh, Fish, Flowers and Mayor Benbough

NAYS - Councilmen: None ABSENT-Councilman: Knox

(SEAL)

ATTEST: P.J.BENBOUGH Mayor of the City of San Diego, FRED W. SICK

City Clerk of the City of San Diego, California By AUGUST M. WADSTROM

I HEREBY CERTIFY that the above and foregoing resolution was passed by the Council of the said City of San Diego, at the time and by the vote, above stated.

FRED W. SICK

(SEAL)

City Clerk of the City of San Diego, California By AUGUST M. WADSTROM

RESOLUTION NO. 71827 RESOLUTION DIRECTING THE ASSESSMENT TO BE MADE AND SIGNED BY THE CITY ENGINEER-STRANDWAY

WHEREAS, the Council of The City of San Diego, did on the 28th day of May, 1940, pass Resolution of Intention No. 71483, ordering certain work and improvements to be made in pursuance of proceedings taken under the "Improvement Act of 1911" and which are described in said Resolution of Intention, reference to said Resolution being hereby expressly made for further particulars; and

WHEREAS, said Council desires that the assessment hereafter to be made in the proceeding shall be made and signed by the City Engineer; NOW, THEREFORE,

BE IT RESOLVED, By the Council of The City of San Diego, as follows: That the assessment hereafter to be made, covering cost and expenses of the work to be done and improvement to be made, as described in said Resolution of Intention No. 71483, shall be made and signed by the City Engineer instead of by the Superintendent of Streets of said City.

Passed and adopted by the said Council of the said City of San Diego, California,

this 16th day of July, 1940, by the following vote, to-wit:

YEAS - Councilmen: Simpson, Weggenman, Housh, Fish, Flowers and Mayor Benbough

NAYS - Councilmen: None ABSENT-Councilman: Knox

ATTEST: P.J.BENBOUGH

Mayor of the City of San Diego, California

FRED W. SICK

City Clerk of the City of San Diego, California

By AUGUST M. WADSTROM

Deputy

I HEREBY CERTIFY that the above and foregoing resolution was passed by the Council of the said City of San Diego, at the time and by the vote, above stated.

FRED W. SICK

(SEAL)

(SEAL)

City Clerk of the City of San Diego, California By AUGUST M. WADSTROM

Deputy

RESOLUTION NO. 71828 RESOLUTION DIRECTING THE WORK TO BE DONE UNDER THE DIRECTION OF THE CITY ENGINEER-STRANDWAY

WHEREAS, the Council of The City of San Diego did, on the 28th day of May, 1940, pass its Resolution of Intention No. 71483 to order certain work to be done and improvement to be made in portions of STRANDWAY, which Resolution of Intention is hereby expressly referred to for further particulars, and said Council did thereafter on the 16th day of July, 1940, duly pass its Resolution Ordering Work No. 71814, ordering said work to be done and said improvement to be made in said Strandway, which said Resolution Ordering Work is also hereby referred to for further particulars; and

WHEREAS, said Council desires that said work be done under the direction of the

City Engineer of said City; NOW, THEREFORE,

BE IT RESOLVED, By the Council of The City of San Diego, as follows: That said Council does hereby direct that the aforesaid work shall be done under the direction of the City Engineer of said City, and the materials used shall comply with said specifications and be to the satisfaction of said City Engineer, instead of the Superintendent of Streets of said City.

Passed and adopted by the said Council of the said City of San Diego, California,

this 16th day of July, 1940, by the following vote, to-wit:

YEAS - Councilmen: Simpson, Weggenman, Housh, Fish, Flowers and Mayor Benbough

NAYS - Councilmen: None ABSENT-Councilman: Knox

(SEAL)

ATTEST: P.J.BENBOUGH Mayor of the City of San Diego, California FRED W. SICK

City Clerk of the City of San Diego, California

By AUGUST M. WADSTROM

Deputy

I HEREBY CERTIFY that the above and foregoing resolution was passed by the Council of the said City of San Diego, at the time and by the vote, above stated.

(SEAL)

FRED W. SICK City Clerk of the City of San Diego, California By AUGUST M. WADSTROM

Deputy

RESOLUTION NO. 71829

RESOLUTION DIRECTING THE ASSESSMENT TO BE MADE AND SIGNED BY THE CITY ENGINEER-GARRISON STREET AND EVERGREEN STREET.

WHEREAS, the Council of The City of San Diego, did on the 11th day of June, 1940, pass Resolution of Intention No. 71582, ordering certain work and improvements to be made in pursuance of proceedings taken under the "Improvement Act of 1911" and which are described in said Resolution of Intention, reference to said Resolution being hereby expressly made for further particulars; and

WHEREAS, said Council desires that the assessment hereafter to be made in the pro-

ceeding shall be made and signed by the City Engineer; NOW, THEREFORE,

BE IT RESOLVED, By the Council of The City of San Diego, as follows: That the assessment hereafter to be made, covering cost and expenses of the work to be done and improvement to be made, as described in said Resolution of Intention No. 71582, shall be made and signed by the City Engineer instead of by the Superintendent of Streets of said City.

Passed and adopted by the said Council of the said City of San Diego, California

this 16th day of July, 1940, by the following vote, to-wit: YEAS - Councilmen: Simpson, Weggenman, Housh, Fish, Flowers and Mayor Benbough

NAYS - Councilmen: None ABSENT-Councilman: Knox

(SEAL)

ATTEST: P.J.BENBOUGH

Mayor of the City of San Diego, California FRED W. SICK

City Clerk of the City of San Diego, California

By AUGUST M. WADSTROM

I HEREBY CERTIFY that the above and foregoing resolution was passed by the Council of the said City of San Diego, at the time and by the vote, above stated.

(SEAL)

FRED W. SICK City Clerk of the City of San Diego, California By AUGUST M. WADSTROM

Deputy

RESOLUTION NO. 71830 RESOLUTION DIRECTING THE WORK TO BE DONE UNDER THE DIRECTION

OF THE CITY ENTINEER - GARRISON STREET AND EVERGREEN STREET. WHEREAS, the Council of The City of San Diego did, on the 11th day of June, pass its Resolution of Intention No. 71582 to order certain work to be done and improvement to be made in portions of GARRISON STREET and EVERGREEN STREET, which Resolution of Intention is hereby expressly referred to for further particulars, and said Council did thereafter on the 16th day of July, 1940, duly pass its Resolution Ordering Work No. 71815, ordering said work to be done and said improvement to be made in said Garrison Street and Evergreen Street, which said Resolution Ordering Work is also hereby referred to for further particulars; and

WHEREAS, said Council desires that said work be done under the direction of the

City Engineer of said City; NOW, THEREFORE,

BE IT RESOLVED, By the Council of The City of San Diego, as follows:
That said Council does hereby direct that the aforesaid work shall be done under
the direction of the City Engineer of said City, and the materials used shall comply with
said specifications and be to the satisfaction of said City Engineer, instead of the Superintendent of Streets of said City.

Passed and adopted by the said Council of the said City of San Diego, California,

this 16th day of July, 1940, by the following vote, to-wit:

YEAS - Councilmen: Simpsoh, Weggenman, Housh, Fish, Flowers and Mayor Benbough NAYS - Councilmen: None

ABSENT-Councilman: Knox

(SEAL)

ATTEST: P.J.BENBOUGH

Mayor of the City of San Diego, California

FRED W. SICK

City Clerk of the City of San Diego, California

By AUGUST M. WADSTROM

Deputy
I HEREBY CERTIFY that the above and foregoing resolution was passed by the Council of the said City of San Diego, at the time and by the vote, above stated.

(SEAL)

FRED W. SICK
City Clerk of the City of San Diego, California
By AUGUST M. WADSTROM

Deputy

RESOLUTION NO. 71831

BE IT RESOLVED By the Council of the City of San Diego, as follows:

That the Diagram of the property affected or benefited by the work of improvement to be done on paving the Alley in Block 152, Mission Beach, in said City of San Diego, as described in Resolution of Intention No. 70962, and to be assessed to pay the expenses thereof, which said diagram has been made by the City Engineer of The City of San Diego, California, pursuant to directions from this Council, and which said diagram is dated July 11th 1940, be, and the same is hereby approved.

And the Clerk of said City is directed at the same time of this approval, to certify the fact and date thereof, and to immediately deliver said diagram so certified to

the City Engineer of said City.

RESOLUTION NO. 71832

BE IT RESOLVED By the Council of the City of San Diego, as follows:

That the Diagram of the property affected or benefited by the work of improvement to be done on Monroe Avenue and Mission Avenue in said City of San Diego, as described in Resolution of Intention No. 70876, and to be assessed to pay the expenses thereof, which said diagram has been made by the City Engineer of The City of San Diego, California, pursuant to directions from this Council, and which said diagram is dated July 15, 1940, be, and the same is hereby approved.

And the Clerk of said City is directed at the same time of this approval, to certify the fact and date thereof, and to immediately deliver said diagram so certified to

the City Engineer of said City.

RESOLUTION NO. 71833
Portion of Date Street

WHEREAS, the Council of The City of San Diego proposes to adopt a resolution of intention under the Improvement act of 1911, Stat. 1911, p. 730, and amendments thereto, for the grading, paving and otherwise improving of DATE STREET, between the southerly prolongation of the east line of Granada Avenue and the west line of Dale Street, in the City of San Diego, California; and

WHEREAS, the Council of The City of San Diego, pursuant to the authority vested in them by the provisions of the Improvement Act of 1911, and amendments thereto, will invite sealed proposals or bids for doing all of the work hereinbefore described, within

said above described limits; NOW, THEREFORE,

BE IT RESOLVED, By the Council of The City of San Diego, as follows:

That in connection with said work and in accordance with the provisions of Art.

XII of the Charter of The City of San Diego, this Council does hereby ascertain and declare that the prevailing rate of per diem wages paid by private employers in the City of San Diego for the same quality of service for a day of eight (8) hours for each craft, laborer, type of workman or mechanic needed to execute said work is as follows:

	Per 8 hour day	Per hour
Asphalt raker	\$ 5.00	\$ 0.625
Asphalt spreader	., 5 . 00	0.625
Auto mechanic4	6.00	0.75
Backfill machine operator	6 . 00	0.75
Blacksmith	6.00	0.75
Blademan	6.00	0.75
Bricklayer	12.00	1.50
Bricklayer tender	7.00	0.875
Bulldozer operator	6.00	0.75
Bulldozer operator over 50 HP	10.00	1.25
Carpenter	8.00	1.00
Caulker	6.00	0.75
Cement finisher	10.00	1.25
Clerk	6.00	0.75
Compressor operator	10.00	1.25
Concrete mixerman	7.00	0.875
Concrete spreader	5.00	0.625
Concrete tamper	5.00	0.625
Crane operator	9.00	1.125
Driller	7.00	0.875
Drill sharpener	6.00	0.75
Electrician	10.00	1.25
Engineer, hoisting	10.00	1.25
Engineer, asphalt plant	10.00	1.25
Finish machine operator	6.00	0.75
Form setter	6.00	0.75
Jackhammer man	7.00	0.875
Kettleman, asphalt or lead	6.00	0.75

Laborer, common Materialman Pipelayer Plumber Powderman Pumpman Reinforcing steel worker Road Grader operator Roller operator Shovel operator, 1 yard and over Shovel operator, less than 1 yard Shovel fireman and watchman Shovel oiler Teamster Tractor operator, over 50 HP Tractor operator, 50 HP and under	Per 8 hour day \$ 5.00 6.00 6.00 10.00 6.00 10.00 6.00 10.00 8.00 7.00 6.00 5.00 10.00 6.00	Per hour 0.625 0.75 0.75 0.75 1.25 0.75 1.25 0.75 1.25 1.25 1.25 1.00 0.875 0.75 0.625 1.25 0.75
Teamster Tractor operator, over 50 HP	5.00 10.00	0.625 1.25
Welder Skilled labor not above listed	11.00 8.00	1.375 1.00

Legal holidays, including Sundays and Saturdays where crafts work a five day week, and other overtime when permitted by haw, to be paid for at the rate of time and one half.

The foregoing schedule of prevailing rates of per diem wages and rates for overtime and legal holidays, is based, unless otherwise specified, upon a working day of eight hours. In the event that laborers, workmen and mechanics are employed less than eight hours per day, or other basis specified, the per diem wages shall be deemed to be that fraction of the foregoing rates that the number of hours of employment bears to eight hours or other basis specified.

Passed and adopted by the said Council of the said City of San Diego, California,

this 16th day of July, 1940, by the following vote, to-wit:

YEAS - Councilmen: Simpson, Weggenman, Housh, Fish, Flowers and Mayor Benbough NAYS - Councilmen: None

ABSENT-Councilmen: Know

(SEAL)

Mayor of the City of San Diego, California FRED W. SICK

City Clerk of the City of San Diego, California
By AUGUST M. WADSTROM

Deputy

I HEREBY CERTIFY that the above and foregoing resolution was passed by the Council of the said City of San Diego, at the time and by the vote, above stated.

FRED W. SICK
City Clerk of the City of San Diego, California

(SEAL)

By AUGUST M. WADSTROM
Deputy

RESOLUTION NO. 71834

PORTIONS OF SIESTA DRIVE, MADISON AVENUE AND CAJON WAY
WHEREAS, the Council of The City of San Diego proposes to add

WHEREAS, the Council of The City of San Diego proposes to adopt a resolution of intention under the Improvement Act of 1911, Stat. 1911, p. 730, and amendments thereto, for the grading, paving and otherwise improving of SIESTA DRIVE, between the west line of 55th Street and its westerly termination in Cajon Terrace; MADISON AVENUE, between the west line of 55th Street and its westerly termination in Cajon Terrace; and CAJON WAY, between the northerly line of Madison Avenue and the southerly line of Siesta Drive, in the City of San Diego, California; and

WHEREAS, the Council of The City of San Diego, pursuant to the authority vested in them by the provisions of the Improvement Act of 1911, and amendments thereto, will invite sealed proposals or bids for doing all of the work hereinbefore described, within said above described limits; NOW, THEREFORE,

BE IT RESOLVED, By the Council of The City of San Diego, as follows:

That in connection with said work and in accordance with the provisions of Art.

XII of the Charter of The City of San Diego, this Council does hereby ascertain and declare that the prevailing rate of per diem wages paid by private employers in the City of San Diego for the same quality of service for a day of eight (8) hours for each craft, laborer, type of workman or mechanic needed to execute said work is as follows:

•	Per 8 hour	day	
Asphalt raker	\$ 5.00		\$ 0.625
Asphalt spreader	5.00	1	0.625
Auto mechanic	6.00		0.75
Backfill machine operator	6.00		0.75
Blacksmith	6.00		0.75
Blademan	6.00		0.75
Bricklayer	12.00		1.50
Bricklayer tender	7.00	}	0.875
Bulldozer operator	6.00		0.75
Bulldozer operator over 50 HP	10.00		1.25
Carpenter	8.00		1.00
Caulker	6.00		0.75
Cement finisher	10.00		1.25
Clerk	6.00		0.75
Compressor operator	10.00		1.25
Concrete mixerman	7.00		0.875
Concrete spreader	5.00		0.625
Concrete tamper	5.00		0.625
Crane operator	9.00		1.125
Driller	7.00		0.875
Drill sharpener	6.00		0.75
Electrician	10.00		1.25
Engineer, hoisting	10.00		1.25
Engineer, asphalt plant	10.00		1.25
		,	

Finish machine operator Form setter Jackhammer man Kettleman, asphalt or lead Laborer, common Materialman Pipelayer Plumber Powderman Pumpman Reinforcing steel worker Road grader operator Roller operator Shovel operator, 1 yard and over Shovel operator, less than 1 yard Shovel fireman and watchman Shovel oiler Teamster Tractor operator, over 50 HP Tractor operator, 50 HP and under Time keeper Trenching machine operator Truck driver, 15,500 lbs and under Truck driver, over 15,500 lbs Watchman Welder	Per 8 hour day \$ 6.00 6.00 7.00 6.00 5.00 6.00 10.00 6.00 10.00 6.00 10.00 8.00 7.00 6.00 5.00 10.00 5.44 6.00 5.00 11.00	Per hour \$ 0.75 0.75 0.875 0.625 0.75 0.75 1.25 0.75 1.25 1.25 1.00 0.875 0.75 0.625 1.25 0.75 0.625 1.25 0.75 0.625 1.25
Skilled labor not above listed	8.00	1.00

Legal holidays, including Sundays and Saturdays where crafts work a five day week, and other overtime when permitted by law, to be paid for at the rate of time and one half.

The foregoing schedule of prevailing rates of per diem wages and rates for overtime and legal holidays, is based, unless otherwise specified, upon a working day of eight hours. In the event that laborers, workmen and mechanics are employed less than eight hours per day, or other basis specified, the per diem wages shall be deemed to be that fraction of the foregoing rates that the number of hours of employment bears to eight hours, or other basis specified.

Passed and adopted by the said Council of the said City of San Diego, California,

this 16th day of July, 1940, by the following vote, to-wit:

YEAS - Councilmen: Simpson, Weggenman, Housh, Fish, Flowers and Mayor Benbough

NAYS - Councilmen: None ABSENT-Councilman: Knox

(SEAL)

ATTEST: P.J.BENBOUGH Mayor of the City of San Diego, California FRED W. SICK

City Clerk of the City of San Diego, California By AUGUST M. WADSTROM

Deputy

I HEREBY CERTIFY that the above and foregoing resolution was passed by the Council of the said City of San Diego, at the time and by the vote, above stated.

FRED W. SICK

City Clerk of the City of San Diego, California

(SEAL)

By AUGUST M. WADSTROM Deputy

RESOLUTION NO. 71835

WHEREAS, the Harbor Commission of The City of San Diego, pursuant to the powers vested in said Commission by Section 54 of the Charter of said City, has entered into a lease of certain portions of the tidelands with Howard S. Wright, doing business under the name and style of Wright's Auto Park, for a period of five (5) years, beginning on the 1st day of July, 1940, upon the terms and conditions contained in the form of lease, copy of which is hereto attached and made a part of this resolution; NOW, THEREFORE, BE IT RESOLVED By the Council of The City of San Diego, as follows:

That said lease, copy of which is hereto attached, between the Harbor Commission and Howard S. Wright, doing business under the name and style of Wright's Auto Park, be, and the same is hereby in all respects ratified, confirmed and approved.

BE IT FURTHER RESOLVED, that the City Clerk be, and he is hereby directed to cause certified copies of this resolution to be attached to the original and duplicate original of said lease.

BE IT FURTHER RESOLVED, that Resolution No. 71682, adopted by the Council of The City of San Diego June 25, 1940, be, and the same is hereby repealed.

Approved as to form by H.B.Daniel

LEASE THIS INDENTURE OF LEASE, made and entered into this day of , 1940, by and between THE CITY OF SAN DIEGO, a municipal corporation in the County of San Diego, State of California, acting by and through the Harbor Commission of said City, as Lessor, hereinafter sometimes called the City, and HOWARD S. WRIGHT, doing business under the name and style of WRIGHT'S AUTO PARK, as Lessee, WITNESSETH:

That the City, lessor as aforesaid, does by these presents demise and let unto the lessee, upon the terms and conditions, and for the purposes and uses hereinafter recited, and the lessee hereby hires and accepts from the City, upon the terms and conditions and for the uses and purposes hereinafter recited, all those lands bordering and extending into the Bay of San Diego, and being a portion of those lands conveyed to The City of San Diego by the State of California under the provisions of that certain Act of the Legislature, entitled, "An Act conveying certain tidelands and lands lying under inland navigable waters situated in the Bay of San Diego to the city of San Diego, in furtherance of navigation and commerce and the fisheries, and providing for the government, management and control thereof," approved on the first day of May, 1911, and as subsequently amended, more particularly described as follows, to-wit:

Beginning at a point 599.40 feet northerly from the north line of Broadway on the westerly line of Pacific Highway (formerly Atlantic Street), as said westerly line is shown upon Municipal Tideland Subdivision Tract No. 1, filed in the office of the City Clerk of The City of San Diego as Document No. 100007; thence northwesterly at right angles to said westerly line of Pacific Highway a distance of 102.02 feet to the true point or place of

beginning; thence north 0° 01' 40" east a distance of 100.60 feet to a point; thence north 89° 58' 20" west a distance of 265.73 feet to a point; thence south 45° 01' 40" west a distance of 30.5 feet to a point; thence north 89° 58' 20" west a distance of 110.80 feet to a point; thence south 0° 01' 40" west a distance of 338.42 feet to a point; thence south 89° 58' 20" east a distance of 51.50 feet to a point; thence north 0° 01' 40" east a distance of 92.50 feet to a point; thence north 6° 46' 40" east, a distance of 119.83 feet to a point; thence south 89° 58' 20" east a distance of 311.25 feet to a point; thence north 50° 08' 50" east a distance of 27.73 feet to a point; thence north 0° 01' 40" east a distance of 30.10 feet to the true point or place of beginning, containing an area of 68,032 square feet, or 1.56 acres.

The lands hereinabove described being shown on the map or plat attached hereto,

marked Exhibit "A", and made a part of this lease.

TO HAVE AND TO HOLD the said premises and each and every part thereof unto the said lessee for the period of five (5) years beginning on the ____ day of ____, 1940, and ending on the ____ day of ____, 1945, unless sooner terminated as herein provided, at the following rentals:

A sum of money equal to fifteen per cent (15%) of the total gross receipts derived from parking, five per cent (5%) of the total gross receipts derived from service sales, three per cent (3%) of the total gross receipts derived from the sale of merchandise, and one per cent (1%) of the total gross receipts derived from the sale of used cars; PROVIDED, HOWEVER, that the minimum rental to be paid hereunder shall be one hundred dollars (\$100.00) per month; said rentals to be paid as follows:

One hundred dollars (\$100.00), payable in advance on the first day of each and every month during the term of this lease. The balance of said rentals, based upon the percentages hereinabove set forth, shall be payable annually on the day of of each and

every year during the term of this lease.

In this connection the lessee hereby covenants and agrees that he will at all times during the life of this lease keep true, accurate and complete records of all sales made by him at the leased premises, and at the close of each fiscal year he will render a statement to the lessor showing all sales made by him on said leased premises during the preceding year, together with the amount payable to the lessor as hereinabove provided, and will accompany the same with a remittance of the amount so shown to be due; provided, however, that the lessor shall, through its duly authorized agents or representatives, have the right at any and all reasonable times to examine and audit said records for the purpose of determining the accuracy thereof, and of the annual statements of sales hereinabove required to be made.

Neither the whole, nor any part of this lease shall be assignable or transferable, nor shall the lessee have the right to sublet the leased premises, or any part thereof, without the consent of the Harbor Commission evidenced by resolution duly and regularly

passed and adopted.

The Council of said City and the Harbor Commission of said City and the people of said City hereby reserve the right and privilege to annul, change or modify this lease in such manner as may seem proper, upon the payment to said lessee of reasonable compensation for damages occasioned by said annulment, change or modification. The reasonable compensation herein provided to be paid to the lessee shall be based upon and limited to compensation for the actual value of such buildings, structures and physical improvements placed upon the demised premises by the lessee as are required, authorized or permitted under the terms of this lease, and shall not be held to include compensation to said lessee for any damage to, interference with, or loss of business or francise occasioned by any such annulment, change or modification.

In addition to the foregoing provisions, it is hereby agreed by the parties to this lease that the same is granted and accepted upon the further terms and conditions here-

inafter provided, to-wit:

(1) That the demised premises shall be used for the purpose of conducting and maintaining thereon an auto park, including the business of selling used cars and parts, gasoline, oil and tires, and/or any other business in connection with the conduct and maintenance of an auto park not inconsistent with the laws under which the leased land is held by the City. The lessee shall have the right to construct such buildings as may be necessary or convenient for conducting or carrying on the above-named business.

(2) That said lessee shall at the expiration or termination of this lease have the right, and shall be required, to remove all improvements placed upon said premises by

him.

(3) That all plans for buildings and improvements to be erected or placed upon said leased premises shall comply with all the ordinances of The City of San Diego, and shall be subject to the approval of the Harbor Commission and the Planning Commission of said City.

(4) At no time during the life of this lease shall The City of San Diego be required to make any improvement on or for the benefit of the said leased lands hereinabove

described.

(5) In the event that the lessee shall fail to establish and maintain the business above provided for upon the said leased land, or shall fail to fulfill in any manner the uses and purposes for which the said premises are leased, as above stated, or shall fail or refuse to perform the obligations by him under this lease undertaken, then and in that event this lease shall terminate, and said lessee shall have no further rights hereunder, and the said lessee shall remove from said demised premises and shall have no further right or claim thereto, and the said City shall immediately thereupon, without recourse to the courts, have the right to take possession of said premises, and said lessee shall forfeit all rights and claims thereto and hereunder; and said lessee, in accepting this lease, hereby acknowledges the right of said City to take possession of said premises immediately upon the neglect or refusal of said lessee to comply with the terms and conditions hereinbefore mentioned.

(6) Reference is hereby made to all laws as now existing, or as hereafter amended or enacted, applicable to the leasing of tidelands by The City of San Diego, and by such reference all restrictions or conditions imposed, or reservations made therein are made a part of this lease with like effect as though the same were expressly set forth herein.

IN WITNESS WHEREOF, a majority of the members of the Harbor Commission of The City of San Diego have hereunto subscribed their names as and for the act of said City, and the said Lessee has hereunto subscribed his name, the day and year first hereinabove written.

THE CITY OF SAN DIEGO Lessor.

Lessee. Doing business under the name and style of WRIGHT'S AUTO PARK.

Members of the Harbor Commission.

I hereby approve the form of the foregoing Lease this 3d day of July, 1940. D.L.AULT

City Attorney

By H.B.DANIEL

Assistant City Attorney Passed and adopted by the said Council of the said City of San Diego, California, this 16th day of July, 1940, by the following vote, to-wit:

YEAS - Councilmen: Simpson, Weggenman, Housh, Fish, Flowers and Mayor Benbough.

NAYS - Councilmen: None ABSENT-Councilman: Knox

(SEAL)

ATTEST: P.J.BENBOUGH Mayor of the City of San Diego, California

FRED W. SICK City Clerk of the City of San Diego, California By AUGUST M. WADSTROM

I HEREBY CERTIFY that the above and foregoing resolution was passed by the Council of the said City of San Diego, at the time and by the vote, above stated.

(SEAL)

FRED W. SICK City Clerk of the City of San Diego, California By AUGUST M. WADSTROM

Deputy

RESOLUTION NO. 71836

WHEREAS, in accordance with the provisions of Sections 194 and 195 of the Streets and Highway Code, the Department of Public Works of the State of California shall expend or cause to be expended within the cities of the State from the State Highway Fund, an amount equal to the net revenue derived from the quarter cent per gallon of tax on motor vehicle fuel upon streets of major importance as are agreed upon by the Department and the legislative bodies of the cities of this State; NOW, THEREFORE,

BE IT RESOLVED, By the Council of The City of San Diego, as follows: That the City Manager of said City be, and he is hereby authorized to execute and forward to the Division of Public Works of the State of California the project statement covering the expenditure of funds for the improvement of WASHINGTON STREET, from Fourth Avenue to Lincoln Avenue; MISSION BOULEVARD, from West Point Loma Boulevard to Pacific Beach Drive; and HARBOR STREET, between 26th Street and Division Street, as streets of major importance, in the City of San Diego, California, as set forth in Document No. 321617, on file in the office of the City Clerk of said City.

BE IT FURTHER RESOLVED, that the City Clerk of said City be, and he is hereby authorized and directed to forward a certified copy of this resolution to the Secretary of the California Highway Commission of the State of California.

Approved as to form by H.B.DANIEL

Passed and adopted by the said Council of the said City of San Diego, California, this 16th day of July, 1940, by the following vote, to-wit:

YEAS - Councilmen: Simpson, Weggenman, Housh, Fish, Flowers and Mayor Benbough.

NAYS - Councilmen: None ABSENT-Councilman: Knox

(SEAL)

ATTEST: P.J.BENBOUGH Mayor of the City of San Diego, California FRED W. SICK

City Clerk of the City of San Diego, California By AUGUST M. WADSTROM

I HEREBY CERTIFY that the above and foregoing resolution was passed by the Council of the said City of San Diego, at the time and by the vote, above stated. FRED W. SICK

(SEAL)

City Clerk of the City of San Diego, California By AUGUST M. WADSTROM

Deputy

RESOLUTION NO. 71837

WHEREAS, the State Highway Commission and The City of San Diego have entered into a Memorandum of Agreement, a copy of which is filed in the office of the City Clerk of said City under Document No. 304478, under date of September 7, 1937, and supplemented by Document No. 311269, under date of December 8, 1938, covering the work to be done on streets of major importance within the City limits, in accordance with the provisions of Chapter 767, Statutes of 1933; and

WHEREAS, Project 5b of the above mentioned agreements provides for the acquisition of certain lands for the extension of Washington Street, in the City of San Diego, from Fifth Avenue to Lincoln Avenue; and

WHEREAS, the City Manager has recommended the purchase of the following described parcel of real property, excepting the improvements thereon, to-wit:

PARCEL 10. Portions of Lot 43 (except the easterly 10.00 feet thereof), Fleischer's Addition to San Diego, according to the Map thereof No. 811, filed in the office of the County Recorder of San Diego County, California; ALSO,

A portion of Monterey Avenue closed to public use by Resolution No. 54110 of the Common Council of the City of San Diego, California, June 23, 1930, lying contiguous to and adjoining said Lot 43 (except the easterly 10.00 feet thereof), said parcels of land being more particularly described as follows, to-wit:

Commencing at a point on the southerly prolongation of thewesterly line of said Lot 43 which bears South 0° 19' 00" East 30.00 feet from the southwesterly corner of said Lot 43 as shown on said Map No. 811, said point of commencement being also a point on the northerly line of Washington Street, formerly Monterey Avenue, as located and established at this date, viz: June 17, 1940; thence North 89° 40' 00" East along the northerly line of said Washington Street to an intersection with the southerly prolongation of the westerly line of the easterly 10.00 feet of said Lot 43; thence North 0° 19' oo" West along the southerly prolongation of the westerly line of the easterly 10.00 feet of said Lot 43 and along the westerly line of said easterly 10.00 feet, a distance of 45.06 feet to apoint; thence South 80° 49' 30" West a distance of 40.48 feet to a point on the westerly line of said Lot 43 which bears North 0° 19' 00" West 8.84 feet from the southwesterly corner of said Lot 43 as shown on said Map No. 811; thence South 0° 19' 00" East along the westerly line of said Lot 43 and along the southerly prolongation thereof, a distance of 38.84 feet to the point of commencement; excepting and reserving the structures thereon; ALSO

PARCEL 43: All that portion of Lot 43 (except the easterly 10.00 feet thereof), said Fleischer's Addition to San Diego, lying northerly from the following described line: Commencing at a point on the westerly line of said Lot 43 which bears North 0° 19' 00" West 66.00 feet from the southwesterly corner of said Lot 43 as shown on said Map No. 811; thence northeasterly on a direct line to a point on thewesterly line of the easterly 10.00 feet of said Lot 43 which bears North 0° 19' 00" West 88.00 feet from the southwesterly corner of the easterly 10.00 feet of said Lot 43 as said Lot is shown on said Map No. 811;

for the following price, to-wit: the sum of Seventeen Hundred Four and 55/100 Dollars (\$1704.5 5); NOW. THEREFORE.

BE IT RESOLVED, By the Council of The City of San Diego, as follows:
That the City Manager be, and he is hereby authorized to purchase the real
property hereinabove described, at and for the price hereinabove set forth, all for the
purpose of extending Washington Street, in the City of San Diego, California, from Fifth
Avenue to Lincoln Avenue, in accordance with the provisions of Project 5b of the Agreement
hereinabove mentioned; and said City Manager is hereby authorized to draw requisitions on
the Rights of Way Trust and Revolving Fund, in the amount hereinabove set forth.

BE IT FURTHER RESOLVED, that the City Manager be, and he is hereby authorized to expend the sum of Fifty Dollars (\$50.00), or any portion thereof, necessary for the payment of any escrow charges or incidental expenses in connection with the acquisition of the real property hereinabove described, said funds to be withdrawn by requisition of the Manager from said Rights of Way Trust and Revolving Fund.

Passed and adopted by the said Council of the said City of San Diego, California,

this 16th day of July, 1940, by the following vote, to-wit:

YEAS - Councilmen: Simpson, Weggenman, Housh, Fish, Flowers and Mayor Benbough

NAYS - Councilmen: None ABSENT-Councilman: Knox

(SEAL)

ATTEST: P.J.BENBOUGH
Mayor of the City of San Diego, California
FRED W. SICK

City Clerk of the City of San Diego, California By AUGUST M. WADSTROM

Deputy

I HEREBY CERTIFY that the above and foregoing resolution was passed by the Council of the said City of San Diego, at the time and by the vote, above stated.

FRED W. SICK

(SEAL)

City Clerk of the City of San Diego, California
By AUGUST M. WADSTROM

Deputy

RESOLUTION NO. 71838

WHEREAS, the City Manager, in a communication to the City Council dated July 8, 1940, and filed with the City Clerk on July 9, 1940, as Document No. 321539, recommended a contract between The City of San Diego and the County of San Diego for the installation and operation of a remote control service from the City's radio station to the Sheriff's office, to assist the County in blocking the escape of criminals and apprehending them prior to their departure from the County; and

WHEREAS, the City Manager recommended in said communication that said contract be entered into for the term of five (5) years, and which communication with said recommendation was referred to the City Attorney for the preparation of the necessary legal instruments in connection therewith; and

WHEREAS, it is the desire of said County to provide for a term of two (2) years only, and to continue thereafter until terminated by either party in writing, by giving

whereas, the City Manager recommends the change in the term of said contract from five (5) years to the term of two (2) years, with right to terminate the same upon six (6) months notice, as aforesaid; NOW, THEREFORE,

BE IT RESOLVED, By the Council of The City of San Diego, as follows:

That the City Manager be, and he is hereby authorized and directed, on behalf of
The City of San Diego, to enter into an agreement with the County of San Diego for the
purposes, term and manner as aforesaid, as per copy of said agreement now on file with
the City Clerk as Document No. 321634.

Approved as to form by JAMES J. BRECKENRIDGE

Passed and adopted by the said Council of the said City of San Diego, California, this 16th day of July, 1940, by the following vote, to-wit:

YEAS - Councilmen: Simpson, Weggenman, Housh, Fish, Flowers and Mayor Benbough

NAYS - Councilmen: None ABSENT-Councilman: Knox

(SEAL)

ATTEST: P.J.BENBOUGH

Mayor of the City of San Diego, California

FRED W. SICK

City Clerk of the City of San Diego, California

By AUGUST M. WADSTROM

Deputy
I HEREBY CERTIFY that the above and foregoing resolution was passed by the Council of the said City of San Diego, at the time and by the vote, above stated.

(SEAL)

FRED W. SICK
City Clerk of the City of San Diego, California
By AUGUST M. WADSTROM

Deputy

RESOLUTION NO. 71839

BE IT RESOLVED by the Council of the City of San Diego, as follows:
That the City Manager be, and he is hereby authorized to enter into a contract
with Dr. Carl Wilson, as consulting technologist on water purification, at a compensation
of One Hundred Dollars (\$100.00) per month, provided that such agreement shall be subject
to termination by the City at any time upon thirty (30) days' written notice being given to
the said Dr. Carl Wilson.

RESOLUTION NO. 71840

BE IT RESOLVED by the Council of the City of San Diego, as follows:

That the City Manager of said City be, and he is hereby authorized and emplowered to enter into a contract with the United States Forest Service for the payment by the City of a portion of the expense of maintaining and operating a lookout on Lyons Peak and a Fire Guard Station in San Diego River in the vicinity of El Capitan Dam during the fiscal year

1940-41, said payment not to exceed the sum of \$1320.00 during the year, at the rate of \$220.00 per month.

RESOLUTION NO. 71841

BE IT RESOLVED by the Council of the City of San Diego, as follows: That the patent issued by Culbert L. Olson, Governor of the State of California, bearing date of June 11, 1940, conveying to The City of San Diego for irrigation and reclamation purposes Lot three (or the fractional southwest quarter of the southeast quarter) of fractional Section 36, Township 14 south, Range 1 West, San Bernardino Meridian, be, and the same is hereby accepted on the conditions therein expressed; And the City Clerk of said City is hereby authorized and directed to file the said

patent of record in the office of the County Recorder of San Diego County, California,

together with a certified copy of this resolution.

RESOLUTION NO. 71842

BE IT RESOLVED by the Council of the City of San Diego, as follows: That the permit of the County of San Diego, dated July 1, 1940, granting to The City of San Diego permission to lay, operate and maintain a 10" water pipe line for the conducting of water impounded by said City to the Marine Camp known as Camp Holcomb along the following described highway: Beginning at a point on the present existing public highway known as County Road Survey No. 341, at its intersection with the easterly boundary line of the City of San Diego; thence in an easterly direction a distance of about 17,460 feet to an intersection with the present existing public highway known as State Highway No. 395 from Murphy Canyon to Escondido, be, and the same is hereby accepted on the conditions therein expressed.

RESOLUTION NO. 71843

BE IT RESOLVED by the Council of the City of San Diego, as follows: That the deed of Consolidated Aircraft Corporation, executed in favor of The City of San Diego, bearing date July 13, 1940, granting to said City an easement for the purpose of a right of way ten feet in width for the construction, operation and maintenance of a twenty-four inch cast iron water pipe line through, over, along and across Right of Way Lot 117, Block 262, Middletown, according to Partition Map by J.E. Jackson on file in the office of the County Clerk of said San Diego County, excepting therefrom that portion, if any, heretofore or now lying below the mean high tide line of San Diego Bay, together with right of ingress and egress over and across same to operate, repair and maintain said water main, be, and the said deed is hereby accepted.

And the City Clerk of said City is hereby authorized and directed to file the said deed of record in the office of the County Recorder of San Diego County, California, to-

gether with a certified copy of this resolution.

RESOLUTION NO. 71844

BE IT RESOLVED by the Council of the City of San Diego, as follows: That the deed of Constantin Florea, executed in favor of The City of San Diego, bearing date January 29, 1940, conveying to said City an easement and right of way for sewer purposes through, along and across a portion of Lot 2, Tract 1350, according to Map No. 1350, filed in the office of the County Recorder of San Diego County, California, be, and the same is hereby accepted on the conditions therein expressed;

And the City Clerk of said City is hereby authorized and directed to file the said deed of record in the office of the County Recorder of San Diego County, California, together

with a certified copy of this resolution.

RESOLUTION NO. 71845

BE IT RESOLVED by the Council of the City of San Diego, as follows: That the sum of \$200.00 be, and it is hereby allocated from the Newspaper item of the Advertising and Publicity fund of the City of San Diego, as verbally recommended by the Advertising Control Committee, for the purpose of advertising the 1940 Star Class World's Championship meeting to be held in San Diego from August 18th to 25th, to be sponsored by the San Diego Yacht Club.

> RESOLUTION NO. 71846 RESOLUTION OF INTENTION TO HOLD A SPECIAL ELECTION FOR THE ANNEXATION OF A PORTION OF PARTITION OF RANCHO MISSION OF

SAN DIEGO WHEREAS, on the 15th day of July, 1940, a petition was filed with the City Council of The City of San Diego as Document No. 321651, asking that said The City of San Diego annex to said City certain territory described in said petition, and designated as a portion of Partition of Rancho Mission of San Diego, the boundaries of which are hereinafter more specifically described; and

WHEREAS, said petition contained the names of one-fourth (1/4) in number of the qualified electors residing within the territory described in said petition as shown by the registration of voters of the County of San Diego, in which said territory is situate, as required by Section 2 of the Annexation Act of 1913, as amended, Statutes 1933, page 733;

NOW, THEREFORE,

BE IT RESOLVED, By the Council of The City of San Diego, as follows: That pursuant to the terms and provisions of said Annexation Act of 1913, as amended, it is the intention of the City Council of The City of San Diego, California, to call a special election to be held not less than fifty (50) days from the 18th day of July, 1940, submitting to the electors residing in the territory proposed by said petition to be annexed to said City of San Diego the question whether such territory shall be annexed to. incorporated in, and made a part of the City of San Diego. The boundaries of said territory designated as a portion of Partition of Rancho Mission of San Diego are more specifically described as follows:

That portion of Sections 14, 15 and 16, Township 16 South, Range 2 West in Lot 67 of the Partition of Rancho Mission of San Diego, described as follows:

Beginning at the Northeast corner of Lot 9, Block 52, of Grantville, according to County Recorder's Map thereof No. 776; thence Easterly to the Northwest corner of Block 1, Rasonia, Map No. 2134, said corner being also the East 1/4 corner of said Section 14; thence South along the East line of said Section 14 to the Southeast corner thereof; thence West along the South line of Sections 14 and 15 to the Southeasterly corner of that certain parcel of land deeded to the State of California by the San Diego Trust and Savings Bank in

Deed Book 1651, page 252, said point being 1217.26 feet Easterly from the Northwest corner of Lot 21 of the Partition of Rancho Mission of San Diego; thence North 48° 30' East 320.02 feet to the beginning of a curve concave to the west having a radius of 700 feet; thence along said curve through a central angle of 64° 28' a distance of 787.61 feet to a point; thence North 15° 58' West for a distance of 176.06 feet to the beginning of a curve concave to the Southwest having a radius of 600 feet; thence along said curve through a central angle of 27° 19' for a distance of 286.06 feet to a point; thence North 43° 17' West for a distance of 397.49 feet to a point; thence North 14° 03' West 335.57 feet to the beginning of a curve concave to the South having a radius of 250 feet; thence along said curve through a central angle of 104° 47' for a distance of 457.20 feet to a point; thence South 61° 10' West for a distance of 334.06 feet to a point; thence North 48° 10' West 223.33 feet to a point; thence North 86° 42' West 666.00 feet to a point; thence North 37° 17' West 231.34 feet to a point; thence North 68° 25' West 575.75 feet to a point; thence due South 989.93 feet to a point; thence southeasterly along the arc of a curve, the center of which bears South 52° 03' West and having a radius of 500 feet a distance of 201.00 feet to a point; thence south 11° 25' West a distance of 322.63 feet to a point; thence due West a distance of 25 feet to a point; thence due South a distance of 122 feet to a point; thence Southwesterly along the arc of a tangent curve concave to the West, the radius of which is 196.65 feet a distance of 130.36 feet to a point; thence South 37° 59! West tangent to the last described curve a distance of 70 feet to a point; thence Southwesterly along arc of a curve concave to the Southeast, the radius of which is 130 feet, a distance of 70.86 feet to a point of compound curve; thence Southeasterly along the arc of said compounded curve, the center bearing South 83° 15' East and a radius of 600 feet, a distance of 355 feet to a point; thence South 27° 09' East 30 feet; thence southeasterly along the arc of a curve concave to the northeast, having a radius of 225 feet a distance of 140.94 feet to a point of reverse curve; thence southeasterly along the arc of said reverse curve whose center bears South 26° 57' West and a radius of 215 feet for a distance of 236.56 feet; thence due South 50.40 feet to a point on the South line of said Lot 67 of the Partition of Rancho Mission of San Diego; thence Westerly along the South line of Sections 15 and 16 to the Southwest Corner of said Section 16; thence Northerly along the West line of Section 16 to the Southwesterly corner of Lot 1. Block 52, Grantville; thence Easterly along the south line of said Block 52 to the Southeast corner thereof; thence North along the East line of said Block 52 to the point of beginning. NOTICE IS HEREBY GIVEN that on the 13th day of August, 1940, at 10:00 6:clock A.M. in the Council Chamber of the City Hall of said The City of San Diego, at a regular meeting of the City Council of said City, any person owning real property within such territory so proposed to be annexed and having any objections to the proposed annexation, may appear before said City Council and show cause why such territory should not be so annexed.

At any time not later than the hour set for hearing objections to the proposed election, any owner of property within the territory proposed to be annexed may make written protest against the proposed election. Such protest must be in writing and shall state the name or names of the owner or owners of the property affected thereby and the location and area of such property in general terms.

That the City Clerk of The City of San Diego be, and helis hereby directed to caus this Resolution of Intention to be published at least once a week for two successive weeks prior to said 13th day of August, 1940, in The San Diego Union, a daily newspaper of general circulation, published and circulated in said City, and also circulated in said territory proposed to be annexed, and hereby designated for that purpose by the City Council.

Passed and adopted by the said Council of the said City of San Diego, California, this 16th day of July, 1940, by the following vote, to-wit:

YEAS - Councilmen: Simpson, Weggenman, Housh, Fish, Flowers and Mayor Benbough

NAYS - Councilmen: None ABSENT-Councilman: Knox

(SEAL)

ATTEST: P.J.BENBOUGH Mayor of the City of San Diego, California FRED W. SICK . City Clerk of the City of San Diego, California

By AUGUST M. WADSTROM Deputy I HEREBY CERTIFY that the above and foregoing resolution was passed by the Council

of the said City of San Diego, at the time and by the vote, above stated.

FRED W. SICK

(SEAL)

City Clerk of the City of San Diego, California By AUGUST M. WADSTROM

Deputy

I HEREBY CERTIFY that the above and foregoing is a full, true and correct copy of Resolutions Nos. 71789 to 71846 of the Resolutions of the City of San Diego, California as passed and adopted by the Council of said City on the 16th day of July, 1940.

FRED W. SICK City Clerk of the City of San Diego, California

Welen m. Wil Deputy

RESOLUTION NO. 71847 CONFIRMING THE CITY ENGINEER'S ASSESSMENT NO. 1695 FOR WORK UPON THE ALLEY IN BLOCK 46, PARK VILLAS IN THE CITY OF SAN DIEGO, CALIFORNIA, UNDER RESOLUTION OF INTENTION NO. 70294.

Notice of the time and place fixed for the hearing of appeals in the matter of Assessment No. 1695, made by the City Engineer of said City to cover the cost and expenses of the work done upon The Alley in Block 46, Park Villas in said City, under Resolution of Intention No. 70294, adopted by the Council on the 14th day of November, 1940, having been duly given and made in the manner required by law, and the legal time for filing such appeals and the time fixed for hearing thereon having passed and elapsed, and no appeals in the matter of said assessment having been filed, and the Council being satisfied with the correctness of said assessment; NOW, THEREFORE,

BE IT RESOLVED by the Council of the City of San Diego, that the said Assessment No. 1695 of the said City Engineer made to cover the cost and expenses of the work done upon The Alley in Block 46, Park Villas within the limits as described in said Resolution of Intention No. 70294, be, and the same is hereby approved and confirmed, and the City Engineer is hereby authorized to attach his warrant thereto and record the same in the manner and form required

by law. Said warrant shall bear date of this order.

R E S O L U T I O N NO. 71848
BE IT RESOLVED by the Council of the City of San Diego, as follows:
Permission is hereby granted to W.E.Lyon, by James Lyon, agent, 2075 Moore Street to erect three additional residences on part of Lots 1 and 4, Unnumbered Block La Playa. This permit provides for four single-family residences, each on a parcel of more than 5,000 square feet in area, provided the owner deed to the City of San Diego a triangular portion of the property for street purposes adjacent to San Antonio Street as shown on plat attached to the petition, and provided that a private easement assuring each lot access to a public street is granted.

Variance to the restrictions of Ordinance No. 32 New Series be and it is hereby

granted on the property mentioned above.

RESOLUTION NO. 71849 BE IT RESOLVED by the Council of the City of San Diego, as follows: An extension of sixty days time within which to construct a 60-unit Auto Trailer Camp on a portion of Pueblo Lot 240, as granted to Income Properties, Inc., by Resolution No. 71230, is hereby granted from the date of this resolution.

RESOLUTION NO. 71850

BE IT RESOLVED by the Council of the City of San Diego, as follows: Permission is hereby granted to Marion Gebert, 6801 Mohawk Street, to erect three residences on Lots 1 and 2 Block 5, La Mesa Colony. This permit provides for three singlefamily residences on parcels to be divided as follows: the corner Lot to be 59 feet x 110 feet and the two interior lots to be 45.5 feet x 110 feet, provided the setback is maintained on both 68th and Mohawk Streets.

Variance to the restrictions of Ordinance No. 13558 be and it is hereby granted on

the property mentioned above.

RESOLUTION NO. 71851 BE IT RESOLVED by the Council of the City of San Diego, as follows: Permission is hereby granted to C.J.Kiel, 3546 Chamoune Avenue, to construct a third living unit on the rear portion of Lots 35 and 36 Block 8 City Heights Annex #2. Variance to the restrictions of Ordinance No. 13057 is hereby granted on the property mentioned above, for a period of three years only. It is understood that said living unit shall be removed at the expiration of three years.

> RESOLUTION NO. 71852 BE IT RESOLVED by the Council of the City of San Diego, as follows:

Permission is hereby granted to Donald S. Gardner, Bank of America Building, to construct two single-family residences on Lots 19 and 20 Block B Redland Gardens, facing them on Madison Avenue instead of 55th Street, on the following conditions: The houses shall be built according to the plans submitted, that a 20-foot setback be maintained on 55th Street, that the houses maintain a seven-foot setback on Madison Avenue, and that the garage adjacent to the alley on Madison Avenue maintain a four-foot setback.

Variance to the restrictions of Ordinance No. 12794 be and it is hereby granted on

the property mentioned above.

RESOLUTION NO. 71853

BE IT RESOLVED by the Council of the City of San Diego, as follows: Permission is hereby granted to Arnold H. Rodieck, 141 North Cambridge Street, Orange, California, (New Plaza Hotel, San Diego), to operate a plumbing shop and storage yard in connection therewith, in an existing building at 3837 - 43rd Street, on Lots 15 and 16 Block 47, City Heights.

Variance to the restrictions of Ordinance No. 13057 is hereby granted on the pro-

perty mentioned above.

R E S O L U T I O N NO. 71854
BE IT RESOLVED by the Council of the City of San Diego, as follows: Permission is hereby granted to Clara Edwards, 2110 Ft. Stockton Drive, to erect a one-story residence and garage not closer to the property line on Seville Street than ten feet, on Lot 9 Block 4 Bayside Country Club Estates.

The provisions of setback ordinance No. 12321 be and they are hereby suspended on

the property mentioned above.

R E S O L U T I O N NO. 71855
BE IT RESOLVED by the Council of the City of San Diego, as follows:
The petition of Russell B. Wolfe, 4482 - 47th Street, Mrs. Dorothy Cook, 4478 -47th Street, Earl W. Gray, 1414 Van Buren Avenue, for division of assessment number 5 on Assessment Roll No. 1696, covering Lot 22 Granada Tract, for the improvement of 47th Street, be and it is hereby granted.

BE IT FURTHER RESOLVED That the City Engineer is hereby authorized and directed

to divide Lot 22 into three parcels, as follows:

1. The south 40 feet,
2. The north 40 feet of the south 80 feet,

. 3. All except the south 80 feet, measured along the east line.

R E S O L U T I O N NO. 71856
BE IT RESOLVED by the Council of the City of San Diego, as follows:

The petition of the Essery Company, 4141 El Cajon Boulevard, for division on the assessment diagram covering the east 80 feet of Lot 47 Block 1 City Heights, for the improvement of Nile Street, be and it is hereby granted.

BE IT FURTHER RESOLVED That the City Engineer is hereby authorized and directed to divide the east 80 feet of Lot 47 Block 1 City Heights into two parcels, as follows:

1. The north half of the east 80 feet.

2. The south half of the east 80 feet.

RESOLUTION NO. 71857

BE IT RESOLVED by the Council of the City of San Diego, as follows: The tentative map of a proposed subdivision of portion of Lot 22 and the south 77 feet of Lot 21 Carruthers Addition, to be known as WELCH SUBDIVISION, is hereby approved, subject to the following conditions:

1. That sewers be installed to serve all the property except Lot 1.

2. That water mains be installed in front of all lots not now served.

3. That a 10-foot easement to widen 43rd Street be granted. 4. That a 40-foot easement to widen and extend Newton Avenue be granted.

RESOLUTION NO. 71858

WHEREAS, The City of San Diego in the immediate future will invite sealed proposals by advertising in a newspaper of general circulation in the City of San Diego for the construction of the Upas Street Pipe Line Extension in said City; NOW, THEREFORE, BE IT RESOLVED by the Council of the City of San Diego, as follows:

That in accordance with the Charter of the City of San Diego, and particularly Section 193 thereof, the City Council has ascertained the general prevailing rate of per diem wages and rates for legal holiday and overtime work in the locality in which this work is to be performed, for each classification or type of workman or mechanic needed to execut the contract which will be awarded the successful bidder. The prevailing rates so determin ed are as follows:

Trade or Occupation	, ,	Per Diem Wage 8 hours.
Auto Mechanics	`	\$ 6.00
Blacksmiths		φ 6. 00
Blade Men		6.00
Backfill Machine Operators		6.00
Bulldozer Operators		6.00
Carpenters		8.00
Caulkers		6.00
Cement Finishers		10.00
Clerks		6.00
Compressor Operators	. ,	10:00
Concrete Mixermen (10 c.f.capacity and un	nderl	7.00
Concrete Spreaders	1401 /	, 5 . 00
Concrete Tampers		5.00
Crane Operators		9.00
Dragline Operators	,	10.00
Drillers		7.00
DrillESharpeners		6.00
Electricians		10.00
Hoist Operators		10.00
Laborers, Common		5.00
Materialmen		6.00
Mechanics		6.00
Mechanic Trouble Shooters		6.00
Painters		8.00
Pipe Layers		6.00
Pipe Fitters		10.00
Pipe Wrappers	•	5.60
Powdermen		6.00
Pump Men		6.00
Reinforcing Steel Workers (Placers and Ti	iers)	10.00
Road Grader Operators	,	6.00
Shovel Operators: 1 yard or over		10.00
Under 1 yard	•	8.00
Shovel Cranesmen		9.00
Shovel Firemen		Ž∙00
Shovel Oilers		6.00
Teamsters		5.00
Tractor Operators, over 50 H.P.		16.00
Tractor Operators, 50 H.P. and under		6.00
Timekeepers		6.00
Trenching Machine Operators		10.00
Truck Drivers, under 15,500 pounds		5.44
Truck Drivers, over 15,500 pounds		6.00
Watchmen		5.00
Welders	/	11.00
Yarners	*	5.50
Any anoth on employment not apocifically		a du Ilia dans

Any craft or employment not specifically mentioned in the foregoing schedule of

rates shall be paid not less than \$5.00 per diem of 8 hours.

For overtime, when the same is permitted by law, one and one-half the foregoing rates. For work performed on Sundays and legal holidays, as set forth in Section 10 of the Political Code of the State of California, one and one-half times the above rates. Approved as to form by: H.B.DANIEL

Passed and adopted by the said Council of the said City of San Diego, California, this 23rd day of July, 1940, by the following vote, to-wit:

YEAS-Councilmen: Simpson, Weggenman, Housh, 🗔 🛬 Flowers and Mayor Benbough

NAYS-Councilmen: None

(SEAL)

ABSENT-Councilman: Knox and Fish

ATTEST: P.J.BENBOUGH

Mayor of the City of San Diego, California FRED W. SICK

City Clerk of the City of San Diego, California
By AUGUST M. WADSTROM

Deputy.

I HEREBY CERTIFY that the above and foregoing resolution was passed by the Council of the said City of San Diego, at the time and by the vote, above stated.

FRED W. SICK (SEAL)

City Clerk of the City of San Diego, California By AUGUST M. WADSTROM

RESOLUTION NO. 71859

WHEREAS, the contract documents, including Notice to Contractors, Instructions to Bidders, Proposal, Contract, Drawings and Specifications for the construction of the Upas Street Pipe Line Extension in the City of San Diego, were filed in the office of the City Clerk of the City of San Diego on the 22d day of July, 1940, and endorsed: "CONTRACT DOCUMENTS INCLUDING NOTICE TO CONTRACTORS, INSTRUCTIONS

TO BIDDERS, PROPOSAL, CONTRACT, DRAWINGS AND SPECIFICATIONS:" and which said contract documents, including specifications and drawings, bear official Document No. 321816; and

WHEREAS, said contract documents have been submitted to this Council for approval; NOW. THEREFORE,

BE IT RESOLVED by the Council of the City of San Diego, as follows:

That the contract documents, including $N_{\rm O}$ tice to Contractors, Instructions to Bidders, Proposal, Contract, Drawings and Specifications, for the construction of the Upas Street Pipe Line Extension in the City of San Diego, filed and endorsed as aforesaid, be, and the same are hereby approved.

BE IT FURTHER RESOLVED that the Purchasing Agent of the City of San Diego be, and he is hereby authorized and directed to proceed to publish in accordance with law, notice to contractors calling for bids for the construction of the Upas Street Pipe Line Extension, in accordance with the said contract Documents, including the specifications and drawings

hereinabove referred to. Approved as to form by: H.B.DANIEL

Passed and adopted by the said Council of the said City of San Diego, California, this 23rd day of July, 1940, by the following vote, to-wit:

YEAS-Councilmen: Simpson, Weggenman, Housh, I., Flowers and Mayor Benbough

NAYS-Councilmen: None

ABSENT-Councilman: Knox and Fish

ATTEST: P.J.BENBOUGH Mayor of the City of San Diego, California FRED W. SICK

(SEAL)

City Clerk of the City of San Diego, California By AUGUST M. WADSTROM

Deputy. I HEREBY CERTIFY that the above and foregoing resolution was passed by the Council of the said City of San Diego, at the time and by the vote, above stated.

(SEAL)

FRED W. SICK City Clerk of the City of San Diego, California By AUGUST M. WADSTROM

Deputy.

RESOLUTION NO. 71860

BE IT RESOLVED by the Council of the City of San Diego, as follows: That the bill submitted by the San Diego Chamber of Commerce in the sum of \$100.00 covering the entertainment of Ranking Navy Officers, be and the said bill is hereby approved for payment; and

BE IT FURTHER RESOLVED that a requisition be and it is hereby authorized to be drawn on the Advertising and Publicity Fund of San Diego for the fiscal year 1939-40 for

said amount.

RESOLUTION NO. 71861

BE IT RESOLVED by the Council of the City of San Diego, as follows: The claim of Mrs. P.J.Loegel, 3501 Park Boulevard, filed in the office of the City Auditor and Comptroller of said City on June 14, 1940, against the City of San Diego in the amount of \$5.06, claimed to be due on account of property damage caused when claimant drove her automobile in an open excavation at Upas Street and Pershing Drive, be, and the same is hereby allowed.

BE IT FURTHER RESOLVED that the City Auditor and Comptroller be, and he is hereby authorized and directed to make payment from the Small Claims Payment Fund of the sum of \$5.06, in full settlement of said claim, upon the delivery to said City Auditor and Comptroller of a duly executed release, the form of which shall be approved by the City Attorney

RESOLUTION NO. 71862

BE IT RESOLVED by the Council of the City of San Diego, as follows: The claim of Margaret S. Croxall, 3755 Pringle Street, San Diego, filed in the office of the City Auditor and Comptroller of said City on May 28, 1940, against the City of San Diego in the amount of \$85.45 and the claim of said Margaret S. Croxall, filed in the office of the City Auditor and Comptroller on May 31, 1940, against the City of San Diego in the amount of \$5.60, claimed to be due on account of property damage caused to claimant's car by a City-owned trash truck at Ingalls and West Washington Streets, be, and the same are hereby allowed.

The City Attorney is hereby authorized and directed to prepare and present an ordinance appropriating \$91.05 from the Unappropriated Balance Fund in payment of said claims.

RESOLUTION NO. 71863

BE IT RESOLVED by the Council of the City of San Diego, as follows: The claim of Burl Eller, 3673 Ocean Front, Mission Beach, filed in the office of the City Auditor and Comptroller on July 9, 1940, against the City of San Diego in the amount of \$10.00 claimed to be due on account of property damage caused when the automobile he was driving was forced off the street by a street sweeper, be and it is hereby allowed.

BE IT FURTHER RESOLVED that the City Auditor and Comptroller be, and he is hereby

authorized and directed to make payment from the Small Claims Payment Fund in the sum of \$10.00, in full settlement of said claim, upon the delivery to said City Auditor and Comptroller of a duly executed release, the form of which shall be approved by the City Attorney

R E S O L U T I O N NO. 71864

BE IT RESOLVED by the Council of the City of San Diego, as follows:

The claim of H. Carey, Park Hotel, 3359 - 5th Avenue, filed in the office of the
City Auditor and Comptroller on May 31, 1940, against the City of San Diego in the amount of
\$26.10, claimed to be due for damages caused to his automobile on account of a bad depression

in the street at Sixth Avenue and Upas Street, be and it is hereby allowed.

BE IT FURTHER RESOLVED that the City Auditor and Comptroller be, and he is hereby authorized and directed to make payment from the Small Claims Payment Fund in the sum of \$26.10, in full settlement of said claim, upon the delivery to said City Auditor and Comptroller of a duly executed release, the form of which shall be approved by the City Attorney.

RESOLUTION NO. 71865 BE IT RESOLVED by the Council of the City of San Diego, as follows: The claim of Mr. and Mrs. T. W. Mattox, Ivanhoe Apartments, 1439 Ninth Avenue, filed in the office of the City Auditor and Comptroller on May 21, 1940, against the City of San Diego in the amount of \$5,000.00, claimed to be due on account of personal injuries sustained by Mrs. Mattox, who claimed that personal injuries had been sustained at the shuffleboard court, Balboa Park, be and said claim is hereby denied and rejected.

RESOLUTION NO. 71866

BE IT RESOLVED by the Council of the City of San Diego, as follows:
The claim of Earl Rosenberg, 3829 Narragansett Street, Ocean Beach, filed in the office of the City Clerk on July 1, 1940, against the City of San Diego in the amount of \$7.50 claimed to be due on account of City trash truck #21032 backing into his parked car on June 18, 1940, be and the same is hereby allowed.

BE IT FURTHER RESOLVED, that the City Auditor and Comptroller be, and he is hereby authorized and directed to make payment from the Small Claims Payment Fund of the sum of \$7.50, in full settlement of said claim, upon the delivery to said City Auditor and Comptoller of a duly executed release, the form of which shall be approved by the City Attorney.

RESOLUTION NO. 71867

BE IT RESOLVED by the Council of the City of San Diego, as follows:

That the Purchasing Agent of the City of San Diego be, and he is hereby authorized and directed to advertise for sealed proposals or bids for furnishing the City of San Diego with 3060 lineal feet 36" standard strength, vitrified, salt-glazed B. and S. and S. pipe, and 900 lineal feet 36" double strength, vitrified, salt-glazed B. and S. pipe, in accordance with Notice to Bidders, Specifications, Bidding Instructions and Requirements, on file in the office of the City Clerk bearing Document No. 321831.

RESOLVED by the Council of the City of San Diego, as follows:
That all bids received for furnishing the City's requirements of Mazda Lamps for the year 1940-41 be cancelled; and that the City Purchasing Agent be instructed to advertise for the City's requirements for incandescent lamps for the year 1940-41.

Approved as to form: D.L.AULT

RESOLVED by the Council of the City of San Diego, as follows:

That the Purchasing Agent be, and he is hereby authorized and instructed to advertise for sealed proposals or bids for furnishing the City's requirements of incandescent lamps for the year 1940-41, in accordance with Notice to Bidders, Specifications, Bidding Instructions and Requirements, on file in the office of the City Clerk bearing Document No. 321902.

Approved as to form: D.L.AULT.

RESOLVED by the Council of the City of San Diego, as follows:
That the bid of the Austin Safe & Desk Company to furnish the City of San Diego with 3000 steel folding chairs, for the sum of \$5283.90 be, and the same is hereby accepted; and the contract for furnishing same is hereby awarded to said Austin Safe & Desk Company.

BE IT FURTHER RESOLVED that the City Manager of the City of San Diego is hereby authorized and instructed to enter into and execute on behalf of the City of San Diego, a contract with said Austin Safe & Desk Company, for furnishing of said chairs, pursuant to the plans and specifications therefor on file in the office of the City Clerk.

That the City Clerk return all bid checks submitted herewith, with the exception of checks submitted by the law and the second low bidder.

Approved as to form: D.L.AULT.

RESOLVED by the Council of the City of San Diego, as follows:
That the bid of the United States Pipe & Foundry Company to furnish the City of San Diego with 4444 feet of 24" Class 150, and 1872 feet of 24" Class 200 cast iron pipe and fittings, for installing Upas Street extension, for the sum of \$44,537.05 be, and the same is hereby accepted; and the contract for furnishing same is hereby awarded to said United States Pipe & Foundry Company.

BE IT FURTHER RESOLVED that the City Manager of the City of San Diego is hereby authorized and instructed to enter into and execute on behalf of the City of San Diego, a contract with said United States Pipe & Foundry Company, for furnishing of said cast iron pipe and fittings, pursuant to the plans and specifications therefor on file in the office of the City Clerk.

Approved as to form: D.L.AULT

R E S O L U T I O N NO. 71872

BE IT RESOLVED by the Council of the City of San Diego, as follows:

The San Diego Consolidated Gas and Electric Company is hereby authorized and directed to install 400 c.p. overhead street lights at the following locations, in Bay Park Village:

Frankfort Street at Orten Street; Chicago Street at Mayo Street; Chicago Street at Ashton Street; Lamont Street at Hornblend Street; New Jersey Street at Monroe Avenue.

RESOLUTION NO. 71873
ALLEY IN BLOCK 27, RESUBDIVISION OF BLOCKS K AND L,
TERALTA.

BE IT RESOLVED by the Council of the City of San Diego, as follows:

That the plans, drawings, typical cross-sections, profiles and specifications for the grading, paving and otherwise improving of the ALLEY IN BLOCK 27, RESUBDIVISION OF BLOCKS K AND L, TERALTA, in said City, between the north line of Orange Avenue and the south line of El Cajon Boulevard, as prepared by the City Engineer of the City of San Diego and filed in the office of the City Clerk of said City on July 2, 1940, under Document No. 321369, be, and the same are hereby approved and adopted as the official plans, drawings, typical cross-sections, profiles and specifications for said work and improvement.

typical cross-sections, profiles and specifications for said work and improvement.

BE IT FURTHER RESOLVED, that that certain Plat No. 1792, showing the exterior boundaries of the district to be included in the assessment for the work and improvement upon the said alley hereinabove mentioned, be, and the same is hereby approved; and the City Clerk of said City is hereby directed to file said plat in the office of the City

Engineer of said City.

RESOLUTION OF INTENTION NO. 71874

ALLEY IN BLOCK 27, RESUBDIVISION OF BLOCKS K AND L, TERALTA.

RESOLVED, that it is the intention of the Council of the City of San Diego, California, to order the following work to be done and improvement to be made in said City, towit:

That the ALLEY IN BLOCK 27, RESUBDIVISION OF BLOCKS K AND L, TERALTA, in said City, between the north line of Orange Avenue and the south line of El Cajon Boulevard, be graded, and the subgrade prepared and paved with a six inch pavement consisting of a three inch crushed stone sub-base, two inch asphalt concrete base and a one inch asphalt concrete wearing surface, and that cement concrete sewer laterals and appurtenances, copper water service connections and appurtenances, and cast iron water main, connections, fittings and appurtenances, be constructed therein.

All of the said work hereinbefore generally described shall be constructed in the manner, at the locations, within the limits, of the materials, and of the dimensions as shown upon and in accordance with the plans, profiles, drawings, typical cross-sections and specifications therefor contained in Document No. 321369, on file in the office of the City Clerk of said City, and copies of which are on file in the office of the City Engineer of said City, and by this reference thereto all said plans, profiles, drawings, typical cross-sections

and specifications are made a part hereof.

The said Council hereby determines and declares that serial bonds shall be issued to represent each assessment of twenty-five dollars or more remaining unpaid after the full expiration of thirty days from the date of the warrant, to represent the expenses of said work and improvement. Said serial bonds shall extend over a period ending nine years from the second day of January next succeeding the fifteenth day of the next October following their date, and an even annual proportion of the principal sum thereof shall be payable by coupon on the second day of January every year after the fifteenth day of the next October following their date until the whole is paid. Said bonds shall bear interest at the rate of six per cent per annum, interest payable semi-annually by coupon, on all sums unpaid until the whole of said principal and interest are paid. Said bonds shall be issued and the principal and interest thereof shall be paid under and in pursuance of the Improvement Act of 1911, and amendments thereto.

That the contemplated work and improvement hereinbefore mentioned is in the opinion of said Council of more than local and ordinary public benefit, and the expenses of such work and improvement are made chargeable upon the district hereinafter described, and said Council does hereby declare said district to be the district benefited by said work and improvement, and to be assessed to pay the costs and expenses thereof. Said district is described as follows, to-wit: All that real property in the said City of San Diego included within the exterior boundary lines of said district, as shown upon that certain plat No. 1792, indicating the exterior boundary lines of such district, which plat, approved by the Council, is on file in the office of the City Engineer of said City; excepting therefrom all public streets, roads, alleys, avenue and highways. Reference is hereby made to said plat for a particular description of such district.

The Council in accordance with the provisions of Art. XII of the Charter of said City, have ascertained and declared by the adoption of Resolution No. 71772, adopted on the 9th day of July, 1940, that the prevailing rate of per diem wages paid by private employers in the said City of San Diego, for the same quality of service for a day of eight (8) hours for each craft, labor, type of workman or mechanic needed to execute said work, is as follows:

crait, labor, type of workman or mechan	ic needed to execute said	
	Per 8 hour day	Per hour
Asphalt raker	\$ 5.00	\$0.625
Asphalt spreader	5.00	0.625
Auto mechanic	6.00	0.75
Backfill machine operator	6.00	0.75
Blacksmith	6.00	0.75
Blademan	6.00	0.75
Bricklayer	-12.00	1.50
Bricklayer tender	7.00	0.875
Bulldozer operator	6.00	o <u>;</u> 75
Bulldozer operator over 50 HP	10.00	1.25
Carpenter	8.00	1.00
Caulker	6.00	0.75
Cement finisher	10.00	1.25
Clerk	6.00	0.75
Compressor operator	10.00	1.25
Concrete mixerman	7.00	ō• <u>8</u> 75
Concrete spreader	5.00	0.625
Concrete tamper	5.00	0.625
Crane operator	9.00	1.125
Driller	7.00	ō.875
Drill sharpener	6.00	0.75
Electrician	10.00	1.25
Engineer, hoisting	10.00	1.25
Engineer, asphalt plant	10.00	1.25
Finish machine operator	6.00	0.75
Form setter	6.00	0.75
Jackhammer man	7.00	0.75 0.875
Kettleman, asphalt or lead	6.00	0.75
Laborer, common	5.00	0.625
Materialman	6.00	0.75
Pipelayer	6.00	0.75
Plumber	10.00	1.25
Powderman	6.00	0.75
Pumpman	6.00	0.75
Reinforcing steel worker	10.00	1.25
Road grader operator	6.00	0.75
Roller operator	10.00	1.25
Shovel operator, 1 yard and over	10.00	1.25
Shovel operator, less than 1 yard	8.00	1.00
Shovel fireman and watchman	7.00	0.875
Shovel oiler	6.00	0.75
Teamster	5.00	0.625
Tractor operator, over 50 HP	10.00	1.25
Tractor operator, 50 HP and under	6.00	0.75
Time keeper	6.00	0.75
Trenching machine operator	10:00	1.25
Truck driver, 15,500 lbs and under	5.44	0.68
Truck driver, over 15,500	6.00	0.75
Watchman	5.00	0.625
Welder	11.00	1.375
Skilled labor not above listed	8.00	1.00
Legal holidays, including Sundays and S		
	· · · · · · · · · · · · · · · · · · ·	

and other overtime when permitted by law, to be paid for at the rate of time and one half. NOTICE IS HEREBY GIVEN, that on Tuesday, the 20th day of August, 1940, at 10:00 o'clock A.M., in the Council Chamber of the City Hall of said The City of San Diego, any and all persons having any objections to the proposed work or improvement, to the grade at which said work is to be done, or to the extent of the district to be assessed to pay the costs and expenses of said proposed work or improvement, may appear before said Council and show cause why said proposed improvement should not be carried out in accordance with this Reso-

That the Clerk of said City be, and he is hereby directed to cause this Resolution of Intention to be published twice in the San Diego Union, a daily newspaper published and

circulated in said City, and hereby designated for that purpose by the Council.

That the Clerk of said City be, and is hereby directed to mail notice of the adoption of this Resolution of Intention, postage prepaid, to all persons owning real property proposed to be assessed, whose names and addresses appear on the last equalized County Assessment Roll, at his address as shown upon such roll, and to any person, whether owner in fee or having a lien upon, or legal or equitable interest in any land within said proposed district, who has filed his name and address and the designation of the land in which he is interested with the Clerk of said City, all in the time, form and manner required by law.

The Clerk of said City shall, upon completion of the mailing of said notices, file with the City Council an affidavit setting forth time and manner of the compliance with the

above requirements for mailing such notices.

That the City Engineer of said City shall, after the adoption of this Resolution of Intention, cause to be conspicuously posted along the line of said contemplated work or improvement, at not more than three hundred feet in distance apart, but not less than three in all, notices of the passage of this Resolution of Intention, and when the work to be done is only upon an entire crossing or intersection, or any part thereof, he shall cause such notices to be conspicuously posted in front of each quarter block or irregular block liable to be assessed, and when the work is chargeable upon a district, he shall cause such notices to be conspicuously posted upon all open streets within such district at not more than three hundred feet in distance apart on each street so posted; all in the time, form and manner re quired by law; and thereupon said City Engineer shall cause to be filed in the office of the City Clerk of said City, an affidavit showing the posting of said notices of improvement. All of the herein proposed work shall be done in pursuance of an Act of the Legis-

lature of the State of California, designated as the "Improvement Act of 1911," approved

April 7, 1911, and amendments thereto.

Passed and adopted by the said Council of the said City of San Diego, California,

this 23rd day of July, 1940, by the following vote, to-wit:

YEAS-Councilmen: Simpson, Weggenman, Housh, Flowers and Mayor Benbough

NAYS-Councilmen: None

ABSENT-Councilmen: Knox and Fish

ATTEST: P.J.BENBOUGH Mayor of the City of San Diego, California FRED W. SICK City Clerk of the City of San Diego, California By AUGUST M. WADSTROM

(SEAL)

I HEREBY CERTIFY that the above and foregoing resolution was passed by the Council of the said City of San Diego, at the time and by the vote, above stated.

(SEAL)

FRED W. SICK City Clerk of the City of San Diego, California By AUGUST M. WADSTROM

Deputy.

RESOLUTION NO. 71875 DIRECTING NOTICE INVITING SEALED PROPOSALS. MISSION BEACH LIGHTING DISTRICT NO. 2.

BE IT RESOLVED by the Council of the City of San Diego, California, as follows: That the City Clerk of the City of San Diego, California, be, and he hereby is, directed to publish for two days, in the newspaper hereinafter designated, in the manner and form required by law, notice inviting sealed proposals or bids for doing all of the following

The furnishing of electric current for the lighting of the street lamps on mast arms attached to the poles located in MISSION BOULEVARD, between the southerly extremity of said Mission Boulevard and the southerly line of San Fernando Place, in Mission Beach, in the City of San Diego, California, together with the maintenance of said mast arms, wires and lamps on said Mission Boulevard, between the limits above mentioned. Such furnishing of electric current and such maintenance of appliances shall be for a period of one year from and including August 17, 1940, to-wit, to and including August 16, 1941.

All of said work shall be done strictly in accordance with the plans and specifications contained in the report of the City Engineer of said City, being document entitled, "Engineer's Report and Assessment for Mission Beach Lighting District No. 2," filed May 29,

1940, in the office of the City Clerk of said City.

That The SAN DIEGO UNION, a daily newspaper, published and circulated and of general circulation in said City of San Diego, is hereby designated as the newspaper in which said notice inviting sealed proposals for doing the said work, shall be published, in the manner and form, and by the persons required by law.

Passed and adopted by the said Council of the said City of San Diego, California, this 23rd day of July, 1940, by the following vote, to-wit:

YEAS-Councilmen: Simpson, Weggenman, Housh, Flowers and Mayor Benbough

NAYS-Councilmen: None

ABSENT-Councilmen: Knox and Fish

ATTEST: P.J.BENBOUGH Mayor of the City of San Diego, California FRED W. SICK City Clerk of the City of San Diego, California By AUGUST M. WADSTROM

(SEAL)

Deputy. I HEREBY CERTIFY that the above and foregoing resolution was passed by the Council of the said City of San Diego, at the time and by the vote above stated.

FRED W. SICK (SEAL)

City Clerk of the City of San Diego, California By AUGUST M. WADSTROM

Deputy.

RESOLUTION NO. 71876 DIRECTING NOTICE INVITING SEALED PROPOSALS. OCEAN BEACH LIGHTING DISTRICT NO. 1.

BE IT RESOLVED by the Council of the City of San Diego, California, as follows: That the City Clerk of the City of San Diego, California, be, and he hereby is, directed to publish for two days, in the newspaper hereinafter designated, in the manner and form required by law, notice inviting sealed proposals or bids for doing all of the following work, to-wit:

The furnishing of electric current for the lighting of the ornamental street lights located on the following streets, in the City of San Diego, California, to-wit:

ABBOTT STREET, between Newport Avenue and West Point Loma Boulevard; NEWPORT AVENUE, between Abbott Street and Sunset Cliffs Boulevard; SANTA MONICA AVENUE, between Abbott Street and Bacon Street;

BACON STREET, between Newport Avenue and Santa Monica Avenue; and VOLTAIRE STREET, between Abbott Street and Froude Street.

Such furnishing of electric current shall be for the period of one year, from and including August 14, 1940, to-wit, to and including August 13, 1941.

All of said work shall be done strictly in accordance with the plans and specifications contained in the report of the City Engineer of said City, being document entitled, "Engineer's Report and Assessment for Ocean Beach Lighting District No. 1," filed May 29, 1940, in the office of the City Clerk of said City.

That The SAN DIEGO UNION, a daily newspaper, published and circulated and of general circulation in said City of San Diego, is hereby designated as the newspaper in which said notice inviting sealed proposals for doing the said work, shall be published, in the

manner and form, and by the persons required by law. Passed and adopted by the said Council of the said City of San Diego, California,

this 23rd day of July, 1940, by the following vote, to-wit:

YEAS-Councilmen: Simpson, Weggenman, Housh, Flowers and Mayor Benbough

NAYS-Councilmen: None ABSENT-Councilmen: Knox and Fish

ATTEST: P.J.BENBOUGH Mayor of the City of San Diego, California FRED W. SICK City Clerk of the City of San Diego, California

(SEAL)

By AUGUST M. WADSTROM I HEREBY CERTIFY that the above and foregoing resolution was passed by the Coun-

cil of the said City of San Diego, at the time and by the vote above stated. FRED W. SICK

(SEAL)

City Clerk of the City of San Diego, California By AUGUST M. WADSTROM

Deputy.

RESOLUTION. NO. 71877 SPECIAL ASSESSMENT PROCEEDINGS FOR THE IMPROVEMENT OF PORTIONS OF VINE STREET AND CALIFORNIA STREET.

WHEREAS, this Council did by its Resolution No. 71537, do and determine all the things required by Sections 2 and 13 of the "Special Assessment Investigation, Limitation and Majority Protest Act of 1931"; and

WHEREAS, the owners of more than fifteen per cent of the area of the proposed assessment district, as described in said Resolution No. 71537, did by their return post cards demand the investigation provided for by said Act; NOW, THEREFORE,

BE IT RESOLVED by this Council that it be, and it is hereby determined that the owners of more than fifteen per cent of the area of said assessment district by their return post cards did demand the making of the investigation as provided by said Act.

BE IT FURTHER RESOLVED, that the City Engineer of said City be, and he is hereby authorized and directed to prepare a written report upon the proposed improvement of VINE STREET, between the southwesterly line of Kettner Boulevard and the Mean High Tide Line of the Bay of San Diego; and CALIFORNIA STREET, between the southwesterly prolongation of the northwesterly line of Lot 6, Block 156, Middletown and the southwesterly prolongation of the southeasterly line of Lot 2, Block 145, said Middletown, in the City of San Diego, California, which report shall contain, in addition to the matters mentioned in Section 2 of said Act, the following information, to-wit:
A. Map, plat or diagram showing:

1. The nature, location and extent of the improvement. 2. Each separate lot or parcel of land to be assessed.

B. The total estimated improvement cost:

- 1. Incidental expenses to be separately shown.
- 2. Cost of each class of construction must be separately shown.
- C. Assessed value as per latest equalized County Assessment Roll.

1. Of each parcel to be assessed.

- 2. The total assessed value of lands to be assessed.
- D. The total assessed value of improvements within the district.
- E. Total true value of all lands to be assessed, determined as per Section 2 of said Act.

F. The true value of each parcel of the lands to be assessed.

G. The per parcel, and the total outstanding special assessments (exclusive of interest and penalties); showing:

1. Direct special assessments (as under 1911 Street Act). 2. Unpaid, levied advalorem special assessments.

H. Unlevied advalorem special assessments which will be levied upon each parcel of land to be assessed to pay principal of bonds theretofore issued.

1. Estimated on each parcel of land to be assessed.

2. Total estimated amount of such special assessments upon all the lands to be assessed. Said estimates to be proportioned according to the assessed value on said last equalized assessment roll, and also proportioned according to zones (if any), and the percentages of such zones.

I. Estimated direct and advalorem special assessments in all proceedings in which a resolution ordering work has been adopted, but assessment unlevied, showing:

- 1. Such estimates against each parcel of land to be assessed. 2. Total upon all the parcels of land to be assessed. The advalorem assessments to be computed in the manner provided in paragraph (i) of Section 3 of said Limitation Act.
 - J. Estimated assessments to be levied in this proceeding as follows:
 - 1. Estimated assessments upon each parcel of land to be assessed. 2. Total assessment to be levied upon all the lands to be assessed.
 - K. Serial bonds to be issued to represent assessments of \$25.00 or over.
 - 1. Number of years to run.
 - 2. Actual rate of interest.

The full report to be made in conformity with the provisions of the "Special Assessment Investigation, Limitation and Majority Protest Act of 1931", and particularly with Section 3 thereof, and delivered to the Council.

Passed and adopted by the said Council of the said City of San Diego, California,

this 23rd day of July, 1940, by the following vote, to-wit: YEAS-Councilmen: Simpson, Weggenman, Housh, Flowers and Mayor Benbough

NAYS-Councilmen: None

ABSENT-Councilmen: Knox and Fish

ATTEST: P.J.BENBOUGH

Mayor of the City of San Diego, California

FRED W. SICK

City Clerk of the City of San Diego, California By AUGUST M. WADSTROM

Deputy.

I HEREBY CERTIFY that the above and foregoing resolution was passed by the Council of the said City of San Diego, at the time and by the vote, above stated.

(SEAL)

(SEAL)

FRED W. SICK City Clerk of the City of San Diego, California By AUGUST M. WADSTROM

Deputy.

RESOLUTION NO. 71878 RESOLUTION DETERMINING THAT THE PROPOSED ASSESSMENT FOR THE IMPROVEMENT OF THE ALLEY IN BLOCK 1, CARMEL HEIGHTS, IN THE CITY OF SAN DIEGO, WILL NOT EXCEED THE LIMITATIONS OF THE SPECIAL ASSESSMENT INVESTIGATION, LIMITATION AND MAJORITY PROTEST ACT OF 1931 AND AMENDMENTS THERETO.

WHEREAS, the City Engineer of the City of San Diego, California, did on the 31st day of May, 1940, file with the Clerk of the Council of said City a written report on the proposed improvement of the ALLEY IN BLOCK 1, CARMEL HEIGHTS, within the limits and as particularly described in Resolution No. 71078, adopted by the Council of said City March 26, 1940, in conformity with the provisions of the Special Assessment Investigation, Limitation and Majority Protest Act of 1931 and amendments thereto; and

WHEREAS, all investigations and reports provided for by said Act in connection

with the said proposed improvement have been completed; NOW, THEREFORE

BE IT RESOLVED by the Council of the City of San Diego, as follows: That the proposed assessment for the improvement of the ALLEY IN BLOCK 1. CARMEL HEIGHTS, within the limits and as particularly described in said Resolution No. 71078, will not excéed the limitations of the Special Assessment Investigation, Limitation and Majority Protest Act of 1931 and amendments thereto.

BE IT FURTHER RESOLVED, that the City Engineer is hereby authorized and directed to prepare the necessary plans and specifications for the grading, paving and otherwise improving of the ALLEY IN BLOCK 1, CARMEL HEIGHTS, in said City, within the limits and as particularly described in said Resolution No. 71078.

Passed and adopted by the said Council of the said City of San Diego, California.

this 23rd day of July, 1940, by the following vote, to-wit:

YEAS-Councilmen: Simpson, Weggenman, Housh, Flowers and Mayor Benbough

NAYS-Councilmen: None

ABSENT-Councilmen: Knox and Fish

ATTEST: P.J.BENBOUGH Mayor of the City of San Diego, California FRED W. SICK

City Clerk of the City of San Diego, California By AUGUST M. WADSTROM

I HEREBY CERTIFY that the above and foregoing resolution was passed by the Council of the said City of San Diego, at the time and by the vote, above stated.

(SEAL)

(SEAL)

FRED W. SICK City Clerk of the City of San Diego, California By AUGUST M. WADSTROM

Deputy.

RESOLUTION NO. 71879 APPROVING ENGINEER'S REPORT AND FIXING TIME AND PLACE FOR HEARING THEREON - ALLEY IN BLOCK A, ALTADENA.

WHEREAS, the City Engineer of the City of San Diego, California, having made and filed on the 20th day of July, 1940, with the Clerk of the Council of said City of San Diego. a report in writing, on the proposed improvement of the ALLEY IN BLOCK A, ALTADENA, between the north line of Thorn Street and the south line of Upas Street, in the City of San Diego, california, in conformity with the provisions of the Special Assessment, Investigation, Limitation and Majority Protest Act of 1931; and

WHEREAS, this Council has duly considered said report; NOW, THEREFORE, BE IT RESOLVED by the Council of the City of San Diego, as follows: That said report of the City Engineer be, and the same is hereby approved by this

Council.

BE IT FURTHER RESOLVED that Wednesday, the 28th day of August, 1940, at 10:00 o'clock in the fore noon of said day and the Council Chamber on the third floor of the City Hall, in said City of San Diego, be, and the same hereby are appointed as the time and place for hearing on said report; that it be, and it is hereby ordered that such hearing shall be held before the Council of said City; and that the City Clerk of said City be, and he is here by authorized and directed to mail notice, with postage thereon prepaid, to each person to whom land in the proposed assessment district is assessed on the last equalized assessment County assessment roll, at his address as shown on said roll, and to any person, whether owner in fee or having a lien upon or legal or equitable interest in any land within the proposed district, who has filed his name and address and a designation of the lands in which he is interested with said Clerk; said notice to be mailed at least thirty (30) days prior to the date of said hearing.

Passed and adopted by the said Council of the said City of San Diego, California, this 23rd day of July, 1940, by the following vote, to-wit:

YEAS-Councilmen: Simpson, Weggenman, Housh, Flowers and Mayor Benbough

NAYS-Councilmen: None

ABSENT-Councilmen: Knox and Fish

ATTEST: P.J.BENBOUGH Mayor of the City of San Diego, California FRED W. SICK City Clerk of the City of San Diego, California By AUGUST M. WADSTROM

Deputy.

(SEAL)

I HEREBY CERTIFY that the above and foregoing resolution was passed by the Council of the said City of San Diego, at the time and by the vote, above stated.

FRED W. SICK

(SEAL)

City Clerk of the City of San Diego, California
By AUGUST M. WADSTROM

Deputy.

R E S O L U T I O N NO. 71880
APPROVING ENGINEER'S REPORT AND FIXING TIME AND PLACE
FOR HEARING THEREON - ALLEY IN BLOCK K, ALTADENA.

WHEREAS, the City Engineer of the City of San Diego, California, having made and filed on the 15th day of July, 1940, with the Clerk of the Council of said City of San Diego, a report in writing, on the proposed improvement of the ALLEY IN BLOCK K, ALTADENA, in said City, between the north line of Redwood Street and the south line of Thorn Street, in conformity with the provisions of the Special Assessment, Investigation, Limitation and Majority Protest Act of 1931; and

WHEREAS, this Council has duly considered said report; NOW, THEREFORE, BE IT RESOLVED by the Council of the City of San Diego, as follows:

That said report of the City Engineer be, and the same is hereby approved by this

Council.

BE IT FURTHER RESOLVED, that Wednesday, the 28th day of August, 1940, at 10:00 o'clock in the fore noon of said day and the Council Chamber on the third floor of the City Hall, in said City of San Diego, be, and the same hereby are appointed as the time and place for hearing on said report; that it be, and it is hereby ordered that such hearing shall be held before the Council of said City; and that the City Clerk of said City be, and he is hereby authorized and directed to mail notice, with postage thereon prepaid, to each person to whom land in the proposed assessment district is assessed on the last equalized assessment County assessment roll, at his address as shown on said roll, and to any person, whether owner in fee or having a lien upon or legal or equitable interest in any land within the proposed district, who has filed his name and address and a designation of the lands in which he is interested with said Clerk; said notice to be mailed at least thirty (30) days prior to the date of said hearing.

Passed and adopted by the said Council of the said City of San Diego, California,

this 23rd day of July, 1940, by the following vote, to-wit:

YEAS-Councilmen: Simpson, Weggenman, Housh, Flowers and Mayor Benbough

NAYS-Councilmen: None

ABSENT-Councilmen: Knox and Fish

ATTEST: P.J.BENBOUGH
Mayor of the City of San Diego, California
FRED W. SICK
y Clerk of the City of San Diego, California

(SEAL)

City Clerk of the City of San Diego, California
By AUGUST M. WADSTROM

I HEREBY CERTIFY that the above and foregoing resolution was passed by the Council of the said City of San Diego, at the time and by the vote, above stated.

FRED W. SICK

(SEAL)

City Clerk of the City of San Diego, California
By AUGUST M. WADSTROM

Deputy.

Deputy.

RESOLUTION NO. 71881
RELATING TO PROPOSED ASSESSMENT FOR IMPROVEMENTS IN THE ALLEY IN BLOCK 83, CITY HEIGHTS.

BE IT RESOLVED, by the Council of the City of San Diego, California, that it contemplates the passage of a resolution of intention to make certain improvements for which an assessment will be levied, and that it is hereby determined as follows:

1. That the proposed improvement consists of the grading and paving of the ALLEY IN BLOCK 83, CITY HEIGHTS, between the north line of Dwight Street and the south line of Landis Street, in the City of San Diego, California.

2. That the boundary of the proposed district of lands to be assessed to pay the costs and expenses of said contemplated improvement is shown upon that certain plat on file in the office of the City Clerk of said City under Document No. 321685. Reference is hereby made to said plat for a particular description of such district.

3. That said proposed improvement and said proposed assessment is to be done and made under the provisions of that certain act of the legislature of California commonly known and designated as the "Improvement Act of 1911" (Statutes of 1911, p. 730), and amendments thereto.

4. That, after considering the preliminary report of the City Engineer thereon and having determined the above matters, the initial view of this Council is that the said contemplated improvement is one in which the probable assessments will not exceed the limitations set up by the "Special Assessment, Investigation, Limitation and Majority Protest Act of 1931."

BE IT FURTHER RESOLVED, that the City Clerk of said City of San Diego be, and he is hereby authorized and directed to mail, prepaid, post cards, each with an addressed reply post card attached thereto, with the return postage thereon guaranteed, giving notice of said contemplated action, by addressing and mailing said cards to each person to whom land in the proposed assessment district is assessed on the last equalized County Assessment Roll, at his address as shown upon such roll, and to any person, whether owner in fee or having a lien upon, or legal or equitable interest in any land within said proposed district, who has filed his name and address and the designation of the land in which he is interested with the said City Clerk. Said return post card as sent out shall be addressed to the City Clerk of San Diego; said Clerk shall file his affidavit of mailing such notices and must include therein a list of the names and addresses to whom such notices were sent, all in the manner and form as provided by law.

Passed and adopted by the said Council of the said City of San Diego, California, this 23rd day of July, 1940, by the following vote, to-wit:

YEAS-Councilmen: Simpson, Weggenman, Housh, Flowers and Mayor Benbough

NAYS-Councilmen: None

ABSENT-Councilmen: Knox and Fish

ATTEST: P.J.BENBOUGH
Mayor of the City of San Diego, California
FRED W. SICK
City Clerk of the City of San Diego, California
By AUGUST M. WADSTROM

(SEAL)

I HEREBY CERTIFY that the above and foregoing resolution was passed by the Council of the said City of San Diego, at the time and by the vote, above stated. FRED W. SICK

(SEAL)

City Clerk of the City of San Diego, California By AUGUST M. WADSTROM

Deputy.

RESOLUTION NO. 71882 DIRECTING NOTICE OF FILING OF ASSESSMENT AND OF THE TIME AND PLACE OF HEARING THEREOF. ALLEY IN BLOCK 152, MISSION BEACH.

RESOLVED, by the Council of the City of San Diego, California: That the City Clerk of said City be, and he is hereby, authorized and directed to give notice of the filing by the City Engineer of said City of his assessment No. 1699 made to cover the costs and expenses of the work done upon The Alley in Block 152, Mission Beach in said City, under Resolution of Intention No. 70962, adopted March 12th, 1940, by said Council and also of the time and the place, to be therein fixed by said Clerk, when all persons interested in said work or assessment will be heard by said Council, by posting, mailing and publishing such notice in manner and form required by law, requiring all persons interested therein and feeling aggrieved thereby, to file in writing their appeals therefrom, prior to the day fixed for said hearing. Such notice shall be published twice in the San Diego Union, a newspaper published and circulated daily in said City and hereby designated for that purpose. The first publication of such notice shall be not less than fifteen (15) days before the time fixed for such hearing.

> RESOLUTION NO. 71883 RELATING TO PROPOSED ASSESSMENT FOR IMPROVEMENTS IN A PORTION OF HUGO STREET.

BE IT RESOLVED, by the Council of the City of San Diego, California, that it contemplates the passage of a resolution of intention to make certain improvements for which an assessment will be levied, and that it is hereby determined as follows:

1. That the proposed improvement consists of the grading, paving and otherwise improving of HUGO STREET, between the northwesterly line of Rosecrans Street and the southeasterly line of Willow Street, in the City of San Diego, California.

2. That the boundary of the proposed district of lands to be assessed to pay the costs and expenses of said contemplated improvement is shown upon that certain plat on file in the office of the City Clerk of said City under Document No. 321683. Reference is hereby made to said plat for a particular description of such district.

3. That said proposed improvement and said proposed assessment is to be done and made under the provisions of that certain act of the legislature of California commonly known and designated as the "Improvement Act of 1911" (Statutes of 1911, p. 730), and amendments thereto.

4. That, after considering the preliminary report of the City Engineer thereon and having determined the above matters, the initial view of this Council is that the said contemplated improvement is one in which the probable assessments will not exceed the limitations set up by the "Special Assessment, Investigation, Limitation and Majority Protest Act of 1931.'

BE IT FURTHER RESOLVED, that the City Clerk of said City of San Diego be, and he is hereby authorized and directed to mail, prepaid, post cards, each with an addressed reply post card attached thereto, with the return postage thereon guaranteed, giving notice of said contemplated action, by addressing and mailing said cards to each person to whom land in the proposed assessment district is assessed on the last equalized County Assessment Roll, at his address as shown upon such roll, and to any person, whether owner in fee or having a lien upon, or legal or equitable interest in any land within said proposed district, who has filed his name and address and the designation of the land in which he is interested with the said City Clerk. Said return post card as sent out shall be addressed to the City Clerk of San Diego; said Clerk shall file his affidavit of mailing such notices and must include therein a list of the names and addresses to whom such notices were sent, all in manner and form as provided by law.

Passed and adopted by the said Council of the said City of San Diego, California,

this 23rd day of July, 1940, by the following vote, to-wit:

YEAS-Councilmen: Simpson, Weggenman, Housh, Flowers and Mayor Benbough

NAYS-Councilmen: None ABSENT-Councilmen: Knox and Fish

> ATTEST: P.J.BENBOUGH Mayor of the City of San Diego, California FRED W. SICK

(SEAL) City Clerk of the City of San Diego, California By AUGUST M. WADSTROM Deputy.

I HEREBY CERTIFY that the above and foregoing resolution was passed by the Council of the said City of San Diego, at the time and by the vote, above stated. FRED W. SICK

(SEAL)

City Clerk of the City of San Diego, California By AUGUST M. WADSTROM

Deputy.

RESOLUTION NO. 71884 RELATING TO PROPOSED ASSESSMENT FOR IMPROVEMENTS IN PORTIONS OF THE ALLEY IN BLOCK 6, HARTLEY'S NORTH PARK AND BLOCK C, McFADDEN AND BUXTON'S NORTH PARK.

BE IT RESOLVED by the Council of the City of San Diego, California, that it contemplates the passage of a resolution of intention to make certain improvements for which an assessment will be levied, and that it is hereby determined as follows:

1. That the proposed improvement consists of the grading and paving of the ALLEY IN BLOCK 6, HARTLEY'S NORTH PARK and BLOCK C, McFADDEN AND BUXTON'S NORTH PARK! between the northerly line of Landis Street and the southerly line of Wightman Street, in the City of San Diego, California.

2. That the boundary of the proposed district of lands to be assessed to pay the costs and expenses of said contemplated improvement is shown upon that certain plat on file in the office of the City Clerk of said City under Document No. 321684. Reference is hereby made to said plat for a particular description of such district.

3. That said proposed improvement and said proposed assessment is to be done and made under the provisions of that certain act of the legislature of California commonly known and designated as the "Improvement Act of 1911" (Statutes of 1911, p. 730), and amendments thereto.

4. That, after considering the preliminary report of the City Engineer thereon and

having determined the above matters, the initial view of this Council is that the said contemplated improvement is one in which the probable assessments will not exceed the limitations set up by the "Special Assessment, Investigation, Limitation and Majority Protest Act of 1931."

BE IT FURTHER RESOLVED, that the City Clerk of said City of San Diego be, and he is hereby authorized and directed to mail, prepaid, post cards, each with an addressed reply post card attached thereto, with the return postage thereon guaranteed, giving notice of said contemplated action, by addressing and mailing said cards to each person to whom land in the proposed assessment district is assessed on the last equalized County Assessment Roll, at his address as shown upon such roll, and to any person, whether owner in fee or having a lien upon, or legal or equitable interest in any land within said proposed district, who has filed his name and address and the designation of the land in which he is interested with the said City Clerk. Said return post card as sent out shall be addressed to the City Clerk of San Diego; said Clerk shall file his affidavit of mailing such notices and must include therein a list of the names and addresses to whom such notices were sent, all in manner and form as provided by law.

Passed and adopted by the said Council of the said City of San Diego, California,

this 23rd day of July, 1940, by the following vote, to-wit:

YEAS-Councilmen: Simpson, Weggenman, Housh, Flowers and Mayor Benbough

NAYS-Councilmen: None

ABSENT-Councilmen: Knox and Fish

ATTEST: P.J. BENBOUGH

Mayor of the City of San Diego, California FRED W. SICK

City Clerk of the City of San Diego, California

By AUGUST M. WADSTROM

Deputy. I HEREBY CERTIFY that the above and foregoing resolution was passed by the Council of the said City of San Diego, at the time and by the vote, above stated.

(SEAL)

(SEAL)

FRED W. SICK City Clerk of the City of San Diego, California By AUGUST M. WADSTROM

Deputy.

RESOLUTION NO. 71885 ALLEY IN BLOCK 18, SUBDIVISION OF LOTS 20 to 50, BLOCK

N, TERALTA.
WHEREAS, the Council of the City of San Diego proposes to adopt a resolution of intention under the Emprovement Act of 1911, Stat. 1911, p. 730, and amendments thereto, for the grading, paving and otherwise improving of the ALLEY IN BLOCK 18, SUBDIVISION OF LOTS 20 TO 50, BLOCK N, TERALTA, between the north line of Polk Avenue and the south line of Orange Avenue, in said City; and

WHEREAS, the Council of the City of San Diego, pursuant to the authority vested in them by the provisions of the Improvement Act of 1911, and amendments thereto, will invite sealed proposals or bids for doing all of the work hereinbefore described, within said above

described limits; NOW, THEREFORE,

BE IT RESOLVED by the Council of the City of San Diego, as follows: That in connection with said work and in accordance with the provisions of Art. XII of the Charter of the City of San Diego, this Council does hereby accertain and declare that the prevailing rate of per diem wages paid by private employers in the City of San Diego for the same quality of service for a day of eight (8) hours for each craft, laborer, type of workman or mechanic needed to execute said work is as follows:

Asphalt raker \$5.00 \$0.625 Asphalt spreader 5.00 0.625 Auto mechanic 6.00 0.75 Backfill machine operator 6.00 0.75 Blacksmith 6.00 0.75 Blademan 6.00 0.75 Bricklayer 12.00 1.50 Bricklayer tender 7.00 0.875 Bulldozer operator 6.00 0.75 Bulldozer operator over 50 HP 10.00 1.25 Carpenter 8.00 1.00
Asphalt raker \$ 5.00 \$ 0.625 Asphalt spreader 5.00 0.625 Auto mechanic 6.00 0.75 Backfill machine operator 6.00 0.75 Blacksmith 6.00 0.75 Blademan 6.00 0.75 Bricklayer 12.00 1.50 Bricklayer tender 7.00 0.875 Bulldozer operator 6.00 0.75 Bulldozer operator over 50 HP 10.00 1.25
Asphalt spreader 5.00 0.625 Auto mechanic 6.00 0.75 Backfill machine operator 6.00 0.75 Blacksmith 6.00 0.75 Blademan 6.00 0.75 Bricklayer 12.00 1.50 Bricklayer tender 7.00 0.875 Bulldozer operator 6.00 0.75 Bulldozer operator over 50 HP 10.00 1.25
Auto mechanic 6.00 0.75 Backfill machine operator 6.00 0.75 Blacksmith 6.00 0.75 Blademan 6.00 0.75 Bricklayer 12.00 1.50 Bricklayer tender 7.00 0.875 Bulldozer operator 6.00 0.75 Bulldozer operator over 50 HP 10.00 1.25
Backfill machine operator 6.00 0.75 Blacksmith 6.00 0.75 Blademan 6.00 0.75 Bricklayer 12.00 1.50 Bricklayer tender 7.00 0.875 Bulldozer operator 6.00 0.75 Bulldozer operator over 50 HP 10.00 1.25
Blacksmith 6.00 0.75 Blademan 6.00 0.75 Bricklayer 12.00 1.50 Bricklayer tender 7.00 0.875 Bulldozer operator 6.00 0.75 Bulldozer operator over 50 HP 10.00 1.25
Blademan 6.00 0.75 Bricklayer 12.00 1.50 Bricklayer tender 7.00 0.875 Bulldozer operator 6.00 0.75 Bulldozer operator over 50 HP 10.00 1.25
Blademan 6.00 0.75 Bricklayer 12.00 1.50 Bricklayer tender 7.00 0.875 Bulldozer operator 6.00 0.75 Bulldozer operator over 50 HP 10.00 1.25
Bricklayer 12.00 1.50 Bricklayer tender 7.00 0.875 Bulldozer operator 6.00 0.75 Bulldozer operator over 50 HP 10.00 1.25
Bricklayer tender 7.00 0.875 Bulldozer operator over 50 HP 6.00 0.75 Bulldozer operator over 50 HP 10.00 1.25
Bulldozer operator 6.00 0.75 Bulldozer operator over 50 HP 10.00 1.25
Bulldozer operator over 50 HP 10.00 1.25
Carpenter 8.00 1.00
Caulker 6.00 0.75
Cement finisher 10.00 1.25
Clerk 6.00 0.75
Compressor operator 10.00 1.25
Concrete mixerman 7.00 0.875
Concrete spreader 5.00 0.625
Concrete tamper 5.00 0.625
Crane operator 9.00 1.125
Driller 7.00 0.875
Drill sharpener 6.00 0.75
Electrician 10.00 1.25
Engineer, hoisting 10.00 1.25
Finish machine operator 6.00 0.75
Form setter 6.00 0.75
Jackhammer man 7.00 0.875
Kettleman, asphalt or lead 6.00 0.75
Laborer, common 5.00 0.625
Materialman 6.00 0.75
Pipelayer 6.00 0.75
Powderman 6.00 0.75
Pumpman 6.00 0.75
Reinforcing steel worker 10.00 1.25
Road grader operator 6.00 0;75
Roller operator 10.00 1.25
Shovel operator, 1 yard and over 10.00 1.25
Shovel operator, less than 1 yard 8.00 1.00
Shovel fireman and watchman 7.00 0.875
Shovel oiler 6.00 0.75
Teamster 5.00 0.625
Tractor operator, over 50 HP 10.00 1.25
Tractor operator, 50 HP and under 6.00 0.75
Time keeper 6.00 0.75
Trenching machine operator 10.00 1.25
Trenching machine operator 10.00 1.25

Truck driver, 15,500 lbs and under 0.68 Truck driver, over 15,500 lbs 6.00 0.75 5.00 Watchman 0.625 Welder 11.00 Skilled labor not above listed 8.00 1.00

Legal holidays, including Sundays and Saturdays where crafts work a five day week. and other overtime when permitted by law, to be paid for at the rate of time and one half. The foregoing schedule of prevailing rates of per diem wages and rates for overtime and legal holidays, is based, unless otherwise specified, upon a working day of eight hours. In the event that laborers, workmen and mechanics are employed less than eight hours per day, or other basis specified, the per diem wages shall be deemed to be that fraction of the foregoing rates that the number of hours of employment bears to eight hours, or other basis specified.

Passed and adopted by the said Council of the said City of San Diego, California

this 23rd day of July, 1940, by the following vote, to-wit:

YEAS-Councilmen: Simpson, Weggenman, Housh, Flowers and Mayor Benbough

NAYS-Councilmen: None

(SEAL)

ABSENT-Councilmen: Knox and Fish

ATTEST: P.J. BENBOUGH

Mayor of the City of San Diego, California

FRED W. SICK

City Clerk of the City of San Diego, California

By AUGUST M. WADSTROM

I HEREBY CERTIFY that the above and foregoing resolution was passed by the Council of the said City of San Diego, at the time and by the vote, above stated.

FRED W. SICK

(SEAL) City Clerk of the City of San Diego, California By AUGUST M. WADSTROM

Deputy.

RESOL:UTION NO. 71886

BE IT RESOLVED by the Council of the City of San Diego, as follows: That the City Engineer is hereby directed to furnish the Council with a diagram of the property affected and benefited by the work and improvement on The Alley in Block 6, Wilshire Place as particularly described in Resolution of Intention No. 71252 and to be assessed to pay the expenses thereof.

RESOLUTION NO. 71887 BE IT RESOLVED by the Council of the City of San Diego, as follows: That the City Engineer is hereby directed to furnish the Council with a diagram of the property affected and benefited by the work and improvement on Orange Avenue between 37th and 40th Streets as particularly described in Resolution of Intention No. 71163 and to be assessed to pay the expenses thereof.

RESOLUTION NO. 71888

BE IT RESOLVED by the Council of the City of San Diego, as follows: That the Diagram of the property affected or benefited by the work of improvement to be done on The Alley in Block 25, Resubdivision of Blocks K and L, Teralta in said City of San Diego, as described in Resolution of Intention No. 71007, and to be assessed to pay the expenses thereof, which said diagram has been made by the City Engineer of the City of San Diego, California, pursuant to directions from this Council, and which said diagram is

dated July 20th, 1940, be, and the same is hereby approved.

And the Clerk of said City is directed at the same time of this approval, to certify the fact and date thereof, and to immediately deliver said diagram so certified to the

City Engineer of said City.

 $\tt R$ E S O L U T I O N No. 71889 BE IT RESOLVED by the Council of the City of San Diego, as follows: That the Diagram of the property affected or benefited by the work of improvement to be done on the Alley in Block 1, City Heights Annex No. 1 in said City of San Diego, as described in Resolution of Intention No. 70966, and to be assessed to pay the expenses there of, which said diagram has been made by the City Engineer of the City of San Diego, California, pursuant to directions from this Council, and which said diagram is dated July 22nd, 1940, be, and the same is hereby approved.

And the Clerk of said City is directed at the same time of this approval, to certify the fact and date thereof, and to immediately deliver said diagram so certified to the

City Engineer of said City.

RESOLUTION NO. 71890
BE IT RESOLVED by the Council of the City of San Diego, as follows: That the Encroachment Permit issued by the Department of Public Work, Division of Highways, under date of July 3, 1940, granting the City of San Diego permission to install a 10" diameter Class 150 cast iron pipe water line on the southerly side of State Highway Road XI-SE-77-A from the Murphy Canyon intersection about Mile 7.1, easterly about 2400 ft. to the U.S.Marine Training Camp about Mile 7.56, be, and the same is hereby accepted on the conditions therein expressed.

RESOLUTION NO. 71891 WHEREAS, the State Highway Commission and the City of San Diego have entered into a Memorandum of Agreement, a copy of which is filed in the office of the City Clerk of said City under Document No. 304478, under date of September 7, 1937, and supplemented by Document No. 311269, under date of December 8, 1938, covering the work to be done on streets of major importance within the Gity limits, in accordance with the provisions of Chapter 767, Statutes of 1933; and

WHEREAS, Project 5b of the above mentioned agreements provides for the acquisition of certain lands for the extension of Washington Street, in the City of San Diego, from Fifth Avenue to Lincoln Avenue; and

WHEREAS, the City Manager has recommended the purchase of the following described parcel of real property, excepting the improvements thereon, to-wit:

PARCEL 16. Lot 45, Fleischer's Addition to San Diego, in the City of San Diego, County of San Diego, State of California, according to the Map thereof No. 811, filed in the office of the County Recorder of said County of San Diego, excepting and reserving the following described

parcel or tract of land:

Commencing at a point on the westerly line of Lot 45, said Fleischer's Addition to San Diego which bears North 0° 19' 30" West 69.05 feet from the southwesterly corner of said Lot 45; thence North 80° 49' 30" East a distance of 123.47 feet to a point; thence North 149 06' 57" West a distance of 113.26 feet to a point; thence North 48° 35' 43" West a distance of 99.16 feet to a point; thence South 29° 14' 35" West a distance of 42.56 feet to a point on the westerly line of said Lot 45 which bears North 0° 19' 30" West 227.00 feet from the southwesterly corner of said Lot 45; thence South 0° 19' 30" East along the wester ly line of said Lot 45 a distance of 157.95 feet to the point of commencement; containing 16,275 square feet of land, more or less; for the following price, to-wit: the sum of Eight Thousand Five Hundred Twenty-eight and 10/100 Dollars (\$8528.10); NOW, THEREFORE,

BE IT RESOLVED by the Council of the City of San Diego, as follows: That the City Manager be, and he is hereby authorized to purchase the real property hereinabove described, at and for the price hereinabove set forth, all for the purpose of extending Washington Street, in the City of San Diego, California, from Fifth Avenue to Lincoln Avenue, in accordance with the provisions of Project 5b of the Agreement hereinabove mentioned; and said City Manager is hereby authorized to draw requisitions on the Rights of

Way Trust and Revolving Fund, in the amount hereinabove set forth.

BE IT FURTHER RESOLVED, that the City Manager, be, and he is hereby authorized to expend the sum of Twenty-five Dollars (\$25.00), or any portion thereof, necessary for the payment of any escrow charges or incidental expenses in connection with the acquisition of the real property hereinabove described, said funds to be withdrawn by requisition of the Manager from said Rights of Way Trust and Revolving Fund.

Passed and adopted by the said Council of the said City of San Diego, California,

this 23rd day of July, 1940, by the following vote, to-wit:

YEAS-Councilmen: Simpson, Weggenman, Housh, Flowers and Mayor Benbough

NAYS-Councilmen: None

ABSENT-Councilmen: Knox and Fish

ATTEST: P.J.BENBOUGH Mayor of the City of San Diego, California FRED W. SICK

(SEAL)

City Clerk of the City of San Diego, California By AUGUST M. WADSTROM

I HEREBY CERTIFY that the above and foregoing resolution was passed by the Council of the said City of San Diego, at the time and by the vote, above stated.

(SEAL)

FRED W. SICK City Clerk of the City of San Diego, California By AUGUST M. WADSTROM

Deputy.

RESOLUTION NO. 71892

BE IT RESOLVED by the Council of the City of San Diego, as follows: That the City Manager be, and he is hereby authorized and directed to enter into a contract on behalf of the City of San Diego with Walter W. Cooper for the services of the said Cooper for the fiscal year 1940-1941, as public utility statistician and utility rate counsel for the City of San Diego, at a total compensation of five thousand dollars (\$5000.00); and that the terms and provisions of said contract shall be substantially the same as those contained in the contract between the City and said Cooper for the fiscal year 1939-1940.

RESOLUTION NO. 71893 BE IT RESOLVED by the Council of the City of San Diego, as follows: That the Director of Public Health of the City of San Diego be, and he is hereby authorized and empowered to execute, for and on behalf of said City, an agreement with the San Diego Humane Society for the Prevention of Cruelty to Children and Animals for the maintenance and operation of the City Pound from and after the date of the execution of said agreement to and including June 30, 1941.

RESOLUTION NO. 71894 BE IT RESOLVED by the Council of the City of San Diego, as follows: That the City Manager be, and he is hereby authorized and instructed to enter into and execute on behalf of the City of San Diego, a contract with A.R.Schulenburg for the removal of certain portions of the First Main Otay-San Diego, wood stave pipe line installed within tunnels Nos. 122-3-4 as shown on blue print W.D. 110, Water Department files. Approved as to form: D.L.AULT APPROVED JUL 22 1940 F.A.RHODES, City Manager.

RESOLUTION NO. 71895 BE IT RESOLVED by the Council of the City of San Diego, as follows: That the deed of Bessie Olson, executed in favor of the City of San Diego, bearing date July 15, 1940, conveying to said City portions of Lot 43 (except the easterly 10.00 feet thereof), Fleischer's Addition to San Diego, according to the Map thereof No. 811, filed in the office of the County Recorder of San Diego County, California; ALSO, a portion of Monterey Avenue closed to public use by Resolution No. 54110 of the Common Council of the City of San Diego, California, June 23, 1930, lying contiguous to and adjoining said Lot 43 (except the easterly 10.00 feet thereof), be, and the same is hereby accepted on the conditions therein expressed; and the lands therein conveyed are hereby set aside and dedicated to the public use as and for a public street, and the same are hereby named WASHINGTON STREET; And the City Clerk of said City is hereby authorized and directed to file the said deed of record in the office of the County Recorder of San Diego County, California, together with a certified copy of this resolution.

RESOLUTION NO. 71896 BE IT RESOLVED by the Council of the City of San Diego, as follows: That the deed of Hormel Incorporated, E.S.Selby and Jeannette H. Selby, executed in favor of the City of San Diego, bearing date July 9, 1940, conveying to said City an ease ment and right of way for street purposes through, along and across a portion of Pueblo Lot 1773 of the Pueblo Lands of San Diego, according to the map thereof made by James Pascoe in the year 1870, a copy of which map is filed as Miscellaneous Map No. 36 in the office of the County Recorder of San Diego County, California, be, and the same is hereby accepted on the conditions therein expressed; and the land therein conveyed is hereby set aside and dedicated to the public use as and for a public street; And the City Clerk of said City is hereby authorized and directed to file the said deed of record in the office of the County Recorder of San Diego County, California, togeth-

er with a certified copy of this resolution.

RESOLVED by the Council of the City of San Diego, as follows: That the deed of Hormel Incorporated, Edward S. Selby and Jeannette H. Selby, executed in favor of the City of San Diego, bearing date July 9, 1940, conveying to said City an easement and right of way for street purposes through, along and across a portion of Block 13 of the Muirlands, according to the Map thereof No. 2024, filed in the office of the County Recorder of San Diego County, California, be, and the same is hereby accepted on the conditions therein expressed; and the land therein conveyed is hereby set aside and dedicated to the public use as and for a public street;

And the City Clerk of said City is hereby authorized and directed to file the said deed of record in the office of the County Recorder of San Diego County, California, togeth

er with a certified copy of this resolution.

 $\tt R$ ES 0 LUTION NO. 71898 BE IT RESOLVED by the Council of the City of San Diego, as follows: That the deed of Inez Reichel, executed in favor of the City of San Diego, bearing date May 21, 1940, conveying to said City an easement and right of way for sewer purposes through, along and across the south 6 feet of Lot 581 in Talmadge Park Unit Three, according to the Map thereof No. 1900, filed for record in the office of the County Recorder of San Diego County, California, be, and the same is hereby accepted on the conditions therein expressed;

And the City Clerk of said City is hereby authorized and directed to file the said deed of record in the office of the County Recorder of San Diego County, California, together with a certified copy of this resolution.

RESOLUTION NO. 71899

BE IT RESOLVED by the Council of the City of San Diego, as follows: That the deed of Eugene L. Mullaly and Evelyn V. Mullaly, executed in favor of The City of San Diego, bearing date April 24, 1940, conveying to said City the south 30.00 feet of Lot 268 in Talmadge Park Unit Two, according to the map thereof No. 1878, filed for record in the office of the County Recorder of San Diego County, California, be, and the same is hereby accepted on the conditions therein expressed;

And the City Clerk of said City is hereby authorized and directed to file the said deed of record in the office of the County Recorder of San Diego County, California, togeth-

er with a certified copy of this resolution.

R E S O L U T I O N NO. 71900 BE IT RESOLVED by the Council of the City of San Diego, as follows: That the deed of Wendell E. Pickerl and Bessie L. Pickerl, executed in favor of the City of San Diego, bearing date May 23, 1940, conveying to said City an easement and right of way for sewer purposes through, along and across a portion of Lot 129, in Talmadge Park, according to the Map thereof No. 1869, filed for record in the office of the County Recorder of San Diego County, California, be, and the same is hereby accepted on the conditions therein expressed;

And the City Clerk of said City is hereby authorized and directed to file the said deed of record in the office of the County Recorder of San Diego County, California, togeth-

er with a certified copy of this resolution.

RESOLUTION NO. 71901

BE IT RESOLVED by the Council of the City of San Diego, as follows: That the deed of Eugene L. Mullaly and Evelyn V. Mullaly, executed in favor of the City of San Diego, bearing date April 24, 1940, conveying to said City an easement and right of way for sewer purposes through, along and across the west 6 feet (except the west 6 feet of the south 30.00 feet) of Lot 268, in Talmadge Park Unit Two, according to the Map thereof No. 1878, filed for record in the office of the County Recorder of San Diego County, Califor nia, be, and the same is hereby accepted on the conditions therein expressed;

And the City Clerk of said City is hereby authorized and directed to file the said deed of record in the office of the County Recorder of San Diego County, California, togeth-

er with a certified copy of this resolution.

RESOLUTION NO. 71902

BE IT RESOLVED by the Council of the City of San Diego, as follows: That the deed of Frances Stuby, executed in favor of the City of San Diego. bearing date May 9, 1940, conveying to said City an easement and right of way for sewer purposes through, along and across the southerly 4 feet of Lot 463 in Talmadge Park Unit Three, according to the Map thereof No. 1900, filed for record in the office of the County Recorder of San Diego County, California, be, and the same is hereby accepted on the conditions therein expressed;

And the City Clerk of said City is hereby authorized and directed to file the said deed of record in the office of the County Recorder of San Diego County, California, together with a certified copy of this resolution.

R ESOLUTION NO. 71903
BE IT RESOLVED by the Council of the City of San Diego, as follows: That the deed of Rose F. Holcman, executed in favor of the City of San Diego, bearing date April 26, 1940, conveying to said City an easement and right of wayfor sewer purposes through, along and across the west 6 feet of Lots 27 and 28 in Talmadge Park, according to the Map thereof No. 1869, filed for record in the office of the County Recorder of San Diego County, California, be, and the same is hereby accepted on the conditions therein expressed;

And the City Clerk of said City is hereby authorized and directed to file the said deed of record in the office of the County Recorder of San Diego County, California, together with a certified copy of this resolution.

RESOLUTION NO. 71904

BE IT RESOLVED by the Council of the City of San Diego, as follows:
That the deed of Josie A. Baldwin, executed in favor of the City of San Diego, bearing date May 24, 1940, conveying to said City an easement and right of way for sewer purposes through, along and across the north 4 feet of Lot 462, in Talmadge Park Unit Three, according to the Map thereof No. 1900; filed for record in the office of the County Recorder of San Diego County, California, be, and the same is hereby accepted on the conditions therein expressed;

And the City Clerk of said City is hereby authorized and directed to file the said deed of record in the office of the County Recorder of San Diego County, California, togeth-

er with a certified copy of this resolution.

RESOLUTION NO. 71905

BE IT RESOLVED by the Council of the City of San Diego, as follows: That the deed of Stanley F. Youngs and Helen M. Youngs, executed in favor of the City of San Diego, bearing date May 27, 1940, conveying to said City an easement and right of way for sewer purposes through, along and across a portion of Lot 130, in Talmadge Park, according to the Map thereof No. 1869, filed for record in the office of the County Recorder of San Diego County, California, be, and the same is hereby accepted on the conditions therein expressed;

And the City Clerk of said City is hereby authorized and directed to file the said deed of record in the office of the County Recorder of San Diego County, California, togeth

er with a certified copy of this resolution.

R E S O L U T I O N NO. 71906 BE IT RESOLVED by the Council of the City of San Diego, as follows: That the deed of Manoah Hickey and Rose Hickey, executed in favor of the City of San Diego, bearing date May 29, 1940, conveying to said City an easement and right of way for sewer purposes through, along and across the north 4 feet of Lot 461, in Talmadge Park Unit Three, according to the Map thereof No. 1900, filed for record in the office of the County Recorder of San Diego County, California, be, and the same is hereby accepted on the conditions therein expressed;

And the City Clerk of said City is hereby authorized and directed to file the said deed of record in the office of the County Recorder of San Diego County, California, togeth-

er with a certified copy of this resolution.

RESOLUTION NO. 71907
BE IT RESOLVED by the Council of the City of San Diego, as follows:
That the deed of Alfred Riechers and Julia E. Riechers, executed in favor of the City of San Diego, bearing date June 10, 1940, conveying to said City an easement and right of way for sewer purposes through, along and across the south 4 feet of Lot 26, in Talmadge Park, according to the Map thereof No. 1869, filed for record in the office of the County Recorder of San Diego County, California, be, and the same is hereby accepted on the conditions therein expressed;

And the City Clerk of said City is hereby authorized and directed to file the said deed of record in the office of the County Recorder of San Diego County, California, togeth-

er with a certified copy of this resolution.

RESOLVED by the Council of the City of San Diego, as follows: That the deed of John S. Carpenter and Blanche Carpenter, executed in favor of the City of San Diego, bearing date June 13, 1940, conveying to said City an easement and right of way for sewer purposes through, along and across the southwesterly 4 feet of Lot 423 in Talmadge Park Unit Three, according to the Map thereof No. 1900, filed for record in the office of the County Recorder of San Diego County, California, be, and the same is hereby accepted on the conditions therein expressed;

And the City Clerk of said City is hereby authorized and directed to file the said deed of record in the office of the County Recorder of San Diego County, California, togeth-

er with a certified copy of this resolution.

RESOLUTION NO. 71909

BE IT RESOLVED by the Council of the City of San Diego, as follows:

That the deed of Sade F. Gaby and Marie Gaby, executed in favor of the City of San Diego, bearing date June 20, 1940, conveying to said City an easement and right of way for sewer purposes through, along and across the northeasterly 4 feet of Lot 422, in Talmadge Park Unit Three, according to the Map thereof No. 1900, filed for record in the office of the County Recorder of San Diego County, California, be, and the same is hereby accepted on the conditions therein expressed;

And the City Clerk of said City is hereby authorized and directed to file the said deed of record in the office of the County Recorder of San Diego County, California, togeth-

er with a certified copy of this resolution.

R E S O L U T I O N NO. 71910 BE IT RESOLVED by the Council of the City of San Diego, as follows: That the deed of the Union Title Insurance and Trust Company, executed in favor of the City of San Diego, bearing date June 13, 1940, conveying to said City the east 25.00 feet of Lot 580, Talmadge Park, Unit Three, according to the Map thereof No. 1900, filed for record in the office of the County Recorder of San Diego County, California, be, and the same is hereby accepted on the conditions therein expressed;

And the City Clerk of said City is hereby authorized and directed to file the said deed of record in the office of the County Recorder of San Diego County, California, togeth-

er with a certified copy of this Resolution.

RESOLUTION NO. 71911

BE IT RESOLVED by the Council of the City of San Diego, as follows: That the deed of the Union Title Insurance and Trust Company, executed in favor of the City of San Diego, bearing date January 5, 1940, conveying to said City a portion of Lot 23 of the Rancho Ex-Mission of San Diego, according to Partition Map of said Rancho on file in the office of the County Clerk of San Diego County in Action "Juan M. Luco et al vs. Commercial Bank of San Diego et al, Case #348, Superior Court", be, and the same is hereby acccepted on the conditions therein expressed;

And the City Clerk of said City is hereby authorized and directed to file the said deed of record in the office of the County Recorder of San Diego County, California, togeth-

er with a certified copy of this Resolution.

RESOLUTION NO. 71912

BE IT RESOLVED by the Council of the City of San Diego, as follows: That the deed of the Atchison, Topeka and Santa Fe Railway Company, executed in favor of the City of San Diego, bearing date June 14, 1940, conveying to said City an easement and right of way for sewer purposes through, along and across a portion of the right of way of the Atchison, Topeka and Santa Fe Railway Company in said City of San Diego as the same is located and used upon the ground in a portion of the east half of the southwest quarter of Pueblo Lot 1167 of the Pueblo Lands of San Diego, according to the Map thereof made by James Pascoe in the year 1870, a copy of which map is filed as Miscellaneous Map No. 36, in the office of the County Recorder in the County of San Diego, be, and the same is hereby accepted on the conditions therein expressed;

And the City Clerk of said City is hereby authorized and directed to file the said deed of record in the office of the County Recorder of San Diego County, California, together with a certified copy of this resolution.

RESOLUTION NO. 71913

BE IT RESOLVED by the Council of the City of San Diego, as follows: That the City Auditor of said City be, and he is hereby authorized and directed to transfer the sum of \$560.00 from Maintenance and Support (Stadium Account), Playground Department Fund, to Outlay, said Playground Department Fund, as provided by Section 28 of Ordinance No. 1880 (New Series) of the ordinances of the City of San Diego.

RESOLUTION NO. 71914

BE IT RESOLVED by the Council of the City of San Diego, as follows: That the City Manager be, and he is hereby authorized to enter into a contract with F.W.Stevenson, an architect having office at 408-409 Spreckels Theatre Building, San Diego, California, for the preparation of large scale, full size, detailed drawings and specifical tions for the erection of a Naval Reserve Armory upon the site of Pacific Highway heretofore authorized by the electors of the City to be conveyed to the United States Government for said purpose, which said building is to be constructed as a W.P.A. project. Compensation for said architectural work and services shall be not to exceed four and three-quarters per cent (4-3/4%) of an estimated construction cost of 200,000.00. Said compensation shall be come due and payable upon completion of said large scale, full size, detailed drawings and specifications and the acceptance thereof by the City of San Diego and by the Works Progress Administration.

Presented by: F.A.RHODES

Approved as to form by: H.B.DANIEL

Passed and adopted by the said Council of the said City of San Diego, California

this 23rd day of July, 1940, by the following vote, to-wit:

YEAS-Councilmen: Simpson, Weggenman, Housh, Flowers and Mayor Benbough

NAYS-Councilmen: None

ABSENT-Councilmen: Knox and Fish

ATTEST: P.J.BENBOUGH Mayor of the City of San Diego, California FRED W. SICK

(SEAL)

City Clerk of the City of San Diego, California By AUGUST M. WADSTROM

Deputy. I HEREBY CERTIFY that the above and foregoing resolution was passed by the Council of the said City of San Diego, at the time and by the vote, above stated.

(SEAL)

FRED W. SICK City Clerk of the City of San Diego, California By AUGUST M. WADSTROM

Deputy.

RESOLUTION NO. 71915

WHEREAS, the State Highway Commission and the City of San Diego have entered into a Memorandum of Agreement, a copy of which is filed in the office of the City Clerk of said City under Document No. 304478, under date of September 7, 1937, and supplemented by Document No. 311269, under date of December 8, 1938, covering the work to be done on streets of major importance within the City limits, in accordance with the provisions of Chapter 767, Statutes of 1933; and

WHEREAS, Project 5b of the above mentioned agreements provides for the acquisition of certain lands for the extension of Washington Street, in the City of San Diego, from Fifth Avenue to Lincoln Avenue; and

WHEREAS, the City Manager has recommended the purchase of the following described parcel of real property, to-wit:

PARCEL 44. All that portion of the easterly 10.00 feet of Lot 43 and all that portion of the westerly 30.00 feet of Lot 44, Fleischer's Addition to San Diego, in the City of San Diego, County of San Diego, State of California, according to the Map thereof No. 811, filed in the office of the County Recorder of said County of San Diego, lying northerly from the follow-

Commencing at a point on the westerly line of the easterly 10.00 feet of Lot 43, said Fleischer's Addition to San Diego, which bears North 0° 19' 00" West 88.00 feet from the southwesterly corner of the easterly 10.00 feet of said Lot 43 as said Lot 43 is shown on said Map No. 811; thence northeasterly on a direct line to a point on the easterly line of said Lot 43 which bears North 0° 19' 00" West 92.00 feet from the southeasterly corner of said LOT 43 as shown on said Map No. Oll; thence northeasterly on a direct line to a point on the easterly line of the westerly 30.00 feet of said Lot 44 which bears North 0° 19' 00" West 110.00 feet from the southeasterly corner of the westerly 30.00 feet of said Lot 44 as said Lot 44 is shown on said Map No. 811; for the following price, to-wit: the sum of Three Hundred Sixty-five Dollars (\$365.00);

NOW, THEREFORE,

BE IT RESOLVED by the Council of the City of San Diego, as follows: That the City Manager be, and he is hereby authorized to purchase the real property hereinabove described, at and for the price hereinabove set forth, all for the purpose of extending Washington Street, in the City of San Diego, California, from Fifth Avenue to Lincoln Avenue, in accordance with the provisions of Project 5b of the Agreement hereinabove mentioned; and said City Manager is hereby authorized to draw requisitions on the Rights of Way Trust and Revolving Fund, in the amount hereinabove set forth.

BE IT FURTHER RESOLVED, that the City Manager be, and he is hereby authorized to expend the sum of Twenty Dollars (\$20.00), or any portion thereof, necessary for the payment of any escrow charges or incidental expenses in connection with the acquisition of the real property hereinabove described, said funds to be withdrawn by requisition of the Manager from said Rights of Way Trust and Revolving Fund.

Passed and adopted by the said Council of the said City of San Diego, California, this 23rd day of July, 1940, by the following vote, to-wit:

YEAS-Councilmen: Simpson, Weggenman, Housh, Flowers and Mayor Benbough

NAYS-Councilmen: None

ABSENT-Councilmen: Knox and Fish

ATTEST: P.J.BENBOUGH Mayor of the City of San Diego, Cālifornia FRED W. SICK City Clerk of the City of San Diego, California By AUGUST M. WADSTROM Deputy.

(SEAL)

I HEREBY CERTIFY that the above and foregoing resolution was passed by the Council of the said City of San Diego, at the time and by the vote, above stated.

(SEAL)

FRED W. SICK
City Clerk of the City of San Diego, California
By AUGUST M. WADSTROM

Deputy.

RESOLUTION NO. 71916

WHEREAS, the State Highway Commission and the City of San Diego have entered into a Memorandum of Agreement, a copy of which is filed in the office of the City Clerk of said City under Document No. 304478, under date of September 7, 1937, and supplemented by Document No. 311269, under date of December 8, 1938, covering the work to be done on streets of major importance within the City limits, in accordance with the provisions of Chapter 767, Statutes of 1933; and

WHEREAS, Project 5b of the above mentioned agreements provides for the acquisition of certain lands for the extension of Washington Street, in the City of San Diego, from Fifth

Avenue to Lincoln Avenue; and

WHEREAS, the City Manager has recommended the purchase of the following described parcel of real property, to-wit:

PARCEL 45.

All that portion of Lot 44 (except the westerly 30.00 feet thereof), Fleischer's Addition to San Diego, according to the Map thereof No. 811, filed in the office of the County Recorder of San Diego County, lying northerly from the following described line:

Commencing at a point on the easterly line of the westerly 30.00 feet of said Lot 44 which bears North 0° 19' 00" West 110.00 feet from the southeasterly corner of the westerly 30.00 feet of said Lot 44 as said Lot 44 is shown on said Map No. 811; thence northeasterly on a direct line to a point on the easterly line of said Lot 44 which bears North 0° 19' 30" West 164.00 feet from the southeasterly corner of said Lot 44 as shown on said Map No. 811;

for the following price, to-wit: the sum of One Hundred Twenty-four Dollars (\$124.00); NOW, THEREFORE.

BE IT RESOLVED by the Council of the City of San Diego, as follows:

That the City Manager be, and he is hereby authorized to purchase the real property hereinabove described, at and for the price hereinabove set forth, all for the purpose of extending Washington Street, in the City of San Diego, California, from Fifth Avenue to Lincoln Avenue, in accordance with the provisions of Project 5b of the Agreement hereinabove mentioned; and said City Manager is hereby authorized to draw requisitions on the Rights of Way Trust and Revolving Fund, in the amount hereinabove set forth.

BE IT FURTHER RESOLVED, that the City Manager be, and he is hereby authorized to expend the sum of Twenty Dollars (\$20.00), or any portion thereof, necessary for the payment of any escrow charges or incidental expenses in connection with the acquisition of the real property hereinabove described, said funds to be withdrawn by requisition of the Manager from said Rights of Way Trust and Revolving Fund.

Passed and adopted by the said Council of the said City of San Diego, California,

this 23rd day of July, 1940, by the following vote, to-wit:

YEAS-Councilmen: Simpson, Weggenman, Housh, Flowers and Mayor Benbough

NAYS-Councilmen: None

(SEAL)

 $\verb|ABSENT-Councilmen: Khox and Fish| \\$

ATTEST: P.J.BENBOUGH

Mayor of the City of San Diego, California

FRED W. SICK

City Clerk of the City of San Diego, California

By AUGUST M. WADSTROM

Deputy.

I HEREBY CERTIFY that the above and foregoing resolution was passed by the Council of the said City of San Diego, at the time and by the vote, above stated.

(SEAL) City Clerk

FRED W. SICK
City Clerk of the City of San Diego, California
By AUGUST M. WADSTROM

Deputy.

I HEREBY CERTIFY that the above and foregoing is a full, true and correct copy of Resolutions Nos. 71847 to 71916 inclusive of the Resolutions of the City of San Diego, California, as passed and adopted by the Council of said City on the 23d day of July, 1940.

FRED W.SICK

City Clerk of the City of San Diego, California

By Helen m. Willia Deputy.

R E S O L U T I O N NO. 71917 CONFIRMING THE CITY ENGINEER'S ASSESSMENT NO. 1696 FOR WORK UPON 47TH STREET, BETWEEN THE NORTHERLY LINE OF EL CAJON BOULEVARD AND THE NORTHERLY LINE OF GRANADA TRACT IN THE CITY OF SAN DIEGO, CALI-FORNIA, UNDER RESOLUTION OF INTENTION NO. 70713.

Notice of the time and place fixed for the hearing of appeals in the matter of Assessment No. 1696, made by the City Engineer of said City to cover the cost and expenses of the work done upon 47th Street, between the northerly line of El Cajon Boulevard and the northerly line of Granada Tract in said City, under Resolution of Intention No. 70713, adopted by the Council on the 30th day of January, 1940, having been duly given and made in the manner required by law, and the legal time for filing such appeals and the time fixed for hearing thereon having passed and elapsed, and no appeals in the matter of said assessment having been filed, and the Council being satisfied with the correctness of said assessment; NOW, THEREFORE,

BE IT RESOLVED by the Council of the City of San Diego, that the said Assessment No. 1696 of the said City Engineer made to cover the cost and expenses of the work done upon 47th Street between the northerly line of El Cajon Boulevard and the northerly line of Granada Tract within the limits as described in said Resolution of Intention No. 70713, be, and the same is hereby approved and confirmed, and the City Engineer is hereby authorized to attach his warrant thereto and record the same in the manner and form required by law.

Said warrant shall bear date of this order.

RESOLUTION NO. 71918

BE IT RESOLVED by the Council of the City of San Diego, as follows: The proceedings for the furnishing of electric current for the lighting of the ornamental street lights on Adams Avenue, between Boundary Street and 36th Street for a period of one year from and including August 28, 1940, to and including August 27, 1941, under Resolution lution of Intention No. 71540, entitled: "Adams Avenue Lighting District No. 1," be and they are hereby abandoned.

 $$\rm R$ E S O L U T I O N NO. 71919 BE IT RESOLVED by the Council of the City of San Diego, as follows: Permission is hereby granted to Beacon Light Seventh Day Adventist Church, Hensley & L Streets, by G.N.Banks, to erect and operate a tent for religious services on the north side of Imperial Avenue, between 26th and 27th Streets, for a period of ninety days from August 4. This tent is to have a seating capacity of approximately two hundred. Permission is granted to use open type wiring, which shall be installed by a licensed electrician. The following are conditions upon which this permit is granted:

1. 9:30 shall be the closing hour

2. No wind instruments shall be used 3. No solicitation of money from the public for whatsoever cause shall be made

4. All grass and weeds shall be removed and lot kept clean and free from rubbish, etc., during the time services are held. Grass shall be removed before any tent is raised.

5. Fire and Electrical Departments' recommendations shall be complied with 6. It shall be subject to Electrical Inspector's approval of installation.

RESOLUTION NO. 71920

BE IT RESOLVED by the Council of the City of San Diego, as follows: That the petition of San Diego Unified School District for closing the Alley in Block 4 of La Mesa Colony, between the easterly line of 68th Street and the westerly line of 69th Street, as contained in Document No. 321980, and as recommended by the City Engineer under date of July 23, 1940, and as recommended by the City Planning Engineer under date of July 25, 1940, be and it is hereby granted.

The City Engineer is hereby authorized and directed to furnish a description of the lands to be closed, and a description of the district of lands to be assessed for the

proposed closing.

RESOLUTION NO. 71921

BE IT RESOLVED by the Council of the City of San Diego, as follows: The petition for paving the following streets, contained in Document No. 320986,

be and it is hereby granted: FRANKLIN AVENUE between 40th Street and San Miguel Avenue JAMUL AVENUE for its entire length SAN MIGUEL AVENUE for its entire length

CUYAMACA AVENUE for its entire length LOS PINOS AVENUE for its entire length

Type of pavement to be 2-1/2" asphalt concrete. The City Engineer is hereby authorized and directed to prepare and submit a plat of the district to be assessed for the proposed improvement.

RESOLUTION NO. 71922

BE IT RESOLVED by the Council of the City of San Diego, as follows: Permission is hereby granted to Mary C. Baker, Mabel G. Slocum and Charles K. Fletcher, to grade and pave and otherwise improve Armada Place, from a point 48 feet westerly from the westerly line of Rosecrans Street to a point 150 feet westerly from the westerly line of Rosecrans Street, by private contract. The work shall be done to the official grade, and in accordance with specifications to meet the approval of the City Engineer, and in accordance with the plat attached to and made a part of the petition requesting permission to do said work.

RESOLUTION NO. 71923 BE IT RESOLVED by the Council of the City of San Diego, as follows: Permission is hereby granted to First Church of the Nazarene, by V.P.Drake, 936 - 14th Street, to place directional signs at the corners of 14th and Broadway and 14th and Market Streets. The size, design and placing of the signs shall be subject to the approval of the City Manager. R T C O

R E S O L U T I O N NO. 81924
BE IT RESOLVED by the Council of the City of San Diego, as follows: The claim of J.J.Demers, filed in the office of the City Auditor and Comptroller on May 24, 1940, against the City of San Diego in the amount of \$8,500.00, said amount claimed to be due him on account of refusal on the part of the City to supply water to his premises, be and it is hereby denied.

R E S O L U T I O N NO. 71925
BE IT RESOLVED by the Council of the City of San Diego, as follows: That the bid of the Daley Corporation to furnish the City of San Diego with asphalt for the sums of:

Asphaltic Base	Per Ton
Under 100 Tons	\$ 2.80
100 to 200 "	2.35
Over 200 "	2.25
Asphaltic Wearing Surface	_
Under 100 Tons	3.60 3.15
Over 100 "	3.15
Plant Mixed Surfacing	,
Under 100 Tons	2.50
100 to 200 "	2.40
Over 200 "	2.20

be, and the same is hereby accepted; and the contract for furnishing same is hereby awarded

to said Daley Corporation. BE IT FURTHER RESOLVED that the City Manager of the City of San Diego is hereby authorized and instructed to enter into and execute on behalf of the City of San Diego, a contract with said Daley Corporation, for furnishing of said asphalt, parsuant to the plans and specifications therefor on file in the office of the City Clerk.

Approved as to form: H.B.DANIEL

CERTIFICATE OF CITY AUDITOR AND COMPTROLLER. I HEREBY CERTIFY that the indebtedness and obligation to be incurred by the contract or agreement authorized by the hereto attached resolution, can be incurred without the violation of any of the provisions of the Charter of The City of San Diego; and I do hereby further certify, in conformity with the requirements of Section 80 of the Charter of the City of San Diego, that sufficient moneys to meet the obligations of said contract are actually in the Treasury, or are anticipated to come into the Treasury, to the credit of the appropriation from which the same are to be drawn, and that the said moneys now actually in the Treasury, together with the moneysmanticipated to come into the Treasury, to the credit of said appropriation, are otherwise unencumbered.

Dated July 29th, 1940. G.F.WATERBURY Auditor and Comptroller of the City of San Diego, California To be paid out of Harbor Dept. Public Works and St. Improvement Funds. Limited to \$50,000.00.

RESOLUTION NO. 71926

BE IT RESOLVED by the Council of the City of San Diego, as follows: The City Attorney is hereby authorized and directed to prepare and present to the Council an ordinance establishing boulevard stops at the southwest corner and the northeast corner of the intersection of Upas Street cutoff with Florida Street, requiring east and west bound traffic on the cutoff to stop before entering Florida Street.

RESOLUTION NO. 71927

BE IT RESOLVED by the Council of the City of San Diego, as follows: The existing loading zones on Third Avenue and Fourth Avenue, opposite Plaza Street be, and they are hereby abolished.

No Parking Zones are hereby established on Third Avenue and Fourth Avenue at the spaces now occupied by the loading zones mentioned above.

The City Manager is hereby authorized and directed to cause the new zones to be painted red and lettered "No Parking".

Two new loading zones are hereby established, as follows:

Third Avenue, on the west side, beginning at the south line of the south crosswalk to Plaza Street and extending southerly fifty feet.

Fourth Avenue, on the east side, beginning at the north line of the north crosswalk to Plaza Street and extending northerly fifty feet.

The City Manager is hereby authorized and directed to cause the new loading zones to be painted yellow.

RESOLUTION NO. 71928

BE IT RESOLVED by the Council of the City of San Diego, as follows: The existing twenty seven foot loading zone on the north side of "G" Street, approximately thirty feet west of the west property line of 12th Avenue, is hereby changed, as follows:

A fifty foot loading zone is hereby established on the north side of "G" Street. beginning at a point fifteen feet west of the west property line of 12th Avenue, and extending westerly for a distance of fifty feet.

The City Manager is hereby authorized and directed to cause the existing loading zone to be painted out and the new zone to be painted.

R E S O L U T I O N NO. 71929

BE IT RESOLVED by the Council of the City of San Diego, as follows: The taxicab driver's license heretofore granted to Oliver Nathan White, be and said license is hereby revoked.

RESOLUTION NO. 71930

BE IT RESOLVED by the Council of the City of San Diego, as follows: The proceedings for the improvement of Boston Avenue, between 28th and 30th Streets, be and they are hereby abandoned.

RESOLUTION NO. 71931 BE IT RESOLVED by the Council of the City of San Diego, as follows: The City Engineer is hereby authorized and directed to prepare and submit a plat of the district to be assessed for the paving of Boston Avenue, between 28th Street and 30th Street.

Type of pavement to be 4" asphalt concrete.

RESOLUTION NO. 71932 ADAMS AVENUE LIGHTING DISTRICT NO.1.

BE IT RESOLVED by the Council of the City of San Diego, as follows: That the proposed assessment of the total amount of the costs and expenses of the work or improvement of furnishing electric current for the lighting of ADAMS AVENUE, between Boundary Street and 36th Street, in the City of San Diego, California, made and filed with the Clerk of said Council by the City Engineer of said City of San Diego, and which said proposed assessment is contained in the document entitled, "Engineer's Report and Assessment for Adams Avenue Lighting District No. 1," filed in the office of said City Clerk June 24, 1940,

be, and the same is hereby confirmed.

BE IT FURTHER RESOLVED that the report of said City Engineer, heretofore made and filed with the Clerk of said Council, being contained in said document hereinabove referred to. be, and the same is hereby adopted as a whole.

R E S O L U T I O N NO. 71933

BE IT RESOLVED by the Council of the City of San Diego, as follows:

The petition of J.J.Demers, filed in the office of the City Clerk on May 24, 1940, under Document No. 320518, relative to water service being furnished to his property from mains installed on Euclid Avenue north of Broadway, be and it is hereby denied.

R E S O L U T I O N NO. 7193^{14} BE IT RESOLVED by the Council of the City of San Diego, as follows: The variance to zone Ordinance No. 12795, heretofore granted to Myrtle B. Bodlovich, 3024 E Street, by Resolution No. 71422, to operate a convalescent home on Lots 30, 31 and west half of Lot 32 Block 95 E.W. Morse's Subdivision, for a period of three years from May 21, 1940, provided there are no bed-ridden patients, no alcoholic, mental or contagious disease cases, be and it is hereby amended to permit the operation of said convalescent home by Lillian L. Schuenn on the same conditions as granted in said Resolution No. 71422.

RESOLUTION NO. 81935

BE IT RESOLVED by the Council of the City of San Diego, as follows: That the Diagram of the property affected or benefited by the work of improvement to be done on The Alley in Block F, McFadden and Buxton's North Park and Alley in Block 33, Park Villas in said City of San Diego, as described in Resolution of Intention No. 71062, and to be assessed to pay the expenses thereof, which said diagram has been made by the City Engineer of the City of San Diego, California, pursuant to directions from this Council, and which said diagram is dated July 24th, 1940, be, and the same is hereby approved.

And the Clerk of said City is directed at the same time of this approval, to cer-

tify the fact and date thereof, and to immediately deliver said diagram so certified to the

City Engineer of said City.

RESOLUTION OF AWARD NO. 71936 ALLEY IN BLOCK 169, UNIVERSITY HEIGHTS.

RESOLVED, that the Council of the City of San Diego, California, having in open session on the 23rd day of July, 1940, opened, examined and publicly declared all sealed proposals or bids for the following work to be done and improvement to be made in said City. to-wit:

All the street work described in Resolution of Intention No. 71484, adopted by the Council on May 28, 1940, and on file in the office of the City Clerk of said City for the grading and paving of the ALLEY IN BLOCK 169, UNIVERSITY HEIGHTS, in the City of San Diego, California, within the limits and as particularly described in said Resolution of Intention. For a particular description of the work reference is hereby made to said Resolu-

tion of Intention. The costs and expenses of said work and improvement are to be assessed upon the

district which is more particularly described in said Resolution of Intention.

The said Council determined that serial bonds extending over a period ending nine years from the second day of January next succeeding the fifteenth day of the next October following their date, bearing interest at the rate of six per cent. per annum, shall be issued to represent assessments of twenty-five dollars or more for the expenses of said work and improvement, as provided by the Improvement Act of 1911, and amendments thereto.

For further particulars, reference is hereby made to said Resolution of Intention.

Said Council hereby rejects all of said proposals or bids, except the next herein mentioned, and hereby awards the contract for said work or improvement to the lowest, regular responsible bidder, to-wit: To V.R.DENNIS, an individual doing business under the firm name and style of V.R.DENNIS CONSTRUCTION COMPANY, at the prices named in his bid, for said work, on file in the office of the Clerk of said City of San Diego, to-wit:

be published twice in the San Diego Union, a daily newspaper published and circulated in said City, and hereby designated for that purpose by said Council.

Passed and adopted by the said Council of the said City of San Diego, California, this 30th day of July, 1940, by the following vote, to-wit:

YEAS-Councilmen: Simpson, Weggenman, Housh, Fish, Knox, Flowers and Mayor Benbough NAYS-Councilmen: None ABSENT-Councilmen: None

(SEAL)

ATTEST: P.J.BENBOUGH Mayor of the City of San Diego, California FRED W. SICK City Clerk of the City of San Diego, California By AUGUST M. WADSTROM

Deputy. I HEREBY CERTIFY that the above and foregoing resolution was passed by the Council of the said City of San Diego, at the time and by the vote, above stated.

FRED W. SICK

City Clerk of the City of San Diego, California (SEAL) By AUGUST M. WADSTROM Deputy.

> RESOLUTION NO. 71937 SIESTA DRIVE. MADISON AVENUE AND CAJON WAY.

BE IT RESOLVED by the Council of the City of San Diego, as follows: That the plans, drawings, typical cross-sections, profiles and specifications for the grading, paving and otherwise improving of SIESTA DRIVE, between the west line of 55th Street and its westerly termination in Cajon Terrace; MADISÓN AVENUE, between the west line of 55th Street and its westerly termination in Cajon Terrace; and CAJON WAY, between the northerly line of Madison Avenue and the southerly line of Siesta Drive, in said City, as prepared by the City Engineer of the City of San Diego and filed in the office of the City Clerk of said City on July 11, 1940, under Document No. 321576, be, and the same are hereby approved and adopted as the official plans, drawings, typical cross-sections, profiles and specifications for said work and improvement.

BE IT FURTHER RESOLVED, that that certain Plat No. 1783, showing the exterior boundaries of the district to be included in the assessment for the work and improvement upon the said streets hereinabove mentioned, be, and the same is hereby approved; and the City Clerk of said City is hereby directed to file said plat in the office of the City En-

gineer of said City.

RESOLUTION OF INTENTION NO. 71938 SIESTA DRIVE, MADISON AVENUE AND CAJON WAY.

RESOLVED, that it is the intention of the Council of the City of San Diego, California, to order the following work to be done and improvement to be made in said City, to-wit: That portions of SIESTA DRIVE, in said City, between the west line of 55th Street and its westerly termination in Cajon Terrace, be graded, and the subgrade prepared and paved with a one and one-half inch asphalt concrete wearing surface laid upon a two and one-half inch asphalt concrete base; and that cement concrete sewer laterals and appurtenances and

copper water service connections and appurtenances, be constructed therein.

That portions of MADISON AVENUE, in said City, between the west line of 55th Street and its westerly termination in Cajon Terrace, be graded, and the subgrade prepared and paved with a one and one-half inch asphalt concrete wearing surface laid upon a two and one-half

inch asphalt concrete base, and that cement concrete sewer laterals and appurtenances and copper water service conncections and appurtenances, be constructed therein.

That portions of CAJON WAY, in said City, between the northerly line of Madison Avenue and the southerly line of Siesta Drive, be graded, and the subgrade prepared and paved with a one and one-half inch asphalt concrete wearing surface laid upon a two and one-half inch asphalt concrete base, and that cement concrete sewer laterals and appurtenances and copper water service connections and appurtenances, be constructed therein.

All of the said work hereinbefore generally described shall be constructed in the manner, at the locations, within the limits, of the materials, and of the dimensions as shown upon and in accordance with the plans, profiles, drawings, typical cross-sections and specifications therefor contained in Document No. 321576, on file in the office of the City Clerk of said City, and copies of which are on file in the office of the City Engineer of said City, and by this reference thereto all said plans, profiles, drawings, typical cross-sections and

The said Council hereby determines and declares that serial bonds shall be issued to represent each assessment of twenty-five dollars or more remaining unpaid after the full expiration of thirty days from the date of the warrant, to represent the expenses of said work and improvement. Said serial bonds shall extend over a period ending nine years from the second day of January next succeeding the fifteenth day of the next October following their date, and an even annual proportion of the principal sum thereof shall be payable by coupon on the second day of January every year after the fifteenth day of the next October following their date until the whole is paid. Said bonds shall bear interest at the rate of six per cent per annum, interest payable semi-annually by coupon, on all sums unpaid until the whole of said principal and interest are paid. Said bonds shall be issued and the principal and interest thereof shall be paid under and in pursuance of the Improvement Act of 1911, and amendments thereto.

That the contemplated work and improvement hereinbefore mentioned is in the opinion of said Council of more than local and ordinary public benefit, and the expenses of such work and improvement are made chargeable upon the district hereinafter described, and said Council does hereby declare said district to be the district benefited by said work and improvement, and to be assessed to pay the costs and expenses thereof. Said district is described as follows, to-wit: All that real property in the said City of San Diego included within the exterior boundary lines of said district, as shown upon that certain plat No.1783 indicating the exterior boundary lines of such district, which plat, approved by the Council, is on file in the office of the City Engineer of said City; excepting therefrom all public streets, roads, alleys, avenue and highways. Reference is hereby made to said plat for a particular description of such district.

The Council in accordance with the provisions of Art. XII of the Charter of said City, have ascertained and declared by the adoption of Resolution No. 71834, adopted on the 16th day of July, 1940, that the prevailing rate of per diem wages paid by private employers in the said City of San Diego, for the same quality of service for a day of eight (8) hours for each craft, labor, type of workman or mechanic needed to execute said work, is as follows:

Per 8 hour day

Per hour

	Per 8 hour day	Per hour
Asphalt raker	\$ 5.00	\$0.625
Asphalt spreader	5.00	0.625
Auto mechanic	6.00	0.75
Backfill machine operator	6.00€	0.75
Blacksmith	6.00	0.75
Blademan	6.00	0.75
Bricklayer	12.00	1.50
	7.00	0.875
Bricklayer tender	6:00	
Bulldozer operator	10.00	0.75
Bulldozer operator over 50 HP	8.00	1.25
Carpenter		1.00
Caulker	6.00	9.75
Cement finisher	10.00	1.25
Clerk	6.00	0.75
Compressor operator	10.00	1.25
Concrete mixerman	7.00	0.875
Concrete spreader	5.00	0.625
Concrete tamper	5.00	0.625
Crane operator	9.00	1.125
Driller	₹.00	0.875
Drill sharpener:	6.00	0.75
Electrician	10.00	1.25
Engineer, hoisting	10.00	1.25
Engineer, asphalt plant	10.00	1.25
Finish machine operator	6.00	0.75
Form setter	√6.00	0.75
Jackhammer man	7.00	0;875
Kettleman, asphalt or lead	6.00	0.75
Laborer, common	5.00	0.625
Materialman	6.00	0.75
Pipelayer	6.00	o•75
Plumber	10.00	1.25
Powderman	6.00	0.75
Pumpman	6.00	0.75
Reinforcing steel worker	10.00	1.25
Road grader operator	6.00	
Roller operator	10.00	0.75 1.25
Shovel operator, 1 yard and over	10.00	1.25
Shovel operator, less than 1 yard	8.00	1.00
Shovel fireman and watchman	7.00	0.875
Shovel oiler	6.00	0,75
Teamster	5.00	0.625
Tractor operator, over 50 HP	10.00	1.25
Tractor operator, 50 HP and under	6.00	0.75
Time keeper	6.00	0.75
Trenching machine operator	10.00	0.75 0.75 1.25
Truck driver, 15,500 lbs and under	5.44	0.68
Truck driver, over 15,500 lbs	6.00	0.75
Watchman	5.00	
Welder	11.00	0.625
	8.00	1.375
Skilled labor not above listed Legal holidays, including Sundays and Sat		1.00
TEMAT HOTTHAYS, THOTHAILM DAMAAY AND AND DAL	GIGGS WHELE CLUICS ME	STV CITIVE (19

Legal holidays, including Sundays and Saturdays where crafts work a five day week, and other overtime when permitted by law, to be paid for at the rate of time and one half.

NOTICE IS HEREBY GIVEN, that on Wednesday, the 28th day of August, 1940, at 10:00 o'clock A.M., in the Council Chamber of the City Hall of said The City of San Diego, any and all persons having any objections to the proposed work or improvement, to the grade at which said work is to be done, or to the extent of the district to be assessed to pay the costs and

expenses of said proposed work or improvement, may appear before said Council and show cause why said proposed improvement should not be carried out in accordance with this Resolution. That the Clerk of said City be, and he is hereby directed to cause this Resolution

of Intention to be published twice in the San Diego Union, a daily newspaper published and circulated in said City, and hereby designated for that purpose by the Council.

That the Clerk of said City be, and is hereby directed to mail notice of the adopt ion of this Resolution of Intention, postage prepaid, to all persons owning real property proposed to be assessed, whose names and addresses appear on the last equalized County Assessment Roll, at his address as shown upon such roll, and to any person, whether owner in fee or having a lien upon, or legal or equitable interest in any land within said proposed district, who has filed his name and address and the designation of the land in which he is interested with the Clerk of said City, all in the time, form and manner required by law.

The Clerk of said City shall, upon completion of the mailing of said notices, file with the City Council an affidavit setting forth time and manner of the compliance with the

above requirements for mailing such notices.

That the City Engineer of said City shall, after the adoption of this Resolution of Intention, cause to be conspicuously posted along the line of said contemplated work or improvement, at not more than three hundred feet in distance apart, but not less than three in all, notices of the passage of this Resolution of Intention, and when the work to be done is only upon an entire crossing or intersection, or any part thereof, he shall cause such notices to be conspicuously posted in front of each quarter block or irregular block liable to be assessed, and when the work is chargeable upon a district, he shall cause such notices to be conspicuously posted upon all open streets within such district at not more than three hundred feet in distance apart on each street so posted; all in the time, form and manner required by law; and thereupon said City Engineer shall cause to be filed in the office of the City Clerk of said City, an affidavit showing the posting of said notices of improvement.

All of the herein proposed work shall be done in pursuance of an Act of the Legislature of the State of California, designated as the "Improvement Act of 1911," approved

April 7, 1911, and amendments thereto.

Passed and adopted by the said Council of the said City of San Diego, California, this 30th day of July, 1940, by the following vote, to-wit: YEAS-Councilmen: Simpson, Weggenman, Housh, Fish, Knox, Flowers and Mayor Benbough

NAYS-Councilmen: None

ABSENT-Councilmen: None

ATTEST: P.J.BENBOUGH Mayor of the City of San Diego, California FRED W. SICK

(SEAL)

City Clerk of the City of San Diego, California By AUGUST M. WADSTROM

I HEREBY CERTIFY that the above and foregoing resolution was passed by the Council of the said City of San Diego, at the time and by the vote, above stated.

(SEAL)

FRED W. SICK City Clerk of the City of San Diego, California By AUGUST M. WADSTROM

Deputy.

RESOLUTION NO. 71939 APPOINTING TIME AND PLACE FOR HEARING PROTESTS, AND DIRECTING CLERK TO GIVE NOTICE OF SAID HEARING. ROSEVILLE LIGHTING DISTRICT NO. 1.

WHEREAS, the City Engineer of the City of San Diego, California, having made and filed on the 22nd day of July, 1940, with the Clerk of the Council of said City of San Diego a report, in writing, as required by Resolution of Intention No. 71813, adopted by said Council on the 16th day of July, 1940, and on file in the office of the City Clerk of said City, and said Clerk having presented the said report to said Council for consideration, and said report appearing in all particulars to be in the form and substance required by law, NOW, THEREFORE,

BE IT RESOLVED by the Council of the City of San Diego, as follows: That Wednesday, the .28th day of August, 1940, at 10:00 o'clock in the fore noon of said day, and the Council Chamber on the third floor of the City Hall, in said City of San Diego, be, and the same hereby are, appointed as the time and place for hearing protests in relation to the following proposed improvement, to-wit:

The furnishing of electric current for the lighting of the ornamental street lights

located on the following streets in the City of San Diego, California, to-wit:

VOLTARRE STREET, between Clove Street and Plum Street; WHITTIER STREET, between Clove Street and Locust Street; XENOPHON STREET, between Clove Street and Willow Street; YONGE STREET, between Clove Street and Willow Street; EDITH LANE, for its entire length;

PLUM STREET, between Voltaire Street and Yonge Street; and WILLOW STREET, between Voltaire Street and Whittier Street.

Such furnishing of electric energy shall be for a period of one year from and including October 15, 1940, to-wit, to and including October 14, 1941.

And said Clerk of said Council is hereby directed to cause to be conspicuously

posted along all streets and parts of streets and other public places and rights of way owned or held by said City where any work or improvement described in said Resolution of Intention is to be done or made, notices of the passage of said Resolution of Intention and of the filing of said report, in the manner and in the form required by law, and shall also cause a notice similar in substance to be published by two consecutive insertions in the San Diego Union, a daily newspaper published and circulated in the City of San Diego, said newspaper being hereby designated by said Council for that purpose.

And said Clerk is hereby further directed to post and publish the said notice. as above provided, at least ten days before the date set for the hearing of said protests. Passed and adopted by the said Council of the said City of San Diego, California,

this 30th day of July, 1940, by the following vote, to-wit: YEAS-Councilmen: Simpson, Weggenman, Housh, Fish, Knox, Flowers and Mayor Benbough

NAYS-Councilmen: None ABSENT-Councilmen: None

ATTEST: P.J. BENBOUGH Mayor of the City of San Diego, California FRED W: SICK City Clerk of the City of San Diego, California By AUGUST M. WADSTROM

(SEAL)

Deputy. I HEREBY CERTIFY that the above and foregoing resolution was passed by the Council of the said City of San Diego, at the time and by the vote, above stated. FRED W. SICK

City Clerk of the City of San Diego, California (SEAL)

By AUGUST M. WADSTROM

RESOLUTION NO. 71940 DIRECTING NOTICE OF FILING OF ASSESSMENT AND OF THE TIME AND PLACE OF HEARING THEREOF.

RESOLVED, by the Council of the City of San Diego, California: That the City Clerk of said City be, and he is hereby, authorized and directed to give notice of the filing by the City Engineer of said City of his assessment No. 1700 made to cover the costs and expenses of the work done upon The Alley in Block F, McFadden & Buxton's North Park and Alley in Block 33, Park Villas in said City, under Resolution of Intention No. 71062, adopted March 26th, 1940, by said Council and also of the time and the place, to be therein fixed by said Clerk, when all persons interested in said work or assessment will be heard by said Council, by posting, mailing and publishing such notice in manner and form required by law, requiring all persons interested therein and feeling aggrieved thereby, to file in writing their appeals therefrom, prior to the day fixed for said hearing. Such notice shall be published twice in the San Diego Union, a newspaper published and circulated daily in said City and hereby designated for that purpose. The first publication of such notice shall be not less than fifteen (15) days before the time fixed for such hearing.

> RESOLUTION NO. 71941 APPROVING ENGINEER'S REPORT AND FIXING TIME AND PLACE OF HEARING THEREON - ALLEY IN BLOCK 164, MISSION BEACH.

WHEREAS, the City Engineer of the City of San Diego, California, having made and filed on the 22nd day of July, 1940, with the Clerk of the Council of said City of San Diego, a report in writing, on the proposed improvement of the ALLEY IN BLOCK 164, MISSION BEACH, between the easterly line of Strandway and the westerly line of Mission Boulevard, in said City, in conformity with the provisions of the Special Assessment, Investigation, Limitation and Majority Protest Act of 1931; and

WHEREAS, this Council has duly considered said report; NOW, THEREFORE, BE IT RESOLVED by the Council of the City of San Diego, as follows: That said report of the City Engineer be, and the same is hereby approved by this

Council.

BE IT FURTHER RESOLVED, that Tuesday, the 3rd day of September, 1940, at 10:00 o'clock in the fore noon of said day and the Council Chamber on the third floor of the City Hall, in said City of San Diego, be, and the same hereby are appointed as the time and place for hearing on said report; that it be, and it is hereby ordered that such hearing shall be held before the Council of said City; and that the City Clerk of said City be, and he is hereby authorized and directed to mail notice, with postage thereon prepaid, to each person to whom land in the proposed assessment district is assessed on the last equalized assessment County assessment roll, at his address as shown on said roll, and to any person, whether owner in fee of having a lien upon or legal or equitable interest in any land within the proposed district, who has filed his name and address and a designation of the lands in which he is interested with said Clerk; said notice to be mailed at least thirty (30) days prior to the date of said hearing.

Passed and adopted by the said Council of the said City of San Diego, California,

this 30th day of July, 1940, by the following vote, to-wit:

YEAS-Councilmen: Simpson, Weggenman, Housh, Fish, Knox, Flowers and Mayor Benbough

NAYS-Councilmen: None ABSENT-Councilmen: None

> ATTEST: P.J.BENBOUGH Mayor of the City of San Diego, California FRED W. SICK City Clerk of the City of San Diego, California By AUGUST M. WADSTROM

(SEAL)

Deputy. I HEREBY CERTIFY that the above and foregoing resolution was passed by the Council of the said City of San Diego, at the time and by the vote, above stated.

FRED W. SICK

(SEAL) City Clerk of the City of San Diego, California By AUGUST M. WADSTROM

Deputy.

RESOLUTION NO. 71942 RELATING TO PROPOSED ASSESSMENT FOR IMPROVEMENTS IN A PORTION OF POLK AVENUE.

BE IT RESOLVED, by the Council of the City of San Diego, California, that it contemplates the passage of a resolution of intention to make certain improvements for which an assessment will be levied, and that it is hereby determined as follows:

1. That the proposed improvement consists of the grading, paving, sidewalking and curbing of POLK AVENUE, between the westerly line of Arizona Street and the easterly line of Louisiana Street, in the City of San Diego, California.

2. That the boundary of the proposed district of lands to be assessed to pay the costs and expenses of said contemplated improvement is shown upon that certain plat on file in the office of the City Clerk of said City under Document No. 321851. Reference is hereby made to said plat for a particular description of such district.

3. That said proposed improvement and said proposed assessment is to be done and made under the provisions of that certain act of the legislature of California commonly known and designated as the "Improvement Act of 1911" (Statutes of 1911, p. 730), and amendments thereto.

4. That, after considering the preliminary report of the City Engineer thereon and having determined the above matters, the initial view of this Council is that the said contemplated improvement is one in which the probable assessments will not exceed the limitations set up by the "Special Assessment, Investigation, Limitation and Majority Protest Act

BE IT FURTHER RESOLVED, that the City Clerk of said City of San Diego Be, and he is hereby authorized and directed to mail, prepaid, post cards, each with an addressed reply post card attached thereto, with the return postage thereon guaranteed, giving notice of sail contemplated action, by addressing and mailing said cards to each person to whom land in the proposed assessment district is assessed on the last equalized County Assessment Roll, at his address as shown upon such roll, and to any person, whether owner in fee or having a lien upon, or legal or equitable interest in any land within said proposed district, who has filed his name and address and the designation of the land in which he is interested with the said City Clerk. Said return post card as sent out shall be addressed to the City Clerk of San Diego; said Clerk shall file his affidavit of mailing such notices and must include therein a list of the names and addresses to whom such notices were sent, all in manner and form as provided by law.

Passed and adopted by the said Council of the said City of San Diego, California,

this 30th day of July, 1940, by the following vote, to-wit: YEAS-Councilmen: Simpson, Weggenman, Housh, Fish, Knox, Flowers and Mayor Benbough

NAYS-Councilmen: None ABSENT-Councilmen: None

ATTEST: P.J.BENBOUGH

Mayor of the City of San Diego, California

(SEAL)

FRED W. SICK City Clerk of the City of San Diego, California By AUGUST M. WADSTROM

Deputy.

I HEREBY CERTIFY that the above and foregoing resolution was passed by the Council of the said City of San Diego, at the time and by the vote, above stated. FRED W. SICK

(SEAL)

City Clerk of the City of San Diego, California By AUGUST M. WADSTROM

Deputy.

RESOLUTION NO. 71943 RELATING TO PROPOSED ASSESSMENT FOR IMPROVEMENTS IN A PORTION OF EUCLID AVENUE.

BE IT RESOLVED, by the Council of the City of San Diego, California, that it contemplates the passage of a resolution of intention to make certain improvements for which an assessment will be levied, and that it is hereby determined as follows:

1. That the proposed improvement consists of the grading, paving and otherwise inproving of EUCLID AVENUE, between the northerly line of El Cajon Boulevard and the southerly

line of Monroe Avenue, in the City of San Diego, California.

2. That the boundary of the proposed district of lands to be assessed to pay the costs and expenses of said contemplated improvement is shown upon that certain plat on file in the office of the City Clerk of said City under Document No. 321853. Reference is hereby made to said plat for a particular description of such district.

3. That said proposed improvement and said proposed assessment is to be done and made under the provisions of that certain act of the legislature of California commonly known and designated as the "Improvement Act of 1911" (Statutes of 1911, p. 730), and amendments

thereto.

4. That, after considering the preliminary report of the City Engineer thereon and having determined the above matters, the initial view of this Council is that the said contemplated improvement is one in which the probable assessments will not exceed the limitations set up by the "Special Assessment, Investigation, Limitation and Majority Protest Act of 1931."

BE IT FURTHER RESOLVED that the City Clerk of said City of San Diego be, and he is hereby authorized and directed to mail, prepaid, post cards, each with an addressed reply post card attached thereto, with the return postage thereon guaranteed, giving notice of said contemplated action, by addressing and mailing said cards to each person to whom land in the proposed assessment district is assessed on the last equalized County Assessment Roll, at his address as shown upon such roll, and to any person, whether owner in fee or having a lien upon, or legal or equitable interest in any land within said proposed district. who has filed his name and address and the designation of the land in which he is interested with the said City Clerk. Said return post card as sent out shall be addressed to the City Clerk of SandDiego; said Clerk shall file his affidavit of mailing such notices and must include therein a list of the names and addresses to whom such notices were sent, all in manner and form as provided by law.

Passed and adopted by the said Council of the said City of San Diego, California,

this 30th day of July, 1940, by the following vote, to-wit:

YEAS-Councilmen: Simpson, Weggenman, Housh, Fish, Knox, Flowers and Mayor Benbough

NAYS-Councilmen: None ABSENT-Councilmen: None

ATTEST: P.J.BENBOUGH

Mayor of the City of San Diego, California

FRED W. SICK

City Clerk of the City of San Diego, California

By AUGUST M. WADSTROM

Deputy. I HEREBY CERTIFY that the above and foregoing resolution was passed by the Council of the said City of San Diego, at the time and by the vote, above stated.

(SEAL)

(BEAL)

FRED W. SICK City Clerk of the City of San Diego, California By AUGUST M. WADSTROM

Deputy.

RESOLUTION NO. 71944 PORTION OF ARTHUR AVENUE.

WHEREAS, the Council of the City of San Diego proposes to adopt a resolution of intention under the Improvement Act of 1911, Stat. 1911, p. 730, and amendments thereto, for the grading, paving and otherwise improving of ARTHUR AVENUE, between the easterly line of North Mountain View Drive and the west line of 35th Street, in the City of San Diego, California; and

WHEREAS, the Council of the City of San Diego, pursuant to the authority vested in them by the provisions of the Improvement Act of 1911, and amendments thereto, will invite sealed proposals or bids for doing all of the work hereinbefore described, within said

above described limits; NOW, THEREFORE,

BE IT RESOLVED by the Council of the City of San Diego, as follows: That in connection with said work and in accordance with the provisions of Art. XII of the Charter of the City of San Diego, this Council does hereby ascertain and declare that the prevailing rate of per diem wages paid by private employers in the City of San Diego for the same quality of service for a day of eight (8) hours for each craft, laborer, type of workman or mechanic needed to execute said work is as follows:

	Per 8 hour day	Per hour
Asphalt raker	\$ 5.00	\$0.625
Asphalt spreader	5.00	0.625
Auto mechanic	ნ₊00	0.75
Backfill machine operator	6.00	0.75
Blacksmith	6.00	0.75
Blademan	6.00	0.75
Bricklayer	12.00	. 1.50
Bricklayer tender	7.00	0.875
Bulldozer operator	6. 00	0.75
Bulldozer operator over 50 HP	10.00	, 1 . 25

```
Cement finisher
                                                       10.00
                                                                  1.25
          Clerk
                                                        6.00
                                                                  0.75
          Compressor operator
                                                       10.00
          Concrete mixerman
                                                        7.00
                                                        5.00
          Concrete spreader
          Concrete tamper
                                                        5.00
                                                        9.00
          Crane operator
                                                                  0.875
          Driller
                                                        7.00
          Drill sharpener
                                                        6.00
          Electrician
                                                       10.00
          Engineer, hoisting
                                                       10.00
          Engineer, asphalt plant
                                                       10.00
                                                        6.00
          Finish machine operator
                                                                  9.75
          Form setter
                                                        6.005
                                                                  0.875
          Jackhammer man
                                                        7.00
                                                                  0.75
          Kettleman, asphalt or lead
                                                        6.00
          Laborer, common
                                                        5.00
                                                                  0.75
          Materialman
                                                        6.00
          Pipelayer
                                                        6.00
          Plumber
                                                       10.00
                                                        6.00
          Powderman
          Pumpman
                                                        6.00
          Reinforcing steel worker
                                                       10.00
          Road grader operator
                                                        6.00
                                                                  0.75
          Roller operator
                                                       10.00
          Shovel operator, 1 yard and over
                                                       10.00
          Shovel operator, less than 1 yard
                                                        8.00
                                                                  0.875
          Shovel fireman and watchman
                                                        7.00
          Shovel oiler
                                                        6.00
                                                                  0.75
                                                       5.00
                                                                  0.625
          Tractor operator, over 50 HP
                                                       10.00
                                                                  1.25
          Tractor operator, 50 HP and under
                                                        6.00
                                                                  0.75
                                                                  0.75
          Time keeper
                                                        6.00
          Trenching machine operator
                                                       10.00
                                                        5.44
          Truck driver, 15,500 lbs and under
                                                                  0.68
          Truck driver, over 15,500 lbs
                                                        6.00
                                                                  0.75
          Watchman
                                                        5.00
                                                       11.00
                                                                  1.00
          Skilled labor not above listed
                                                        8.00
          Legal holidays, including Sundays and Saturdays where crafts work a five day week,
and other overtime when permitted by law, to be paid for at the rate of time and one half.
          The foregoing schedule of prevailing rates of per diem wages and rates for over-
time and legal holidays, is based, unless otherwise specified, upon a working day of eight
hours. In the event that laborers, workmen and mechanics are employed less than eight hours
per day, or other basis specified, the per diem wages shall be deemed to be that fraction of
the foregoing rates that the number of hours of employment bears to eight hours, or other
basis specified.
          Passed and adopted by the said Council of the said City of San Diego, California,
this 30th day of July, 1940, by the following vote, to-wit:
YEAS-Councilmen: Simpson, Weggenman, Housh, Fish, Knox, Flowers and Mayor Benbough
NAYS-Councilmen: None
ABSENT-Councilmen: None
                                                        ATTEST: P.J.BENBOUGH
                                            Mayor of the City of San Diego, California
                                                        FRED W. SICK
                                        City Clerk of the City of San Diego, California
                                                        By AUGUST M. WADSTROM
          I HEREBY CERTIFY that the above and foregoing resolution was passed by the Coun-
cil of the said City of San Diego, at the time and by the vote, above stated.
                                                        FRED W. SICK
                                         City Clerk of the City of San Diego, California
                                                        By AUGUST M. WADSTROM
                                                                             Deputy.
                              RESOLUTION NO. 71945
                         PORTIONS OF 41st AND BROADWAY.
                  the Council of the City of San Diego proposes to adopt a resolution of ir
          WHEREAS
City of San Diego, California; and WHEREAS, the Council of the City of San Diego, pursuant to the authority vested in
```

8.00

6.00

1.00

0.75

Carpenter

Caulker

(SEAL)

(SEAL)

tention under the Improvement Act of 1911, Stat. 1911, p. 730, and amendments thereto, for the installation of a water main and appurtenances and fire hydrant and appurtenances in 41ST STREET, between the south line of Hilltop Drive and the south line of Broadway; and BROADWAY, between the west line of 41st Street and the west line of 42nd Street, in the

them by the provisions of the Improvement Act of 1911, and amendments thereto, will invite sealed proposals or bids for doing all of the work hereinbefore described, within said above described limits; NOW, THEREFORE,

BE IT RESOLVED by the Council of the City of San Diego, as follows: That in connection with said work and in accordance with the provisions of Art.XII of the Charter of the City of San Diego, this Council does hereby ascertain and declare that the prevailing rate of per diem wages paid by private employers in the City of San Diego for the same quality of service for a day of eight (8) hours for each craft, laborer, typė of

workman or mechanic needed to execute said work is as follows:

	Per 8 hour day	Per hour
Asphalt raker	\$ 5.00	\$0.625
Asphalt spreader	5.00	0.625
Auto mechanic .	6.00	0.75
Backfill machine operator	6.00	0.75
Blacksmith	6 . 00	0.75
Blademan	6.00	9 . 75
Bricklayer .	12.00	1.50
Bricklayer tender	7.00	0.875
Bulldozer operator.	6.00	0.75
Bulldozer operator over 50 HP	10.00	1.25
Carpenter	8.00	1.00
Caulker	6.00	0.75
Cement finisher	10.00	1.25

```
0.75
1.25
                                                 6.00
                                                10:00
Compressor operator
                                                            0.875
                                                 7.00
Concrete mixerman.
                                                 5.00
5.00
                                                            0.625
Concrete spreader
Concrete tamper
                                                 9.00
Crane operator
                                                            0.875
                                                 7.00
Driller
Drill sharpener
                                                            0.75
Electrician .
                                                10.00
Engineer, hoisting
                                                10.00
                                                            1.25
Engineer, asphalt plant
                                                10.00
                                                            1.25
                                                 6.00
Finish maching operator
                                                            0.75
                                                            0.75
0.875
Form setter
                                                 6.00
                                                 7.00
Jackhammer man
Kettleman, asphalt or lead
                                                            0.75
Laborer, common
                                                            0.625
                                                 5.00
                                                 6.00
Materialman
                                                            0.75
                                                            0.7
                                                 6.00
Pipelayer
                                                10.00
Plumber
                                                 6.00
                                                            0.75
Powderman
                                                 6.00
Pumpman
                                                10.00
Reinforcing steel worker
                                                            0.75
Road grader operator
                                                 6.00
                                                10.00
Roller operator
Shovel operator, 1 yard and over Shovel operator, less than 1 yard
                                                10.00
                                                 8,00
                                                 7.00
Shovel fireman and watchman
                                                           · 0 • 875
Shovel oiler
                                                            0.75
                                                            0.625
                                                 5.00
Teamster
Tractor operator, over 50 HP
                                                10.00
                                                            1125
                                                6.00
Tractor operator, 50 HP and under
                                                            0.75
Time keeper
                                                 6.00
                                                            0.75
                                              10.00
5.44
6.00
Trenching machine operator
                                                            1.25
Truck driver, 15,500 lbs and under Truck driver, over 15,500 lbs
                                                            0.68
                                                            0.75
                                                 5.00
                                                            0.625
Watchman
Welder
                                                11.00
Skilled labor not above listed
                                                 8.00
                                                            1.00
```

Legal holidays, including Sundays and Saturdays where crafts work a five day week, and other overtime when permitted by law, to be paid for at the rate of time and one half. The foregoing schedule of prevailing rates of per diem wages and rates for overtime and legal holidays, is based, unless otherwise specified, upon a working day of eight hours. In the event that laborers, workmen and mechanics are employed less than eight hours per day, or other basis specified, the per diem wages shall be deemed to be that fraction of the foregoing rates that the number of hours of employment bears to eight hours, or other basis specified.

Passed and adopted by the said Council of the said City of San Diego. California!

this 30th day of July, 1940, by the following vote, to-wit: YEAS-Councilmen: Simpson, Weggenman, Housh, Fish, Knox, Flowers and Mayor Benbough

NAYS-Councilmen: None ABSENT-Councilmen: None

ATTEST: P.J.BENBOUGH

Mayor of the City of San Diego, California

FRED W. SICK

City Clerk of the City of San Diego, California (SEAL) By AUGUST M. WADSTROM

I HEREBY CERTIFY that the above and foregoing resolution was passed by the Council of the said City of San Diego, at the time and by the vote, above stated.

FRED W. SICK

City Clerk of the City of San Diego, California By AUGUST M. WADSTROM (SEAL)

Deputy.

RESOLUTION NO. 71946 ALLEY IN BLOCK 72, OCEAN BEACH; NEWPORT AVENUE, AND PUBLIC RIGHT OF WAY.

WHEREAS, the Council of the City of San Diego proposes to adopt a resolution of intention under the Improvement Act of 1911, Stat. 1911, p. 730, and amendments thereto, for the grading, paving and otherwise improving of the southeasterly and northwesterly ALLEY IN BLOCK 72, OCEAN BEACH, between the northwesterly line of Bacon Street and the southeasterly line of the northeasterly and southwesterly alley in said Block 72; NEWPORT AVENUE, between the northeasterly prolongation of the northwesterly line of Lot 38 and the northeasterly prolongation of the northwesterly line of Lot 40, said Block 72; and PUBLIC RIGHT OF WAY over Lot 39, Block 72, Ocean Beach, in the City of San Diego, California; and WHEREAS, the Council of the City of San Diego, pursuant to the authority vested in them by the provisions of the Improvement Act of 1911, and amendments thereto, will invite scaled proposals or bids for doing all of the council because described and amendments. vite sealed proposals or bids for doing all of the work hereinbefore described, within said

above described limits; NOW, THEREFORE,

BE IT RESOLVED by the Council of the City of San Diego, as follows: That in connection with said work and in accordance with the provisions of Art. XII of the Charter of the City of San Diego, this Council does hereby ascertain and declare that the prevailing rate of per diem wages paid by private employers in the City of San Diego for the same quality of service for a day of eight (8) hours for each craft, laborer,

type of workman or mechanic needed to execute said work is as follows:

	Per 8 hour day	Per hour
Asphalt raker	\$ 5.00	\$0.625
Asphalt spreader	5.00	0.625
Auto mechanic	· 6.00	0.75
Backfill machine operator	6.00	0.75
Blacksmith	6.00	0.75
Blademan	6.00	0.75
Bricklayer	12.00	1.50
Bricklayer tender	7.00	0.875
Bulldozer operator	6.00	0.75
Bulldozer operator over 50 HP	10.00	1.25
Carpenter	8₊00	1.00
Caulker	6 .0 0	0.75
Cement finisher	10.00	1.25

	Per 8 hour day	Per hour
7 Clerk	₩ 6.00	Ψ 0.75
Compressor operator	10.00	1.25
Concrete mixerman	7.00	0.875
Concrete spreader	5.00	
Concrete tamper	5.00	0.625
Crane operator		0.625
Driller	9.00	1.125
	7.00	0.875
Drill sharpener Electrician	6.00	0.75
	10.00	1.25
Engineer, hoisting	10.00	1.25
Engineer, asphalt plant	10.00	1.25
Finish machine operator	6.00	0.75
Form setter	6.00	0.75
Jackhammer man	7.00	0.875
Kettleman, asphalt or lead	6.00	0.75
Laborer, common	5.00	0.625
Materialman	6.00	0.75
Pipelayer	6.00	0.75
Plumber	10.00	1.25
Powderman	6.00	0.75
Pumpman	6.00	0.75
Reinforcing steel worker	10.00	1.25
Road grader operator	6.00	0.75
Roller operator	10.00	1.25
Shovel operator, 1 yard and over	10.00	1.25
Shovel operator, less than 1 yard	8.00	1.00
Shovel fireman and watchman	7.00	. 0.875
Shovel oiler	6.00	0.75
Teamster	5.00	0.625
Tractor operator, over 50 HP	10.00	1.25
Tractor operator, 50 HP and under	6.00	0.75
Time keeper	6.00	0.75
Trenching machine operator	10.00	1.25
Truck driver, 15,500 lbs and under	5.44	0.68
Truck driver, over 15,500 lbs	6.00	0.75
Watchman	5.00	0.625
Welder	11.00	1.375
Skilled labor not above listed	8.00	1.00

Legal holidays, including Sundays and Saturdays where crafts work a five day week, and other overtime when permitted by law, to be paid for at the rate of time and one half.

The foregoing schedule of prevailing rates of per diem wages and rates for overtime and legal holidays, is based, unless otherwise specified, upon a working day of eight hours. In the event that laborers, workmen and mechanics are employed less than eight hours per day or other basis specified, the per diem wages shall be deemed to be that fraction of the foregoing rates that the number of hours of employment bears to eight hours, or other basis specified.

Passed and adopted by the said Council of the said City of San Diego, California, this 30th day of July, 1940, by the following vote, to-wit: YEAS - Councilmen: Simpson, Weggenman, Housh, Fish, Knox, Flowers and Mayor Benbough.

NAYS - Councilmen: None ABSENT-Councilmen: None

(SEAL)

ATTEST: P.J. BENBOUGH Mayor of the City of San Diego, California

FRED W. SICK City Clerk of the City of San Diego, California
By AUGUST M. WADSTROM

I HEREBY CERTIFY that the above and foregoing resolution was passed by the Council of the said City of San Diego, at the time and by the vote, above stated.

(SEAL)

FRED W. SICK City Clerk of the City of San Diego, California By AUGUST M. WADSTROM

Deputy

I O N NO. 71947

BE IT RESOLVED by the Council of the City of San Diego, as follows: That the City Engineer is hereby directed to furnish the Council with a diagram of the property affected and benefited by the work and improvement on the Alley in Block 147, Mission Beach as particularly described in Resolution of Intention No. 71296 and to be assessed to pay the expenses thereof.

RESOLUTION NO. 71948

BE IT RESOLVED by the Council of the City of San Diego, as follows: That the bills submitted by the San Diego Junior Chamber of Commerce in the sum of \$210.00 in connection with its entry in the Tournament of Lights at Newport-Balboa harbor, July 20th, 1940, and as approved by the Advertising Control Committee, under date of July 27th, 1940, be and the said bills are hereby approved for payment; and

BE IT FURTHER RESOLVED that a requisition be and it is hereby authorized to be drawn on the Junior Chamber of Commerce allocation in the Advertising and Publicity Fund of The City of San Diego for said amount.

RESOLUTION NO. 71949

BE IT RESOLVED by the Council of the City of San Diego, as follows: That the bills submitted by the San Diego City & County Convention Bureau in the sum of \$1675.68 covering badges and inserts for the American Legion Convention, Department of California, as approved by the Advertising Control Committee, be and the said bills are hereby approved for payment; and

BE IT FURTHER RESOLVED that a requisition be and it is hereby authorized to be drawn on the Convention Bureau's allocation of the Advertising and Publicity Fund of the

City of San Diego for said amount.

RESOLUTION NO. 71950

WHEREAS, the agreement for the employment of Mr. Phil D. Swing as Special Water Counsel, as provided for in the City Charter, expired on the 30th day of June, 1940, and there is immediate need for the services of such Special Water Counsel who is familiar with all phases of the water problems of the City, its water legislation and pending water litigation, and one who will aid and assist the City Attorney and the office of the Hydraulic Engineer in all legal matters concerning and having to do with the conservation, distribution, development and acquiring of water for and by The City of San Diego, including the trial and appeal of the case of Coronado Water Company vs. The City of San Diego, et al.; and

WHEREAS, the City Attorney has recommended the reappointment of Mr. Phil D. Swing to such position for the fiscal year commencing on the 1st day of July, 1940, at the rate of \$300.00 per month, which amount shall include the conduct of the trial of the case, entitled, The City of Coronado v. The City of San Diego, et al., and the appeal thereof; plus \$25.00 per day for each and every day spent in court in the actual trial of a case or cases for the City having to do with city water litigation (except the Coronado case), and plus such necessary expenses as may be incurred by such counsel while so representing the City in such matters, same to be paid out of the Special Water Counsel Fund made available for that purpose; NOW, THEREFORE,

BE IT RESOLVED By the Council of The City of San Diego, as follows: That Phil D. Swing be, and he is hereby retained and employed by The City of San Diego for the fiscal year 1940-1941, commencing on the first day of July, 1940, and ending on the 30th day of June, 1941, to do and perform all things required of him as such Special Water Counsel, as provided in the City Charter, and that he be paid for such services at the rate of \$300.00 per month; the above compensation to include the appeal of the case, entitled, The City of Coronado v. The City of San Diego, et al., now pending in the Supreme Court of the State of California; plus \$25.00 per day for each and every day Mr. Swing is actually engaged in Court in the trial of any other case or cases for and on behalf of The City of San Diego, and for representing the City before any other tribunal or official in any matter in which the City may be interested when authorized so to do by the City Attorney and the City Manager, and plus his necessary expenses while so representing the City in such matters.

BE IT FURTHER RESOLVED, that the City Manager be, and he is hereby authorized and empowered to enter into an agreement with Mr. Swing, pursuant to this resolution. BE IT FURTHER RESOLVED, that Resolution No. 71774, adopted by the Council on July 9, 1940, be, and the same is hereby repealed.

Approved as to form by D.L.AULT Passed and adopted by the said Council of the said City of San Diego, California, this 30th day of July, 1940, by the following vote, to-wit: YEAS - Councilmen: Simpson, Weggenman, Housh, Fish, Knox, Flowers and Mayor Benbough NAYS - Councilmen: None ABSENT - Councilmen: None

(SEAL)

ATTEST: P.J.BENBOUGH Mayor of the City of San Diego, California FRED W. SICK City Clerk of the City of San Diego, California By AUGUST M. WADSTROM

Deputy I HEREBY CERTIFY that the above and foregoing resolution was passed by the Council of the said City of San Diego, at the time and by the vote, above stated.

(SEAL)

FRED W. SICK City Clerk of the City of San Diego, California By AUGUST M. WADSTROM

Deputy

 $$\rm R$ E S 0 L U T I 0 N NO. 71951 BE IT RESOLVED by the Council of the City of San Diego, as follows: That the City Manager of said City be, and he is hereby authorized and empowered to enter into a lease with Fannie N. Reynolds, Hattie E. Downs and Florence V. Cannon, for the leasing to The City of San Diego for a term of one (1) year from and after July 1, 1940, of those premises described as follows:

All of Block Twelve (12), Culverwell & Taggart's Addition to The City of San Diegd, County of San Diego, State of California; at the following rental, to-wit: Five Hundred Forty Dollars (\$540.00) for the full term, payable monthly at the rate of Forty-five Dollars (\$45.00) per month, in advance on the first day of each and every month during said term; with an option to purchase said real property for the sum of Six Thousand Two Hundred Fifty Dollars (\$6,250.00) at any time during said term, or within thirty (30) days after the expiration of said lease.

RESOLUTION NO. 71952

BE IT RESOLVED by the Council of the City of San Diego, as follows: That the deed of Malinda M. Flaugh and Emma C. Jones, executed in favor of The City of San Diego, bearing date July 12, 1940, conveying to said City an easement and right of way for street purposes through, along and across a portion of Pueblo Lot 1110 of the Pueblo Lands of San Diego, according to the Map thereof made by James Pascoe in the year 1870, a copy of which map is filed as Miscellaneous Map No. 36 in the office of the County Recorder of San Diego County, California, be, and the same is hereby accepted on the conditions therein expressed; and the land therein conveyed is hereby set aside and dedicated to the public use as and for a public street, and the same is hereby named CAMINO DEL RIO; And the City Clerk of said City is hereby authorized and directed to file the said deed of record in the office of the County Recorder of San Diego County, California, together with a certified copy of this resolution.

RESOLUTION NO. 71953

BE IT RESOLVED by the Council of the City of San Diego, as follows: That the deed of Sam A. Claggett, as Tax Collector of the County of San Diego, executed in favor of The City of San Diego, bearing date July 22, 1940, conveying to said City the northwest quarter of Lot 39, Horton's Purchase, according to Map No. 283 of a portion of the Ex-Mission Lands of San Diego, commonly known as Horton's Purchase, filed March 9, 1878, in the office of the County Recorder of San Diego County, California, be, and the same is hereby accepted on the conditions therein expressed;

And the City Clerk of said City is hereby authorized and directed to file the said deed of record in the office of the County Recorder of San Diego County, California, to-

gether with a certified copy of this resolution.

RESOLUTION NO. 71954

BE IT RESOLVED by the Council of the City of San Diego, as follows: That any liability under the bond of Fred W. Simpson executed by the said Fred W. Simpson and the Pacific Indemnity Company to The City of San Diego, dated July 19, 1939, for any acts of said Fred W. Simpson in the performance of his duty as Councilman of The City of San Diego, on and after July 18, 1940, be considered as not covered by the terms of said bond; and that from and after said date of July 18, 1940, said Pacific Indemnity Company as surety, be released from future liability for any act committed by the said Fred W, Simpson subsequent to said date.

Approved as to form by D.L.AULT.

RESOLUTION NO. 71955

WHEREAS, in accordance with the provisions of Section 203 of the Streets and Highway Code, the Department of Public Works of the State of California shall expend or cause to be expended within the cities of the State from the State Highway Fund, an amount equal to the net revenue derived from the quarter-cent per gallon of tax on motor vehicle fuel upon state highways as are agreed upon by the Department and the legislative bodies of the cities of this State; NOW. THEREFORE.

BE IT RESOLVED, By the Council of The City of San Diego, as follows: That the City Manager of said City be, and he is hereby authorized to execute and forward to the Division of Public Works of the State of California the project statement for the expenditure of the Quarter Cent Fund on State Highways, within the limits of The City of San Diego, covering the improvement of said State Highways within said City, as set forth in Document No. 322051, on file in the office of the City Clerk of said City.

BE IT FURTHER RESOLVED, that the City Clerk of said City be, and he is hereby authorized and directed to forward a certified copy of this resolution to the Secretary of

the California Highway Commission of the State of California.

Presented by F.A.RHODES

Approved as to form by H.B.DANIEL

Passed and adopted by the said Council of the said City of San Diego, California,

this 30th day of July, 1940, by the following vote, to-wit:

YEAS - Councilmen: Simpson, Weggenman, Housh, Fish, Knox, Flowers and Mayor Benbough

NAYS - Councilmen: None ABSENT-Councilmen: None

(SEAL)

ATTEST: P.J.BENBOUGH Mayor of the City of San Diego, California FRED W. SICK City Clerk of the City of San Diego, California By AUGUST M. WADSTROM

I HEREBY CERTIFY that the above and foregoing resolution was passed by the Council of the said City of San Diego, at the time and by the vote, above stated.

(SEAL)

FRED W. SICK City Clerk of the City of San Diego, California By AUGUST M. WADSTROM

Deputy

RESOLUTION NO. 71956

BE IT RESOLVED by the Council of the City of San Diego, as follows: That the deed of John C. Burkholder, executed in favor of The City of San Diego, bearing date July 20, 1940, conveying to said City a portion of Lot 45, Fleischer's Addition to San Diego, according to the Map thereof No. 811, filed in the office of the County Recorder of San Diego County, California, be, and the same is hereby accepted; and the land therein conveyed is hereby set aside and dedicated to the public use as and for a public street, and the same is hereby named WASHINGTON STREET;

And the City Clerk of said City is hereby authorized and directed to file the said deed of record in the office of the County Recorder of San Diego County, California, together

with a certified copy of this resolution.

RESOLUTION NO. 71957

BE IT RESOLVED by the Council of the City of San Diego, as follows: That the deed of Eliza S.H. Webb, executed in favor of The City of San Diego, bearing date June 18, 1940, conveying to said City a portion of Lot 44 (except the westerly 30.00 feet thereof), Fleischer's Addition to San Diego, according to the Map thereof No. 811 filed in the office of the County Recorder of San Diego County, California, be, and the same is hereby accepted; and the land therein conveyed is hereby set aside and dedicated to the public use as and for a public street, and the same is hereby named WASHINGTON STREET: And the City Clerk of said City is hereby authorized and directed to file the said

deed of record in the office of the County Recorder of San Diego County, California, together with a certified copy of this resolution.

RESOLUTION NO. 71958

BE IT RESOLVED by the Council of the City of San Diego, as follows: That the deed of Vitulia E. Randall, executed in favor of The City of San Diego, bearing date June 18, 1940, conveying to said City portions of Lots 43 and 44, Fleischer's Addition to San Diego, according to the Map thereof No. 811, filed in the office of the County Recorder of San Diego County, California, be, and the same is hereby accepted; and the lands therein conveyed to said City are hereby set aside and dedicated to the public use as and for a public street, and the same are hereby named WASHINGTON STREET;
And the City Clerk of said City is hereby authorized and directed to file the said

deed of record in the office of the County Recorder of San Diego County, California, togeth-

er with a certified copy of this resolution.

RESOLUTION NO. 71959

BE IT RESOLVED by the Council of the City of San Diego, as follows: Resolution No. 71869, adopted July 23, 1940, authorizing and instructing the purchasing Agent to advertise for sealed proposals or bids for furnishing the City's requirements of incandescent lamps for the year 1940-41, be and it is hereby repealed.

RESOLUTION NO. 71960
BE IT RESOLVED by the Council of the City of San Diego, as follows:
That the Purchasing Agent of The City of San Diego be, and he is hereby authorized and directed to advertise for sealed proposals or bids for furnishing The City of San Diego with its requirements of Mazda lamps for a period of one year, in accordance with Notice to Bidders, Specifications, Bidding Instructions and Requirements, on file in the office of the City Clerk.

I HEREBY CERTIFY that the above and foregoing is a full, true and correct copy of Resolutions Nos. 71917 to 71960 inclusive of the Resolutions of the City of San Diego, California, as passed and adopted by the Council of said City on the 30th day of July, 1940.

FRED W. SICK

City Clerk of the City of San Diego, California

By Helen m. Willia Deputy

RESOLUTION NO. 71961

BE IT RESOLVED by the Council of the City of San Diego, as follows:
That the protest of Central Liquidating Co., filed in the office of the City Clerk
on June 25, 1940 under Document No. 321188, the protest of Restop Realty Co., filed in the
office of the City Clerk on July 15, 1940 under Document No. 321645, the protest of Edward E
Spileman, filed in the office of the City Clerk on July 16, 1940 under Document No. 321687,
the protest of A.B.Farrow, et al., filed in the office of the City Clerk on July 16, 1940
under Document No. 321688, the protest of Chas. J. Kraus, Jr., filed in the office of the
City Clerk on July 19, 1940 under Document No. 321783, against the Engineer's estimate on
the cost for the proposed work of improving Main Street, between the southeasterly boundary
line of the City of San Diego and the east line of 32nd Street, be and they are hereby
denied, and all other protests are hereby denied.

RESOLUTION NO. 71962

BE IT RESOLVED by the Council of the City of San Diego, as follows:
The City Attorney is hereby authorized and directed to prepare a resolution determining that the improvement of Main Street, between the southeasterly boundary line of the City of San Diego and the east line of 32nd Street, is feasible and that the lands to be assessed therefor will be able to carry the burden of such proposed assessment.

REE S O L U T I O N NO. 71963

BE IT RESOLVED by the Council of the City of San Diego, as follows:
The protest of Chas. A. Small, filed in the Office of the City Clerk on July 13,
1940 as Document No. 321613, the protest of Mrs. Eunice W. Atwood, et al, filed in the
Office of the City Clerk on July 16, 1940 as Document No. 321694, the protest of Margaret M.
Brenneman, filed in the office of the City Clerk on July 24, 1940 as Document No. 321955,
the protest of Timothy Brownhill, et al, filed in the Office of the City Clerk on July 25,
1940 as Document No. 321966, against the Engineer's estimate on the proposed paving of the
Alley in Block 35 City Heights, be and said protest and all other protests be, and they are
hereby sustained.

BE IT FURTHER RESOLVED, That the proceedings for said proposed work be, and they

are hereby abandoned.

RESOLUTION NO. 71964

CONFIRMING THE CITY ENGINEER'S ASSESSMENT NO. 1697 for work upon THE NORTH AND SOUTH ALLEYS IN BLOCKS 3 and 4, HARTLEY'S NORTH PARK in the City of San Diego, California,

under Resolution of Intention No. 70673.

Notice of the time and place fixed for the hearing of appeals in the matter of Assessment No. 1697, made by the City Engineer of said City to cover the cost and expense of the work done upon the North and South Alleys in Blocks 3 and 4, Hartley's North Park, in said City, under Resolution of Intention No. 70673, adopted by the Council on the 23rd day of January, 1940, having been duly given and made in the manner required by law, and the legal time for filing such appeals and the time fixed for hearing thereon having passed and elapsed, and no appeals in the matter of said assessment having been filed, and the Council being satisfied with the correctness of said assessment; NOW, THEREFORE,

BE IT RESOLVED by the Council of The City of San Diego, that the said Assessment No. 1697 of the said City Engineer made to cover the cost and expenses of the work done upon the North and South Alleys in Blocks 3 and 4, Hartley's North Park within the limits as described in said Resolution of Intention No. 70673, be, and the same is hereby approved and confirmed, and the City Engineer is hereby authorized to attach his warrant thereto and record the same in the manner and form required by law. Said warrant shall bear date of

this order.

RESOLUTION NO. 71965

BE IT RESOLVED by the Council of the City of San Diego, as follows:
That the appeal of Gertrude H. Duncan, filed in the office of the City Clerk July
27, 1940, under Document No. 321991, the appeal of Lina C. Rock, filed in the office of the
City Clerk August 5, 1940, under Document No. 322204, the appeal of Marie Christen, filed
in the office of the City Clerk August 5, 1940, under Document No. 322206, from the City
Engineer's Assessment No. 1698, made to cover the costs and expenses of the work done upon
the Alley in Block 26 Ocean Beach, in said City, under Resolution of Intention No. 70828,
adopted by the Council February 20, 1940, be, and the said appeals, and all other appeals,
are hereby overruled and denied.

The City Engineer's said Assessment No. 1698 is hereby confirmed and approved, and the City Engineer of said City is hereby authorized and directed to attach his warrant there to and record and issue the same in the manner and form provided by law. Said warrant shall

bear date of this order.

RESOLUTION NO. 71966 Midway Drive Lighting District No. 1

BE IT RESOLVED, by the Council of the City of San Diego, as follows:

That the proposed assessment of the total amount of the costs and expenses of the work or improvement of furnishing electric current for the lighting of MIDWAY DRIVE, between Rosecrans Street and the northwesterly line of Pueblo Lot 240 produced southwesterly to its intersection with the southwesterly line of Midway Drive, in the City of San Diego, California, made and filed with the Clerk of said Council by the City Engineer of said City of San Diego, and which said proposed assessment is contained in the document entitled, "Engineer's Report and Assessment for Midway Drive Lighting District No. 1," filed in the office of said City Clerk July 2, 1940, be, and the same is hereby confirmed.

BE IT FURTHER RESOLVED, that the report of said City Engineer, heretofore made and filed with the Clerk of said Council, being contained in said document hereinabove referred

to, be, and the same is hereby adopted as a whole.

RESOLVED by the Council of the City of San Diego, as follows:

Permission is hereby granted to Margaret Tatum to erect a residence and garage on
Lots 52, 53, 54 Block 5 Center Addition to La Jolla Park to the front property line on Mar
Avenue.

The provisions of Setback Ordinance No. 12321 be and they are hereby suspended on the property mentioned above.

RESOLUTION NO. 71968

BE IT RESOLVED by the Council of the City of San Diego, as follows:
Permission is hereby granted to Alden J. Fulkerson, 2609 Dwight Street, to erect a second residence on a portion of Lots 7 and 8 Block 133 Roseville not closer to the front property line oh Poe Street than four feet, provided that the fifteen-foot setback on Willow Street be maintained.

Variance to the restrictions of Ordinance No. 31 New Series is hereby granted, and the provisions of Setback ordinance No. 12321 be and they are hereby suspended on the property mentioned above.

RESOLUTION NO. 71969

BE IT RESOLVED by the Council of the City of San Diego, as follows:

Permission is hereby granted to Safeway Stores, Inc., by Milton F. Heller, 715 J

Street, to erect a store building and operate a parking lot on Lots 5 and 6 Block 27 Resub.

of Blocks K & L Teralta, provided the parking lot at the rear of the building is hard-

surfaced and is enclosed with a fence satisfactory to the Planning Commission.

Variance to the restrictions of Ordinance No. 12989, be, and it is hereby granted on the property mentioned above.

RESOLUTION NO. 71970

BE IT RESOLVED by the Council of the City of San Diego, as follows:

The application of George Fred Reim, 9383 Lemon Avenue, La Mesa, California, for Class A license to conduct public dance at the "Alpine Gardens", 3911 Pacific Highway, on premises where intoxicating liquor is sold, is hereby granted, subject to compliance with existing regulations.

RESOLUTION NO. 71971

BE IT RESOLVED by the Council of the City of San Diego, as follows:

Permission is hereby granted to George F. Reim, 9383 Lemon Avenue, La Mesa,
California, to conduct a floor show with paid entertainment at the "Alpine Gardens", 3911
Pacific Highway, where dancing is conducted and liquor is sold. This permission is subject to the regular license fee, and to compliance with existing regulations.

RESOLVED by the Council of the City of San Diego, as follows:
The petition of San Diego Yacht Club, Point Loma, by Patrick Lizza, for permission to conduct a public display of fireworks on August 18, 1940, from 7 P.M. to 9 P.M. at their Club House; subject to Sections 12500-12513 of the Health and Safety Code, the Rules and Regulations adopted by the State Fire Marshal and Ordinance No. 1313 New Series, of the City of San Diego, as filed under Document No. 322176, be and it is hereby granted.

RESOLUTION NO. 71973

BE IT RESOLVED by the Council of the City of San Diego, as follows:
The petition of the American Legion Convention Corporation of San Diego, by
Patrick Lizza, for permission to conduct a public display of fireworks on August 12, 1940,
from 10:00 P.M. to 12 Midnight, in Balboa Stadium; subject to Sections 12500-12513 of the
Health and Safety Code, the Rules and Regulations adopted by the State Fire Marshal and
Ordinance No. 1313 New Series of the City of San Diego, as filed under Document No. 322177,
be and it is hereby granted.

RESOLUTION NO. 71974

BE IT RESOLVED by the Council of the City of San Diego, as follows:

Permission is hereby granted to Joe Robison, 303 South Bancroft Street, to conduct a floor show with paid entertainment at the "Creole Palace Night Club", 206 Market Street, where dancing is conducted and liquor is sold. This permission is subject to the regular license fee, and to compliance with existing regulations.

RESOLUTION NO. 71975

BE IT RESOLVED by the Council of the City of San Diego, as follows:
Permission is hereby granted to Elim Tabernacle, Cape May & Ebers Street, Ocean
Beach, by Eldon Vincent, to erect a tent, 40 feet x 60 feet on Lots 29 and 30 Block 61
Ocean Beach, on Newport Avenue between Cable and Bacon Streets, for religious services
beginning August 11, 1940 and continuing for a period of six weeks. The seating capacity
of the tent will be approximately 200. Permission is hereby granted to use temporary
electrical wiring. This permit is granted on the following conditions: 1. It shall be
subject to checking and approval by the Inspection Department. 2. 10:00 o'clock P.M. shall
be the closing hour. 3. No wind instruments shall be used. 4. The area surrounding the tent
shall be cleared of grass. 5. This shall not be regarded as giving the right to solicit
funds from the public for whatsoever cause.

RESOLUTION NO. 71976
BE IT RESOLVED by the Council of the City of San Diego, as follows:
The petition for paving the Alley in Block 5 Chester Park, contained in Document No. 321978, be and it is hereby granted. Type of pavement to be 4" asphalt concrete.
The City Engineer is hereby authorized and directed to prepare and submit a plat of the district to be assessed for the proposed improvement.

RESOLUTION NO. 71977

BE IT RESOLVED by the Council of the City of San Diego, as follows:

The petition for the installation of a sanitary sewer system to serve the property in Country Paradise, contained in Document No. 322102, be and it is hereby granted.

The City Engineer is hereby authorized and directed to prepare and submit a plat of the district to be assessed for the proposed improvement.

RESOLUTION NO. 71978

BE IT RESOLVED by the Council of the City of San Diego, as follows:
The San Diego Consolidated Gas and Electric Company is hereby authorized and
directed to install overhead street lights at the following locations: 5th Avenue and Ivy
Lane, 400 c.p.; Granada Avenue and Beech Street, 400 c.p.; 19th and Broadway, 400 c.p.;
21st and Broadway, 400 c.p.; Camino del rio and Sandrock Grade, 400 c.p.; 1st Avenue and
Date Street, 600 c.p.; Fern and Fir Streets, 600 c.p.; 30th and Landis Streets, 600 c.p.

RESOLUTION NO. 71979

BE IT RESOLVED by the Council of the City of San Diego, as follows:
That the bid of the Western Metal Supply Company to furnish The City of San Diego with 65,070 feet of intermediate grade, deformed, reinforcing bars for the sum of \$1699.00 be, and the same is hereby accepted; and the contract for furnishing same is hereby awarded to said Western Metal Supply Company.

BE IT FURTHER RESOLVED that the City Manager of The City of San Diego is hereby authorized and instructed to enter into and execute on behalf of The City of San Diego, a contract with said Western Metal Supply Company, for furnishing of said reinforcing bars, pursuant to the plans and specifications therefor on file in the office of the City Clerk.

That the City Clerk return all bid checks submitted herewith, with the exception

of checks submitted by the low and the second low bidder.

APPROVED AS TO FORM Harry S. Clark

R E S O L U T I O N NO. 71980

BE IT RESOLVED by the Council of the City of San Diego, as follows:

That the Purchasing Agent of The City of San Diego be, and he is hereby authorized and directed to advertise for sealed proposals or bids for furnishing The City of San Diego with 4250 feet of electric cable for Bonita pipe line cathodic protection, in accordance with Notice to Bidders, Specifications, Bidding Instructions and Requirements, on file in the office of the City Clerk bearing Document No. 322159.

Approved as to form HARRY S. CLARK

RESOLUTION NO. 71981

BE IT RESOLVED by the Council of the City of San Diego, as follows:

That the Purchasing Agent of The City of San Diego be, and he is hereby authorized and directed to advertise for sealed proposals or bids for furnishing The City of San Diego with its requirements of Mazda Lamps for the year 1940-41, in accordance with Notice to Bidders, Specifications, Bidding Instructions and Requirements, on file in the office of the City Clerk bearing Document No. 322156.

Approved as to form HARRY S. CLARK

RESOLUTION NO. 71982

BE IT RESOLVED by the Council of the City of San Diego, as follows:

That the Purchasing Agent of The City of San Diego be, and he is hereby authorized and directed to advertise for sealed proposals or bids for furnishing The City of San Diego with one (1) $3\frac{1}{2}$ ton truck chassis; one (1) $1\frac{1}{2}$ ton dump truck; three (3) $1\frac{1}{2}$ ton flat bed trucks; one (1) $1\frac{1}{2}$ ton chassis; eight (8) 1/2 ton pickup trucks; one (1) sedan delivery car; one (1) 2-3 ton chassis; one (1) $1\frac{1}{4}-1\frac{1}{2}$ ton canopy express truck; and one (1) 105 cubic foot air compressor, in accordance with Notice to Bidders, Specifications, Bidding Instructions and Requirements, on file in the office of the City Clerk bearing Document No. 322162.

Approved as to form HARRY S. CLARK

RESOLUTION NO. 71983

BE IT RESOLVED by the Council of the City of San Diego, as follows:
That the deed of Charles L. Barnes, Henry T. Woodward, and H.G.Sloane, as trustees of George J. Keating Medical Fund, executed in favor of The City of San Diego, bearing date July 22, 1940, conveying to said City Lots "A", "N" and "T", in Block 40, of U.S.Grant's Hill Subdivision, according to the Map thereof No. 1020, filed in the office of the County Recorder of San Diego County, California, December 22, 1906, be, and the same is hereby accepted on the conditions therein expressed;

And the City Clerk of said City is hereby authorized and directed to file the said deed of record in the office of the County Recorder of San Diego County, California, together

with a certified copy of this resolution.

RESOLUTION NO. 71984

BE IT RESOLVED by the Council of the City of San Diego, as follows:
That the agreement signed by John C. Burkholder on July 31, 1940, whereby he agrees to remove certain buildings now existing upon Lot 45, Fleischer's Addition to San Diego, according to Map thereof No. 811, filed in the office of the County Recorder of San Diego County, California, excepting and reserving a certain parcel of land therein particularly described, heretofore purchased by the City for the widening and extending of Washington Street, and agrees that the consideration price for said property covers certain interests and damages, be, and the same is hereby accepted on the conditions therein expressed;

And the City Clerk of said City is hereby authorized and directed to file the said agreement of record in the office of the County Recorder of San Diego County, California,

together with a certified copy of this resolution.

RESOLUTION NO. 71985

Date Street

BE IT RESOLVED, by the Council of the City of San Diego, as follows:

That the plans, drawings, typical cross-sections, profiles and specifications for the grading, paving and otherwise improving of Date Street, in said City, between the southerly prolongation of the east line of Granada Avenue and the west line of Dale Street, as

prepared by the City Engineer of The City of San Diego and filed in the office of the City Clerk of said City on July 11, 1940, under Document No. 321578, be, and the same are hereby approved and adopted as the official plans, drawings, typical cross-sections, profiles and specifications for said work and improvement.

BE IT FURTHER RESOLVED, that that certain Plat No. 1787, showing the exterior boundaries of the district to be included in the assessment for the work and improvement upon the said street hereinabove mentioned, be, and the same is hereby approved; and the City Clerk of said City is hereby directed to file said plat in the office of the City Engineer of said City.

RESOLUTION OF INTENTION NO. 71986 Date Street

RESOLVED, that it is the intention of the Council of The City of San Diego, California, to order the following work to be done and improvement to be made in said City, to-wit:

That portions of DATE STREET, in said City, between the southerly prolongation of the east line of Granada Avenue and the west line of Dale Street, be graded, and the subgrade prepared and paved with a one and one-half inch asphalt concrete wearing surface laid upon a two and one-half inch asphalt concrete base, and that Portland cement concrete curb, and cast iron water main, connections, fittings and appurtenances, be constructed therein.

That the said work hereinabove described on DATE STREET, between the southerly prolongation of the east line of Granada Avenue and the west line of Dale Street, shall be done to the modified grade shown and indicated upon the plans and profiles on file in the office of the City Clerk of said City, and hereinafter referred to and reference is hereby made to said plans and profiles for the description of the grade at which the work is to be

All of the said work hereinbefore generally described shall be constructed in the manner, at the locations, within the limits, of the materials, and of the dimensions as shown upon and in accordance with the plans, profiles, drawings, typical cross-sections and specifications therefor contained in Document No. 321578, on file in the office of the City Clerk of said City, and copies of which are on file in the office of the City Engineer of said City, and by this reference thereto all said plans, profiles, drawings, typical cross-

sections and specifications are made a part hereof.

follows:

The said Council hereby determines and declares that serial bonds shall be issued to represent each assessment of twenty-five dollars or more remaining unpaid after the full expiration of thirty days from the date of the warrant, to represent the expenses of said work and improvement. Said serial bonds shall extend over a period ending nine years from the second day of January next succeeding the fifteenth day of the next October following their date, and an even annual proportion of the principal sum thereof shall be payable by coupon on the second day of January every year after the fifteenth day of the next october following their date until the whole is paid. Said bonds shall bear interest at the rate of six per cent per annum, interest payable semi-annually by coupon, on all sums unpaid until the whole of said principal and interest are paid. Said bonds shall be issued and the principal and interest thereof shall be paid under and in pursuance of the Improvement Act of 1911, and amendments thereto.

That the contemplated work and improvement hereinbefore mentioned is in the opinion of said Council of more than local and ordinary public benefit, and the expenses of such work and improvement are made chargeable upon the district hereinafter described, and said Council does hereby declare said district to be the district benefited by said work and improvement, and to be assessed to pay the costs and expenses thereof. Said district is described as follows, to-wit: All that real property in the said City of San Diego included within the exterior boundary lines of said district, as shown upon that certain plat No. 1787, indicating the exterior boundary lines of such district, which plat, approved by the Council, is on file in the office of the City Engineer of said City; excepting therefrom all public streets, roads, alleys, avenue and highways. Reference is hereby made to

said plat for a particular description of such district. The Council in accordance with the provisions of Art. XII of the Charter of said City, have ascertained and declared by the adoption of Resolution No. 71833, adopted on the 16th day of July, 1940, that the prevailing rate of per diem wages paid by private employers in the said City of San Diego, for the same quality of service for a day of eight (8) hours for each craft, habor, type of workman or mechanic needed to execute said work, is as

> Per 8 hour day Per hour 0.625 5.00 Asphalt raker 0.625 Asphalt spreader 5.00 0.75 Auto mechanic 6.00 0.75 Backfill machine operator 6.00 6.00 0.75 Blacksmith 0.75 Blademan 6.00 12.00 0.50 Bricklayer 0.875 Bricklayer tender 7.00 0.75 6.00 Bulldozer operator Bulldozer operator over 50 HP 10.00 1.25 8.00 1.00 Carpenter 6.00 0.75 Caulker Cement finisher 10.00 1.25 6.00 0.75 Clerk Compressor operator 10.00 1.25 7.00 0.875 Concrete mixerman 5.00 0.625 Concrete spreader 5.00 0.625 Concrete tamper 9.00 Crane operator 1.125 7.00 0.875 Driller 0.75 Drill sharpener 6.00 10.00 Electrician 1.25 1.25 Engineer, hoisting 10.00 10.00 1.25 Engineer, asphalt plant 0.75 Finish machine operator 6.00 6.00 0.75 Form setter Jackhammer man 7.00 0.875 0.75 Kettleman, asphalt or lead 6.00 Laborer, common 5.00 0.625 0.75 6.00 Materialman 0.75 6.00 Pipelayer 1.25 10.00 Plumber 0.75 6.00 Powderman 0.75 6.00 Pumpman

	•	
	Per 8 hour day	Per hour
Reinforcing steel worker	\$ 10.00	\$ 1.25
Road grader operator	6.00	0.75
Roller operator	10.00	1.25
Shovel operator, 1 yard and over	10.00	1.25
Shovel operator, less than 1 yard	8.00	1.00
Shovel fireman and watchman	7.00	0.875
Shovel oiler	6.00	0.75
Teamster	5.00	0.625
Tractor operator, over 50 HP	10.00	1.25
Tractor operator, 50 HP and under	6.00	0.75
Time keeper	6.00	0.75
Trenching machine operator	10.00	1.25
Truck driver, 15,500 lbs and under	5.44	0.68
Truck driver, over 15,500 lbs	6.00	0.75
Watchman	5.00	0.625
Welder	11.00	1.375
Skilled labor not above listed	<i>.</i> 8₊00	1.00
Legal holidays, including Sundays a		
five day week, and other overtime v	when permitted by law,	to be paid
		_

NOTICE IS HEREBY GIVEN, that on Tuesday, the 3rd day of September, 1940, at 10:00 o'clock A.M., in the Council Chamber of the City Hall of said The City of San Diego, any and all persons having any objections to the proposed work or improvement, to the grade at which said work is to be done, or to the extent of the district to be assessed to pay the costs and expenses of said proposed work or improvement, may appear before said Council and show cause wny said proposed improvement should not be carried out in accordance with this Resolution.

That the Clerk of said City be, and he is hereby directed to cause this Resolution of Intention to be published twice in the San Diego Uhion, a daily newspaper published and circulated in said City, and hereby designated for that purpose by the Council.

That the Clerk of said City be, and is hereby directed to mail notice of the adoption of this Resolution of Intention, postage prepaid, to all persons owning real property proposed to be assessed, whose names and addresses appear on the last equalized County Assessment Roll, at his address as shown upon such roll, and to any person, whether owner in fee or having a lien upon, or legal or equitable interest in any land within said proposed district, who has filed his name and address and the designation of the land in which he is interested with the Clerk of said City, all in the time, form and manner required by law.

The Clerk of said City shall, upon completion of the mailing of said notices, file with the City Council an affidavit setting forth time and manner of the compliance with the

above requirements for mailing such notices.

for at the rate of time and one half.

That the City Engineer of said City shall, after the adoption of this Resolution of Intention, cause to be conspicuously posted along the line of said contemplated work or improvement, at not more than three hundred feet in distance apart, but not less than three in all, notices of the passage of this Resolution of Intention, and when the work to be done is only upon an entire crossing or intersection, or any part thereof, he shall cause such notices to be conspicuously posted in front of each quarter block or irregular block liable to be assessed, and when the work is chargeable upon a district, he shall cause such notices to be conspicuously posted upon all open streets within such district at not more than three hundred feet in distance apart on each street so posted; all in the time, form and manner required by law; and thereupon said City Engineer shall cause to be filed in the office of the City Clerk of said City, an affidavit showing the posting of said notices of improvement.

All of the herein proposed work shall be done in pursuance of an Act of the Legis lature of the State of California, designated as the "Improvement Act of 1911." approved April 7, 1911, and amendments thereto.

Passed and adopted by the said Council of the said City of San Diego, California, this 6th day of August, 1940, by the following vote, to-wit:

YEAS - Councilmen: Simpson, Housh, Fish and Flowers

NAYS - Councilmen: None

ABSENT-Councilmen: Weggenman, Knox and Mayor Benbough

(SEAL)

ATTEST: A.E.FLOWERS Vice-Mayor of the City of San Diego, California FRED W. SICK City Clerk of the City of San Diego, California By AUGUST M. WADSTROM

Deputy I HEREBY CERTIFY that the above and foregoing resolution was passed by the Council of the said City of San Diego, at the time and by the vote, above stated.

(SEAL)

FRED W. SICK City Clerk of the City of San Diego, California By AUGUST M. WADSTROM

Deputy

RESOLUTION OF AWARD NO. 71987

Alley in Block B, Altadena, and Portion of Thorn Street RESOLVED, that the Council of the City of San Diego, California, having in open session on the 30th day of July, 1940, opened, examined and publicly declared all sealed proposals or bids for the following work to be done and improvement to be made in said City to-wit:

All the street work described in Resolution of Intention No. 71532, adopted by the Council on June 4, 1940, and on file in the office of the City Clerk of said City for the grading and paving of the ALLEY IN BLOCK B, ALTADENA, and a portion of THORN STREET, in the City of San Diego, California, within the limits and as particularly described in said Resolution of Intention.

For a particular description of the work reference is hereby made to said Resolution of Intention.

The costs and expenses of said work and improvement are to be assessed upon the district which is more particularly described in said Resolution of Intention.

The said Council determined that serial bonds extending over a period ending nine years from the second day of January next succeeding the fifteenth day of the next October following their date, bearing interest at the rate of six per cent. per annum, shall be issued to represent assessments of twenty-five dollars or more for the expenses of said work and improvement, as provided by the Improvement Act of 1911, and amendments thereto.

For further particulars, reference is hereby made to said kesolution of Intention Said Council hereby rejects all of said proposals or bids, except the next herein mentioned, and hereby awards the contract for said work or improvement to the lowest.

regular responsible bidder, to-wit: To R.E.HAZARD & SONS at the prices named in its bid, for said work, on file in the office of the Clerk of said City of San Diego, to-wit:

Excavation, per cubic yard, \$0.50 Preparation of subgrade, per square foot, \$0.01 \$0.13 Pavement, per square foot \$1.00 Curb, per lineal foot,

The City Clerk of said City is hereby directed to cause a notice of this award to be published twice in the San Diego Union, a daily newspaper published and circulated in said City, and hereby designated for that purpose by said Council.

Passed and adopted by the said Council of the said City of San Diego, California,

this 6th day of August, 1940, by the following vote, to-wit:

YEAS - Councilmen: Simpson, Housh, Fish and Flowers

NAYS - Councilmen: None

ABSENT-Councilmen: Weggenman, Knox and Mayor Benbough

ATTEST: W.E.FLOWERS Vice-Mayor of the City of San Diego, California (SEAL) FRED W. SICK

City Clerk of the City of San Diego, California By AUGUST M. WADSTROM

I HEREBY CERTIFY that the above and foregoing resolution was passed by the Council of the said City of San Diego, at the time and by the vote, above stated.

FRED W. SICK

City Clerk of the City of San Diego, California By AUGUST M. WADSTROM (SEAL)

Deputy

RESOLUTION ORDERING WORK NO. 71988 Menlo Avenue

RESOLVED, By the Council of The City of San Diego, California, that the public interest and convenience require the work hereinafter described to be done, and therefore the said Council hereby orders the following work to be done and improvement to be made in said City, to-wit:

All the street work and improvement described in Resolution of Intention No. 71730, adopted by the Council on July 2, 1940, and on file in the office of the City Clerk of said City for the grading, paving and otherwise improving of MENLO AVENUE, in the City of San Diego, California, within the limits and as particularly described in said Resolution of Intention.

For a particular description of the work reference is hereby made to said Resolution of Intention.

The costs and expenses of said work and improvement are to be assessed upon the

and improvement, as provided by the Improvement act of 1911, and amendments thereto.

district which is more particularly described in said Resolution of Intention. The said Council determined that serial bonds extending over a period ending nine years from the second day of January next succeeding the fifteenth day of the next October following their date, bearing interest at the rate of six per cent per annum, shall be issued to represent assessments of twenty-five dollars or more for the expenses of said work

For further particulars, reference is hereby made to said Resolution of Intention. The City Clerk of said City is hereby directed to post conspicuously for five (5) days, on or near the Council chamber door of the said Council, in the manner and form required by law, a notice, with specifications, together with a copy of the prevailing wage adopted by Resolution No. 71649, adopted on the 18th day of June, 1940, all of which is more particularly set forth in the Resolution of Intention, inviting sealed proposals or bids for doing the work ordered; and said Clerk is hereby directed to publish twice in the San Diego Union a daily newspaper published and circulated in said City, and hereby designated for that purpose by said Council a notice inviting such proposals for doing the said work, and referring to the specifications and prevailing wage schedule posted or on file.

Passed and adopted by the said Council of the said City of San Diego, California,

this 6th day of August, 1940, by the following vote, to-wit:

YEAS - Councilmen: Simpson, Housh, Fish and Flowers

NAYS - Councilmen: None

(SEAL)

ABSENT-Councilmen: Weggenman, Knox and Mayor Benbough

ATTEST: A.E.FLOWERS

(SEAL) Vice Mayor of the City of San Diego, California FRED W. SICK

City Clerk of the City of San Diego, California By AUGUST M. WADSTROM

I HEREBY CERTIFY that the above and foregoing resolution was passed by the Council

of the said City of San Diego, at the time and by the vote, above stated. FRED W. SICK

> City Clerk of the City of San Diego, California By AUGUST M. WADSTROM

RESOLUTION NO. 71989 DIRECTING NOTICE OF FILING OF ASSESSMENT AND OF THE TIME AND PLACE OF HEARING THEREOF NILE STREET

RESOLVED, By the Council of The City of San Diego, California: That the City Clerk of said City be, and he is hereby, authorized and directed to give notice of the filing by the City Engineer of said City of his assessment No. 1701 made to cover the costs and expenses of the work done upon NILE STREET in said City, under Resolution of Intention No. 70748, adopted February 6th, 1940 by said Council and also of the time and the place, to be therein fixed by said Clerk, when all persons interested in said work or assessment will be heard by said Council, by posting, mailing and publishing such notice in manner and form required by law, requiring all persons interested therein and feeling aggrieved thereby, to file in writing their appeals therefrom, prior to the day fixed for said hearing. Such notice shall be published twice in the San Diego Union, a newspaper published and circulated daily in said City and hereby designated for that purpose. The first publication of such notice shall be not less than fifteen (15) days before the time fixed for such hearing.

RESOLUTION OF INTENTION NO. 71990

Bandini Street

BE IT RESOLVED By the Council of The City of San Diego, that the public interest and convenience of said City require the closing up of a portion of the street hereinafter

BE IT FURTHER RESOLVED, that it is the intention of said Council to order the closing of the northwesterly 10.00 feet and the southeasterly 10.00 feet of BANDINI STREET, in said City, between the northeasterly line of La Jolla Avenue and the southwesterly line of California Street.

That it is not deemed necessary that any land be taken therefor.

That the exterior boundaries of the district of lands in said City to be affected by said work and improvement, and to be assessed to pay the damages, costs and expenses thereof, are described as follows: Beginning at a point on the northeasterly line of La Jolla Avenue distant thereon 40.00 feet northwesterly from the northwesterly line of Bandini Street; thence northeasterly along a line parallel to the northwesterly line of Bandini Street to the southwesterly line of California Street; thence southeasterly along the southwesterly line of California Street to a point thereon distant 40.00 feet southeasterly from the southeasterly line of Bandini Street; thence southwesterly along a line parallel to the southeasterly line of Bandini Street to the northeasterly line of La Jolla Avenue; thence northwesterly along the northeasterly line of La Jolla Avenue to the point of beginning; excepting therefrom all public streets, roads, alleys, avenues and highways.

That The San Diego Union, a daily newspaper published and circulated, and of general circulation, in the said City of San Diego, be, and it is hereby designated as the newspaper in which the City Manager and Director of Public Works of said City shall cause to be published, in the manner and form required by law, notice of the passage of this Resolution of Intention, and the said City Manager and Director of Public Works is hereby directed to cause notices of the passage of this resolution to be posted in the manner and form required by law, and to cause a notice similar in substance to be published in said newspaper

for a period of ten days in the manner required by law.

Passed and adopted by the said Council of the said City of San Diego, California,

this 6th day of August, 1940, by the following wote, to-wit: YEAS - Councilmen: Simpson, Housh, Fish and Flowers

NAYS - Councilmen: None

ABSENT-Councilmen: Weggenman, Knox and Mayor Benbough

(SEAL)

ATTEST: A.E.FLOWERS Vice-Mayor of the City of San Diego, California FRED W. SICK

City Clerk of the City of San Diego, California

By AUGUST M. WADSTROM

Deputy I HEREBY CERTIFY that the above and foregoing resolution was passed by the Council of the said City of San Diego, at the time and by the vote, above stated.

(SEAL)

FRED W. SICK City Clerk of the City of San Diego, California By AUGUST M. WADSTROM

RESOLUTION NO. 71991 SPECIAL ASSESSMENT PROCEEDINGS FOR THE IMPROVEMENT OF A PORTION OF FENELON STREET

WHEREAS, this Council did by its Resolution No. 71672, do and determine all the things required by Sections 2 and 13 of the "Special Assessment Investigation, Limitation and Majority Protest Act of 1931"; and

WHEREAS, the owners of more than fifteen per cent of the area of the proposed assessment district, as described in said Resolution No. 71672, did by their return post cards demand the investigation provided for by said Act; NOW, THEREFORE,

BE IT RESOLVED by this Council that it be, and it is hereby determined that the owners of more than fifteen per cent of the area of said assessment district by their return post cards did demand the making of the investigation as provided by said Act.

BE IT FURTHER RESOLVED, that the City Engineer of said City be, and he is hereby authorized and directed to prepare a written report upon the proposed improvement of FENELON STREET, between the northwesterly line of Rosecrans Street and the southeasterly line of Willow Street, in the City of San Diego, California, which report shall contain, in addition to the matters mentioned in Section 2 of said Act, the following information, to-wit:

A. Map, plat or diagram showing:

1. The nature, location and extent of the improvement. 2. Each separate lot or parcel of land to be assessed.

The total estimated improvement cost:

- 1. Incidental expenses to be separately shown. 2. Cost of each class of construction must be separately shown.
- Assessed value as per latest equalized County Assessment Roll.

Of each parcel to be assessed.

The total assessed value of lands to be assessed.

The total assessed value of improvements within the district.

Total true value of all lands to be assessed, determined as per Section 2 of said Act.

- The true value of each parcel of the lands to be assessed.
- The per parcel, and the total outstanding special assessments (exclusive of interest and penalties); showing:

1. Direct special assessments (as under 1911 Street Act).

2. Unpaid, levied advalorem special assessments. Unlevied advalorem special assessments which will be levied upon each parcel of land to be assessed to pay principal of bonds theretofore issued.

1. Estimated on each parcel of land to be assessed.

2. Total estimated amount of such special assessments upon all the lands to be assessed. Said estimates to be proportioned according to the assessed value on said last equalized assessment roll, and also proportioned according to zones (if any), and the percentages of such zones.

Estimated direct and advalorem special assessments in all proceedings in which a resolution ordering work has been adopted, but assessment unlevied, showing:

1. Such estimates against each parcel of land to be assessed.

- 2. Total upon all the parcels of land to be assessed. The advalorem assessments to be computed in the manner provided in paragraph (i) of Section 3 of said Limitation Act.
- Estimated assessments to be levied in this proceeding as follows: 1. Estimated assessments upon each parcel of land to be assessed.
- 2. Total assessment to be levied upon all the lands to be assessed. K. Serial bonds to be issued to represent assessments of \$25.00 or over.

1. Number of years to run. 2. Actual rate of interest.

The full report to be made in conformity with the provisions of the "Special Assessment Investigation, Limitation and Majority Protest Act of 1931," and particularly with Section 3 thereof, and delivered to the Council.

Passed and adopted by the said Council of the said City of San Diego, California, this 6th day of August, 1940, by the following vote, to-wit:

YEAS - Councilmen: Simpson, Housh, Fish and Flowers

NAYS - Councilmen: None

ABSENT-Councilmen: Weggenman, Knox and Mayor Benbough

ATTEST: A.E.FLOWERS

Vice-Mayor of the City of San Diego, California FRED W. SICK

City Clerk of the City of San Diego, California

By AUGUST M. WADSTROM

Deputy I HEREBY CERTIFY that the above and foregoing resolution was passed by the Council of the said City of San Diego, at the time and by the vote, above stated. FRED W. SICK

(SEAL)

(SEAL)

City Clerk of the City of San Diego, California By AUGUST M. WADSTROM

Deputy

RESOLUTION NO. 71992 RESOLUTION DETERMINING THAT THE PROPOSED ASSESSMENT FOR THE IMPROVEMENT OF PORTIONS OF ELIZABETH STREET AND OCEAN VIEW BOULEVARD, IN THE CITY OF SAN DIEGO, WILL NOT EXCEED THE LIMITATIONS OF THE SPECIAL ASSESSMENT INVESTIGATION, LIMITATION AND MAJORITY PROTEST ACT OF 1931 AND AMENDMENTS

WHEREAS, the City Engineer of The City of San Diego, California, did on the 17th day of June, 1940, file with the Clerk of the Council of said City a written report on the proposed improvement of portions of ELIZABETH STREET and OCEAN VIEW BOULEVARD, within the limits and as particularly described in Resolution No. 71170, adopted by the Council of said City April 9, 1940, in conformity with the provisions of the Special Assessment Investigation, Limitation and Majority Protest Act of 1931 and amendments thereto; and

WHEREAS, all investigations and reports provided for by said Act in connection

with the said proposed improvement have been completed; NOW, THEREFORE,

BE IT RESOLVED, By the Council of The City of San Diego, as follows: That the proposed assessment for the improvement of portions of ELIZABETH STREET and OCEAN VIEW BOULEVARD, within the limits and as particularly described in said Resolution No. 71170. will not exceed the limitations of the Special Assessment Investigation, Limita-

tion and Majority Protest Act of 1931 and amendments thereto. BE IT FURTHER RESOLVED, that the City Engineer is hereby authorized and directed to prepare the necessary plans and specifications for the installation of a sanitary sewer in portions of ELIZABETH STREET and OCEAN VIEW BOULEVARD, in said City, within the limits and as particularly described in said Resolution No. 71170.

Passed and adopted by the said Council of the said City of San Diego, California,

this 6th day of August, 1940, by the following vote, to-wit: YEAS - Councilmen: Simpson, Housh, Fish and Flowers

NAYS - Councilmen: None

ABSENT-Councilmen: Weggenman, Knox and Mayor Benbough

ATTEST: A.E.FLOWERS

(SEAL)

Vice-Mayor of the City of San Diego, California

FRED W. SICK City Clerk of the City of San Diego, California By AUGUST M. WADSTROM

Deputy I HEREBY CERTIFY that the above and foregoing resolution was passed by the Council of the said City of Dan Diego, at the time and by the vote, above stated.

FRED W. SICK City Clerk of the City of San Diego, California By AUGUST M. WADSTROM

(SEAL)

RESOLUTION NO. 71993 RESOLUTION DIRECTING THE ASSESSMENT TO BE MADE AND SIGNED

BY THE CITY ENGINEER-MENLO AVENUE. WHEREAS, the Council of The City of San Diego, did on the 2nd day of July, 1940, pass Resolution of Intention No. 71730, ordering certain work and improvements to be made in pursuance of proceedings taken under the "Improvement Act of 1911" and which are described in said Resolution of Intention, reference to said Resolution being hereby expressly made for further particulars; and

WHEREAS, said Council desires that the assessment hereafter to be made in the proceeding shall be made and signed by the City Engineer; NOW, THEREFORE,

BE IT RESOLVED, By the Council of The City of San Diego, as follows: That the assessment hereafter to be made, covering cost and expenses of the work to be done and improvement to be made, as described in said Resolution of Intention No.71730 shall be made and signed by the City Engineer instead of by the Superintendent of Streets of said City.

Passed and adopted by the said Council of the said City of San Diego, California, this 6th day of August, 1940, by the following vote, to-wit:

YEAS - Councilmen: Simpson, Housh, Fish and Flowers

NAYS - Councilmen: None

ABSENT-Councilmen: Weggenman, Knox and Mayor Benbough

ATTEST: A.E.FLOWERS Vice-Mayor of the City of San Diego, California FRED W. SICK (SEAL)

City Clerk of the City of San Diego, California By AUGUST M. WADSTROM

Deputy I HEREBY CERTIFY that the above and foregoing resolution was passed by the Council of the said City of San Diego, at the time and by the vote, above stated.

FRED W. SICK City Clerk of the City of San Diego, California (SEAL) By AUGUST M. WADSTROM

Deputy

Deputy

RESOLUTION NO. 71994

RESOLUTION DIRECTING THE WORK TO BE DONE UNDER THE DIRECTION OF THE CITY ENGINEER-MENLO AVENUE.

WHEREAS, the Council of The City of San Diego did, on the 2nd day of July, 1940, pass its Resolution of Intention No. 71730 to order certain work to be done and improvement to be made in a portion of MENLO AVENUE, which Resolution of Intention is hereby expressly referred to for further particulars, and said Council did thereafter on the 6th day of August, 1940, duly pass its Resolution Ordering Work No. 71988, ordering said work to be done and said improvement to be made in said Menlo Avenue, which said Resolution Ordering Work is also hereby referred to for further particulars; and WHEREAS, said Council desires that said work be done under the direction of the

City Engineer of said City; NOW, THEREFORE,

BE IT RESOLVED, By the Council of The City of San Diego, as follows:

That said Council does hereby direct that the aforesaid work shall be done under the direction of the City Engineer of said City, and the materials used shall comply with said specifications and be to the satisfaction of said City Engineer, instead of the Superintendent of Streets of said City.

Passed and adopted by the said Council of the said City of San Diego, California,

this 6th day of August, 1940, by the following vote, to-wit: YEAS - Councilmen: Simpson, Housh, Fish, Knox and Flowers

NAYS - Councilmen: None

ABSENT-Councilmen: Weggenman and Mayor Benbough

ATTEST: A.E.FLOWERS Vice-Mayor of the City of San Diego, California FRED W. SICK

City Clerk of the City of San Diego, California

By AUGUST M. WADSTROM Deputy

I HEREBY CERTIFY that the above and foregoing resolution was passed by the Council of the said City of San Diego, at the time and by the vote, above stated. FRED W. SICK

(SEAL)

(SEAL)

City Clerk of the City of San Diego, California By AUGUST M. WADSTROM

Deputy

RESOLUTION NO. 71995 Alley in Block 1, Carmel Heights.

WHEREAS, the Council of The City of San Diego proposes to adopt a resolution of intention under the Improvement Act of 1911, Stat. 1911, p. 730, and amendments thereto, for the grading, paving and otherwise improving of the ALLEY IN BLOCK 1, CARMEL HEIGHTS, in said City, between the north line of Palm Street and the south line of Redwood Street; and WHEREAS, the Council of The City of San Diego, pursuant to the authority vested in them by the provisions of the Improvement Act of 1911, and amendments thereto, will invite sealed proposals or bids for doing all of the work hereinbefore described, within

said above described limits; NOW, THEREFORE,

BE IT RESOLVED, By the Council of The City of San Diego, as follows: That in connection with said work and in accordance with the provisions of Art. XII of the Charter of The City of San Diego, this Council does hereby ascertain and declare that the prevailing rate of per diem wages paid by private employers in the City of San Diego for the same quality of service for a day of eight (8) hours for each craft, laborer,

type of workman or mechanic needed to execute said work is as follows: Per 8 hour day Per hour

	Per 8 hour day	Per hour
Alphalt raker	\$ 5.00	\$0.625
Asphalt spreader	5.00	0.625
Auto mechanic	6.00	0.75
Backfill machine operator	6.00	0.75
Blacksmith	6.00	0.75
Blademan	6.00	0.75
Bricklayer	12.00	1.50
Bricklayer tender	7.00	0.875
Bulldozer operator	6.00	0.75
Bulldozer operator over 50 HP	10.00	1.25
Carpenter	8.00	1.00
Caulker	6.00	0.75
Cement finisher	10.00	1.25
Clerk	6.00	0.75
	10.00	Δ.25
Compressor operator	7.00	0.875
Concrete mixerman		
Concrete spreader	5.00	0.625
Concrete tamper	5.00	0.625
Crane operator	9.00	1.125
Driller	7.00	0.875
Drill sharpener	6.00	0.75
Electrician	10.00	1.25
Engineer, hoisting	10.00	1.25
Engineer, asphalt plant	10.00	1.25
Finish machine operator	6.00	0.75
Form setter	6.00	0.75
Jackhammer man	7.00	0.875
Kettleman, asphalt or lead	6.00	0.75
Laborer, common	5.00	0.625
Materialman	6.00	0.75
Pipelayer	6.00	0.75
Plumber	10.00	Ø.25
Powderman	6.00	0.75
Pumpman	6.00	0.75
Reinforcing steel worker	10.00	1.25
Road grader operator	6.00	0.75
Roller operator	10.00	1.25
Shovel operator, 1 yard and over	10.00	1.25
Shovel operator, less than 1 yard	8.00	1100
Shovel fireman and watchman	7.00	0.875
Shovel oiler	6.00	0.75
Teamster	5.00	0.625
Tractor operator, over 50 HP	10.00	1.25
Tractor operator, 50 HP and under	6.00	0.75
Time keeper	6.00	0.75
Trenching machine operator	10.00	1.25
		•

Per hour Per 8 hour day Truck driver, 15,500 lbs and under \$0.68 5.44 Truck driver, over 15,500 lbs 6.00 0.75. Watchman 5.00 0.625 Welder 11.00 1.375 Skilled labor not above listed 8.00

Legal holidays, including Sundays and Saturdays where crafts work a five day week, and other overtime when permitted by law, to be paid for at the rate of time and one half.

The foregoing schedule of prevailing rates of per diem wages and rates for overtime and legal holidays, is based, unless otherwise specified, upon a working day of eight hours. In the event that laborers, workmen and mechanics are employed less than eight hours per day, or other basis specified, the per diem wages shall be deemed to be that fraction of the foregoing rates that the number of hours of employment bears to eight hours, or other basis specified.

Passed and adopted by the said Council of the said City of San Diego, California,

this 6th day of August, 1940, by the following vote, to-wit:

YEAS - Councilmen: Simpson, Housh, Fish, Knox and Flowers

NAYS - Councilmen: None

ABSENT-Councilmen: Weggenman and Mayor Benbough

(SEAL)

ATTEST: A.E.FLOWERS
Vice-Mayor of the City of San Diego, California
FRED W. SICK

City Clerk of the City of San Diego, California
By AUGUST M. WADSTROM

Deputy

I HEREBY CERTIFY that the above and foregoing resolution was passed by the Council of the said City of San Diego, at the time and by the vote, above stated.

(SEAL)

FRED W. SICK
City Clerk of the City of San Diego, California
By AUGUST M. WADSTROM

Deputy

RESOLUTION NO. 71996

BE IT RESOLVED by the Council of the City of San Diego, as follows:

That the City Engineer is hereby directed to furnish the Council with a diagram of the property affected and benefited by the work and improvement on The Alley in Block C, Altadena and a portion of Thorn Street, as particularly described in Resolution of Intention No. 71344 and to be assessed to pay the expenses thereof.

RESOLUTION NO. 71997

WHEREAS, in accordance with the provisions of Sections 194 and 195 of the Streets and Highway Code, the Department of Public Works of the State of California shall expend or cause to be expended within the cities of the State from the State Highway Fund an amount equal to the net revenue derived from the quarter cent per gallon of tax on motor vehicle fuel upon streets of major importance as are agreed upon by the Department and the legislative bodies of the cities of this state; NOW, THEREFORE,

BE IT RESOLVED, By the Council of The City of San Diego, as follows:
That the City Manager of said City be, and he is hereby authorized to execute and
forward to the Division of Public Works of the State of California the Memorandum of
Agreement for Expenditure of 1/4 Cent Gas Tax for Streets of Major Importance, within the
limits of the city of San Diego, as set forth in Document No. 322167, on file in the office
of the City Clerk of said City.

BE IT FURTHER RESOLVED, that the City Clerk of said City be, and he is hereby authorized and directed to forward a certified copy of this resolution to the Secretary of the California Highway Commission of the State of California.

Approved as to form by H.B.DANIEL

Passed and adopted by the said Council of the said City of San Diego, California, this 6th day of August, 1940, by the following vote, to-wit:

YEAS - Councilmen: Simpson, Housh, Fish, Knox and Flowers

NAYS - Councilmen: None

ABSENT-Councilmen: Weggenman and Mayor Benbough

(SEAL)

ATTEST: A.E.FLOWERS
Vice-Mayor of the City of San Diego, California
FRED W. SICK

City Clerk of the City of San Diego, California
By AUGUST M. WADSTROM

Deputy

I HEREBY CERTIFY that the above and foregoing resolution was passed by the Council of the said City of San Diego, at the time and by the vote, above stated.

(SEAL)

FRED W. SICK
City Clerk of the City of San Diego, California
By AUGUST M. WADSTROM

Deputy

RESOLUTION NO. 71998

WHEREAS, the City Council did on the 24th day of June, 1940, adopt Resolution No. 71681, authorizing the execution of an easement by The City of San Diego to the County of San Diego for a right of way for the building of a highway over that certain portion of Rancho Janal in the County of San Diego, State of California, more particularly described therein, to which resolution reference is hereby made for further particulars; and

WHEREAS, the Board of Supervisors of the County of San Diego did on the 8th day of July, 1940, adopt a resolution agreeing to build said road along Road Survey No. 750 and to use its road-building equipment and supply the necessary labor in connection therewith, subject to certain conditions to be performed by the City, a certified copy of which resolution is attached to Document No. 321597, filed in the office of the City Clerk July 12, 1940, reference to which is hereby made for further particulars; and

WHEREAS, the building of said road will be of great benefit to The City of San Diego in its operation of Savage Dam, Otay Filter Plant and Otay recreational area; NOW, THEREFORE

BE IT RESOLVED, By the Council of The City of San Diego, as follows:

That The City of San Diego will aid in the construction of said road by furnishing three trucks, with operators, and pay the cost of operating such equipment; and one 1/2-yard shovel with operator, and pay the cost of operating such equipment, for such time as such equipment shall be needed in the construction of said road; and will furnish all culverts

and drainage structures necessary for the building of said road; and will furnish all operative equipment, and pay for the cost of installing said culverts and drainage structures; and will pay one-half of the cost of the oil necessary for oiling said road.

BE IT FURTHER RESOLVED, that the City Clerk be, and he is hereby authorized and directed to forward a certified copy of this resolution to the Board of Supervisors of the County of San Diego.

Approved as to form by JAMES J. BRECKENRIDGE

Passed and adopted by the said Council of the said City of San Diego, California, this 6th day of August, 1940, by the following vote, to-wit:

YEAS - Councilmen: Simpson, Housh, Fish, Knox and Flowers

NAYS - Councilmen: None

ABSENT-Councilmen: Weggenman and Mayor Benbough

(SEAL)

ATTEST: A.E.FLOWERS
Vice-Mayor of the City of San Diego, California

FRED W. SICK

City Clerk of the City of San Diego, California

By AUGUST M. WADSTROM_

Deputy
I HEREBY CERTIFY that the above and foregoing resolution was passed by the Council of the said City of San Diego, at the time and by the vote, above stated.

(SEAL)

FRED W. SICK
City Clerk of the City of San Diego, California
By AUGUST M. WADSTROM

Deputy

RESOLUTION NO. 71999

BE IT RESOLVED by the Council of the City of San Diego, as follows:

That the deed of James A. McDonald and Elsie M.McDonald, executed in favor of The City of San Diego, bearing date May 12, 1939, conveying to said City an easement and right of way for sewer purposes through, along and across a portion of Lot 17, Block F in Oak Park, according to the Map thereof No. 1732, filed for record in the office of the County Recorder of San Diego County, California, be, and the same is hereby accepted on the conditions therein expressed;

And the City Clerk of said City is hereby authorized and directed to file the said deed of record in the office of the County Recorder of San Diego County, California, together

with a certified copy of this resolution.

RESOLUTION NO. 72000

BE IT RESOLVED by the Council of the City of San Diego, as follows:

That the deed of David H. Ryan and Helen F. Ryan, executed in favor of The City of San Diego, bearing date June 2, 1939, conveying to said City an easement and right of way for sewer purposes through, along and across a portion of Lot 16, Block F, in Oak Park, according to the Map thereof No. 1732 filed for record in the office of the County Recorder of San Diego County, California, be, and the same is hereby accepted on the conditions therein expressed:

And the City Clerk of said City is hereby authorized and directed to file the said deed of record in the office of the County Recorder of San Diego County, California, together

with a certified copy of this resolution.

RESOLUTION NO. 72001

BE IT RESOLVED by the Council of the City of San Diego, as follows:
That the deed of David Angle and Amanda Angle, executed in favor of The City of San Diego, bearing date May 19, 1939, conveying to said City an easement and right of way for sewer purposes through, along and across a portion of the westerly half of Lot 18, Block F in Oak Park according to the Map thereof No. 1732 filed for record in the office of the County Recorder of San Diego County, California, be, and the same is hereby accepted on the conditions therein expressed;

And the City Clerk of said City is hereby authorized and directed to file the said deed of record in the office of the County Recorder of San Diego County, California, togeth-

er with a certified copy of this resolution.

RESOLUTION NO. 72002

WHEREAS, David H. Ryan and Helen F. Ryan, husband and wife, did, on the 24th day of July, 1928, execute a deed conveying an easement to The City of San Diego for a fight of way for a public sewer, through, over, along and across a portion of Lot 16 in Block "F" in Oak Park, according to Map thereof No. 1732, filed for record in the office of the County Recorder of San Diego County, California, which deed was recorded in the office of the County Recorder of San Diego County, August 23, 1928, in Book 1515, at p. 179, of official records: and

WHEREAS, The City of San Diego has not made use of said easement and now finds that it will not need or use the same by reason of a change in the alignment of said proposed sewer line and, therefore, desires to secure a new easement through, over, along and across said land, to conform with said proposed new sewer line; and

WHEREAS, the owners of said land will grant the City a new easement for said proposed new sewer line through, over, along and across said land on condition that The City of San Diego quitclaim to said owners, and/or abandon its right, title and interest in and to, the easement heretofore granted, as aforesaid; and

WHEREAS, the City Manager has recommended that said exchange of easements be made;

and

WHEREAS, the City, by Resolution No. 72000, adopted August 6, 1940, has accepted said new easement on said condition; NOW, THEREFORE,

BE IT RESOLVED By the Council of The City of San Diego, as follows:

That said exchange of easements be made, and that the Mayor of The City of San
Diego and the City Clerk of said City be, and they are hereby authorized and directed to
execute and acknowledge for and on behalf of, and as the act and deed of, The City of San
Diego, a municipal corporation, in the County of San Diego, State of California, a quitclaim
deed conveying to the said owners, David H. Ryan and Helen F. Ryan, husband and wife, or to
such persons as may be designated by them, all right, title and interest of The City of San
Diego in and to the following described land:

Diego in and to the following described land:

All that portion of Lot 16 in Block "F" of Oak Park in the City of San Diego,
County of San Diego, State of California, according to Map thereof No. 1732 on file in the
office of the County Recorder of said San Diego County, described as follows:

A strip of land ten feet in width, being five feet on each side of the following

described center line and the prolongation thereof:

Beginning at the point of intersection of the Southerly prolongation of the center line of 51st Street, formerly Molino Avenue, with the Southerly line of University Avenue, as said Avenues are shown on said Map No. 1732; thence Southerly along said prolongation of said center line of 51st Street, a distance of 103.46 feet; thence to the right, making an angle of 46 degrees 30 minutes, to a point on the Easterly line of said Lot 16 in said Block "F", said point being the true point of beginning; thence Southwesterly continuing along said last described course, to a point on the Southerly line of said Lot 16.

> Presented By F.A.RHODES Approved as to form by JAMES J. BRECKENRIDGE

Passed and adopted by the said Council of the said City of San Diego, California, this 6th day of August, 1940, by the following vote, to-wit:

YEAS - Councilmen: Simpson, Housh, Fish, Knox and Flowers

NAYS - Councilmen: None

ABSENT-Councilmen: Weggenman and Mayor Benbough

ATTEST: A.E.FLOWERS Vice-Mayor of the City of San Diego, California (SEAL)

FRED W. SICK City Clerk of the City of San Diego, California

By AUGUST M. WADSTROM

Deputy

I HEREBY CERTIFY that the above and foregoing resolution was passed by the Council of the said City of San Diego, at the time and by the vote, above stated.

(SEAL)

FRED W. SICK City Clerk of the City of San Diego, California By AUGUST M. WADSTROM

Deputy

R E S O L U T I O N NO. 72003

WHEREAS, James A. McDonald and Elsie M. McDonald, husband and wife, did, on the 16th day of February, 1939, execute a deed conveying an easement to The City of San Diego for a right of way for a public sewer, through, over, along and across a portion of Lot 17 in Block "F" in Oak Park, according to Map thereof No. 1732, filed for record in the office of the County Recorder of San Diego County, California, which deed was recorded in the office of the County Recorder of San Diego County, April 27, 1939, in Book 890, at p. 452, of official records; and

WHEREAS. The City of San Diego has not made use of said easement and now finds that it will not need or use the same by reason of a change in the alignment of said proposed sewer line and, therefore, desires to secure a new easement through, over, along and across

said land, to conform with said proposed new sewer line; and

WHEREAS, the owners of said land will grant the City a new easement for said proposed new sewer line through, over, along and across said land on condition that The City of San Diego quitclaim to said owners, and/or abandon its right, title and interest in and to, the easement heretofore granted, as aforesaid; and

WHEREAS, the City Manager has recommended that said exchange of easements be made;

and

WHEREAS, the City, by Resolution No. 71999, adopted August 6, 1940, has accepted said new easement on said condition; NOW, THEREFORE,

BE IT RESOLVED By the Council of The City of San Diego. as follows:

That said exchange of easements be made, and that the Mayor of The City of San Diego and the City Clerk of said City be, and they are hereby authorized and directed to execute and acknowledge for and on behalf of, and as the act and deed of, The City of San Diego, a municipal corporation, in the County of San Diego, State of California, a quitclaim deed conveying to the said owners, James A. McDonald and Elsie M. McDonald, husband and wife, or to such persons as may be designated by them, all right, title and interest of The City of San Diego in and to the following described land, situate in the City of San Diego, County of San Diego, State of California:

All those portions of Lot 17 in Block F in Oak Park, according to the Map thereof No. 1732, filed for record in the office of the County Recorder of said San Diego County.

lying within:

A strip of land ten feet in width, being five feet on each side of the following

described center line:

Beginning at a point on the Westerly line of said Lot 17 which bears North 14° 431 West 45.61 feet from the most Southerly corner of said Lot 17; thence North 46° 21' East a distance of 143.16 feet to an intersection with the Southeasterly line of said Lot 17 at a point which bears South 32° 29' 30" West 17.36 feet from the most Easterly corner of said Lot 17; thence North 32° 29' 30" East along the Southeasterly line of said lot a distance of 4.60 feet to an intersection with the Southerly prolongation of the center line of 51st Street: thence North 00° 09' West along the Southerly prolongation of the center line of said 51st Street a distance of 37.21 feet to an intersection with the Easterly line of said Lot 17 at a point which bears South 14° 43′ East 62.65 feet from the Northeasterly corner of said Lot 17.

Presented by F.A.RHODES

Approved as to form by JAMES J. BRECKENRIDGE Passed and adopted by the said Council of the said City of San Diego, California, this 6th day of August, 1940, by the following vote, to-wit:
YEAS - Councilmen: Simpson, Housh, Fish, Knox and Flowers

NAYS - Councilmen: None

ABSENT-Councilmen: Weggenman and Mayor Benbough

(SEAL)

ATTEST: A.E.FLOWERS Vice-Mayor of the City of San Diego, California FRED W. SICK City Clerk of the City of San Diego, California

By AUGUST M. WADSTROM Deputy

I HEREBY CERTIFY that the above and foregoing resolution was passed by the Council of the said City of San Diego, at the time and by the vote, above stated.

(SEAL)

FRED W. SICK City Clerk of the City of San Diego, California By AUGUST M. WADSTROM

Deputy

RESOLUTION NO. 72004 WHEREAS, Genevieve Merkle did, on the 8th day of June, 1928, execute a deed conveying an easement to The City of San Diego for a right of way for a public sewer, through, over, along and across a portion of Lot 18 in Block "F" in Oak Park, according to Map thereof No. 1732, filed for record in the office of the County Recorder of San Diego County, California, which deed was recorded in the office of the County Recorder of San Diego County on August 16, 1928, in Book 1504, at p. 296, of official records; and which premises are

now owned by David Angle and Amanda Angle, husband and wife; and

WHEREAS, The City of San Diego has not made use of said easement and now finds that it will not need or use the same by reason of a change in the alignment of said proposed sewer line and, therefore, desires to secure a new easement through, over, along and across said land, to conform with said proposed new sewer line; and

WHEREAS, the owners of said land will grant the City a new easement for said proposed new sewer line through, over, along and across said land on condition that The City of San Diego quitclaim to said owners, and/or abandon its right, title and interest in and to, the easement heretofore granted, as aforesaid; and

WHEREAS, the City Manager has recommended that said exchange of easements be made:

WHEREAS, the City, by Resolution No. 72001, adopted August 6, 1940, has accepted

said new easement on said condition; NOW, THEREFORE,

BE IT RESOLVED By the Council of The City of San Diego, as follows: That said exchange of easements be made, and that the Mayor of The City of San Diego and the City Clerk of said City be, and they are hereby authorized and directed to execute and acknowledge for and on behalf of, and as the act and deed of. The City of San Diego, a municipal corporation, in the County of San Diego, State of California, a quitclaim deed conveying to the said owners, David Angle and Amanda Angle, husband and wife, or to such persons as may be designated by them, all right, title and interest of The City of San Diego in and to the following described land:

All that portion of Lot 18 in Block "F" of Oak Park, in the City of San Diego, County of San Diego, State of California, according to Map thereof No. 1732 on file in the

office of the County Recorder of said San Diego County, lying within:

A strip of land ten feet in width, being five feet on each side of the following

described center line and the prolongations thereof:

Beginning at the point of intersection of the Southerly prolongation of the center ling of 51st Street, formerly Molino Avenue, with the Southerly line of University Avenue, as said Avenues are shown on said Map No. 1732; thence Southerly along said prolongation of said center line of 51st Street, a distance of 103.46 feet; thence to the right, making an angle of 46 degrees 30 minutes, to an intersection with a line drawn parallel with and distant 50 feet at right angles Southeasterly from the Northwesterly line of said Lot 18.

Presented by F.A.RHODES Approved as to form by JAMES J. BRECKENRIDGE

Passed and adopted by the said Council of the said City of San Diego, California, this 6th day of August, 1940, by the following vote, to-wit:

YEAS - Councilmen: Simpson, Housh, Fish, Knox and Flowers

NAYS - Councilmen: None

ABSENT-Councilmen: Weggenman and Mayor Benbough

(SEAL)

ATTEST: A.E.FLOWERS Mice-Mayor of the City of San Diego, California FRED W. SICK

City Clerk of the City of San Diego, California By AUGUST M. WADSTROM

Deputy

I HEREBY CERTIFY that the above and foregoing resolution was passed by the Council of the said City of San Diego, at the time and by the vote, above stated.

(SEAL)

FRED W. SICK City Clerk of the City of San Diego, California By AUGUST M. WADSTROM

Deputy

Land and CR.E.SVOLESUTION NO. 72005

BE IT RESOLVED by the Council of the City of San Diego, as follows: That the deed of the San Diego Beach Company, executed in favor of The City of San Diego, bearing date July 15, 1940, conveying to said City an easement and right of way for sewer purposes through, along and across the south 16 feet of the north 16.6 feet of the east 75 feet of Lot 3, in Block 294 of Pacific Beach, according to Map thereof No. 791 filed in the office of the County Recorder of San Diego County, California, December 29, 1894, be, and the same is hereby accepted on the conditions therein expressed:

And the City Clerk of said City is hereby authorized and directed to file the said deed of record in the office of the County Recorder of San Diego County, California, togeth-

er with a certified copy of this resolution.

RESOLUTION NO. 72006

BE IT RESOLVED by the Council of the City of San Diego, as follows: That the deed of Sam A. Claggett, executed in favor of The City of San Diego bearing date July 25, 1940, conveying to said City the SW 1/4 of NE 1/4 above 330 ft. contour, Sec. 18, Twp. 13, R. 2 W., be, and the same is hereby accepted on the conditions therein expressed;

And the City Clerk of said City is hereby authorized and directed to file the said deed of record in the office of the County Recorder of San Diego County, California, together with a certified copy of this resolution.

RESOLUTION NO. 72007

BE IT RESOLVED by the Council of the City of San Diego, as follows:

That the deed of Sam A. Claggett, executed in favor of The City of San Diego, bearing date July 25, 1940, conveying to said City Lots 7, 8 and 10, Block 2; Lot 6, Block 7; Lot 17, Block 8; Lots 12 to 18 inc., and Lots 23 to 25, inc., Block 9; and Lots 2, 3 and 4, Block 26, all in Campo Del Dios Unit No. 1, according to map thereof on file in the office of the County Recorder of San Diego County, California, be, and the same is hereby accepted on the conditions therein expressed: on the conditions therein expressed;

And the City Clerk of said City is hereby authorized and directed to file the said deed of record in the office of the County Recorder of San Diego County, California, together

with a certified copy of this resolution.

RESOLUTION NO. 72008

BE IT RESOLVED by the Council of the City of San Diego, as follows: That the recreational facilities located at Upper Otay Reservoir be closed to the public from and after August 9, 1940.

Approved as to form by HARRY S. CLARK

RESOLUTION NO. 72009

BE IT RESOLVED by the Council of the City of San Diego, as follows: Permission is hereby granted to Henry C. Griffin, 1244 - 26th Street, to erect a residence and garage on Lots 9 and 10 Block 10 Roseville Heights, not closer to the property line on Hill Street than two feet.

The provisions of Setback Ordinance No. 12321 be and they are hereby suspended on the property mentioned above.

RESOLUTION NO. 72010

BE IT RESOLVED, by the Council of the City of San Diego, as follows: The following claims, attached to Transmittal No. 48 of the Administration Building and Grounds Department, are hereby approved and allowed:

Claim Date 7/30/40	Order Number 0702	Tropico ta	Net Amount of Claim	Claim Number
7/30/40	0702	Frazee's	4.09	053 6
**	0703	Pacific Chemical Company	1.92	053 7 ′
11 '	~ 0 7 05	Otis Elevator Company	115.50	0538
. 11	0706 .	Western Metal Supply Co.	 4.87	0539
**	0707	W. E. Roberts .	25.00	0540
**	0711	San Diego Janitor Supply	77.73	

RESOLUTION NO. 72011

BE IT RESOLVED by the Council of the City of San Diego, as follows: That the bills submitted by the San Diego Symphony Orchestra Association, in the sum of \$408.63 incurred in connection with the Midsummer Nite Symphonies being conducted in the Ford Bowl in Balboa Park, as approved by the Advertising Control Committee under date of August 2nd, 1940, be and the same are hereby approved for payment; and

BE IT FURTHER RESOLVED that a requisition be and it is hereby authorized to be drawn on the allocation setup in the Advertising and Publicity Fund of the City of San Diego

for the fiscal year 1940-41, for this purpose, for said amount.

RESOLUTION NO. 72012

BE IT RESOLVED by the Council of the City of San Diego, as follows: That the bills submitted by the San Diego City and County Convention Bureau. in the sum of \$2593.41, as approved by the Advertising Control Committee under date of August 2nd, 1940, be and the said bills are hereby approved for payment; and

BE IT FURTHER RESOLVED that a requisition be, and it is hereby authorized to be drawn on the allocation set up in the Advertising and Publicity Fund of San Diego for said

purpose, for said amount.

RESOLUTION, NO. 72013

BE IT RESOLVED by the Council of the City of San Diego, as follows: That the bills submitted by the American Legion Convention Committee, in the sum of \$2,587.95, incurred in connection with the State Convention to be held in San Diego, as approved by the Advertising Control Committee, under Date of August 6th, 1940, be, and the

said bills are hereby approved for payment, and BE IT FURTHER RESOLVED that a requisition be and it is hereby authorized to be drawn on the allocation for the purpose set up in the Advertising and Publicity Fund of the

City of San Diego for the fiscal year 1940-41, for said amount.

RESOLUTION NO. 72014

BE IT RESOLVED by the Council of the City of San Diego, as follows: The appointment by Mayor P. J. Benbough of Thomas M. Hamilton, as a members of the Funds Commission of The City of San Diego, to fill the vacancy created by the resignation of the Honorable Edward J. Kelly, be, and the same is hereby confirmed.

I HEREBY CERTIFY that the above and foregoing is a full, true and correct copy of Resolutions Nos. 71961 to 72014 inclusive of the Resolutions of the City of San Diego, California, as passed and adopted by the Council of said City on the 6th day of August, 1940. FRED W. SICK

City Clerk of the City of San Diego, California

Mala Jan Willia

RESOLUTION NO. 72015

BE IT RESOLVED BY the Council of the City of San Diego, as follows: The protest of Harry K. Ford, et al, filed in the office of the City Clerk on August 6, 1940, against the proposed improvement of the Alley in Block 8 Subdivision of Lots 20 to 50 Block N Teralta, under Resolution of Intention No. 71760, adopted by the Council of said City on July 9, 1940, be, and said protest and all other protests be and they are hereby overruled.

RESOLUTION NO. 72016

BE IT RESOLVED by the Council of the City of San Diego, as follows: The verbal protest of O.H.Gruner, against the proposed improvement of 36th Street, between the north line of Adams Avenue and the southwesterly line of East Mountain View Drive, under Resolution of Intention No. 71811, adopted by the Council of said City on July 16, 1940, be, and said protest and all other protests be and they are hereby overruled.

> RESOLUTION NO. 72017 CONFIRMING THE CITY ENGINEER'S ASSESSMENT NO. 1699 FOR WORK UPON ALLEY IN BLOCK 152 MISSION BEACH IN THE CITY OF SAN DIEGO, CALIFORNIA, UNDER RESOLUTION OF INTENTION NO.70962

Notice of the time and place fixed for the hearing of appeals in the matter of Assessment No. 1699, made by the City Engineer of said City to cover the cost and expenses off the work done upon ALLEY IN BLOCK 152 MISSION BEACH in said City, under Resolution of

Intention No. 70962, adopted by the Council on the 12th day of March, 1940, having been duly given and made in the manner required by law, and the legal time for filing such appeals and the time fixed for hearing thereon having passed and elapsed, and no appeals in the matter of said assessment having been filed, and the Council being satisfied with the correctness of said assessment; NOW THEREFORE,

BE IT RESOLVED by the Council of The City of San Diego, that the said Assessment No. 1699 of the said City Engineer made to cover the cost and expenses of the work done upon ALLEY IN BLOCK 152 MISSION BEACH within the limits as described in said Resolution of Intention No. 70962, be, and the same is hereby approved and confirmed, and the City Engineer is hereby authorized to attach his warrant thereto and record the same in the manner and form required by law. Said warrant shall bear date of this order.

RESOLUTION NO. 72018

BE IT RESOLVED by the Council of the City of San Diego, as follows:

The petition of Clarence J. Novotny, Broadway Building, President Czech American
National Alliance, San Diego Branch, for permission to sell and distribute small Czech dolls
and boutenairs on the streets and in public places for the purpose of raising funds for the
purchase of medical supplies and such other necessities for Czechoslovak relief as is deemed
best, be and it is hereby denied, since Section 3 of Ordinance No. 7864 of the City of San
Diego forbids granting petitions of this nature.

RESOLUTION NO. 72019

BE IT RESOLVED, by the Council of the City of San Diego, as follows:

The San Diego Consolidated Gas & Electric Company is hereby authorized and directed to increase the following 250 c.p. street lamps in size to 400 c.p.;

Herman at Dwight Streets; Herman at Landis Streets; Fifth Avenue at Hillcrest Drive; 24th at L Streets; 32nd Street at Howard Ave; 32nd Street at Colton Ave; 32nd Street at Bay Ave; 32nd Street south of Bay Ave; (5 lights) 36th Street at Ocean View Blvd; 38th at Alpha Streets; 38th at Gamma Streets; 63rd Street at Imperial Avenue; 65th Street at Brooklyn Avenue; 68th Street at Brooklyn Avenue; Fay Avenue at Pearl Street; Fay Avenue south of Kline Street; Torrey Pines Road at Princess Street; Torrey Pines Road at Viking Way; Torrey Pines Road at Ivanhoe Avenue East; Plum at Lowell Streets; Udall at Lowell Streets.

RESOLUTION NO. 72020

BE IT RESOLVED by the Council of the City of San Diego, as follows:

The claim of Violet M. Michels, filed in the office of the City Auditor and Comptroller on July 19, 1940, against the City of San Diego, in the amount of \$1,884.00; said amount claimed to be due on account of salary which she states is due here, be and said claim be and it is hereby denied.

RESOLUTION NO. 72021

BE IT RESOLVED by the Council of the City of San Diego, as follows:

The claim of Beula F. Childress, filed in the office of the City Auditor and
Comptroller on July 19, 1940, against the City of San Diego, in the amount of \$1,884.00;
said amount claimed to be due on account of salary which she states is due here, be and
said claim be and it is hereby denied.

RESOLUTION NO. 72022

BE IT RESOLVED by the Council of the City of San Diego, as follows:

The claim of Louis Simponis, Federal Hotel, San Diego, filed in the office of the City Auditor and Comptroller on July 5, 1940, in the amount of \$1150.00 against the City of San Diego; said amount claimed to be due on account of the refusal of Wayne W. Dailard to permit claimant to operate a sandwich shop in Mission Beach, be, and it is hereby denied.

RESOLUTION NO. 72023

BE IT RESOLVED by the Council of the City of San Diego, as follows:
The claim of Louis B. Tierce, 1964 Fifth Avenue, filed in the office of the City
Auditor and Comptroller on June 15, 1940, against the City of San Diego, in the sum of
\$3.00; said amount claimed to be due for damage done to his automobile by reason of a
branch of a palm tree falling on it on account of the trimming of said tree by members of
the Park Department during the month of May, 1940, be and it is hereby denied.

RESOLUTION NO. 72024

BE IT RESOLVED by the Council of the City of San Diego, as follows:

The recommendation of the City Auditor and Comptroller on the claim of Wilhel

Martin, 419 South 32nd Street, San Diego, filed with said Auditor on June 15, 1940, in the
amount of \$120.00, claimed to be due for damages alleged to have been sustained by reason
of a fall on a broken sidewalk near the intersection of 32nd Street and Ocean View Boulevard
on April 9, 1940, that said claim be settled for the sum of \$20.00, be and it is hereby
adopted.

BE IT FURTHER RESOLVED, that the Auditor and Comptroller be, and he is hereby authorized and directed to make payment from the Small Claims Payment fund of the sum of \$20.00, in full settlement of said claim, upon the delivery to said City Auditor and Comptroller of a duly executed release, the form of which shall be approved by the City Attorney.

RESOLUTION NO. 72025

BE IT RESOLVED by the Council of the City of San Diego, as follows:
That the claim of Orin R. Tepner, 3331 Menlo Avenue, filed in the office of the
City Auditor and Comptroller on August 3, 1940, against the City of San Diego in the amount
of \$2.75, claimed to be due on account of damage done to his automobile near the intersection of Highland Street and Thorn Street on July 27, 1940, by a police car, be, and the
same is hereby allowed.

BE IT FURTHER RESOLVED, that the City Auditor and Comptroller be, and he is hereby authorized and directed to make payment from the Small Claims Payment Fund of the sum of \$2.75, in full settlement of said claim, upon the delivery to said City Auditor and Comptroller of a duly executed release, the form of which shall be approved by the City Attorney.

RESOLUTION NO. 72026

BE IT RESOLVED by the Council of the City of San Diego, as follows: The petition of La Mesa Heights Civic League, by Arthur E. Blethen, President, 4825 - 70th Street, and William N. Hill, Secretary, for installation of traffic signals at the intersection of 69th Street and El Cajon Boulevard, be and it is hereby denied.

RESOLUTION NO. 72027 BE IT RESOLVED by the Council of the City of San Diego, as follows: The petition of Tea Garden Auto Camp, 4660 El Cajon Boulevard, by Cecilia Steiler, for a passenger loading zone at the address mentioned, be and it is hereby denied.

RESOLUTION NO. 72028 BE IT RESOLVED by the Council of the City of San Diego, as follows; The petition of G.D.Stowe Company, 1366 India Street, for a loading zone in front of the address mentioned, be and it is hereby denied.

RESOLUTION NO. 72029 BE IT RESOLVED by the Council of the City of San Diego, as follows: Mayor P.J.Benbough is hereby authorized and requested to appoint a committee to study the possibility of making changes in the present building code of the City of San Diego.

RESOLUTION NO. 72030

BE IT RESOLVED by the Council of the City of San Diego, as follows: That the bid of the Pacific Clay Products to furnish The City of San Diego with 3060 feet of 36" standard strength, and 900 feet of 36" double strength, vitrified sewer pipe, for the sum of \$24,940.80 be, and the same is hereby accepted; and the contract for furnishing same is hereby awarded to said Pacific Clay Products.

BE IT FURTHER RESOLVED that the City Manager of The City of San Diego is hereby authorized and instructed to enter into and execute on behalf of The City of San Diego, a contract with said Pacific Clay Products for furnishing of said sewer pipe, pursuant to the plans and specifications therefor on file in the office of the City Clerk.

CERTIFICATE OF CITY AUDITOR AND COMPTROLLER I HEREBY CERTIFY that the indebtedness and obligation to be incurred by the contract or agreement authorized by the hereto attached resolution, can be incurred without the violation of any of the provisions of the Charter of The City of San Diego; and I do hereby further certify, in conformity with the requirements of Section 80 of the Charter of The City of San Diego, that sufficient moneys to meet the obligations of said contract are actually in the Treasury, or are anticipated to come into the Treasury, to the credit of the appropriation from whichthe same are to be drawn, and that the said moneys now actually in the Treasury, together with the moneys anticipated to come into the Treasury, to the credit of said appropriation, are otherwise unencumbered. Dated Aug 13, 1940.

> G.F.WATERBURY Auditor and Comptroller of the City of San Diego, California. By J.S.BARBER

To be paid out of GB5532 - not to exceed \$24,940.80.

RESOLVED by the Council of the City of San Diego, as follows: That the bid of the Water Works Supply Company to furnish the City of San Diego with gate valves required for Upas Street Pipe Line Extension, for the sum of \$1804.17 be, and the same is hereby accepted; and the contract for furnishing same is hereby awarded to

said Water Works Supply Company. BE IT FURTHER RESOLVED that the City Manager of The City of San Diego is hereby authorized and instructed to enter into and execute on behalf of The City of San Diego, a contract with said Water Works Supply Company for furnishing of said gate valves, pursuant to the plans and specifications therefor on file in the office of the City Clerk.

That the City Clerk return all bid checks submitted herewith, with the exception of checks submitted by the low and the second low bidder.

Approved as to form D.L.AULT

CERTIFICATE OF CITY AUDITOR AND COMPTROLLER I HEREBY CERTIFY that the indebtedness and obligation to be incurred by the contract or agreement authorized by the hereto attached resolution, can be incurred without the violation of any of the provisions of the Charter of The City of San Diego; and I do hereby further certify, in conformity with the requirements of Section 80 of the Charter of The City of San Diego, that sufficient moneys to meet the obligations of said contract are actually in the Treasury, or are anticipated to come into the Treasury, to the credit of the appropriation from which the same are to be drawn, and that the said moneys now actually in the Treasury, together with the moneys anticipated to come into the Treasury, to the credit of said appropriation, are otherwise unencumbered. Dated Aug 13, 1940.

G.F.WATERBURY Auditor and Comptroller of the City of San Diego, California

By J.S.BARBER

To be paid out of FAB5412 not to exceed \$1804.17

RESOLUTION NO. 72032 BE IT RESOLVED by the Council of the City of San Diego, as follows: Permission is hereby granted to Women's Civic League, by Marie D. Williams, 2752 Imperial Avenue, to close Hensley Street, between Imperial Avenue and L Street, from 7 P.M. to 11 P.M. on August 23 and 24, for the purpose of conducting a street dance and serving refreshments to a group of young colored men members of a flying club.

RESOLUTION ORDERING IMPROVEMENT NO. 72033 Midway Drive Lighting District No. 1

RESOLVED by the Council of the City of San Diego, California, that the public interest and convenience of said City require that the following improvement be made within said City, and therefore the said Council hereby orders the said following improvement to be made, to-wit:

The furnish of electric current for the lighting of the ornamental street lights located on Midway Drive, between Rosecrans Street and the northwesterly line of Pueblo Lot 240 produced southwesterly to its intersection with the southwesterly line of Midway Drive, in the City of San Diego, California. Such furnishing of electric current shall be for a period of one year from and including October 1, 1940, to-wit: to and including September 30, 1941.

All of said work shall be done strictly in accordance with the plans and specifications contained in the report of the City Engineer of said City, being document entitled, "Engineer's Report and Assessment for Midway Drive Lighting District No. 1," filed July 2,

1940, in the office of the City Clerk of said City.

AND BE IT FURTHER RESOLVED that said Council declares, and said Council does hereby declare that on the 6th day of August, 1940, said Council did by Resolution No. 71966 confirm the proposed assessment of the total amount of the costs and expenses of said proposed improvement, heretofore made and filed with the Clerk of said Council by the City Engineer of said City, and which said proposed assessment is contained in document entitled, "Engineer's Report and Assessment for Midway Drive lighting District No. 1," on file in the office of said City Clerk; and adopted as a whole the report of said City Engineer, as contained in said document.

AND BE IT FURTHER RESOLVED that the said assessment is hereby levied upon the respective subdivisions of land in the assessment district, more particularly described in said assessment and report, and the diagram attached thereto, and made a part thereof.

That the Clerk of said City of San Diego is hereby directed to transmit to the Treasurer of the said City of San Diego, the diagram and assessment contained in said report of said City Engineer.

Passed and adopted by the said Council of the said City of San Diego, California,

this 13th day of August, 1940, by the following vote, to-wit:

YEAS - Councilmen: Simpson, Weggenman, Housh, Fish, Knox, Flowers and Mayor Benbough.

NAYS - Councilmen: None ABSENT-Councilmen: None

ATTEST: P.J.BENBOUGH

Mayor of The City of San Diego, California

FRED W. SICK City Clerk of The City of San Diego, California

By AUGUST M. WADSTROM

Deputy I HEREBY CERTIFY that the above and foregoing resolution was passed by the Council of the said City of San Diego, at the time and by the vote above stated.

(SEAL)

(SEAL)

FRED W. SICK City Clerk of The City of San Diego, California By AUGUST M. WADSTROM

RESOLUTION NO. 72034

WHEREAS, the City Engineer of The City of San Diego, California, in accordance with the provisions of the "Special Assessment Investigation, Limitation and Majority Protest Act of 1931" and amendments thereto, and as directed by Resolution No. 71255 of the Council of said City, has prepared and filed in the office of the City Clerk of said City, under Document No. 320641, a report upon the proposed improvement of MAIN STREET, between the southeasterly boundary line of the City of San Diego and the east line of 32nd Street, in said City; and

WHEREAS, said report of the City Engineer shows that the estimated total cost of the improvements is less than one-half of the true value of all lands to be assessed, but that in the case of each of 12 parcels the proposed assessment will exceed one-half of the

true value of that parcel; and

WHEREAS, this Council has considered the said report of the City Engineer; NOW,

THEREFORE.

BE IT RESOLVED, By the Council of The City of San Diego, as follows: That the proposed improvement of MAIN STREET, between the southeasterly boundary line of the City of San Diego and the east line of 32nd Street, in said City, is hereby determined to be feasible and that the lands to be assessed therefor will be able to carry the burden of such proposed assessment.

BE IT FURTHER RESOLVED, that the City Engineer is hereby authorized and directed to prepare the necessary plans and specifications for the grading and sidewalking of MAIN STREET, between the southeasterly boundary line of the City of San Diego and the east line

of 32nd Street, in said City.

Passed and adopted by the said Council of the said City of San Diego, California, this 13th day of August, 1940, by the following vote, to-wit: YEAS - Councilmen: Simpson, Weggerman, Housh, Fish, Knox, Flowers and Mayor Benbough.

NAYS - Councilmen: None

ABSENT-Councilmen: None

ATTEST: P.J.BENBOUGH (SEAL)

Mayor of the City of San Diego, California FRED W. SICK

City Clerk of the City of San Diego, California By AUGUST M. WADSTROM

Deputy I HEREBY CERTIFY that the above and foregoing resolution was passed by the Council of the said City of San Diego, at the time and by the vote, above stated. FRED W. SICK

(SEAL)

City Clerk of the City of San Diego, California By AUGUST M. WADSTROM

Deputy

RESOLUTION NO. 72035

WHEREAS, the California Highway Commission, pursuant to the authority granted the Director of Public Works of the State of California by Chapter 767, Statutes of 1933, has submitted to The City of San Diego a Third Supplemental Memorandum of Agreement for the acquisition of right of way and construction of improvements on existing State Highways within the limits of the City of San Diego, a copy of which Third Supplemental Memorandum of Agreement is filed in the office of the City Clerk of said City under Document No.

322343; NOW, THEREFORE,

BE IT RESOLVED, By the Council of The City of San Diego, as follows: That the City Manager of said City be, and he is hereby authorized to sign and forward to the Director of Public Works of the State of California the Third Supplemental Memorandum of Agreement for the acquisition of right of way and construction of improvements on existing State Highways within the limits of the City of San Diego, as set forth under

Document No. 322343 on file in the office of the City Clerk of said City.

BE IT FURTHER RESOLVED, that the City Clerk of said City is hereby authorized and directed to forward a certified copy of this resolution to the Secretary of the California Highway Commission of The State of California.

Presented by F.A.RHODES

Approved as to form by H.B.DANIEL

Passed and adopted by the said Council of the said City of San Diego, California,

this 13th day of August, 1940, by the following vote, to-wit:

YEAS - Councilmen: Simpson, Weggenman, Housh, Fish, Knox, Flowers and Mayor Benbough NAYS - Councilmen: None

ABSENT-Councilmen: None

(SEAL)

ATTEST: P.J.BENBOUGH

Mayor of the City of San Diego, California

FRED W. SICK

City Clerk of the City of San Diego, California
By AUGUST M. WADSTROM

I HEREBY CERTIFY that the above and foregoing resolution was passed by the Council of the said City of San Diego, at the time and by the vote, above stated.

(SEAL)

FRED W. SICK
City Clerk of the City of San Diego, California
By AUGUST M. WADSTROM

Deputy

RESOLUTION NO. 72036
ALLEY IN BLOCK 18, SUBIDIVISION OF LOTS 20 to 50, BLOCK N,
TERALTA.

BE IT RESOLVED, by the Council of the City of San Diego, as follows:
That the plans, drawings, typical cross-sections, profiles and specifications
for the grading, paving and otherwise improving of the Alley in Block 18, Subdivision of
Lots 20 to 50, Block N, Teralta, in said City, as prepared by the City Engineer of The City
of San Diego and filed in the office of the City Clerk of said City on July 15, 1940, under
Document No. 321648, be, and the same are hereby approved and adopted as the official plans,
drawings, typical cross-sections, profiles and specifications for said work and improvement.

BE IT FIRSTLED PESOLVED, that that certain Plat No. 1796, showing the exterior

BE IT FURTHER RESOLVED, that that certain Plat No. 1796, showing the exterior boundaries of the district to be included in the assessment for the work and improvement upon the said alley hereinabove mentioned, be, and the same is hereby approved; and the City Clerk of said City is hereby directed to file said plat in the office of the City Engineer of said City.

RESOLUTION OF INTENTION NO. 72037
ALLEY IN BLOCK 18, SUBDIVISION OF LOTS 20 to 50, BLOCK N,

TERALTA

RESOLVED, that it is the intention of the Council of The City of San Diego, California, to order the following work to be done and improvement to be made in said City, towit:

That the Alley in Block 18, Subdivision of Lots 20 to 50, Block N, Teralta, be graded, and the subgrade prepared and paved with a six inch pavement consisting of a three inch crushed stone sub-base, two inch asphalt concrete base and a one inch asphalt concrete wearing surface, and that cast iron water main, connections, fittings and appurtenances be constructed therein.

All of the said work hereinbefore generally described shall be constructed in the manner, at the locations, within the limits, of the materials, and of the dimensions as shown upon and in accordance with the plans, profiles, drawings, typical cross-sections and specifications therefor contained in Document No. 321648, on file in the office of the City Clerk of said City, and copies of which are on file in the office of the City Engineer of said City, and by this reference thereto all said plans, profiles, drawings, typical cross-sections and specifications are made a part hereof.

The said Council hereby determines and declares that serial bonds shall be issued to represent each assessment of twenty-five dollars or more remaining unpaid after the full expiration of thirty days from the date of the warrant, to represent the expenses of said work and improvement. Said serial bonds shall extend over a period ending nine years from the second day of January next succeeding the fifteenth day of the next October following their date, and an even annual proportion of the principal sum thereof shall be payable by coupon on the second day of January every year after the fifteenth day of the next October following their date until the whole is paid. Said bonds shall bear interest at the rate of six per cent per annum, interest payable semi-annually by coupon, on all sums unpaid until the whole of said principal and interest are paid. Said bonds shall be issued and the principal and interest thereof shall be paid under and in pursuance of the Improvement Act of 1911, and amendments thereto.

That the contemplated work and improvement hereinbefore mentioned is in the opinion of said Council of more than local and ordinary public benefit, and the expenses of such work and improvement are made chargeable upon the district hereinafter described, and said Council does hereby declare said district to be the district benefited by said work and improvement, and to be assessed to pay the costs and expenses thereof. Said district is described as follows, to-wit: All that real property in the said City of San Diego included within the exterior boundary lines of said district, as shown upon that certain plat No. 1796, indicating the exterior boundary lines of such district, which plat, approved by the Council, is on file in the office of the City Engineer of said City; excepting therefrom all public streets, roads, alleys, avenue and highways. Reference is hereby made to said plat for a particular description of such district.

The Council in accordance with the provisions of Art. XII of the Charter of said City, have ascertained and declared by the adoption of Resolution No. 71885, adopted on the 23rd day of July, 1940, that the prevailing rate of per diem wages paid by private employers in the said City of San Diego, for the same quality of service for a day of eight (8) hours for each craft, labor, type of workman or mechanic needed to execute said work, is as follows:

•		Per 8 hour day	Per hour
Asphalt raker		\$ 5.00	\$0.625
Asphalt spreader		5.00	0.625
Auto mechanic		6.00	0.75
Backfill machine operator		. 6.00	0.75
Blacksmith	•	6.00	0.75
Blademan		6.00	0.75
Bricklayer		12.00	1.50
Bricklayer tender		7.00	0.875

	١	r . Dam'	0 1	Dan have
Bulldozer operator	,	rer	8 hour day 6.00	Per hour \$ 0.75
Bulldozer operator, over 50 HP		, 4	10.00	1.25
Carpenter			8.00	1.00
Caulker	\ \ \ \ \ \ \ \ \ \ \ \ \ \ \ \ \ \ \		6.00	0.75
Cement finisher			10.00	1.25
Clerk			6.00	0.75
Compressor operator			10.00	1.25
Concrete mixerman		•	7.00	0.875
Concrete spreader			5.00	0.625
Concrete tamper			5.00	0.625
Crane operator			9.00	1.125
Driller			7.00	0.875
Drill sharpener			6.00	0.75
Electrician		•	10.00	1.25
Engineer, hoisting			10.00	1.25
Engineer lasphalt plant			10.00	1.25
Finish machine operator		•	6.00	0.75
Form setter	•		6.00	0.75
Jackhammer man			7.00	0.875
Kettleman, asphalt or lead		,	6.00	0.75
Laborer, common			.5.00	0.625
Materialman			6.00	0.75
Pipelayer			6.00	0.75
Plumber		,	10.00	1.25
Powderman	; ;	•	6.00	0.75
Pumpman	,		6.00	0.75
Reinforcing steel worker			10.00	1.25
Road grader operator			6.00	0.75
Roller operator			10.00	1.25
Shovel operator, 1 yard and over		•	10.00 8.00	1.25
Shovel operator, less than 1 yard Shovel fireman and watchman		,	7.00	1.00 0.875
Shovel oiler			6.00	0.75
Teamster		•	5.00	0.625
Tractor operator, over 50 HP	•		10.00	1.25
Tractor operator, 50 HP and under			6.00	0.75
Time keeper			6.00	0.75
Trenching mmachine operator			10.00	1.25
Truck driver, 15,500 lbs and under			5.44	0.68
Truck driver, over 15,500 lbs			6.00	0.75
Watchman			5.00	0.625
Welder			11.00	1.375
Skilled labor not above listed		4	8.00	1.00

Legal holidays, including Sundays and Saturdays where crafts work a five day week, and other overtime when permitted by law, to be paid for at the rate of time and one half.

NOTICE IS HEREBY GIVEN, that on Tuesday, the 10th day of September, 1940, at 10:00 o'clock A.M., in the Council Chamber of the City Hall of said The City of San Diego, any and all persons having any objections to the proposed work or improvement, to the grade at which said work is to be done, or to the extent of the district to be assessed to pay the costs and expenses of said proposed work or improvement, may appear before said Council and show cause why said proposed improvement should not be carried out in accordance with this Resolution.

That the Clerk of said City be, and he is hereby directed to cause this Resolution of Intention to be published twice in the San Diego Union, a daily newspaper published and circulated in said City, and hereby designated for that purpose by the Council.

That the Clerk of said City be, and is hereby directed to mail notice of the adoption of this Resolution of Intention, postage prepaid, to all persons owning real property proposed to be assessed, whose names and addresses appear on the last equalized County Assessment Roll, at his address as shown upon such roll, and to any person, whether owner in fee or having a lien upon, or legal or equitable interest in any land within said proposed district, who has filed his name and address and the designation of the land in which he is interested with the Clerk of said City, all in the time, form and manner required by law.

The Clerk of said City shall, upon completion of the mailing of said notices, file with the City Council an affidavit setting forth time and manner of the compliance with the above requirements for mailing such notices.

That the City Engineer of said City shall, after the adoption of this Resolution of Intention, cause to be conspicuously posted along the line of said contemplated work or improvement, at not more than three hundred feet in distance apart, but not less than three in all, notices of the passage of this Resolution of Intention, and when the work to be done is only upon an entire crossing or intersection, or any part thereof, he shall cause such notices to be conspicuously posted in front of each quarter block or irregular block liable to be assessed, and when the work is chargeable upon a district, he shall cause such notices to be conspicuously posted upon all open streets within such district at not more than three hundred feet in distance apart on each street so posted; all in the time, form and manner required by law; and thereupon said City Engineer shall cause to be filed in the office

All of the herein proposed work shall be done in pursuance of an Act of the Legislature of the State of California, designated as the "Improvement Act of 1911," approved April 7, 1911, and amendments thereto.

of the City Clerk of said City, an affidavit showing the posting of said notices of improve

Passed and adopted by the said Council of the said City of San Diego, California, this 13th day of August, 1940, by the following vote, to-wit:

YEAS - Councilmen: Simpson, Weggenman, Housh, Fish, Knox, Flowers and Mayor Benbough NAYS - Councilmen: Mone

ABSENT-Councilmen: None

(SEAL)

ATTEST: P.J.BENBOUGH

Mayor of the City of San Diego, California

FRED W. SICK

City Clark of the City of San Diego. Californi

City Clerk of the City of San Diego, California
By AUGUST M. WADSTROM

I HEREBY CERTIFY that the above and foregoing resolution was passed by the Council of the said City of San Diego, at the time and by the vote, above stated.

FRED W. SICK

City Clerk of the City of San Diego, California
By AUGUST M. WADSTROM

(SEAL)

Deputy

RESOLUTION NO. 72038
DIRECTING NOTICE OF FILING OF ASSESSMENT AND OF THE TIME AND PLACE OF HEARING THEREOF

MONROE AVENUE AND MISSION AVENUE

RESOLVED, By the Council of The City of San Diego, California:

That the City Clerk of said City be, and he is hereby authorized and directed to give notice of the filing by the City Engineer of said City of his assessment No. 1702 made to cover the costs and expenses of the work done upon MONROE AVENUE AND MISSION AVENUE in said City, under Resolution of Intention No. 70876, adopted February 27th, 1940 by said Council and also of the time and the place, to be therein fixed by said Clerk, when all persons interested in said work or assessment will be heard by said Council, by posting, mailing and publishing such notice in manner and form required by law, requiring all persons interested therein and feeling aggrieved thereby, to file in writing their appeals therefrom, prior to the day fixed for said hearing. Such notice shall be published twice in the SAN DIEGO UNION, a newspaper published and circulated daily in said City and hereby designated for that purpose. The first publication of such notice shall be not less than fifteen (15) days before the time fixed for such hearing.

R E S O L U T I O N NO. 72039
DIRECTING NOTICE OF FILING OF ASSESSMENT AND OF THE TIME AND
PLACE OF HEARING THEREOF ALLEY IN BLOCK 1, CITY HEIGHTS ANNEX
NO. 1

RESOLVED, By the Council of The City of San Diego, California:

That the City Clerk of said City be, and he is hereby, authorized and directed to give notice of the filing by the City Engineer of said City of his assessment No. 1703 made to cover the costs and expenses of the work done upon The Alley in Block 1, City Heights Annex No. 1 in said City, under Resolution of Intention No. 70966, adopted March 12th, 1940, by said Council and also of the time and the place, to be therein fixed by said Clerk, when all persons interested in said work or assessment will be heard by said Council, by posting, mailing and publishing such notice in manner and form required by law, requiring all persons interested therein and feeling aggrieved thereby, to file in writing their appeals therefrom, prior to the day fixed for said hearing. Such notice shall be published twice in the SAN DIEGO UNION, a newspaper published and circulated daily in said City and hereby designated for that purpose. The first publication of such notice shall be not less than fifteen (15) days before the time fixed for such hearing.

RESOLUTION OF AWARD NO. 72040
Garrison Street and Evergreen Street

RESOLVED, that the Council of the City of San Diego, California, having in open session on the 6th day of August, 1940, opened, examined and publicly declared all sealed proposals or bids for the following work to be done and improvement to be made in said City, to-wit:

All the street work and improvement described in Resolution of Intention No.71582, adopted by the Council on June 11, 1940, and on file in the office of the City Clerk of said City for the grading, paving and otherwise improving of GARRISON STREET and EVERGREEN STREET in the City of San Diego, California, within the limits and as particularly described in said Resolution of Intention.

For a particular description of the work reference is hereby made to said Resolution of Intention.

The costs and expenses of said work and improvement are to be assessed upon the district which is more particularly described in said Resolution of Intention.

The said Council determined that serial bonds extending over a period ending nine years from the second day of January next succeeding the fifteenth day of the next October following their date, bearing interest at the rate of six per cent. per annum, shall be issued to represent assessments of twenty-five dollars or more for the expenses of said work and improvement, as provided by the Improvement Act of 1911, and amendments thereto.

For further particulars, reference is hereby made to said Resolution of Intention. Said Council hereby rejects all of said proposals or bids, except the next herein mentioned, and hereby awards the contract for said work or improvement to the lowest, regular responsible bidder, to-wit: To V.R.DENNIS, an individual doing business under the firm name and style of V.R.DENNIS CONSTRUCTION COMPANY, at the prices named in his bid, for said work, on file in the office of the Clerk of said City of San Diego, to-wit:

Excavation, per cubic yard, Preparation of subgrade, per square foot, 0.0125 Pavement, per square foot 0.149 Surfacing of existing gutters, per square foot, 0.07 Sidewalk, per square foot, 0.16 sewer laterals, installed, EACH, 36.00 sewer laterals, installed, EACH, 40.00 3/4" water services, installed, EACH, 14.00 The removal of existing culverts and wingwalls, as shown on the plans, complete for the total sum of, \$240.00

The City Clerk of said City is hereby directed to cause a notice of this award to be published twice in the SAN DIEGO UNION, a daily newspaper published and circulated in said City, and hereby designated for that purpose by said Council.

said City, and hereby designated for that purpose by said Council.

Passed and adopted by the said Council of the said City of San Diego, California, this 13th day of August, 1940, by the following vote, to-wit:

YEAS - Councilmen: Simpson, Weggenman, Housh, Fish, Knox, Flowers and Mayor Benbough

NAYS - Councilmen: None ABSENT-Councilmen: None

(SEAL)

ATTEST: P.J.BENBOUGH
Mayor of the Gity of San Diego, California
FRED W. SICK

City Clerk of the City of San Diego, California
By AUGUST M. WADSTROM

I HEREBY CERTIFY that the above and foregoing resolution was passed by the Council of the said City of San Diego, at the time and by the vote, above stated.

(SEAL)

City Clerk of the City of San Diego, California By AUGUST M. WADSTROM

FRED W. SICK

Deputy

RESOLUTION OF AWARD NO. 72041 Strandway

RESOLVED, that the Council of the City of San Diego, California, having in open

```
session on the 6th day of August, 1940, opened, examined and publicly declared all sealed
proposals or bids for the following work to be done and improvement to be made in said City,
to-wit:
```

All the street work and improvement described in Resolution of Intention No.71483, adopted by the Council on May 28, 1940, and on file in the office of the City Clerk of said City for the grading, paving and otherwise improving of STRANDWAY, in the City of San Diego, California, within the limits and as particularly described in said Resolution of Intention. For a particular description of the work reference is hereby made to said Resolution of Intention.

The costs and expenses of said work and improvement are to be assessed upon the

district which is more particularly described in said Resolution of Intention.

The said Council determined that serial bonds extending over a period ending nine years from the second day of January next succeeding the fifteenth day of the next October following their date, bearing interest at the rate of six per cent. per annum, shall be issued to represent assessments of twenty-five dollars or more for the expenses of said work and improvement, as provided by the Improvement Act of 1911, and amendments thereto.

For further particulars, reference is hereby made to said Resolution of Intention. Said Council hereby rejects all of said proposals or bids, except the next herein mentioned, and hereby awards the contract for said work or improvement to the lowest, regular responsible bidder, to-wit: To WALTER H. BARBER, at the prices named in his bid, for said work, on file in the office of the Clerk of said City of San Diego, to-wit:

> Excavation, per cubic yard Preparation of subgrade, per square foot, 0.01 4" sewer laterals, installed, each 6" sewer laterals installed. 0.148 Pavement, per square foot, \$12.50 sewer laterals, installed, each \$13.00 3/4" water services, installed, each \$10.00

The City Clerk of said City is hereby directed to cause a notice of this award to be published twice in the SAN DIEGO UNION, a daily newspaper published and circulated in

said City, and hereby designated for that purpose by said Council. Passed and adopted by the said Council of the said City of San Diego, California,

this 13th day of August, 1940, by the following vote, to-wit: YEAS - Councilmen: Simpson, Weggenman, Housh, Fish, Knox, Flowers and Mayor Benbough

NAYS - Councilmen: None ABSENT-Councilmen: None

(SEAL)

ATTEST: P.J.BENBOUGH Mayor of the City of San Diego, California FRED W. SICK City Clerk of the City of San Diego, California By AUGUST M. WADSTROM

Deputy I HEREBY CERTIFY that the above and foregoing resolution was passed by the Council of the said City of San Diego, at the time and by the vote, above stated.

(SEAL)

FRED W. SICK City Clerk of the City of San Diego, California By AUGUST M. WADSTROM

Deputy

RESOLUTION OF AWARD NO. 72042 UNIVERSITY AVENUE LIGHTING DISTRICT NO. 1

RESOLVED, that the Council of the City of San Diego, California, having in open session on the 6th day of August, 1940, opened, examined and publicly declared all sealed

proposals or bids offered for doing the following work, to-wit:

The furnishing of electric current for the lighting of the ornamental street
lights located on the following streets, in the City of San Diego, California, to-wit:

UNIVERSITY AVENUE, between the northerly prolongation of the east line of Texas Street and the southerly prolongation of the east line of the Alley in Block 209, University Heights; and

30TH STREET, between Lincoln Avenue and Wightman Street.

Such furnishing of electric current shall be for a period of one year from and including August 7, 1940, to-wit, to and including August 6, 1941.

All of said work shall be done strictly in accordance with the plans and specifications contained in the report of the City Engineer of said City, being document entitled, "Engineer's Report and Assessment for University Avenue Lighting District No. 1, May 27, 1940, in the office of the City Clerk of said City.

Said Council hereby rejects all of said proposals, or bids, except the next herein mentioned, and hereby awards the contract for said work to the lowest responsible bidder,

to-wit: SAN DIEGO CONSOLIDATED GAS & ELECTRIC COMPANY, at the prices specified in its bid To: for said work, on file in the office of the Clerk of said City of San Diego, to-wit: ONE THOUSAND NINETY-NINE and 20/100 DOLLARS (\$1,099.20).

And said Council does hereby require and fix the sum of TWO HUNDRED SEVENTY-FIVE DOLLARS (\$275.00) as the penal sum of the undertaking to be given for the faithful performance of \sim

the contract for the doing of said work. The Clerk of said City of San Diego is hereby directed to serve written notice upon the said San Diego Consolidated Gas & Electric Company, the bidder depositing the said lowest responsible bid, that the contract has been awarded to said bidder, for the doing of said work.

AND BE IT FURTHER RESOLVED, that a majority of the members of the Council of said City of San Diego be, and they are, authorized and directed to enter into said contract with said San Diego Consolidated Gas & Electric Company on behalf of said City of San Diego.

Passed and adopted by the said Council of the said City of San Diego, California, this 13th day of August, 1940, by the following vote, to-wit:

YEAS - Councilmen: Simpson, Weggenman, Housh, Fish, Knox, Flowers and Mayor Benbough

NAYS - Councilmen: None

ABSENT-Councilmen: None

ATTEST: P.J.BENBOUGH

Mayor of the City of San Diego, California FRED W. SICK

City Clerk of the City of San Diego, California By AUGUST M. WADSTROM

Deputy I HEREBY CERTIFY that the above and foregoing resolution was passed by the Council of the said City of San Diego, at the time and by the vote, above stated. FRED W. SICK

City Clerk of the City of San Diego, California By AUGUST M. WADSTROM

(SEAL)

(SEAL)

Deputy

```
RESOLUTION OF AWARD NO. 72043
```

University Avenue Lighting District No. 3

RESOLVED, that the Council of the City of San Diego, California, having in open session on the 6th day of August, 1940, opened, examined and publicly declared all sealed proposals or bids offered for doing the following work, to-wit:

The furnishing of electric current for the lighting of the ornamental street lights located on the following streets, in the City of San Diego, California, to-wit:

UNIVERSITY AVENUE, between Boundary Street and Euclid Avenue; 34TH STREET, between the westerly prolongation of the north line of University Avenue and the westerly prolongation of the south line of Lot 4, Block 192, Amended Map of City Heights; and

43RD STREET, between the south line of University Avenue and a line parallel to

and distant 150 feet south of the south line of University Avenue.

Such furnishing of electric current shall be for a period of one year from and

including August 7, 1940, to-wit, to and including August 6, 1941.

All of said work shall be done strictly in accordance with the plans and specifications contained in the report of the City Engineer of said City, being document entitled, "Engineer's Report and Assessment for University Avenue Lighting District No. 3," filed May 27, 1940, in the office of the City Clerk of said City.

Said Council hereby rejects all of said proposals or bids, except the next herein mentioned, and hereby awards the contract for said work to the lowest responsible bidder,

to-wit:

To: SAN DIEGO CONSOLIDATED GAS & ELECTRIC COMPANY, at the prices specified in its bid for said work, on file in the office of the Clerk of said City of San Diego, to-wit: TWO THOUSAND THREE HUNDRED EIGHTY and 80/100 DOLLARS (\$2,380.80)

And said Council does hereby require and fix the sum of FIVE HUNDRED NINETY-SIX DOLLARS (\$596.00) as the penal sum of the undertaking to be given for the faithful perform-

ance of the contract for the doing of said work. The Clerk of said City of San Diego is hereby directed to serve notice upon the said San Diego Consolidated Gas & Electric Company, the bidder depositing the said lowest responsible bid, that the contract has been awarded to said bidder, for the doing of said

work. AND BE IT FURTHER RESOLVED, that a majority of the members of the Council of said City of San Diego be, and they are, authorized and directed to enter into said contract with said San Diego Consolidated Gas & Electric Company on behalf of said City of San Diego.

Passed and adopted by the said Council of the said City of San Diego, California,

this 13th day of August, 1940, by the following vote, to-wit:

YEAS - Councilmen: Simpson, Weggenman, Housh, Fish, Knox, Flowers and Mayor Benbough

NAYS - Councilmen: None ABSENT-Councilmen: None

(SEAL)

ATTEST: P.J.BENBOUGH Mayor of the City of San Diego, California FRED W. SICK City Clerk of the City of San Diego, California By AUGUST M. WADSTROM

I HEREBY CERTIFY that the above and foregoing resolution was passed by the Council of the said City of San Diego, at the time and by the vote, above stated.

(SEAL)

FRED W. SICK City Clerk of the City of San Diego, California By AUGUST M. WADSTROM

Deputy

RESOLUTION OF AWARD NO. 72044 Five Points Lighting District No. 1

RESOLVED, that the Council of the City of San Diego, California, having in open session on the 6th day of August, 1940, opened, examined and publicly declared all sealed proposals or bids offered for doing the following work, to-wit:

The furnishing of electric current for the lighting of the ornamental street

lights located on the following streets, in the City of San Diego, California, to-wit:

INDIA STREET, between Andrews Street and Chalmers Street;

KETTNER BOULEVARD, between Winder Street and Chalmers Street; CALIFORNIA STREET, between the southwesterly prolongation of the northwesterly line of Pringle Street and the southwesterly prolongation of the northwesterly line of Winder Street;

MOORE STREET, between Noell Street and California Street; HANCOCK STREET, between Harasthy Street and Chalmers Street; HARASTHY STREET, between Pacific Highway and California Street; ANDREWS STREET, between California Street and India Street; and WINDER STREET, between Hancock Street and Kettner Boulevard.

Such furnishing of electric current shall be for a period of one year from and

including August 5, 1940, to and including August 4, 1941.

All of said work shall be done strictly in accordance with the plans and specifications contained in the report of the City Engineer of said City, being document entitled, "Engineer's Report and Assessment for Five Points Lighting District No. 1," filed May 27,

1940, in the office of the City Clerk of said City.

Said Council hereby rejects all of said proposals or bids, except the next herein mentioned, and hereby awards the contract for said work to the lowest responsible bidder, To: SAN DIEGO CONSOLIDATED GAS & ELECTRIC COMPANY, at the prices specified in its bid for said work, on file in the office of the Clerk of said City of San Diego, to-wit: ONE THOUSAND ONE HUNDRED NINETY-EIGHT and 80/100 DOLLARS (\$1198.80)

And said Council does hereby require and fix the sum of THREE HUNDRED DOLLARS (\$300.00) as the penal sum of the undertaking to be given for the faithful performance of

the contract for the doing of said work.

The Clerk of said City of San Diego is hereby directed to serve written notice upon the said San Diego Consolidated Gas & Electric Company, the bidder depositing the said lowest responsible bid, that the contract has been awarded to said bidder, for the doing of said work.

AND BE IT FURTHER RESOLVED, that a majority of the members of the Council of said City of San Diego be, and they are, authorized and directed to enter into said contract with said San Diego Consolidated Gas & Electric Company on behalf of saidCity of San Diego.

Passed and adopted by the said Council of the said City of San Diego, California, this 13th day of August, 1940, by the following vote, to-wit: YEAS - Councilmen: Simpson, Weggenman, Housh, Fish, Knox, Flowers and Mayor Benbough

NAYS - Councilmen: None ABSENT-Councilmen: None (SEAL)

ATTEST: P.J.BENBOUGH
Mayor of the City of San Diego, California
FRED W. SICK

City Clerk of the City of San Diego, California By AUGUST M. WADSTROM

Deputy

I HEREBY CERTIFY that the above and foregoing resolution was passed by the Council of the said City of San Diego, at the time and by the vote, above stated.

(SEAL)

FRED W. SICK
City Clerk of the City of San Diego, California
By AUGUST M. WADSTROM

Deputy

RESOLUTION OF INTENTION NO. 72045
ADAMS AVENUE LIGHTING DISTRICT NUMBER ONE.

RESOLVED, that it is the intention of the Council of the City of San Diego, California, pursuant to the provisions of the "Lighting District Ordinance of 1938", to order the following work to be done and improvement to be made in said City, to-wit:

The furnishing of electric current for the lighting of the ornamental street lights located on ADAMS AVENUE between Boundary Street and 36th Street, in the City of San Diego, California; such furnishing of electric current shall be for a period of one year and including August 28, 1940, to-wit, to and including August 27, 1941.

Said work of improvement shall be done in all respects according to, at the places shown by, and of the materials provided for in the plans and specifications therefor to be hereafter prepared by the City Engineer of said City, and furnished to this Council, as hereinafter set forth.

That the exterior boundaries of the district in said City of San Diego to be benefited by said improvement, and to be assessed to pay the costs and expenses thereof, and to be known as the assessment district, are hereby specified as follows:

Beginning at a point on the easterly line of Boundary Street distant 25 feet northerly from the northerly line of Adams Avenue; thence easterly in a direct line to a point on the southwesterly line of Suncrest Drive distant 25 feet northwesterly from the northwesterly line of Adams Avenue; thence northeasterly in a direct line to the most westerly corner of Lot 6, Block A, Resubdivision of Villa Lots 1 to 11, Normal Heights; thence northeasterly along the northwesterly line of said Lot 6, to the most northerly corner thereof; thence southeasterly along the northeasterly line of said Lot 6, to the most easterly corner thereof; thence easterly on a direct line to the point of intersection of the southeasterly line of Mountain View Drive with a line parallel to and distant 25 feet north of the north line of Adams Avenue; thence east on a line parallel to and distant 25 feet north of the north line of Adams Avenue to the west line of 36th Street; thence south along the west line of 36th Street to a point distant 25 feet south of the south line of Adams Avenue; thence west along a line parallel to and distant 25 feet south of the south line of Adams Avenue to the west line of Iowa Street; thence southwesterly on a direct line to a point on the east line of 31st Street distant 25 feet south of the southeasterly line of Adams Avenue; thence southwesterly on a direct line to a point on the west line fo 31st Street distant 50 feet south of the southeasterly line of Adams Avenue; thence westerly on a direct line to a point on the easterly line of Boundary Street distant 50 feet southerly from the southerly line of Adams Avenue; thence northerly along the easterly line of Boundary Street to the point or place of beginning; excepting therefrom all public streets, roads, alleys, avenues and highways.

Said Council does hereby order that the entire amount of the costs and expenses

of said improvement shall be assessed upon the district above described.

That the proposed improvement is hereby referred to the City Engineer of said City, and said City Engineer is hereby directed to make and file, with the Clerk of said Council, a report, in writing, presenting the following:

1. Plans and specifications for the work required in order to make said improve-

ments;

2. An estimate of the cost of said improvement and of the incidental expenses in connection therewith;

3. A diagram showing the district referred to, and also the boundaries and dimensions of the respective subdivisions of the land within said district, each of which subdivisions shall be given a separate number in red ink upon said diagram.

4. A proposed assessment of the total amount of the costs and expenses of the proposed improvement upon the several subdivisions of land in said district in proportion to the estimated benefits to be received by such subdivisions, respectively, from said improvement. Said assessment shall refer to such subdivisions upon said diagram by the respective red ink numbers thereof, and shall show the names of the owners, if known, otherwise designating them as unknown. No mistake in the name of the owner of any parcel of land shall affect the validity of the assessment thereon.

5. BE IT FURTHER RESOLVED, that this Council by virtue of authority vested in it by provisions of "Lighting District Ordinance of 1938" does hereby determine to exercise the right, to the exclusion of all other bidders, to acquire in the name of the City of San Diego, California, at the sale for any delinquency arising from the non-payment of any assessment which shall be made and levied in these proceedings, any lien which shall accrue or any property which is required to be sold, under the provisions of said ordinance appertaining to said proceedings, for the non-payment of any such assessment or any delinquency incurred by the non-payment thereof.

6. That the Auditor and Comptroller of the City of San Diego, California, be, and he is hereby designated for the purpose and is hereby directed to attend at any sale of property to be made for any delinquency of any assessment to be made and levied in this proceeding and at such sale he is hereby empowered to bid in and acquire, in the name of the City of San Diego, California, to the exclusion of other bidders, all liens and delinquent

property at such delinquent sales.

This proceeding shall be designated as ADAMS AVENUE LIGHTING DISTRICT NUMBER ONE.

Passed and adopted by the said Council of the said City of San Diego, California,
this 13th day of August, 1940, by the following vote, to-wit:

YEAS - Councilmen: Simpson, Weggenman, Housh, Fish, Knox, Flowers and Mayor Benbough.

NAYS - Councilmen: None

ABSENT-Councilmen: None

(SEAL)

ATTEST: P.J.BENBOUGH
Mayor of the City of San Diego, California
FRED W. SICK
City Clerk of the City of San Diego, California
By AUGUST M. WADSTROM

Deputy I HEREBY CERTIFY that the above and foregoing resolution was passed by the Council of the said City of San Diego, at the time and by the vote, above stated.

(SEAL)

FRED W. SICK City Clerk of the City of San Diego, California By AUGUST M. WADSTROM Deputy

RESOLUTION OF INTENTION NO. 72046

Logan Avenue Lighting District Number One. RESOLVED, that it is the intention of the Council of the City of San Diego, California, pursuant to the provisions of the "Lighting District Ordinance of 1938" to

order the following work to be done and improvement to be made in said City, to-wit: The furnishing of electric current for the lighting of the ornamental street lights

located on the following streets in the City of San Diego, California, to-wit: LOGAN AVENUE between the northwesterly line of Evans Street and the easterly line

of 26th Street;

26TH STREET between the westerly prolongation of the southerly line of Marcy Avenue and the northerly line of National Avenue.

Such furnishing of electric current shall be for a period of one year from and including November 16, 1940, to-wit, to and including November 15, 1941.

Said work of improvement shall be done in all respects according to, at the places shown by, and of the materials provided for, in the plans and specifications therefor to be hereafter prepared by the City Engineer of said City, and furnished to this Council, as hereinafter set forth.

That the exterior boundaries of the district in said City of San Diego, to be benefited by said improvement, and to be assessed to pay the costs and expenses thereof, and to be known as the assessment district, are hereby specified as follows, to-wit:

Beginning at a point on the northwesterly line of Evans Street distant 140 feet southwesterly from the southwesterly line of Logan Avenue; thence southeasterly along a line parallel to and distant 140 feet southwesterly from the southwesterly line of Logan Avenue to the westerly line of 26th Street; thence southerly in a direct line to the most northerly corner of Lot 24, Block 144, San Diego Land and Town Company's Addition; thence southwesterly along the northwesterly line of said Lot 24, to the most westerly corner thereof; thence southeasterly and easterly along the northeasterly and northerly lines of National Avenue to a point distant 25 feet easterly from the easterly line of 26th Street; thence northerly along a line parallel to and distant 25 feet easterly from the easterly line of 26th Street to the southerly line of Marcy Avenue; thence northeasterly in a direct line to the most easterly corner of Lot 13, Block 174, San Diego Land and Town Company's Addition; thence Northwesterly along a line parallel to and distant 140 feet northeasterly from the northeasterly line of Logan Avenue to the northwesterly line of Evans Street; thence southwesterly along the northwesterly line of Evans Street to the point or place of beginning; excepting therefrom all public streets, avenues, roads, alleys and highways.

Said Council does hereby order that the entire amount of the costs and expenses

of said improvement shall be assessed upon the district above described.

That the proposed improvement is hereby referred to the City Engineer of said City, and said City Engineer is hereby directed to make and file, with the Clerk of said Council, a report, in writing, presenting the following:

ments;

2. An estimate of the cost of said improvement and of the incidental expenses in

1. Plans and specifications for the work required in order to make said improve-

connection therewith; 3. A diagram showing the district referred to, and also the boundaries and dimensions of the respective subdivisions of the land within said district, each of which sub-

divisions shall be given a separate number in red ink upon said diagram.

4. A proposed assessment of the total amount of the costs and expenses of the proposed improvement upon the several subdivisions of land in said district in proportion to the estimated benefits to be received by such subdivisions, respectively, from said improvement. Said assessment shall refer to such subdivisions upon said diagram by the respective red ink numbers thereof, and shall show the names of the owners, if known, otherwise designating them as unknown. No mistake in the name of the owner of any parcel of land shall affect the validity of the assessment thereon.

5. BE IT FURTHER RESOLVED, that this Council by virtue of authority vested in it by provisions of "Lighting District Ordinance of 1938" does hereby determine to exercise the right, to the exclusion of all other bidders, to acquire in the name of the City of San Diego, California, at the sale for any delinquency arising from the non-payment of any assessment which shall be made and levied in these proceedings, any lien which shall accrue, or any property which is required to be sold, under the provisions of said ordinance appertaining to said proceedings, for the non-payment of any such assessment or any delinquency incurred by the non-payment thereof.

6. That the Auditor and Comptroller of the City of San Diego, California, be, and he is hereby designated for the purpose and is hereby directed to attend at any sale of property to be made for any delinquency of any assessment to be made and levied in this proceeding and at such sale he is hereby empowered to bid in and acquire, in the name of the City of San Diego, California, to the exclusion of other bidders, all liens and delin-

quent property at such delinquent sales.

This proceeding shall be designated as Logan Avenue Lighting District Number One. Passed and adopted by the said Council of the said City of San Diego, California, this 13th day of August, 1940, by the following vote, to-wit: YEAS - Councilmen: Simpson, Weggenman, Housh, Fish, Knox, Flowers and Mayor Benbough NAYS - Councilmen: None

ABSENT-Councilmen: None

(SEAL)

ATTEST: P.J.BENBOUGH Mayor of the City of San Diego, California FRED W. SICK City Clerk of the City of San Diego, California

By AUGUST M. WADSTROM

Deputy I HEREBY CERTIFY that the above and foregoing resolution was passed by the Council of the said City of San Diego, at the time and by the vote, above stated.

(SEAL)

FRED W. SICK City Clerk of the City of San Diego, California By AUGUST M. WADSTROM

Deputy

RESOLUTION NO. 72047 (Void - see next page) BE IT RESOLVED by the Council of the City of San Diego, as follows: That the City Engineer is hereby directed to furnish the Council with a diagram of the property affected and benefited by the work and improvement on The Alley in Block 133, University Heights and portion of Tyler Avenue, as particularly described in Resolution of Intention No. 71005 and to be assessed to pay the expenses thereof.

RESOLUTION NO. 72048 (Void - see below)
BE IT RESOLVED by the Council of the City of San Diego, as follows:
That the City Engineer is hereby directed to furnish the Council with a diagram of the property affected and benefited by the work and improvement on ORANGE AVENUE as particularly described in Resolution of Intention No. 71163 and to be assessed to pay the expenses thereof.

RESOLUTION NO. 72049

BE IT RESOLVED by the Council of the City of San Diego, as follows:
That the bills submitted by the American Legion Convention Committee, in the sum of \$396.81, covering portion of expenses incurred in connection with the American Legion Convention, Department of California, being held in the City of San Diego, as approved by the Advertising Control Committee of the City under Date of August 12th, 1940, be, and the said bills are hereby approved for payment; and

BE IT FURTHER RESOLVED that a requisition be, and it is hereby authorized to be drawn on the allocation set up for this purpose in the Advertising and Publicity Fund of the

City of San Diego for the fiscal year 1940-41, for said amount.

I HEREBY CERTIFY that the above and foregoing is a full, true and correct copy of Resolutions Nos. 72015 to 72049 inclusive of the Resolutions of the City of San Diego, California, as passed and adopted by the Council of said City on the 13th day of August, 1940 FRED W. SICK

City Clerk of the City of San Diego, California

By Helen in Willia Deputy

RESOLUTION NO. 72050

BE IT RESOLVED by the Council of the City of San Diego, as follows:

James S. W. Barber is hereby appointed Auditor and Comptroller of the City of San Diego, to fill the vacancy created by the resignation of G.F.Waterbury.

R E S O L U T I O N NO. 72051

BE IT RESOLVED by the Council of the City of San Diego, as follows:
The City Manager is hereby authorized and directed to send a letter to the Board of Supervisors, immediately setting out the details of a bill submitted to the County of San Diego covering the County's share of the expense of President Franklin D. Roosevelt's visit to San Diego on July 16, 1938.

I HEREBY CERTIFY that the above and foregoing is a full, true and correct copy of Resolutions Nos. 72050 to 72051 inclusive of the Resolutions of the City of San Diego, California, as passed and adopted by the Council of said City on the 15th day of August, 1940 FRED W. SICK

City Clerk of the City of San Diego, California

By Helen in Willia Deputy

RESOLUTION NO. 72047

BE IT RESOLVED By the Council of the City of San Diego, as follows:
That the Diagram of the property affected or benefited by the work of improvement to be done on the Alley in Block 133, University Heights and a portion of Tyler Avenue, in said City of San Diego, as described in Resolution of Intention No. 71005, and to be assessed to pay the expenses thereof, which said diagram has been made by the City Engineer of The City of San Diego, California, pursuant to directions from this Council, and which said diagram is dated August 6th, 1940, be and the same is hereby approved.

And the Clerk of said City is directed at the same time of this approval, to

certify the fact and date thereof, and to immediately deliver said diagram so certified to

the City Engineer of said City.

RESOLUTION NO. 72048

BE IT RESOLVED By the Council of the City of San Diego, as follows:

That the Diagram of the property affected or benefited by the work of improvement to be done on ORANGE AVENUE in said City of San Diego, as described in Resolution of Intention No. 71163, and to be assessed to pay the expenses the reof, which said diagram has been made by the City Engineer of The City of San Diego, California, pursuant to directions from this Council, and which said diagram is dated August 9th, 1940, be, and the same is hereby approved.

And the Clerk of said City is directed at the same time of this approval, to certify the fact and date thereof, and to immediately deliver said diagram so certified to the

City Engineer of said City.

RESOLUTION NO. 72052

CONFIRMING THE CITY ENGINEER"S ASSESSMENT NO. 1700 for work upon the Alley in Block F, McFadden & Buxton's North Park and Alley in Block 33, Park Villas in the City of San Diego, California, under Resolution of Intention No. 71062.

Notice of the time and place fixed for the hearing of appeals in the matter of Assessment No. 1700, made by the City Engineer of said City to cover the cost and expenses of the work done upon the Alley in Block F, McFadden & Buxton's North Park and Alley in Block 33, Park Villas in said City, under Resolution of Intention No. 71062, adopted by the Council on the 26th day of March, 1940, having been duly given and made in the manner required by law, and the legal time for filing such appeals and the time fixed for hearing thereon having passed and elapsed, and no appeals in the matter of said assessment having been filed, and the Council being satisfied with the correctness of said assessment; NOW, THEREFORE,

BE IT RESOLVED by the Council of The City of San Diego, that the said Assessment No. 1700 of the said City Engineer made to cover the cost and expenses of the work done upon the Alley in Block F, McFadden & Buxton's North Park and Alley in Block 33, Park Villas within the limits as described in said Resolution of Intention No. 71062, be, and the same is hereby approved and confirmed, and the City Engineer is hereby authorized to attach his warrant thereto and record the same in the manner and form required by law. Said warrant shall bear date of this order.

R E S O L U T I O N NO. 72053

BE IT RESOLVED by the Council of the City of San Diego, as follows:

The City Attorney is hereby authorized and directed to prepare and submit to the Council an ordinance requiring the Planning Commission to pass upon the exterior design of all new buildings in Mission Valley, as outlined in Document No. 319028.

RESOLUTION NO. 72054

BE IT RESOLVED by the Council of the City of San Diego, as follows:

The City Attorney is hereby authorized and directed to prepare an ordinance rezoning portion of Mission Valley into RIA zone as recommended by the City Planning Engineer under Document No. 319029.

R E S O L U T I O N NO. 72055

BE IT RESOLVED by the Council of the City of San Diego, as follows:

Permission is hereby granted to J.E.Dodd, 737 - 18th Street, to erect a residence and garage on Villa Lot 378 Valle Vista Terrace, not closer to the front property line on Panorama Drive than eleven feet.

The provisions of Setback Ordinance No. 12321 are hereby suspended on the property

The provisions of Setback Ordinance No. 12321 are hereby suspended on the property mentioned above.

R E S O L U T I O N NO. 72056

BE IT RESOLVED by the Council of the City of San Diego, as follows:

An extension of not to exceed ninety days is hereby granted to First Church of Christ Scientist, from August 20, 1940, in which to start a Sunday School building on Lot I Block 278 Horton's Addition, as granted by Resolution No. 71425, adopted May 21, 1940.

R E S O L U T I O N NO. 72057

BE IT RESOLVED by the Council of the City of San Diego, as follows:

Permission is hereby granted to J. Lyon to erect one residence on the unnumbered block of La Playa, on a parcel containing 5,000 square feet, on the following described property; said residence to face Qualtrough Street:

Beginning at a point on the northerly line of Qualtrough Street distant 63.32 feet westerly from the southeasterly corner of said block; thence westerly along said northerly line of Qualtrough Street 50.00 feet to a point which is the southeasterly corner of land conveyed to Dort; thence northerly parallel to the easterly line of said block 100.00 feet to a point; thence easterly parallel to the southerly line of said block 50.00 feet to a point; thence southerly parallel to the easterly line of said block 100.00 feet to the point of beginning.

Variance to the restrictions of Ordinance No. 32 New Series be and it is hereby granted on the property mentioned above.

Resolution No. 71848, adopted by the Council of said City on July 23, 1940, be and it is hereby rescinded.

RESOLVED by the Council of the City of San Diego, as follows:
The petition of Rev. Eldora Gillis and Rev. Geo. J. Matthews, 549 - 12th Avenue for permission to erect and operate a tent for religious services on Lots 30 and 31 of Belmont Add., Block A, in Euclid Avenue near El Cajon Blvd. for a period of ninety days beginning August 24, 1940, and for permission to use open type wiring in said tent, be, and it is hereby denied.

R E S O L U T I O N NO. 72059

BE IT RESOLVED by the Council of the City of San Diego, as follows:

Permission is hereby granted to D.M.Denton, 4570 Pacific Highway, to grade a portion of Dorcas Street by private contract, at his own expense, to the official grade and in accordance with plat prepared by the City Engineer, attached to petition bearing Document No. 322227.

R E S O L U T I O N NO. 72060

BE IT RESOLVED by the Council of the City of San Diego, as follows:

The interested City departments are hereby authorized and directed to accept the amounts shown below for delinquent street improvement bonds held in Mount Hope Cemetery Fund, as recommended by the City Funds Commission, under Document No. 322340:

1. Bond 29, Series 1464; Lot 5, Block 46, Normal Heights - amount offered by Frank Faust \$145.66

2. Bonds 134 and 135, Series 1219; Lots 43 and 44, Block 42, W.P.Herberts - amount offered by Virgil S. Kipp \$100.00.

RESOLUTION NO. 72061

BE IT RESOLVED by the Council of the City of San Diego, as follows:
The San Diego Consolidated Gas and Electric Company is hereby authorized and directed to install one 400 c.p. street light at the intersection of Monroe Avenue and Mission Avenue.

RESOLUTION OF INTENTION NO. 72062 PACIFIC HIGHWAY LIGHTING DISTRICT NUMBER ONE

RESOLVED, that it is the intention of the Council of the City of San Diego, California pursuant to the provisions of the "Lighting District Ordinance of 1938", to order the following work to be done and improvement to be made in said City, to-wit:

The furnishing of electric current for the lighting of the ornamental street lights located on the following streets, in the City of San Diego, California, to-wit:

PACIFIC HIGHWAY between the northerly line of Broadway and the southerly line of

Harasthy Street.

Such furnishing of electric current shall be for a period of one year from and

including November 5, 1940, to-wit, to and including November 4, 1941.

Said work of improvement shall be done in all respects according to, at the places shown by, and of the materials provided for, in the plans and specifications therefor to be hereafter prepared by the City Engineer of said City, and furnished to this Council, as hereinafter set forth.

That the exterior boundaries of the district in said City of San Diego to be benefited by said improvement, and to be assessed to pay the costs and expenses thereof, and to be

known as the assessment district, are hereby specified as follows, to-wit:

Beginning at a point on the Northerly line of Broadway distant 50.00 feet westerly from the westerly line of Pacific Highway; thence northerly and northwesterly along a line parallel to and distant 50.00 feet westerly and southwesterly from the westerly and southwesterly lines of Pacific Highway to an intersection with the southwesterly prolongation of the northwesterly line of Bean Street; thence northeasterly along the southwesterly prolong ation of the northwesterly line of Bean Street and the northwesterly line of Bean Street to an intersection with the Mean High Tide Line of the Bay of San Diego; thence northwesterly along the Mean High Tide Line of the Bay of San Diego to an intersection with a line parallel to and distant 100.00 feet southwesterly from the southwesterly line of Pacific Highway; thence northwesterly along a line parallel to and distant 100.00 feet southwesterly from the southwesterly line of Pacific Highway to an intersection with the southwesterly line of Harasthy Street; thence northeasterly along the southeasterly line of Harasthy Street to an intersection with a line parallel to and distant 100.00 feet northeasterly from the northeasterly line of Pacific Highway; thence southeasterly along said line parallel to and distant 100.00 feet northeasterly from the northeasterly line of Pacific Highway to the northerly corner of Lot 1, Block 257, Middletown; thence southeaster y along the northeasterly line of Lots 1 to 6, inclusive, Block 257, Middletown, to the northeasterly corner of said Lot 6; thence southeasterly in a direct line to the northerly corner of Lot 1, Block 258, Middletown; thence southeasterly along the northeasterly line of Lots 1 to 7, inclusive, Block 258, Middletown, to the most easterly corner of said Lot 7; thence southwesterly along the southeasterly line of said Lot 7 to an intersection with the Mean High Tide Line of the Bay of San Diego; thence southeasterly along the Mean High Tide Line of the Bay of San Diego to an intersection with the northwesterly line of Lot 3, Block 275, Middletown; thence northeasterly along the northwesterly line of said Lot 3, to the most northerly corner thereof; thence southeasterly along the mortheasterly line of Lots 3 to 6, inclusive, Block 275, Middletown to the most easterly corner of said Lot 6; thence southeasterly in a direct line to the most northerly corner of Lot 1, Block 276, Middletown; thence southeasterly along the northeasterly line of Lots 1 to 6, inclusive, Block 276, Middletown, to the most easterly corner of said Lot 6; thence southeasterly in a direct line to the most northerly corner of Lot 1, Block 279, Middletown; thence southeasterly along the northeasterly line of Lots 1 to 3, inclusive, Block 279, Middletown, to the most easterly corner of said Lot'3; thence southwesterly along the southeasterly line offisaid Lot 3 to an intersection with the Mean High Tide Line of the Bay of San Diego; thence southeasterly along the Mean High Tide Line of the Bay of San Diego to an intersection with the northwesterly line of Lot 3, Block 283, Middletown; thence northeasterly along the northwesterly line of said Lot 3, to the most northerly corner of said Lot 3; thence southeasterly along the northeasterly line of Lots 3 to 6, inclusive, Block 283, Middletown, to the most easterly corner of said Lot 6; thence southeasterly in a direct line to the northeasterly corner of Lot 1, Block 284, Middletown, thence southeasterly along the northeasterly line of Lots 1 to 9, inclusive, Block 284, Middletown, to the south easterly corner of said Lot 9; thence southerly in a direct line to the northeasterly corner of Lot 1, Block 287, Middletown, thence southeasterly and southerly along the northeasterly and easterly lines of Lots 1: to 9, inclusive, Block 287, Middletown, to the southeasterly corner of said Lot 9; thence southerly in a direct line to the northeasterly corner of Lot 1, Block 288, Middletown; thence southerly along the easterly line of Lots 1 to 6, inclusive, Block 288, Middletown, to the southeasterly corner of said Lot 6; thence southerly in a direct line to a point on the northerly line of Block 291, Middletown, distant 100.00 feet easterly from the easterly line of Pacific Highway; thence southerly along a line parallel to and distant 100.00 feet easterly from the easterly line of Pacific Highway to an intersection with the northerly line of Broadway; thence westerly along the northerly line of Broadway to the point of beginning; excepting therefrom all public streets, roads, alleys, avenues and highways.

Said Council does hereby order that the entire amount of the costs and expenses of

said improvement shall be assessed upon the district above described.

That the proposed improvement is hereby referred to the City Engineer of said City, and said City Engineer is hereby directed to make and file, with the Clerk of said Council, a report, in writing, presenting the following:

1. Plans and specifications for the work required in order to make said improvements 2. An estimate of the cost of said improvement and of the incidental expenses in connection therewith:

3. A diagram showing the district referred to, and also the boundaries and dimensions of the respective subdivisions of the land within said district, each of which subdivisions

shall be given a separate number in red ink upon said diagram.

4. A proposed assessment of the total amount of the costs and expenses of the proposed improvement upon the several subdivisions of land in said district in proportion to the estimated benefits to be received by such subdivisions, respectively, from said improvement. Said assessment shall refer to such subdivisions upon said diagram by the respective red ink numbers thereof, and shall show the names of the owners, if known, otherwise designating them as unknown. No mistake in the name of the owner of any parcel of land shall affect the validity of the assessment thereon.

5. BE IT FURTHER RESOLVED, that this Council by virtue of authority vested in it by provisions of "Lighting DistrictsOrdinance of 1938" does hereby determine to exercise the right, to the exclusion of all other bidders, to acquire in the name of the City of San Diego, California, at the sale for any delinquency arising from the non-payment of any

assessment which shall be made and levied in these proceedings, any lien which shall accrue, or any property which is required to be sold, under the provisions of said ordinance appertaining to said proceedings, for the non-payment of any such assessment or

any delinquency incurred by the non-payment thereof.

6. That the Auditor and Comptroller of the City of San Diego, California, be, and he is hereby designated for the purpose and is hereby directed to attend at any sale of property to be made for any delinquency of any assessment to be made and levied in this proceeding and at such sale he is hereby empowered to bid in and acquire, in the name of the City of San Diego, California, to the exclusion of other bidders, all liens and delinquent property at such delinquent sales.

This proceeding shall be designated as Pacific Highway Lighting District Number One Passed and adopted by the said Council of the said City of San Diego, California, this 20th day of August, 1940, by the following vote, to-wit:

YEAS - Councilmen: Simpson, Weggenman, Housh, Fish, Knox, Flowers and Mayor Benbough NAYS - Councilmen: None

ABSENT-Councilmen: None

(SEAL)

ATTEST: P.J.BENBOUGH Mayor of the City of San Diego, California FRED W. SICK City Clerk of the City of San Diego, California By AUGUST M. WADSTROM

I HEREBY CERTIFY that the above and foregoing resolution was passed by the Council of the said City of San Diego, at the time and by the vote, above stated.

(SEAL)

FRED W. SICK City Clerk of the City of San Diego, California
By AUGUST M. WADSTROM

Deputy

RESOLUTION NO. 72063

WHEREAS, pursuant to the due and proper publication of notice inviting bids for the construction of the Upas Street Pipeline Extension, in the City of San Diego, California, four (4) sealed bids were filed in the office of the City Clerk prior to ten o'clock A.M., August 13, 1940, as required by said notice; and

WHEREAS, at the hour of ten o'clock A.M. on said day, the City Council of The City of San Diego, having convened in regular meeting, said bids were opened and publicly read, to-wit: the bids of H.H.Peterson, B.G.Carroll and H.L.Foster, Williams & Van Valkenburgh, Inc., and V.R.Dennis Construction Company, and thereupon referred to the Hydraulic Engineer of said City for checking and report; NOW, THEREFORE,

BE IT RESOLVED, By the Council of The City of San Diego, as follows: That the bid submitted by H.H.Peterson, for the construction of the Upas Street Pipeline Extension, in the City of San Diego, California, filed with the City Clerk on August 13, 1940, and bearing Document No. 322353, be, and the same is hereby declared the lowest bid received, and that the said H.H.Peterson is the lowest, responsible and reliable

BE IT FURTHER RESOLVED, that this Council hereby rejects all bids received for doing said work, except that next herein mentioned, and hereby awards the contract of the said work to the lowest responsible and releable bidder, to-wit: H.H.Peterson, at the price named in his bid for doing said work, which bid is on file in the office of the City Clerk of The City of San Diego, and bears Document No. 322353, and which said price is the sum of \$45,208.25.

BE IT FURTHER RESOLVED, that a majority of the members of this Council be, and they are hereby authorized to execute for and on behalf of The City of San Diego the contract with the said H.H.Peterson for the doing of said work, upon the execution by the said H.H.Peterson of said contract, and upon the execution, delivery, filing and approval of

the bonds required thereunder. Passed and adopted by the said Council of the said City of San Diego, California, this 20th day of August, 1940, by the following vote, to-wit: YEAS - Councilmen: Simpson, Weggenman, Housh, Fish, Knox, Flowers and Mayor Benbough

NAYS - Councilmen: None ABSENT-Councilmen: None

(SEAL)

ATTEST: P.J.BENBOUGH Mayor of the City of San Diego, California FRED W. SICK City Clerk of the City of San Diego, California By AUGUST M. WADSTROM

I HEREBY CERTIFY that the above and foregoing resolution was passed by the Council of the said City of San Diego, at the time and by the vote, above stated. FRED W. SICK

(SEAL)

Clerk of the City of San Diego, California By AUGUST M. WADSTROM

Deputy

RESOLUTION NO. 72064

BE IT RESOLVED by the Council of the City of San Diego, as follows: The communication from the City Manager, under date of August 20, 1940, recommending the placing on the November 5, 1940 election of propositions for \$4,300,000.00 for improvement of the municipal water system and construction of San Vicente Project, is hereby referred to a committee consisting of the City Manager, the City Attorney, the Hydraulic Engineer, the Water Commission, to work out a proposal for the submission of such a project.

RESOLUTION NO. 72065

BE IT RESOLVED by the Council of the City of San Diego, as follows: That the City Manager be, and he is hereby authorized and empowered to make and execute on behalf of The City of San Diego, that certain agreement for assignment of relief workers, dated July 15, 1940, between The City of San Diego and State Relief Administration for the employment of laborers for work in connection with the maintenance of the zoological exhibits in Balboa Park, between the 20th day of July, 1940, and the 31st day of March 1941, for not more than a total of 20 man-hours of work per day, at the rate of fifty cents (50¢) per man-hour; provided, that under no circumstances shall The City of San Diego be required to pay to the Administration more than the sum of \$40.00 in any thirty-day period during the term of said agreement, which agreement contemplates the maximum payment by said City to the Administration not to exceed the sum of \$360.00 during the entire period of said agreement; the work under said agreement to be performed under the supervision of Milton Leeper.

RESOLUTION NO. 72066

41st Street and Broadway

BE IT RESOLVED, by the Council of the City of San Diego, as follows: That the plans, drawings, typical cross-sections, profiles and specifications for the improvement of 41st Street, between the south line of Hilltop Drive and the south line of Broadway; and Broadway, between the west line of 41st Street and the west line of 42nd Street, in said City, as prepared by the City Engineer of The City of San Diego and filed in the office of the City Clerk of said City on July 23, 1940, under Document No. 321924, be, and the same are hereby approved and adopted as the official plans, drawings, typical cross-sections, profiles and specifications for said work and improvement.

BE IT FURTHER RESOLVED, that that certain Plat No. 1794, showing the exterior boundaries of the district to be included in the assessment for the work and improvement upon the said streets hereinabove mentioned, be, and the same is hereby approved; and the City Clerk of said City is hereby directed to file said plat in the office of the City

Engineer of said City.

RESOLUTION NO. 72067 Arthur Avenue

BE IT RESOLVED, by the Council of the City of San, as follows:

That the plans, drawings, typical cross-sections, profiles and specifications for the grading, paving and otherwise improving of Arthur Avenue, in said City, between the easterly line of North Mountain View Drive and the west line of 35th Street, as prepared by the City Engineer of The City of San Diego and filed in the office of the City Clerk of said City, on July 23, 1940, under Document No. 321923, be, and the same are hereby approved and adopted as the official plans, drawings, typical cross-sections, profiles and specifical tions for said work and improvement.

BE IT FURTHER RESOLVED, that that certain Plat No. 1795, showing the exterior boundaries of the district to be included in the assessment for the work and improvement upon the said street hereinabove mentioned, be, and the same is hereby approved; and the City Clerk of said City is hereby directed to file said plat in the office of the City

Engineer of said City.

RESOLUTION OF AWARD NO. 72068

Mission Beach Lighting District No. 2

RESOLVED, that the Council of the City of San Diego, California, having in open session on the 13th day of August, 1940, opened, examined and publicly declared all sealed

proposals or bids offered for doing the following work, to-wit:

The furnishing of electric current for the lighting of the street lamps on mast arms attached to the poles located in Mission Boulevard, between the southerly extremity of said Mission Boulevard and the southerly line of San Fernando Place, in Mission Beach, in the City of San Diego, California, together with the maintenance of said mast arms, wires and lamps on said Mission Boulevard, between the limits gabove mentioned. Such furnishing of electric current and such maintenance of appliances shall be for a period of one year from and including August 17, 1940, to-wit, to and including August 16, 1941.

All of said work shall be done strictly in accordance with the plans and specifications contained in the report of the City Engineer of said City, being document entitled, "Engineer's Report and Assessment for Mission Beach Lighting District No. 2," filed May 29,

1940, in the office of the City Clerk of said City.

Said Council hereby rejects all of said proposals or bids, except the next herein mentioned, and hereby awards the contract for said work to the lowest responsible bidder, to-wit: To: SAN DIEGO CONSOLIDATED GAS & ELECTRIC COMPANY, at the prices specified in its bid for said work, on file in the office of the Clerk of said City of San Diego, to-wit: ONE THOUSAND TWO HUNDRED FORTY-THREE and 20/100 DOLLARS (\$1243.20).

And said Council does hereby require and fix the sum of THREE HUNDRED ELEVEN DOLLARS (\$300.00) as the penal sum of the undertaking to be given for the faithful performance of

the contract for the doing of said work.

The Clerk of said City of San Diego is hereby directed to serve written notice upon the said San Diego Consolidated Gas & Electric Company, the bidder depositing the said lowest responsible bid, that the contract has been awarded to said bidder, for the doing of said work.

AND BE IT FURTHER RESOLVED, that a majority of the members of the Council of said City of San Diego be, and they are, authorized and directed to enter into said contract with said San Diego Consolidated Gas & Electric Company on behalf of said City of San Diego.

Passed and adopted by the said Council of the said City of San Diego, California, this 20th day of August, 1940, by the following vote, to-wit:

YEAS - Councilmen: Simpson, Weggenman, Housh, Fish, Knox, Flowers and Mayor Benbough

NAYS - Councilmen: None

ABSENT-Councilmen: None

(SEAL)

Mayor of the City of San Diego, California FRED W. SICK

City Clerk of the City of San Diego, California By AUGUST M. WADSTROM

Deputy

I HEREBY CERTIFY that the above and foregoing resolution was passed by the Council of the said City of San Diego, at the time and by the vote, above stated.

(SEAL)

FRED W. SICK City Clerk of the City of San Diego, California By AUGUST M. WADSTROM

Deputy ·

RESOLUTION OF AWARD NO. 72069

Ocean Beach Lighting District No. 1 RESOLVED, that the Council of the City of San Diego, California, having in open

session on the 13th day of August, 1940, opened, examined and publicly declared all sealed proposals or bids offered for doing the following work, to-wit:

The furnishing of electric current for the lighting of the ornamental street lights located on the following streets, in the City of San Diego, California, to-wit:

ABBOTT STREET, between Newport Avenue and West Point Loma Boulevard; NEWPORT AVENUE, between Abbott Street and Sunset Cliffs Boulevard; SANTA MONICA AVENUE, between Abbott Street and Bacon Street; BASON STREET, between Newport Avenue and Santa Monica Avenue; and

VOLTAIRE STREET, between Abbott Street and Froude Street.

Such furnishing of electric current shall be for the period of one year, from and including August 14, 1940, to-wit, to and including August 13, 1941.

All of said work shall be done strictly in accordance with the plans and specifications contained in the report of the City Engineer of said City, being document entitled, "Engineer's Report and Assessment for Ocean Beach Lighting District No. 1," filed May 29, 1940, in the office of the City Clerk of said City.

Said Council hereby rejects all of said proposals or bids, except the next herein mentioned, and hereby awards the contract for said work to the lowest responsible bidder,

to-wit:

To: SAN DIEGO CONSOLIDATED GAS & ELECTRIC COMPANY, at the prices specified in its bid for said work, on file in the office of the Clerk of said City of San Diego, to-wit: ONE THOUSAND ONE HUNDRED TWENTY-FOUR and 40/100 DOLLARS (\$1124.00).

And said Council does hereby require and fix the sum of TWO HUNDRED EIGHTY-THREE DOLLARS (\$283.00), as the penal sum of the undertaking to be given for the faithful per-

formance of the contract for the doing of said work.

The Clerk of said City of San Diego is hereby directed to serve written notice upon the said San Diego Consolidated Gas & Electric Company, the bidder depositing the said lowest responsible bid, that the contract has been awarded to said bidder, for the doing of said work.

AND BE IT FURTHER RESOLVED, that a majority of the members of the Council of said City of San Diego be, and they are, authorized and directed to enter into said contract with said San Diego Consolidated Gas & Electric Company on behalf of said City of San

Diego.

Passed and adopted by the said Council of the said City of San Diego, California, this 20th day of August, 1940, by the following vote, to-wit:
YEAS - Councilmen: Simpson, Weggenman, Housh, Fish, Knox, Flowers and Mayor Benbough
NAYS - Councilmen: None

ABSENT-Councilmen: None

(SEAL)

ATTEST: P.J.BENBOUGH

Mayor of the City of San Diego, California
FRED W. SICK

City Clerk of the City of San Diego, California
By AUGUST M. WADSTROM

Deputy
I HEREBY CERTIFY that the above and foregoing resolution was passed by the Council of the said City of San Diego, at the time and by the vote, above stated.

(SEAL)

FRED W. SICK
City Clerk of the City of San Diego, California
By AUGUST M. WADSTROM

Deputy

RESOLUTION OF INTENTION NO. 72070 41st and Broadway

RESOLVED, that it is the intention of the Council of The City of San Diego, California, to order the following work to be done and improvement to be made in said City to-wit:

That a cast iron water main, connections, fittings and appurtenances, and castiron gate valve, cast iron valve box and cover be constructed in 41st Street, in said City, between the south line of Hilltop Drive and the south line of Broadway.

That a cast iron water main, connections, fittings and appurtenances, and cast iron fire hydrant, connections, fittings and appurtenances, be constructed in Broadway, in said

City, between the west line of 41st Street and the west line of 42nd Street.

All of the said work hereinbefore generally described shall be constructed in the manner, at the locations, within the limits, of the materials, and of the dimensions as shown upon and in accordance with the plans, profiles, drawings, typical cross-sections and specifications therefor contained in Document No. 321924, on file in the office of the City Clerk of said City, and copies of which are on file in the office of the City Engineer of said City, and by this reference thereto all said plans, profiles, drawings, typical cross-sections and specifications are made a part hereof.

The said Council hereby determines and declares that serial bonds shall be issued to represent each assessment of twenty-five dollars or more remaining unpaid after the full expiration of thirty days from the date of the warrant, to represent the expenses of said work and improvement. Said serial bonds shall extend over a period ending nine years from the second day of January next succeeding the fifteenth day of the next October following their date, and an even annual proportion of the principal sum thereof shall be payable by coupon on the second day of January every year after the fifteenth day of the next October following their date until the whole is paid. Said bonds shall bear interest at the rate of six per cent per annum, interest payable semi-annually by coupon, on all sums unpaid until the whole of said principal and interest are paid. Said bonds shall be issued and the principal and interest thereof shall be paid under and in pursuance of the Improvement Act of 1911, and amendments thereto.

That the contemplated work and improvement hereinbefore mentioned is in the opinion of said Council of more than local and ordinary public benefit, and the expenses of such work and improvement are made chargeable upon the district hereinafter described, and said Council does hereby declare said district to be the district benefited by said work and improvement, and to be assessed to pay the costs and expenses thereof. Said district is described as follows, to-wit: All that real property in the said City of San Diego included within the exterior boundary lines of said district, as shown upon that certain plat No. 1794, indicating the exterior boundary lines of such district, which plat, approved by the Council, is on file in the office of the City Engineer of said City; excepting therefrom all public streets, roads, alleys, avenue and highways. Reference is hereby made to said plat for a particular description of such district.

The Council in accordance with the provisions of Art. XII of the Charter of said City, have ascertained and declared by the adoption of Resolution No. 71945, adopted on the 30th day of July, 1940, that the prevailing rate of per diem wages paid by private employers in the said City of San Diego, for the same quality of service for a day of eight (8) hours for each craft, labor, type of workman or mechanic needed to execute said work, is as follows:

•	Per 8 hour day	Per hour
Asphalt raker	\$ 5.00	\$0.625
Asphalt spreader	5.00	0.625
Auto mechanic	6.00	0.75
Backfill machine operator	6.00	0.75
Blacksmith	6 .0 0	0.75
Blademan	6.00	0.75
Bricklayer	12.00	1.50
Bricklayer tender	7.00	0.875
Bulldozer operator	6.00	0.75
Bulldozer operator over 50 HP	10.00	1.25
Carpenter	8.00	1.00

		Per 8 hour day	y Per hour
Caulker		\$ 6.00	\$ 0.75
Cement finisher		10.00	1.25
Clerk		6.00	0.75
Compressor operator	,	10.00	1.25
Concrete mixerman		7.00	0.875
Concrete spreader		5.00	0.625
Concrete tamper		5.00	0.625
Crane operator		9.00	1.125
Driller		7.00	0.875
Drill sharpener		6.00	0.75
Electrician		10.00	1.25
Engineer, hoisting		10.00	1.25
Engineer, asphalt plant	•	10.00	1.25
Finish machine operator		6.00	0.75
Form setter		6.00	0.75
Jackhammer man		7.00	0.875
Kettleman, asphalt or lead		6.00	0.75
Laborer, common		5.00	0.625
Materialman		6.00	0.75
Pipelayer		6.00	0.75
Plumber		10.00	1.25
Powderman		6.00	0.75
Pumpman		6.00	0.75
Reinforcing steel worker		10.00	1.25
Road grader operator		6.00	0.75
Roller operator		10.00	1.25
Shovel operator, 1 yard and over		10.00	1.25
Shovel operator, less than 1 yard		8.00	1.00
Shovel fireman and watchman		7.00	0.875
Shovel oiler		6.00	0.75
Teamster		5.00	0.625
Tractor operator, over 50 HP		10.00	1.25
Tractor operator, 50 HP and under		6.00	0.75
Time keeper		6.00	0.75
Trenching machine operator		10.00	1.25
Truck driver, 15,500 lbs and under	•	5.44	0.68
Truck driver, over 15,500 lbs		6.00	0.75
Watchman		5.00	0.625
Welder		11.00	1.375
Skilled labor not above listed		8.00	1.00
Legal holidays, including Sundays	and		

Legal holidays, including Sundays and Saturdays where crafts work a five day week, and other overtime when permitted by law, to be paid for at the rate of time and one half.

NOTICE IS HEREBY GIVEN, that on Tuesday, the 24th day of September, 1940, at 10:00 o'clock A.M., in the Council Chamber of the City Hall of said The City of San Diego, any and all persons having any objections to the proposed work or improvement, to the grade at which said work is to be done, or to the extent of the district to be assessed to pay the costs and expenses of said proposed work or improvement, may appear before said Council and show cause why said proposed improvement should not be carried out in accordance with this Resolution.

That the Clerk of said City be, and he is hereby directed to cause this Resolution of Intention to be published twice in the San Diego Union, a daily newspaper published and circulated in said City and hereby designated for that purpose by the Council

circulated in said City, and hereby designated for that purpose by the Council.

That the Clerk of said City be, and is hereby directed to mail notice of the adoption of this Resolution of Intention, postage prepaid, to all persons owning real property proposed to be assessed, whose names and addresses appear on the last equalized County Assessment Roll, at his address as shown upon such roll, and to any person, whether owner in fee or having a lien upon, or legal or equitable interest in any land within said proposed district, who has filed his name and address and the designation of the land in which he is interested with the Clerk of said City, all in the time, form and manner required by law.

The Clerk of said City shall, upon completion of the mailing of said notices, file with the City Council an affidavit setting forth time and manner of the compliance with

the above requirements for mailing such notices.

That the City Engineer of said City shall, after the adoption of this Resolution of Intention, cause to be conspicuously posted along the line of said contemplated work or improvement, at not more than three hundred feet in distance apart, but not less than three in all, notices of the passage of this Resolution of Intention, and when the work to be done is only upon an entire crossing or intersection, or any part thereof, he shall cause such notices to be conspicuously posted in front of each quarter block or irregular block liable to be assessed, and when the work is chargeable upon a district, he shall cause such notices to be conspicuously posted upon all open streets within such district at not more than three hundred feet in distance apart on each street so posted; all in the time, form and manner required by law; and thereupon said City Engineer shall cause to be filed in the office of the City Clerk of said City, an affidavit showing the posting of said notices of improvement.

All of the herein proposed work shall be done in pursuance of an Act of the Legislature of the State of California, designated as the "Improvement Act of 1911," approved

April 7, 1911, and amendments thereto.

Passed and adopted by the said Council of the said City of San Diego, California, this 20th day of August, 1940, by the following vote, to-wit: YEAS - Councilmen: Simpson, Weggenman, Housh, Fish, Knox, Flowers and Mayor Benbough.

NAYS - Councilmen: None ABSENT-Councilmen: None

(SEAL)

ATTEST: P.J.BENBOUGH
Mayor of the City of San Diego, California
FRED W. SICK
City Clerk of the City of San Diego, California
By AUGUST M. WADSTROM

Deputy I HEREBY CERTIFY that the above and foregoing resolution was passed by the Council of the said City of San Diego, at the time and by the vote, above stated.

FRED W. SICK
City Clerk of the City of San Diego, California
By AUGUST M. WADSTROM

(SEAL)

Deputy

RESOLUTION OF INTENTION NO. 72071 Arthur Avenue

RESOLVED, that it is the intention of the Council of The City of San Diego, California, to order the following work to be done and improvement to be made in said City, to-wit:

That portions of ARTHUR AVENUE, in said City, between the easterly line of North Mountain View Drive and the west line of 35th Street, be graded, and the subgrade prepared and paved with a one and one-half inch asphalt concrete wearing surface laid upon a two and one-half inch asphalt concrete base, and that Portland cement concrete curb, Portland cement concrete sidewalk, and cast iron water main, connections, fittings and appurtenances be constructed therein.

That the said work hereinabove described on ARTHUR AVENUE, between the east line of Mansfield Street and the west line of 35th Street, and between the easterly line of North Mountain View Drive and the west line of 34th Street, shall be done to the modified grade shown and indicated upon the plans and profiles on file in the office of the City Clerk of said City, and hereinafter referred to; and reference is hereby made to said plans and profiles for the description of the grade at which the work is to be done.

All of the said work hereinbefore generally described shall be constructed in the manner, at the locations, within the limits, of the materials, and of the dimensions as shown upon and in accordance with the plans, profiles, drawings, typical cross-sections and specifications therefor contained in Document No. 321923, on file in the office of the City Clerk of said City, and copies of which are on file in the office of the City Engineer of said City, and by this reference thereto all said plans, profiles, drawings, typical cross-

sections and specifications are made a part hereof.

The said Council hereby determines and declares that serial bonds shall be issued to represent each assessment of twenty-five dollars or more remaining unpaid after the full expiration of thirty days from the date of the warrant, to represent the expenses of said work and improvement. Said serial bonds shall extend over a period ending nine years from the second day of January next succeeding the fifteenth day of the next October following their date, and an even annual proportion of the principal sum thereof shall be payable by coupon on the second day of January every year after the fifteenth day of the next October following their date until the whole is paid. Said bonds shall bear interest at the rate of six per cent per annum, interest payable semi-annually by coupon, on all sums unpaid until the whole of said principal and interest are paid. Said bonds shall be issued and the principal and interest thereof shall be paid under and in pursuance of the Improvement Act of 1911, and amendments thereto.

That the contemplated work and improvement hereinbefore mentioned is in the opinion of said Council of more than local and ordinary public benefit, and the expenses of such work and improvement are made chargeable upon the district hereinafter described, and said Council does hereby declare said district to be the district benefited by said work and improvement, and to be assessed to pay the costs and expenses thereof. Said district is described as follows, to-wit: All that real property in the said City of San Diego included within the exterior boundary lines of said district, as shown upon that certain plat No. 1795, indicating the exterior boundary lines of such district, which plat, approved by the Council, is on file in the office of the City Engineer of said City; excepting therefrom all public streets, roads, alleys, avenue and highways. Reference is hereby made to said

plat for a particular description of such district.

The Council in accordance with the provisions of Art. XII of the Charter of said City, have ascertained and declared by the adoption of Resolution No. 71944, adopted on the 30th day of July, 1940, that the prevailing rate of per diem wages paid by private employers in the said City of San Diego, for the same quality of service for a day of eight (8) hours for each craft, labor, type of workman or mechanic needed to execute said work, is as

follows: Per 8 hour day Per hour Asphalt raker \$ 0.625 5.00 5.00 0.625 Asphalt spreader Auto mechanic 6.00 0.75 0.75 Backfill machine operator 6.00 0.75 Blacksmith 6.00 0.75 Blademan 6.00 1.50 Bricklayer 12.00 Bricklayer tender 7.00 0.875 Bulldozer operator 6.00 0.75 1.25 Bulldozer operator over 50 HP 10.00 8.00 1.00 Carpenter 0.75 Caulker 6.00 1.25 Cement finisher 10.00 0.75 Clerk 6.00 1.25 Compressor operator 10.00 0.875 Concrete mixerman 7.00 Concrete spreader 5.00 0.625 Concrete tamper 9.00 1.125 Crane operator: 7.00 0.875 Driller Drill sharpener 6.00 0.75 1.25 Electrician 10.00 1.25 10.00 Engineer, hoisting 10.00 Engineer, asphalt plant 1.25 Finish machine operator 6.00 0.75 Form setter 6.00 0.75 7.00 0.875 Jackhammer man Kettleman, asphalt or lead 6.00 0.75 Laborer, common 0.625 5.00 **6.0**0 Materialman 0.75 Pipelayer 6.00 0.75 10.00 Plumber 1.25 6.00 Powderman 0.75 6.00 0.75 Pumpman Reinforcing steel worker 10.00 1.25 Road grader operator 6.00 0.75 Roller operator 10.00 1.25 Shovel operator, 1 yard and over 10.00 1.25 1.00 Shovel operator, less than 1 yard 8.00 Shovel fireman and watchman 7,00 0.875 Shovel oiler 6.00 0.75 0.625 Teamster 5.00 Tractor operator, over 50 HP 10.00 1.25 Tractor operators, 50 HP and under 6.00 0.75

	Per 8 hour day	Per hour
Time keeper	\$ 6.00	\$ 0.75
Trenching machine operator	10.00	1.25
Truck driver, 15,500 lbs and under	5 . 44	o .6 8
Truck driver, over 15,500 lbs	6.00	0.75
Watchman	· 5.00	0.625
Welder	11.00	1.375
Skiller labor not above listed	8.00	1.00

Legal holidays, including Sundays and Saturdays where crafts work a five day week, and other overtime when permitted by law, to be paid for at the rate of time and one half.

NOTICE IS HEREBY GIVEN, that on Tuesday, the 24th day of September, 1940, at 10:00 o'clock A.M.; in the Council Chamber of the City Hall of said The City of San Diego, any and all persons having any objections to the proposed work or improvement, to the grade at which said work is to be done, or to the extent of the district to be assessed to pay the costs and expenses of said proposed work or improvement, may appear before said Council and show cause why said proposed improvement should not be carried out in accordance with this Resolution.

That the Clerk of said City be, and he is hereby directed to cause this Resolution of Intention to be published twice in the San Diego Union, a daily newspaper published and

circulated in said City, and hereby designated for that purpose by the Council.

That the Clerk of said City be, and is hereby directed to mail notice of the adoption of this Resolution of Intention, postage prepaid, to all persons owning real property proposed to be assessed, whose names and addresses appear on the last equalized County Assessment Roll, at his address as shown upon such roll, and to any person, whether owner in fee or having a lien upon, or legal or equitable interest in any land within said proposed district, who has filed his name and address and the designation of the land in which he is interested with the Clerk of said City, all in the time, form and manner required by

The Clerk of said City shall, upon completion of the mailing of said notices, file with the City Council an affidavit setting forth time and manner of the compliance with the

above requirements for mailing such notices.

That the City Engineer of said City shall, after the adoption of this Resolution of Intention, cause to be conspicuously posted along the line of said contemplated work or improvement, at not more than three hundred feet in distance apart, but not less than three in all, notices of the passage of this Resolution of Intention, and when the work to be done is only upon an entire crossing or intersection, or any part thereof, he shall cause such notices to be conspicuously posted in front of each quarter block or irregular block liable to be assessed, and when the work is chargeable upon a district, he shall cause such notices to be conspicuously posted upon all open streets within such district at not more than three hundred feet in distance apart on each street so posted; all in the time, form and manner required by law; and thereupon said City Engineer shall cause to be filed in the office of the City Clerk of said City, an affidavit showing the postinggof said notices of improvement.

All of the herein proposed work shall be done in pursuance of an Act of the Legislabure of the State of California, designated as the "Improvement Act of 1911," approved

April 7, 1911, and amendments thereto.

Passed and adopted by the said Council of the said City of San Diego, California, this 20th day of August, 1940, by the following vote, to-wit:

YEAS - Councilmen: Simpson, Weggenman, Housh, Fish, Knox, Flowers and Mayor Benbough

NAYS - Councilmen: None ABSENT-Councilmen: None

(SEAL)

ATTEST: P.J.BENBOUGH Mayor of the City of San Diego, California FRED W. SICK

City Clerk of the City of San Diego, California

By AUGUST M. WADSTROM

Deputy I HEREBY CERTIFY that the above and foregoing resolution was passed by the Council

of the said City of San Diego, at the time and by the vote, above stated. FRED W. SICK

(SEAL) City Clerk of the City of San Diego, California By AUGUST M. WADSTROM

RESOLUTION ORDERING WORK NO. 72072

ALLEY IN BLOCK 8, SUBDIVISION OF LOTS 20 to 50, BLOCK N, TERALTA. RESOLVED, By the Council of The City of San Diego, California, that the public interest and convenience require the work hereinafter described to be done, and therefore the said Council hereby orders the following work to be done and improvement to be made in said City, to-wit:

All the street work and improvement described in Resolution of Intention No. 71760, adopted by the Council on July 9, 1940, and on file in the office of the City Clerk of said City for the grading, paving and otherwise improving of the ALLEY IN BLOCK 8, SUBDIVISION OF LOTS 20 to 50, BLOCK N, TERALTA, in the City of San Diego, California, within the limits and as particularly described in said Resolution of Intention.

For a particular description of the work reference is hereby made to said Resolution

of Intention.

The costs and expenses of said work and improvement are to be assessed upon the district which is more particularly described in said Resolution of Intention.

The said Council determined that serial bonds extending over a period ending nine years from the second day of January next succeeding the fifteenth day of the next October following their date, bearing interest at the rate of six per cent per annum, shall be issued to represent assessments of twenty-five dollars or more for the expenses of said work and improvement, as provided by the Improvement Act of 1911, and amendments thereto.

For further particulars, reference is hereby made to said Resolution of Intention.

The City Clerk of said City is hereby directed to post conspicuously for five (5)

days, on or near the Council chamber door of the said Council, in the manner and form required by law, a notice, with specifications, together with a copy of the prevailing wage adopted by Resolution No. 71650, adopted on the 18th day of June, 1940, all of which is more particularly set forth in the Resolution of Intention, inviting sealed proposals or bids for doing the work ordered; and said Clerk is hereby directed to publish twice in the San Diego Union a daily newspaper published and circulated in said City, and hereby designated for that purpose by said Council a notice inviting such proposals for doing the said work, and referring to the specifications and prevailing wage schedule posted or on file.

Passed and adopted by the said Council of the said City of San Diego, California, this 20th day of August, 1940, by the following vote, to-wit:

YEAS - Councilmen: Simpson, Weggenman, Housh, Fish, Knox, Flowers and Mayor Benbough

NAYS - Councilmen: None

ABSENT-Councilmen: None

(SEAL)

ATTEST: P.J.BENBOUGH

Mayor of the City of San Diego, California FRED W. SICK

City Clerk of the City of San Diego, California

By AUGUST M. WADSTROM

Deputy

I HEREBY CERTIFY that the above and foregoing resolution was passed by the Council of the said City of San Diego, at the time and by the vote, above stated.

(SEAL)

FRED W. SICK City Clerk of the City of San Diego, California By AUGUST M. WADSTROM

Deputy

RESOLUTION ORDERING WORK NO. 72073

36th Street

RESOLVED, By the Council of The City of San Diego, California, that the public interest and convenience require the work hereinafter described to be done, and therefore the said Council hereby orders the following work to be done and improvement to be made in

said City, to-wit:
All the street work described in Resolution of Intention No. 71811, adopted by the Council on July 16, 1940, and on file in the office of the City Clerk of said City for the grading, paving and construction of .curb on 36th Street, in the City of San Diego, California, within the limits and as particularly described in said Resolution of Intention

For a particular description of the work reference is hereby made to said Resolution

of Intention.

The costs and expenses of said work and improvement are to be assessed upon the district which is more particularly described in said Resolution of Intention.

The said Council determined that serial bonds extending over a period ending nine years from the second day of January next succeeding the fifteenth day of the next October following their date, bearing interest at the rate of six per cent per annum, shall be issued to represent assessments of twenty-five dollars or more for the expenses of said work and improvement, as provided by the Improvement Act of 1911, and amendments thereto.

For further particulars, reference is hereby made to said Resolution of Intention. The City Clerk of said City is hereby directed to post conspicuously for five (5) days, on or near the Council chamber door of the said Council, in the manner and form required by law, a notice, with specifications, together with a copy of the prevailing wage adopted by Resolution No. 71773, adopted on the 9th day of July, 1940, all of which is more particularly set forth in the Resolution of Intention, inviting sealed proposals or bids for doing the work ordered; and said Clerk is hereby directed to publish twice in the San Diego Union a daily newspaper published and circulated in said City, and hereby designated for that purpose by said Council a notice inviting such proposals for doing the said work, and referring to the specifications and prevailing wage schedule posted or on file.

Passed and adopted by the said Council of the said City of San Diego, California,

this 20th day of August, 1940, by the following vote, to-wit:

YEAS - Councilmen: Simpson, Weggenman, Housh, Fish, Knox, Flowers and Mayor Benbough NAYS - Councilmen: None

ABSENT-Councilmen: None

(SEAL)

ATTEST: P.J.BENBOUGH Mayor of the City of San Diego, California FRED W. SICK City Clerk of the City of San Diego, California By AUGUST M. WADSTROM

Deputy I HEREBY CERTIFY that the above and foregoing resolution was passed by the Council of the said City of San Diego, at the time and by the vote, above stated.

(SEAL)

FRED W. SICK City Clerk of the City of San Diego, California By AUGUST M. WADSTROM

Deputy

RESOLUTION NO. 72074 DIRECTING NOTICE INVITING SEALED PROPOSALS MIDWAY DRIVE LIGHTING DISTRICT NO. 1

BE IT RESOLVED By the Council of the City of San Diego, California, as follows: That the City Clerk of the City of San Diego, California, be, and he hereby is directed to publish for two days, in the newspaper hereinafter designated, in the manner and form required by law, notice inviting sealed proposals or bids for doing all of the following work, to-wit:

The furnishing of electric current for the lighting of the ornamental street lights located on MIDWAY DRIVE, between Rosecrans Street and the northwesterly line of Pueblo Lot 240 produced southwesterly to its intersection with the southwesterly line of Midway Drive, in the City of San Diego, California. Such furnishing of electric current shall be for a period of one year from and including October 1, 1940, to-wit: to and including September 30, 1941.

All of said work shall be done strictly in accordance with the plans and specifications contained in the report of the City Engineer of said City, being document entitled, "Engineer's Report and Assessment for Midway Drive Lighting District No. 1," filed July 2, 1940, in the office of the City Clerk of said City.

That The San Diego Union, a daily newspaper, published and circulated and of general circulation in said City of San Diego, is hereby designated as the newspaper in which said notice inviting sealed proposals for doing the said work, shall be published, in the manner

and form, and by the persons required by law. Passed and adopted by the said Council of the said City of San Diego, California, this 20th day of August, 1940, by the following vote, to-wit:
YEAS - Councilmen: Simpson, Weggenman, Housh, Fish, Knox, Flowers and Mayor Benbough

NAYS - Councilmen: None

ABSENT-Councilmen: None

(SEAL)

ATTEST: P.J.BENBOUGH Mayor of the City of San Diego, California FRED W. SICK Eity Clerk of the City of San Diego, California By AUGUST M. WADSTROM

Deputy of the said City of San Diego, at the time and by the above above stated. (SEAL)

FRED W. SICK City Clerk of the City of San Diego, California By AUGUST M. WADSTROM

Deputy

RESOLUTION NO. 72075 DIRECTING NOTICE OF FILING OF ASSESSMENT AND OF THE TIME AND PLACE OF HEARING THEREOF

RESOLVED, By the Council of The City of San Diego, California: That the City Clerk of said City be, and he is hereby, authorized and directed to give notice of the filing by the City Engineer of said City of his assessment No. 1704 made to cover the costs and expenses of the work done upon The Alley in Block 133, University Heights in said City, under Resolution of Intention No. 71005, adopted March 19th, 1940, by said Council and also of the time and the place, to be therein fixed by said Clerk, when all persons interested in said work or assessment will be heard by said Council, by posting, mailing and publishing such notice in manner and form required by law, requiring all persons interested therein and feeling aggrieved thereby, to file in writing their appeals therefrom prior to the day fixed for said hearing. Such notice shall be published twice in the San Diego Union, a newspaper published and circulated daily in said City and hereby designated for that purpose. The first publication of such notice shall be not less than fifteen (15) days before the time fixed for such hearing.

> RESOLUTION NO. 72076 DIRECTING NOTICE OF FILING OF ASSESSMENT AND OF THE TIME AND PLACE OF HEARING THEREOF ORANGE AVENUE

RESOLVED, By the Council of The City of San Diego, California: That the City Clerk of said City be, and he is hereby, authorized and directed to give notice of the filing by the City Engineer of said City of his assessment No. 1705 made to cover the costs and expenses of the work done upon Orange Avenue in said City, under Resolution of Intention No. 71163, adopted April 9th, 1940, by said Council and also of the time and the place, to be therein fixed by said Clerk, when all persons interested in said work or assessment will be heard by said Council, by posting, mailing and publishing such notice in manner and form required by law, requiring all persons interested therein and feeling aggrieved thereby, to file in writing their appeals therefrom, prior to the day fixed for said hearing. Such notice shall be published twice in the San Diego Union, a newspaper published and circulated daily in said City and hereby designated for that purpose The first publication of such notice shall be not less than fifteen (15) days before the time fixed for such hearing.

> RESOLUTION ORDERING WORK, NO. 72077 Portions of the Unnamed Road Lying Westerly of and Adjoining Lots 3 and 4 of the Partition Map of the East One-Half of Pueblo Lot G (fractional).

RESOLVED, by the Council of the City of San Diego, California, that the public interest and convenience of said City require the work hereinafter described to be done, and the time prescribed during which objections to said work and improvement might be made having expired, and no objection thereto having been made, and said Council hereby finding that no assessment is necessary therefor:

NOW, THEREFORE, the said Council hereby orders the following work to be done in said

city, to-wit:

The closing of all those portions of the unnamed road lying westerly of and adjoining Lots 3 and 4 of the Partition Map of the East Onehalf of Pueblo Lot G, (fractional), according to map thereof numbered 796, on file in the office of the County Recorder of San Diego County, California, particularly described as follows:

All that portion of said unnamed road lying between the north line of Monroe Avenue

and the westerly prolongation of the north line of said Lot 3; also

All that portion of said unnamed road lying between the south line of Monroe Avenue and the north line of Meade Avenue; also

All that portion of said unnamed road lying between the south line of Meade Avenue

and the north line of El Cajon Boulevard.

And the said portions of said unnamed road are hereby closed. Passed and adopted by the said Council of the said City of San Diego, California, this 20th day of August, 1940, by the following vote, towit: YEAS - Councilmen: Simpson, Weggenman, Housh, Fish, Knox, Flowers and Mayor Benbough NAYS - Councilmen: None ABSENT-Councilmen: None

(SEAL)

ATTEST: P.J.BENBOUGH Mayor of the City of San Diego, California FRED W. SICK City Clerk of the City of San Diego, California By AUGUST M. WADSTROM

Deputy ITHEREBY CERTIFY that the above and foregoing resolution was passed by the Council of the said City of San Diego, at the time and by the vote, above stated.

(SEAL)

FRED W. SICK City Clerk of the City of San Diego, California By AUGUST M. WADSTROM

Deputy .

RESOLUTION OF INTENTION NO. 72078

Washington Street RESOLVED, that it is the intention of the Council of The City of San Diego, California, to change the grade of WASHINGTON STREET, between the westerly line of 8th Avenue and a line drawn southerly from a point on the northerly line of Washington Street distant 111.32 feet easterly from the northerly prolongation of the east line of 9th Avenue to a point on the south line of Washington Street distant 100.00 feet east of the east line of 9th Avenue, in the City of San Diego, California, as shown on that certain map entitled, "MAP SHOWING OFFICIAL GRADES TO BE CHANGED ON WASHINGTON STREET between the westerly line of 8th Avenue and a line drawn southerly from a point on the northerly line of Washington Street distant 111.32 feet easterly from the northerly prolongation of the east line of 9th Avenue to a point on the south line of Washington Street distant 100.00 feet east of the east line of 9th Avenue," signed by H.W. Jorgensen, City Engineer, and filed under Document No. 322302 in the office of the City Clerk of said City August 10, 1940.

And the grade of said Washington Street, between the points hereinbefore mentioned, shall have a uniform ascent and descent.

All of said grade elevations are to be above the datum line of levels as fixed by Ordinance No. 3950 of the ordinances of said City.

And said Council hereby elects to proceed, in making said change of grade, under the

provisions of the "Change of Grade Act of 1909."

That the San Diego Union, a daily newspaper published and circulated, and of general circulation, in the said City of San Diego, be, and it is hereby designated as the newspaper in which this Resolution of Intention shall be published for two days, and the notice of the passage thereof shall be published for six days in the manner and by the persons required by law.

That the Clerk of the said City of San Diego be, and he is hereby directed to post this Resolution of Intention conspicuously for two days on or near the chamber door of the said Council, and to cause the same to be published by two insertions in said daily news-

paper in the manner required by law.

That the City Manager and Directorrof Public Works of the City of San Diego shall thereupon cause to be conspicuously posted along the street designated in this Resolution of Intention where said change or modification of grade is proposed to be made, at not more than one hundred feet in distance apart, but not less than three in all, notices of the passage of this Resolution of Intention, in the manner and in the form required by law, and shall also cause a notice similar in substance to be published for six days in said daily newspaper in the manner required by law.

Passed and adopted by the said Council of the said City of San Diego, California,

this 20th day of August, 1940, by the following vote, to-wit:

YEAS - Councilmen: Simpson, Weggenman, Housh, Fish, Knox, Flowers and Mayor Benbough

NAYS - Councilmen: None ABSENT-Councilmen: None

(SEAL)

ATTEST: P.J.BENBOUGH

Mayor of the City of San Diego, California

FRED W. SICK

City Clerk of the City of San Diego, California

By AUGUST M. WADSTROM

I HEREBY CERTIFY that the above and foregoing resolution was passed by the Council of the said City of San Diego, at the time and by the vote, above stated.

(SEAL)

FRED W. SICK
City Clerk of the City of San Diego, California
By AUGUST M. WADSTROM

Deputy

RESOLUTION DIRECTING THE ASSESSMENT TO BE MADE AND SIGNED BY THE CITY ENGINEER - ALLEY IN BLOCK 8, SUBDIVISION OF LOTS 20 to 50, BLOCK N, TERALTA.

WHEREAS, the Council of The City of San Diego, did on the 9th day of July, 1940, pass Resolution of Intention No. 71760, ordering certain work and improvements to be made in pursuance of proceedings taken under the "Improvement Act of 1911" and which are described in said Resolution of Intention, reference to said Resolution being hereby expressly made for further particulars; and

WHEREAS, said Council desires that the assessment hereafter to be made in the pro-

ceeding shall be made and signed by the City Engineer; NOW, THEREFORE,

BE IT RESOLVED, By the Council of The City of San Diego, as follows:

That the assessment hereafter to be made, covering cost and expenses of the work to
be done and improvement to be made, as described in said Resolution of Intention No. 71760,
shall be made and signed by the City Engineer instead of by the Superintendent of Streets
of said City

Passed and adopted by the said Council of the said City of San Diego, California,

this 20th day of August, 1940, by the following vote, to-wit:

YEAS - Councilmen: Simpson, Weggenman, Housh, Fish, Knox, Flowers and Mayor Benbough

NAYS - Councilmen: None ABSENT-Councilmen: None

(SEAL)

ATTEST: P.J.BENBOUGH

Mayor of the City of San Diego, California

FRED W. SICK

City Clerk of the City of San Diego, California

By AUGUST M. WADSTROM

I HEREBY CERTIFY that the above and foregoing resolution was passed by the Council of the said City of San Diego, at the time and by the vote, above stated.

(SEAL)

FRED W. SICK
City Clerk of the City of San Diego, California
By AUGUST M. WADSTROM

Deputy

RESOLUTION DIRECTING THE WORK TO BE DONE UNDER THE DIRECTION OF THE CITY ENGINEER - ALLEY IN BLOCK 8,

SUBDIVISION OF LOTS 20 to 50, BLOCK N, TERALTA.

WHEREAS, the Council of The City of San Diego did, on the 9th day of July, 1940, pass its Resolution of Intention No. 71760 to order certain work to be done and improvement to be made in the ALLEY IN BLOCK 8, SUBDIVISION OF LOTS 20 to 50, BLOCK N, TERALTA, which Resolution of Intention is hereby expressly referred to for further particulars, and said Council did thereafter on the 20th day of August, 1940, duly pass its Resolution Ordering Work No. 72072, ordering said work to be done and said improvement to be made in said Alley in Block 8, Subdivision of Lots 20 to 50, Block N, Teralta, which said Resolution Ordering Work is also hereby referred to for further particulars; and

WHEREAS, said Council desires that said work be done under the direction of the City

Engineer of said City; NOW, THEREFORE,

BE IT RESOLVED, By the Council of The City of San Diego, as follows:

That said Council does hereby direct that the aforesaid work shall be done under the direction of the City Engineer of said City, and the materials used shall comply with said specifications and be to the satisfaction of said City Engineer, instead of the Superintendent of Streets of said City.

Passed and adopted by the said Council of the said City of San Diego, California,

this 20th day of August, 1940, by the following vote, to-wit:

YEAS - Councilmen: Simpson, Housh, Fish, Knox, Flowers and Mayor Benbough

NAYS - Councilmen: None

ABSENT-Councilman: Weggenman

(SEAL)

ATTEST: P.J.BENBOUGH

· Mayor of the City of San Diego, California FRED W. SICK

City Clerk of the City of San Diego, California By AUGUST M. WADSTROM

Deputy

I HEREBY CERTIFY that the above and foregoing resolution was passed by the Council of the said City of San Diego, at the time and by the vote, above stated.

(SEAL)

FRED W. SICK
City Clerk of the City of San Diego, California
By AUGUST M. WADSTROM

Deputy

RESOLUTION DIRECTING THE WORK TO BE DONE UNDER THE DIRECTION OF THE CITY ENGINEER - 36th Street.

WHEREAS, the Council of The City of San Diego did, on the 16th day of July, 1940, pass its Resolution of Intention No. 71811 to order certain work to be done and improvement to be made in a portion of 36th Street, which Resolution of Intention is hereby expressly referred to for further particulars, and said Council did thereafter on the 20th day of August, 1940, duly pass its Resolution Ordering Work No. 72073, ordering said work to be done and said improvement to be made in said 36th Street, which said Resolution Ordering Work is also hereby referred to for further particulars; and

WHEREAS, said Council desires that said work be done under the direction of the City

Engineer of said City; NOW, THEREFORE,

BE IT RESOLVED, By the Council of The City of San Diego, as follows:

That said Council does hereby direct that the aforesaid work shall be done under the direction of the City Engineer of said City, and the materials used shall comply with said specifications and be to the satisfaction of said City Engineer, instead of the Superintendent of Streets of said City.

Passed and adopted by the said Council of the said City of San Diego, California,

this 20th day of August, 1940, by the following vote, to-wit:

YEAS - Councilmen: Simpson, Housh, Fish, Knox, Flowers and Mayor Benbough

NAYS - Councilmen: None ABSENT-Councilman: Weggenman

(SEAL)

ATTEST: P.J.BENBOUGH

Mayor of the City of San Diego, California FRED W. SICK

City Clerk of the City of San Diego, California
By AUGUST M. WADSTROM

Deputy

I HEREBY CERTIFY that the above and foregoing resolution was passed by the Council of the said City of San Diego, at the time and by the vote, above stated.

(SEAL)

FRED W. SICK
City Clerk of the City of San Diego, California
By AUGUST M. WADSTROM

Deputy

RESOLUTION DIRECTING THE ASSESSMENT TO BE MADE AND SIGNED BY THE CITY ENGINEER - 36th STREET

WHEREAS, the Council of The City of San Diego, did on the 16th day of July, 1940, pass Resolution of Intention No. 71811, ordering certain work and improvements to be made in pursuance of proceedings taken under the "Improvement Act of 1911" and which are described in said Resolution of Intention, reference to said Resolution being hereby expressly made for further particulars; and

WHEREAS, said Council desires that the assessment hereafter to be made in the pro-

ceeding shall be made and signed by the City Engineer, NOW, THEREFORE,

BE IT RESOLVED, By the Council of The City of San Diego, as follows:

That the assessment hereafter to be made, covering cost and expenses of the work to be done and improvement to be made, as described in said Resolution of Intention No. 71811, shall be made and signed by the City Engineer instead of by the Superintendent of Streets of said City.

Passed and adopted by the said Council of the said City of San Diego, California,

this 20th day of August, 1940, by the following vote, to-wit:

YEAS - Councilmen: Simpson, Housh, Fish, Knox, Flowers and Mayor Benbough

NAYS - Councilmen: None

ABSENT-Councilman: Weggenmann

(SEAL)

ATTEST: P.J.BENBOUGH

Mayor of the City of San Diego, California FRED W. SICK

City Clerk of the City of San Diego, California

By AUGUST M. WADSTROM

Deputy
I HEREBY CERTIFY that the above and foregoing resolution was passed by the Council of the said City of San Diego, at the time and by the vote, above stated.

(SEAL)

FRED W. SICK
City Clerk of the City of San Diego, California
By AUGUST M. WADSTROM

Deputy

RESOLUTION NO. 72083

PORTIONS OF ELIZABETH STREET AND OCEAN VIEW BOULEVARD
WHEREAS, the Council of The City of San Diego proposes to adopt a resolution of intention under the Improvement Act of 1911, Stat. 1911, p. 730, and amendments theret

intention under the Improvement Act of 1911, Stat. 1911, p. 730, and amendments thereto, for the installation of a sanitary sewer in ELIZABETH STREET, between the north line of T Street and the south line of Ocean View Boulevard; and OCEAN VIEW BOULEVARD, between the northerly prolongation of the east line and west line of Elizabeth Street, in the City of San Diego, California; and

WHEREAS, the Council of the City of San Diego, pursuant to the authority vested in them by the provisions of the Improvement Act of 1911, and amendments thereto, will invite sealed proposals or bids for doing all of the work hereinbefore described, within said above described limits; NOW, THEREFORE,

BE IT RESOLVED, By the Council of The City of San Diego, as follows: That in connection with said work and in accordance with the provisions of Art.XII of the Charter of The City of San Diego, this Council does hereby ascertain and declare that the prevailing rate of per diem wages paid by private employers in the City of San Diego for the same quality of service for a day of eight (8) hours for each craft, laborer, type of workman or mechanic needed to execute said work is as follows:

Asphalt raker Asphalt spreader Asphalt spreader Auto mechanic Backfill machine operator Blacksmith Blademan Bricklayer Bricklayer tender Bulldozer operator over 50 HP Carpenter Caulker Cement finisher Cement finisher Clerk Ber 8 hour day \$ 0.625 0.75 0.75 0.75 0.75 0.75 0.75 0.75 0.75 0.75
Asphalt spreader 5.00 0.625 Auto mechanic 6.00 0.75 Backfill machine operator 6.00 0.75 Blacksmith 6.00 0.75 Blademan 6.00 0.75 Bricklayer 12.00 1.50 Bricklayer tender 7.00 0.875 Bulldozer operator 6.00 0.75 Bulldozer operator over 50 HP 10.00 1.25 Carpenter 8.00 1.00 Caulker 6.00 0.75 Cement finisher 10.00 1.25
Auto mechanic 6.00 0.75 Backfill machine operator 6.00 0.75 Blacksmith 6.00 0.75 Blademan 6.00 0.75 Bricklayer 12.00 1.50 Bricklayer tender 7.00 0.875 Bulldozer operator 6.00 0.75 Bulldozer operator over 50 HP 10.00 1.25 Carpenter 8.00 1.00 Caulker 6.00 0.75 Cement finisher 10.00 1.25
Backfill machine operator 6.00 0.75 Blacksmith 6.00 0.75 Blademan 6.00 0.75 Bricklayer 12.00 1.50 Bricklayer tender 7.00 0.875 Bulldozer operator 6.00 0.75 Bulldozer operator over 50 HP 10.00 1.25 Carpenter 8.00 1.00 Caulker 6.00 0.75 Cement finisher 10.00 1.25
Blacksmith 6.00 0.75 Blademan 6.00 0.75 Bricklayer 12.00 1.50 Bricklayer tender 7.00 0.875 Bulldozer operator 6.00 0.75 Bulldozer operator over 50 HP 10.00 1.25 Carpenter 8.00 1.00 Caulker 6.00 0.75 Cement finisher 10.00 1.25
Blademan 6.00 0.75 Bricklayer 12.00 1.50 Bricklayer tender 7.00 0.875 Bulldozer operator 6.00 0.75 Bulldozer operator over 50 HP 10.00 1.25 Carpenter 8.00 1.00 Caulker 6.00 0.75 Cement finisher 10.00 1.25
Bricklayer 12.00 1.50 Bricklayer tender 7.00 0.875 Bulldozer operator 6.00 0.75 Bulldozer operator over 50 HP 10.00 1.25 Carpenter 8.00 1.00 Caulker 6.00 0.75 Cement finisher 10.00 1.25
Bricklayer tender 7.00 0.875 Bulldozer operator 6.00 0.75 Bulldozer operator over 50 HP 10.00 1.25 Carpenter 8.00 1.00 Caulker 6.00 0.75 Cement finisher 10.00 1.25
Bulldozer operator 6.00 0.75 Bulldozer operator over 50 HP 10.00 1.25 Carpenter 8.00 1.00 Caulker 6.00 0.75 Cement finisher 10.00 1.25
Bulldozer operator over 50 HP 10.00 1.25 Carpenter 8.00 1.00 Caulker 6.00 0.75 Cement finisher 10.00 1.25
Carpenter 8.00 1.00 Caulker 6.00 0.75 Cement finisher 10.00 1.25
Caulker 6.00 0.75 Cement finisher 10.00 1.25
Cement finisher 10.00 1.25
Compressor operator 10.00 1.25
Concrete mixerman 7.00 0.875
Concrete spreader 5.00 0.625
Concrete tamper 5.00 0.625
Crane operator 9.00 1.125
Driller 7.00 0.875
Drill sharpener 6.00 0.75
Electrician 10.00 1.25
Engineer, hoisting 10.00 1.25
Engineer, asphalt plant 10.00 1.25
Finish machine operator 6.00 0.75
Form setter 6.00 0.75
Jackhammer man 7.00 0.875
Kettleman, asphalt or lead 6.00 0.75
Laborer, common 5.00 0.625
Materialman 6.00 0.75
Pipelayer 6.00 0.75
Plumber 10.00 1.25
Powderman 6.00 0.75
Pumpman 6.00 0.75
Reinforcing steel worker 10.00 1.25
Road grader operator 6.00 0.75
Roller operator 10.00 1.25
Shovel operator, 1 yard and over 10.00 1.25
Shovel operator, less than 1 yard 8.00 1.00
Shovel fireman and watchman 7.00 0.875
Shovel oiler 6.00 0.75
Teamster 5.00 0.625
Tractor operator, over 50 HPC 10.00 1.25
Tractor operator, 50 HP and under 6.00 0.75
Time keeper 6.00 0.75
Trenching machine operator 10.00 1.25
Truck driver, 15,500 lbs and under 5.44 0.68
Truck driver, over 15,500 lbs 6.00 0.75
Watchman 5.00 0.625
Welder 11.00 1.375
Skilled labor not above listed 8.00 1.00
Legal holidays, including Sundays and Saturdays where crafts work a five

Legal holidays, including Sundays and Saturdays where crafts work a five day week, and other overtime when permitted by law, to be paid for at the rate of time and one half.

The foregoing schedule of prevailing rates of per diem wages and rates for overtime and legal holidays, is based, unless otherwise specified, upon a working day of eight hours. In the event that laborers, workmen and mechanics are employed less than eight hours per day, or other basis specified, the per diem wages shall be deemed to be that fraction of the foregoing rates that the number of hours of employment bears to eight hours, or other basis specified.

Passed and adopted by the said Council of the said City of San Diego, California, this 20th day of August, 1940, by the following vote, to-wit:

YEAS - Councilmen: Simpson, Housh, Fish, Knox, Flowers and Mayor Benbough NAYS - Councilmen: None

ABSENT-Councilman: Weggenman

(SEAL)

ATTEST: P.J.BENBOUGH

Mayor of the City of San Diego, California FRED W. SICK

City Clerk of the City of San Diego, California
By AUGUST M. WADSTROM

Denu

I HEREBY CERTIFY that the above and foregoing resolution was passed by the Council of the said City of San Diego, at the time and by the vote, above stated.

(SEAL)

FRED W. SICK
City Clerk of the City of San Diego, California
By AUGUST M. WADSTROM

Deputy

RESOLUTION NO. 72084 RELATING TO PROPOSED ASSESSMENT FOR IMPROVEMENTS IN A PORTION OF SANTA CLARA PLACE.

BE IT RESOLVED, by the Council of The City of San Diego, California, that it contemplates the passage of a resolution of intention to make certain improvements for which an assessment will be levied, and that it is hereby determined as follows:

1. That the proposed improvement consists of the grading and paving of SANTA CLARA PLACE, between the easterly line of Ocean Front Walk and the westerly line of Bayside Walk, in the City of San Diego, California.

2. That the boundary of the proposed district of lands to be assessed to pay the costs and expenses of said contemplated improvement is shown upon that certain plat on file in the office of the City Clerk of said City under Document No. 322328. Reference is hereby made to said plat for a particular description of such district.

3. That said proposed improvement and said proposed assessment is to be done and made under the provisions of that certain act of the legislature of California commonly known and designated as the "Improvement Act of 1911" (Statutes of 1911, p. 730), and amendments thereto.

4. That, after considering the preliminary report of the City Engineer thereon and having determined the above matters, the initial view of this Council is that the said contemplated improvement is one in which the probable assessments will not exceed the limitations set up by the "Special Assessment, Investigation, Limitation and Majority Protest Act

of 1931.

BE IT FURTHER RESOLVED, that the City Clerk of said City of San Diego be, and he is hereby authorized and directed to mail, prepaid, post cards, each with an addressed reply post card attached thereto, with the return apostage thereon guaranteed, giving notice of said contemplated action, by addressing and mailing said cards to each person to whom land in the proposed assessment district is assessed on the last equalized County Assessment Roll, at his address as shown upon such roll, and to any person, whether owner in fee or having a lien upon, or legal or equitable interest in any land within said proposed district, who has filed his name and address and the designation of the land in which he is interested with the said City Clerk. Said return post card as sent out shall be addressed to the City Clerk of San Diego; said Clerk shall file his affidavit of mailing such notices and must include therein a list of the names and addresses to whom such notices were sent, all in manner and form as provided by law.

Passed and adopted by the said Council of the said City of San Diego, California,

this 20th day of August, 1940, by the followint vote, to-wit:

YEAS - Councilmen: Simpson, Housh, Fish, Knox, Flowers and Mayor Benbough

NAYS - Councilmen: None

ABSENT-Councilman: Weggenman

(SEAL)

ATTEST: P.J.BENBOUGH

Mayor of the City of San Diego, California FRED W. SICK

City Clerk of the City of San Diego, California

By AUGUST M. WADSTROM

I HEREBY CERTIFY that the above and foregoing resolution was passed by the Council of the said City of San Diego, at the time and by the vote, above stated. FRED W. SICK

(SEAL)

City Clerk of the City of San Diego, California By AUGUST M. WADSTROM

Deputy

RESOLUTION NO. 72085 RELATING TO PROPOSED ASSESSMENT FOR IMPROVEMENTS IN PORTIONS OF SAN JOSE PLACE AND BAYSIDE WALK.

BE IT RESOLVED, By the Council of The City of San Diego, California, that it contemplates the passage of a resolution of intention to make certain improvements for which an assessment will be levied, and that it is hereby determined as follows:

1. That the proposed improvement consists of the grading and paving of SAN JOSE PLACE between the easterly line of Ocean Front Walk and the westerly line of Bayside Walk; and BAYSIDE WALK, between the easterly prolongation of the northerly and southerly lines of San Jose Place, in the City of San Diego, California.

2. That the boundary of the proposed district of lands to be assessed to pay the costs and expenses of said contemplated improvement is shown upon that certain plat on file in the office of the City Clerk of said City under Document No. 322327. Reference is hereby made

to said plat for a particular description of such district. 3. That said proposed improvement and said proposed assessment is to be done and made

under the provisions of that certain act of the legislature of California commonly known and designated as the "Improvement Act of 1911" (Statutes of 1911, p. 730), and amendments

thereto.

4. That, after considering the preliminary report of the City Engineer thereon and having determined the above matters, the initial view of this Council is that the said contemplated improvement is one in which the probable assessments will not exceed the limitations set up by the "Special Assessment, Investigation, Limitation and Majority Protest Act of 1931.

BE IT FURTHER RESOLVED, that the City Clerk of said City of San Diego be, and he is hereby authorized and directed to mail, prepaid, post cards, each with an addressed reply post card attached thereto, with the return postage thereon guaranteed, giving notice of said contemplated action, by addressing and mailing said cards to each person to whom land in the proposed assessment district is assessed on the last equalized County Assessment Roll at his address as shown upon such roll, and to any person, whether owner in fee or having a lien upon, or legal or equitable interest in any land within said proposed district, who has filed his name and address and the designation of the land in which he is interested with the said City Clerk. Said return post card as sent out shall be addressed to the City Clerk of San Diego; said Clerk shall file his affidavit of mailing such notices and must include therein a list of the names and addresses to whom such notices were sent, all in manner and form as provided by law.

Passed and adopted by the said Council of the said City of San Diego, California,

this 20th day of August, 1940, by the following vote, to-wit:

YEAS - Councilmen: Simpson, Housh, Fish, Knox, Flowers and Mayor Benbough.

NAYS - Councilmen: None ABSENT-Councilman: Weggenman

(SEAL)

ATTEST: P.J.BENBOUGH

Mayor of the City of San Diego, California FRED W. SICK

City Clerk of the City of San Diego, California By AUGUST M. WADSTROM

Deputy

I HEREBY CERTIFY that the above and foregoing resolution was passed by the Council of the said City of San Diego, at the time and by the vote, above stated.

(SEAL)

FRED W. SICK City Clerk of the City of San Diego, California By AUGUST M. WADSTROM

Deputy

RESOLUTION NO. 72086 RELATING TO PROPOSED ASSESSMENT FOR IMPROVEMENTS IN A PORTION OF BOSTON AVENUE

BE IT RESOLVED, By the Council of The City of San Diego, California, that it contemplates the passage of a resolution of intention to make certain improvements for which an assessment will be levied, and that it is hereby determined as follows:

1. That the proposed improvement consists of the grading, paving and construction of curb on BOSTON AVENUE, between the east line of 28th Street and the west line of 30th Street, in the City of San Diego, California.

2. That the boundary of the proposed district of lands to be assessed to pay the costs and expenses of said contemplated improvement is shown upon that certain plat on file in the office of the City Clerk of said City under Document No. 322367. Reference is hereby made to said plat for a particular description of such district.

3. That said proposed improvement and said proposed assessment is to be done and made under the provisions of that certain act of the legislature of California commonly known and designated as the "Improvement Act of 1911" (Statutes of 1911, p. 730), and

amendments thereto.

4. That, after considering the preliminary report of the City Engineer thereon and having determined the above matters, the initial view of this Council is that the said contemplated improvement is one in which the probable assessments will not exceed the limitations set up by the "Special Assessment, Investigation, Limitation and Majority Protest

Act of 1931.'

BE IT FURTHER RESOLVED, that the City Clerk of said City of San Diego be, and he is hereby authorized and directed to mail, prepaid, post cards, each with an addressed reply post card attached thereto, with the return postage thereon guaranteed, giving notice of said contemplated action, by addressing and mailing said cards to each person to whom land in the proposed assessment district is assessed on the last equalized County Assessment Roll, at his address as shown upon such roll, and to any person, whether owner in fee or having a lien upon, or legal or equitable interest in any land within said proposed district, who has filed his name and address and the designation of the land in which he is interested with the said City Clerk. Said return post card as sent out shall be addressed to the City Clerk of San Diego; said Clerk shall file his affidavit of mailing such notices and must include therein a list of the names and addresses to whom such notices were sent, all in manner and form as provided by law.

Passed and adopted by the said Council of the said City of San Diego, California,

this 20th day of August, 1940, by the following vote, to-wit:

YEAS - Councilmen: Simpson, Housh, Fish, Knox, Flowers and Mayor Benbough

NAYS - Councilmen: None

ABSENT-Councilman: Weggenman

(SEAL)

ATTEST: P.J.BENBOUGH

Mayor of the City of San Diego, California

FRED W. SICK

City Clerk of the City of San Diego, California

By AUGUST M. WADSTROM

Deputy
I HEREBY CERTIFY that the above and foregoing resolution was passed by the Council, of the said City of San Diego, at the time and by the vote, above stated.

(SEAL)

FRED W. SICK
City Clerk of the City of San Diego, California
By AUGUST M. WADSTROM

Deputy

RESOLUTION NO. 72087
RELATING TO PROPOSED ASSESSMENT FOR IMPROVEMENTS IN
PORTIONS OF THE ALLEYS IN BLOCKS J AND K, TRACT NUMBER
TWO OF ALTAVISTA SUBURB, FRANKLIN AVENUE AND OCEAN VIEW
BOULEVARD.

BE IT RESOLVED, By the Council of The City of San Diego, California, that it contemplates the passage of a resolution of intention to make certain improvements for which an assessment will be levied, and that it is hereby determined as follows:

1. That the proposed improvement consists of the installation of a 6" concrete sewer main, manholes and dead end in the ALLEYS IN BLOCKS J AND K, TRACT NUMBER TWO OF ALTAVISTA SUBURB, between the south line of Franklin Avenue and the north line of Ocean View Boulevard; FRANKLIN AVENUE, between the east line of Escuela Street and the west line of 48th Street; and OCEAN VIEW BOULEVARD, between the southerly prolongation of the east line of Escuela Street and the west line of Gloria Street, in the City of San Diego, California.

2. That the boundary of the proposed district of lands to be assessed to pay the costs and expenses of said contemplated improvement is shown upon that certain plat on file in the office of the City Clerk of said City under Document No. 322326. Reference is hereby

made to said plat for a particular description of such district.

3. That said proposed improvement and said proposed assessment is to be done and made under the provisions of that certain act of the legislature of California commonly known and designated as the "Improvement Act of 1911" (Statutes of 1911, p. 730), and amendments thereto.

4. That, after considering the preliminary report of the City Engineer thereon and having determined the above matters, the initial view of this Council is that the said contemplated improvement is one in which the probable assessments will not exceed the limitations set up by the "Special Assessment, Investigation, Limitation and Majority Protest Act of 1931."

BE IT FURTHER RESOLVED, that the City Clerk of said City of San Diego be, and he is hereby authorized and directed to mail, prepaid, post cards, each with an addressed reply post card attached thereto, with the return postage thereon guaranteed, giving notice of said contemplated action, by addressing and mailing said cards to each person to whom land in the proposed assessment district is assessed on the last equalized County Assessment Roll, at his address as shown upon such roll, and to any person, whether owner in fee or having a lien upon, or legal or equitable interest in any land within said proposed district, who has filed his name and address and the designation of the land in which he is interested with the said City Clerk. Said return post card as sent out shall be addressed to the City Clerk of San Diego; said Clerk shall file his affidavit of mailing such notices and must include therein a list of the names and addresses to whom such notices were sent, all in manner and form as provided by law.

Passed and adopted by the said Council of the said City of San Diego, California,

this 20th day of August, 1940, by the following vote, to-wit:

YEAS - Councilmen: Simpson, Housh, Fish, Knox, Flowers and Mayor Benbough

NAYS - Councilmen: None

ABSENT-Councilman: Weggenman

ATTEST: P.J.BENBOUGH
Mayor of the City of San Diego, California

(SEAL)

FRED W. SICK

City Clerk of the City of San Diego, California By AUGUST M. WADSTROM

Deputy

I HEREBY CERTIFY that the above and foregoing resolution was passed by the Council of the said City of San Diego, at the time and by the vote, above stated.

(SEAL)

FRED W. SICK
City Clerk of the City of San Diego, California
By AUGUST M. WADSTROM

Deputy .

RESOLUTION NO. 72088
RELATING TO PROPOSED ASSESSMENT FOR IMPROVEMENTS
IN PORTIONS OF THE ALLEY IN BLOCK M, TRACT NUMBER
TWO OF ALTAVISTA SUBURB, AND FRANKLIN AVENUE.

BE IT RESOLVED, By the Council of The City of San Diego, California, that it contemplates the passage of a resolution of intention to make certain improvements for which an assessment will be levied, and that it is hereby determined as follows:

1. That the proposed improvement consists of the installation of a 6" concrete sewer main, manhole and dead end in the ALLEY IN BLOCK M, TRACT NUMBER TWO OF ALTAVISTA SUBURB, between the south line of Imperial Avenue and the north line of Franklin Avenue; and FRANKLIN AVENUE, between the east line of 47th Street and the west line of Escuela Street, in the City of San Diego, California.

2. That the boundary of the proposed district of lands to be assessed to pay the costs and expenses of said contemplated improvement is shown upon that certain plat on file in the office of the City Clerk of said City under Document No. 322325. Reference is hereby made to said plat for a particular description of such district.

3. That said proposed improvement and said proposed assessment is to be done and made under the provisions of that certain act of the legislature of California commonly known and designated as the "Improvement Act of 1911" (Statutes of 1911, p. 730), and amendments thereto.

4. That, after considering the preliminary report of the City Engineer thereon and having determined the above matters, the initial view of this Council is that the said contemplated improvement is one in which the probable assessments will not exceed the limitations set up by the "Special Assessment, Investigation, Limitation and Majority Protest Act of 1931."

BE IT FURTHER RESOLVED, that the City Clerk of said City of San Diego be, and he is hereby authorized and directed to mail, prepaid, post cards, each with an addressed reply post card attached thereto, with the return postage thereon guaranteed, giving notice of said contemplated action, by addressing and mailing said cards to each person to whom land in the proposed assessment district is assessed on the last equalized County Assessment Roll, at his address as shown upon such roll, and to any person, whether owner in fee or having a lien upon, or legal or equitable interest in any land within said proposed district, who has filed his name and address and the designation of the land in which he is interested with the said City Clerk. Said return post card as sent out shall be addressed to the City Clerk of San Diego; said Clerk shall file his affidavit of mailing such notices and must include therein a list of the names and addresses to whom such notices were sent, all in manner and form as provided by law.

Passed and adopted by the said Council of the said City of San Diego, California,

this 20th day of August, 1940, by the following vote, to-wit:

YEAS - Councilmen: Simpson, Housh, Fish, Knox, Flowers and Mayor Benbough

NAYS - Councilmen: None

ABSENT-Councilman: Weggenman

(SEAL)

ATTEST: P.J.BENBOUGH

Mayor of the City of San Diego, California

FRED W. SICK

ty Clerk of the City of San Diego, California

City Clerk of the City of San Diego, California
By AUGUST M. WADSTROM

Deputy
I HEREBY CERTIFY that the above and foregoing resolution was passed by the Council of said City of San Diego, at the time and by the vote, above stated.
FRED W. SICK

(SEAL)

City Clerk of the City of San Diego, California
By AUGUST M. WADSTROM

Deputy

RESOLUTION NO. 72089
RELATING TO PROPOSED ASSESSMENT FOR IMPROVEMENTS
IN THE ALLEY IN BLOCK 60, UNIVERSITY HEIGHTS.

BE IT RESOLVED, By the Council of The City of San Diego, California, that it contemplates the passage of a resolution of intention to make certain improvements for which an assessment will be levied, and that it is hereby determined as follows:

1. That the proposed improvement consists of the grading, paving and otherwise improving of the ALLEY IN BLOCK 60, UNIVERSITY HEIGHTS, between the south line of Madison Avenue and the north line of Tract 3, Partition Map of the East 1/2 of Pueblo Lot G, in the City of San Diego, California.

2. That the boundary of the proposed district of lands to be assessed to pay the costs and expenses of said contemplated improvement is shown upon that certain plat on file in the office of the City Clerk of said City under Document No. 322185. Reference is hereby made to said plat for a particular description of such district.

3. That said proposed improvement and said proposed assessment is to be done and made under the provisions of that certain act of the legislature of California commonly known and designated as the "Improvement Act of 1911" (Statutes of 1911, p. 730), and amendments thereto.

4. That, after considering the preliminary report of the City Engineer thereon and having determined the above matters, the initial view of this Council is that the said contemplated improvement is one in which the probable assessments will not exceed the limitations set up by the "Special Assessment, Investigation, Limitation and Majority Protest Act of 1931."

BE IT FURTHER RESOLVED, that the City Clerk of said City of San Diego be, and he is hereby authorized and directed to mail, prepaid, post cards, each with an addressed reply post card attached thereto, with the return postage thereon guaranteed, giving notice of said contemplated action, by addressing and mailing said cards to each person to whom land in the proposed assessment district is assessed on the last equalized County Assessment Roll, at his address as shown upon such roll, and to any person, whether owner in fee or having a lien upon, or legal or equitable interest in any land within said proposed district,

who has filed his name and address and the designation of the land in which he is interested with the said City Clerk. Said return post card as sent out shall be addressed to the City Clerk of San Diego; said Clerk shall file his affidavit of mailing such notices and must include therein a list of the names and addresses to whom such notices were sent, all in manner and form as provided by law.

Passed and adopted by the said Council of the said City of San Diego, California,

this 20th day of August, 1940, by the following vote, to-wit:

YEAS - Councilmen: Simpson, Housh, Fish, Knox, Flowers and Mayor Benbough

NAYS - Councilmen: None

ABSENT-Councilman: Weggerman

(SEAL)

ATTEST: P.J.BENBOUGH Mayor of the City of San Diego, California

FRED W. SICK

City Clerk of the City of San Diego, California By AUGUST M. WADSTROM

Deputy

I HEREBY CERTIFY that the above and foregoing resolution was passed by the Council of the said City of San Diego, at the time and by the vote, above stated.

(SEAL)

FRED W. SICK City Clerk of the City of San Diego, California By AUGUST M. WADSTROM

Deputy

RESOLUTION NO. 72090

BE IT RESOLVED By the Council of the City of San Diego, as follows: That the Diagram of the property affected or benefited by the work of improvement to be done on The Alley in Block 152, University Heights, in said City of San Diego, as described in Resolution of Intention No. 71109, and to be assessed to pay the expenses thereof, which said diagram has been made by the City Engineer of The City of San Diego, California, pursuant to directions from this Council, and which said diagram is dated August 14th, 1940, be, and the same is hereby approved.

And the Clerk of said City is directed at the same time of this approval, to certify the fact and date thereof, and to immediately deliver said diagram so certified to the

City Engineer of said City.

RESOLUTION NO. 72091

BE IT RESOLVED By the Council of the City of San Diego, as follows: That the Diagram of the property affected or benefited by the work of improvement to be done on The Alley in Block C, Altadena and a portion of Thorn Street, in said City of San Diego, as described in Resolution of Intention No. 71344, and to be assessed to pay the expenses thereof, which said diagram has been made by the City Engineer of The City of San Diego, California, pursuant to directions from this Council, and which said diagram is dated August 15th, 1940, be, and the same is hereby approved.

And the Clerk of said City is directed at the same time of this approval, to certify the fact and date thereof, and to immediately deliver said diagram so certified to the

City Engineer of said City.

RESOLUTION NO. 72092

WHEREAS, the City Manager has recommended that the City purchase portions of Lots 62 to 71, both inclusive, Gilcher Tract, as and for apportion of College Avenue, in the City of San Diego, for the sum of \$1500.00, said recommendation being filed in the office of the City Clerk under Document No. 322309; NOW, THEREFORE,

BE IT RESOLVED, By the Council of The City of San Diego, as follows: That the City Manager be, and he is hereby authorized to purchase portions of Lots 62 to 71, both inclusive, Gilcher Tract, as particularly described in said Document No. 322309, for the extension of College Avenue, in said City, for the sum of One Thousand Five Hundred Dollars (\$1500.00); and said City Manager is hereby authorized to draw requisition on "Outlay" (Purchase, various properties), General Appropriations, as provided by Section

34 of Ordinance No. 1880 of the ordinances of said City, in the amount hereinabove set forth. BE IT FURTHER RESOLVED, that the City Manager be, and he is hereby authorized to expend the sum of Thirty Dollars (\$30.00), or any portion thereof, necessary for the payment of any escrow charges or incidental expenses in connection with the purchase of said property, said funds to be withdrawn by requisition of the City Manager from said "Outlay"

Approved as to form by H.B.DANIEL Passed and adopted by the said Council of the said City of San Diego, California, this 20th day of August, 1940, by the following vote, to-wit:

YEAS - Councilmen: Simpson, Housh, Fish, Knox, Flowers and Mayor Benbough

(Purchase, various properties), General Appropriations.

NAYS - Councilmen: None ABSENT-Councilman: Weggenman

(SEAL)

ATTEST: P.J.BENBOUGH Mayor of the City of San Diego, California FRED W. SICK

City Clerk of the City of San Diego, California By AUGUST M. WADSTROM

Deputy I HEREBY CERTIFY that the above and foregoing resolution was passed by the Council of the said City of San Diego, at the time and by the vote, above stated.

(SEAL)

FRED W. SICK City Clerk of the City of San Diego, California By AUGUST M. WADSTROM

Deputy

RESOLUTION NO. 72093

BE IT RESOLVED By the Council of the City of San Diego, as follows: That the City Attorney is hereby authorized to prepare and submit to the Council a resolution setting the sum of \$675.00, plus the cost of advertising, as the minimum figure for the sale, at public auction, of the southerly 1/2 of Lot 4, in Block 436, Old San Diego on which Harry B. Schultheiss et al. requested the Council to conduct a sale. Approved as to form by H.B.DANIEL

RESOLUTION NO. 72094

WHEREAS, the recommendation of the City Manager, filed in the office of the City Clerkeunder Document No. 314097, that the southerly 1/2 of Lot 4, in Block 436, of Old San Diego, is not needed for the purpose Or which said property was acquired and that the same be sold, was approved and adopted by the Council of said City on June 20, 1939; and WHEREAS, the above described property is not needed for any useful public purpose;

WHEREAS, the appraisal of Russel Aber, filed under Document No. 322459 in the office of said City Clerk, sets a value of \$675.00 on the southerly 1/2 of Lot 4, in Block 436, of Old San Diego; and

WHEREAS, the Council, by Resolution No. 72093, adopted August 20, 1940, has set the sum of \$675.00 as the minimum amount they will consider for the sale of said parcel of land; NOW, THEREFORE,

BE IT RESOLVED, By the Council of The City of San Diego, as follows:

That the Purchasing Agent of said City be, and he is hereby authorized to publish a notice in the official newspaper of said City of the intention of said Council to dispose of the above described property by a sale at public auction pursuant to the provisions of Sec. 9.03 of the Administrative Code of said City.

Passed and adopted by the said Council of the said City of San Diego, California,

this 20th day of August, 1940, by the following vote, to-wit:

YEAS - Councilmen: Simpson, Housh, Fish, Knox, Flowers and Mayor Benbough

NAYS - Councilmen: None

ABSENT-Councilman: Weggenman

(SEAL)

ATTEST: P.J.BENBOUGH
Mayor of the City of San Diego, California
FRED W. SICK

City Clerk of the City of San Diego, California By AUGUST M. WADSTROM

Deputy

I HEREBY CERTIFY that the above and foregoing resolution was passed by the Council of the said City of San Diego, at the time and by the vote, above stated.

(SEAL)

FRED W. SICK
City Clerk of the City of San Diego, California
By AUGUST M. WADSTROM

Deputy .

RESOLUTION NO. 72095

BE IT RESOLVED By the Council of The City of San Diego, as follows:

That the City Manager of The City of San Diego be, and he is hereby authorized and directed to make and execute, for and on behalf of The City of San Diego, a contract with Mr. George Buck, Actuary of the City of New York, New York, for the furnishing of actuarial services in connection with the valuations of the existing Police Relief and Pension Fund and the existing Firemen's Relief and Pension Fund of The City of San Diego, for the sum of twelve hundred dollars (\$1200.00), payable upon receipt of such completed report.

Presented by F.A.RHODES
Approved as to form by H.B.DANIEL

Passed and adopted by the said Council of the City of San Diego, California, this 20th day of August, 1940, by the following vote, to-wit:

YEAS - Councilmen: Simpson, Housh, Fish, Knox, Flowers and Mayor Benbough

NAYS - Councilmen: None ABSENT-Councilman: Weggenman

(SEAL)

ATTEST: P.J.BENBOUGH
Mayor of the City of San Diego, California

FRED W. SICK
City Clerk of the City of San Diego, California
By AUGUST M. WADSTROM

Deputy -

I HEREBY CERTIFY that the above and foregoing resolution was passed by the Council of the said City of San Diego, at the time and by the vote, above stated.

FRED W. SICK

(SEAL)

City Clerk of the City of San Diego, California
By AUGUST M. WADSTROM

Deputy

RESOLUTION NO. 72096

BE IT RESOLVED by the Council of The City of San Diego, as follows:
That The City of San Diego does hereby accept the terms and conditions contained in the draft of that certain revocable permit to be executed by the United States of America granting to The City of San Diego permission to construct and maintain a forty-two inch sewer outfall line across the Naval Destroyer Base, San Diego, California, in the location particularly described as follows:

Commencing at a point on the center line of Fisher Street distant 46 feet, measured along said center line, South 50° 42' 30" East from its intersection with the northwesterly line of Una Street; thence South 31° 34' 40" West, a distance of 311.59 feet to an intersection with the northeasterly boundary line of the Destroyer Base property, the true point of beginning; thence continuing South 31° 34' 40" West, a distance of 613.66 feet to a point; thence South 54° 36' 05" West, a distance of 36.00 feet to an intersection with a line parallel with and distant 20 feet northwesterly from the southeasterly boundary line of said Destroyer Base property, being also the southwesterly prolongation of the southeasterly boundary line of the City of San Diego; thence South 71° 43' 05" West along said parallel line to the southwesterly boundary line of said Destroyer Base property, being also the United States Bulkhead line of the Bay of San Diego.

United States Bulkhead line of the Bay of San Diego.

BE IT FURTHER RESOLVED that the Mayor and City Clerk be, and they are hereby authorized and directed, on behalf of The City of San Diego, to execute said revocable permit in acknowledgement of the acceptance of the terms and conditions therein set forth.

Presented by F.A.RHODES

Approved as to form by H.B.DANIEL Passed and adopted by the said Council of the said City of San Diego, California, this 20th day of August, 1940, by the following vote, to-wit:

YEAS - Councilmen: Simpson, Housh, Fish, Knox, Flowers and Mayor Benbough

NAYS - Councilmen: None

ABSENT-Councilman: Weggenman

(SEAL)

ATTEST: P.J.BENBOUGH
Mayor of the City of San Diego, California
FRED W. SICK
City Clerk of the City of San Diego, California
By AUGUST M. WADSTROM

Deputy ssed by the Council

I HEREBY CERTIFY that the above and foregoing resolution was passed by the Council

of the said City of San Diego, at the time and by the vote, above stated. FRED W. SICK

(SEAL)

City Clerk of the City of San Diego, California
By AUGUST M. WADSTROM

Deputy

I HEREBY CERTIFY that the above and foregoing is a full, true and correct copy of Resolutions Nos. 72052 to 72096 inclusive of the Resolutions of the City of San Diego, California, as passed and adopted by the Council of said City on the 20th day of August,1940 FRED W. SICK

City Clerk of the City of San Diego, California

By Helen M. Willia Deputy

RESOLUTION NO. 72097

BE IT RESOLVED by the Council of the City of San Diego, as follows:

That the protest of B.O.Larsen, filed in the office of the City Clerk on August
8, 1940, under Document No. 322280, against the Engineer's estimate on the cost for the proposed work of improving the Alley in Block K, Altadena, between the north line of Redwood Street and the south line of Thorn Street, be and it is hereby denied, and all other protests are hereby denied.

RESOLUTION NO. 72098 ROSEVILLE LIGHTING DISTRICT NO. 1.

BE IT RESOLVED by the Council of the City of San Diego, as follows:

That the proposed assessment of the total amount of the costs and expenses of the work or improvement of furnishing electric current for the lighting of VOLTAIRE STREET,
WHITTIER STREET, XENOPHON STREET, YONGE STREET, EDITH LANE, PLUM STREET and WILLOW STREET,
WITHIN the limits and as particularly described in Resolution of Intention No. 71813, adopted by the Council July 16, 1940, made and filed with the Clerk of said Council by the City Engineer of said City of San Diego, and which said proposed assessment is contained in the document entitled, "Engineer's Report and Assessment for Roseville Lighting District No. 1," filed in the office of said City Clerk July 22, 1940, be, and the same is hereby confirmed.

BE IT FURTHER RESOLVED, that the report of said City Engineer, heretofore made and filed with the Clerk of said Council, being contained in said document hereinabove referred to, be, and the same is hereby adopted as a whole.

R E S O L U T I O N NO. 72099

BE IT RESOLVED by the Council of the City of San Diego, as follows:
A license is hereby granted to Fox West Coast Theatres, by G. Gallagher, City Manager, to operate the State Theatre, at El Cajon Boulevard and 47th Street, starting August 28, 1940, on a quarterly basis. The theater has a seating capacity of 1012; and shall be operated as a motion picture house.

RESOLVED by the Council of the City of San Diego, as follows:

The petition of American Legion, San Diego Post #6, for free electrical permit and free inspection, to use and install open type temporary the electric wiring and lighting equipment in connection with Crafts 20 Big Shows at the foot of Market Street, from August 29 to September 8, 1940, is hereby granted, provided all equipment and rides are safely installed.

This resolution does not grant a free license for exhibiting the show, for which the usual license fee shall be paid.

R E S O L U T I O N NO. 72101
BE IT RESOLVED by the Council of the City of San Diego, as follows:
The petition of W. Harris, 2629 J Street, for payment of license fee on a monthly basis or in accordance with the number of cars to be parked, for operation of automobile parking lots, be and it is hereby denied.

RESOLUTION NO.72102

BE IT RESOLVED by the Council of the City of San Diego, as follows:

The petition for paving the Alley in Block 150, University Heights, contained in Document No. 322541, be and it is hereby granted. Type of pavement to be 6" cement concrete.

The City Engineer is hereby authorized and directed to prepare and submit a plat of the district to be assessed for the proposed improvement.

RESOLUTION NO. 72103
BE IT RESOLVED by the Council of the City of San Diego, as follows:
The petition for paving 32nd Street between Cedar Street and Elm Street and Date Street between 32nd Street and Bancroft Street, contained in Document No. 322359, be and it is hereby granted. Type of pavement to be 4" asphalt concrete.
The City Engineer is hereby authorized and directed to prepare and submit a plat of the district to be assessed for the proposed improvement.

RESOLUTION NO. 72104

BE IT RESOLVED by the Council of the City of San Diego, as follows:

That the report and recommendation of the City Manager and the Water Commission, dated August 22nd, 1940, filed with the City Clerk, bearing Document No. 322580, relative to the incurrence of a bonded indebtedness of \$1,300,000.00 for the purpose of making improvements, extensions and additions to the water distribution system of The City of San Diego, and the incurrence of a bonded indebtedness of \$3,000,000.00 for the construction of the San Vicente Dam project for the purpose of developing, impounding, conserving, storing and distributing an additional water supply for the use of the inhabitants of said City, be, and the same is hereby approved and accepted.

RESOLUTION NO. 72105
BE IT RESOLVED by the Council of the City of San Diego, as follows:
The recommendation of the City Manager that the Mayor call a conference for the purpose of improving the organization as outlined in the Major Disaster Chart, be and it is

hereby adopted.

BE IT FURTHER RESOLVED, that the Mayor be and he is hereby authorized and requested to proceed along the lines suggested by the Manager in his communication to the Mayor and City Council, dated August 26, 1940.

R E S O L U T I O N NO. 72106 BERIT RESOLVED by the Council of the City of San Diego, as follows: The petition of Apostelic Faith Church, 16th and E Streets, by Joseph Szabo, Pastor, for permission to conduct street meetings at the northeast corner of 12th Avenue and E Street on Wednesday and Saturday evenings at 7:00 be and it is hereby denied.

R E S O L U T I O N NO. 72107
BE IT RESOLVED by the Council of the City of San Diego, as follows:
The City Manager and a member of the City Council be and they are hereby authorized to attend the meeting of the California Highway Commission in Santa Barbara on Friday, August 30, for the purpose of urging that funds be provided for construction of a road around San Vicente Reservoir Basin.

BE IT FURTHER RESOLVED that said City Manager and member of the City Council be and they are hereby authorized to incur the necessary expenses in connection with said trip!

RESOLUTION NO. 72108

BE IT RESOLVED by the Council of the City of San Diego, as follows: The City Health Department is hereby authorized to permit a deviation from the provisions of Plumbing Code Ordinance No. 11648 for the installation of twenty emergency floor drains at the Consolidated Aircraft Corporation's new building, under permit No. 1894. The work to be under the supervision of the Bureau of Sanitation, City Health Department, and be done by A.O.REED Plumbing Company.

RESOLUTION NO. 72109

BE IT RESOLVED by the Council of the City of San Diego, as follows: A permit is hereby granted to Roy E. Barnett, 3603 Florida Street, one automobilefor-hire, in accordance with application on file in the office of the City Clerk, bearing Document No. 321797.

R E S O L U T I O N NO. 72110

BE IT RESOLVED by the Council of the City of San Diego, as follows: The City Manager is hereby authorized and directed to cause a No Parking Zone to be painted on the east side of 28th Street from the south property line on University Avenue to a point 332 feet southerly thereof, and a No Parking zone on the west side of 28th Street from the south property line on University Avenue to a point 83 feet southerly thereof.

RESOLUTION NO. 72111
BE IT RESOLVED by the Council of the City of San Diego, as follows:
The petition of S.J.Gillett, First Aid Drug Store, 734 Ventura Place, Mission Beach, for a loading zone in front of that store, We and it is hereby granted. The City Manager is hereby authorized and directed to cause an eighteen-foot loading zone to be painted at the location mentioned.

 $$\rm R\ E\ S\ O,\ L\ U\ T\ I\ O\ N\ NO.\ 72112\ BE\ IT\ RESOLVED\ by\ the\ Council\ of\ the\ City\ of\ San\ Diego,\ as\ follows:$ The license of Earl W. Workman, 1217 - 9th Avenue, to drive a taxicab, (taxidriver s license #276) be and it is hereby revoked.

RESOLUTION NO. 72113

BE IT RESOLVED by the Council of the City of San Diego, as follows: The Traffic Commission is hereby requested to re-check the police records of all holders of taxicab driver licenses.

RESOLUTION NO. 72114

BE IT RESOLVED by the Council of the City of San Diego, as follows: The San Diego Consolidated Gas & Electric Company is hereby authorized and directed to install a 400 c.p. street light at the intersection of Radio Road and Winnett Street and at 40th Street and Imperial Avenue, south intersection.

RESOLUTION NO. 72115

BE IT RESOLVED by the Council of the City of San Diego, as follows: That the bid of C.A.Gray to furnish The City of San Diego with Item E - one 12 ton flat bed truck chassis and cab for the sum of \$911.81 be, and the same is hereby accepted; and the contract for furnishing same is hereby awarded to said C.A.Gray.

BE IT FURTHER RESOLVED that the City Manager of the City of San Diego is hereby authorized and instructed to enter into and execute on behalf of the City of San Diego, a contract with said C.A.Gray for furnishing of said truck, pursuant to the plans and specifi-

cations therefor on file in the office of the City Clerk. Approved as to form: H.B.DANIEL

CERTIFICATE OF CITY AUDITOR AND COMPTROLLER. I HEREBY CERTIFY that the indebtedness and obligation to be incurred by the contract or agreement authorized by the hereto attached resolution, can be incurred without the violation of any of the provisions of the Charter of the City of San Diego; and |I do hereby further certify, in conformity with the requirements of Section 80 of the Charter of the City of San Diego, that sufficient moneys to meet the obligations of said contract are actually in the Treasury, or are anticipated to come into the Treasury, to the credit of the appropriation from which the same are to be drawn, and that the said moneys now actually in the Treasury, together with the moneys anticipated to come into the Treasury, to the credit of said appropriation, are otherwise unencumbered.

Dated August 26, 1940. J.S.BARBER Auditor and Comptroller of the City of San Diego, California; To be paid out of GE 5 - Not to exceed \$911.81.

RESOLUTION NO. 72116

BE IT RESOLVED by the Council of the City of San Diego, as follows:

That the bid of J.R.Townsend Co., Inc. to furnish The City of San Diego with Item

H - one 2 to 3 ton truck chassis and cab for the sum of \$1483.83 be, and the same is hereby accepted; and the contract for furnishing same is hereby awarded to said J.R.Townsend Co.,

Inc.

BE IT FURTHER RESOLVED that the City Manager of The City of San Diego is hereby authorized and instructed to enter into and execute on behalf of The City of San Diego, a contract with said J.R.Townsend Co., Inc., pursuant to the plans and specifications therefor on file in the office of the City Clerk.

Approved as to form H.B.DANIEL

CERTIFICATE OF CITY AUDITOR AND COMPTROLLER

I HEREBY CERTIFY that the indebtedness and obligation to be incurred by the contract or agreement authorized by the hereto attached resolution, can be incurred without the violation of any of the provisions of the Charter of The City of San Diego; and I do hereby further certify, in conformity with the requirements of Section 80 of the Charter of The City of San Diego, that sufficient moneys to meet the obligations of said contract are actually in the Treasury, or are anticipated to come into the Treasury, to the credit of the appropriation from which the same are to be drawn, and that the said moneys now actually in the Treasury, together with the moneys anticipated to come into the Treasury, to the credit of said appropriatiom, are otherwise unencumbered.

Dated August 26, 1940.

J.S.BARBER

Auditor and Comptroller of the City of San Diego, California. To be paid out of GE 5 Not to exceed \$1,483.83.

RESOLVED by the Council of the City of San Diego, as follows:
That the bid of the Campbell Chevrolet Co. to furnish The City of San Diego with
Item F - four 1/2 ton pickup trucks for the sum of \$2437.60 be, and the same is hereby accepted; and the contract for furnishing same is hereby awarded to said Campbell Chevrolet

BE IT FURTHER RESOLVED .that the City Manager of The City of San Diego is hereby authorized and instructed to enter into and execute on behalf of The City of San Diego, a contract with said Campbell Chevrolet Co. for furnishing of said pickup trucks, pursuant to the plans and specifications therefor on file in the office of the City Clerk.

Approved as to form H.B.DANIEL

I HEREBY CERTIFY that the indebtedness and obligation to be incurred by the contract or agreement authorized by the hereto attached resolution, can be incurred without the violation of any of the provisions of the Charter of The City of San Diego; and I do hereby further certify, in conformity with the requirements of Section 80 of the Charter of The City of San Diego, that sufficient moneys to meet the obligations of said contract are actually in the Treasury, or are anticipated to come into the Treasury, to the credit of the appropriation from which the same are to be drawn, and that the said moneys now actually in the Treasury, together with the moneys anticipated to come into the Treasury, to the credit of said appropriation, are otherwise unencumbered.

Dated August 26, 1940.

J.S.BARBER

To be paid out of GE 5 - Not to exceed \$2,437.60

Auditor and Comptroller of the City of San Diego, California

RESOLUTION NO. 72118

BE IT RESOLVED by the Council of the City of San Diego, as follows:

That the bid of the City Chevrolet Co. to furnish The City of San Diego with Item

Tour 1/2 ton pickup trucks for the sum of \$2437.60. The fand the same is hereby accepted;

and the contract for furnishing same is hereby awarded to said City Chevrolet Co.

BE IT FURTHER RESOLVED that the City Manager of The City of San Diego is hereby authorized and instructed to enter into and execute on behalf of The City of San Diego, a contract with said City Chevrolet Co. for furnishing of said pickup trucks, pursuant to the plans and specifications therefor on file in the office of the City Clerk.

Approved as to form H.B.DANIEL

CERTIFICATE OF CITY AUDITOR AND COMPTROLLER
I HEREBY CERTIFY that the indebtedness and obligation to be incurred by the contract or agreement authorized by the hereto attached resolution, can be incurred without the violation of any of the provisions of the Charter of The City of San Diego; and I do hereby further certify, in conformity with the requirements of Section 80 of the Charter of The City of San Diego, that sufficient moneys to meet the obligations of said contract are actually in the Treasury, or are anticipated to come into the Treasury, to the credit of the appropriation from which the same are to be drawn, and that the said moneys now actually in the Treasury, together with the moneys anticipated to come into the Treasury, to the credit of said appropriation, are otherwise unencumbered.

Dated August 26, 1940.

J.S.BARBER

Auditor and Comptroller of the City of San Diego, California
To be paid out of GE 5 - Not to exceed \$3,220.92

RESOLUTION NO. 72119

BE IT RESOLVED by the Council of the City of San Diego, as follows:

That the bid of the Southern Machinery Co. to furnish The City of San Diego with an air compressor for the sum of \$1719.07 be, and the same is hereby accepted; and the contract for furnishing same is hereby awarded to said Southern Machinery Co.

BE IT FURTHER RESOLVED that The City Manager of The City of San Diego is hereby authorized and instructed to enter into and execute on behalf of The City of San Diego, a contract with said Southern Machinery Co., pursuant to the plans and specifications therefor on file in the office of the City Clerk.

Approved as to form H.B.DANIEL

CERTIFICATE OF CITY AUDITOR AND COMPTROLLER
I HEREBY CERTIFY that the indebtedness and obligation to be incurred by the contract or agreement authorized by the hereto attached resolution, can be incurred without the violation of any of the provisions of the Charter of The City of San Diego; and I do hereby further certify, in conformity with the requirements of Section 80 of the Charter of The City of San Diego, that sufficient moneys to meet the obligations of said contract are actually in the Treasury, or are anticipated to come into the Treasury, to the credit of the appropriation from which the same are to be drawn, and that the said moneys now actually in the Treasury,

and Item G-one sedan delivery for the sum of \$783.32 together with the moneys anticipated to come into the Treasury, to the credit of said appropriation, are otherwise unencumbered.

Dated August 26, 1940.

J.S.BARBER

Auditor and Comptroller of the City of San Diego, California

To be paid out of GE 5 Not to exceed \$1,719.07

RESOLÚTION NO. 72120

BE IT RESOLVED by the Council of the City of San Diego, as follows: That the bid of Andy Woods to furnish The City of San Diego with Item B - one $1\frac{1}{2}$ ton truck chassis for the sum of \$1122.70; Item C - two $1\frac{1}{2}$ ton flat bed truck chassis body and cab for the sum of \$1771.60; Item D - one $1\frac{1}{2}$ ton truck chassis and cab for the sum of \$844.60; Item I - One $1\frac{1}{4}$ to $1\frac{1}{2}$ ton truck, canopy top for the sum of \$1030.00 be, and the same is hereby accepted; and the contract for furnishing same is hereby awarded to said Andy Woods.

BE IT FURTHER RESOLVED that the City Manager of The City of San Diego is hereby authorized and instructed to enter into and execute on behalf of The City of San Diego, a contract with said Andy Woods for furnishing of said trucks, pursuant to the plans and

specifications therefor on file in the office of the City Clerk.

Approved as to form H.B.DANIEL

I HEREBY CERTIFY that the indebtedness and obligation to be incurred by the contract or agreement authorized by the hereto attached resolution, can be incurred without the violation of any of the provisions of the Charter of The City of San Diego; and I do hereby further certify, in conformity with the requirements of Section 80 of the Charter of The City of San Diego, that sufficient moneys to meet the obligations of said contract are actually in the Treasury, or are anticipated to come into the Treasury, to the credit of the appropriation from which the same are to be drawn, and that the said moneys now actually in the Treasury, together with the moneys ancitipated to come into the Treasury, to the credit of said appropriation, are otherwise unencumbered.

Dated August 26, 1940.

J.S.BARBER

Auditor and Comptroller of the City of San Diego, California To be paid out of GE 5 - Not to exceed \$4,768.90.

RESOLUTION NO. 72121

BE IT RESOLVED by the Council of the City of San Diego, as follows:

That the bid of the International Harvester Co., Inc. to furnish The City of San
Diego with Item A - one 3½ ton truck chassis for the sum of \$1886.84 be, and the same is
hereby accepted; and the contract for furnishing same is hereby awarded to said International Harvester Co., Inc.

BE IT FURTHER RESOLVED that the City Manager of The City of San Diego is hereby authorized and instructed to enter into and execute on behalf of The City of San Diego, a contract with said International Harvester Co., Inc. for furnishing of said truck chassis, pursuant to the plans and specifications therefor on file in the office of the City Clerk.

Approved as to form H.B.DANIEL

CERTIFICATE OF CITY AUDITOR AND COMPTROLLER

I HEREBY CERTIFY that the indebtedness and obligation to be incurred by the contract or agreement authorized by the hereto attached resolution, can be incurred without the violation of any of the provisions of the Charter of The City of San Diego; and I do hereby further certify, in conformity with the requirements of Section 80 of the Charter of The City of San Diego, that sufficient moneys to meet the obligations of said contract are actually in the Treasury, or are anticipated to come into the Treasury, to the credit of the appropriation from which the same are to be drawn, and that the said moneys now actually in the Treasury, together with the moneys anticipated to come into the Treasury, to the credit of said appropriation, are otherwise unencumbered.

Dated August 26, 1940.

J.S.BARBER

Auditor and Comptroller of the City of San Diego, California To be paid out of GE 5 - Not to exceed \$1,886.84.

RESOLUTION NO. 72122

BE IT RESOLVED by the Council of the City of San Diego, as follows:

That the bid of the Coast Electric Company to furnish The City of San Diego with
4250 lineal feet of 4/0 single conductor, 19 strand, copper cable with single layer insulation, for the sum of \$986.00 plus tax be, and the same is hereby accepted; and the contract for furnishing same is hereby awarded to said Coast Electric Company.

BE IT FURTHER RESOLVED that the City Manager of The City of San Diego is hereby authorized and instructed to enter into and execute on behalf of The City of San Diego, a contract with said Coast Electric Company for furnishing of said copper cable, pursuant to the plans and specifications therefor on file in the office of the City Clerk.

That the City Clerk return all bid checks submitted herewith, with the exception

of checks . submitted by the low and the second low bidder.

Approved as to form D.L.AULT
CERTIFICATE OF CITY AUDITOR AND COMPTROLLER

I HEREBY CERTIFY that the indebtedness and obligation to be incurred by the contract or agreement authorized by the hereto attached resolution, can be incurred without the violation of any of the provisions of the Charter of The City of San Diego; and I do hereby further certify, in conformity with the requirements of Section 80 of the Charter of The City of San Diego, that sufficient moneys to meet the obligations of said contract are actually in the Treasury, or are anticipated to come into the Treasury, to the credit of the appropriation from which the same are to be drawn, and that the said moneys now actually in the Treasury, together with the moneys anticipated to come into the Treasury, to the credit of said appropriation, are otherwise unencumbered.

Dated August 26, 1940.

J.S.BARBER

Auditor and Comptroller of the City of San Diego, California To be paid out of Water Fund FA 5 - Not to exceed \$1,016.00

RESOLUTION NO. 72123

BE IT RESOLVED by the Council of the City of San Diego, as follows:
That the bid of the General Electric Supply Corporation to furnish The City of
San Diego with its requirements of Mazda lamps for a period of one year commencing September
1, 1940, on their bid on discount from lists of 33% on standard packages, and 28% on broken

packages, with 2% discount 30 days, plus tax, be and the same is hereby accepted; and the contract for furnishing same is hereby awarded to said General Electric Supply Corporation.

BE IT FURTHER RESOLVED that the City Manager of The City of San Diego is hereby authorized and instructed to enter into and execute on behalf of The City of San Diego, a contract with said General Electric Supply Corporation for furnishing of said Mazda lamps, pursuant to the plans and specifications therefor on file in the office of the City Clerk.

That the City Clerk return all bid checks submitted herewith, with the exception of checks submitted by the low and the second low bidder.

Approved as to form D.L.AULT

CERTIFICATE OF CITY AUDITOR AND COMPTROLLER
I HEREBY CERTIFY that the indebtedness and obligation to be incurred by the contract or agreement authorized by the hereto attached resolution, can be incurred without the violation of any of the provisions of the Charter of The City of San Diego; and I do hereby further certify, in conformity with the requirements of Section 80 of the Charter of The City of San Diego, that sufficient moneys to meet the obligations of said contract are actually in the Treasury, or are anticipated to come into the Treasury, to the credit of the appropriation from which the same are to be drawn, and that the said moneys now actually in the Treasury, together with the moneys anticipated to come into the Treasury, to the credit of said appropriation, are otherwise unencumbered.

Dated August 26, 1940.

J.S.BARBER

Auditor and Comptroller of the City of San Diego, California.

To be paid out of Stores Revolving Fund - Not to exceed \$10,000.00

RESOLUTION NO. 72124

BE IT RESOLVED by the Council of the City of San Diego, as follows:
The Mission Beach control and development committee, consisting of Mayor P. J.
Benbough, City Manager F.A.Rhodes and Councilman Fred W. Simpson, is hereby revived.

Documents Nos. 322555, 322608 and 322609, from Wayne W. Dailard, et al, be and they are hereby referred to said committee for report as follows:

1. The amount the City has invested in the Mission Beach Amusement plant this year.
2. A comparative statement of revenues received by the City this year and last year
3. A report on the amount of money paid for maintenance of the swimming pool, and

a statement of receipts therefrom.

R E S O L U T I O N NO. 72125

BE IT RESOLVED by the Council of the City of San Diego, as follows:

The petition of California-Arizona Sales Agency, Inc., and J.C.Doney, Inc., for a loading zone on the south side of G Street west of State Street, be and it is hereby granted.

The City Manager is hereby authorized and directed to cause a fifty-foot loading zone to be painted on the south side of G Street, west from the west property line of State Street.

RESOLUTION NO. 72126 Alley in Block 1, Carmel Heights

BE IT RESOLVED, by the Council of the City of San Diego, as follows:
That the plans, drawings, typical cross-sections, profiles and specifications for
the grading, paving and otherwise improving of the ALLEY IN BLOCK 1, CARMEL HEIGHTS, in said
City, between the north line of Palm Street and the south line of Redwood Street, as prepared by the City Engineer of The City of San Diego and filed in the office of the City Clerk
of said City on July 29, 1940, under Document No. 322035, be, and the same are hereby approved and adopted as the official plans, drawings, typical cross-sections, profiles and
specifications for said work and improvement.

BE IT FURTHER RESOLVED, that that certain Plat No. 1801, showing the exterior boundaries of the district to be included in the assessment for the work and improvement upon the said streets hereinabove mentioned, be, and the same is hereby approved; and the City Clerk of said City is hereby directed to file said plat in the office of the City

Engineer of said City.

RESOLUTION OF INTENTION NO. 72127
Alley in Block 1, Carmel Heights.

RESOLVED, that it is the intention of the Council of the City of San Diego, California, to order the following work to be done and improvement to be made in said City, to-wit:

That a portion of the ALLEY IN BLOCK 1, CARMEL HEIGHTS, in said City, between the north line of Palm Street and the south line of Redwood Street, be graded, and the subgrade prepared and paved with a Portland cement concrete pavement; and that a cement concrete sewer lateral and appurtenances be constructed therein.

All of the said work hereinbefore generally described shall be constructed in the manner, at the locations, within the limits, of the materials, and of the dimensions as shown upon and in accordance with the plans, profiles, drawings, typical cross-sections and specifications therefor contained in Document No. 322035, on file in the office of the City Clerk of said City, and copies of which are on file in the office of the City Engineer of said City, and by this reference thereto all said plans, profiles, drawings, typical cross-

sections and specifications are made a part hereof.

The said Council hereby determines and declares that serial bonds shall be issued to represent each assessment of twenty-five dollars or more remaining unpaid after the full expiration of thirty days from the date of the warrant, to represent the expenses of said work and improvement. Said serial bonds shall extend over a period ending nine years from the second day of January next succeeding the fifteenth day of the next October following their date, and an even annual proportion of the principal sum thereof shall be payable by coupon on the second day of January every year after the fifteenth day of the next October following their date until the whole is paid. Said bonds shall bear interest at the rate of six per cent per annum, interest payable semi-annually by coupon, on all sums unpaid until the whole of said principal and interest are paid. Said bonds shall be issued and the principal and interest thereof shall be paid under and in pursuance of the Improvement Act of 1911, and amendments thereto.

That the contemplated work and improvement hereinbefore mentioned is in the opinion of said Council of more than local and ordinary public benefit, and the expenses of such work and improvement are made chargeable upon the district hereinafter described, and said Council does hereby declare said district to be the district benefited by said work and improvement; and to be assessed to pay the costs and expenses thereof. Said district is described as follows, to-wit: All that real property in the said City of San Diego included within the exterior boundary lines of said district, as shown upon that certain plat No. 1801, indicating the exterior boundary lines of such district, which plat, approved by the Council, is on file

in the office of the City Engineer of said City; excepting therefrom all public streets, roads, alleys, avenue and highways. Reference is hereby made to said plat for a particular description of such district.

The Council in accordance with the provisions of Art. XII of the Charter of said. City, have ascertained and declared by the adoption of Resolution No. 71995, adopted on the 6th day of August, 1940, that the prevailing rate of per diem wages paid by private employers in the said City of San Diego, for the same quality of service for a day of eight (8) hours for each craft, labor, type of workman or mechanic needed to execute said work, is as follows:

	Per 8 hour day	Per hour
Asphalt raker	\$ 5.00	\$ 0.625
Asphalt spreader	5.00	0.625
Auto mechanic	6.00	0.75
Backfill machine operator	6.00	0.75
Blacksmith	6.00	0.75
Blademan	6.00	0.75
Bricklayer	12.00	1.50
Bricklayer tender	7.00	0.875
Bulldozer operator	6.00	0.75
Bulldozer operator over 50 HP	10.00	1.25
Carpenter	8.00	1.00
Caulker	6.00	0.75
Cement finisher	10.00	1.25
Clerk	6.00	0.75
Compressor operator	10.00	1.25
Concrete mixerman	7.00	0.875
Concrete spreader	5.00	0.625
Concrete tamper	5.00	0.625
Crane operator	9.00	1.125
Driller	7.00	0.875
Drill sharpener	6.00	0.75
Electrician	10.00	1.25
Engineer, hoisting	10.00	1.25
Engineer, asphalt plant	10.00	1.25
Finish machine operator	6.00	0.75
Form setter	6.00	0.75
Jackhammer man	7.00	0.875
Kettleman, asphalt or lead	6.00	0.75
Laborer, common	5.00	0.625
Materialman	6.00	0.75
Pipelayer	6.00	0.75
Plumber	10.00	1.25
Powderman	6.00	0.75
Pumpman	6.00	0.75
Reinforcing steel worker	10.00	1.25
Road grader operator	6.00	0.75
Roller operator	10.00	1.25
Shovel operator; 1 yard and over	10:00	1.25
Shovel operator, less than 1 yard	8.00	1.00
Shovel fireman and watchman	7.00	0.875
Shovel oiler	6.00	0.75
Teamster	5.00	0.625
Tractor operator, over 50 HP	10.00	1.25
Tractor operator, 50 HP and under	6.00	0.75
Time keeper	6.00	0.75
Trenching machine operator	10.00	1.25
Truck driver, 15,500 lbs and under	5.44	0.68
Truck driver, over 15,500 lbs	6.00	0.75
Watchman	5.00	0.625
Welder	11.00	1:375
Skilled labor not above listed	8.00	1.00
Legal holidays including Sundays and Satu		

Legal holidays, including Sundays and Saturdays where crafts work a five day week, and other overtime when permitted by law, to be paid for at the rate of time and one half.

NOTICE IS HEREBY GIVEN, that on Tuesday, the 24th day of September, 1940, at 10:00 o'clock A.M., in the Council Chamber of the City Hall of said The City of San Diego, any and all persons having any objections to the proposed work or improvement, to the grade at which said work is to be done, or to the extent of the district to be assessed to pay the costs and expenses of said proposed work or improvement, may appear before said Council and show cause why said proposed improvement should not be carried out in accordance with this Resolution.

That the Clerk of said City be, and he is hereby directed to cause this Resolution of Intention to be published twice in the San Diego Union, a daily newspaper published and circulated in said City, and hereby designated for that purpose by the Council.

That the Clerk of said City be, and is hereby directed to mail notice of the adoption of this Resolution of Intention, postage prepaid, to all persons owning real property proposed to be assessed, whose names and addresses appear on the last equalized County Assessment Roll, at his address as shown upon such roll, and to any person, whether owner in fee or having a lien upon, or legal or equitable interest in any land within said proposed district, who has filed his name and address and the designation of the land in which he is interested with the Clerk of said City, all in the time, form and manner required by law.

The Clerk of said City shall, upon completion of the mailing of said notices, file with the City Council an affidavit setting forth time and manner of the compliance with the

That the City Engineer of said City shall, after the adoption of this Resolution of Intention, cause to be conspicuously posted along the line of said contemplated work or improvement, at not more than three hundred feet in distance apart, but not less than three in all, notices of the passage of this Resolution of Intention, and when the work to be done is only upon an entire crossing or intersection, or any part thereof, he shall cause such notices to be conspicuously posted in front of each quarter block or irregular block liable to be assessed, and when the work is chargeable upon a district, he shall cause such notices to be conspicuously posted upon all open streets within such district at not more than three hundred feet in distance apart on each street so posted; all in the time, form and manner required by law; and thereupon said City Engineer shall cause to be filed in the office of the City Clerk of said City, an affidavit showing the posting of said notices of improvement.

All of the herein proposed work shall be done in pursuance of an Act of the Legis-

All of the herein proposed work shall be done in pursuance of an Act of the Legislature of the State of California, designated as the "Improvement Act of 1911," approved

April 7, 1911, and amendments thereto.

Passed and adopted by the said Council of the said City of San Diego, California, this 28th day of August, 1940, by the following vote, to-wit:

YEAS - Councilmen: Simpson, Weggenman, Housh, Fish, Knox, Flowers and Mayor Benbough.

NAYS - Councilmen: None ABSENT-Councilmen: None

(SEAL)

ATTEST: P.J.BENBOUGH Mayor of the City of San Diego, California

FRED W. SICK

City Clerk of the City of San Diego, California By AUGUST M. WADSTROM

Deputy

I HEREBY CERTIFY that the above and foregoing resolution was passed by the Council of the said City of San Diego, at the time and by the vote, above stated.

(SEAL)

FRED W. SICK City Clerk of the City of San Diego, California By AUGUST M. WADSTROM

Deputy

RESOLUTION NO. 72128

NORTHWESTERLY AND SOUTHEASTERLY ALLEY IN BLOCK 72 OCEAN BEACH, AND PORTION OF NEWPORT AVENUE AND PUBLIC RIGHT OF WAY.

BE IT RESOLVED, by the Council of the City of San Diego, as follows: That the plans, drawings, typical cross-sections, profiles and specifications, for grading, paving and otherwise improving of the SOUTHEASTERLY AND NORTHWESTERLY ALLEY IN BLOCK 72, OCEAN BEACH, between the northwesterly line of Bacon Street and the southeasterly line of the northeasterly and southwesterly Alley in said Block 72; NEWPORT AVENUE, between the northeasterly prolongation of the northwesterly line of Lot 38 and the northeasterly prolongation of the northwesterly line of Lot 40, Block 72, Ocean Beach; and a PUBLIC RIGHT OF WAY, over Lot 39, Block 72, Ocean Beach, in said City, as prepared by the City Engineer of The City of San Diego and filed in the office of the City Clerk of said City on July 23, 1940, under Document No. 321922, be, and the same are hereby approved and adopted as the official plans, drawings, typical cross-sections, profiles and specifications for said work and improvement.

BE IT FURTHER RESOLVED, that that certain Plat No. 1780, showing the exterior boundaries of the district to be included in the assessment for the work and improvement upon the said streets hereinabove mentioned, be, and the same is hereby approved; and the City Clerk of said City is hereby directed to file said plat in the office of the City

Engineer of said City.

RESOLUTION OF INTENTION NO. 72129 NORTHWESTERLY AND SOUTHEASTERLY ALLEY IN BLOCK 72 OCEAN BEACH, AND PORTION OF NEWPORT AVENUE AND PUBLIC RIGHT OF WAY.

RESOLVED, that it is the intention of the Council of The City of San Diego, California, to order the following work to be done and improvement to be made in said City, to-wit: That the SOUTHEASTERLY AND NORTHWESTERLY ALLEY IN BLOCK 72, OCEAN BEACH, in said City, between the northwesterly line of Bacon Street and the southeasterly line of the north easterly and southwesterly Alley in said Block 72, be graded, and the subgrade prepared and paved with a one and one-half inch asphalt concrete wearing surface laid upon a two and onehalf inch asphalt concrete base, and that a cement concrete sewer lateral and appurtenances, cement concrete catch basin, connections and appurtenances, and centrifugal reinforced concrete pipe culvert be constructed therein.

That the said work hereinabove described on the SOUTHEASTERLY AND NORTHWESTERLY ALLEY IN BLOCK 72, OCEAN BEACH, between a line parallel to and distant 20.00 feet northwesterly from the northwesterly line of Bacon Street and a line parallel to and distant 400.00 feet northwesterly from the northwesterly line of Bacon Street, shall be done to the modified grade shown and indicated upon the plans and profiles on file in the office of the City Clerk of said City, and hereinafter referred to; and reference is hereby made to said plans and profiles for the description of the grade at which the work is to be done.

That a centrifugal reinforced concrete pipe culvert be constructed in a portion of NEWPORT AVENUE, in said City, between the northeasterly prolongation of the northwesterly line of Lot 38 and the northeasterly prolongation of the northwesterly line of Lot 40, Block 72, Ocean Beach.

That a centrifugal reinforced concrete pipe culvert be constructed in a PUBLIC

RIGHT OF WAY, in said City, over Lot 39, Block 72, Ocean Beach.

All of the said work hereinbefore generally described shall be constructed in the manner, at the locations, within the limits, of the materials, and of the dimensions as shown upon and in accordance with the plans, profiles, drawings, typical cross-sections and specifications therefor contained in Document No. 321922, on file in the office of the City Clerk of said City, and copies of which are on file in the office of the City Engineer of said Cit and by this reference thereto all said plans, profiles, drawings, typical cross-sections and specifications are made a part hereof.

The said Council hereby determines and declares that serial bonds shall be issued to represent each assessment of twenty-five dollars or more remaining unpaid after the full expiration of thirty days from the date of the warrant to represent the expenses of said work and improvement. Said serial bonds shall extend over a period ending nine years from the second day of January next succeeding the fifteenth day of the next October following their date, and an even annual proportion of the principal sum thereof shall be payable by coupon on the second day of January every year after the fifteenth day of the next October following their date until the whole is paid. Said bonds shall bear interest at the rate of six per cent per annum, interest payable semi-annually by coupon, on all sums unpaid untid the whole of said principal and interest are paid. Said bonds shall be issued and the principal and interest thereof shall be paid under and in pursuance of the Improvement Act of 1911, and amendments thereto.

That the contemplated work and improvement hereinbefore mentioned is in the opinion of said Council of more than local and ordinary public benefit, and the expenses of such work and improvement are made chargeable upon the district hereinafter described, and said Council does hereby declare said district to be the district benefited by said work and improvement, and to be assessed to pay the costs and expenses thereof. Said district is described as follows, to-wit: All that real property in the said City of San Diego included within the exterior boundary lines of said district, as shown upon that certain plat No. 1780, indicating the exterior boundary lines of such district, which plat, approved by the Council, is on file in the office of the City Engineer of said City; excepting therefrom all public streets roads, alleys, avenue and highways. Reference is hereby made to said plat for a particular description of such district. :

The Council in accordance with the provisions of Art. XII of the Charter of said City, have ascertained and declared by the adoption of Resolution No. 71946, adopted on the 30th day of July, 1940, that the prevailing rate of per diem wages paid by private employers in the said City of San Diego, for the same quality of service for a day of eight (8) hours for each craft, labor, type of workman or mechanic needed to execute said work, is as follows:

		Per 8 hour day	Per hour
Asphalt raker		\$ 5.00	\$ 0.625
Asphalt spreader		φ 5.00	0.625
		6.00	0.75
Auto mechanic	•	6.00	0.75
Backfill machine operator		6.00	0.75
Blacksmith			
Blademan		6.00	0.75
Bricklayer		12.00	1.50
Bricklayer tender		7.00	0.875
Bulldozer operator		6.00	0.75
Bulldozer operator: over 50 HP	•	10.00	1.25
Carpenter	•	8.00	1.00
Caulker		6:00	0.75
Cement finisher		10.00	1.25
Clerk		6.00	0.75
Compressor operator	•	10.00	1.25
Concrete mixerman		7.00	0.875
Concrete spreader		5.00	0:625
Concrete tamper	•	5.00	0.625
Crane operator		9.00	1.125
Driller	Company of the Company of the Company	7.00	0.875
Drill sharpener	•	6:00	0.75
Electrician	•	10:00	1.25
Engineer, hoisting		10.00	1.25
Engineer, asphalt plant	· .	10.00	1.25
Finish machine operator		6 . .00	0.75
Form setter		6.00	0.75
Jackhammer man		7.00	0.875
Kettleman, asphalt or lead		6.00	0.75
Laborer, common		5.00	0.625
Materialman		6.00	0.75
Pipelayer		6.00	0.75
Plumber		10.00	1.25
Powderman	•	6.00	0.75
Pumpman		6.00	0.75
Reinforcing steel worker		10.00	1.25
Road grader operator		6.00	0.75
Roller operator		10.00	1.25
Shovel operator, 1 yard and over		10.00	1.25
Shovel operator, less than 1 yard		8.00	1.00
Shovel fireman and watchman	•	7.00	0.875
Shovel oiler		6.00	0.75
Teamster		5.00	0.625
	•	10.00	1.25
Tractor operator, over 50 HP	*	6.00	0.75
Tractor operator, 50 HP and under			
Time keeper		6.00	0.75
Trenching machine operator	•	10.00	1.25
Truck driver, 15,500 lbs and under		5.44	0.68
Truck driver, over 15,500 lbs		6:00	0.75
Watchman	•	5.00	0.625
Welder		11.00	1.375
Skilled labor not above listed		8.00	1.00

Legal holidays, including Sundays and Saturdays where crafts work a five day week, and other overtime when permitted by law, to be paid for at the rate of time and one half.

NOTICE IS HEREBY GIVEN, that on Tuesday, the 24th day of September, 1940, at 10:00 o'clock A.M., in the Council Chamber of the City Hall of said The City of San Diego, any and all persons having any objections to the proposed work or improvement, to the grade at which said work is to be done, or to the extent of the district to be assessed to pay the costs and expenses of said proposed work or improvement, may appear before said Council and show cause why said proposed improvement should not be carried out in accordance with this Resolution.

That the Clerk of said City, be, and he is hereby directed to cause this Resolution of Intention to be published twice in the San Diego Union, a daily newspaper published and circulated in said City, and hereby designated for that purpose by the Council.

That the Clerk of said City be, and is hereby directed to mail notice of the adopt ion of this Resolution of Intention, postage prepaid, to all persons owning real property proposed to be assessed, whose names and addresses appear on the last equalized County Assessment Roll, at his address as shown upon such roll, and to any person, whether owner in fee or having a lien upon, or legal or equitable interest in any land within said proposed district, who has filed his name and address and the designation of the land in which he is interested with the Clerk of said City, all in the time, form and manner required by law.

The Clerk of said City shall, upon completion of the mailing of said notices, file with the City Council an affidavit setting forth time and manner of the compliance with the above requirements for mailing such notices.

That the City Engineer of said City shall, after the adoption of this Resolution of Intention, cause to be conspicuously posted along the line of said contemplated work or improvement, at not more than three hundred feet in distance apart, but not less than three in all, notices of the passage of this Resolution of Intention, and when the work to be done is only upon an entire crossing or intersection, or any part thereof, he shall cause such notices to be conspicuously posted in front of each quarter block or irregular block liable to be assessed, and when the work is chargeable upon a district, he shall cause such notices to be conspicuously posted upon all open streets within such district at not more than three hundred feet in distance apart on each street so posted; all in the time, form and manner required by law; and thereupon said City Engineer shall cause to be filed in the office of the City Clerk of said City, an affidavit showing the posting of said notices of improvement

All of the herein proposed work shall be done in pursuance of an Act of the Legislature of the State of California, designated as the "Improvement Act of 1911," approved

April 7, 1911, and amendments thereto.

Passed and adopted by the said Council of the said City of San Diego, California, this 28th day of August, 1940, by the following vote, to-wit:

YEAS - Councilmen: Simpson, Weggenman, Housh, Fish, Knox, Flowers and Mayor Benbough NAYS - Councilmen: None

ABSENT-Councilmen: None

(SEAL)

ATTEST: P.J.BENBOUGH
Mayor of the City of San Diego, California
FRED W. SICK

City Clerk of the City of San Diego, California
By AUGUST M. WADSTROM

Deputy

I HEREBY CERTIFY that the above and foregoing resolution was passed by the Council of the said City of San Diego, at the time and by the vote, above stated.

(SEAL)

FRED W. SICK
City Clerk of the City of San Diego, California
By AUGUST M. WADSTROM

Deputy

RESOLUTION ORDERING WORK NO. 72130

ALLEY IN BLOCK 27, RESUBDIVISION OF BLOCKS K AND L, TERALTA.
RESOLVED, By the Council of The City of San Diego, California, that the public interest and convenience require the work hereinafter described to be done, and therefore the said Council hereby orders the following work to be done and improvement to be made in said City, to-wit:

All the street work and improvement described in Resolution of Intention No. 71874, adopted by the Council on July 23, 1940, and on file in the office of the City Clerk of said City for the grading, paving and otherwise improving of the ALLEY IN BLOCK 27, RESUBDIVISION OF BLOCKS K AND L, TERALTA, in the City of San Diego, California, within the limits and as particularly described in said Resolution of Intention.

For a particular description of the work reference is hereby made to said Resolu-

tion of Intention.

The costs and expenses of said work and improvement are to be assessed upon the

district which is more particularly described in said Resolution of Intention.

The said Council determined that serial bonds extending over a period ending nine years from the second day of January next succeeding the fifteenth day of the next October following their date, bearing interest at the rate of six per cent per annum, shall be issued to represent assessments of twenty-five dollars or more for the expenses of said work and improvement, as provided by the Improvement Act of 1911, and amendments thereto.

For further particulars, reference is hereby made to said Resolution of Intention. The City Clerk of said City is hereby directed to post conspicuously for five (5) days, on or near the Council chamber door of the said Council, in the manner and form required by law, a notice, with specifications, together with a copy of the prevailing wage adopted by Resolution No. 71772, adopted on the 9th day of July, 1940, all of which is more particularly set forth in the Resolution of Intention, inviting sealed proposals or bids for doing the work ordered; and said Clerk is hereby directed to publish twice in the San Diego Union a daily newspaper published and circulated in said City, and hereby designated for that purpose by said Council a notice inviting such proposals for doing the said work, and referring to the specifications and prevailing wage schedule posted or on file.

referring to the specifications and prevailing wage schedule posted or on file.

Passed and adopted by the said Council of the said City of San Diego, California,

this 28th day of August, 1940, by the following vote, to-wit:

YEAS - Councilmen: Simpson, Weggenman, Housh, Fish, Knox, Flowers and Mayor Benbough

NAYS - Councilmen: None ABSENT-Councilmen: None

(SEAL)

ATTEST: P.J.BENBOUGH
Mayor of the City of San Diego, California
FRED W. SICK

City Clerk of the City of San Diego, California
By AUGUST M. WADSTROM

Deputy

I HEREBY CERTIFY that the above and foregoing resolution was passed by the Council of the said City of San Diego, at the time and by the vote, above stated.

(SEAL)

FRED W. SICK
City Clerk of the City of San Diego, California
By AUGUST M. WADSTROM

Deputy

RESOLUTION NO. 72131
DIRECTING NOTICE OF FILING OF ASSESSMENT AND OF THE TIME AND
PLACE OF HEARING THEREOF
ALLEY IN BLOCK C, ALTADENA

RESOLVED, By the Council of The City of San Diego, California:

That the City Clerk of said City be, and he is hereby, authorized and directed to give notice of the filing by the City Engineer of said City of his assessment No. 1707 made to cover the costs and expenses of the work done upon The Alley in Block C, Altadena in said City, under Resolution of Intention No. 71344, adopted May 8th, 1940, by said Council and also of the time and the place, to be therein fixed by said Clerk, when all persons interested in said work or assessment will be heard by said Council, by posting, mailing and publishing such notice in manner and form required by law, requiring all persons interested therein and feeling aggrieved thereby, to file in writing their appeals therefrom, prior to the day fixed for said hearing. Such notice shall be published twice in the San Diego Union, a newspaper published and circulated daily in said City and hereby designated for that purpose. The first publication of such notice shall be not less than fifteen (15) days before the time fixed for such hearing.

R E S O L U T I O N NO. 72132 DIRECTING NOTICE OF FILING OF ASSESSMENT AND OF THE TIME AND PLACE OF HEARING THEREOF. ALLEY IN BLOCK 25, TERALTA

RESOLVED, By the Council of The City of San Diego, California:

That the City Clerk of said City be, and he is hereby, authorized and directed to give notice of the filing by the City Engineer of said City of his assessment No. 1706 made to cover the costs and expenses of the work done upon The Alley in Block 25, Resubdivision of Blocks K and L, Teralta in said City, under Resolution of Intention No. 71007, adopted March 19, 1940, by said Council and also of the time and the place, to be therein fixed by said Clerk, when all persons interested in said work or assessment will be heard by said Council, by posting, mailing and publishing such notice in manner and form required by law, requiring all persons interested therein and feeling aggrieved thereby, to file in writing their appeals therefrom, prior to the day fixed for said hearing. Such notice shall be published twice in the San Diego Union, a newspaper published and circulated daily in said City and hereby designated for that purpose. The first publication of such notice shall be not less than fifteen (15) days before the time fixed for such hearing.

RESOLUTION NO. 72133

APPROVING ENGINEER'S REPORT AND FIXING TIME AND PLACE FOR

HEARING THEREON - ALLEY IN BLOCK 37, AMENDED MAP OF CITY HEIGHTS.

WHEREAS, the City Engineer of The City of San Diego, California, having made and filed on the 19th day of August, 1940, with the Clerk of the Council of said City of San Diego, a report in writing, on the proposed improvement of the ALLEY IN BLOCK 37, AMENDED MAP OF CITY HEIGHTS, between the north line of University Avenue and the south line of Polk Avenue, in said City, in conformity with the provisions of the Special Assessment, Investigation, Limitation and Majority Protest Act of 1931; and

WHEREAS, this Council has duly considered said report; NOW, THEREFORE, BE IT RESOLVED, By the Council of The City of San Diego, as follows: That said report of the City Engineer be, and the same is hereby approved by this

Council.

BE IT FURTHER RESOLVED, that Tuesday, the 1st day of October, 1940, at 10:00 o'clock in the forenoon of said day and the Council Chamber on the sthird floor of the City Hall, in said City of San Diego, be, and the same hereby are appointed as the time and place for hearing on said report; that it be, and it is hereby ordered that such hearing shall be held before the Council of said City; and that the City Clerk of said City be, and he is hereby authorized and directed to mail notice, with postage thereon prepaid, to each person to whom land in the proposed assessment district is assessed on the last equalized assessment County assessment roll, at his address as shown on said roll, and to any person, whether owner in fee or having a lien upon or legal or equitable interest in any land within the proposed district who has filed his name and address and a designation of the lands in which he is interested with said Clerk; said notice to be mailed at least thirty (30) days prior to the date of said hearing.

Passed and adopted by the said Council of the said City of San Diego, California,

this 28th day of August, 1940, by the following vote, to-wit:

YEAS - Councilmen: Simpson, Weggenman, Housh, Fish, Knox, Flowers and Mayor Benbough

NAYS - Councilmen: None ABSENT-Councilmen: None

(SEAL)

ATTEST: P.J.BENBOUGH

Mayor of the City of San Diego, California
FRED W. SICK

City Clerk of the City of San Diego, California
By AUGUST M. WADSTROM

I HEREBY CERTIFY that the above and foregoing resolution was passed by the Council of the said City of San Diego, at the time and by the vote, above stated.

(SEAL)

FRED W. SICK
City Clerk of the City of San Diego, California
By AUGUST M. WADSTROM

Deputy

RESOLUTION NO. 72134

RELATING TO PROPOSED ASSESSMENT FOR IMPROVEMENTS IN PORTIONS
OF THE ALLEY IN BLOCK 173, UNIVERSITY HEIGHTS, AND LINCOLN AVENUE.

BE IT RESOLVED, By the Council of The City of San Diego, California, that it contemplates the passage of a resolution of intention to make certain improvements for

which an assessment will be levied, and that it is hereby determined as follows:

1. That the proposed improvement consists of the grading, paving, removal of paving and otherwise improving of the ALLEY IN BLOCK 173, UNIVERSITY HEIGHTS, between the south line of Polk Avenue and the north line of Lincoln Avenue; and LINCOLN AVENUE, between the southerly production of the easterly and westerly lines of the Alley in Block 173, University Heights, in the City of San Diego, California.

2. That the boundary of the proposed district of lands to be assessed to pay the costs and expenses of said contemplated improvement is shown upon that certain plat on file in the office of the City Clerk of said City under Document No. 322502. Reference is hereby made to said plat for a particular description of such district.

3. That said proposed improvement and said proposed assessment is to be done and made under the provisions of that certain act of the legislature of California commonly known and designated as the "Improvement Act of 1911" (Statutes of 1911, p. 730), and amendments thereto.

4. That, after considering the preliminary report of the City Engineer thereon and having determined the above matters, the initial view of this Council is that the said contemplated improvement is one in which the probable assessments will not exceed the limitations set up by the "Special Assessment, Investigation, Limitation and Majority Protest Act of 1931."

BE IT FURTHER RESOLVED, that the City Clerk of said City of San Diego be, and he is hereby authorized and directed to mail, prepaid, post cards, each with an addressed reply post card attached thereto, with the return postage thereon guaranteed, giving notice of said contemplated action, by addressing and mailing said cards to each person to whom land in the proposed assessment district is assessed on the last equalized County Assessment Roll, at his address as shown upon such roll, and to any person, whether owner in fee or having a lien upon, or legal or equitable interest in any land within said proposed district, who has filed his name and address and the designation of the land in which he is interested with the said City Clerk. Said return post card as sent out shall be addressed to the City Clerk of San Diego; said Clerk shall file his affidavit of mailing such notices and must include therein a list of the names and addresses to whom such notices were sent, all in manner and form as provided by law.

Passed and adopted by the said Council of the said City of San Diego, California, this 28th day of August, 1940, by the following vote, to-wit: YEAS - Councilmen: Simpson, Weggenman, Housh, Fish, Knox, Flowers and Mayor Benbough

NAYS - Councilmen: None ABSENT-Councilmen: None

(SEAL)

ATTEST: P.J.BENBOUGH
Mayor of the City of San Diego, California
FRED W. SICK
City Clerk of the City of San Diego, California
By AUGUST M. WADSTROM

Deputy
I HEREBY CERTIFY that the above and foregoing resolution was passed by the Council of the said City of San Diego, at the time and by the vote, above stated.
FRED W. SICK

(SEAL)

City Clerk of the City of San Diego, California By AUGUST M. WADSTROM

Deputy

RESOLUTION NO. 72135 RESOLUTION DIRECTING THE ASSESSMENT TO BE MADE AND SIGNED BY THE CITY ENGINEER - ALLEY IN BLOCK 27, RESUBDIVISION OF BLOCKS K AND L, TERALTA.

WHEREAS, the Council of The City of San Diego, did on the 23rd day of July, 1940, pass Resolution of Intention No. 71874, ordering certain work and improvements to be made in pursuance of proceedings taken under the "Improvement Act of 1911" and which are described in said Resolution of Intention, reference to said Resolution being hereby expressly made for further particulars; and

WHEREAS, said Council desires that the assessment hereafter to be made in the proceeding shall be made and signed by the City Engineer; NOW, THEREFORE,

BE IT RESOLVED, By the Council of The City of San Diego, as follows:

That the assessment hereafter to be made, covering cost and expenses of the work to be done and improvement to be made, as described in said Resolution of Intention No. 71874, shall be made and signed by the City Engineer instead of by the Superintendent of Streets of said City.

Passed and adopted by the said Council of the said City of San Diego, California, this 28th day of August, 1940, by the following vote, to-wit:

YEAS - Councilmen: Simpson, Weggenman, Housh, Fish, Knox, Flowers and Mayor Benbough NAYS - Councilmen: None

ABSENT-Councilmen: None

(SEAL)

ATTEST: P.J.BENBOUGH

Mayor of the City of San Diego, California FRED W. SICK

City Clerk of the City of San Diego, California By AUGUST M. WADSTROM

Deputy

I HEREBY CERTIFY that the above and foregoing resolution was passed by the Council of the said City of San Diego, at the time and by the vote, above stated.

(SEAL)

FRED W. SICK City Clerk of the City of San Diego, California By AUGUST M. WADSTROM

Deputy

RESOLUTION NO. 72136 RESOLUTION DIRECTING THE WORK TO BE DONE UNDER THE DIRECTION OF THE CITY ENGINEER - ALLEY IN BLOCK 27, RESUBDIVISION OF BLOCKS K AND L, TERALTA.

WHEREAS, the Council of The City of San Diego did, on the 23rd day of July, 1940, pass its Resolution of Intention No. 71874 to order certain work to be done and improvement to be made in the ALLEY IN BLOCK 27, RESUBDIVISION OF BLOCKS K AND L, TERALTA, which Resolution of Intention is hereby expressly referred to for further particulars, and said Council did thereafter on the 28th day of August, 1940, duly pass its Resolution Ordering Work No. 72130, ordering said work to be done and said improvement to be made in said Alley in Block 27, Resubdivision of Blocks K and L, Teralta, which said Resolution Ordering Work is also hereby referred to for further particulars; and

WHEREAS, said Council desires that said work be done under the direction of the City Engineer of said City; NOW, THEREFORE,

BE IT RESOLVED, By the Council of The City of San Diego, as follows: That said Council does hereby direct that the aforesaid work shall be done under the direction of the City Engineer of said City, and the materials used shall comply with said specifications and be to the satisfaction of said City Engineer, instead of the Superintendent of Streets of said City.

Passed and adopted by the said Council of the said City of San Diego, California,

this 28th day of August, 1940, by the following vote, to-wit:

YEAS - Councilmen: Simpson, Weggenman, Housh, Fish, Knox, Flowers and Mayor Benbough NAYS - Councilmen: None

ABSENT-Councilmen: None

(SEAL)

ATTEST: P.J.BENBOUGH Mayor of the City of San Diego, California FRED W. SICK City Clerk of the City of San Diego, California

By AUGUST M. WADSTROM Deputy

I HEREBY CERTIFY that the above and foregoing resolution was passed by the Council, of the said City of San Diego, at the time and by the vote, above stated. FRED W. SICK

(SEAL)

City Clerk of the City of San Diego, California By AUGUST M. WADSTROM

RESOLUTION NO. 72137 Main Street

WHEREAS, the Council of The City of San Diego proposes to adopt a resolution of intention under the Improvement Act of 1911, Stat. 1911, p. 730, and amendments thereto, for the grading and sidewalking of MAIN STREET, between the southeasterly boundary line of the City of San Diego and the east line of 32nd Street; in said City; and

WHEREAS, the Council of The City of San Diego, pursuant to the authority vested in them by the provisions of the Improvement Act of 1911, and amendments thereto, will invite sealed proposals or bids for doing all of the work hereinbefore described, within said above

described limits; NOW, THEREFORE,

BE IT RESOLVED, By the Council of The City of San Diego, as follows: That in connection with said work and in accordance with the provisions of Art. XII of the Charter of The City of San Diego, this Council does hereby ascertain and declare that the prevailing rate of per diem wages paid by private employers in the City of San Diego for the same quality of service for a day of eight (8) hours for each craft, laborer, type of workman or mechanic needed to execute said work is as follows:

•		Per 8 hour day	Per hour
Asphalt raker	•	\$ 5.00	\$ 0.625
Asphalt spreader	•	5.00	0.625
Auto mechanic		6.00	0.75
Backfill machine operator		6.00	0.75
Blacksmith	•	6.00	0.75
Blademan		6:00	0.75
Bricklayer		12:00	1.50
Bricklayer tender		7:00	0.875
Bulldozer operator		6.00	0.75

	Per 8 hour	day Per hour
Bulldozer operator over 50 HP	\$ 10.00	\$1.25
Carpenter	8.00	1.00
Caulker	6.00	0.75
Cement finisher	10.00	1.25
Clerk	6.00	0.75
Compressor operator	10.00	1.25
Concrete mixerman	7:00	0.875
Concrete spreader	5.00	0.625
Concrete tamper	5.00	0.625
Crane operator	9:00	1.125
Driller	7.00	0 .8 75
Drill sharpener	6.00	0.75
Electrician	10.00	1.25
Engineer, hoisting	10.00	1.25
Engineer, asphalt plant	10.00	1.25
Finish machine operator	6:00	0 <u>.75</u>
Form setter	6.00	0.75
Jackhammer man	7.00	-0 . 875
Kettleman, asphalt or lead	6.00	0.75
Laborer, common	5.00	0.625
Materialman	6.00	0.75
Pipelayer	6.00	0.75
Plumber	10.00	1.25
Powderman	6.00	0.75
Pumpman	6.00	0.75
Reinforcing steel worker	10.00	1.25
Road grader operator	6.00	0.75
Roller operator	10.00 10.00	1.25
Shovel operator, 1 yard and over	8.00	1.25 1.00
Shovel operator, less than 1 yard Shovel fireman and watchman	7:00	0.875
Shovel oiler	6:00	0.75
Teamster	5.00	0.625
Tractor operator, over 50 HP	10.00	1.25
Tractor operator, 50 HP and under	6:00	0.75
Time keeper	6.00	0.75
Trenching machine operator	10.00	1.25
Truck driver, 15,500 lbs and under	5:44	0.68
Truck driver, over 15,500 lbs	6.00 \	0.75
Watchman	5.00	0.625
Welder	11.00	1.375
Skilled labor not above listed	8.00	1.00
Legal holidays, including Sundays a		- ·

Legal nolldays, including Sundays and Saturdays where crafts work a fave day week, and other overtime when permitted by law, to be paid for at the rate of time and one half.

The foregoing schedule of prevailing rates of per diem wages and rates for overtime and legal holidays, is based, unless otherwise specified, upon a working day of eight hours. In the event that laborers, workmen and mechanics are employed less than eight hours per day, or other basis specified, the per diem wages shall be deemed to be that fraction of the foregoing rates that the number of hours of employment bears to eight hours, or other basis specified.

Passed and adopted by the said Council of the said City of San Diego, California,

this 28th day of August, 1940, by the following vote, to-wit:

YEAS - Councilmen: Simpson, Weggenman, Housh, Fish, Knox, Flowers and Mayor Benbough NAYS - Councilmen: None

ABSENT-Councilmen: None

(SEAL)

ATTEST: P.J.BENBOUGH Mayor of the City of San Diego, California FRED W. SICK City Clerk of the City of San Diego, California

By AUGUST M. WADSTROM I HEREBY CERTIFY that the above and foregoing resolution was passed by the Council of the said City of San Diego, at the time and by the vote, above stated.

(SEAL)

FRED W. SICK City Clerk of the City of San Diego, California By AUGUST M. WADSTROM

Deputy

RESOLUTION NO. 72138

BE IT RESOLVED by the Council of the City of San Diego, as follows: That Resolution No. 71659, adopted by the Council of said City on June 25, 1940, be, and the same is hereby repealed.

RESOLUTION NO. 72139

BE IT RESOLVED by the Council of the City of San Diego, as follows: That the petition contained in Document No. 321035 on file in the office of the City Clerk of said City for the paving, with 4" asphalt concrete, of MAPLE STREET, between the easterly line of 32nd Street and the easterly line of 33rd Street; and 32ND STREET, between the westerly prolongation of the northerly and southerly lines of Maple Street, is hereby granted.

That the City Engineer is hereby authorized and directed to prepare and furnish this Council with a plat showing the district to be assessed for the proposed improvement.

RESOLUTION NO. 72140 BE IT RESOLVED by the Council of the City of San Diego, as follows: That the City Engineer is hereby directed to furnish the Council with a diagram of the property affected and benefited by the work and improvement on The Alley in Block 169, University Heights, as particularly described in Resolution of Intention No. 71484 and to be assessed to pay the expenses thereof.

RESOLUTION NO. 72141

BE IT RESOLVED by the Council of the City of San Diego, as follows: That the City Engineer is hereby directed to furnish the Council with a diagram of the property affected and benefited by the work and improvement on The Alley in Block B, Altadena and a portion of Thorn Street as particularly described in Resolution of Intention No. 71532 and to be assessed to pay the expenses thereof.

R E S O L U T I O N NO. 72142 BE IT RESOLVED By the Council of the City of San Diego, as follows: That the Diagram of the property affected or benefited by the work of improvement to be done on The Alley in Block 147, Mission Beach in said City of San Diego, as described in Resolution of Intention No. 71296, and to be assessed to pay the expenses thereof which said diagram has been made by the City Engineer of The City of San Diego, California, pursuant to directions from this Council, and which said diagram is dated August 23rd, 1940, be, and the same is hereby approved.

And the Clerk of said City is directed at the same time of this approval, to certi fy the fact and date thereof, and to immediately deliver said diagram so certified to the

City Engineer of said City.

RESOLUTION NO. 72143

BE IT RESOLVED By the Council of the City of San Diego, as follows: That the Diagram of the property affected or benefited by the work or improvement to be done on The Alley in Block 6, Wilshire Place in said City of San Diego, as described in Resolution of Intention No. 71252, and to be assessed to pay the expenses thereof, which said diagram has been made by the City Engineer of The City of San Diego, California, pursuant to directions from this Council, and which said diagram is dated August 19th, 1940, be, and the same is hereby approved.

And the Clerk of said City is directed at the same time of this approval, to certi vy the fact and date thereof, and to immediately deliver said diagram so certified to the

City Engineer of said City.

RESOLUTION NO. 72144

BE IT RESOLVED by the Council of the City of San Diego, as follows: That the deed of William S. Davis, executed in favor of The City of San Diego, bearing date August 15, 1940, conveying to said City an easement and right of way for sewer purposes through, along and across portions of Lots 30, 31, 32 and 33, in Block 266 of San Diego Land and Town Company's South Chollas Addition, according to the Map thereof No. 579, filed for record in the office of the County Recorder of San Diego County, California, be, and the same is hereby accepted on the conditions therein expressed;

And the City Clerk of said City is hereby authorized and directed to file the said deed of record in the office of the County Recorder of San Diego County, California, togeth-

er with a certified copy of this resolution.

RESOLUTION NO. 72145

BE IT RESOLVED by the Council of the City of San Diego, as follows: That any liability under the bond of G.F. Waterbury executed by the said G. F. Waterbury and the National Automobile Insurance Company to The City of San Diego, dated October 29, 1939, for any acts of said G.F. Waterbury in the performance of his duty as City Auditor and Controller of The City of San Diego, on and after August 16, 1940, be considered as not covered by the terms of said bond; and that from and after said date of August 16, 1940, said National Automobile Insurance Company as surety, be released from future liability for any act committed by the said G.F. Waterbury subsequent to said date. Approved as to form by J.H.McKINNEY

RESOLUTION NO. 72146

BE IT RESOLVED by the Council of the City of San Diego, as follows: That any liability under the bond of James Stanley Watson Barber executed by the said James Stanley Watson Barber and the United States Fidelity and Guaranty Company to The City of San Diego, dated December 26, 1939, for any acts of said James Stanley Watson Barber in the performance of his duty as Chief Deputy (City Auditor) of The City of San Diego, on and after August 16, 1940, be considered as not covered by the terms of said bond; and that from and after said date of August 16, 1940, said United States Fidelity and Guaranty Company as surety, be released from future liability for any act committed by the said James Stanley Watson Barber subsequent to said date.

Approved as to form by J.H.McKINNEY

RESOLUTION NO. 72147

BE IT RESOLVED By the Council of The City of San Diego, as follows: That in conformity with and pursuant to the provisions of that certain act of the Legislature of the State of California, approved April 28, 1933 (Stats.1933, page 642), and amendments thereto, entitled, "An Act to authorize and control the deposit in banks of money belonging to or in the custody of any county, city and county, city, town, municipality or other public or municipal corporation within the State," the Treasurer of The City of San Diagonal and approved to place of the City of San Diagonal and approved to place of the City of San Diagonal and approved to place of the City of San Diagonal and approved to place of the City of San Diagonal and approved to place of the City of San Diagonal and approved to place of the City of San Diagonal and approved to place of the City of San Diagonal and approved to place of the City of San Diagonal and approved to place of the City of San Diagonal and City of Sa Diego is hereby authorized and empowered to place on inactive deposit City funds in a total maximum amount of One million two hundred fifty thousand dollars (\$1,250,000.00), for such term or terms, not exceeding one (1) year, as in the judgment of the City Treasurer may be to the best interests of the City, and to enter into agreements with the bank or banks in which said inactive deposits are made for the payment to the City of interest thereon at the rate of one per cent (1%) per annum, and to accept separate certificates of deposit for said funds so deposited.

Presented by B.W.WOODS Chief Deputy

Approved as to form by H.B. DANIEL Assistant City Attorney Passed and adopted by the said Council of the said City of San Diego, California, this 28th day of August, 1940 by the following vote, to-wit:

YEAS - Councilmen: Simpson, Weggenman, Housh, Fish, Knox, Flowers and Mayor Benbough

NAYS - Councilmen: None

ABSENT-Councilmen: None

ATTEST: P.J.BENBOUGH Mayor of the City of San Diego, California FRED W. SICK

City Clerk of the City of San Diego, California By AUGUST M. WADSTROM

Deputy_

(SEAL)

I HEREBY CERTIFY that the above and foregoing resolution was passed by the Council of the said City of San Diego, at the time and by the vote, above stated.

(SEAL)

FRED W. SICK City Clerk of the City of San Diego, California By AUGUST M. WADSTROM

RESOLUTION NO. 72148 A RESOLUTION DECLARING AND DETERMINING THAT THE PUBLIC INTEREST AND NECESSITY OF THE CITY OF SAN DIEGO DEMAND THE ACQUISITION, CONSTRUCTION AND COMPLETION OF CERTAIN MUNICIPAL IMPROVEMENTS NECESSARY AND CONVENIENT TO CARRY OUT THE OBJECTS, PURPOSES AND POWERS OF THE MUNICIPALITY, THE COST OF WHICH WILL BE TOO GREAT TO BE PAID OUT OF THE ORDINARY ANNUAL INCOME AND REVENUE OF THE MUNICIPALITY, AND RECITING THE ESTIMATED COST OF THE PROPOSED PUBLIC IMPROVEMENTS.

IT IS HEREBY RESOLVED, DECLARED AND DETERMINED By the Council of The City of San Diego that the public interest and necessity of said City, and of the inhabitants thereof, demand the acquisition, construction and completion by said City of the following municipal improvements, namely:

The acquisition, construction and completion of improvements, extensions and additions to the water distribution system of The City of San Diego, as follows:

> (1) The purchase and installation of water transmission mains: (a) From vicinity of Upas Street and California Street to Rosecrans

Street and Ingraham Street; (b) From Otay-San Diego Second Main Pipe Line, vicinity of Broadway,

to Bonita Pipe Line at Hilltop Drive and 45th Street;

(c) From University Heights Reservoir to Upas Street Pipe Line; (d) From Upas Street to Canyada Way to Eleventh Avenue and A Street;

(e) From Rosecrans Street and Ingraham Street to Pacific Beach Reservoir; (f) From University Heights Reservoir to and along Camino del Rio to Taylor Street;

(g) From Hilltop Drive to Main Street, vicinity of 35th Street; (h) Along Dwight Street from Van Dyke Street to Felton Street;

(i) From Pacific Highway to Coast Guard Base; (j) Along La Jolla Shores Drive from Plata Street to the Biological

(k) From Murray Reservoir to El Capitan pipe line.

(2) The purchase and installation of additional water treatment facilities and additional filters at University Heights filter plant. (3) In addition to the foregoing, other necessary improvements, extensions and

additions to the City's water distribution system. The cost of said improvements is estimated at one million three hundred thousand

dollars (\$1,300,000.00).

·II.

The acquisition, construction and completion of a gravity section concrete dam at a location known as the San Vicente Damsite on the San Vicente Creek, a tributary of the San Diego River, in the County of San Diego, State of California, and the acquisition, construction and completion of a pipeline to connect the reservoir to be created by said dam to the existing El Capitan pipeline; the relocation and construction of such roads or highways as may become necessary by reason of the construction of said dam and reservoir; and the clearing of said reservoir basin; together, also, with the acquisition of lands and rights of way necessary or convenient in connection with said project; all for the purpose of developing, impounding, conserving, storing and distributing an additional water supply for the use of the inhabitants of The City of San Diego.

The cost of said improvements is estimated at three million five hundred fifty thousand dollars (\$3,550,000.00), of which the sum of five hundred fifty thousand dollars (\$550,000.00) is available from the unexpended balance remaining in the Sutherland Dam Bond Fund; the construction of a dam at said damsite on the San Vicente Creek being one of the purposes for which the moneys of the Sutherland Dam Bond Fund was authorized to be expended

IT IS FURTHER RESOLVED, DECLARED AND DETERMINED that the total cost of all of said improvements is estimated at the sum of four million eight hundred fifty thousand dollars (\$4,850,000.00). The total bonded indebtedness to be incurred for all of said improvements is the sum of four million three hundred thousand dollars (\$4,300,000.00), for the reason that of said total cost of four million eight hundred fifty thousand dollars (\$4,850,000.00) the sum of five hundred fifty thousand dollars (\$550,000.00) is available from the unexpended balance remaining in the Sutherland Dam Bond Fund.

IT IS FURTHER RESOLVED, DECLARED AND DETERMINED that the above described municip improvements are, and each of them is, necessary and convenient to carry out the objects, purposes and powers of the municipality, and that the cost of said improvements and of each of said improvements will be too great to be paid out of the ordinary annual income and revenue of the municipality.

Approved as to form by H.B.DANIEL

Passed and adopted by the said Council of the said City of San Diego, California, this 28th day of August, 1940, by the following vote, to-wit: YEAS - Councilmen: Simpson, Weggenman, Housh, Fish, Knox, Flowers and Mayor Benbough

NAYS - Councilmen: None ABSENT-Councilmen: None

(SEAL)

(SEAL)

ATTEST: P.J.BENBOUGH Mayor of the City of San Diego, California FRED W. SICK City Clerk of the City of San Diego, California By AUGUST M. WADSTROM

I HEREBY CERTIFY that the above and foregoing resolution was passed by the Council of the said City of San Diego, at the time and by the vote, above stated.

FRED W. SICK

City Clerk of the City of San Diego, California By AUGUST M. WADSTROM

Deputy

I HEREBY CERTIFY that the above and foregoing is a full, true and correct copy of Resolutions Nos. 72097 to 72148 inclusive of the Resolutions of the City of San Diego,

as passed and adopted by the Council of said City on the 28th day of August, 1940. FRED W. SICK

City Clerk of the City of San Diego, California

By the willing Deputy

RESOLUTION NO. 72149 OVERRULING AND SUSTAINING APPEALS IN THE MATTER OF ASSESSING FOR IMPROVEMENT OF NILE STREET UNDER RESOLUTION OF INTENTION NO. 70748.

BE IT RESOLVED, By the Council of The City of San Diego, as follows:

That the appeal of Martha Walters, filed in the office of the City Clerk of said City August 15, 1940, under Document No. 322431, from the City Engineer's Assessment No. 1701, made to cover the costs and expenses of the work done upon Nile Street, in said City, under Resolution of Intention No. 70748, adopted by the Council February 6, 1940, be, and the said appeal is hereby denied and overruled.

BE IT FURTHER RESOLVED, that the appeal of Fred A. Lind, filed in the office of said City Clerk August 28, 1940, underDocument No. 322660, from the City Engineer's Assess-

ment for the above mentioned work, be, and the said appeal is hereby sustained.

BE IT FURTHER RESOLVED, that the city Engineer be, and he is hereby ordered and directed to modify and correct the diagram of the property affected and benefited by the work and improvement, as described in said Resolution of Intention No. 70748, adopted by the Council February 6, 1940, in the following particulars, to-wit:

Change the lot and parcel of land represented on said diagram by Assessment No. 247 to conform to the following description, to-wit: The south 15 feet of Lot 19, Block 188,

Amended Map of City Heights;

That Assessment No. 298 shall represent: The north 10 feet of Lot 19, Block 188,

Amended Map of City Heights.

BE IT FURTHER RESOLVED, that the City Engineer's said Assessment No. 1701 be, and the same is hereby modified in the following particulars, to-wit:

The amount represented by Assessment No. 247 is changed from \$109.82 to \$65.89;
Assess the lands represented by Assessment No. 298 for the sum of \$43.93.

BE IT FURTHER RESOLVED, that the City Engineer be, and he is hereby authorized and directed to amend and modify the original diagram as hereinabove specified and determined,

and to correct and modify the original assessment to conform to the sums and in the particulars hereinbefore determined.

That the said modifications and corrections having been made in conformity here-

with, the said assessment is hereby confirmed and approved as amended, and the City Engineer is hereby authorized and directed to record and issue his warrant in the manner and form provided by law.

Passed and adopted by the said Council of the said City of San Diego, California, this 3d day of September, 1940 by the following vote, to-wit:

YEAS - Councilmen: Simpson, Weggenman, Housh, Fish, Knox, Flowers and Mayor Benbough NAYS - Councilmen: None

ABSENT-Councilmen: None

(SEAL)

ATTEST: P.J.BENBOUGH
Mayor of the City of San Diego, California
FRED W. SICK

City Clerk of the City of San Diego, California By HELEN M. WILLIG

Deputy

I HEREBY CERTIFY that the above and foregoing resolution was passed by the Council of the said City of San Diego, at the time and by the vote, above stated.

FRED W. SICK

City Clerk of the City of San Diego, California By HELEN M. WILLIG

(SEAL)

Deputy

R E S O L U T I O N NO. 72150
BE IT RESOLVED by the Council of the City of San Diego, as follows:
That the appeal of Mrs. Orville H. Mills, filed in the office of the City Clerk
22, 1940, under Document No. 322576; and the appeal of Maude Davies, filed in the
of the City Clerk August 19, 1940, under Document No. 322464, from the City Engine

August 22, 1940, under Document No. 322576; and the appeal of Maude Davies, filed in the office of the City Clerk August 19, 1940, under Document No. 322464, from the City Engineer's Assessment No. 1703, made to cover the costs and expenses of the work done upon Alley Block 1, City Heights Annex No. 1, in said City, under Resolution of Intention No. 70966, adopted by the Council March 12, 1940, be, and said appeals, and all other appeals, are hereby overruled and denied.

And the City Engineer's said Assessment No. 1703, is hereby confirmed and approved and the City Engineer of said City is hereby authorized and directed to attach his warrant thereto and record and issue the same in the manner and form provided by law. Said Warrant shall bear date of this order.

RESOLUTION NO. 72151

BE IT RESOLVED by the Council of the City of San Diego, as follows:

That an extension of 90 days be and it is hereby granted from September 11, 1940, to Peter Jorgensen, 4487 - 47th Street to erect a bungalow court on Lot 35 Granada Tract, not closer to the property line of 47th Street than fifteen feet.

The provisions of Setback Ordinance No. 12321 be and they are hereby suspended in

so far as they relate to the property mentioned above.

RESOLUTION NO. 72152

BE IT RESOLVED by the Council of the City of San Diego, as follows:

Permission is hereby granted to A. Trapani, 825 Harbor Drive, to erect a 8-unit auto court on the Lot H, Block 23, Horton's Addition, in compliance with requirements of the Auto Court Ordinance.

R E S O L U T I O N NO. 72153

BE IT RESOLVED by the Council of the City of San Diego, as follows:

Permission is hereby granted to E.C.Patton,c/o Scott King 2880 El Cajon Avenue, to erect a 15-unit auto court on Lots 23 & 24, Block 4, Alhambra Park, at 51st Street & El Cajon Avenue.

RESOLUTION NO. 72154

BE IT RESOLVED by the Council of the City of San Diego, as follows: Permission is hereby granted to Ronal Kayser, 7124 Country Club Drive, La Jolla, to erect a garage on Lot 8, La Jolla Country Club Estates, with an 8-foot setback on Country Club The provisions of Setback Ordinance No. 12321 be and they are hereby suspended on Drive. the property mentioned above.

RESOLUTION NO. 72155

BE IT RESOLVED by the Council of the City of San Diego, as follows: Permission is hereby granted to J.R.Madruga, 3021 Canon St. to erect a building on Canon Street (Lots 7 & 8, Block 4, New Roseville) with a 5-foot setback, near Rosecrans Street. This building is to provide accommodation for a barber shop and a cleaning agency, with living quarters above; provided that there be no cleaning or pressing operations on the premises.

Variance to the restrictions of Ordinance No. 32, New Series, and the provisions of Setback Ordinance No. 12321 be and they are hereby suspended on the property mentioned

above.

RESOLUTION NO. 72156

BE IT RESOLVED by the Council of the City of San Diego, as follows: Permission is hereby granted to J.H. Shaw, and R.N. Hanby 3332 Yonge St. to divide Villa Lot No. 106, Normal Heights, into two lots, each with a 50-foot frontage on 35th Street; to allow the construction of two (2) residences in Zone R-1; one on each 50-foot lot.

Variance to the restrictions of Ordinance No. 13594, be, and it is hereby granted

on the property mentioned above.

RESOLUTION NO. 72157

BE IT RESOLVED by the Council of the City of San Diego, as follows: Permission is hereby granted to Rebecca E. LaZelle, 3649 - 45th Street, to conduct a radio repair shop and sales room in an existing garage at 3649 - 45th Street for three (3) years: on the south 10 feet of Lot 11, and all of Lot 12, Block 12-1/2, City Heights Annex No. 1. It is understood that sales and repair work be carried on only between the hours of 8:00 a.m. and 8:00 p.m.; and that there be no signs erected other than one small sign existing on the premises.

Variance to the restrictions of Ordinance No. 13057, be, and they are hereby sus

pended on the property mentioned above.

RESOLUTION NO. 72158

BE IT RESOLVED by the Council of the City of San Diego, as follows: Permission is hereby granted to Edna May Martin, 45571 Terrace Drive, to subdivide Villa Lot No. 164, Normal Heights into four (4) parcels, one with 112-foot frontage at the corner of Copley and East Mountain View Drive, two lots with 56-foot frontage each, and the remaining parcel of canyon property, 417 feet in length, and all having a depth of 90 feet.

Variance to the restrictions of Ordinance No. 12989 be and it is hereby granted on the property mentioned above.

R E S O L U T I O N NO. 72159

BE IT RESOLVED by the Council of the City of San Diego, as follows: Permission is hereby granted to Baldwin Cosgrove Paint House by W.E.Baldwin, Pres. 3231 El Cajon Avenue, to construct a garage to house two small delivery trucks and three salesmen's cars; on Lots 54 and 55, Block 1, North Highland Park in Zone R-4. The owner agrees that the garage will not be used for any commercial purpose other than the storage of the vehicles.

Variance to the restrictions of Ordinance No. 12889, be and it is hereby granted

on the property mentioned above.

RESOLUTION NO. 72160

BE IT RESOLVED by the Council of the City of San Diego, as follows: Permission is hereby granted to Edwin G. Hopper, 1628 Upas Street, to construct two residential units over a garage at the rear of 1616 Upas Street, with a lot coverage of 55%; on Lots 4 & 5, Block 245 University Heights.

Variance to the restrictions of Ordinance No. 12988, be, and it is hereby granted

on the property mentioned above.

RESOLUTION NO. 72101

BE IT RESOLVED by the Council of the City of San Diego, as follows: Permission is hereby granted to Gladys I. Rand, 1404 Sassafras Street, to erect two additional apartment units, to make a total of eight units, in Zone R-2, on Lot 7 and S. 10' of Lot 8 Block 134, Middletown.

Variance to the restrictions of Ordinance No. 1026, New Series, be and they are

hereby granted on the property mentioned above.

RESOLUTION NO. 72162
BE IT RESOLVED by the Council of the City of San Diego, as follows:
Permission is hereby granted to Katherine C. Cox, 3235 Lucinda, to erect a bay addition to the rear of her residence, on Lot 4, Block 2, Golden Park, with a side yard of 5 feet; with a rear yard of 8.5 feet; with a lot coverage of 40%. Variance to the restrictions of Section 8a of Ordinance No. 8924, as amended, be

and it is hereby granted on the property mentioned above.

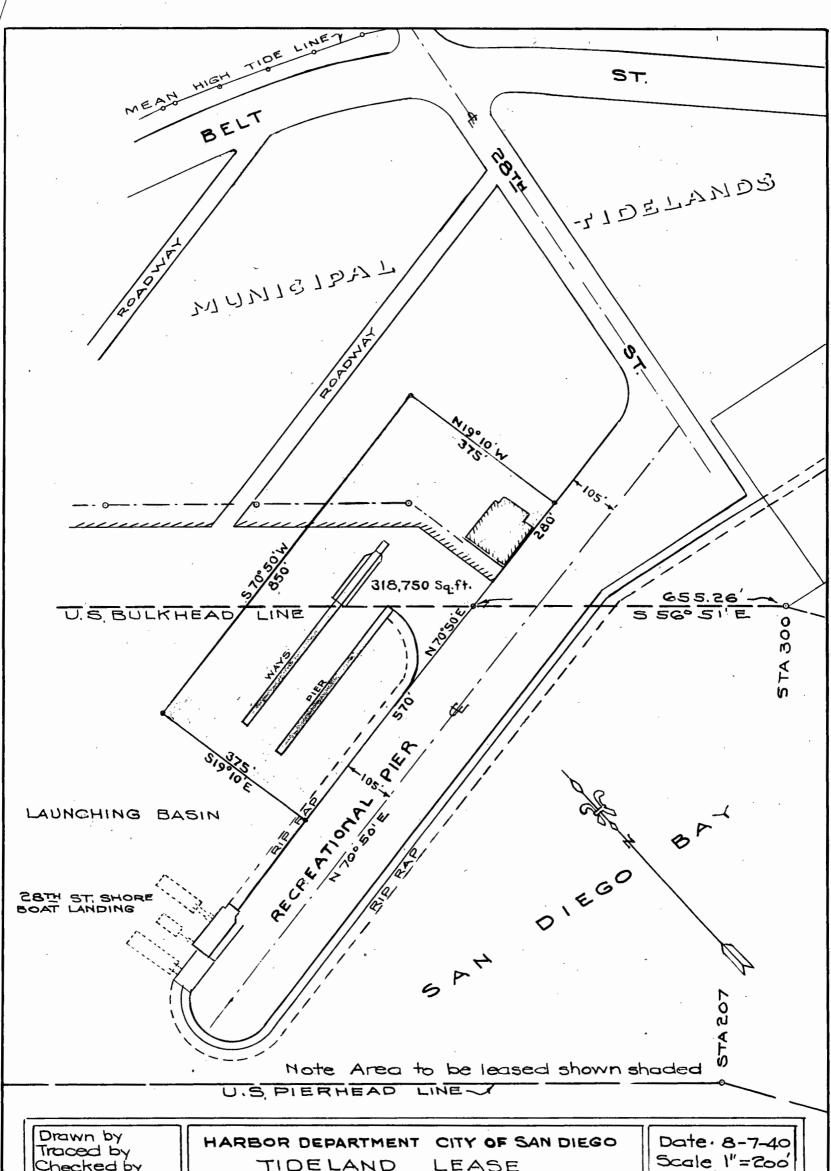
RESOLUTION NO. 72163

BE IT RESOLVED by the Council of the City of San Diego, as follows: Permission is hereby granted to Helen I. Sawyer, 3566 Yosemite Street, to erect a single family residence in Zone R-1 with a side yard of 5 feet; with a rear yard of 15 feet; with a lot coverage of 40 per cent on Lot 344 & 345, Crown Point.

Variance to the restrictions of Section 8a of Ordinance No. 8924, as amended, be

and it is hereby granted on the property mentioned above.


RESOLUTION NO. 72164 BE IT RESOLVED by the Council of the City of San Diego, as follows:



Drawn by Traced by Checked by Approved

TIDELAND LEASE SHIPBUILDING CO. MARTINOLICH OF 28TH ST

Scale 1"=200' Drawing Me



That the petition of G.D.Miles, 3949 - 32d Street, for a refund of \$18.00, paid under receipt No. 4176, for the operation of a newsstand with the privilege of selling cigars and tobacco and maintaining two card tables at said premises, be, and said petition is hereby denied.

RESOLUTION NO. 72165

BE IT RESOLVED by the Council of the City of San Diego, as follows: Permission is hereby granted to Donald D. Tetley, 2720 Teresita St., to grade, pave, install sidewalks and curbs, GUY STREET between the southeasterly line of Sunset Road and the northwesterly line of Witherby Street, at private contract at his own expense; accor ing to plans to be submitted and approved by the City Engineer.

RESOLUTION NO. 72166

WHEREAS, the Harbor Commission of The City of San Diego, pursuant to the powers vested in said Commission by Section 54 of the Charter of said City, is about to enter into a lease of certain portions of the tidelands with ANTHONY C. MARTINOLICH, doing business under the name and style of MARTINOLICH SHIP BUILDING COMPANY, for a period of ten (10) year beginning on the 1st day of September, 1940, upon the terms and conditions contained in the form of lease, copy of which is hereto attached and made a part of this resolution; NOW, THEREFORE,

BE IT RESOLVED By the Council of The City of San Diego, as follows: That said lease, copy of which is herety attached, between the Harbor Commission and Anthony C. Martinolich, doing business under the name and style of Martinolich Ship Building Company, be, and the same is hereby in all respects ratified, confirmed and approve BE IT FURTHER RESOLVED, that the City Clerk be, and he is hereby directed to cause certified copies of this resolution to be attached to the original and duplicate original of said lease.

Approved as to form by H.B.DANIEL

LEASE THIS INDENTURE OF LEASE, made and entered into this 1940, by and day of between THE CITY OF SAN DIEGO, a municipal corporation in the County of San Diego, State of California, acting by and through the Harbor Commission of said City, as Lessor, hereinafter sometimes called the City, and ANTHONY C. MARTINOLICH, doing business under the name and style of MARTINOLICH SHIP BUILDING COMPANY, as Lessee, WITNESSETH:

That the City, lessor as aforesaid, does by these presents demise and let unto the lessee, upon the terms and conditions, and for the purposes and uses hereinafter recited, and the lessee hereby hires and accepts from the City, upon the terms and conditions and for the uses and purposes hereinafter recited, all those lands bordering and extending into the Bay of San Diego, and being a portion of those lands conveyed to The City of San Diego by the State of California under the provisions of that certain Act of the Legislature, entitled, "An Act conveying certain tidelands and lands lying under inland navigable waters situated in the Bay of San Diego to the city of San Diego, in furtherance of navigation and commerce and the fisheries, and providing for the government, management and control thereof, approved on the first day of May, 1911, and as subsequently amended, more particularly described as follows, to-wit:

Beginning at a point on the U.S.Bulkhead Line, as said Bulkhead Line is now established for the Bay of San Diego, distant 655.26 feet northwesterly from established Bulkhead Station 300; thence north 70% 50' east a distance of 280 feet to a point; thence north 19 10' west a distance of 375 feet to a point; thence south 70° 50' west a distance of 850 feet to a point; thence south 19° 10' east a distance of 375 feet to a point; thence north 70° 50' east a distance of 570 feet to the Apoint or place of beginning, containing 318,750 square feet of tideland area; together with the improvements located thereon.

The lands hereinabove described being shown on the map or plat attached hereto, marked Exhibit "A", and made a part of this lease.

TO HAVE AND TO HOLD the said premises and each and every part thereof unto the said lessee for the period of ten (10) years beginning on the day of , 1940, and day of , 1950, unless sooner terminated as herein provided, at the following rentals:

One hundred fifty dollars (\$150.00) per month for the first two-year portion of said term;

Two hundred fifty dollars (\$250.00) per month for the next three-year portion of

said term; and Three hundred fifty dollars (\$350.00) per month for the last five-year portion of said term.

All rentals hereunder shall be due and payable monthly in advance upon the first

day of each and every month during the term of this lease.

Neither the whole, nor any part of this lease shall be assignable or transferable, nor shall the lessee have the right to sublet the leased premises, or any part thereof, without the consent of the Harbor Commission, evidenced by resolution duly and regularly

passed and adopted.

The Council of said City and the Harbor Commission of said City and the people of said City hereby reserve the right and privilege to annul, change or modify this lease in such manner as may seem proper, upon the payment to said lessee of reasonable compensation for damages occasioned by said annulment, change or modification. The reasonable compensation herein provided to be paid to the lessee shall be based upon and limited to compensation for the actual value of such buildings, structures and physical improvements placed upon the demised premises by the lessee as are required, authorized or permitted under the terms of this lease, and shall not be held to include compensation to said lessee for any damage to, interference with, or loss of business or franchise occasioned by any such annulment, change or modification.

In addition to the foregoing provisions, it is hereby agreed by the parties to this lease that the same is granted and accepted upon the further terms and conditions herein-

after provided, to-wit:

(1) That the demised premises shall be used only and exclusively for the purpose of conducting and maintaining thereon a general boat building and boat repairing business, with the right to construct and maintain thereon such marine ways, machine shop for the repair of marine engines, and other structures as may be necessary or convenient for conducting and carrying on the said business.

(2) That all plans for buildings and improvements to be erected or placed upon said leased premises shall comply with all the ordinances of The City of San Diego, and shall be

subject to the approval of the Harbor Commission of said City.

(3) That upon the expiration of the term of this lease, or any renewal thereof, or upon the sooner termination thereof, as herein provided, said lessee shall have the right and shall be required to remove from said premises such buildings, structures, appliances and appurtenances as may have been constructed by said lessee on said premises.

(4) At no time during the life of this lease shall The City of San Diego be required to make any improvement on or for the benefit of the said leased lands hereinabove described.

(5) That said City reserves the right to make such improvements for the development of the facilities of the Bay of San Diego for the purpose of navigation and commerce and the fisheries, at such time and in such manner as may be provided in any general plan of harbor improvement adopted by the Council of said City, or by the Harbor Commission of said City, and that the lessee will remove any structures or buildings placed or erected on said demised premises by the said lessee as shall interfere with carrying out the adopted harbor plan in any way whatsoever, at his own cost and expense, and without any claim or right to damages or compensation therefor; provided, only, that said lessee shall not be disturbed in the possession and use of said premises to any greater degree than is necessary in the carrying out and completion of said general plan of improvement.

(6) In the event the lessee shall fail to fulfill in any manner the uses and purposes for which the said premises are leased as above set forth, or shall fail or refuse to perform any of the obligations by him under this lease undertaken, and shall persist in any such failure or refusal for a period of thirty (30) days after receiving notice from the lessor requiring him to comply with the provisions of this lease in any and all respects wherein the lessee may be in default, then and in that event this lease shall terminate, and said lessee shall have no further rights hereunder, and said lessee shall thereupon forthwith remove from said premises, and shall have no further right or claim thereto, and that the said City shall immediately thereupon, without recourse to the courts, have the right to take possession of said premises, and said lessee shall forfeit all rights and claims thereto and thereunder; and said lessee, in accepting this lease, hereby acknowledges the right of said City to take possession of said premises immediately upon the neglect or refusal of said lessee to comply with the terms and conditions hereinbefore mentioned.

(7) Reference is hereby made to all laws as now existing, and as hereafter amended or enacted, applicable to the leasing of tidelands by The City of San Diego, and by such reference all restrictions or conditions imposed or reservations made thereby are made a part of this lease, with like effect as though the same were expressly set forth herein.

It is further understood and agreed that at the expiration of the term of this lease, if the lessee shall have faithfully performed all the terms, conditions and obligations of this lease, he shall be entitled to an extension of said term for an additional period of ten (10) years, at a rental to be fixed and determined by the Harbor Commission when and if said option for renewal shall be exercised; provided, however, that the rental to be fixed shall not exceed the sum of five hundred dollars (\$500.00) per month. If the lessee shall desire and intend to avail himself of the right herein reserved to such extended term, he shall notify the City in writing thereof at lease ninety (90) days prior to the expiration of the ten-year term of this lease. The failure of the lessee so to do shall relieve the City from any obligation to make such extension.

IN WITNESS WHEREOF, a majority of the members of the Harbor Commission of The City of San Diego, acting for and on behalf of said City, have hereunto subscribed their names as and for the act of said City, and the said lessee has hereunto subscribed his name, the

day and year first hereinabove written.

THE CITY OF SAN DIEGO Lessor.

By____

Members of the Harbor Commission of The City of San Diego.

Lessee.
Doing business under the name and style of MARTINOLICH SHIP BUILDING COMPANY.

I hereby approve the form of the foregoing Lease, this 30th day of August, 1940.

D.L.AULT City Attorney

By H.B.DANIEL

Assistant City Attorney

EXHIBIT "A" (Harbor Department Drawing No. 93B)

Passed and adopted by the said Council of the said City of San Diego, California, this 3rd day of September, 1940, by the following vote, to-wit:
YEAS - Councilmen: Simpson, Weggenman, Housh, Fish, Knox, Flowers and Mayor Benbough
NAYS - Councilmen: None

ABSENT-Councilmen: None

ATTEST: P.J.BENBOUGH
Mayor of the City of San Diego, California
FRED W. SICK

City Clerk of the City of San Diego, California By CLARK M. FOOTE JR.

Deput

I HEREBY CERTIFY that the above and foregoing resolution was passed by the Council of the said City of San Diego, at the time and by the vote, above stated.

(SEAL)

(SEAL)

FRED W. SICK
City Clerk of the City of San Diego, California
By CLARK M. FOOTE JR.

Deputy

RESOLUTION NO. 72167

BE IT RESOLVED by the Council of the City of San Diego, as follows:
That a bus loading zone shall be, and the same is hereby established on the east side of GIRARD STREET, in La Jolla, in The City of San Diego, California, commencing at a point 14 feet north of the north curb line of wall Street to a point 74 feet north of the north curb line of said Wall Street.

Approved as to form by MOREY S. LEVENSON.

RESOLUTION NO. 72168

BE IT RESOLVED by the Council of the City of San Diego, as follows:
That a bus loading zone shall be, and the same is hereby established on the south side of BROADWAY, in The City of San Diego, California, extending from a point 20 feet 10 inches east of the easterly curb line of Third Avenue at Broadway to a point 99 feet west of the westerly curb line of Fourth Avenue, at Broadway.

Approved as to form by MOREY S. LEVENSON

RESOLUTION NO. 72169

BE IT RESOLVED by the Council of the City of San Diego, as follows: That Councilman Knox arrange for lighting the Civic Center Building during the Convention of the League of California Cities; September 16th to 19th, 1940.

RESOLUTION NO. 72170

BE IT RESOLVED by the Council of the City of San Diego, as follows: That the Building Control Committee be requested to furnish an estimate of the cost for lighting the Civic Center Building three hours each evening during the year; and whether the Board of Supervisors will participate in the cost thereof.

RESOLUTION NO. 72171

BE IT RESOLVED by the Council of the City of San Diego, as follows: That Councilmen Herbert E. Fish and Louis F. Weggenman are hereby authorized to attend, the Salmon, Idaho, convention of the Four States Highway Association on September 14th & 15th, 1940, in the interest of Western Highways, including the Niland-Blythe road in the California State Highway system.

The Councilmen are hereby authorized to incur the necessary expenses in connection

with said trip.

R E S O L U T I O N NO. 72172

BE IT RESOLVED by the Council of the City of San Diego, as follows: The protest of property owners, filed in the office of the City Clerk on August 29, 1940, under Document No. 322703, against the proposed work of improving VINE STREET, be and said protest and all other protests be, and they are hereby sustained.

BE IT FURTHER RESOLVED, That the proceedings for said proposed work be, and they

are hereby abandoned.

RESOLVED by the Council of the City of San Diego, as follows: That the proposed improvements on PALM STREET and CALIFORNIA STREET, in the City of San Diego, be and they are hereby abandoned; within the limits and as particularly described in Resolution No. 71538.

RESOLUTION NO. 72174

Elizabeth Street and Ocean View Boulevard BE IT RESOLVED, by the Council of the City of San Diego, as follows: That the plans, drawings, typical cross-sections, profiles and specifications for the construction of a sewer main in ELIZABETH STREET, between the north line of T Street and the south line of Ocean View Boulevard; and OCEAN VIEW BOULEVARD, between the northerly prolongation of the east line and west line of Elizabeth Street, in said City, as prepared by the City Engineer of The City of San Diego, and filed in the office of the City Clerk of said City on August 12, 1940, under Document No. 322334, be, and the same are hereby approved and adopted as the official plans, drawings, typical cross-sections, profiles and specifica-

tions for said work and improvement. BE IT FURTHER RESOLVED, that that certain Plat No. 1806, showing the exterior boundaries of the district to be included in the assessment for the work and improvement upon the said streets hereinabove mentioned, be, and the same is hereby approved; and the City Clerk of said City is hereby directed to file said plat in the office of the City

Engineer of said City.

RESOLUTION OF INTENTION NO. 72175 Elizabeth Street and Ocean View Boulevard

RESOLVED, that it is the intention of the Council of The City of San Diego, California, to order the following work to be done and improvement to be made in said City, to-wit: That a cement concrete sewer main, connections and appurtenances; cement concrete manhole and appurtenances, and cement concrete dead end and appurtenances be constructed in a portion of ELIZABETH STREET, in said City, between the north line of T Street and the south line of Ocean View Boulevard.

That a cement concrete sewer main, connections and appurtenances be constructed in a portion of OCEAN VIEW BOULEVARD, in said City, between the northerly prolongation of

the east line and west line of Elizabeth Street.

All of the said work hereinbefore generally described shall be constructed in the manner, at the locations, within the limits, of the materials, and of the dimensions as shown upon and in accordance with the plans, profiles, drawings, typical cross-sections and specifications therefor contained in Document No. 322334, on file in the office of the City Clerk of said City, and copies of which are on file in the office of the City Engineer of said City, and by this reference thereto all said plans, profiles, drawings, typical crosssections and specifications are made a part hereof.

The said Council hereby determines and declares that serial bonds shall be issued to represent each assessment of twenty-five dollars or more remaining unpaid after the full expiration of thirty days from the date of the warrant, to represent the expenses of said work and improvement. Said serial bonds shall extend over a period ending nine years from the second day of January next succeeding the fifteenth day of the next October following their date, and an even annual proportion of the principal sum thereof shall be payable by coupon on the second day of January every year after the fifteenth day of the next October following their date until the whole is paid. Said bonds shall bear interest at the rate of six per cent per annum, interest payable semi-annually by coupon, on all sums unpaid until the whole of said principal and interest are paid. Said bonds shall be issued and the principal and interest thereof shall be paid under and in pursuance of the Improvement Act of 1911, and amendments thereto.

That the contemplated work and improvement hereinbefore mentioned is in the opinion of said Council of more than local and ordinary public benefit, and the expenses of such work and improvement are made chargeable upon the district hereinafter described, and said Council does hereby declare said district to be the district benefited by said work and improvement, and to be assessed to pay the costs and expenses thereof. Said district is described as follows, to-wit: All that real property in the said City of San Diego included within the exterior boundary lines of said district, as shown upon that certain plat No.1806 indicating the exterior boundary lines of such district, which plat, approved by the Council is on file in the office of the City Engineer of said City; excepting therefrom all public streets, roads, alleys, avenue and highways. Reference is hereby made to said plat for a particular description of such district.

The Council in accordance with the provisions of Art. XII of the Charter of said City, have ascertained and declared by the adoption of Resolution No. 72083, adopted on the 20th day of August, 1940, that the prevailing rate of per diem wages paid by private employers in the said City of San Diego, for the same quality of service for a day of eight (8) hours for each craft, labor, type of workman or mechanic needed to execute said work, is as follows:

ITOM8:		D 0:1	a	D ' 1
Applied + malrom		Per 8 hou	ir day	
Asphalt raker		\$ 5.00	1	\$ 0.625
Asphalt spreader		5:00		0.625
Auto mechanic		6.00		0.75
Backfill machine operator		6.00		0.75
Blacksmith		6:00		0.75
Blademan		6.00		0.75
Bricklayer		12:00		1.50
Bricklayer tender		7.00		0.875
Bulldozer operator:		6.00		0.ቑ5
Bulldozer operator over 50 HP		10:00		1:25
Carpenter		8:00		1.00
Caulker		6.00		0.75
Cement finisher		10.00		1.25
Clerk		6.00		0.75
Compressor operator		10:00		1.25
Concrete mixerman		7:00		0.875
Concrete spreader		5.00		0.625
Concrete temper	-	5:.00		0:625
Crane operator		9.00		1.125
Driller		7.00		0.875
Drill sharpener		6.00	•	0.75
Electrician		10:00		1.25
Engineer, hoisting		10.00		1.25
Engineer, asphalt plant		10.00		1.25
Finish machine operator		6.00		0.75
Form setter		6.00		0.75
Jackhammer man		7.00		0.875
Kettleman, asphalt or lead		6.00		0.75
Laborer, common		5.00		0.625
Materialman		6.00		0.75
Pipelayer		6.00	•	0.75
Plumber		10.00		1.25
Powderman		6.00		0.75
Pumpman		6.00		0.75
Reinforcing steel worker	•	10.00		1.25
Road grader operator		6.00	, ,	0.75
Roller operator	•	10.00		1.25
Shovel operator, 1 yard and over		10.00		1.25
Shovel operator, less than 1 yard		8.00		1.00
Shovel fireman and watchman	•	7.00		0.875
Shovel oiler		6.00		0.75
Teamster		5.00		0.625
Tractor operator, over 50 HP	• •	10.00		1.25
Tractor operator, 50 HP and under		6.00		0.75
Time keeper		6.00		0.75
Trenching machine operator:		19.00		1.25
Truck driver, 15,500 lbs and under		5.44		0.68
Truck driver, over 15,500 lbs		6.00		0.75
Watchman		5:00		0.625
Welder		11.00		1:375
Skilled labor not above listed		8.00		1.00
Legal holidays, including Sundays	and			
TOBOX HOTTONDO, THOTOUTHE DUHOONE	anta	Savuruays	MITCT C	CT CT OD MOTY

Legal holidays, including Sundays and Saturdays where crafts work a five day week, and other overtime when permitted by law, to be paid for at the rate of time and one half.

NOTICE IS HEREBY GIVEN, that on Tuesday, the 1st day of October, 1940, at 10:00 A.M., in the Council Chamber of the City Hall of said The City of San Diego, any and all persons having any objections to the proposed work or improvement, to the grade at which said work is to be done, or to the extent of the district to be assessed to pay the costs and expenses of said proposed work or improvement, may appear before said Council and show cause why said proposed improvement should not be carried out in accordance with this Resolution.

That the Clerk of said City be, and he is hereby directed to cause this Resolution of Intention to be published twice in the San Diego Union, a daily newspaper published and circulated in said City, and hereby designated for that purpose by the Council.

That the Clerk of said City be, and is hereby directed to mail notice of the adoption of this Resolution of Intention, postage prepaid, to all persons owning real property proposed to be assessed, whose names and addresses appear on the last equalized County Assessment Roll, at his address as shown upon such roll, and to any person, whether owner in fee or having a lien upon, or legal or equitable interest in any land within said proposed district, who has filed his name and address and the designation of the land in which he is interested with the Clerk of said City, all in the time, form and manner required by law.

The Clerk of said City shall, upon completion of the mailing of said notices, file with the City Council an affidavit setting forth time and manner of the compliance with the above requirements for mailing such notices.

That the City Engineer of said City shall, after the adoption of this Resolution of Intention, cause to be conspicuously posted along the line of said contemplated work or improvement, at not more than three hundred feet in distance apart, but not less than three in all, notices of the passage of this Resolution of Intention, and when the work to be done is only upon an entire crossing or intersection, or any part thereof, he shall cause such notices to be conspicuously posted in front of each quarter block or irregular block liable to be assessed, and when the work is chargeable upon a district, he shall cause such notices to be conspicuously posted upon all open streets within such district at not more than three hundred feet in distance apart on each street so posted; all in the time, form and manner required by law; and thereupon said City Engineer shall cause to be filed in the office of the City Clerk of said City, an affidavit showing the posting of said notices of improvement.

All of the herein proposed work shall be done in pursuance of an Act of the Legislature of the State of California, designated as the "Improvement Act of 1911," approved April 7, 1911, and amendments thereto.

Passed and adopted by the said Council of the said City of San Diego, California, this 3rd day of September, 1940, by the following vote, to-wit:

YEAS - Councilmen: Simpson, Weggenman, Housh, Fish, Knox, Flowers and Mayor Benbough

NAYS - Councilmen: None ABSENT-Councilmen: None

ATTEST: P.J.BENBOUGH

Mayor of the City of San Diego, California FRED W. SICK

City Clerk of the City of San Diego, California By CLARK M. FOOTE JR

Deputy

I HEREBY CERTIFY that the above and foregoing resolution was passed by the Council of the said City of San Diego, at the time and by the vote, above stated.

(SEAL)

(SEAL)

FRED W. SICK City Clerk of the City of San Diego, California By CLARK M. FOOTE JR.

RESOLUTION OF AWARD NO. 72176

Menlo Avenue

RESOLVED, that the Council of the City of San Diego, California, having in open session on the 28th day of August, 1940, opened, examined and publicly declared all sealed proposals or bids for the following work to be done and improvement to be made in said City, to-wit:

All the street work and improvement described in Resolution of Intention No.71730, adopted by the Council on July 2, 1940, and on file in the office of the City Clerk of said City for the grading, paving and otherwise improving of MENLO AVENUE, in the City of San Diego, California, within the limits and as particularly described in said Resolution of Intention.

For a particular description of the work reference is hereby made to said Resolution of Intention.

The costs and expenses of said work and improvement are to be assessed upon the district which is more particularly described in said Resolution of Intention.

The said Council determined that serial bonds extending over a period ending nine years from the second day of January next succeeding the fifteenth day of the next October following their date, bearing interest at the rate of six per cent. per annum, shall be issued to represent assessments of twenty-five dollars or more for the expenses of said work and improvement, as provided by the Improvement Act of 1911, and amendments thereto.

For further particulars, reference is hereby made to said Resolution of Intention. Said Council hereby rejects all of said proposals or bids, except the next herein mentioned, and hereby awards the contract for said work or improvement to the lowest, regular responsible bidder, to-wit: To V.R.DENNIS, an individual doing business under the firm name and style of V.R.DENNIS CONSTRUCTION COMPANY, at the prices named in his bid, for said work, on file in the office of the Clerk of said City of San Diego, to-wit:

> Excavation, per cubic yard, Preparation of subgrade, per square foot, Pavement, per square foot, 0.135 Fire hydrants, and appurtenances, complete, as shown on the plans, each \$125.00 sewer laterals, installed, each \$ 25.00 6" cast iron water main, with fittings, connections and appurtenances, laid, per lineal foot, 1.35

The City Clerk of said City is hereby directed to cause a notice of this award to be published twice in the San Diego Union, a daily newspaper published and circulated in said City, and hereby designated for that purpose by said Council.

Passed and adopted by the said Council of the said City of San Diego, California, this 3rd day of September, 1940, by the following vote, to-wit:

YEAS - Councilmen: Simpson, Weggenman, Housh, Fish, Knox, Flowers and Mayor Benbough

NAYS - Councilmen: None ABSENT-Councilmen: None

(SEAL)

ATTEST: P.J.BENBOUGH Mayor of the City of San Diego, California FRED W. SICK

City Clerk of the City of San Diego, California By CLARK M. FOOTE JR.

I HEREBY CERTIFY that the above and foregoing resolution was passed by the Council of the said City of San Diego, at the time and by the vote, above stated.

(SEAL)

City Clerk of the City of San Diego, California By CLARK M. FOOTE JR.

FRED W. SICK

Deputy

RESOLUTION ORDERING WORK NO. 72177

Siesta Drive, Madison Avenue and Cajon Way RESOLVED, By the Council of The City of San Diego, California, that the public interest and convenience require the work hereinafter described to be done, and therefore the said Council hereby orders the following work to be done and improvement to be made in

said City, to-wit: All the street work and improvement described in Resolution of Intention No.71938, adopted by the Council on July 30, 1940, and on file in the office of the City Clerk of said City for the grading, paving and otherwise improving of SIESTA DRIVE, MADISON AVENUE and CAJON WAY, in the City of San Diego, California, within the limits and as particularly described in said Resolution of Intention.

For a particular description of the work reference is hereby made to said Resolution of Intention.

The costs and expenses of said work and improvement are to be assessed upon the district which is more particularly described in said Resolution of Intention.

The said Council determined that serial bonds extending over a period ending nine years from the second day of January next succeeding the fifteenth day of the next October following their date, bearing interest at the rate of six per cent per annum, shall be issued to represent assessments of twenty-five dollars or more for the expenses of said work and improvement, as provided by the Improvement Act of 1911, and amendments thereto.

For further particulars, reference is hereby made to said Resolution of Intention. The City Clerk of said City is hereby directed to post conspicuously for five (5) days, on or near the Council chamber door of the said Council, in the manner and form

required by law, a notice, with specifications, together with a copy of the prevailing wage adopted by Resolution No. 71834, adopted on the 16th day of July, 1940, all of which is more particularly set forth in the Resolution of Intention, inviting sealed proposals or bids for doing the work ordered; and said Clerk is hereby directed to publish twice in the San Diego Union, a daily newspaper published and circulated in said City, and hereby designated for that purpose by said Council a notice inviting such proposals for doing the said work, and referring to the specifications and prevailing wage schedule posted or on file.

Passed and adopted by the said Council of the said City of San Diego, California,

this 3rd day of September, 1940, by the following vote, to-wit:

YEAS - Councilmen: Simpson, Weggenman, Housh, Fish, Knox, Flowers and Mayor Benbough.

NAYS - Councilmen: None ABSENT-Councilmen: None

(SEAL)

ATTEST: P.J.BENBOUGH Mayor of the City of San Diego, California FRED W. SICK

City Clerk of the City of San Diego, California

By CLARK M. FOOTE JR. Deputy

I HEREBY CERTIFY that the above and foregoing resolution was passed by the Council of the said City of San Diego, at the time and by the vote, above stated.

(SEAL)

FRED W. SICK City Clerk of the City of San Diego, California By CLARK M. FOOTE JR.

Deputy

RESOLUTION ORDERING IMPROVEMENT NO. 72178 Roseville Lighting District No. 1

RESOLVED, by the Council of the City of San Diego, California, that the public interest and convenience of said City require that the following improvement be made within said City, and therefore the said Council hereby orders the said following improvement to be

The furnishing of electric current for the lighting of the ornamental street lights located on the following streets in the City of San Diego, California, to-wit:

VOLTAIRE STREET, between Clove Street and Plum Street; WHITTIER STREET, between Clove Street and Locust Street; XENOPHON STREET, between Clove Street and Willow Street; YONGE STREET, between Clove Street and Willow Street;

EDITH LANE, for its entire length;

between Voltaire Street and Yonge Street; and PLUM STREET, WILLOW STREET, between Voltaire Street and Whittier Street.

Such furnishing of electric energy shall be for a period of one year from and in-

cluding October 15, 1940, to-wit, to and including October 14, 1941.

All of said work shall be done strictly in accordance with the plans and specifications contained in the report of the City Engineer of said City, being document entitled, "Engineer's Report and Assessment for Roseville Lighting District No. 1," filed July 22,1940 in the office of the City Clerk of said City.

AND BE IT FURTHER RESOLVED that said Council declares, and said Council does hereby declare, that on the 28th day of August, 1940, said Council did by Resolution No. 72098 confirm the proposed assessment of the total amount of the costs and expenses of said proposed improvement, heretofore made and filed with the Clerk of said Council by the City Engineer of said City, and which said proposed assessment is contained in document entitled, "Engineer's Report and Assessment for Roseville Lighting District No. 1," on file in the office of said City Clerk; and adopted as a whole the report of said City Engineer, as contained in said document.

AND BE IT FURTHER RESOLVED that the said assessment is hereby levied upon the respective subdivisions of land in the assessment district, more particularly described in said assessment and report, and the diagram attached thereto, and made a part thereof.

That the Clerk of said City of San Diego is hereby directed to transmit to the Treasurer of the said City of San Diego, the diagram and assessment contained in said report

of said City Engineer. Passed and adopted by the said Council of the said City of San Diego, California, this 3rd day of September, 1940, by the following vote, to-wit:

YEAS - Councilmen: Simpson, Weggenman, Housh, Fish, Knox, Flowers and Mayor Benbough

NAYS - Councilmen: None ABSENT-Councilmen: None

(SEAL)

ATTEST: P.J.BENBOUGH Mayor of The City of San Diego, California FRED W. SICK

City Clerk of The City of San Diego, California By CLARK M. FOOTE JR.

Deputy

I HEREBY CERTIFY that the above and foregoing resolution was passed by the Council of the said City of San Diego, at the time and by the vote above stated. FRED W. SICK

(SEAL)

City Clerk of the City of San Diego, California By CLARK M. FOOTE JR.

Deputy

RESOLUTION NO. 72179 APPOINTING TIME AND PLACE FOR HEARING PROTESTS, AND DIRECTING CLERK TO GIVE NOTICE OF SAID HEARING - PACIFIC HIGHWAY LIGHTING DISTRICT NO. 1

WHEREAS, the City Engineer of the City of San Diego, California, having made and filed on the 26th day of August, 1940, with the Clerk of the Council of said City of San Diego, a report, in writing, as required by Resolution of Intention No. 72062, adopted by said Council on the 20th day of August, 1940, and on file in the office of the City Clerk of said City, and said Clerk having presented the said report to said Council for consideration and said report appearing in all particulars to be in the form and substance required by law NOW THEREFORE,

BE IT RESOLVED, by the Council of the City of San Diego, as follows: That Tuesday, the 1st day of October 1940, at 10:00 o'clock in the forenoon of said day, and the Council Chamber on the third floor of the City Hall, in said City of San Diego, be, and the same hereby are, appointed as the time and place for hearing protests in relation to the following proposed improvement, to-wit:

The furnishing of electric current for the lighting of the ornamental street lights

located on the following streets, in the City of San Diego, California, to-wit:

PACIFIC HIGHWAY, between the northerly line of Broadway and the southerly line of

Harasthy Street.

Such furnishing of electric current shall be for a period of one year from and

including November 5, 1940, to-wit, to and including November 4, 1941.

And said Clerk of said Council is hereby directed to cause to be conspicuously posted along all streets and parts of streets and other public places and rights of way owned or held by said City where any work or improvement described in said Resolution of Intention is to be done or made, notices of the passage of said Resolution of Intention and of the filing of said report, in the manner and in the form required by law, and shall also cause a notice similar in substance to be published by two consecutive insertions in The San Diego Union, a daily newspaper published and circulated in the City of San Diego, said newspaper being hereby designated by said Council for that purpose.

And said Clerk is hereby further directed to post and publish the said notice, as above provided, at least ten days before the date set for the hearing of said protests.

Passed and adopted by the said Council of the said City of San Diego, California,

this 3rd day of September, 1940, by the following vote, to-wit:

YEAS - Councilmen: Simpson, Weggenman, Housh, Fish, Knox, Flowers and Mayor Benbough.

NAYS - Councilmen: None ABSENT-Councilmen: None

(SEAL)

ATTEST: P.J.BENBOUGH
Mayor of The City of San Diego, California
FRED W. SICK

City Clerk of the City of San Diego, California

By CLARK M. FOOTE JR.

I HEREBY CERTIFY that the above and foregoing resolution was passed by the Council of the said City of San Diego, at the time and by the vote, above stated.

(SEAL)

FRED W. SICK
City Clerk of the City of San Diego, California
By CLARK M. FOOTE JR.

Deputy

R E S O L U T I O N NO. 72180
APPROVING ENGINEER'S REPORT AND FIXING TIME AND PLACE FOR
HEARING THEREON-PORTION OF MARKET STREET.

WHEREAS, the City Engineer of The City of San Diego, California, having made and filed on the 29th day of August, 1940, with the Clerk of the Council of said City of San Diego, a report in writing, on the proposed improvement of MARKET STREET, between the east line of Pacific Highway and the southerly prolongation of the east line of State Street, in the City of San Diego, California, in conformity with the provisions of the Special Assessment, Investigation, Limitation and Majority Protest Act of 1931; and

WHEREAS, this Council has duly considered said report; NOW, THEREFORE, BE IT RESOLVED, By the Council of The City of San Diego, as follows:

That said report of the City Engineer be, and the same is hereby approved by this

Council.

BE IT FURTHER RESOLVED, that Tuesday, the 8th day of October, 1940, at 10:00 o'clock in the forenoon of said day and the Council Chamber on the third floor of the City Hall, in said City of San Diego, be, and the same hereby are appointed as the time and place for hearing on said report; that it be, and it is hereby ordered that such hearing shall be held before the Council of said City; and that the City Clerk of said City be, and he is hereby authorized and directed to mail notice, with postage thereon prepaid, to each person to whom land in the proposed assessment district is assessed on the last equalized assessment County assessment roll, at his address as shown on said roll, and to any person, whether owner in fee or having a lien upon or legal or equitable interest in any land within the proposed district, who has filed his name and address and a designation of the lands in which he is interested with said Clerk; said notice to be mailed at least thirty (30) days prior to the date of said hearing.

Passed and adopted by the said Council of the said City of San Diego, California,

this 3rd day of September, 1940, by the following vote, to-wit:

YEAS - Councilmen: Simpson, Weggenman, Housh, Fish, Knox, Flowers and Mayor Benbough

NAYS - Councilmen: None ABSENT-Councilmen: None

(SEAL)

ATTEST: P.J.BENBOUGH

Mayor of the City of San Diego, California
FRED W. SICK

City Clerk of the City of San Diego, California
By CLARK M. FOOTE JR.

I HEREBY CERTIFY that the above and foregoing resolution was passed by the Council of the said City of San Diego, at the time and by the vote, above stated.

FRED W. SICK

(SEAL)

City Clerk of the City of San Diego, California By CLARK M. FOOTE, JR.

Deputy

RESOLUTION NO. 72181
RELATING TO PROPOSED ASSESSMENT FOR IMPROVEMENTS IN THE NORTH AND SOUTH ALLEY IN BLOCK 107, UNIVERSITY HEIGHTS.

BE IT RESOLVED, By the Council of The City of San Diego, California, that it contemplates the passage of a resolution of intention to make certain improvements for which an assessment will be levied, and that it is hereby determined as follows:

1. That the proposed improvement consists of the grading, paving and otherwise improving of the NORTH AND SOUTH ALLEY IN BLOCK 107, UNIVERSITY HEIGHTS, between the south line of Meade Avenue and the north line of the east and west alley in said Block 107, in the City of San Diego, California.

2. That the boundary of the proposed district of lands to be assessed to pay the costs and expenses of said contemplated improvement is shown upon that certain plat on file in the office of the City Clerk of said City under Document No. 322606. Reference is hereby made to said plat for a particular description of such district.

3. That said proposed improvement and said proposed assessment is to be done and made under the provisions of that certain act of the legislature of California commonly known and designated as the "Improvement Act of 1911" (Statutes of 1911, p. 730), and amendments thereto.

4. That, after considering the preliminary report of the City Engineer thereon and having determined the above matters, the initial view of this Council is that the said contemplated improvement is one in which the probable assessments will not exceed the limitations set up by the "Special Assessment, Investigation, Limitation and Majority Protest Act of 1931."

BE IT FURTHER RESOLVED, that the City Clerk of said City of San Diego be, and he is hereby authorized and directed to mail, prepaid, post cards, each with an addressed reply post card attached thereto, with the return postage thereon guaranteed, giving notice of said contemplated action, by addressing and mailing said cards to each person to whom land in the proposed assessment district is assessed on the last equalized County Assessment Roll at his address as shown upon such roll, and to any person, whether owner in fee or having a lien upon, or legal or equitable interest in any land within said proposed district, who has filed his name and address and the designation of the land in which he is interested with the said City Clerk. Said return post card as sent out shall be addressed to the City Clerk of San Diego; said Clerk shall file his affidavit of mailing such notices and must include therein a list of the names and addresses to whom such notices were sent, all in manner and form as provided by law.

Passed and adopted by the said Council of the said City of San Diego, California, this 3rd day of September, 1940, by the following vote, to-wit:

YEAS - Councilmen: Simpson, Weggenman, Housh, Fish, Knox, Flowers and Mayor Benbough

NAYS - Councilmen: None ABSENT-Councilmen: None

(SEAL)

ATTEST: P.J.BENBOUGH Mayor of the City of San Diego, California FRED W. SICK City Clerk of the City of San Diego, California By CLARK M. FOOTE JR.

I HEREBY CERTIFY that the above and foregoing resolution was passed by the Council of the said City of San Diego, at the time and by the vote, above stated.

(SEAL)

FRED W. SICK City Clerk of the City of San Diego, California By CLARK M. FOOTE JR.

Deputy

RESOLUTION NO. 72182

RESOLUTION DIRECTING THE ASSESSMENT TO BE MADE AND SIGNED BY THE CITY ENGINEER-SIESTA DRIVE, MADISON AVENUE AND CAJON WAY.

WHEREAS, the Council of The City of San Diego, did on the 30th day of July, 1940, pass Resolution of Intention No. 71938, ordering certain work and improvements to be made in pursuance of proceedings taken under the "Improvement Act of 1911" and which are described in said Resolution of Intention, reference to said Resolution being hereby expressly made for further particulars; and

WHEREAS, said Council desires that the assessment hereafter to be made in the proceeding shall be made and signed by the City Engineer; NOW, THEREFORE,

BE IT RESOLVED, By the Council of The City of San Diego, as follows: That the assessment hereafter to be made, covering cost and expenses of the work to be done and improvement to be made, as described in said Resolution of Intention No.71938 shall be made and signed by the City Engineer instead of by the Superintendent of Streets of

said City. Passed and adopted by the said Council of the said City of San Diego, California, this 3rd day of September, 1940, by the following vote, to-wit:

YEAS - Councilmen: Simpson, Weggenman, Housh, Fish, Knox, Flowers and Mayor Benbough

NAYS -- Councilmen: None ABSENT-Councilmen: None

(SEAL)

ATTEST: P.J.BENBOUGH Mayor of the City of San Diego, California FRED W. SICK

City Clerk of the City of San Diego, California By CLARK M. FOOTE JR.

I HEREBY CERTIFY that the above and foregoing resolution was passed by the Council of the said City of San Diego, at the time and by the vote, above stated.

(SEAL)

FRED W. SICK City Clerk of the City of San Diego, California By CLARK M. FOOTE JR.

Deputy

RESOLUTION NO. 72183 RESOLUTION DIRECTING THE WORK TO BE DONE UNDER THE DIRECTION

OF THE CITY ENGINEER-SIESTA DRIVE, MADISON AVENUE AND CAJON WAY. WHEREAS, the Council of The City of San Diego did, on the 30th day of July, 1940, pass its Resolution of Intention No. 71938 to order certain work to be done and improvement to be made in portions of SIESTA DRIVE, MADISON AVENUE and CAJON WAY, which Resolution of Intention is hereby expressly referred to for further particulars, and said Council did thereafter on the 3rd day of September, 1940, duly pass its Resolution Ordering Work No. 72177, ordering said work to be done and said improvement to be made in said Siesta Drive, Madison Avenue and Cajon Way, which said Resolution Ordering Work is also hereby referred to for further particulars; and

WHEREAS, said Council desires that said work be done under the direction of the

City Engineer of said City; NOW, THEREFORE,

BE IT RESOLVED, By the Council of The City of San Diego, as follows: That said Council does hereby direct that the aforesaid work shall be done under the direction of the City Engineer of said City, and the materials used shall comply with said specifications and be to the satisfaction of said City Engineer, instead of the Superintendent of Streets of said City.

Passed and adopted by the said Council of the said City of San Diego, California, this 3rd day of September, 1940, by the following vote, to-wit:

YEAS - Councilmen: Simpson, Weggenman, Housh, Fish, Knox, Flowers and Mayor Benbough

NAYS - Councilmen: None ABSENT-Councilmen: None

(SEAL)

ATTEST: P.J.BENBOUGH Mayor of the City of San Diego, California FRED W. SICK City Clerk of the City of San Diego, California

By CLARK M. FOOTE JR.

Deputy I HEREBY CERTIFY that the above and foregoing resolution was passed by the Council of the said City of San Diego, at the time and by the vote, above stated. FRED W. SICK

(SEAL)

City Clerk of the City of San Diego, California By CLARK M. FOOTE JR.

RESOLUTION NO. 72184 RESOLUTION DETERMINING THAT THE PROPOSED ASSESSMENT FOR THE IMPROVEMENT OF THE ALLEY IN BLOCK A, ALTADENA, IN THE CITY OF SAN DIEGO, WILL NOT EXCEED THE LIMITATIONS OF THE SPECIAL

ASSESSMENT INVESTIGATION, LIMITATION AND MAJORITY PROTEST ACT OF 1931 AND AMENDMENTS THERETO.

WHEREAS, the City Engineer of The City of San Diego, California, did on the 20th day of July, 1940, file with the Clerk of the Council of said City a written report on the proposed improvement of the ALLEY IN BLOCK A, ALTADENA, within the limits and as particularly described in Resolution No. 71079, adopted by the Council of said City March 26, 1940, in conformity with the provisions of the Special Assessment Investigation, Limitation and Majority Protest Act of 1931 and amendments thereto; and

WHEREAS, all investigations and reports provided for by said Act in connection

with the said proposed improvement have been completed; NOW, THEREFORE,

BE IT RESOLVED, By the Council of The City of San Diego, as follows:

That the proposed assessment for the improvement of the ALLEY IN BLOCK A, ALTADENA within the limits and as particularly described in said Resolution No. 71079, will not exceed the limitations of the Special Assessment Investigation, Limitation and Majority Protest Act of 1931 and amendments thereto.

BE IT FURTHER RESOLVED, that the City Engineer is hereby authorized and directed to prepare the necessary plans and specifications for the grading, paving and otherwise improving of the ALLEY IN BLOCK A, ALTADENA, in said City, within the limits and as particularly described in said Resolution No. 71079.

Passed and adopted by the said Council of the said City of San Diego, California,

this 3rd day of September, 1940, by the following vote, to-wit:

YEAS - Councilmen: Simpson, Weggenman, Housh, Fish, Knox, Flowers and Mayor Benbough

NAYS - Councilmen: None ABSENT-Councilmen: None

(SEAL)

ATTEST: P.J. BENBOUGH

Mayor of the City of San Diego, California FRED W. SICK

City Clerk of the City of San Diego, California

By CLARK M. FOOTE JR.

I HEREBY CERTIFY that the above and foregoing resolution was passed by the Council of the said City of San Diego, at the time and by the vote, above stated.

(SEAL)

FRED W. SICK City Clerk of the City of San Diego, California By CLARK M. FOOTE JR.

Deputy

RESOLUTION NO. 72185 RESOLUTION DETERMINING THAT THE PROPOSED ASSESSMENT FOR THE IMPROVEMENT OF THE ALLEY IN BLOCK K, ALTADENA, IN THE CITY OF SAN DIEGO, WILL NOT EXCEED THE LIMITATIONS OF THE SPECIAL ASSESSMENT INVESTIGATION, LIMITATION AND MAJORITY PROTEST ACT OF 1931 AND AMENDMENTS THERETO.

WHEREAS, the City Engineer of The City of San Diego, California, did on the 15th day of July, 1940, file with the Clerk of the Council of said City a written report on the proposed improvement of the ALLEY IN BLOCK K, ALTADENA, within the limits and as particularly described in Resolution No. 71080, adopted by the Council of said City March 26, 1940, in conformity with the provisions of the Special Assessment Investigation, Limitation and Majority Protest Act of 1931 and amendments thereto; and

WHEREAS, all investigations and reports provided for by said Act in connection

with the proposed improvement have been completed; NOW, THEREFORE,

BE IT RESOLVED, By the Council of The City of San Diego, as follows: That the proposed assessment for the improvement of the ALLEY IN BLOCK K, ALTADENA within the limits and as particularly described in said Resolution No. 71080, will not exceed the limitations of the Special Assessment Investigation, Limitation and Majority Protest Act of 1931 and amendments thereto.

BE IT FURTHER RESOLVED, that the City Engineer is hereby authorized and directed to prepare the necessary plans and specifications for the grading and paving of the ALLEY IN BLOCK K, ALTADENA, in said City, within the limits and as particularly described in said Resolution No. 71080.

Passed and adopted by the said Council of the said City of San Diego, California,

this 3rd day of September, 1940, by the following vote, to-wit: YEAS - Councilmen: Simpson, Weggenman, Housh, Fish, Knox, Flowers and Mayor Benbough

NAYS - Councilmen: None ABSENT-Councilmen: None

Mayor of the City of San Diego, California

FRED W. SICK

City Clerk of the City of San Diego, California

By CLARK M. FOOTE JR.

Deputy I HEREBY CERTIFY that the above and foregoing resolution was passed by the Council of the said City of San Diego, at the time and by the vote, above stated.

(SEAL)

(SEAL)

FRED W. SICK City Clerk of the City of San Diego, California By CLARK M. FOOTE JR.

Deputy

RESOLUTION NO. 72186

Alley in Block 12, Subdivision of Lots 20 to 50, Block N, Teralta. WHEREAS, the Council of The City of San Diego proposes to adopt a resolution of intention under the Improvement Act of 1911, Stat. 1911, p. 730, and amendments thereto, for the grading, paving and otherwise improving of the ALLEY IN BLOCK 12, subdivision of Lots 20 to 50, Block N, Teralta, between the north line of Polk Avenue and the south line of Orange Avenue, in said City; and

WHEREAS, the Council of The City of San Diego, pursuant to the authority vested in them by the provisions of the Improvement Act of 1911, and amendments thereto, will invite sealed proposals or bids for doing all of the work hereinbefore described, within said above

described limits; NOW, THEREFORE,

BE IT RESOLVED, By the Council of The City of San Diego, as follows: That in connection with said work and in accordance with the provisions of Art. XII of the Charter of The City of San Diego, this Council does hereby ascertain and declare that the prevailing rate of per diem wages paid by private employers in the City of San Dieg for the same quality of service for a day of eight (8) hours for each craft, laborer, type of workman or mechanic needed to execute said work is as follows:

n or mechanic needed to execute said				
	$P\epsilon$	er 8 hour	day	Per hour
Asphalt raker		\$ 5.00		\$ 0.625
Asphalt spreader		5.00		0.625
Auto mechanic		6.00		0.75
Backfill machine operator		6.00		0.75
Blacksmith		6.00		0.75
Blademan		6.00		0.75
Bricklayer	:	12.00		1.50
Bricklayer tender		7.00		0.875
Bulldozer operator	,	6.00		0.75
Bulldozer operator over 50 HP	,	10.00		1.25
Carpenter		8.00		1.00
Caulker		6.00		0.75
Cement finisher		10:00		1.25
Clerk		6.00	•	0.75
Compressor operator		10:00	•	1:25
Concrete mixerman		7.00		0.875
Concrete spreader		5.00		0.625
Concrete tamper		5.00		0.625
Crane operator		9:00		1:125
Driller		7.00	-	0.875
Drill sharpener		6:00		0.75
Electrician		10.00		1.25
Engineer, hoisting	,	10.00		1.25
Engineer, asphalt plant		10.00		1.25
Finish machine operator		6:00		0.75
Form setter		6.00		0.75
Jackhammer man	,	7:00		0.875
		6:00		
Kettleman, asphalt or lead				0.75
Laborer, common	;	5.00		0.625
Materialman .		6.00		0.75
Pipelayer	-	6.00		0.75
Plumber	,	10.00		1:25
Powderman	, (67.00		0.75
Pumpman		6.00		0.75
Reinforcing steel worker		10.00		1.25
Road grader operator		6.00		0.75
Roller operator		10.00		1.25
Shovel operator, 1 yard and over		10:00		1:25
Shovel operator, less than 1 yard		8500		1.00
Shovel fireman and watchman.		7.00		0:875
Shovel oiler		6.00	,	0.75
Teamster		5.00		0.625
Tractor operator, over 50 HP		10.00		1.25
Tractor operator, 50 HP and under		6:00		0.75
Time keeper		6.00		0.75
Trenching machine operator		10.00		1.25
Truck driver, 15,500 lbs and under	•	5.44		0.68
Truck driver, over 15,500 lbs		6.00		0.75
Watchman		5.00	٠.	0.625
Welder		11.00		1.375
Skilled labor not above listed		8.00	· ; · · · ·	1.00
Legal holidays, including Sundays	and S		where o	
a five day week, and other overtime				
for at the rate of time and one half		- OIMIOOO	. Dy Idv	, , oo oo paru.
TOT , at the tate of time and the nail	•			•

The foregoing schedule of prevailing rates of per diem wages and rates for overtime and legal holidays, is based, unless otherwise specified, upon a working day of eight hours. In the event that laborers, workmen and mechanics are employed less than eight hours per day, or other basis specified, the per diem wages shall be deemed to be that fraction of the foregoing rates that the number of hours of employment bears to eight hours, or other basis specified.

Passed and adopted by the said Council of the said City of San Diego, California, this 3rd day of September, 1940, by the following vote, to-wit:

YEAS - Councilmen: Simpson, Weggenman, Housh, Fish, Knox, Flowers and Mayor Benbough NAYS - Councilmen: None

ABSENT-Councilmen: None

(SEAL)

ATTEST: P.J.BENBOUGH Mayor of the City of San Diego. California

FRED W. SICK City Clerk of the City of San Diego, California By CLARK M. FOOTE JR.

I HEREBY CERTIFY that the above and foregoing resolution was passed by the Council

of the said City of San Diego, at the time and by the vote, above stated. FRED W. SICK

(SEAL) City Clerk of the City of San Diego, California By CLARK M. FOOTE JR.

Deputy

RESOLUTION NO. 72187
BE IT RESOLVED By the Council of the City of San Diego, as follows: That the Diagram of the property affected or benefited by the work of improvement to be done on The Alley in Block 169, University Heights in said City of San Diego, as described in Resolution of Intention No. 74184, and to be assessed to pay the expenses thereof, which said diagram has been made by the City Engineer of The City of San Diego, California, pursuant to directions from this Council, and which said diagram is dated August 30th, 1940 be, and the same is hereby approved.

And the Clerk of said City is directed at the same time of this approval, to a certify the fact and date thereof, and to immediately deliver said diagram so certified

to the City Engineer of said City.

RESOLUTION NO. 72188

BE IT RESOLVED by the Council of the City of San Diego, as follows:

That the bills submitted by the San Diego City and County Convention Bureau in the sum of \$1599.29, covering expenses incurred in connection with conventions in San Diego, as approved by the Advertising Control Committee under Date of August 29th, 1940, be and the said bills are hereby approved for payment; and

BE IT FURTHER RESOLVED that a requisition be and it is hereby authorized to be drawn on the allocation setup in the Advertising and Publicity Fund of the City of San Diego

for the fiscal year 1940-1941 for said amount.

RESOLUTION NO. 72189

BE IT RESOLVED, by the Council of the City of San Diego, as follows:

The following claims, attached to Transmittal No. 49 of the Administration Building

Claim Date	Order Number	nereby approved and allowed:	Net Amount of Claim	Claim Number
8/24/40	(0701		•	
• •	(0708	Whitney & Company	87 . 69	0542
11 .	0709	Blake, Moffitt & Towne	93.37	0543
11	0710	Zellerbach Paper Company	100.94	0544
11	0712	Western Metal Supply Co.	5.00	0545
!!	0713	Austin Safe & Desk Company	5 .1 5	0546
11	0714	Coast Electric Company	13.57	0547
11	0715	San Diego Consolidated Gas & Electr		
	, ,		672 . 52	0548
, II	0716	County Telephone Department	3.65	0549
11	0718	San Diego County Garage	.60	0550
!!	0720	Kelley Linen Supply Co.	8.10	0551
. 11	0721	San Diego Glass Company	2.18	0552
!!	0722	National Sign & Advertising Co.	18.03	0553
11	0724	City Water Department	243.50	0554
11	0725		115.50	0555
, f1	0726	W. E. Roberts	25.00	0556
Ha	⇒ 0727 'G	W. P. Fuller & Co.	5.21	0557
. 1	. 12 M. A. 15	·		
			- 1:00	

1,400.11

RESOLUTION NO. 72190

BE IT RESOLVED, by the Council of the City of San Diego, as follows:

That the deed of dedication of the San Diego Unified School District of San Diego
County, California, bearing date August 6, 1940, dedicating to said City for street purposes
an easement of right of way through, along and across a portion of Lot 4, Block 1; portions
of Lots 20, 21 and 22, Block 1; portions of Lots 1 and 22, Block 2; a portion of Lot 1,
Block 3; also, a portion of Lot 12, Block 1; portions of Lots 10 and 12, Block 2; a portion
of Lot 10, Block 3; and all of Lot 11, Block 3, all in Glenartney, in the City of San Diego,
County of San Diego, State of California, according to the Map thereof No. 1458, filed in
the office of the County Recorder of said County of San Diego, be, and the same is hereby
accepted on the conditions therein expressed; and the lands therein conveyed are hereby set
aside and dedicated to the public use as and for public streets:

aside and dedicated to the public use as and for public streets;

And the land therein designated as "PARCEL 1" is hereby named NARRAGANSETT AVENUE;

And the land therein designated as "PARCEL 2" is hereby named NARRAGANSETT AVENUE;

And the land therein designated as "PARCEL 3" is hereby named NARRAGANSETT AVENUE;

And the land therein designated as "PARCEL 4" is hereby named MACAULAY STREET;

And the land therein designated as "PARCEL 5" is hereby named MACAULAY STREET;

And the land therein designated as "PARCEL 1 (a portion of Lot 12, Block 1,

Glenartney)" is hereby named LOWELL STREET;

And the land therein designated as "PARCEL 2 (a portion of Lot 10, Block 2, Glenartney)" is hereby named LOWELL STREET;

And the land therein designated as "PARCEL 3 (a portion of Lot 12, Block 2, Glenartney)" is hereby named LOWELL STREET;

And the land therein designated as "PARCEL 4 (Lot 11 and a portion of Lot 10, Block 3, Glenartney)" is hereby named LOWELL STREET;

And the City Clerk of said City is hereby authorized and directed to file the said deed of dedication of record in the office of the County Recorder of San Diego County, California, together with a certified copy of this resolution.

R = S O L U T I O N NO.72191

BE IT RESOLVED by the Council of the City of San Diego, as follows:

That the deed of dedication of the San Diego Unified School District of San Diego
County, California, bearing date August 6, 1940, dedicating to said City of San Diego for
street purposes an easement of right of way for street purposes through, along and across
the easterly 60 feet of Lot 1, Block 62, Arnold & Choate's Addition to said City of San Diego,
according to map thereof No. 334, filed in the office of the County Recorder of San Diego
County, California, be, and the same is hereby accepted on the conditions therein expressed;
and the land therein conveyed is hereby set aside and dedicated to the public use as and for
a public street and the same is hereby named WASHINGTON STREET;

And the City Clerk of said City is hereby authorized and directed to file the said deed of dedication of record in the office of the County Recorder of San Diego County,

California, together with a certified copy of this resolution.

RESOLUTION NO. 72192

BE IT RESOLVED, by the Council of the City of San Diego, as follows:

That the deed of Virginia R. Olmstead, W. James Rose, Ray C. Rose, Marguerite B.
Rose, Blanche E. Rose and George Clarke Rose, executed in favor of The City of San Diego,
bearing date August 13, 1940, conveying to said City an easement and right of way for street
purposes through, along and across portions of Pueblo Lots 1286, 1288 and 1289, of the Pueblo
Lands of San Diego, according to the Map thereof made by James Pascoe in the year 1870, a
copy of which map is filed as Miscellaneous Map No. 36 in the office of the County Recorder
of San Diego County, California, be, and the same is hereby accepted on the conditions there
in expressed; and the lands therein conveyed are hereby set aside and dedicated to the public
use as and for public streets;

And the land therein designated as "PARCEL 1" is hereby named TORREY PINES ROAD; And the land therein designated as "PARCEL 2" is hereby named ARDATH ROAD;

And the land therein designated as "PARCEL 3" is hereby named TORREY PINES ROAD;
And the land therein designated as "PARCEL 4" is hereby named ARDATH ROAD;
And the land therein designated as "PARCEL 5" is hereby named HIDDEN VALLEY ROAD;
And the City Clerk of said City is hereby authorized and directed to file the said deed of record in the office of the County Recorder of San Diego County, California, together with a certified copy of this resolution.

RESOLUTION NO. 72193

THAT WHEREAS, The City of San Diego is in need of the use in the Police Department of International Business Machines, consisting of

1 Mechanical Punch

1 Mechanical Verifier, and

1 Card Counting Horizontal Sorter, Model 2,

owned by the International Business Machines Corporation of New York City; and WHEREAS, said corporation has agreed to rent or lease the same to the City for one year at a monthly rental of \$46.50, all in accordance with the terms and conditions set forth in a form of contract attached hereto, which terms and conditions are found to be fair and equitable; NOW, THEREFORE,

BE IT RESOLVED By the Council of The City of San Diego, as follows:
That the City Manager of The City of San Diego be, and he is hereby authorized
and empowered to execute for and on behalf of the City the original contract, together with
two copies thereof, with International Business Machines Corporation for the rental of the
machines above described for a period of one year from and after the effective date of said
contract, in accordance with the terms and conditions therein contained.

Presented by F.A.RHODES
Approved as to form by D.L.AULT

Passed and adopted by the said Council of the said City of San Diego, California,

this 3rd day of September, 1940, by the following vote, to-wit:

YEAS - Councilmen: Simpson, Weggenman, Housh, Fish, Knox, Flowers and Mayor Benbough

NAYS - Councilmen: None ABSENT-Councilmen: None

(SEAL)

ATTEST: P.J.BENBOUGH
Mayor of the City of San Diego, California
FRED W. SICK
tw Clerk of the City of San Diego, Californ

City Clerk of the City of San Diego, California By CLARK M. FOOTE JR.

I HEREBY CERTIFY that the above and foregoing resolution was passed by the Council of the said City of San Diego, at the time and by the vote, above stated.

FRED W. SICK

(SEAL)

City Clerk of the City of San Diego, California By CLARK M. FOOTE JR.

Deputy

RESOLUTION NO. 72194

BE IT RESOLVED by the Council of the City of San Diego, as follows:
That City Manager Fred A. Rhodes is hereby requested to meet with the State
Director of Public Works at Sacramento, California, on or about September 9th, 1940, in
connection with matters relating to San Vicente Construction Project.
The City Manager is hereby authorized to incur the necessary expenses in connection with said trip.

RESOLUTION NO. 72195

BE IT RESOLVED by the Council of the City of San Diego, as follows:
That the Administration Building Control Committee, the Chairman of the Board of
Supervisors and Mayor P.J.Benbough be authorized to determine the location for the Placque
of Alonzo E. Horton; and arrange a suitable dedicatory program.

RESOLUTION NO. 72196

BE IT RESOLVED by the Council of the City of San Diego, as follows:

That the matter of a site desired for U. S. Marine activities on the west side of Highway 101, south of Torrey Pines Park, is hereby referred to the City Manager to contact officers of the Marine Corps and report his findings to the Council.

I HEREBY CERTIFY that the above and foregoing is a full, true and correct copy of Resolutions Nos. 72149 to 72196 inclusive of the Resolutions of the City of San Diego, California, as passed and adopted by the Council of said City on the 3rd day of September, 1940.

FRED W. SICK City Clerk of the City of San Diego, California

By Helen m. Willia Deputy

R E S O L U T I O N NO. 72197

BE IT RESOLVED by the Council of the City of San Diego, as follows:
That the appeal of R.E.McKinley, filed in the office of the City Clerk September 10, 1940, under Document No. 322919, from the City Engineer's Assessment No. 1702, made to cover the costs and expenses of the work done upon Monroe Avenue and Mission Avenue, in said City, under Resolution of Intention No. 70876, adopted by the Council February 27th, 1940, be, and the said appeal, and all other appeals, is hereby overruled and denied.

And the City Engineer's said Assessment No. 1702 is hereby confirmed and approved, and the City Engineer of said City is hereby authorized and directed to attach his warrant thereto and record and issue the same in the manner and form provided by law. Said Warrant shall bear date of this order.

RESOLUTION NO. 72198

BE IT RESOLVED by the Council of the City of San Diego, as follows:

That the appeal of C.C.Crisler and Edna E. Crisler, filed in the office of the City Clerk September 7, 1940, under Document No. 322894, from the City Engineer's Assessment No. 1704, made to cover the costs and expenses of the work done upon the Alley in Block 133, University Heights, in said City, under Resolution of Intention No. 71005, adopted by the Council March 19th, 1940, be, and the said appeal, and all other appeals, is hereby overruled and denied.

And the City Engineer's said Assessment No. 1704, is hereby confirmed and approved, and the City Engineer of said City is hereby authorized and directed to attach his warrant thereto and record and issue the same in the manner and form provided by law. Said warrant shall bear date of this order.

RESOLUTION NO. 72199

BE IT RESOLVED by the Council of the City of San Diego, as follows: Permission is hereby granted to Lloyd H. Zimmerman, 4508 - 39th Street, to erect a residence and garage on Lot 17, Block 12, Cleveland Heights, not closer to the property line on First Avenue than nine (9) feet.

The provisions of Setback Ordinance No. 12321 be and they are hereby suspended on

the property mentioned above.

RESOLUTION NO. 72200

BE IT RESOLVED by the Council of the City of San Diego, as follows: That the request of the Department of California Regular Veterans Association, by Lloyd P. Olson, program Committee Chairman, P.O.Box 669, for an advertisement in the United States Fleet Magazine is hereby denied.

RESOLUTION NO. 72201

BE IT RESOLVED by the Council of the City of San Diego, as follows: Permission is hereby granted to John M. Atchaide, 1229 Plum Street, to improve a portion of Plum Street between Carleton Street and Byron Street by private contract, at his own expense.

Work to be done in accordance with plans and specifications approved by the City

Engineer.

RESOLUTION NO. 72202

BE IT RESOLVED by the Council of the City of San Diego, as follows: That the petition of Residents of University and Normal Heights Districts for certain improvements to be made on New Jersey and other Streets connecting with Sixth Avenue Extension be and it is hereby denied due to the fact that the new Washington Street State Highway construction will care for traffic problem at this point.

RESOLUTION NO. 72203

BE IT RESOLVED by the Council of the City of San Diego, as follows: The petition for sewers in Altavista Suburb, contained in Document No. 322893, be and it is hereby granted. Sewers to be constructed to serve Blocks A and H in said subdivision.

The City Engineer is hereby authorized and directed to prepare and submit a plat of the district to be assessed for the proposed improvement.

RESOLUTION NO. 72204

BE IT RESOLVED by the Council of the City of San Diego, as follows: That the Building Control Committee is hereby requested to have the Civic Center lighted in a modified flood lighting suggested by W. E. Roberts, Superintendent of Building and Grounds on Saturday September 14th and full flood lighting of the Building and Grounds from Sunday September 15th through the 19th, 1940 during the Convention of the League of California Cities.

 $\tt R$ E S O L U T I O N NO. 72205 BE IT RESOLVED, By the Council of The City of San Diego, as follows: That waterfowl shooting be permitted on Morena Reservoir every day during the hunting season, from October 16th to December 15, 1940, and on Upper Otay, Lower Otay, Barrett and Hodges Reservoirs on the first and last days of the season, on legal holidays, Wednesdays,

Saturdays and Sundays during the hunting season.

That there be no hunting from the shore at Upper and Lower Otay Reservoirs and that no hunting permits be issued for these two Reservoirs except to those having boating permits.

That no hunting be permitted on El Capitan Reservoir. That boats be permitted to leave the boat floats not to exceed 10 minutes before official sun rise Pacific Standard Time.

That the use of outboard motors shall not be permitted on hunting days before 12:00 o'clock noon.

That during hunting days no fishermen will be allowed to leave the boat floats 12:00 o'clock noon in order to fish upon said City reservoirs, except by permission of the Keeper to fish in approved locations.

That the present fishing season close at Hodges and Barrett Reservoirs on November 30, 1940, at Lower Otay March 1, 1941, and that Morena Reservoir remain open.

That all existing and effective City rules, regulations and ordinances governing the use of City reservoirs by the public for hunting, fishing and boating will remain effective and be enforced.

Presented by FRED D. PYLE

Language services

Approved as to form by HARRY S. CLARK Passed and adopted by the said Council of the said City of San Diego, California, this 10th day of September, 1940, by the following vote, to-wit: YEAS - Councilmen: Simpson, Weggenman, Housh, Fish, Knox and Flowers NAYS - Councilmen: None

ABSENT-Mayor Benbough

(SEAL)

ATTEST: A. E. FLOWERS Vice-Mayor of the City of San Diego, California FRED W. SICK City Clerk of the City of San Diego, California

and the second second

By CLARK M. FOOTE JR.,

I HEREBY CERTIFY that the above and foregoing resolution was passed by the Council of the said City of San Diego, at the time and by the vote, above stated. FRED W. SICK

and the second of the second o City Clerk of the City of San Diego, California (SEAL) By CLARK M. FOOTE JR.,

RESOLUTION NO. 72206

BE IT RESOLVED by the Council of the City of San Diego, as follows:
That Chief of Police Clifford E. Peterson, be and he is hereby authorized to
attend the Federal Bureau of Investigation re-training school for National Police Academy
graduates, to be held in Washington, D.C. during the week of September 30 to October 5,
1940, inclusive.

Necessary expenses in connection with said attendance are hereby authorized.

RESOLUTION NO. 72207

BE IT RESOLVED by the Council of the City of San Diego, as follows:
The petition of Paul B. Richardson, 428 Cuyamaca Avenue, for refund of unused portion of a produce peddler's license which was issued in this City on July 12th, 1940; be and said petition is hereby denied.

RESOLUTION NO. 72208

BE IT RESOLVED by the Council of the City of San Diego, as follows:
That Mayor P.J.Benbough is hereby requested to invite the California Street and
Highway Survey Committee to hold a committee meeting in San Diego, at their own expense,
during the month of September, 1940.

RESOLUTION NO. 72209

WHEREAS, the Harbor Commission of The City of San Diego, pursuant to the powers vested in said Commission by Section 54 of the Charter of said City, is about to enter into a lease of certain portions of the tidelands with CONSOLIDATED AIRCRAFT CORPORATION, for a period of years commencing on the 1st day of September, 1940, and extending to the 30th day of June, 1983, upon the terms and conditions contained in the form of lease, copy of which is hereto attached and made a part of this resolution; NOW, THEREFORE, BE IT RESOLVED By the Council of The City of San Diego, as follows:

BE IT RESOLVED By the Council of The City of San Diego, as follows:

That said lease, copy of which is hereto attached, between the Harbor Commission and Consolidated Aircraft Corporation, be, and the same is hereby in all respects ratified, confirmed and approved.

BE IT FURTHER RESOLVED, that the City Clerk be, and he is hereby directed to cause certified copies of this resolution, omitting therefrom the form of lease, to be attached to the original and duplicate original of said lease.

Approved as to form by H.B.DANIEL

LEASE

THIS INDENTURE OF LEASE, made and entered into this 1st day of September, 1940, by and between THE CITY OF SAN DIEGO, a municipal corporation within the County of San Diego, State of California, acting by and through the Harbor Commission of said City, as Lessor, hereinafter called "the City," and CONSOLIDATED AIRCRAFT CORPORATION, a private corporation organized and existing under and by virtue of the laws of the State of Delaware, as Lessee, hereinafter called "the Corporation," WITNESSETH:

That the City, lessor as aforesaid, does by these presents demise and lease unto the Corporation, lessee as aforesaid, upon the terms and conditions and for the purposes and uses hereinafter recited, and the Corporation hereby hires and accepts from the City, upon the terms and conditions and for the uses and purposes hereinafter recited, the property and appurtenances, rights and privileges, hereinafter set out, in and to and concerning or pertaining to those lands bordering and extending into the Bay of San Diego, and being a portion of those lands conveyed to The City of San Diego by the State of California under the provisions of that certain Act of the Legislature of California, entitled, "An Act conveying certain tide lands and lands lying under inland navigable waters situate in the Bay of San Diego to the City of San Diego in furtherance of navigation and commerce and the fisheries, and providing for the government, management and control thereof," approved on the first day of May, 1911, and as subsequently amended, said property, rights and privileges being particularly described as follows, to-wit:

Beginning at a point on the southwesterly prolongation of the northwesterly line of Quince Street distant 308 feet from the southwesterly line of California Street; thence northwesterly on a line parallel to and distant 308 feet southwesterly from the southwesterly line of California Street a distance of 310.5 feet to a point; thence south 53° 29' 10" west a distance of 399.99 feet to a point; thence north 68° 16' 30" west a distance of 190.02 feet to the true point or place of beginning; thence continuing north 68° 16' 30" west a distance of 569.93 feet to a point; thence north 36° 30' 50" west on a line parallel to and distant 1308 feet southwesterly from the southwesterly line of California Street a distance of 2290.73 feet to a point; thence north 28° 49' 59" east on a line coinciding with the southwesterly prolongation of the southeasterly line of Harasthy Street a distance of 414.32 feet, more or less, to its intersection with the mean high tide line of the Bay of San Diego as said mean high tide line was established by that certain Superior Court Action numbered 35473; thence southeasterly following along the said mean high tide line the following courses: First south 71° 47' 18" east a distance of 58.35 feet, more or less; thence south 70° 24' 51" east a distance of 42.88 feet, more or less; thence south 70° 25' 10" east a distance of 58.249 feet, more or less; thence south 73° 09' 40" east a distance of 100.186 feet; thence south 62° 12' 10" east a distance of 100.855 feet; thence south 77° 08' 10" east a distance of 100.855 feet; thence south 77° 55' 10" east a distance of 101.046 feet; thence south 73° 37' 10" east a distance of 46.178 feet, more or less, to an intersection with the arc of a curve concave to the southwest having a radius of 3542 feet, the center of which bears south 30° 59' 33" west; thence southeasterly along the arc of said curve an arc distance of 183.31 feet to a point; thence leaving the said curve south 43° 00' 55" west a distance of 504.87 feet to a point; thence south 36° 30' 50" east on a line parallel to and distant 1008 feet southwesterly from the southwesterly line of California Street a distance of 2192.97 feet to the true point or place of beginning, containing 999,905 square feet, or 22.9547 acres of tideland area.

Said above described land being shown and designated by the area cross-hatched upon Drawing No. 123 X, marked Exhibit "A", attached hereto and made a part of this lease.

The full and free, non-exclusive, use, in common with others, of the municipal landing field and airport known as Lindbergh Field as it now exists, or as it may be extended, enlarged or improved; its ramps, runways, taxiways, passage ways, its boundary and flood lights, beacons, ceiling lights, aids, conveniences and other appurtenances as they each now exist, or be later provided, for flying purposes, and as a day and night port, landing field and terminal for aircraft and vehicles; and the City covenants that it will exercise ordinary care to maintain and preserve said landing field and facilities in reasonably safe and adequate condition during the full term of this lease, and any extension

THIRD:

Subject to all rules and regulations in force applicable to the maintenance and operation of said Lindbergh Field, the full and free access, ingress and egress to and from the leased premises, landing field, radio station, ramps, runways, and the convenient public roads and ways, for its employees, patrons, invitees, vehicles, aircraft, service connections

and mobile fueling equipment.

TO HAVE AND TO HOLD the said premises and appurtenances, together with the rights and privileges expressed herein, or necessarily inferred therefrom, unto the said CONSOLIDATED AIRCRAFT CORPORATION, for the period of years commencing on the 1st day of September, A.D., 1940, and extending to the 30th day of June, A.D. 1983, at and for the rental of One Thousand Dollars (\$1,000.00) per year, payable yearly in advance on or before the first day of each year of said term, the first payment payable on or before the 1st day of September, A.D. 1940.

In addition to the foregoing provisions, it is hereby agreed that this lease is

granted and accepted upon the further terms and conditions following:

(1) That the demised premises shall be used principally for the purpose of manufacturing, repairing, storing, operating and selling aircraft and related products, and for any purposes connected therewith or incident thereto.

(2) That any buildings or structures erected upon the leased premises shall be in accordance with all valid city ordinances and regulations having application thereto, and that the plans therefor shall be, prior to the erection of such buildings or structures,

submitted to and approved by the Harbor Commission of said City.

Subject to the restrictions of the United States Government, the Corporation will permit the authorized representatives or officers of the City and of the Harbor Commission of said City to enter upon the premises during the usual business hours for purposes of inspection.

That the Corporation, its agents and employees, will observe and obey such valid rules and regulations as may be promulgated and uniformly enforced by the proper Federal, State and City Officers or departments, to insure the safe, orderly and convenient conduct

of aerial operations upon and from the said airport.

(3) That in the use of said Lindbergh Field, as hereinabove provided, the Corporation shall be subject to all reasonable conditions, rules and regulations which are now or may hereafter be adopted by the Harbor Commission pursuant to the provisions of Ordinance No. 11829 of the ordinances of said City, and ordinances amendatory thereof and supplemental thereto, and likewise to all laws of the United States, State of California, the charter and ordinances of The City of San Diego, applicable to the operation of airports and/or aircraft and/or to the leasing of tide lands by said City.

(4) That said Corporation shall at all times carry fire equipment and apparatus

satisfactory to the Harbor Commission.

(5) The Corporation shall indemnify and keep the City harmless from any claims, costs or judgments proximately resulting from its operations and occupancy under the terms hereof; provided, however, that prompt notice of any such claim as may be filed with the City shall be given to the Corporation, and it shall be afforded the timely privilege and option of defending same.

(6) All buildings, structures and improvements placed by the Corporation on said premises, and all equipment installed on said premises by the Corporation, and all field equipment furnished by the Corporation at its expense, shall remain the property of the Corporation, and upon the termination of this lease, said buildings, improvements, structures and equipment shall be removed from said premises by the Corporation, or otherwise disposed of, within a reasonable time after termination hereof; subject, however, to any constitutional, statutory or contract lien which the City may have for unpaid rents or charges.

(7) The Corporation shall use, during the entire term of this lease, the premises hereby leased as a part of its main aircraft manufacturing plant (including emergency stand-by facilities) now operated and maintained upon lands contiguous to the premises hereby leased, which said contiguous lands were heretofore leased by the City of San Diego to said

Corporation.

If the Corporation shall fail to comply with the requirements of this condition, or shall at any time during the term of this lease and any extension or renewal thereof, discontinue the use of said premises for the purposes herein contemplated, or shall establish or maintain its main manufacturing plant or operations elsewhere, the City shall have the right, as its sole and exclusive remedy, upon sixty (60) days' written notice, to terminate this lease and all rights and privileges granted hereunder, save and except the right of the Corporation to remove buildings, improvements, structures and equipment that it may have theretofore placed upon said premises; provided, further, that the Corporation shall at any time prior to the expiration of this lease, and any extension or renewal thereof, anything to the contrary in this lease notwithstanding, have the right, at its election, to surrender to the City this lease and all of its rights hereunder, save and except the right of the Corporation to remove buildings, improvements, structures and equipment that it may have theretofore placed upon said premises, upon payment to the City of all rentals accrued to the date of such surrender, without any further liability on the part of the Corporation. in event of such surrender, nowever, the Corporation shall have no claim upon the City for the rebate or return of any amount of rent theretofore paid by it hereunder.

(8) Neither the whole nor any portion of this lease shall be assignable or transferable, nor shall any portion in excess of a total of twenty percent (20%) of the entire area hereby leased be sublet, without the consent of the Harbor Commission of said City evidenced by resolution duly and regularly adopted by said Commission. Provided, however, that said Harbor Commission shall not refuse or withhold its approval to an assignment or transfer of this lease to an assignee conducting an aircraft manufacturing business similar

to that conducted or to be conducted on the leased premises by said Corporation, and whose financial standing and responsibility of the Lessee herein.

(9) In event of breach by the Corporation of any of the covenants herein contained, the City may serve notice in writing upon the Corporation that if such breach is not cured within a sixty (60) day period the City may declare this lease at an end, and upon such a declaration by the City of its termination of this lease, the said Corporation shall remove from the said demised premises and have no further right or claim thereto, and the City shall immediately thereupon, without recourse to the Courts, have the right to take possession of said premises, and said Corporation shall forfeit all rights and claims thereto and thereunder; provided, however, that in the event of a termination of this lease as in this paragraph provided, the Corporation may within such reasonable time as the Harbor Commission may designate, remove all buildings, improvements, structures and equipment and other personal property of the Corporation from the premises herein leased, or otherwise dispose of the same; provided, further, that no such termination shall in any wise relieve the Corporation from the obligation to pay any rentals and charges accrued and unpaid up to the time hereof.

(10) If at any time during the term of this lease the tenancy hereunder shall interfere with the use of any of the tide lands of San Diego Bay lying bayward of the bulkhead line as now established, for navigation, commerce and fisheries, or in any manner become inconsistent with the trusts under which the said tide lands are held from the State of California, the City shall have the right to terminate this lease upon one year's notice

and the payment to the Corporation of reasonable compensation, which shall be based upon and limited to compensation for the actual value of the time of the termination of this lease of such buildings, structures and physical improvements placed upon the demised premises by the Corporation, as are authorized or permitted under the terms of this lease, and shall not be held to include or require compensation to be paid in any amount to said Corporation for any damage to or interference with, or loss of business or franchise, occasioned by any such termination.

(11) The City reserves the right to lay and maintain water or sewer pipes across any of the premises occupied or to be occupied by the Corporation hereunder, provided that said Corporation shall not be disturbed in the possession and use of said premises to any

greater degree than may be necessary for such apurposes.

(12) Reference is hereby made to all laws as now existing and as hereafter amended or enacted applicable to the leasing of tide lands by The City of San Diego, and by such references all restrictions or conditions imposed or reservations made thereby are made a part of this lease with like effect as though the same were expressly set forth herein. (13) The City shall gradually improve Lindbergh Field and increase the ground area

thereof, in accordance with the official plans and program as the same now exists, for the full and free, non-exclusive use, of the Corporation, in common with others, of the said field, for flying activities during the full term of this lease, together with any extension thereof.

(14) The City shall allow no buildings or flying obstructions to be erected on

the field side of the premises herein leased.

It is further understood and agreed that unless this lease shall have been terminated for a cause herein provided, upon the expiration of the term hereby granted the Corporation shall, provided it is not then in default as to any of the terms or conditions herein contained, have the right to a renewal of this lease, upon the same terms and conditions and for the same purposes and uses, for an additional period of fifty (50) years: provided, further, that if the Corporation shall desire and intend to avail itself of the right to such renewal, it shall notify the City in writing thereof at least one (1) year prior to the expiration of the term of this lease, and the City shall notify the Corporation in writing of the provisions of this paragraph not more than five (5) years nor less than two (2) years prior to the expiration of the term hereby granted. The failure of the Corporation to give said notice of renewal shall relieve the City from any obligation to make such renewal, provided the City has itself given the notice to the Corporation herein provided for.

IN WITNESS WHEREOF, a majority of the members of the Harbor Commission of The City of San Diego, acting for and on behalf of said City, have hereunto subscribed their names as and for the act of said City, and the said Corporation, Lessee as aforesaid, has caused this instrument to be executed and its Corporate name and seal to be hereunto affixed by its proper officers, and this instrument when so executed shall be deemed effective from the date first hereinabove written. This instrument is executed in duplicate, both of

which shall be deemed originals.

THE	CITY	of	SAN	DIEGO
By				

Members of the Harbor Commission of The City of San Diego.

CONSOLIDATED AIRCRAFT CORPORATION By R. H. FLEET

President.

(SEAL OF COR-) (PORATION.

ATTEST: R.A. STANBERRY

Secretary.

I hereby approve the form of the foregoing Lease this 10th day of September, 1940. D.L.AULT City Attorney By H.B.DANIEL

Assistant City Attorney Passed and adopted by the said Council of the said City of San Diego, California, this 10th day of September, 1940 by the following vote, to-wit: YEAS - Councilmen: Simpson, Weggenman, Housh, Fish, Knox and Flowers

NAYS - Councilmen: None ABSENT-Mayor Benbough

(SEAL)

ATTEST: A.E.FLOWERS Vice-Mayor of the City of San Diego, California FRED W. SICK City Clerk of the City of San Diego, California By HELEN M. WILLIG

Deputy I HEREBY CERTIFY that the above and foregoing resolution was passed by the Council of the said City of San Diego, at the time and by the vote, above stated. FRED W. SICK

(SEAL)

City Clerk of the City of San Diego, California By HELEN M. WILLIG Deputy

RESOLUTION NO. 72210

Main Street

BE IT RESOLVED, by the Council of the City of San Diego, as follows: That the plans, drawings, typical cross-sections, profiles and specifications for the grading and construction of sidewalk on MAIN STREET, in said City, between the southeasterly boundary line of the City of San Diego and the east line of 32nd Street, as prepared by the City Engineer of The City of San Diego and filed in the office of the City Clerk of said City on August 19, 1940, under Document No. 322469, be, and the same are hereby approved and adopted as the official plans, drawings, typical cross-sections, profiles and specifications for said work and improvement.

RESOLUTION OF INTENTION NO. 72211

Main Street

RESOLVED, that it is the intention of the Council of The City of San Diego, California, to order the following work to be done and improvement to be made in said City, to-wit:

That portions of MAIN STREET, in said City, between the southeasterly boundary line of the City of San Diego and the east line of 32nd Street, be graded; and that Portland cement concrete sidewalk be constructed therein.

All of the said work hereinbefore generally described shall be constructed in the manner, at the locations, within the limits, of the materials, and of the dimensions as shown upon and in accordance with the plans, profiles, drawings, typical cross-sections and specifications therefor contained in Document No. 322469, on file in the office of the City Clerk of said City, and copies of which are on file in the office of the City Engineer of said City, and by this reference thereto all said plans, profiles, drawings, typical cross-sections and specifications are made a part hereof.

The said Council hereby determines and declares that serial bonds shall be issued to represent each assessment of twenty-five dollars or more remaining unpaid after the full expiration of thirty days from the date of the warrant, to represent the expenses of said work and improvement. Said serial bonds shall extend over a period ending nine years from the second day of January next succeeding the fifteenth day of the next October following their date, and an even annual proportion of the principal sum thereof shall be payable by coupon on the second day of January every year after the fifteenth day of the next October following their date until the whole is paid. Said bonds shall bear interest at the rate of six per cent per annum, interest payable semi-annually by coupon, on all sums unpaid until the whole of said principal and interest are paid. Said bonds shall be issued and the principal and interest thereof shall be paid under and in pursuance of the Improvement Act of 1911, and amendments thereto.

The Council in accordance with the provisions of Art. XII of the Charter of said City, have ascertained and declared by the adoption of Resolution No. 72137, adopted on the 28th day of August, 1940, that the prevailing rate of per diem wages paid by private employers in the said City of San Diego, for the same quality of service for a day of eight (8) hours for each craft, labor, type of workman or mechanic needed to execute said work, is as follows:

Per 8 hour day

Per hour

		Let. O Hor	ir uay	rer nour
Asphalt raker		\$ 5.00		\$ 0.625
Asphalt spreader		5.00		0.625
Auto mechanic		6.00		0.75
Backfill machine operator		6.00		0.75
Blacksmith .		6.00		0.75
Blademan		6.00		0.75
Bricklayer		12.00		1.50
Bricklayer tender		7.00		0.875
Bulldozer operator		6.00		0.75
Bulldozer operator over 50 HP		10.00		1.25
Carpenter	,	8.00		1.00
Caulker	;	6.00		0.75
Cement finisher		10.00		1.25
Clerk		6.00		0.75
Compressor operator		10.00		1.25
Concrete mixerman	•	7.00		0.875
Concrete spreader		5.00		0.625
Concrete tamper		5.00		0.625
Crane operator		9.00	,	1.125
Driller		7.00		0.875
Drill sharpener		6.00		. 0.75
Electrician		10.00		1.25
Engineer, hoisting		10.00		1.25
Engineer, asphalt plant		10.00		1.25
Finish machine operator		6.00	• •	0.75
Form setter	•	6.00		0.75
Jackhammer man		7.00		0.875
Kettleman, asphalt or lead		6.00		0.75
Laborer, common		5.00		0.625
Materialman		6.00		0.75
Pipelayer		6.00		0.75
Plumber		10.00		1.25
Powderman		6.00		0.75
Pumpman:		6.00		0.75
Reinforcing steel worker		10.00	•	1.25
Road grader operator		6.00		0.75
Roller operator		10.00		1.25
Shovel operator, 1 yard and over		10.00		1.25
Shovel operator, less than 1 yard		8.00		1.00
Shovel fireman and watchman		7.00		0.875
Shovel oiler		6.00		0.75
Teamster		5.00		0.625
Tractor operator, over 50 HP		10.00		1.25
Tractor operator, 50 HP and under		6.00		0.75
Time keeper		6.00		0.75
Trenching machine operator		10.00		1.25
Truck driver, 15,500 lbs and under		5.44		0.68
Truck driver, over 15,500 lbs		6.00		0.75
Watchman		5.00	•	0.625
Welder		11.00		1.375
Skilled labor not above listed		8.00	,	1.00
Legal holidays, including Sundays	and		where	

Legal holidays, including Sundays and Saturdays where crafts work a five day week, and other overtime when permitted by law, to be paid for at the rate of time and one half.

NOTICE IS HEREBY GIVEN, that on Tuesday, the 8th day of October, 1940, at 10:00 o'clock A.M., in the Council Chamber of the City Hall of said The City of San Diego, any and all persons having any objections to the proposed work or improvement, to the grade at which said work is to be done, or to the extent of the district to be assessed to pay the costs and expenses of said proposed work or improvement, may appear before said Council and show cause why said proposed improvement should not be carried out in accordance with this Resolution.

That the Clerk of said City be, and he is hereby directed to cause this Resolution of Intention to be published twice in the San Diego Union, a daily newspaper published and

That the Clerk of said City be, and is hereby directed to mail notice of the adoption of this Resolution of Intention, postage prepaid, to all persons owning real property proposed to be assessed, whose names and addresses appear on the last equalized County Assessment Roll, at his address as shown upon such roll, and to any person, whether owner in fee or having a lien upon, or legal or equitable interest in any land within said proposed

district, who has filed his name and address and the designation of the land in which he is interested with the Clerk of said City, all in the time, form and manner required by law.

The Clerk of said City shall, upon completion of the mailing of said notices, file with the City Council an affidavit setting forth time and manner of the compliance with

the above requirements for mailing such notices.

That the City Engineer of said City shall, after the adoption of this Resolution of Intention, cause to be conspicuously posted along the line of said contemplated work or improvement, at not more than three hundred feet in distance apart, but not less than three in all, notices of the passage of this Resolution of Intention, and when the work to be done is only upon an entire crossing or intersection, or any part thereof, he shall cause such notices to be conspicuously posted in front of each quarter block or irregular block liable to be assessed, and when the work is chargeable upon a district, he shall cause such notices to be conspicuously posted upon all open streets within such district at not more than three hundred feet in distance apart on each street so posted; all in the time, form and manner required by law; and thereupon said City Engineer shall cause to be filed in the office of the City Clerk of said City, an affidavit showing the posting of said notices of improvement.

All of the herein proposed work shall be done in pursuance of an Act of the Legis+ lature of the State of California, designated as the "Improvement Act of 1911," approved

April 7, 1911, and amendments thereto.

Passed and adopted by the said Council of the said City of San Diego, California, this 10th day of September, 1940, by the following vote, to-wit:

YEAS - Councilmen: Simpson, Weggenman, Housh, Fish, Knox and Flowers

NAYS - Councilmen: None ABSENT-Mayor Benbough

(SEAL)

ATTEST: A.E.FLOWERS Vice-Mayor of the City of San Diego, California FRED W. SICK City Clerk of the City of San Diego, California By CLARK M. FOOTE JR.

Deputy I HEREBY CERTIFY that the above and foregoing resolution was passed by the Council of the said City of San Diego, at the time and by the vote, above stated.

(SEAL)

FRED W. SICK City Clerk of the City of San Diego, California By CLARK M. FOOTE JR.

Deputy

RESOLUTION ORDERING WORK NO. 72212

Date Street

RESOLVED, By the Council of The City of San Diego, California, that the public interest and convenience require the work hereinafter described to be done, and therefore the said Council hereby orders the following work to be done and improvement to be made in said City, to-wit:

All the street work and improvement described in Resolution of Intention No. 71986, adopted by the Council on August 6, 1940, and on file in the office of the City Clerk of said City for the grading, paving and otherwise improving of DATE STREET, in the City of San Diego, California, within the limits and as particularly described in said Resolution of Intention.

For a particular description of the work reference is hereby made to said Resolu-

tion of Intention.

The costs and expenses of said work and improvement are to be assessed upon the district which is more particularly described in said Resolution of Intention.

The said Council determined that serial bonds extending over a period ending nine years from the second day of January next succeeding the fifteenth day of the next October following their date, bearing interest at the rate of six per cent per annum, shall be issued to represent assessments of twenty-five dollars or more for the expenses of said work and improvement, as provided by the Improvement Act of 1911, and amendments thereto. For further particulars, reference is hereby made to said Resolution of Intention.

The City Clerk of said City is hereby directed to post conspicuously for five(5) days, on or near the Council chamber door of the said Council, in the manner and form required by law, a notice, with specifications, together with a copy of the prevailing wage adopted by Resolution No. 71833, adopted on the 16th day of July, 1940, all of which is more particularly set forth in the Resolution of Intention, inviting sealed proposals or bids for doing the work ordered; and said Clerk is hereby directed to publish twice in the San Diego Union a daily newspaper published and circulated in said City, and hereby designated for that purpose by said Council a notice inviting such proposals for doing the said work, and referring to the specifications and prevailing wage schedule posted or on file.

Passed and adopted by the said Council of the said City of San Diego, California, this 10th day of September, 1940, by the following vote, to-wit:

YEAS - Councilmen: Simpson, Weggenman, Housh, Fish, Knox and Flowers. NAYS - Councilmen: None

ABSENT-Mayor Benbough

(SEAL)

ATTEST: A.E.FLOWERS Vice-Mayor of the City of San Diego, California FRED W. SICK City Clerk of the City of San Diego, California By CLARK M. FOOTE JR.,

I HEREBY CERTIFY that the above and foregoing resolution was passed by the Council of the said City of San Diego, at the time and by the vote, above stated.

(SEAL)

FRED W. SICK City Clerk of the City of San Diego, California By CLARK M. FOOTE JR.

Deputy

RESOLUTION NO. 72213 APPOINTING TIME AND PLACE FOR HEARING PROTESTS. AND DIRECTING CLERK TO GIVE NOTICE OF SAID HEARING, LOGAN AVENUE LIGHTING DISTRICT NO. 1

WHEREAS, the City Engineer of the City of San Diego, California, having made and filed on the 7th day of September 1940, with the Clerk of the Council of said City of San Diego, a report, in writing, as required by Resolution of Intention No. 72046, adopted by said Council on the 13th day of August 1940, and on file in the office of the City Clerk of said City, and said Clerk having presented the said report to said Council for consideration, and said report appearing in all particulars to be in the form and substance required by law, NOW, THEREFORE,

BE IT RESOLVED, by the Council of the City of San Diego, as follows:
That Tuesday, the 8th day of October 1940, at 10:00 o'clock in the forenoon of said day, and the Council Chamber on the third floor of the City Hall, in said City of San Diego, be, and the same hereby are, appointed as the time and place for hearing protests in relation to the following proposed improvement, to-wit:

The furnishing of electric current for the lighting of the ornamental street lights located on the following streets in the City of San Diego, California, to-wit:

LOGAN AVENUE, between the northwesterly line of Evans Street and the easterly line

of 26th Street;

26TH STREET, between the westerly prolongation of the southerly line of Marcy

Avenue and the northerly line of National Avenue.

Such furnishing of electric current shall be for a period of one year from and including November 16, 1940, to wit to and including November 15, 1941

including November 16, 1940, to-wit, to and including November 15, 1941.

And said Clerk of said Council is hereby directed to cause to be conspicuously

and said Clerk of said Council is hereby directed to cause to be conspicuously posted along all streets and parts of streets and other public places and rights of way owned or held by said City where any work or improvement described in said Resolution of Intention is to be done or made, notices of the passage of said Resolution of Intention and of the filing of said report, in the manner and in the form required by law, and shall also cause a notice similar in substance to be published by two consecutive insertions in The San Diego Union, a daily newspaper published and circulated in the City of San Diego, said newspaper being hereby designated by said Council for that purpose.

And said Clerk is hereby further directed to post and publish the said notice, as above provided, at least ten days before the date set for the hearing of said protests.

Passed and asopted by the said Council of the said City of San Diego, California,

this 10th day of September, 1940, by the following vote, to-wit: YEAS - Councilmen: Simpson, Weggenman, Housh, Fish, Knox and Flowers NAYS - Councilmen: None

NAYS - Councilmen: None ABSENT-Mayor Benbough

(SEAL)

ATTEST: A.E.FLOWERS
Vice-Mayor of the City of San Diego, California
FRED W. SICK

City Clerk of The City of San Diego, California By CLARK M. FOOTE JR.,

Deputy

I HEREBY CERTIFY that the above and foregoing resolution was passed by the Council of the said City of San Diego, at the time and by the vote, above stated.

(SEAL)

FRED W. SICK City Clerk of The City of San Diego, California. By CLARK M. FOOTE JR.,

Deputy

RESOLUTION NO. 72214
APPROVING ENGINEER'S REPORT AND FIXING TIME AND PLACE FOR HEARING THEREON - PORTIONS OF IBSEN STREET.

WHEREAS, the City Engineer of The City of San Diego, California, having made and filed on the 29th day of August, 1940, with the Clerk of the Council of said City of San Diego, a report in writing, on the proposed improvement of IBSEN STREET, between the north-westerly line of Rosecrans Street and the southeasterly line of Evergreen Street, in the City of San Diego, California, in conformity with the provisions of the Special Assessment, Investigation, Limitation and Majority Protest Act of 1931; and

WHEREAS, this Council has duly considered said report; NOW, THEREFORE, BE IT RESOLVED, by the Council of The City of San Diego, as follows: That said report of the City Engineer be, and the same is hereby approved by this

BE IT FURTHER RESOLVED, that Tuesday, the 15th day of October, 1940, at 10:00 o'clock in the forenoon of said day and the Council Chamber on the third floor of the City Hall, in said City of San Diego, be, and the same hereby are appointed as the time and place for hearing on said report; that it be, and it is hereby ordered that such hearing shall be held before the Council of said City; and that the City Clerk of said City be, and he is hereby authorized and directed to mail notice, with postage thereon prepaid, to each person to whom land in the proposed assessment district is assessed on the last equalized asseement County assessment roll, at his address as shown on said roll, and to any person, whether owner in fee or having a lien upon or legal or equitable interest in any land within the proposed district, who has filed his name and address and a designation of the lands in which he is interested with said Clerk; said notice to be mailed at least thirty (30) days prior

to the date of said hearing.
Passed and adopted by the said Council of the said City of San Diego, California,
this 10th day of September, 1940, by the following vote, to-wit:
YEAS - Councilmen: Simpson, Weggenman, Housh, Fish, Knox and Flowers

NAYS - Councilmen: None ABSENT-Mayor Benbough

(SEAL)

ATTEST: A.E.FLOWERS

Vice-Mayor of the City of San Diego, California
FRED W. SICK

City Clerk of the City of San Diego, California
By CLARK M. FOOTE JR.,

Deputy
I HEREBY CERTIFY that the above and foregoing resolution was passed by the Council of the said City of San Diego, at the time and by the vote, above stated.
FRED W. SICK

(SEAL)

City Clerk of the City of San Diego, California
By CLARK M. FOOTE JR.,
Deputy

RESOLUTION NO. 72215
APPROVING ENGINEER'S REPORT AND FIXING TIME AND PLACE FOR
HEARING THEREON - STRANDWAY

WHEREAS, the City Engineer of The City of San Diego, California, having made and filed on the 28th day of August, 1940, with the Clerk of the Council of said City of San Diego, a report in writing, on the proposed improvement of STRANDWAY, between the southerly line of San Jose Place and the southerly line of Santa Rita Place, in the City of San Diego, California, in conformity with the provisions of the Special Assessment, Investigation, Limitation and Majority Protest Act of 1931; and

WHEREAS, this Council has duly considered said report; NOW, THEREFORE, BE IT RESOLVED, By the Council of The City of San Diego, as follows: That said report of the City Engineer be, and the same is hereby approved by this

Council.

BE IT FURTHER RESOLVED, that Tuesday, the 15th day of October, 1940, at 10:00 o'clock in the forenoon of said day and the Council Chamber on the third floor of the City Hall, in said City of San Diego, be, and the same hereby are appointed as the time and place for hearing on said report; that it be, and it is hereby ordered that such hearing shall be held before the Council of said City; and that the City Clerk of said City be, and he is hereby authorized and directed to mail notice, with postage thereon prepaird, to each person to whom land in the proposed assessment district is assessed on the last equalized assessment County assessment roll, at his address as shown on said roll, and to any person, whether owner in fee or having a lien upon or legal or equitable interest in any land within the proposed district, who has filed his name and address and a designation of the lands in which he is interested with said Clerk; said notice to be mailed at least thirty (30) days prior to the date of said hearing.

Passed and adopted by the said Council of the said City of San Diego, California,

this 10th day of September, 1940, by the following vote, to-wit:

YEAS - Councilmen: Simpson, Weggenman, Housh, Fish, Knox and Flowers NAYS - Councilmen: None

ABSENT-Mayor Benbough

(SEAL)

ATTEST: A. E. FLOWERS Vice-Mayor of the City of San Diego, California FRED W. SICK

City Clerk of the City of San Diego, California By CLARK M. FOOTE JR.,

Deputy I HEREBY CERTIFY that the above and foregoing resolution was passed by the Council of the said City of San Diego, at the time and by the vote, above stated.

(SEAL)

FRED W. SICK City Clerk of the City of San Diego, California By CLARK M. FOOTE JR.,

RESOLUTION NO. 72216 APPROVING ENGINEER'S REPORT AND FIXING TIME AND PLACE FOR HEARING THEREON - PORTION OF FENELON STREET.

WHEREAS, the City Engineer of The City of San Diego, California, having made and filed on the 3rd day of September, 1940, with the Clerk of the Council of said City of San Diego, a report in writing, on the proposed improvement of FENELON STREET, between the northwesterly line of Rosecrans Street and the southeasterly line of Willow Street, in the City of San Diego, California, in conformity with the provisions of the Special Assessment, Investigation, Limitation and Majority Protest Act of 1931; and

> WHEREAS, this Council has duly considered said report; NOW, THEREFORE, BE IT RESOLVED, By the Council of The City of San Diego, as follows: That said report of the City Engineer be, and the same is hereby approved by this

Council. BE IT FURTHER RESOLVED, that Tuesday, the 15th day of October, 1940, at 10:00 o'clock in the forenoon of said day and the Council Chamber on the third floor of the City Hall, in said City of San Diego, be, and the same hereby are appointed as the time and place for hearing on said report; that it be, and it is hereby ordered that such hearing shall be held before the Council of said City; and that the City Clerk of said City be, and he is hereby authorized and directed to mail notice, with postage thereon prepaid, to each person to whom land in the proposed assessment district is assessed on the last equalized assessment County assessment roll, at his address as shown on said roll, and to any person, whether owner in fee or having a lien upon or legal or equitable interest in any land within the proposed district, who has filed his name and address and a designation of the lands in which he is interested with said Clerk; said notice to be mailed at least thirty (30) days prior to the date of said hearing.

Passed and adopted by the said Council of the said City of San Diego, California,

this 10th day of September, 1940, by the following vote, to-wit:

YEAS - Councilmen: Simpson, Weggenman, Housh, Fish, Knox and Flowers NAYS - Councilmen: None

ABSENT-Mayor Benbough

(SEAL)

ATTEST: A. E. FLOWERS Vice-Mayor of the City of San Diego, California FRED W. SICK

City Clerk of the City of San Diego, California By CLARK M. FOOTE JR.,

Deputy

I HEREBY CERTIFY that the above and foregoing resolution was passed by the Council of the said City of San Diego, at the time and by the vote, above stated. FRED W. SICK

(SEAL)

City Clerk of the City of San Diego, California By CLARK M. FOOTE JR.

Deputy

RESOLUTION NO. 72217 DIRECTING NOTICE INVITING SEALED PROPOSALS, ROSEVILLE LIGHTING DISTRICT NO. 1

BE IT RESOLVED By the Council of the City of San Diego, California, as follows: That the City Clerk of the City of San Diego, California, be, and he hereby is, directed to publish for two days, in the newspaper hereinafter designated, in the manner and form required by law, notice inviting sealed proposals or bids for doing all of the following work, to-wit:

The furnishing of electric current for the lighting of the ornamental street lights located on the following streets in the City of San Diego, California, to-wit: VOLTAIRE STREET, between Clove Street and Plum Street; WHITTIER STREET, between Clove Street and Locust Street; XENOPHON STREET, between Clove Street and Willow Street; YONGE STREET, between Clove Street and Willow Street; EDITH LANE, for its entire length; PLUM STREET, between Voltaire Street and Yonge Street; and WILLOW STREET, between Voltaire Street and Whittier Street.

Such furnishing of electric energy shall be for a period of one year from and

including October 15, 1940, to and including October 14, 1941.

All of said work shall be done strictly in accordance with the plans and specifications contained in the report of the City Engineer of said City, being document entitled, "Engineer's Report and Assessment for Roseville Lighting District No. 1," filed July 22, 1940, in the office of the City Clerk of said City.

That The San Diego Union, a daily newspaper, published and circulated and of general circulation in said City of San Diego, is hereby designated as the newspaper in which said notice inviting sealed proposals for doing the said work, shall be published, in the manner and form, and by the persons required by law.

Passed and adopted by the said Council of the said City of San Diego, California, this 10th day of September, 1940, by the following vote, to-wit:

YEAS - Councilmen: Simpson, Weggenman, Housh, Fish, Knox and Flowers

NAYS - Councilmen: None ABSENT-Mayor Benbough

(SEAL)

ATTEST: A. E. FLOWERS Vice-Mayor of The City of San Diego, California FRED W. SICK

City Clerk of The City of San Diego, California

By CLARK M. FOOTE JR.,

I HEREBY CERTIFY that the above and foregoing resolution was passed by the Council of the said City of San Diego, at the time and by the vote above stated.

(SEAL)

FRED W. SICK City Clerk of The City of San Diego, California By CLARK M. FOOTE JR.,

RESOLUTION NO. 72218

BE IT RESOLVED by the Council of the City of San Diego, as follows: That the City Attorney prepare an ordinance making operator and minor under 18 years of age liable for playing pin ball machines.

RESOLUTION OF INTENTION NO. 72219

EL CAJON BOULEVARD LIGHTING DISTRICT NUMBER ONE RESOLVED, that it is the intention of the Council of the City of San Diego, Celifornia, pursuant to the provisions of the "Lighting District Ordinance of 1938",

order the following work to be done and improvement to be made in said City, to-wit: The furnishing of electric current for the lighting of the ornamental street lights located on EL CAJON BOULEVARD between the west line of Texas Street and the west line of Fairmount Avenue.

Such furnishing of electric current shall be for the period of one year from and

including December 1, 1940, to-wit: to and including November 30, 1941.

Said work of improvement shall be done in all respects according to, at the places shown by, and of the materials provided for, in the plans and specifications therefor to be hereafter prepared by the City Engineer of said City, and furnished to this Council, as hereinafter set forth.

That the exterior boundaries of the district in said City of San Diego to be benefited by said improvement, and to be assessed to pay the costs and expenses thereof, and to

be known as the assessment district, are hereby specified as follows, to-wit:

Beginning at a point on the west line of Texas Street distant 25 feet north of the north line of El Cajon Boulevard; thence east along a line parallel to and distant 25 feet north of the north line of El Cajon Boulevard to the westerly line of Boundary Street; thence southeasterly in a direct line to a point on the easterly line of Boundary Street distant 26.09 feet northerly from the north line of El Cajon Boulevard; thence east along a line parallel to and distant 25 feet north of the north line of El Cajon Boulevard to the west line of Fairmount Avenue; thence south along the west line of Fairmount Avenue to a point distant 25 feet south of the south line of El Cajon Boulevard; thence west along a line parallel to and distant 25 feet south of the south line of El Cajon Boulevard to the west line of Texas Street; thence north along the west line of Texas Street to the point or place of beginning; excepting therefrom all public streets, roads, alleys, avenues and highways.

Said Council does hereby order that the entire amount of the costs and expenses

of said improvement shall be assessed upon the district above described.

That the proposed improvement is hereby referred to the City Engineer of said City and said City Engineer is hereby directed to make and file, with the Clerk of said Council, a report, in writing, presenting the following:

1. Plans and specifications for the work required in order to make said improve-

ments;

An estimate of the cost of said improvement and of the incidental expenses in connection therewith;

3. A diagram showing the district referred to, and also the boundaries and dimensions of the respective subdivisions of the land within said district, each of which sub-

divisions shall be given a separate number in red ink upon said diagram. 4. A proposed assessment of the total amount of the costs and expenses of the proposed improvement upon the several subdivisions of land in said district in proportion to the estimated benefits to be received by such subdivisions, respectively, from said improvement. Said assessment shall refer to such subdivisions upon said diagram by the respective red ink numbers thereof, and shall show the names of the owners, if known, other wise designating them as unknown. No mistake in the name of the owner of any parcel of land shall affect the validity of the assessment thereon.

5. BE IT FURTHER RESOLVED, that this Council by virtue of authority vested in it by provisions of "Lighting District Ordinance of 1938" does hereby determine to exercise the right, to the exclusion of all other bidders, to acquire in the name of the City of San Diego, California, at the sale for any delinquency arising from the non-payment of any assessment which shall be made and levied in these proceedings, any lien which shall accrue, or any property which is required to be sold, under the provisions of said ordinance appertaining to said proceedings, for the non-payment of any such assessment or any delinquency

incurred by the non-payment thereof. 6. That the Auditor and Comptroller of the City of San Diego, California, be, and he is hereby designated for the purpose and is hereby directed to attend at any sale of property to be made for any delinquency of any assessment to be made and levied in this proceeding and at such sale he is hereby empowered to bid in and acquire, in the name of the City of San Diego, California, to the exclusion of other bidders, all liens and delin-

quent property at such delinquent sales.

This proceeding shall be designated as El Cajon Boulevard Lighting District

Passed and adopted by the said Council of the said City of San Diego, California, this 10th day of September, 1940, by the following vote, to-wit: YEAS - Councilmen: Simpson, Weggenman, Housh, Fish, Knox and Flowers

NAYS - Councilmen: None ABSENT-Mayor Benbough

(SEAL)

ATTEST: A. E. FLOWERS Vice-Mayor of the City of San Diego, California FRED W. SICK City Clerk of the City of San Diego, California By CLARK M. FOOTE JR.,

Deputy

I HEREBY CERTIFY that the above and foregoing resolution was passed by the Council of the said City of San Diego, at the time and by the vote, above stated.

(SEAL)

FRED W. SICK
City Clerk of the City of San Diego, California
By CLARK M. FOOTE JR.,

Deputy

RESOLUTION DETERMINING THAT THE PROPOSED ASSESSMENT FOR THE IMPROVEMENT OF THE ALLEY IN BLOCK 164, MISSION BEACH, IN THE CITY OF SAN DIEGO, WILL NOT EXCEED THE LIMITATIONS OF THE SPECIAL ASSESSMENT INVESTIGATION, LIMITATION AND MAJORITY PROTEST ACT OF 1931 AND AMENDMENTS THERETO.

WHEREAS, the City Engineer of The City of San Diego, California, did on the 22nd day of July, 1940, file with the Clerk of the Council of said City a written report on the proposed improvement of the ALLEY IN BLOCK 164, MISSION BEACH, within the limits and as particularly described in Resolution No. 71117, adopted by the Council of said City April 2, 1940, in conformity with the provisions of the Special Assessment Investigation, Limitation and Majority Protest Act of 1931 and amendments thereto; and

WHEREAS, all investigations and reports provided for by said Act in connection

with the said proposed improvement have been completed; NOW, THEREFORE,

BE IT RESOLVED, By the Council of The City of San Diego, as follows:
That the proposed assessment for the improvement of the AILEY IN BLOCK 164, MISSION
BEACH, within the limits and as particularly described in said Resolution No. 71117, will
not exceed the limitations of the Special Assessment Investigation, Limitation and Majority
Protest Act of 1931 and amendments thereto.

BE IT FURTHER RESOLVED, that the City Engineer is hereby authorized and directed to prepare the necessary plans and specifications for the grading, paving and otherwise improving of the ALLEY IN BLOCK 164, MISSION BEACH, in said City, within the limits and as

particularly described in said Resolution No. 71117.

Passed and adopted by the said Council of the said City of San Diego, California, this 10th day of September, 1940, by the following vote, to-wit:
YEAS - Councilmen: Simpson, Weggenman, Housh, Fish, Knox and Flowers

NAYS - Councilmen: None

ABSENT-Mayor Benbough.

(SEAL)

ATTEST: A. E. FLOWERS

Vice-Mayor of the City of San Diego, California
FRED W. SICK

City Clerk of the City of San Diego, California
By CLARK M. FOOTE JR.,

Deputy
I HEREBY CERTIFY that the above and foregoing resolution was passed by the Council of the said City of San Diego, at the time and by the vote, above stated.

(SEAL)

FRED W. SICK
City Clerk of the City of San Diego, California
By CLARK M. FOOTE JR.,
Deputy

R E S O L U T I O N NO. 72221 SPECIAL ASSESSMENT PROCEEDINGS FOR THE IMPROVEMENT OF A PORTION OF HUGO STREET.

WHEREAS, this Council did by its Resolution No. 71883, do and determine all the things required by Sections 2 and 13 of the "Special Assessment Investigation, Limitation and Majority Protest Act of 1931"; and

WHEREAS, the owners of more than fifteen per cent of the area of the proposed assessment district, as described in said Resolution No. 71883, did by their return post

cards demand the investigation provided for by said Act; NOW, THEREFORE,

BE IT RESOLVED by this Council that it be, and it is hereby determined that the owners of more than fifteen per cent of the area of said assessment district by their return

post cards did demand the making of the investigation as provided by said Act.

BE IT FURTHER RESOLVED, that the City Engineer of said City be, and he is hereby authorized and directed to prepare a written report upon the proposed improvement of HUGO STREET, between the northwesterly line of Rosecrans Street and the southeasterly line of Willow Street, in the City of San Diego, California, which report shall contain, in addi-

tion to the matters mentioned in Section 2 of said Act, the following information, to-wit: A. Map, plat or diagram showing:

1. The nature, location and extent of the improvement.
2. Each separate lot or parcel of land to be assessed.

B. The total estimated improvement cost:

1. Incidental expenses to be separately shown.

- 2. Cost of each class of construction must be separately shown.
- C. Assessed value as per latest equalized County Assessment Roll.

1. Of each parcel to be assessed.

2. The total assessed value of lands to be assessed.

D. The total assessed value of improvements within the district.

E. Total true value of all lands to be assessed, determined as per Section 2 of said Act.

F. The true value of each parcel of the lands to be assessed.

G. The per parcel, and the total outstanding special assessments (exclusive of interest and penalties); showing:

1. Direct special assessments (as under 1911 Street Act).
2. Unpaid, levied advalorem special assessments.

- H. Unlevied advalorem special assessments which will be levied upon each parcel of land to be assessed to pay principal of bonds theretofore issued.
 - Estimated on each parcel of land to be assessed.
 Total estimated amount of such special assessments upon all the lands to be assessed. Said estimates to be proportioned according to the assessed value on said last equalized assessment roll, and also proportioned according to zones (if any), and the percentages of such zones.
- I. Estimated direct and advalorem special assessments in all proceedings in which a resolution ordering work has been adopted, but assessment unlevied, showing:

- 1. Such estimates against each parcel of land to be assessed.
- 2. Total upon all the parcels of land to be assessed. The advalorem assessments to be computed in the manner provided in paragraph (i) of Section 3 of said Limitation Act.
- J. Estimated assessments to be levied in this proceeding as follows:
 - 1. Estimated assessments upon each parcel of land to be assessed.
 - 2. Total assessment to be levied upon all the lands to be assessed.
- K. Serial bonds to be issued to represent assessments of \$25.00 or over.

1. Number of years to run.

2. Actual rate of interest.

The full report to be made in conformity with the provisions of the "Special Assessment Investigation, Limitation and Majority Protest Act of 1931," and particularly with Section 3 thereof, and delivered to the Council.

Passed and adopted by the said Council of the said City of San Diego, California, this 10th day of September, 1940, by the following vote, to-wit:

YEAS - Councilmen: Simpson, Weggenman, Housh, Fish, Knox and Flowers

NAYS - Councilmen: None ABSENT-Mayor Benbough

(SEAL)

ATTEST: A. E. FLOWERS

Vice-Mayor of the City of San Diego, California FRED W. SICK

City Clerk of the City of San Diego, California By CLARK M. FOOTE JR.,

I HEREBY CERTIFY that the above and foregoing resolution was passed by the Council of the said City of San Diego, at the time and by the vote, above stated.

(SEAL)

FRED W. SICK City Clerk of the City of San Diego, California By CLARK M. FOOTE JR.,

Deputy

R E S O L U T I O N NO. 72222 SPECIAL ASSESSMENT PROCEEDINGS FOR THE IMPROVEMENT OF PORTIONS OF THE ALLEY IN BLOCK 6, HARTLEY'S NORTH PARK AND BLOCK C, McFADDEN AND BUXTON'S NORTH PARK.

WHEREAS, this Council did by its Resolution No. 71884, do and determine all the things required by Sections 2 and 13 of the "Special Assessment Investigation, Limitation and Majority Protest Act of 1931"; and

WHEREAS, the owners of more than fifteen per cent of the area of the proposed assessment district, as described in said Resolution No. 71884, did by their return post cards demand the investigation provided for by said Act; NOW, THEREFORE,

BE IT RESOLVED by this Council that it be, and it is hereby determined that the owners of more than fifteen per cent of the area of said assessment district by their return

post cards did demand the making of the investigation as provided by said Act. BE IT FURTHER RESOLVED, that the City Engineer of said City be, and he is hereby

authorized and directed to prepare a written report upon the proposed improvement of the ALLEY IN BLOCK 6, HARTLEY'S NORTH PARK and BLOCK C, McFADDEN AND BUXTON'S NORTH PARK, between the northerly line of Landis Street and the southerly line of Wightman Street, in the City of San Diego, California, which report shall contain, in addition to the matters mentioned in Section 2 of said Act, the following information, to-wit:

A. Map, plat or diagram showing:

- 1. The nature, location and extent of the improvement.
- 2. Each separate lot or parcel of land to be assessed.

B. The total estimated improvement cost:

- 1. Incidental expenses to be separately shown.
- 2. Cost of each class of construction must be separately shown.
- C. Assessed value as per latest equalized County Assessment Roll.

1. Of each parcel to be assessed.

- 2. The total assessed value of lands to be assessed.
- D. The total assessed value of improvements within the district. E. Total true value of all lands to be assessed, determined as per Section 2 of said Act.

F. The true value of each parcel of the lands to be assessed.

G. The per parcel, and the total outstanding special assessments (exclusive of interest and penalties); showing:

1. Direct special assessments (as under 1911 Street Act).

- 2. Unpaid, levied advalorem special assessments. H. Unlevied advalorem special assessments which will be levied upon each parcel of land to be assessed to pay principal of bonds theretofore issued.

 1. Estimated on each parcel of land to be assessed.
 - 2. Total estimated amount of such special assessments upon all the lands to be assessed. Said estimates to be proportioned according to the assessed value on said last equalized assessment roll, and also proportioned according to zones (if any), and the percentages of such zones..
- I. Estimated direct and advalorem special assessments in all proceedings in which a resolution ordering work has been adopted, but assessment unlevied, showing:

1. Such estimates against each parcel of land to be assessed.

- 2. Total upon all the parcels of land to be assessed. The advalorem assessments to be computed in the manner provided in paragraph (1) of Section 3 of said Limitation Act.
- J. Estimated assessments to be levied in this proceeding as follows:
 - 1. Estimated assessments upon each parcel of land to be assessed. 2. Total assessment to be levied upon all the lands to be assessed.
- K. Serial bonds to be issued to represent assessments of \$25.00 or over.

1. Number of years to run.

20 Actual rate of interest. The full report to be made in conformity with the provisions of the "Special Assessment Investigation, Limitation and Majority Protest Act of 1931," and particularly

with Section 3 thereof, and delivered to the Council. Passed and adopted by the said Council of the said City of San Diego, California, this 10th day of September, 1940, by the following vote, to-wit: YEAS - Councilmen: Simpson, Weggenman, Housh, Fish, Knox and Flowers.

NAYS - Councilmen: None.

ABSENT-Mayor Benbough.

(SEAL)

ATTEST: A. E. FLOWERS.

Vice-Mayor of the City of San Diego, California

FRED W. SICK City Clerk of the City of San Diego, California

By CLARK M. FOOTE JR.,

I HEREBY CERTIFY that the above and foregoing resolution was passed by the Council of the said City of San Diego, at the time and by the vote, above stated.

FRED W. SICK

City Clerk of the City of San Diego, California By CLARK M. FOOTE JR.,

(SEAL)

RESOLUTION NO. 72223

RESOLUTION DIRECTING THE WORK TO BE DONE UNDER THE DIRECTION OF THE CITY ENGINEER - PORTION OF DATE STREET.

WHEREAS, the Council of The City of San Diego did, on the 6th day of August, 1940, pass its Resolution of Intention No. 71986 to order certain work to be done and improvement to be made in a portion of Date Street, which Resolution of Intention is hereby expressly referred to for further particulars, and said Council did thereafter on the 10th day of September, 1940, duly pass its Resolution Ordering Work No. 72212, ordering said work to be done and said improvement to be made in said Date Street, which said Resolution Ordering Work is also hereby referred to for further particulars; and

WHEREAS, said Council desires that said work be done under the direction of the

City Engineer of said City; NOW, THEREFORE,

BE IT RESOLVED, By the Council of The City of San Diego, as follows:

That said Council does hereby direct that the aforesaid work shall be done under the direction of the City Engineer of said City, and the materials used shall comply with said specifications and be to the satisfaction of said City Engineer, instead of the Superintendent of Streets of said City.

Passed and adopted by the said Council of the said City of San Diego, California,

this 10th day of September, 1940, by the following vote, to-wit:

YEAS - Councilmen: Simpson, Weggenman, Housh, Fish, Knox and Flowers

NAYS - Councilmen: None ABSENT-Mayor Benbough

(SEAL)

ATTEST: A. E. FLOWERS

Vice-Mayor of the City of San Diego, California

FRED W. SICK

City Clerk of the City of San Diego, California

By CLARK M. FOOTE JR.,

I HEREBY CERTIFY that the above and foregoing resolution was passed by the Council of the said City of San Diego, at the time and by the vote, above stated.

(SEAL)

City Clerk of the City of San Diego, California

FRED W. SICK

By CLARK M. FOOTE JR.,

Deputy

RESOLUTION NO. 72224 RESOLUTION DIRECTING THE ASSESSMENT TO BE MADE AND SIGNED BY THE CITY ENGINEER - PORTION OF DATE STREET.

WHEREAS, the Council of The City of San Diego, did on the 6th day of August, 1940, pass Resolution of Intention No. 71986, ordering certain work and improvements to be made in pursuance of proceedings taken under the "Improvement Act of 1911" and which are described in said Resolution of Intention, reference to said Resolution being hereby expressly made for further particulars; and

WHEREAS, said Council desires that the assessment hereafter to be made in the

proceeding shall be made and signed by the City Engineer; NOW, THEREFORE,

BE IT RESOLVED, By the Council of The City of San Diego, as follows: That the assessment hereafter to be made, covering cost and expenses of the work to be done and improvement to be made, as described in said Resolution of Intention No. 71986, shall be made and signed by the City Engineer instead of by the Superintendent of

Passed and adopted by the said Council of the said City of San Diego, California, this 10th day of September, 1940, by the following vote, to-wit: YEAS - Councilmen: Simpson, Weggenman, Housh, Fish, Knox and Flowers

NAYS - Councilmen: None

ABSENT-Mayor Benbough

Streets of said City.

(SEAL)

Vice-Mayor of the City of San Diego, California

FRED W. SICK City Clerk of the City of San Diego, California

By CLARK M. FOOTE JR.,

Deputy I HEREBY CERTIFY that the above and foregoing resolution was passed by the Council of the said City of San Diego, at the time and by the vote, above stated.

(SEAL)

FRED W. SICK City Clerk of the City of San Diego, California By CLARK M. FOOTE JR.,

Deputy

RESOLUTION NO. 72225

BE IT RESOLVED by the Council of the City of San Diego, as follows: That the City Engineer is hereby directed to furnish the Council with a diagram of the property affected and benefited by the work and improvement on STRANDWAY, between Ventura Place and San Jose Place as particularly described in Resolution of Intention No. 71483 and to be assessed to pay the expenses thereof.

RESOLUTION NO. 72226

BE IT RESOLVED by the Council of the City of San Diego, as follows: That the deed of Joe Macceca and Frances Macceca, executed in favor of The City of San Diego, bearing date August 28, 1940, conveying to said City an easement and right of way for sewer purposes through, along and across a portion of Lots K and L, Block 254, Arlingtons Addition, according to Map thereof No. 1368 filed in the office of the County Recorder of San Diego County, California, May 25, 1914, be, and the same is hereby accepted on the conditions therein expressed;

And the City Clerk of said City is hereby authorized and directed to file the said deed of record in the office of the County Recorder of San Diego County, California, together with a certified copy of this resolution.

RESOLUTION NO. 72227

BE IT RESOLVED by the Council of the City of San Diego, as follows: That the deed of Wallace A. Walter and Jessie I. Walter, executed in favor of The City of San Diego, bearing date August 30, 1940, conveying to said City an easement and right of way for sewer purposes through, along and across the southerly quarter of Lots 1, 2 3 and 4, and the westerly half of the southerly quarter of Lot 5, in Block 75 of Pacific Beach, in the City of San Diego, County of San Diego, State of California, according to the Map thereof No. 932 filed in the office of the County Recorder of San Diego County, California, November 7, 1904, be, and the same is hereby accepted on the conditions therein expressed:

And the City Clerk of said City is hereby authorized and directed to file the said deed of record in the office of the County Recorder of San Diego County, California, together

with a certified copy of this resolution.

RESOLUTION NO. 72228

BE IT RESOLVED by the Council of the City of San Diego, as follows: That the deed of the Mission Beach Company, executed in favor of The City of San Diego, bearing date September 5, 1940, conveying to said City a portion of the unnumbered lot (being portion of Pueblo Lot 1803 of the Pueblo Lands of San Diego, according to Map of the Pueblo Lands by James Pascoe) lying between the northerly line of San Fernando Place and the southerly line of Ventura Place, according to and as delineated upon Map No. 1809 of Mission Beach (Sheets 3 and 4), Records of San Diego County, be, and the same is hereby accepted on the conditions therein expressed; and the land therein conveyed is hereby set aside and dedicated to the public use as and for a public street, and the same is hereby named MISSION BOULEVARD;

And the City Clerk of said City is hereby authorized and directed to file the said deed of record in the office of the County Recorder of San Diego County, California, to-

gether with a certified copy of this resolution.

RESOLUTION NO. 72229

BE IT RESOLVED by the Council of the City of San Diego, as follows: That the City Manager be, and he is hereby authorized and directed, for and on behalf of The City of San Diego, to make application to the Board of Supervisors of the County of San Diego, State of California, for the granting by said Board of Supervisors of an option to purchase the southeast quarter of Lot 43 of Horton's Purchase, according to Map No. 283 of a portion of the Ex-Mission Lands of San Diego, commonly known as Horton's Purchase, filed March 9, 1878, in the office of the County Recorder of San Diego County, California, heretofore deeded for delinquent taxes and/or assessments to the State of California, under and pursuant to the terms and conditions of Section 3897d of the Political Code of the State of California; the purchase price of said lands not to exceed the sum of \$250.00.

RESOLUTION NO. 72230 WHEREAS, the State Highway Commission and The City of San Diego have entered into a Memorandum of Agreement, a copy of which is filed in the office of the City Clerk of said City under Document No. 304478, under date of September 7, 1937, and supplemented by Document No. 311269, under date of December 8, 1938, and supplemented by Document No. 322167, under date of August 5, 1940, covering the work to be done on streets of major importance within the City Limits, in accordance with the major of Charter 267.

WHEREAS, Project 5b of the above mentioned agreements provides for the acquisition of certain lands for the extension of Washington Street, in the City of San Diego, from

within the City limits, in accordance with the provisions of Chapter 767, Statutes of 1933;

Fifth Avenue to Lincoln Avenue; and WHEREAS, the City Manager has recommended the purchase of the following described

PARCEL 18. All that real property situate in the City of San Diego, County of San Diego,

State of California, bounded and described as follows:

Lots 3, 4, 5, 6, 7, 8, 9, 10, 11, 12, 13, 14, 15, 16 and 17, in Block 182, of University Heights, according to the Amended Map thereof made by G.A. d'Hemecourt, filed in Book 8, at page 36, of Lis Pendens, in the office of the County Recorder of said County of San Diego; for the following price, to-wit: the sum of Nine Hundred Twenty-one and 16/100 Dollars (\$921.16); NOW, THEREFORE,

BE IT RESOLVED, By the Council of The City of San Diego, as follows: That the City Manager be, and he is hereby authorized to purchase the real property hereinabove described, at and for the price hereinabove set forth, all for the purpose of extending Washington Street, in the City of San Diego, California, from Fifth Avenue to Lincoln Avenue, in accordance with the provisions of Project 5b of the Agreement hereinabove mentioned; and said City Manager is hereby authorized to draw requisitions on the Rights of Way Trust and Revolving Fund, in the amount hereinabove set forth.

BE IT FURTHER RESOLVED, that the City Manager be, and he is hereby authorized to expend the sum of Twenty-five Dollars (\$25.00), or any portion thereof, necessary for the payment of any escrow charges or incidental expenses in connection with the acquisition of the real property hereinabove described, said funds to be withdrawn by requisition of the

Manager from said Rights of Way Trust and Revolving Fund. Passed and adopted by the said Council of the said City of San Diego, California, this 10th day of September, 1940, by the following vote, to-wit:

YEAS - Councilmen: Simpson, Weggenman, Housh, Fish, Knox and Flowers

parcel of real property, excepting the improvements thereon, to-wit:

NAYS - Councilmen: None ABSENT-Mayor Benbough

(SEAL)

ATTEST: A. E. FLOWERS Vice-Mayor of the City of San Diego, California FRED W. SICK City Clerk of the City of San Diego, California By CLARK M. FOOTE JR.,

I HEREBY CERTIFY that the above and foregoing resolution was passed by the Council of the said City of San Diego, at the time and by the vote above stated.

City Clerk of the City of San Diego, California (SEAL) By CLARK M. FOOTE JR., Deputy

RESOLUTION NO. 72231

BE IT RESOLVED by the Council of the City of San Diego, as follows: That all City officials are hereby requested and urged to attend business meetings during the Convention of the League of California Cities from September 16th to 19th, 1940.

I HEREBY CERTIFY that the above and foregoing is a full, true and correct copy of Resolutions Nos. 72197 to 72231 inclusive of the Resolutions of the City of San Diego, California, as passed and adopted by the Council of said City on the 10th day of September, 1940.

> FRED W. SICK City Clerk of the City of San Diego, California

By Helen m. Willia Deputy

RESOLUTION NO. 72232 OVERRULING AND SUSTAINING APPEALS, AND MODIFYING ASSESSMENT ORANGE AVENUE.

BE IT RESOLVED By the Council of The City of San Diego, as follows: That the appeal of Mrs. Minnie Davis, filed in the office of the City Clerk September 10, 1940, under Document No. 322913, from the City Engineer's Assessment No. 1705, made to cover the costs and expenses of the work done upon ORANGE AVENUE, in said City, under Resolution of Intention No. 71163, adopted by the Council of said City on April 9, 1940, be, and the said appeal is hereby denied and overruled.

BE IT FURTHER RESOLVED, that the appeal of Nellie Harrington, filed in the office of said City Clerk September 7, 1940, under Document No. 322895, from the City Engineer's said assessment for the above mentioned work, be, and the said appeal is hereby sustained.

BE IT FURTHER RESOLVED, that the City Engineer's said Assessment No. 1705 be, and the same is hereby modified in the following particulars, to-wit:

The amount represented by Assessment No. 4 is changed from \$79.53 to \$81.07; The amount represented by Assessment No. 5 is changed from \$158.45 to \$162.35; The amount represented by Assessment No. 6 is changed from \$164.82 to \$168.89; The amount represented by Assessment No. 7 is changed from \$164.82 to \$168.89; The amount represented by Assessment No. 8 is changed from \$164.82 to \$168.89; The amount represented by Assessment No. 9 is changed from \$164.82 to \$168.89; The amount represented by Assessment No.12 is changed from \$14.42 to \$82.41 to The amount represented by Assessment No.13 is changed from The amount represented by Assessment No.14 is changed from \$82.41 to \$41.21 to The amount represented by Assessment No.15 is changed from The amount represented by Assessment No.16 is changed from \$123.62 to The amount represented by Assessment No.17 is changed from \$164.82 to The amount represented by Assessment No.18 is changed from \$218.05 to The amount represented by Assessment No.19 is changed from \$164.82 to \$168.89; The amount represented by Assessment No.20 is changed from \$149.53 to The amount represented by Assessment No.28 is changed from \$135.13 to The amount represented by Assessment No.29 is changed from \$123.24 to The amount represented by Assessment No.30 is changed from \$125.60 to The amount represented by Assessment No.31 is changed from \$123.24 to The amount represented by Assessment No.32 is changed from \$123.24 to The amount represented by Assessment No.33 is changed from \$135.13 to The amount represented by Assessment No.40 is changed from \$341.40 to The amount represented by Assessment No.41 is changed from \$99.53 to The amount represented by Assessment No.65 is changed from \$32.70 to The amount represented by Assessment No.66 is changed from \$106.80 to The amount represented by Assessment No.67 is changed from \$32.37 to The amount represented by Assessment No.68 is changed from \$113.78 to The amount represented by Assessment No.69 is changed from \$ 34.44 to The amount represented by Assessment No.70 is changed from \$121.06 to The amount represented by Assessment No.71 is changed from \$121.12 to The amount represented by Assessment No.72 is changed from \$ 34.44 to The amount represented by Assessment No.73 is changed from \$121.13 to \$124.37: The amount represented by Assessment No.74 is changed from \$ 34.44 to The amount represented by Assessment No.75 is changed from \$ 99.64 to The amount represented by Assessment No.76 is changed from \$ 30.64 to The amount represented by Assessment No.97 is changed from \$ 99.25 to The amount represented by Assessment No.98 is changed from \$340.96 to \$350.03; The amount represented by Assessment No. 102 is changed from \$64.11 to \$30.12; The amount represented by Assessment No. 103 is changed from \$18.50 to \$11.78; The amount represented by Assessment No. 104 is changed from \$96.97 to \$99.57; The amount represented by Assessment No. 105 is changed from \$27.55 to \$28.20; The amount represented by Assessment No. 108 is changed from \$87.75 to \$90.02; The amount represented by Assessment No. 109 is changed from \$27.19 to \$27.76; The amount represented by Assessment No. 134 is changed from \$99.25 to \$101.52; and The amount represented by Assessment No. 135 is changed from \$341.51 to \$350.58.

BE IT FURTHER RESOLVED, that the City Engineer be, and he is hereby authorized and directed to correct and modify the original assessment to conform to the sums and in the particulars hereinbefore determined. That the said modifications and corrections having been made in conformity herewith, the said assessment is hereby confirmed and approved as amended, and the City Engineer is hereby authorized and directed to record and issue his warrant in the manner and form provided by law.

Passed and adopted by the said Council of the said City of San Diego, California, this 17th day of September, 1940, by the following vote, to-wit:

YEAS - Councilmen: Simpson, Weggenman, Housh, Knox and Flowers NAYS - Councilmen: None

ABSENT-Councilman: Fish and Mayor Benbough

(SEAL)

ATTEST: A. E. FLOWERS Vice-Mayor of the City of San Diego, California

FRED W. SICK City Clerk of the City of San Diego, California By CLARK M. FOOTE JR.,

Deputy I HEREBY CERTIFY that the above and foregoing resolution was passed by the Council of the said City of San Diego, at the time and by the vote, above stated.

(SEAL)

FRED W. SICK City Clerk of the City of San Diego, California By CLARK M. FOOTE JR.,

Deputy

RESOLUTION NO. 72233

BE IT RESOLVED by the Council of the City of San Diego, as follows: Permission is hereby granted to Burns Neon Sign Co., by Jack Burns, 1125 30th Street, to change the existing sign at the intersection of Moore Street and California Street reading "Five Points" to Neon type sign 3 x 30 feet in size. Construction to be approved by the Inspection Department.

RESOLUTION NO. 72234

BE IT RESOLVED by the Council of the City of San Diego, as follows: Permission is hereby granted to Marion T. Gordon and Wallace R. Johnson, copartners to erect a tent for a food show on Southeast corner of Menlo and El Cajon Blvd. Tent is to be used for one week only (Sept. 23-30) in connection with opening of new store at this location and used for displaying food supplies; the size of tent is 37 feet by 65 feet.

RESOLUTION NO. 72235

BE IT RESOLVED by the Council of the City of San Diego, as follows: That the petition of Esteban Rito, 330 Market Street for reinstatement of pool hall license and card table license at 330 Market Street be, and said petition is hereby denied.

RESOLUTION NO. 72236

BE IT RESOLVED by the Council of the City of San Diego, as follows: The petition of State Theatre, 4712 El Cajon Boulevard, for the establishment of a passenger loading zone to serve patrons of the theatre, is hereby granted. Said zone to extend forty-five feet east from a point on the curb which is in line with the prolongation of the west side of the entrance to this theatre.

R E S O L U T I O N NO. 72237 BE IT RESOLVED by the Council of the City of San Diego, as follows: That the petition of Hans Osterwald, 3232 - 30th Street, for permission to remodel a present storage room into small apartment, be and said petition is hereby denied.

RESOLUTION NO. 72238

BE IT RESOLVED by the Council of the City of San Diego, as follows:

Permission is hereby granted to Leo Freedman, 1720 Montecito Way, to erect a residence with a rear yard of 13 feet; with a side yard of 3 feet and a lot coverage of 40 per cent; on Lot 17, Alberta Add.

Variance to the restrictions of Section 8a of Ordinance No. 8924, as amended, be

and it is hereby granted on the property mentioned above.

I a com afor a c

R E S O L U T I O N NO. 72239 BE IT RESOLVED by the Council of the City of San Diego, as follows: Permission is hereby granted to Paul J. Martin, c/o H. R. MacNutt, 2779 Broadway, to erect a garage to the side property line at 2779 Broadway, 60 feet back from the street on E. 40' of W. 210' of P.L. 1149; with a lot coverage of 50 per cent. Variance to the restrictions of Section 8a of Ordinance No. 8924, as amended, be and it is hereby granted on the property mentioned above.

RESOLVED by the Council of the City of San Diego, as follows: Permission is hereby granted to Andrew C. & Clara F. Davis, 4245 - 10th Avenue, to construct a 6-foot addition to an existing garage on Lots 10 and 11, Block 2, Fleischer's Add, with a side yard of 1 foot; with a rear yard of 50 feet; and with a lot coverage of 40 percent, not closer than 20 feet from the front property line.

Variance to the restrictions of Section 8a of Ordinance No. 8924, as amended, be

and it is hereby granted on the property mentioned above.

RESOLVED by the Council of the City of San Diego, as follows:

Permission is hereby granted to M. M. Jauregui, 4094 - 40th Street, to build an addition to a residence 16'8" from the front line on Lots 47 and 48, Block 39, City Heights, The provisions of Setback Ordinance No. 12321 are hereby suspended on the property mentioned above.

R E S O L U T I O N NO. 72242
BE IT RESOLVED by the Council of the City of San Diego, as follows: That the petition of Rose M. Mayer requesting permission to construct a residence with a 10-foot setback on Lowell Street, on the NEly 50! of Lots 11-12, Block 100, Roseville, be and said petition is hereby denied.

BE IT RESOLVED by the Council of the City of San Diego, as follows: That the petition of property owners for the closing of a 15 foot strip on each side of Palm Street between State and India Streets be and said petition is hereby denied. ned den de la companya de la company and the company of the first of the company of the

RESOLUTION NO. 72244

BE IT RESOLVED by the Council of the City of San Diego, as follows: That the communication from Automobile Club of Southern California, by Hal H. Hobson, Dist. Manager regarding the meeting of the California Street and Highway Survey Committee meeting to be held in Los Angeles September 25 and 26, 1940 is hereby referred to the Manager with spower to cact. The desire of the second of the seco

TAR AND REES OLUTION NO. 72245

BE IT RESOLVED by the Council of the City of San Diego, as follows: The City Manager, Fred A. Rhodes is hereby authorized to attend the Convention in Colorado Springs of the International City Managers' Association September 23-26, 1940.

Necessary expenses in connection with said trip are hereby authorized.

RESOLUTION NO. 72246

BE IT RESOLVED by the Council of the City of San Diego, as follows:

That the communication from City Manager Fred A. Rhodes reporting on his recent visit to Sacramento relative to appropriation of State monies for the repairing of San Dieguito is hereby referred to the Vice Mayor to write a letter to Governor Olson expressing the thanks of the Council and Manager for his assistance.

RESOLUTION NO. 72247

WHEREAS, The City of San Diego, on or about the 1st day of July, 1940, leased and let to Honor Willan the following described property: The south 600 feet of the north 100 acres and the east 800 feet of the north 1050 feet of the north 100 acres of Ex Mission Lot 13, in Section 35, Twp. 16 South, Range 2 West, S.B.B.& M., in the County of San Diego, California, being 56.00 acres of land, more or less, for a period from the 1st day of July, 1940, to the 30th day of June, 1945, at an annual rental of Thirty-five Dollars (\$35.00) per year; and

WHEREAS, said lease provides in part as follows:
"Second. That this lease shall not be assigned or transferred, nor shall the said lessee have the right to sublet the leased premises, or any part thereof, without the consent in writing of the Council of said City.

** * * * *

"Eighth. It is understood and agreed by the said parties that the said City may terminate this lease at any time by giving sixty (60) days' notice of such termination to the lessee, and by tendering to said lessee a proportionate part of any rentals paid in

advance by said lessee.

"Tenth. Said Lessee agrees to construct a substantial stock proof fence, at his own expense, between the lands herein leased and the Chollas Heights reservoir, said fence to have three strands of barbed wire if horses are pastured on the land exclusively and four strands of barbed wire if cattle are pastured thereon, to be strung on posts not more than sixteen feet apart; provided, however, that all fences constructed by said lessee shall become the unencumbered property of the City upon the termination of this lease. * * *"

AND WHEREAS, lessee has failed, refused and neglected to do and perform the things on her part to be performed as set forth in paragraph Tenth above quoted and has violated the terms and provisions of paragraph Second also above quoted, in that the lessee has assigned and released the said premises and the whole thereof to one Mackey, all contrary to the express terms and conditions of said lease; and

WHEREAS, it is to the best interests of The City of San Diego to cancel and termin-

ate said lease, NOW, THEREFORE,

BE IT RESOLVED By the Council of The City of San Diego, as follows:

That the lease above described, and the whole thereof, be and the same is hereby cancelled and terminated in accordance with the terms and conditions contained therein; and BE IT FURTHER RESOLVED, that the City Manager of The City of San Diego be, and he is hereby authorized and empowered to make and execute all papers and documents necessary to secure a vacation of said premises by said lessee and/or other person or persons holding under said lessee; and that the City Manager be, and he is hereby authorized and instructed to "tender to said Lessee a proportionate part of any rentals paid in advance by said lessee", as provided in said lease.

Presented by F.A.RHODES
Approved as to form by D.L.AULT

Passed and adopted by the said Council of the said City of San Diego, California, this 17th day of September, 1940, by the following vote, to-wit:

YEAS - Councilmen: Simpson, Weggenman, Knox, and Flowers

NAYS - Councilmen: None

ABSENT-Councilmen: Housh, Fish and Mayor Benbough

(SEAL)

ATTEST: A. E. FLOWERS

Vice-Mayor of the City of San Diego, California
FRED W. SICK

City Clerk of the City of San Diego, California
By CLARK M. FOOTE JR.,

Deputy
I HEREBY CERTIFY that the above and foregoing resolution was passed by the Council
of the said City of San Diego, at the time and by the vote, above stated.

(SEAL)

FRED W. SICK
City Clerk of the City of San Diego, California
By CLARK M. FOOTE JR.,

Deputy

RESOLUTION NO. 72248
Alley Block 12, Subdivision of Lots 20 to 50,

Block N, Teralta.

BE IT RESOLVED, by the Council of the City of San Diego, as follows:

That the plans, drawings, typical cross-sections, profiles and specifications for the grading, paving and otherwise improving of the ALLEY IN BLOCK 12, SUBDIVISION-OF LOTS 20 to 50, BLOCK N, TERALTA, in said City, between the north line of Polk Avenue and the south line of Orange Avenue, as prepared by the City Engineer of The City of San Diego and filed in the office of the City Clerk of said City on August 26, 1940, under Document No. 322600, be, and the same are hereby approved and adopted as the official plans, drawings, typical cross-sections, profiles and specifications for said work and improvement.

BE IT FURTHER RESOLVED, that that certain Plat No. 1812, showing the exterior boundaries of the district to be included in the assessment for the work and improvement upon the said alley hereinabove mentioned, be, and the same is hereby approved; and the City Clerk of said City is hereby directed to file said plat in the office of the City Engineer

of said City.

RESOLUTION OF INTENTION NO. 72249

Alley Block 12, Subdivision of Lots 20 to 50, Block N, Teralta.

RESOLVED, that it is the intention of the Council of The City of San Diego, California, to order the following work to be done and improvement to be made in said City, to-wit:

That the ALLEY IN BLOCK 12, SUBDIVISION OF LOTS 20 to 50, BLOCK N, TERALTA, in said City, between the north line of Polk Avenue and the south line of Orange Avenue, be graded, and the subgrade prepared and paved with a Portland cement concrete pavement, and that a cast iron water main, connections, fittings and appurtenances be constructed therein.

All of the said work hereinbefore generally described shall be constructed in the manner, at the locations, within the limits, of the materials, and of the dimensions as shown upon and in accordance with the plans, profiles, drawings, typical cross-sections and specifications therefor contained in Document No. 322600, on file in the office of the City Clerk of said City, and copies of which are on file in the office of the City Engineer of said City, and by this reference thereto all said plans, profiles, drawings, typical cross-sections and specifications are made a part hereof.

The said Council hereby determines and declares that serial bonds shall be issued to represent each assessment of twenty-five dollars or more remaining unpaid after the full expiration of thirty days from the date of the warrant, to represent the expenses of said work and improvement. Said serial bonds shall extend over a period ending nine years from the second day of January next succeeding the fifteenth day of the next October following their date, and an even annual proportion of the principal sum thereof shall be payable by coupon on the second day of January every year after the fifteenth day of the next October following their date until the whole is paid. Said bonds shall bear interest at the rate of six per cent per annum, interest payable semi-annually by coupon, on all sums unpaid until the whole of said principal and interest are paid. Said bonds shall be issued and the principal and interest thereof shall be paid under and in pursuance of the Improvement Act of 1911, and amendments thereto.

That the contemplated work and improvement hereinbefore mentioned is in the opinion of said Council of more than local and ordinary public benefit, and the expenses of such work and improvement are made chargeable upon the district hereinafter described, and said Council does hereby declare said district to be the district benefited by said work and improvement, and to be assessed to pay the costs and expenses thereof. Said district is described as follows, to-wit: All that real property in the said City of San Diego included within the exterior boundary lines of said district, as shown upon that certain plat No. 1812, indicating the exterior boundary lines of such district, which plat, approved by the Council, is on file in the office of the City Engineer of said City; excepting therefrom all public streets, roads, alleys, avenue and highways. Reference is hereby made to said plat for a particular description of said district.

The Council in accordance with the provisions of Art. XII of the Charter of said City, have ascertained and declared by the adoption of Resolution No. 72186, adopted on the 3rd day of September, 1940, that the prevailing rate of per diem wages paid by private employers in the said City of San Diego, for the same quality of service for a day of eight (8) hours for each craft, labor, type of workman or mechanic needed to execute said work, is as follows:

	Per 8 hou	ır day	Per hour
Asphalt raker	\$ 5.00		\$0.625
Asphalt spreader	5.00		0.625
Auto mechanic	6.00		0.75
Backfill machine operator	6.00	•	0.75
Blacksmith	6.00	•	0.75
Blademan	6.00		0.75
Bricklayer	12.00		1.50
Bricklayer tender	7.00		0.875
Bulldozer operator	6.00		0.75
Bulldozer operator over 50 HP	10.00		1.25
Carpenter	8.00		1.00
Caulker	6.00		0.75
Cement finisher	10.00		1.25
Clerk	6.00	1	0.75
Compressor operator	10.00		1.25
Concrete mixerman	7.00		0.875
Concrete spreader	5.00		0.625
Concrete tamper	5.00		0.625
Crane operator Driller	9.00		1.125
Driller	7.00		0.875
Drill sharpener	6.00		0.75
Electrician	10.00	•. ,	1.25
Engineer, hoisting	10.00		1.25
Engineer, asphalt plant	10.00	· ·	1.25
Finish machine operator	6.00		0.75
Form setter	6.00		0.75
Jackhammer man	7.00		0.875
Kettleman, asphalt or lead	6.00		0.75
Laborer, common	5.00		0.625
Materialman	6.00		0.75
Pipelayer	6.00	. :	
Plumber	10.00		1.25
Powderman	6.00		0.75
Pumpman	6.00		0.75
Reinforcing steel worker	10.00		1.25
Road grader operator	6.00		0.75
Roller operator	10.00		1:25
Shovel operator, 1 yard and over	10.00		1.25
Shovel operator, less than 1 yard	8.00		1.00
Shovel fireman and watchman	7.00		0.875
Shovel oiler	6,00		0.75
Teamster	5.00		0.625
Tractor operator, over 50 HP	10.00		1.25
Tractor operator, 50 HP and under	6.00		0.75
Time keeper	6.00		0.75
Trenching machine operator	10.00		1.25
Truck driver, 15,500 lbs and under	5.44		0.68
Truck driver, over 15,500 lbs	6.00		0.75
Watchman	11 5 . 00		0.625
Welder	11.00		1.375
Skilled labor not above listed	8,00		1.00
Legal holidays, including Sundays and	oaturaays:	wnere	CLSITS MOLK

Legal holidays, including Sundays and Saturdays where crafts work a five day week, and other overtime when permitted by law, to be paid for at the rate of time and one half.

NOTICE IS HEREBY GIVEN, that on Tuesday, the 15th day of October, 1940, at 10:00 o'clock A.M., in the Council Chamber of the City Hall of said The City of San Diego, any and all persons having any objections to the proposed work or improvement, to the grade at which said work is to be done, or to the extent of the district to be assessed to pay the costs and expenses of said proposed work or improvement, may appear before said Council and show cause why said proposed improvement should not be carried out in accordance with this Resolution.

```
That the Clerk of said City be, and he is hereby directed to cause this Resolution
of Intention to be published twice in the San Diego Union, a daily newspaper published and
circulated in said City, and hereby designated for that purpose by the Council.
```

That the Clerk of said City be, and is hereby directed to mail notice of the adoption of this Resolution of Intention, postage prepaid, to all persons owning real property proposed to be assessed, whose names and addresses appear on the last equalized County Assessment Roll, at his address as shown upon such roll, and to any person, whether owner in fee or having a lien upon, or legal or equitable interest in any land within said proposed district, who has filed his name and address and the designation of the land in which he is interested with the Clerk of said City, all in the time, form and manner required by law.

The Clerk of said City shall, upon completion of the mailing of said notices, file with the City Council an affidavit setting forth time and manner of the compliance with the

above requirements for mailing such notices.

That the City Engineer of said City shall, after the adoption of this Resolution of Intention, cause to be conspicuously posted along the line of said contemplated work or improvement, at not more than three hundred feet in distance apart, but not less than three in all, notices of the passage of this Resolution of Intention, and when the work to be done is only upon an entire crossing or intersection, or any part thereof, he shall cause such notices to be conspicuously posted in front of each quarter block or irregular block liable to be assessed, and when the work is chargeable upon a district, he shall cause such notices to be conspicuously posted upon all open streets within such district at not more than three hundred feet in distance apart on each street so posted; all in the time, form and manner required by law; and thereupon said City Engineer shall cause to be filed in the office of the City Clerk of said City, an affidavit showing the posting of said notices of improvement

All of the herein proposed work shall be done in pursuance of an Act of the Legislature of the State of California, designated as the "Improvement Act of 1911," approved

April 7, 1911, and amendments thereto.

Passed and adopted by the said Council of the said City of San Diego, California, this 17th day of September, 1940, by the following vote, to-wit:

YEAS - Councilmen: Simpson, Weggenman, Knox and Flowers

NAYS - Councilmen: None

ABSENT-Councilmen: Housh, Fish and Mayor Benbough

(SEAL)

ATTEST: A. E. FLOWERS Vice-Mayor of the City of San Diego, California FRED W. SICK City Clerk of the City of San Diego, California By CLARK M. FOOTE JR.,

I HEREBY CERTIFY that the above and foregoing resolution was passed by the Council of the said City of San Diego, at the time and by the vote, above stated.

(SEAL)

FRED W. SICK City Clerk of the City of San Diego, California By CLARK M. FOOTE JR., Deputy

RESOLUTION OF AWARD NO. 72250 Alley in Block 8, Subdivision of Lots 20 to 50, Block N, Teralta.

RESOLVED, that the Council of the City of San Diego, California, having in open session on the 10th day of September, 1940, opened, examined and publicly declared all sealed proposals or bids for the following work to be done and improvement to be made in said City, to-wit:

All the street work and improvement described in Resolution of Intention No. 71760, adopted by the Council on July 9, 1940, and on file in the office of the City Clerk of said City for the grading, paving and otherwise improving of the ALLEY IN BLOCK 8, SUBDIVISION OF LOTS 20 to 50, BLOCK N, TERALTA, in the City of San Diego, California, within the limits and as particularly described in said Resolution of Intention.

For a particular description of the work reference is hereby made to said Resolution

of Intention.

The costs and expenses of said work and improvement are to be assessed upon the

district which is more particularly described in said Resolution of Intention.

The said Council determined that serial bonds extending over a period ending nine years from the second day of January next succeeding the fifteenth day of the next October following their date, bearing interest at the rate of six per cent. per annum, shall be issued to represent assessments of twenty-five dollars or more for the expenses of said work and improvement, as provided by the Improvement Act of 1911, and amendments thereto.

For further particulars, reference is hereby made to said Resolution of Intention. Said Council hereby rejects all of said proposals or bids, except the next herein mentioned, and hereby awards the contract for said work or improvement to the lowest, regular responsible bidder, to-wit: To GRIFFITH COMPANY, at the prices named in its bid, for said work, on file in the office of the Clerk of said City of San Diego, to-wit:

Excavation, per cubic yard, Preparation of subgrade, per square foot \$ 0.01 Pavement, per square foot \$:0.11

6" C.I. water main, with fittings, connections and appurtenances, as shown on the plans, laid, per lineal foot

3/4" water services, installed, each sewer laterals, installed, each

The City Clerk of said City is hereby directed to cause a notice of this award to be published twice in the San Diego Union, a daily newspaper published and circulated in said City, and hereby designated for that purpose by said Council.

Passed and adopted by the said Council of the said City of San Diego, California, this 17th day of September, 1940, by the following vote, to-wit: YEAS - Councilmen: Simpson, Weggenman, Knox and Flowers

NAYS - Councilmen: None

ABSENT-Councilmen: Housh, Fish and Mayor Benbough

(SEAL)

(SEAL)

ATTEST: A. E. FLOWERS
Vice-Mayor of the City of San Diego, California
FRED W. SICK

\$ 1.40

\$20.00

\$20.00

City Clerk of the City of San Diego, California By CLARK M. FOOTE JR.,

I HEREBY CERTIFY that the above and foregoing resolution was passed by the Council of the said City of San Diego, at the time and by the vote, above stated.

FRED W. SICK

City Clerk of the City of San Diego, California -By-Clark-M--Foote-Jr--,-

Deputy

RESOLUTION OF AWARD NO. 72251

36th STREET

RESOLVED, that the Council of the City of San Diego, California, having in open session on the 10th day of September, 1940, opened, examined and publicly declared all sealed proposals or bids for the following work to be done and improvement to be made in said City, to-wit:

All the street work described in Resolution of Intention No. 71811, adopted by the Council on July 16, 1940, and on file in the office of the City Clerk of said City for the grading, paving and construction of curb on 36th STREET, in the City of San Diego, California, within the limits and as particularly described in said Resolution of Intention

For a particular description of the work reference is hereby made to said Resolu tion of Intention.

The costs and expenses of said work and improvement are to be assessed upon the district which is more particularly described in said Resolution of Intention.

The said Council determined that serial bonds extending over a period ending nine years from the second day of January next succeeding the fifteenth day of the next October following their date, bearing interest at the rate of six per cent. per annum, shall be issued to represent assessments of twenty-five dollars or more for the expenses of said work and improvement, as provided by the Improvement Act of 1911, and amendments thereto.

For further particulars, reference is hereby made to said Resolution of Intention. Said Council hereby rejects all of said proposals or bids, except the next herein mentioned, and hereby awards the contract for said work or improvement to the lowest, regular responsible bidder, to-wit: To GRIFFITH COMPANY, at the prices named in its bid, for said work, on file in the office of the Clerk of said City of San Diego, to-wit:

> Excavation, per cubic yard, Preparation of subgrade, per square foot \$ 0.01 Pavement, per square foot \$ 0.138 Curb, per lineal foot 1.00

The City Clerk of said City is hereby directed to cause a notice of this award to be published twice in the San Diego Union, a daily newspaper published and circulated in said City, and hereby designated for that purpose by said Council.

Passed and adopted by the said Council of the said City of San Diego, California,

this 17th day of September, 1940, by the following vote, to-wit:

YEAS - Councilmen: Simpson, Weggenman, Knox and Flowers NAYS - Councilmen: None

ABSENT-Councilmen: Housh, Fish and Mayor Benbough

ATTEST: A. E. FLOWERS Vice-Mayor of the City of San Diego, California FRED W. SICK

City Clerk of the City of San Diego, California By CLARK M. FOOTE JR.,

Deputy

I HEREBY CERTIFY that the above and foregoing resolution was passed by the Council of the said City of San Diego, at the time and by the vote, above stated.

(SEAL)

(SEAL)

FRED W. SICK City Clerk of the City of San Diego, California By CLARK M. FOOTE JR., Deputy

RESOLUTION NO. 72252 DIRECTING NOTICE OF FILING OF ASSESSMENT AND OF THE TIME AND PLACE OF HEARING THEREOF

Alley in Block 152, University Heights RESOLVED, By the Council of The City of San Diego, California: That the City Clerk of said City be, and he is hereby, authorized and directed to give notice of the filing by the City Engineer of said City of his assessment No. 1708 made to cover the costs and expenses of the work done upon The Alley in Block 152, University Heights and portion of Polk Avenue, in said City, under Resolution of Intention No. 71109, adopted April 2nd, 1940, by said Council and also of the time and the place, to be therein fixed by said Clerk, when all persons interested in said work or assessment will be heard by said Council, by posting, mailing and publishing such notice in manner and form required by law, requiring all persons interested therein and feeling aggrieved thereby, to file in writing their appeals therefrom, prior to the day fixed for said hearing. Such notice shall be published twice in the San Diego Union, a newspaper published and circulated daily in said City and hereby designated for that purpose. The first publication of such notice shall be not less than fifteen (15) days before the time fixed for such hearing.

> RESOLUTION NO. 72253 DIRECTING NOTICE OF FILING OF ASSESSMENT AND OF THE TIME

AND PLACE OF HEARING THEREOF-Alley in Block 6, Wilshire Place RESOLVED, By the Council of The City of San Diego, California: That the City Clerk of said City be, and he is hereby, authorized and directed to give notice of the filing by the City Engineer of said City of his assessment No. 1709 made to cover the costs and expenses of the work done upon The Alley in Block 6, Wilshire Place in said City, under Resolution of Intention No. 71252, adopted April 23rd, 1940, by said Council and also of the time and the place, to be therein fixed by said Clerk, when all persons interested in said work or assessment will be heard by said Council, by posting, mailing and publishing such notice in manner and form required by law, requiring all persons interested therein and feeling aggrieved thereby, to file in writing their appeals therefrom, prior to the day fixed for said hearing. Such notice shall be published twice in the San Diego Union, a newspaper published and circulated daily in said City and hereby designated for that purpose. The first publication of such notice shall be not less than fifteen (15) days before the time fixed for such hearing.

RESOLUTION ORDERING WORK NO. 72254

Alley in Block 18, Subdivision of Lots 20 to 50, Block N, Teralta. RESOLVED By the Council of The City of San Diego, California, that the public interest and convenience require the work hereinafter described to be done, and therefore the said Council hereby orders the following work to be done and improvement to be made in said City, to-wit:

All the street work and improvement described in Resolution of Intention No.72037, adopted by the Council on August 13, 1940, and on file in the office of the City Clerk of said City for the grading, paving and otherwise improving of the ALLEY IN BLOCK 18, SUB-DIVISION OF LOTS 20 to 50, BLOCK N, TERALTA, in the City of San Diego, California, within

the limits and as particularly described in said Resolution of Intention.

For a particular description of the work reference is hereby made to said Resolu-

tion of Intention.

The costs and expenses of said work and improvement are to be assessed upon the district which is more particularly described in said Resolution of Intention.

The said Council determined that serial bonds extending over a period ending nine years from the second day of January next succeeding the fifteenth day of the next October following their cate, bearing interest at the rate of six per cent per annum, shall be issued to represent assessments of twenty-five dollars or more for the expenses of said work and improvement, as provided by the Improvement Act of 1911, and amendments thereto.

For further particulars, reference is hereby made to said Resolution of Intention. The City Clerk of said City is hereby directed to post conspicuously for five (5) days, on or near the Council chamber door of the said Council, in the manner and form required by law, a notice, with specifications, together with a copy of the prevailing wage adopted by Resolution No. 71885, adopted on the 23rd day of July, 1940, all of which is more particularly set forth in the Resolution of Intention, inviting sealed proposals or bids for doing the work ordered; and said Clerk is hereby directed to publish twice in the San Diego Union a daily newspaper published and circulated in said City, and hereby designated for that purpose by said Council a notice inviting such proposals for doing the said work, and referring to the specifications and prevailing wage schedule posted or on file.

Passed and adopted by the said Council of the said City of San Diego, California,

this 17th day of September, 1940, by the following vote, to-wit:

YEAS - Councilmen: Simpson, Weggenman, Knox and Flowers NAYS - Councilmen: None

ABSENT-Councilmen: Housh, Fish and Mayor Benbough

ATTEST: A. E. FLOWERS (SEAL)

Vice-Mayor of the City of San Diego, California FRED W. SICK

City Clerk of the City of San Diego, California By CLARK M. FOOTE JR.,

Deputy I HEREBY CERTIFY that the above and foregoing resolution was passed by the Council of the said City of San Diego, at the time and by the vote, above stated.

FRED W. SICK

City Clerk of the City of San Diego, California (SEAL) By CLARK M. FOOTE JR.,

Deputy

RESOLUTION ORDERING WORK, No. 72255

Bandini Street RESOLVED, by the Council of the City of San Diego, California, that the public interest and convenience of said City require the work hereinafter described to be done, and the time prescribed during which objections to said work and improvement might be made having expired, and no objection thereto having been made, and said Council hereby finding that no assessment is necessary therefor:

NOW, THEREFORE, the said Council hereby orders the following work to be done in

said city, to-wit:

The closing of the northwesterly 10.00 feet and the southeasterly 10.00 feet of BANDINI STREET, in said City, between the northeasterly line of La Jolla Avenue and the southwesterly line of California Street;

And the said portions of said street are hereby closed. Passed and adopted by the said Council of the said City of San Diego, California,

this 17th day of September, 1940, by the following vote, to-wit:

YEAS - Councilmen: Simpson, Weggenman, Knox and Flowers

NAYS - Councilmen: None

(SEAL)

ABSENT-Councilmen: Housh, Fish and Mayor Benbough

ATTEST: A. E. FLOWERS Vice-Mayor of the City of San Diego, California FRED W. SICK

City Clerk of the City of San Diego, California By CLARK M. FOOTE JR.,

Deputy I HEREBY CERTIFY that the above and foregoing resolution was passed by the Council of the said City of San Diego, at the time and by the vote, above stated.

FRED W. SICK City Clerk of the City of San Diego, California (SEAL)

By CLARK M. FOOTE JR., Deputy

> RESOLUTION NO. 72256 APPROVING ENGINEER'S REPORT AND FIXING TIME AND PLACE FOR HEARING THEREON - PORTION OF 44th STREET.

WHEREAS, the City Engineer of The City of San Diego, California, having made and filed on the 6th day of September, 1940, with the Clerk of the Council of said City of San Diego, a report in writing, on the proposed improvement of 44th STREET, in said City, between the north line of El Cajon Boulevard and the north line of Orangewood, according to Map No. 1293, filed in the office of the Recorder of San Diego County, California, in conformity with the provisions of the Special Assessment, Investigation, Limitation and Majority Protest Act of 1931; and

WHEREAS, this Council has duly considered said report; NOW, THEREFORE, BE IT RESOLVED, By the Council of The City of San Diego, as follows:

That said report of the City Engineer be, and the same is hereby approved by this Council. BE IT FURTHER RESOLVED, that Tuesday, the 22d day of October, 1940 at 10:00 o'clock

in the forenoon of said day, and the Council Chamber on the third floor of the City Hall, in said City of San Diego, be, and the same hereby are appointed as the time and place for hearing on said report; that it be, and it is hereby ordered that such hearing shall be held before the Council of said City; and that the City Clerk of said City be, and he is hereby authorized and directed to mail notice, with postage thereon prepaid, to each person to whom land in the proposed assessment district is assessed on the last equalized assessment County assessment roll, at his address as shown on said roll, and to any person, whether owner in fee or having a lien upon or legal or equitable interest in any land within the proposed district, who has filed his name and address and a designation of the lands in which he is interested with said Clerk; said notice to be mailed at least thirty (30) days prior to the date of said hearing.

Passed and adopted by the said Council of the said City of San Diego, California,

this 17th day of September, 1940, by the following vote, to-wit:

YEAS - Councilmen: Simpson, Weggenman, Knox and Flowers

NAYS - Councilmen: None

ABSENT-Councilmen: Housh, Fish and Mayor Benbough

(SEAL)

(SEAL)

ATTEST: A. E. FLOWERS Vice-Mayor of the City of San Diego, California FRED W. SICK

City Clerk of the City of San Diego, California By CLARK M. FOOTE JR.,

Deputy

I HEREBY CERTIFY that the above and foregoing resolution was passed by the Council of the said City of San Diego, at the time and by the vote, above stated.

FRED W. SICK (SEAL)

City Clerk of the City of San Diego, California By CLARK M. FOOTE JR.,

RESOLUTION NO. 72257 APPROVING ENGINEER'S REPORT AND FIXING TIME AND PLACE FOR HEARING THEREON - ALLEY IN BLOCK 190, SAN DIEGO LAND AND TOWN COMPANY'S ADDITION.

WHEREAS, the City Engineer of The City of San Diego, California, having made and filed on the 6th day of September, 1940, with the Clerk of the Council of said City of San Diego, a report in writing, on the proposed improvement of the ALLEY IN BLOCK 190, SAN DIEGO LAND AND TOWN COMPANY'S ADDITION, between the northwesterly line of Sampson Street and the southeasterly line of Evans Street, in the City of San Diego, California, in conformity with the provisions of the Special Assessment, Investigation, Limitation and Majority Protest Act of 1931; and

WHEREAS, this Council has duly considered said report; NOW, THEREFORE, BE IT RESOLVED, By the Council of The City of San Diego, as follows:

That said report of the City Engineer be, and the same is hereby approved by this Council. BE IT FURTHER RESOLVED, that Tuesday, the 22d day of October, 1940, at 10:00

o'clock in the forenoon of said day and the Council Chamber on the third floor of the City Hall, in said City of San Diego, be, and the same hereby are appointed as the time and place for hearing on said report; that it be, and it is hereby ordered that such hearing shall be held before the Council of said City; and that the City Clerk of said City be, and he is hereby authorized and directed to mail notice, with postage thereon prepaid, toeach person to whom land in the proposed assessment district is assessed on the last equalized assessment County assessment roll, at his address as shown on said roll, and to any person, whether owner in fee or having a lien upon or legal or equitable interest in any land within the proposed district, who has filed his name and address and a designation of the lands in which he is interested with said Clerk; said notice to be mailed at least thirty (30) days prior to the date of said hearing.

Passed and adopted by the said Council of the said-City of San Diego, California,

this 17th day of September, 1940, by the following vote, to-wit:

YEAS - Councilmen: Simpson, Weggenman, Knox and Flowers NAYS - Councilmen: None

ABSENT-Councilmen: Housh, Fish and Mayor Benbough

ATTEST: A. E. FLOWERS Vice-Mayor of the City of San Diego, California FRED W. SICK

City Clerk of the City of San Diego, California By CLARK M. FOOTE JR.,

I HEREBY CERTIFY that the above and foregoing resolution was passed by the Council of the said City of San Diego, at the time and by the vote, above stated. FRED W. SICK

City Clerk of the City of San Diego, California (SEAL) By CLARK M. FOOTE JR.,

Deputy

RESOLUTION NO. 72258 RELATING TO PROPOSED ASSESSMENT FOR IMPROVEMENTS IN NORTH AND SOUTH ALLEY IN BLOCK 46, W.P. HERBERT'S SUBDIVISION.

BE IT RESOLVED, By the Council of The City of San Diego, California, that it contemplates the passage of a resolution of intention to make certain improvements for which an assessment will be levied, and that it is hereby determined as follows:

1. That the proposed improvement consists of the grading and paving of the NORTH AND SOUTH ALLEY IN BLOCK 46, W.P. HERBERT'S SUBDIVISION; between the south line of Meade Avenue and the north line of the east and west alley in said Block 46, in the City of San California.

2. That the boundary of the proposed district of lands to be assessed to pay the costs and expenses of said contemplated improvement is shown upon that certain plat on file in the office of the City Clerk of said City under Document No. 322947. Reference is hereby made to said plat for a particular description of such district.

3. That said proposed improvement and said proposed assessment is to be done and made under the provisions of that certain act of the legislature of California commonly known and designated as the "Improvement Act of 1911" (Statutes of 1911, p. 730), and amendments thereto.

4. That, after considering the preliminary report of the City Engineer thereon and having determined the above matters, the initial view of this Council is that the said contemplated improvement is one in which the probable assessments will not exceed the limitations set up by the "Special Assessment, Investigation, Limitation and Majority Protest Act of 1931.

BE IT FURTHER RESOLVED, that the City Clerk of said City of San Diego be, and he is hereby authorized and directed to mail, prepaid, post cards, each with an addressed reply post card attached thereto, with the return postage thereon guaranteed, giving notice of said contemplated action, by addressing and mailing said cards to each person to whom land in the proposed assessment district is assessed on the last equalized County Assessment Roll, at his address as shown upon such roll, and to any person, whether owner in fee or having a lien upon, or legal or equitable interest in any land within said proposed district, who has filed his name and address and the designation of the land in which he is interested with the said City Clerk. Said return post card as sent out shall be addressed to the City Clerk of San Diego; said Clerk shall file his affidavit of mailing such notices and must include therein a list of the names and addresses to whom such notices were sent, all in manner and form as provided by law. . 1

Passed and adopted by the said Council of the said City of San Diego, California,

this 17th day of September, 1940, by the following vote, to-wit: ່ວິຊາງນີ້ ຄວາ ຊັບປັດຊີ ຕັດໄດ້ ໄດ້ໄດ້ ການ ການ ເປັດຕັດສາ ການ ຄວາມ ເປ

```
YEAS - Councilmen: Simpson, Weggenman, Knox and Flowers
NAYS - Councilmen: None
ABSENT-Councilmen: Housh, Fish and Mayor Benbough.
                                                          ATTEST: A. E. FLOWERS
                                          Vice-Mayor of the City of San Diego, California
(SEAL)
                                                          FRED W. SICK
                                          City Clerk of the City of San Diego, California
                                                          By CLARK M. FOOTE JR.,
                                                                                  Deputy
         I HEREBY CERTIFY that the above and foregoing resolution was passed by the Council
of the said City of San Diego, at the time and by the vote, above stated.
                                                          FRED W. SICK
(SEAL)
                                          City Clerk of the City of San Diego, California
                                                          By CLARK M. FOOTE JR.,
                                                                                  Deputy
                               RESOLUTION NO. 72259
               RELATING TO DEMAND OF PROPERTY OWNERS FOR REPORT UNDER THE
              SPECIAL ASSESSMENT INVESTIGATION, LIMITATION AND MAJORITY
               PROTEST ACT OF 1931 - PORTION OF POLK AVENUE.
         It appearing to the Council that more than thirty (30) days have elapsed since the
postcard notices have been served on the property owners in the proposed district to be
assessed to pay the costs and expenses of grading, paving, sidewalking and curbing of POLK
AVENUE, between the westerly line of Arizona Street and the easterly line of Louisiana Street,
in the City of San Diego, California; and that the return postcards of such property owners
demanding an investigation and report under said Act have been by this Council fully con-
sidered and computed; NOW, THEREFORE,
         BE IT RESOLVED, and it is hereby ordered and determined that the owners of 15% of
the area of the proposed district have not demanded such investigation and report.
         BE IT FURTHER RESOLVED, that the City Engineer is hereby authorized and directed to
prepare the necessary plans and specifications for the grading, paving, sidewalking and
curbing of POLK AVENUE, within the above described limits.
         Passed and adopted by the said Council of the said City of San Diego, California,
this 17th day of September, 1940, by the following vote, to-wit:
YEAS - Councilmen: Simpson, Weggenman, Knox and Flowers
NAYS - Councilmen: None
ABSENT-Councilmen: Housh, Fish and Mayor Benbough
                                                          ATTEST: A. E. FLOWERS
                                        Vice-Mayor of the City of San Diego, California
(SEAL)
                                                          FRED W. SICK
                                          City Clerk of the City of San Diego, California
                                                         By CLARK M. FOOTE JR.,
                                                                                  Deputy
         I HEREBY CERTIFY that the above and foregoing resolution was passed by the Council
of the said City of San Diego, at the time and by the vote, above stated.
                                                          FRED W. SICK
                                          City Clerk of the City of San Diego, California
(SEAL)
                                                          By CLARK M. FOOTE JR.,
                                                                                  Deputy
                               RESOLUTION NO. 72260
               SPECIAL ASSESSMENT PROCEEDINGS FOR THE IMPROVEMENT OF A
                              PORTION OF EUCLID AVENUE.
WHEREAS, this Council did by its Resolution No. 71943, do and determine all the things required by Sections 2 and 13 of the "Special Assessment Investigation, Limitation and Majority Protest Act of 1931"; and
         WHEREAS, the owners of more than fifteen per cent of the area of the proposed
assessment district, as described in said Resolution No. 71943, did by their return post cards demand the investigation provided for by said Act; NOW, THEREFORE,
BE IT RESOLVED by this Council that it be, and it is hereby determined that the owners of more than fifteen per cent of the area of said assessment district by their return
post cards did demand the making of the investigation as provided by said Act.

BE IT FURTHER RESOLVED, that the City Engineer of said City be, and he is hereby
authorized and directed to prepare a written report upon the proposed improvement of EUCLID
AVENUE, between the northerly line of El Cajon Boulevard and the southerly line of Monroe
Avenue, in the City of San Diego, California, which report shall contain, in addition to
the matters mentioned in Section 2 of said Act, the following information, to-wit:
         A. Map, plat or diagram showing:
               1. The nature, location and extent of the improvement.
               2. Each separate lot or parcel of land to be assessed.
         B. The total estimated improvement cost:
               1. Incidental expenses to be separately shown.
               2. Cost of each class of construction must be separately shown.
         C. Assessed value as per latest equalized County Assessment Roll.
               1. Of each parcel to be assessed.
               2. The total assessed value of lands to be assessed.
         D. The total assessed value of improvements within the district.
         E. Total true value of all lands to be assessed, determined as per Section 2 of
said Act.
         F. The true value of each parcel of the lands to be assessed.
         G. The per parcel, and the total outstanding special assessments (exclusive of
interest and penalties); showing:
               1. Direct special assessments (as under 1911 Street Act).
               2. Unpaid, levied advalorem special assessments.
         H. Unlevied advalorem special assessments which will be levied upon each parcel of
land to be assessed to pay principal of bonds theretofore issued.

1. Estimated on each parcel of land to be assessed.
               2. Total estimated amount of such special assessments upon all the lands
                   to be assessed. Said estimates to be proportioned according to the
                   assessed value on said last equalized assessment roll, and also
                   proportioned according to zones (if any), and the percentages of
                   such zones.
         I. Estimated direct and advalorem special assessments in all proceedings in which
```

a resolution ordering work has been adopted, but assessment unlevied, showing:

Section 3 of said Limitation Act.

1. Such estimates against each parcel of land to be assessed.

2. Total upon all the parcels of land to be assessed. The advalorem

assessments to be computed in the manner provided in paragraph (i) of

```
J. Estimated assessments to be levied in this proceeding as follows:
              1. Estimated assessments upon each parcel of land to be assessed.
              2. Total assessment to be levied upon all the lands to be assessed.
         K. Serial bonds to be issued to represent assessments of $25.00 or over.
              1. Number of years to run.
              2. Actual rate of interest.
         The full report to be made in conformity with the provisions of the "Special
Assessment Investigation, Limitation and Majority Protest Act of 1931," and particularly
with Section 3 thereof, and delivered to the Council.
         Passed and adopted by the said Council of the said City of San Diego, California,
this 17th day of September, 1940, by the following vote, to-wit:
YEAS - Councilmen: Simpson, Weggenman, Knox and Flowers
NAYS - Councilmen: None
ABSENT-Councilmen: Housh, Fish and Mayor Benbough
                                                       ATTEST: A. E. FLOWERS
(SEAL)
                                        Vice-Mayor of the City of San Diego, California
                                                       FRED W. SICK
                                        City Clerk of the City of San Diego, California
                                                       By CLARK M. FOOTE JR.,
         I HEREBY CERTIFY that the above and foregoing resolution was passed by the Council
of the said City of San Diego, at the time and by the vote, above stated.
                                                       FRED W. SICK
                                        City Clerk of the City of San Diego, California
(SEAL)
                                                       By CLARK M. FOOTE JR.,
                                                                              Deputy
                             RESOLUTION NO. 72261
              SPECIAL ASSESSMENT PROCEEDINGS FOR THE IMPROVEMENT OF THE
                             ALLEY IN BLOCK 83, CITY HEIGHTS.
         WHEREAS, this Council did by its Resolution No. 71881, do and determine all the
things required by Sections 2 and 13 of the "Special Assessment Investigation, Limitation
and Majority Protest Act of 1931"; and
         WHEREAS, the owners of more than fifteen per cent of the area of the proposed
assessment district, as described in said Resolution No. 71881, did by their return post
cards demand the investigation provided for by said Act; NOW, THEREFORE,
BE IT RESOLVED by this Council that it be, and it is hereby determined that the owners of more than fifteen per cent of the area of said assessment district by their re-
turn post cards did demand the making of the investigation as provided by said Act.

BE IT FURTHER RESOLVED, that the City Engineer of said City be, and he is hereby
authorized and directed to prepare a written report upon the proposed improvement of the
ALLEY IN BLOCK 83, CITY HEIGHTS, between the north line of Dwight Street and the south
line of Landis Street, in the City of San Diego, California, which report shall contain,
in addition to the matters mentioned in Section 2 of said Act, the following information,
to-wit:
         A. Map, plat or diagram showing:
                The nature, location and extent of the improvement.
              2. Each separate lot or parcel of land to be assessed.
         B. The total estimated improvement cost:
              1. Incidental expenses to be separately shown.
              2. Cost of each class of construction must be separately shown.
         C. Assessed value as per latest equalized County Assessment Roll.
              1. Of each parcel to be assessed.
              2. The total assessed value of lands to be assessed.
         D. The total assessed value of improvements within the district.
         E: Total true value of all lands to be assessed, determined as per Section 2 of
said Act.
         F. The true value of each parcel of the lands to be assessed.
         G. The per parcel, and the total outstanding special assessments (exclusive of
interest and penalties); showing:
              1. Direct special assessments (as under 1911 Street Act).
              2. Unpaid, levied advalorem special assessments.
         H. Unlevied advalorem special assessments which will be levied upon each parcel
of land to be assessed to pay principal of bonds theretofore issued.
              1. Estimated on each parcel of land to be assessed.
              2. Total estimated amount of such special assessments upon all the
                  lands to be assessed. Said estimates to be proportioned according
                  to the assessed value on said last equalized assessment roll, and
                 . also proportioned according to zones (if any), and the percentages
                  of such zones.
         I. Estimated direct and advalorem special assessments in all proceedings in which
a resolution ordering work has been adopted, but assessment unlevied, showing:
              1. Such estimates against each parcel of land to be assessed.
              2. Total upon all the parcels of land to be assessed. The advalorem
                assessments to be computed in the manner provided in paragraph
                (i) of Section 3 of said Limitation Act.
         J. Estimated assessments to be levied in this proceeding as follows:
              1. Estimated assessments upon each parcel of land to be assessed.
              2. Total assessment to be levied upon all the lands to be assessed.
         K. Serial bonds to be issued to represent assessments of $25.00 or over.
              1. Number of years to run.
              2. Actual rate of interest.
         The full report to be made in conformity with the provisions of the "Special Assess-
ment Investigation, Limitation and Majority Protest Act of 1931," and particularly with
Section 3 thereof, and delivered to the Council.
         Passed and adopted by the said Council of the said City of San Diego, California,
this 17th day of September, 1940, by the following vote, to-wit:
YEAS - Councilmen: Simpson, Weggenman, Knox and Flowers
NAYS - Councilmen: None:
ABSENT-Councilmen: Housh, Fish and Mayor Benbough.
                                                     ATTEST: A. E. FLOWERS
(SEAL)
                                       Vice-Mayor of the City of San Diego, California
                                                       FRED W. SICK
                                        City Clerk of the City of San Diego, California
                                                       By CLARK M. FOOTE
         I HEREBY CERTIFY that the above and foregoing resolution was passed by the Council
of the said City of San Diego, at the time and by the vote, above stated.
                                                  FRED W. SICK
(SEAL)
                                        City Clerk of the City of San Diego, California
                                                       By CLARK M. FOOTE JR.,
```

RESOLUTION DIRECTING THE ASSESSMENT TO BE MADE AND SIGNED BY THE CITY ENGINEER. ALLEY IN BLOCK 18, Subdivision of Lots 20

to 50, BLOCK N, TERALTA. WHEREAS, the Council of The City of San Diego, did on the 13th day of August, 1940, pass Resolution of Intention No. 72037, ordering certain work and improvements to be made in pursuance of proceedings taken under the "Improvement Act of 1911" and which are described in said Resolution of Intention, reference to said Resolution being hereby expressly made for further particulars; and

WHEREAS, said Council desires that the assessment hereafter to be made in the pro-

ceeding shall be made and signed by the City Engineer; NOW, THEREFORE,

BE IT RESOLVED, By the Council of The City of San Diego, as follows:

That the assessment hereafter to be made, covering cost and expenses of the work to be done and improvement to be made, as described in said Resolution of Intention No. 72037, shall be made and signed by the City Engineer instead of by the Superintendent of Streets of said City.

Passed and adopted by the said Council of the said City of San Diego, California,

this 17th day of September, 1940, by the following vote, to-wit:

YEAS - Councilmen: Simpson, Weggenman, Knox and Flowers

NAYS - Councilmen: None

ABSENT-Councilmen: Housh, Fish and Mayor, Benbough

(SEAL)

ATTEST: A. E. FLOWERS Vice-Mayor of the City of San Diego, California FRED W. SICK City Clerk of the City of San Diego, California By CLARK M. FOOTE JR.,

Deputy I HEREBY CERTIFY that the above and foregoing resolution was passed by the Council

of the said City of San Diego, at the time and by the vote, above stated. FRED W. SICK

(SEAL)

City Clerk of the City of San Diego, California By CLARK M. FOOTE JR.,

Deputy

RESOLUTION NO. 72263 RESOLUTION DIRECTING THE WORK TO BE DONE UNDER THE DIRECTION OF THE CITY ENGINEER - ALLEY IN BLOCK 18, SUBDIVISION OF LOTS 20 to 50, BLOCK N, TERALTA.

WHEREAS, the Council of The City of San Diego did, on the 13th day of August, 1940, pass its Resolution of Intention No. 72037 to order certain work to be done and improvement to be made in the ALLEY IN BLOCK 18, SUBDIVISION OF LOTS 20 to 50, BLOCK N, TERALTA, which Resolution of Intention is hereby expressly referred to for further particulars, and said Council did thereafter on the 17th day of September, 1940, duly pass its Resolution Ordering Work No. 72254, ordering said work to be done and said improvement to be made in said Alley in Block 18, Subdivision of Lots 20 to 50, Block N, Teralta, which said Resolution Ordering Work is also hereby referred to for further particulars; and

WHEREAS, said Council desires that said work be done under the direction of the

City Engineer of said City; NOW, THEREFORE,

BE IT RESOLVED, By the Council of The City of San Diego, as follows: That said Council does hereby direct that the aforesaid work shall be done under the direction of the City Engineer of said City, and the materials used shall comply with said specifications and be to the satisfaction of said City Engineer, instead of the Superintendent of Streets of said City.

Passed and adopted by the said Council of the said City of San Diego, California,

this 17th day of September, 1940, by the following vote, to-wit: YEAS - Councilmen: Simpson, Weggenman, Knox and Flowers

NAYS - Councilmen: None

ABSENT-Councilmen: Housh, Fish and Mayor Benbough

(SEAL)

ATTEST: A. E. FLOWERS Vice-Mayor of the City of San Diego, California FRED W. SICK

City Clerk of the City of San Diego, California By CLARK M. FOOTE JR.,

Deputy

I HEREBY CERTIFY that the above and foregoing resolution was passed by the Council of the said City of San Diego, at the time and by the vote, above stated. FRED W. SICK

City Clerk of the City of San Diego, California (SEAL) By CLARK M. FOOTE JR.,

RESOLUTION NO. 72264
BE IT RESOLVED by the Council of the City of San Diego, as follows:
That the City Engineer is hereby directed to furnish the Council with a diagram of the property affected and benefited by the work and improvement on Garrison Street and Evergreen Street, as particularly described in Resolution of Intention No. 71582 and to be assessed to pay the expenses thereof.

RESOLUTION NO. 72265 WHEREAS, by Resolution No. 67102, adopted January 25, 1938, R. C. Wueste, Supervisor of the City's water impounding system, was authorized and empowered, on behalf of The City of San Diego, to make application to the District Supervisor of the Internal Revenue Service of the Treasury Department of the United States for a permit for the withdrawal of alcohol, free of tax, for use by The City of San Diego, under Title III of the National Prohibition Act, said alcohol to be used in the chemical laboratory of the Water Department; and

WHEREAS, said R. C. Wueste is a Major in the California National Guard, and has been ordered to duty in the United States Army, and will be away for at least a year; and WHEREAS, it will be necessary to authorize another employee of the Water Department to make application for said alcohol permits, and to sign monthly requisitions and reports;

necessary to be made to the U.S. Treasury Department; NOW, THEREFORE, BE IT RESOLVED By the Council of The City of San Diego, as follows: That Paul Beerman, Assistant Engineer in the Water Department, Division of Development and Conservation, be, and he is hereby authorized and empowered, on behalf of The City of San Diego, to make application to the District Supervisor of the Internal Revenue Service of the Treasury Department of the United States for a permit for the withdrawal of alcohol,

free of tax, for use by The City of San Diego, under Title III of the National Prohibition Act; said alcohol to be stored in the chemical laboratory of the Water Department, Division of Development and Conservation, of The City of San Diego, located in the City's testing laboratory, Administration Building, Balboa Park, and to be used for city laboratory purposes.

BE IT FURTHER RESOLVED, that said Paul Beerman be, and he is hereby authorized, on behalf of said City, to sign the monthly alcohol reports necessary to be made to the United States authorities under said National Prohibition Act.

BE IT FURTHER RESOLVED, that Resolution No. 67102, adopted by the Council of said City on the 25th day of January, 1938, be, and the same is hereby rescinded and repealed. Presented by F.A.RHODES

Approved as to form by H.B.DANIEL

Passed and adopted by the said Council of the said City of San Diego, California, this 17th day of September, 1940, by the following vote, to-wit: YEAS - Councilmen: Simpson, Weggerman, Knox and Flowers

NAYS - Councilmen: None

ABSENT-Councilmen: Housh, Fish and Mayor Benbough

(SEAL)

ATTEST: A. E. FLOWERS
Vice-Mayor of the City of San Diego, California
FRED W. SICK

City Clerk of the City of San Diego, California By CLARK M. FOOTE JR.,

Deputy I HEREBY CERTIFY that the above and foregoing resolution was passed by the Council of the said City of San Diego, at the time and by the vote, above stated.

(SEAL)

FRED W. SICK City Clerk of the City of San Diego, California By CLARK M. FOOTE JR.,

Deputy

RESOLUTION NO. 72266

WHEREAS, a Special Municipal Election is being called, to be held November 5, 1940 for the purpose of submitting to the electors the proposal of incurring a bonded indebtedness of \$1,300,000.00 for the purpose of improving and extending the water distribution system, and the proposal of incurring a bonded indebtedness of \$3,000,000.00 for the purpose of building San Vicente Dam and pipe line, and other purposes connected therewith; and

WHEREAS, it is desirable and necessary to retain special bond counsel for the purpose of advising and approving the bond election procedure as it progresses, and rendering the final validating opinion required by purchasers of municipal bonds; and

WHEREAS, the approval and validating opinion of the law firm of O'Melveny & Myers, of Los Angeles, California, is unhesitatingly accepted by purchasers of municipal bonds; and

WHEREAS, the City has heretofore availed itself of the services of said firm in connection with its bond proceedings; NOW, THEREFORE,

BE IT RESOLVED By the Council of The City of San Diego, as follows: That the law firm of O'Melveny & Myers, Los Angeles, California, be, and it is hereby retained by The City of San Diego for the purposes recited in the preamble of this resolution, and upon the terms more particularly set forth in the letter from said firm addressed to the City Council dated September 6, 1940, which said letter is on file in the office of the City Clerk bearing Document No. 323029.

BE IT FURTHER RESOLVED that the compensation payable to said firm for said services shall be paid out of the moneys heretofore appropriated in the Annual Appropriation Ordin-

ance for election purposes.

Approved as to form by D.L.AULT

Passed and adopted by the said Council of the said City of San Diego, California, this 17th day of September, 1940, by the following vote, to-wit: YEAS - Councilmen: Simpson, Weggenman, Knox and Flowers

NAYS - Councilmen: None

ABSENT-Councilmen: Housh, Fish and Mayor Benbough

(SEAL)

ATTEST: A. E. FLOWERS Vice-Mayor of the City of San Diego, California FRED W. SICK

City Clerk of the City of San Diego, California By CLARK M. FOOTE JR.,

I HEREBY CERTIFY that the above and foregoing resolution was passed by the Council of the said City of San Diego, at the time and by the vote, above stated. FRED W. SICK

City Clerk of the City of San Diego, California By CLARK M. FOOTE JR.,

RESOLUTION NO. 72267

BE IT RESOLVED by the Council of the City of San Diego, as follows: That the bills submitted by the San Diego Symphony Orchestra Association in the sum of \$589.79 incurred in connection with the Midsummer Nite Symphonies conducted in the Ford Bowl in Balboa Park, as approved by the Advertising Control Committee under date of September 10th, 1940, be and the same are hereby approved for payment; and BE IT FURTHER RESOLVED that a requisition be and it is hereby authorized to be

drawn on the allocation setup in the Advertising and Publicity Fund of the City of San Diego for the fiscal year 1940-41, for this purpose, for said amount.

R E S O L U T I O N NO. 72268

BE IT RESOLVED by the Council of the City of San Diego, as follows: That the City Manager be, and he is hereby authorized and directed, for and on behalf of The City of San Diego, to make application to the Board of Supervisors of the County of San Diego, State of California, for the granting by said Board of Supervisors of an option to purchase the southeast quarter of Lot 43 of Horton's Purchase, according to Map No. 283 of a portion of the Ex-Mission Lands of San Diego, commonly known as Horton's Purchase, filed March 9, 1878, in the office of the County Recorder of San Diego County, California, heretofore deeded for delinquent taxes and/or assessments to the State of Callfornia, under and pursuant to the terms and conditions of Section 3897d of the Political Code of the State of California; the purchase price of said lands not to exceed the sum of

That Resolution No. 72229, adopted by the Council of said City on the 10th day of September, 1940; be, and the same is hereby repealed.

RESOLUTION NO. 72269

WHEREAS, the State Highway Commission and The City of San Diego have entered into a Memorandum of Agreement, a copy of which is filed in the office of the City Clerk of said City under Document No. 304478, under date of September 7, 1937, and supplemented by Document No. 311269, under date of December 8, 1938, and supplemented by Document No. 322167, under date of August 5, 1940, covering the work to be done on streets of major importance within the City limits, in accordance with the provisions of Chapter 767, Statutes of 1933;

WHEREAS, Project 5b of the above mentioned agreements provides for the acquisition of certain lands for the extension of Washington Street, in the City of San Diego, from Fifth Avenue to Lincoln Avenue: and

WHEREAS, the City Manager has recommended the purchase of the following described

parcel of real property, excepting the improvements thereon, to-wit:

PARCEL 17. Lots 1 and 2, Block 182, University Heights, in the City of San Diego, County of San Diego, State of California, according to the Amended Map thereof made by G.A.d'Hemecourt, filed in Book 8, at page 36, of Lis Pendens, in the office of the County Recorder of said County of San Diego; for the following price, to-wit: the sum of Two Hundred Dollars (\$200.00); NOW, THEREFORE,

BE IT RESOLVED, By the Council of The City of San Diego, as follows: That the City Manager be, and he is hereby authorized to purchase the real property hereinabove described, at and for the price hereinabove set forth, all for the purpose of extending Washington Street, in the City of San Diego, California, from Fifth Avenue to Lincoln Avenue, in accordance with the provisions of Project 5b of the Agreement hereinabove mentioned; and said City Manager is hereby authorized to draw requisitions on the Rights of Way Trust and Revolving Fund, in the amount hereinabove set forth.

BE IT FURTHER RESOLVED, that the City Manager be, and he is hereby authorized to expend the sum of Twenty Dollars (\$20.00), or any portion thereof, necessary for the payment of any escrow charges or incidental expenses in connection with the acquisition of the real property hereinabove described, said funds to be withdrawn by requisition of the

Manager from said Rights of Way Trust and Revolving Fund. Passed and adopted by the said Council of the said City of San Diego, California,

this 17th day of September, 1940, by the following vote, to-wit:

YEAS - Councilmen: Simpson, Weggenman, Knox and Flowers

NAYS - Councilmen: None

ABSENT-Councilmen: Housh, Fish and Mayor Benbough

ATTEST: A. E. FLOWERS Vice-Mayor of the City of San Diego, California (SEAL) FRED W. SICK

City Clerk of the City of San Diego, California By CLARK M. FOOTE JR.,

I HEREBY CERTIFY that the above and foregoing resolution was passed by the Council of the said City of San Diego, at the time and by the vote, above stated.

FRED W. SICK City Clerk of the City of San Diego, California By CLARKOM. FOOTE JR.,

RESOLUTION NO. 72270

WHEREAS, the State Highway Commission and The City of San Diego have entered into a Memorandum of Agreement, a copy of which is filed in the office of the City Clerk of said City under Document No. 304478, under date of September 7, 1937, and supplemented by Document No. 311269, under date of December 8, 1938, and supplemented by Document No. 322167, under date of August 5, 1940, covering the work to be done on streets of major importance within the City limits, in accordance with the provisions of Chapter 767, Statutes of 1933;

WHEREAS, Project 5b of the above mentioned agreements provides for the acquisition of certain lands for the extension of Washington Street, in the City of San Diego, from Fifth Avenue to Lincoln Avenue; and

WHEREAS, the City Manager has recommended the purchase of the following described parcel of real property, excepting the improvements thereon, to-wit:

PARCEL 21. Those portions of Lots 34, 35, 36 and 37, Block 182, University Heights, in the City of San Diego, County of San Diego, State of California, according to the Amended Map thereof made by G.A.d'Hemecourt, filed in Lis Pendens Book 8, at page 36, et seq., in the office of the County Recorder of said County of San Diego, particularly described as follows to-wit:

Commencing at the northwesterly corner of said Lot 37; thence North 81° 28' 13" East along the northerly line of said Lots 37, 36, 35 and 34, a distance of 101.20 feet to the northeasterly corner of said Lot 34; thence southerly along the easterly line of said Lot 34, a distance of 84.98 feet to a point; thence North 86° 57' 00" West a distance of 100.12 feet to a point on the westerly line of said Lot 37 distant therealong 64.65 feet southerly from the point of commencement; thence northerly along the westerly line of said Lot 37, a distance of 64.65 feet to the point of commencement; for the following price, to-wit: the sum of Eleven Hundred Fifty Dollars (\$1150.00); NOW, THEREFORE,

BE IT RESOLVED, By the Council of The City of San Diego, as follows: That the City Manager be, and he is hereby authorized to purchase the real property hereinabove described, at and for the price hereinabove set forth, all for the purpose of extending Washington Street, in the City of San Diego, California, from Fifth Avenue to Lincoln Avenue, in accordance with the provisions of Project 5b of the Agreement hereinabove mentioned; and said City Manager is hereby authorized to draw requisitions on the Rights of Way Trust and Revolving Fund, in the amount hereinabove set forth.

BE IT FURTHER RESOLVED, that the City Manager be, and he is hereby authorized to expend the sum of Twenty-five Dollars (\$25.00), or any portion thereof, necessary for the payment of any escrow charges or incidental expenses in connection with the acquisition of the real property hereinabove described, said funds to be withdrawn by requisition of the

Manager from said Rights of Way Trust and Revolving Fund. Passed and adopted by the said Council of the said City of San Diego, California, this 17th day of September, 1940, by the following vote, to-wit: YEAS - Councilmen: Simpson, Weggenman, Knox and Flowers

NAYS - Councilmen: None
ABSENT-Councilmen: Housh, Fish and Mayor Benbough

ATTEST: A. E. FLOWERS Vice-Mayor of the City of San Diego, California

(SEAL)

FRED W. SICK City Clerk of the City of San Diego, California By CLARK M. FOOTE JR.,

I HEREBY CERTIFY that the above and foregoing resolution was passed by the Council of the said City of San Diego, at the time and by the vote, above stated.

(SEAL)

FRED W. SICK · City Clerk of the City of San Diego, California By CLARK M. FOOTE JR.,

R E S O L U T I O N NO. 72271

THAT WHEREAS, on the 4th day of January, 1935, The City of San Diego by contract let to a bench advertising agency, consisting of J. M. Taylor and George M. Peace, the right of placing and maintaining benches at street intersections in The City of San Diego, for the benefit of persons using the street car and buses of the San Diego Electric Railway Company, the terms and conditions of which contract provided for the payment of moneys in accordance with Ordinance No. 1152 (New Series), and further imposed upon the said J. M. Taylor and George M. Peace certain rules and regulations to be kept and performed by them; and

WHEREAS, the said parties have failed, refused and neglected to comply with and perform all of those certain terms and conditions contained in said contract, and particu-

larly paragraphs 5 and 11 therein contained; and

WHEREAS, the Council of The City of San Diego finds it to the best interests of the City to cancel and terminate any right or interest claimed by the said bench advertising agency and/or J. M. Taylor and George M. Peace, or any right or interest said parties might claim, in, to or by virtue of the terms and conditions of said contract; NOW, THEREFORE, BE IT RESOLVED By the Council of The City of San Diego, as follows:

That said contract and the whole thereof be, and the same is hereby cancelled and

terminated as of this date.

BE IT FURTHER RESOLVED, that the City Manager of The City of San Diego be, and he is hereby authorized and instructed to serve notice upon the said J. M. Taylor and George M. Peace of the cancellation and termination of the said contract.

Presented by F.A.RHODES

Approved as to form by D.L.AULT

Passed and adopted by the said Council of the said City of San Diego, California, this 17th day of September, 1940, by the following vote, to-wit:

YEAS - Councilmen: Simpson, Weggenman, Knox and Flowers

NAYS - Councilmen: None

ABSENT-Councilmen: Housh, Fish and Mayor Benbough

(SEAL)

ATTEST: A. E. FLOWERS Vice-Mayor of the City of San Diego, California FRED W. SICK City Clerk of the City of San Diego, California

By CLARK M. FOOTE JR., Deputy I HEREBY CERTIFY that the above and foregoing resolution was passed by the Council

(SEAL)

FRED W. SICK City Clerk of the City of San Diego, California By CLARK M. FOOTE JR.,

Deputy

R E S O L U T I O N NO. 72272

of the said City of San Diego, at the time and by the vote, above stated.

BE IT RESOLVED by the Council of the City of San Diego, as follows: That the City Manager of said City be, and he is hereby authorized and empowered to enter into a contract, for and on behalf of The City of San Diego, with B. J. Primmer, for the installation and maintenance of reinforced concrete benches upon the public streets and other places in said City, and for the leasing or selling of advertising space on said benches, upon the terms and conditions set forth in said contract. Approved as to form by D.L.AULT

R E S O L U T I O N NO. 72273 BE IT RESOLVED by the Council of the City of San Diego, as follows: That the City Manager of said City be, and he is hereby authorized and empowered to enter into a lease, for and on behalf of The City of San Diego, with Earl S. Lovett and Mary L. Fletcher Mack, for the leasing of the Fletcher-Lovett Building located at 9th and E Streets, for a period of two years commencing on the 1st day of September, 1940, and ending on the 31st day of August, 1942, at a monthly rental of \$600.00.

Presented by F.A.RHODES Approved as to form by JAMES J. BRECKENRIDGE

R E S O L U T I O N NO. 72274
BE IT RESOLVED by the Council of the City of San Diego, as follows: That the deed of Western Investment Company of San Diego, executed in favor of The City of San Diego, bearing date September 4, 1940, conveying to said City Lots 3, 4, 5, 6, 7, 8, 9, 10, 11, 12, 13, 14, 15, 16, and 17, in Block 182, of University Heights, according to the Amended Map thereof made by G.A.d'Hemecourt, filed in Book 8, at page 36, of Lis Pendens, in the office of the County Recorder of San Diego County, California, be, and the same is hereby accepted on the conditions therein expressed; and the lands therein conveyed are hereby set aside and dedicated to the public use as and for a public street, and the same are hereby named WASHINGTON STREET;

And the City Clerk of said City is hereby authorized and directed to file the said deed of record in the office of the County Recorder of San Diego County, California, to-gether with a certified copy of this resolution.

I HEREBY CERTIFY that the above and foregoing is a full, true and correct copy of Resolutions Nos. 72232 to 72274 inclusive of the Resolutions of the City of San Diego, California, as passed and adopted by the Council of said City on the 17th day of September, 1940.

> FRED W. SICK City Clerk of the City of San Diego, California

RESOLUTION NO. 72275

BE IT RESOLVED by the Council of the City of San Diego, as follows:

The City Engineer is hereby authorized and directed to report to the Council on
the net cost of paving Siesta Drive, Madison Avenue and Cajon Way, based on the bids received September 24, 1940, exclusive of water service and sewer service.

 $\hat{R} = S \circ L \cup T \circ N_1 \circ NO. 72276$

BE IT RESOLVED by the Council of the City of San Diego, as follows:

The protest of Brock-Brady Co., by Ronald S. Brock, Pres., filed in the office of the City Clerk on September 23, 1940, under Document No. 323176, against the proposed paving and otherwise improving of Arthur Avenue, under Resolution of Intention No. 72071, adopted by the Council of said City on the 20th day of August, 1940, be and said protest is hereby overruled and denied, and all other protests are hereby overruled and denied.

R E S O L U T I O N NO. 72277

CONFIRMING THE CITY ENGINEER'S ASSESSMENT NO. 1707 FOR WORK UPON
THE ALLEY IN BLOCK C, ALTADENA
IN THE CITY OF SAN DIEGO, CALIFORNIA, UNDER RESOLUTION OF
INTENTION NO. 71344

Notice of the time and place fixed for the hearing of appeals in the matter of Assessment No. 1707, made by the City Engineer of said City to cover the cost and expenses of the work done upon The Alley in Block C, Altadena in said City, under Resolution of Intention No. 71344, adopted by the Council on the 8th day of May, 1940, having been duly given and made in the manner required by law, and the legal time for filing such appeals and the time fixed for hearing thereon having passed and elapsed, and no appeals in the matter of said assessment having been filed, and the Council being satisfied with the correctness of said assessment; NOW, THEREFORE,

of said assessment; NOW, THEREFORE,

BE IT RESOLVED by the Council of The City of San Diego, that the said Assessment
No. 1707 of the said City Engineer made to cover the cost and expenses of the work done upon
The Alley in Block C, Altadena within the limits as described in said Resolution of Intention
No. 71344, be, and the same is hereby approved and confirmed, and the City Engineer is hereby authorized to attach his warrant thereto and record the same in the manner and form

required by law. Said warrant shall bear date of this order.

RESOLUTION NO. 72278

CONFIRMING THE CITY ENGINEER'S ASSESSMENT NO. 1706 FOR WORK

UPÓN THE ALLEY IN BLOCK 25, RESUBDIVISION OF BLOCKS K AND L,

TERALTA IN THE CITY OF SAN DIEGO, CALIFORNIA, UNDER RESOLUTION

OF INTENTION NO. 71007

Notice of the time and place fixed for the hearing of appeals in the matter of Assessment No. 1706, made by the City Engineer of said City to cover the cost and expenses of the work done upon The Alley in Block 25, Resubdivision of Blocks K and L, Teralta in said City, under Resolution of Intention No. 71007, adopted by the Council on the 19th day of March, 1940, having been duly given and made in the manner required by law, and the legal time for filing such appeals and the time fixed for hearing thereon having passed and elapsed, and no appeals in the matter of said assessment having been filed, and the Council being satisfied with the correctness of said assessment; NOW, THEREFORE,

satisfied with the correctness of said assessment; NOW, THEREFORE,

BE IT RESOLVED by the Council of The City of San Diego, that the said Assessment
No. 1706 of the said City Engineer made to cover the cost and expenses of the work done upon
The Alley in Block 25, Resubdivision of Blocks K and L, Teralta within the limits as described in said Resolution of Intention No. 71007, be, and the same is hereby approved and
confirmed, and the City Engineer is hereby authorized to attach his warrant thereto and
record the same in the manner and form required by law. Said warrant shall bear date of this

order.

RESOLUTION NO. 72279

BE IT RESOLVED by the Council of the City of San Diego, as follows:

Permission is hereby granted to John W. Rice Jr., 3721 Albatross Street, to construct a single-family residence on the northeast half of the southeast half of Lot 2 Block 519 Old San Diego, on a parcel of ground 65' x 112.5', provided that the owner grant an easement to the City of San Diego of five feet to widen Juan Street.

Variance to the restrictions of Ordinance No. 12990 be and it is hereby granted on

the property mentioned above.

RESOLUTION NO. 72280

BE IT RESOLVED by the Council of the City of San Diego, as follows:

Permission is hereby granted to R.I.Officer and Elsie S. Officer, R. 2 Box 190,
San Diego, to construct a single-family residence on a portion of Pueblo Lot 1110 (portion 103' x 400')

Variance to the restrictions of Ordinance No. 148 New Series, be and it is hereby granted on the property mentioned above.

RESOLUTION NO. 72281

BE IT RESOLVED by the Council of the City of San Diego, as follows:
Permission is hereby granted to Union Oil Company of California, Lessor, Union Oil
Building, Los Angeles, California, by C. T. Sullivan, to erect a service light standard on
Lots 1, 2, 3, 4 Block 5 New Roseville, not closer to the property line of Rosecrans Street
than O feet.

The provisions of Setback Ordinance No. 773 New Series, be and they are hereby suspended on the property mentioned above.

RESOLUTION NO. 72282

BE IT RESOLVED by the Council of the City of San Diego, as follows:

The petition of San Diego Industrial Union Council Congress for Industrial Organization, 852 - 8th Avenue, by Dorothy Tiller, Chairman State Convention Committee, for permission to hang a 5-1/2 ft x 75 ft banner on Broadway between 3rd and 4th Avenues, during the CIO Convention in San Diego on October 4th, 5th and 6th, be and it is hereby denied.

RESOLUTION NO. 72283

BE IT RESOLVED by the Council of the City of San Diego, as follows:

The petition for paving the Alley in Block 66 University Heights, contained in
Document No. 322865, be and it is hereby granted. Type of pavement to be 6" cement concrete,

The City Engineer is hereby authorized and directed to prepare and submit a plat of the district to be assessed for the proposed improvement.

RESOLUTION NO. 72284

BE IT RESOLVED by the Council of the City of San Diego, as follows: The City Manager is hereby authorized to make application to the appropriate Federal authorities for funds with which to construct Harbor Drive, which will connect the several military establishments in the city, as recommended by the City Planning Engineer in Document No. 323162.

RESOLUTION NO. 72285

WHEREAS, for many years past there have been maintained by the Atchison, Topeka & Santa Fe Railway Company-Coast Lines a pair of crossing gates across Market Street at the point where the railroad crosses said street at the intersection of India and Market Streets; and

WHEREAS, the said railway company has made application, or is about to make application, to the Railroad Commission of the State of California for permission to remove said crossing gates and to install in lieu thereof three standard warning signals with automatic flashlights, commonly designated as "wig wag" signals; and

WHEREAS, the said railway company is desirous of securing an expression from the Council of the City of San Diego as to its wishes in the matter of such change; and WHEREAS, it is the opinion of this Council that said proposed "wig wag" signals will be of greater service to travelers on Market Street than the gates now in use at the

point above designated; NOW, THEREFORE, BE IT RESOLVED By the Council of The City of San Diego, as follows:

That the change proposed by the said railway company as above outlined be, and

the same is hereby recommended and approved; and

BE IT FURTHER RESOLVED, that the City Clerk of The City of San Diego be, and he is hereby authorized and instructed to send a certified copy of this resolution to the railway company and to the State Railroad Commission.

Presented by F.M.LOCKWOOD

Approved as to form by D. L. AULT

Passed and adopted by the said Council of the said City of San Diego, California, this 24th day of September, 1940, by the following vote, to-wit:

YEAS - Councilmen: Simpson, Weggenman, Housh, Fish, Knox, Flowers and Mayor Benbough

NAYS - Councilmen: None ABSENT-Councilmen: None

(SEAL)

ATTEST: P.J.BENBOUGH Mayor of the City of San Diego, California FRED W. SICK City Clerk of the City of San Diego, California By AUGUST M. WADSTROM

Deputy I HEREBY CERTIFY that the above and foregoing resolution was passed by the Council of the said City of San Diego, at the time and by the vote, above stated.

(SEAL)

FRED W. SICK City Clerk of the City of San Diego, California By AUGUST M. WADSTROM

R E S O L U T I O N NO. 72286

BE IT RESOLVED by the Council of the City of San Diego, as follows:

The communication from the Traffic Commission, bearing Document No. 323063, recommending the revocation of the taxi driver permit of Abel Harry Gelb, Admiral Hotel, 4th Avenue and A Street, is hereby referred back to the Traffic Commission, with the suggestion that a hearing be held, based on information presented to the City Council, and that Mr. Gelb be notified of such hearing so that he may present his case to the Commission.

> RESOLUTION NO. 72287 DIRECTING NOTICE OF FILING OF ASSESSMENT AND OF THE TIME AND PLACE OF HEARING THEREOF

RESOLVED, By the Council of The City of San Diego, California: That the City Clerk of said City be, and he is hereby, authorized and directed to give notice of the filing by the City Engineer of said City of his assessment No. 1710 made to cover the costs and expenses of the work done upon The Alley in Block 169, University Heights, in said City, under Resolution of Intention No. 74184, adopted May 28th, 1940, by said Council and also of the time and the place, to be therein fixed by said Clerk, when all persons interested in said work or assessment will be heard by said Council, by posting, mailing and publishing such notice in manner and form required by law, requiring all persons interested therein and feeling aggrieved thereby, to file in writing their appeals therefrom, prior to the day fixed for said hearing. Such notice shall be published twice in the San Diego Union, a newspaper published and circulated daily in said City and hereby designated for that purpose. The first publication of such notice shall be not less than fifteen (15) days before the time fixed for such hearing.

> RESOLUTION OF AWARD NO. 72288 MIDWAY DRIVE LIGHTING DISTRICT NO. 1

RESOLVED, that the Council of the City of San Diego, California, having in open session on the 10th day of September 1940, opened, examined and publicly declared all sealed proposals or bids offered for doing the following work, to-wit:

The furnishing of electric current for the lighting of the ornamental street lights located on MIDWAY DRIVE, between Rosecrans Street and the northwesterly line of Pueblo Lot 240 produced southwesterly to its intersection with the southwesterly line of Midway Drive, in the City of San Diego, California. Such furnishing of electric current shall be for a period of one year from and including October 1, 1940, to-wit: to and including

September 30, 1941. All of said work shall be done strictly in accordance with the plans and specifications contained in the report of the City Engineer of said City, being document entitled, "Engineer's Report and Assessment for Midway Drive Lighting District No. 1," filed July 2, 1940, in the office of the City Clerk of said City.

Said Council hereby rejects all of said proposals or bids, except the next herein mentioned, and hereby awards the contract for said work to the lowest responsible bidder, To: SAN DIEGO GAS & ELECTRIC COMPANY, at the prices specified in its bid for said work, on file in the office of the Clerk of said City of San Diego, to-wit: FOUR HUNDRED

SEVENTY and 40/100 DOLLARS (\$470.40).

And said Council does hereby require and fix the sum of ONE HUNDRED EIGHTEEN DOLLARS (\$118.00) as the penal sum of the undertaking to be given for the faithful performance of the contract for the doing of said work.

The Clerk of said City of San Diego is hereby directed to serve written notice upon the said SAN DIEGO GAS & ELECTRIC COMPANY, the bidder depositing the said lowest responsible bid, that the contract has been awarded to said bidder, for the doing of said work.

AND BE IT FURTHER RESOLVED, that a majority of the members of the Council of said City of San Diego be, and they are, authorized and directed to enter into said contract with∥ said SAN DIEGO GAS & ELECTRIC COMPANY on behalf of said City of San Diego.

Passed and adopted by the said Council of the said City of San Diego, California,

this 24th day of September, 1940, by the following vote, to-wit:

YEAS - Councilmen: Simpson, Weggenman, Housh, Fish, Knox, Flowers and Mayor Benbough

NAYS - Councilmen: None ABSENT-Councilmen: None

(SEAL)

ATTEST: P.J.BENBOUGH

Mayor of the City of San Diego, California FRED W. SICK

City Clerk of the City of San Diego, California

By AUGUST M. WADSTROM Deputy

I HEREBY CERTIFY that the above and foregoing resolution was passed by the Council of the said City of San Diego, at the time and by the vote, above stated.

(SEAL)

FRED W. SICK City Clerk of the City of San Diego, California By AUGUST M. WADSTROM

Deputy

RESOLUTION OF AWARD NO. 72289

ALLEY IN BLOCK 27, RESUBDIVISION OF BLOCKS K AND L, TERALTA. RESOLVED, that the Council of the City of San Diego, California, having in open session on the 17th day of September, 1940, opened, examined and publicly declared all sealed proposals or bids for the following work to be done and improvement to be made in said City, to-wit:

All the street work and improvement described in Resolution of Intention No. 71874 adopted by the Council on July 23, 1940, and on file in the office of the City Clerk of said City for the grading, paving and otherwise improving of the ALLEY IN BLOCK 27, RESUBDIVISION OF BLOCKS K AND L, TERALTA, in the City of San Diego, California, within the limits and as particularly described in said Resolution of Intention.

For a particular description of the work reference is hereby made to said Resolu-

tion of Intention.

The costs and expenses of said work and improvement are to be assessed upon the

district which is more particularly described in said Resolution of Intention.

The said Council determined that serial bonds extending over a period ending nine years from the second day of January next succeeding the fifteenth day of the next October following their date, bearing interest at the rate of six per cent. per annum, shall be issued to represent assessments of twenty-five dollars or more for the expenses of said work and improvement, as provided by the Improvement Act of 1911, and amendments thereto.

For further particulars, reference is hereby made to said Resolution of Intention. Said Council hereby rejects all of said proposals or bids, except the next herein mentioned, and hereby awards the contract for said work or improvement to the lowest, regular responsible bidder, to-wit: To GRIFFITH COMPANY, a corporation, at the prices named in its bid, for said work, on file in the office of the Clerk of said City of San Diego, to-wit

Excavation, per cubic yard, Preparation of subgrade, per square foot, 0.01 Pavement, per square foot 0.13 4" sewer laterals, installed, each, \$20.00 /4" water services, installed, each \$20.00

3/4" water services, installed, caon 4" cast iron water main, with fittings, connections and the plans laid, per lineal appurtenances, as shown on the plans, laid, per lineal foot, \$ 1.10 The City Clerk of said City is hereby directed to cause a notice of this award to be published twice in the San Diego Union, a daily newspaper published and circulated in

said City, and hereby designated for that purpose by said Council. Passed and adopted by the said Council of the said City of San Diego, California,

this 24th day of September, 1940, by the following vote, to-wit: YEAS - Councilmen Simpson, Weggenman, Housh, Fish, Knox, Flowers and Mayor Benbough.

NAYS - Councilmen None ABSENT-Councilmen None

ATTEST: P. J. BENBOUGH Mayor of the City of San Diego, California FRED W. SICK

City Clerk of the City of San Diego, California By AUGUST M. WADSTROM

Deputy I HEREBY CERTIFY that the above and foregoing resolution was passed by the Council of the said City of San Diego, at the time and by the vote, above stated.

(SEAL)

FRED W. SICK City Clerk of the City of San Diego, California By AUGUST M. WADSTROM

Deputy

RESOLUTION NO. 72290 APPOINTING TIME AND PLACE FOR HEARING PROTESTS, AND DIRECTING CLERK TO GIVE NOTICE OF SAID HEARING ADAMS AVENUE LIGHTING

DISTRICT NO. 1 WHEREAS, the City Engineer of the City of San Diego, California, having made and filed on the 20th day of September 1940, with the Clerk of the Council of said City of San Diego, a report, in writing, as required by Resolution of Intention No. 72045, adopted by said Council on the 13th day of August 1940, and on file in the office of the City Clerk of said City, and said Clerk having presented the said report to said Council for consideration and said report appearing in all particulars to be in the form and substance required by law

NOW, THEREFORE,

BE IT RESOLVED, by the Council of the City of San Diego, as follows:

That Tuesday, the 22nd day of October 1940, at 10:00 o'clock in the forenoon of said day, and the Council Chamber on the third floor of the City Hall, in said City of San Diego, be, and the same hereby are, appointed as the time and place for hearing protests in relation to the following proposed improvement, to-wit:

The furnishing of electric current for the lighting of the ornamental street lights located on ADAMS AVENUE, between Boundary Street and 36th Street, in the City of San Diego, California. Such furnishing of electric current shall be for a period of one year from and including August 28, 1940, to-wit, to and including August 27, 1941.

And said Clerk of said Council is hereby directed to cause to be conspicuously posted along all streets and parts of streets and other public places and rights of way owned or held by said City where any work or improvement described in said Resolution of Intention is to be done or made, notices of the passage of said Resolution of Intention and of the filing of said report, in the manner and in the form required by law, and shall also cause a notice similar in substance to be published by two consecutive insertions in The San Diego Union, a daily newspaper published and circulated in the City of San Diego, said newspaper being hereby designated by said Council for that purpose.

And said Clerk is hereby further directed to post and publish the said notice, as above provided, at least ten days before the date set for the hearing of said protests. Passed and adopted by the said Council of the said City of San Diego, California,

this 24th day of September, 1940, by the following vote, to-wit:

YEAS - Councilmen Simpson, Weggenman, Housh, Fish, Knox, Flowers and Mayor Benbough NAYS - Councilmen None

ABSENT-Councilmen None

(SEAL)

ATTEST: P.J.BENBOUGH Mayor of the City of San Diego, California FRED W. SICK City Clerk of the City of San Diego, California By AUGUST M. WADSTROM

I HEREBY CERTIFY that the above and foregoing resolution was passed by the Council of the said City of San Diego, at the time and by the vote, above stated.

(SEAL)

FRED W. SICK City Clerk of the City of San Diego, California By AUGUST M. WADSTROM

RESOLUTION NO. 72291 APPOINTING TIME AND PLACE FOR HEARING PROTESTS, AND DIRECTING CLERK TO GIVE NOTICE OF SAID HEARING EL CAJON BOULEVARD LIGHTING DISTRICT NO. 1

WHEREAS, the City Engineer of the City of San Diego, California, having made and filed on the 16th day of September 1940, with the Clerk of the Council of said City of San Diego, a report, in writing, as required by Resolution of Intention No. 72219, adopted by said Council on the 10th day of September 1940, and on file in the office of the City Clerk of said City, and said Clerk having presented the said report to said Council for consideration, and said report appearing in all particulars to be in the form and substance required by law, NOW, THEREFORE,

BE IT RESOLVED, by the Council of the City of San Diego, as follows: That Tuesday, the 22nd day of October 1940, at 10:00 o'clock in the forenoon of said day, and the Council Chamber on the third floor of the City Hall, in said City of San Diego, be, and the same hereby are, appointed as the time and place for hearing protests in relation to the following proposed improvement, to-wit:

The furnishing of electric current for the lighting of the ornamental street lights located on EL CAJON BOULEVARD, between the west line of Texas Street and the west line of

Fairmount Avenue, in the City of San Diego, California.

Such furnishing of electric current shall be for the period of one year from and

including December 1, 1940, to-wit: to and including November 30, 1941.

And said Clerk of said Council is hereby directed to cause to be conspicuously posted along all streets and parts of streets and other public places and rights of way owned or held by said City where any work or improvement described in said Resolution of Intention is to be done or made, notices of the passage of said Resolution of Intention and of the filing of said report, in the manner and in the form required by law, and shall also cause a notice similar in substance to be published by two consecutive insertions in The San Diego Union, a daily newspaper published and circulated in the City of San Diego, said newspaper being hereby designated by said Council for that purpose.

And said Clerk is hereby further directed to post and publish the said notice, as above provided, at least ten days before the date set for the hearing of said protests. Passed and adopted by the said Council of the said City of San Diego, California,

this 24th day of September, 1940, by the following vote, to-wit:

YEAS - Councilmen: Simpson, Weggenman, Housh, Fish, Knox, Flowers and Mayor Benbough

NAYS - Councilmen: None ABSENT-Councilmen: None

ATTEST: P.J.BENBOUGH Mayor of the City of San Diego, California FRED W. SICK City Clerk of the City of San Diego, California By AUGUST M. WADSTROM

I HEREBY CERTIFY that the above and foregoing resolution was passed by the Council of the said City of San Diego, at the time and by the vote, above stated.

FRED W. SICK City Clerk of the City of San Diego, California By AUGUST M. WADSTROM

RESOLUTION ORDERING WORK, NO. 72292

REMLEY PLACE

RESOLVED, by the Council of the City of San Diego, California, that the public interest and convenience of said City require the work hereinafter described to be done, and the time prescribed during which objections to said work and improvement might be made having expired, and no objection thereto having been made, and said Council hereby finding that no assessment is necessary therefor:

NOW, THEREFORE, the said Council hereby orders the following work to be done in

said city, to-wit:

The closing of all that portion of REMLEY PLACE lying within the boundaries of Lot l, Block D, La Jolla Country Club Heights, according to the Map thereof No. 1975, on file in the office of the County Recorder of San Diego County, California.

And the said portion of said street is hereby closed.

Passed and adopted by the said Council of the said City of San Diego, California, this 24th day of September, 1940, by the following vote, to-wit:

388

YEAS - Councilmen: Simpson, Weggenman, Housh, Fish, Knox, Flowers and Mayor Benbough

NAYS - Councilmen: None

ABSENT-Councilmen: None

(SEAL)

ATTEST: P.J.BENBOUGH

Mayor of the City of San Diego, California

FRED W. SICK

City Clerk of the City of San Diego, California

By AUGUST M. WADSTROM

Deputy

I HEREBY CERTIFY that the above and foregoing resolution was passed by the Council of the said City of San Diego, at the time and by the vote, above stated.

FRED W. SICK

City Clerk of the City of San Diego, California (SEAL) By AUGUST M. WADSTROM

Deputy

RESOLUTION NO. 72293

APPROVING ENGINEER'S REPORT AND FIXING TIME AND PLACE FOR

HEARING THEREON - PORTION OF FLORENCE STREET.

WHEREAS, the City Engineer of The City of San Diego, California, having made and filed on the 6th day of September, 1940, with the Clerk of the Council of said City of San Diego, a report in writing, on the proposed improvement of FLORENCE STREET, between the east line of 37th Street and the west line of 38th Street, in the City of San Diego, California, in conformity with the provisions of the Special Assessment, Investigation, Limitation and Majority Protest Act of 1931; and

> WHEREAS, this Council has duly considered said report; NOW, THEREFORE, BE IT RESOLVED, By the Council of The City of San Diego, as follows: That said report of the City Engineer be, and the same is hereby approved by this

Council. BE IT FURTHER RESOLVED, that Tuesday, the 29th day of October, 1940, at 10:00 o'clock in the forenoon of said day and the Council Chamber on the third floor of the City Hall, in said City of San Diego, be, and the same hereby are appointed as the time and place for hearing on said report; that it be, and it is hereby ordered that such hearing shall be held before the Council of said City; and that the City Clerk of said City be, and he is hereby authorized and directed to mail notice, with postage thereon prepaid, to each person to whom land in the proposed assessment district is assessed on the last equalized assessment County assessment roll, at his address as shown on said roll, and to any person, whether owner in fee or having a lien upon or legal or equitable interest in any land within the proposed district, who has filed his name and address and a designation of the lands in which he is interested with said Clerk; said notice to be mailed at least thirty (30) days prior to the date of said hearing.

Passed and adopted by the said Council of the said City of San Diego, California,

this 24th day of September 1940 by the following vote, to-wit:

YEAS - Councilmen: Simpson, Weggenman, Housh, Fish, Knox, Flowers and Mayor Benbough

NAYS - Councilmen: None ABSENT-Councilmen: None

(SEAL)

ATTEST: P. J. BENBOUGH Mayor of the City of San Diego, California FRED W. SICK City Clerk of the City of San Diego, California

By AUGUST M. WADSTROM Deputy

I HEREBY CERTIFY that the above and foregoing resolution was passed by the Council of the said City of San Diego, at the time and by the vote, above stated. FRED W. SICK

(SEAL)

City Clerk of the City of San Diego, California By AUGUST M. WADSTROM

Deputy

RESOLUTION NO. 72294 APPROVING ENGINEER'S REPORT AND FIXING TIME AND PLACE FOR HEARING THEREON-PORTION OF IVY STREET.

WHEREAS, the City Engineer of The City of San Diego, California, having made and filed on the 16th day of September, 1940, with the Clerk of the Council of said City of San Diego, a report in writing, on the proposed improvement of IVY STREET, between the west line of Bancroft Street and the west line of 33rd Street, in the City of San Diego, California, in conformity with the provisions of the Special Assessment, Investigation, Limitation and Majority Protest Act of 1931; and

WHEREAS, this Council has duly considered said report; NOW, THEREFORE, BE IT RESOLVED, By the Council of The City of San Diego, as follows: That said report of the City Engineer be, and the same is hereby approved by this

Council. BE IT FURTHER RESOLVED, that Tuesday, the 29th day of October, 1940, at 10:00 o'clock in the forenoon of said day and the Council Chamber on the third floor of the City Hall, in said City of San Diego, be, and the same hereby are appointed as the time and place for hearing on said report; that it be, and it is hereby ordered that such hearing shall be held before the Council of said City; and that the City Clerk of said City be, and he is hereby authorized and directed to mail notice, with postage thereon prepaid, to each person to whom land in the proposed assessment district is assessed on the last equalized assessment County assessment roll, at his address as shown on said roll, and to any person, whether owner in fee or having a lien upon or legal or equitable interest in any land within the proposed district, who has filed his name and address and a designation of the lands in which he is interested with said Clerk; said notice to be mailed at least thirty (30) days prior to the date of said hearing.

Passed and adopted by the said Council of the said City of San Diego, California,

this 24th day of September, 1940, by the following vote, to-wit: YEAS - Councilmen: Simpson, Weggenman, Housh, Fish, Knox, Flowers and Mayor Benbough

NAYS - Councilmen: None ABSENT-Councilmen: None

(SEAL)

ATTEST: P. J. BENBOUGH Mayor of the City of San Diego, California FRED W. SICK

City Clerk of the City of San Diego, California
By AUGUST M. WADSTROM

Deputy

I HEREBY CERTIFY that the above and foregoing resolution was passed by the Council of the said City of San Diego, at the time and by the vote, above stated.

(SEAL)

FRED W. SICK
City Clerk of the City of San Diego, California
By AUGUST M. WADSTROM

Deputy

RESOLUTION OF INTENTION NO. 72295
HAMPTON COURT, VALLE COURT, HOLLY COURT, MARTIN COURT, GREELY COURT
AND A PORTION OF 29th STREET.

BE IT RESOLVED, by the Council of The City of San Diego, that the public interest and convenience of said City require the closing up of portions of the streets hereinafter mentioned; and

BE IT FURTHER RESOLVED, that it is the intention of said Council to order the closing of those portions of HAMPTON COURT, VALLE COURT, HOLLY COURT, MARTIN COURT, GREELY COURT, and portions of 29TH STREET, described as follows:

HAMPTON COURT, between the west line of 30th Street and the southerly prolongation of the west line of Lot A, Block A, La Binda Park, according to Map thereof No. 1538, on

file in the office of the County Recorder of San Diego County, California;

VALLE COURT, between the west line of 30th Street and the southerly prolongation

of the west line of Lot N, Block 4, said La Binda Park;

HOLLY COURT, between the west line of 30th Street and the southerly prolongation of the west line of Lot P, Block 5, said La Binda Park;

MARTIN COURT, between the west line of 30th Street and the southerly prolongation of the west line of Lot P, Block 7, said La Binda Park;

GREELY COURT, between the west line of 30th Street and the southerly prolongation of the west line of Lot P, Block 9, said La Binda Park;

Any portions of 29TH STREET, lying within the above described limits of said

Hampton Court, Valle Court, Holly Court, Martin Court and Greely Court; and

29TH STREET, between a line parallel to and distant 500.00 feet southerly from the south line of Ocean View Boulevard and the south line of Greely Court, including any portion of Holly Court, Martin Court and Greely Court lying within the above described limits of said 29th Street.

That it is not deemed necessary that any land be taken therefor.

That the exterior boundaries of the district of lands in said City to be affected by said work and improvement, and to be assessed to pay the damages, costs and expenses

thereof, are described as follows:

Beginning at the intersection of the south line of Ocean View Boulevard with the east line of 29th Street; thence south along the east line of 29th Street to an intersection with a line parallel to and distant 103.50 feet north of the north line of Holly Court; thence westerly along said parallel line to an intersection with a line parallel to and distant 145.24 feet west of the west line of 29th Street; thence southerly along the last described parallel line to an intersection with a line parallel to and distant 103.50 feet southerly from the south line of Greely Court; thence easterly along the last described parallel line to the west line of 30th Street; thence northerly along the west line of 30th Street to the south line of Ocean View Boulevard; thence westerly along the south line of Ocean View Boulevard to the point of beginning; excepting therefrom all public streets, roads, alleys, avenues and highways.

That the San Diego Union, a daily newspaper published and circulated, and of general circulation, in the said City of San Diego, be, and it is hereby designated as the newspaper in which the City Manager and Director of Public Works of said City shall cause to be published, in the manner and form required by law, notice of the passage of this Resolution of Intention, and the said City Manager and Director of Public Works is hereby directed to cause notices of the passage of this resolution to be posted in the manner and form required by law, and to cause a notice similar in substance to be published in said news-

paper for a period of ten days in the manner required by law.

Passed and adopted by the said Council of the said City of San Diego, California, this 24th day of September, 1940, by the following vote, to-wit:

YEAS - Councilmen: Simpson, Weggenman, Housh, Fish, Knox, Flowers and Mayor Benbough

NAYS - Councilmen: None ABSENT-Councilmen: None

(SEAL)

ATTEST: P. J. BENBOUGH
Mayor of the City of San Diego, California
FRED W. SICK
City Clerk of the City of San Diego, California
By AUGUST M. WADSTROM

Deputy
I HEREBY CERTIFY that the above and foregoing resolution was passed by the Council of the said City of San Diego, at the time and by the vote, above stated.

(SEAL)

City Clerk of the City of San Diego, California
By AUGUST M. WADSTROM

Deputy

RESOLUTION OF INTENTION NO. 72296 Alley in Block 4, La Mesa Colony.

BE IT RESOLVED By the Council of The City of San Diego, that the public interest and convenience of said City require the closing up of the street hereinafter mentioned; and BE IT FURTHER RESOLVED, that it is the intention of said Council to order the closing of the ALLEY IN BLOCK 4, LA MESA COLONY, according to the map thereof No. 346, filed for record in the office of the County Recorder of San Diego County, California, between the east line of 68th Street, as it now exists, and the west line of 69th Street, as it now exists.

That it is not deemed necessary that any land be taken therefor.

That the exterior boundaries of the district of lands in said City to be affected by said work and improvement, and to be assessed to pay the damages, costs and expenses thereof, are described as follows: Beginning at the intersection of the south line of Saranac Street with the east line of 68th Street; thence easterly along the south line of Saranac Street to the west line of 69th Street; thence southerly along the west line of 69th Street to the north line of Mohawk Street; thence westerly along the north line of Mohawk Street to the easterly line of 68th Street; thence northerly along the east line of 68th Street to the point of beginning; excepting therefrom all public streets, roads, alleys, avenues and highways.

That the SAN DIEGO UNION, a daily newspaper published and circulated, and of general circulation, in the said City of San Diego, be, and it is hereby designated as the newspaper in which the City Manager and Director of Public Works of said City shall cause to be published, in the manner and form required by law, notice of the passage of this Resolution

of Intention, and the said City Manager and Director of Public Works is hereby directed to cause notices of the passage of this resolution to be posted in the manner and form required by law, and to cause a notice similar in substance to be published in said newspaper for a period of ten days in the manner required by law.

Passed and adopted by the said Council of the said City of San Diego, California,

this 24th day of September, 1940, by the following vote, to-wit:

YEAS - Councilmen: Simpson, Weggenman, Housh, Fish, Knox, Flowers and Mayor Benbough

NAYS - Councilmen: None

ABSENT-Councilmen: None

(SEAL) ATTEST: P. Mayor of the City of Sa

ATTEST: P. J. BENBOUGH
Mayor of the City of San Diego, California
FRED W. SICK

City Clerk of the City of San Diego, California
By AUGUST M. WADSTROM

Deputy
I HEREBY CERTIFY that the above and foregoing resolution was passed by the Council of the said City of San Diego, at the time and by the vote, above stated.

(SEAL)

FRED W. SICK
City Clerk of the City of San Diego, California
By AUGUST M. WADSTROM

Per 8 hour day Ber hour

Deputy

RESOLUTION NO. 72297 Alley in Block A, Altadena

WHEREAS, the Council of The City of San Diego proposes to adopt a resolution of intention under the Improvement Act of 1911, Stat. 1911, p. 730, and amendments thereto, for the grading, paving and otherwise improving of the ALLEY IN BLOCK A, ALTADENA, between the north line of Thorn Street and the south line of Upas Street, in the City of San Diego, California; and

WHEREAS, the Council of The City of San Diego, pursuant to the authority vested in them by the provisions of the Improvement Act of 1911, and amendments thereto, will invite sealed proposals or bids for doing all of the work hereinbefore described, within said above

described limits; NOW, THEREFORE,

BE IT RESOLVED, By the Council of The City of San Diego, as follows:

That in connection with said work and in accordance with the provisions of Art.

XII of the Charter of The City of San Diego, this Council does hereby ascertain and declare that the prevailing rate of per diem wages paid by private employers in the City of San Diego for the same quality of service for a day of eight (8) hours for each craft, laborer, type of workman or mechanic needed to execute said work is as follows:

A	# E 00	e 0 60E
Asphalt raker	\$ 5.00	\$ 0.625
Asphalt spreader	5.00	0.625
Auto mechanic	6.00	0.75
Backfill machine operator	6.00	0.75
Blacksmith	6.00	0.75
Blademan	6.00	0.75
Bricklayer	12.00	1.50_
Bricklayer tender	700	0.875
Bulldozer operator	6.00	0.75
Bulldozer operator over 50 HP	10.00	1.25
Carpenter	8.00	1.00
Caulker	6.00	0.75
Cement finisher	10.00	1.25
Clerk	6.00	0.75
Compressor operator	10.00	1.25
Concrete mixerman	7.00	0.875
Concrete spreader	5.00	0.625
Concrete tamper	5.00	0.625
Crane operator	9.00	1.125
Driller	7.00	0.875
Drill sharpener	6.00	0.75
Electrician	10.00	1.25
Engineer, hoisting	10.00	1.25
Engineer, asphalt plant	10.00	1.25
Finish machine operator	6.00	0.75
Form setter	6.00	0.75
Jackhammer man	7.00	0.875
Kettleman, asphalt or lead	6.00	0.75
Laborer, common	5.00	0.625
Materialman	6.00	0.75
Pipelayer	6.00	0.75
Plumber	10.00	1.25
Powderman	6.00	0.75
Pumpman	6.00	0.75
Reinforcing steel worker	10.00	1.25
Road grader operator	6.00	0.75
Roller operator	10.00	1.25
Shovel operator, 1 yard and over	10.00	1.25
Shovel operator, less than 1 yard	8.00	1.00
Shovel fireman and watchman	7.00	0.875
Shovel oiler	6.00	0.75
Teamster	5.00	0.625
Tractor operator, over 50 HP	10.00	1.25
Tractor Operator, 50 HP and under	6.00	0.75
Time keeper	6.00	0.75
Trenching machine operator	10.00	1.25
Truck driver, 15,500 lbs and under	5.44	0.68
Truck driver, over 15,500 lbs	6.00	0.75
Watchman	5.00	0.625
Welder	11.00	1.375
Skilled labor not above listed	8.00	1.00
Legal holidays, including Sundays and		
work a five day week, and other overtim		

work a five day week, and other overtime when permitted by law, to be paid for at the rate of time and one half.

The foregoing schedule of prevailing rates of per diem wages and rates for overtime and legal holidays, is based, unless otherwise specified, upon a working day of eight hours. In the event that laborers, workmen and mechanics are employed less than eight hours per day, or other basis specified, the per diem wages shall be deemed to be that fraction of the foregoing rates that the number of hours of employment bears to eight hours, or other basis specified.

Passed and adopted by the said Council of the said City of San Diego, California, this 24th day of September, 1940, by the following vote, to-wit:

YEAS - Councilmen: Simpson, Weggenman, Housh, Fish, Knox, Flowers and Mayor Benbough

NAYS - Councilmen: None ABSENT-Councilmen: None

(SEAL)

ATTEST: P. J. BENBOUGH Mayor of the City of San Diego, California FRED W. SICK

City Clerk of the City of San Diego, California By AUGUST M. WADSTROM

Deputy

Per hour

I HEREBY CERTIFY that the above and foregoing resolution was passed by the Council of the said City of San Diego, at the time and by the vote, above stated.

(SEAL)

FRED W. SICK City Clerk of the City of San Diego, California By AUGUST M. WADSTROM

Deputy

RESOLUTION NO. 72298

Portions of Monroe Avenue and Ohio Street.

WHEREAS, the Council of The City of San Diego proposes to adopt a resolution of intention under the Improvement Act of 1911, Stat. 1911, p. 730, and amendments thereto, for the grading, paving and otherwise improving of MONROE AVENUE, between the east line of 30th Street and the west line of Ohio Street; and OHIO STREET, between the south line of Madison Avenue and the westerly prolongation of the south line of Tract 3, Partition Map of the East Half of Pueblo Lot G, in the City of San Diego, California; and

WHEREAS, the Council of The City of San Diego, pursuant to the authority vested in them by the provisions of the Improvement Act of 1911, and amendments thereto, will invite sealed proposals or bids for doing all of the work hereinbefore described, within said above

described limits: NOW, THEREFORE,

workman or mechanic needed to execute said work is as follows:

BE IT RESOLVED, By the Council of The City of San Diego, as follows: That in connection with said work and in accordance with the provisions of Art.XII of the Charter of The City of San Diego, this Council does hereby ascertain and declare that the prevailing rate of per diem wages paid by private employers in the City of San Diego for the same quality of service for a day of eight (8) hours for each craft, laborer, type of

Per 8 hour day

A 1 - 7 to 1	rer o nour day	A COL
Asphalt raker	\$ 5.00	\$0.625
Asphalt spreader	5.00	0.625
Auto mechanic	6.00	0.75
Backfill machine operator	6.00	0.75
Blacksmith	6.00	0.75
Blademan	6.00	0.75
Bricklayer	12.00	. 1.50
Bricklayer tender	7.00	0.875
Bulldozer operator	6.00	0.75
Bulldozer operator over 50 HP	10.00	1.25
Carpenter	8.00	1.00
Caulker	6.00	0.75
Cement finisher	10.00	1.25
Clerk	6.00	0.75
Compressor operator	10.00	1.25
Concrete mixerman	7.00	0.875
Concrete spreader	5.00	0.625
Concrete tamper	5.00	0.625
Crane operator	9.00	1.125
Driller	7.00	0.875
Drill sharpener	6.00	0.75
Electrician	10.00	1.25
Engineer, hoisting	10.00	1.25
Engineer, asphalt plant	10.00	1.25
	6.00	0.75
Finish machine operator		
Form setter	6.00	0.75
Jackhammer man	7.00	0.875
Kettleman, asphalt or lead	6.00	0.75
Laborer, common	5.00	0.625
Materialman	6.00	0.75
Pipelayer	6.00	0.75
Plumber	10.00	1.25
Powderman	6.00	0.75
Pumpman	6.00	075
Reinforcing steel worker	10.00	1.25
Road grader operator	6.00	0.75
Roller operator	10.00	1.25
Shovel operator, 1 yard and over	10.00	1.25
Shovel operator, less than 1 yard	8.00	1.00
Shovel fireman and watchman	7.00	0.875
Shovel oiler	6.00	0.75
Teamster	5.00	0.625
Tractor operator, over 50 HP	10.00	1.25
Tractor operator, 50 HP and under	6.00	0.75
Timekeeper	6.00	0.75
Trenching machine operator	10.00	1.25
Truck driver, 15,500 lbs and under	5.44	0.68
Truck driver, over 15,500 lbs	6.00	0.75
Watchman	5.00	0.625
Welder	11.00	1.375
Skilled labor not above listed	8.00	1.00
Legal holidays, including Sundays an		
work a five day week, and other overti	me when permitted	by law, to

be paid for at the rate of time and one half.

The foregoing schedule of prevailing rates of per diem wages and rates for overtime and legal holidays, is based, unless otherwise specified, upon a working day of eight In the event that laborers, workmen and mechanics are employed less than eight hours hours.

per day, or other basis specified, the per diem wages shall be deemed to be that fraction of the foregoing rates that the number of hours of employment bears to eight hours, or other basis specified.

Passed and adopted by the said Council of the said City of San Diego, California,

this 24th day of September, 1940, by the following vote, to-wit:

YEAS - Councilmen: Simpson, Weggenman, Housh, Fish, Knox, Flowers and Mayor Benbough

NAYS - Councilmen: None ABSENT-Councilmen: None

(SEAL)

ATTEST: P. J. BENBOUGH Mayor of the City of San Diego, California

FRED W. SICK

City Clerk of the City of San Diego, California

By AUGUST M. WADSTROM

Deputy I HEREBY CERTIFY that the above and foregoing resolution was passed by the Council of the said City of San Diego, at the time and by the vote, above stated.

(SEAL)

FRED W. SICK City Clerk of the City of San Diego, California By AUGUST M. WADSTROM

Deputy

RESOLUTION NO. 72299

BE IT RESOLVED By the Council of The City of San Diego, as follows: Suspension of the provisions of Sections 3(E)5 and 3(J)6 of the Subdivision Ordinance, No. 1025 (New Series), is hereby granted on a proposed subdivision to be known as "Vista Bonita", to permit:

(a) Waiver of requirement of a twenty (20) foot alley in rear of the lots. (b) Lots fronting on Forty-seventh Street to have a depth of less than one hundred twenty-five (125) feet.

Approved as to form by HARRY S. CLARK

Passed and adopted by the said Council of the said City of San Diego, California, this 24th day of September, 1940, by the following vote, to-wit:

YEAS - Councilmen: Simpson, Weggenman, Housh, Fish, Knox, Flowers and Mayor Benbough

NAYS - Councilmen: None ABSENT-Councilmen: None

(SEAL)

ATTEST: P. J. BENBOUGH

Mayor of the City of San Diego, California

FRED W. SICK City Clerk of the City of San Diego, California

By AUGUST M. WADSTROM

Deputy I HEREBY CERTIFY that the above and foregoing resolution was passed by the Council of the said City of San Diego, at the time and by the vote, above stated.

(SEAL)

FRED W. SICK City Clerk of the City of San Diego, California By AUGUST M. WADSTROM

Deputy

RESOLUTION NO. 72300

BE IT RESOLVED By the Council of The City of San Diego, as follows: That the tentative map of a proposed subdivision to be known as "Vista Bonita" is hereby approved, subject to the following conditions:

(1) Grading of streets, installation of water and sewer mains, as recommended by

the City Engineer and the Health Department. (2) Dedication of portions of the property for Ocean View Boulevard and Forty-

seventh Street, in conformity with the Major Street Plan, as shown on the map. (3) Providing of the twelve (12) foot easement, as shown on the tentative map,

through Blocks 1 and 2. Approved as to form by HARRY S. CLARK

Passed and adopted by the said Council of the said City of San Diego, California, this 24th day of September, 1940, by the following vote, to-wit: YEAS - Councilmen: Simpson, Weggenman, Housh, Fish, Knox, Flowers and Mayor Benbough

NAYS - Councilmen: None ABSENT-Councilmen: None

(SEAL)

ATTEST: P. J. BENBOUGH Mayor of the City of San Diego, California FRED W. SICK

City Clerk of the City of San Diego, California By AUGUST M. WADSTROM

Deputy

I HEREBY CERTIFY that the above and foregoing resolution was passed by the Council of the said City of San Diego, at the time and by the vote, above stated.

(SEAL)

FRED W. SICK City Clerk of the City of San Diego, California By AUGUST M. WADSTROM

Deputy

 $\,$ R E S O L U T I O N NO. 72301 BE IT RESOLVED By the Council of The City of San Diego, as follows: That the terms and conditions of that certain revocable permit from the United States of America granting to The City of San Diego permission to construct and maintain a right of way 200 feet in width through the Naval Training Station and Marine Corps Base, at San Diego, in the approximate location shown on photostatic copy of P.W.O. drawing No.

ND11/N1-13(13), attached to said permit, be, and the same are hereby accepted.

BE IT FURTHER RESOLVED that the Mayor and City Clerk be, and they are hereby authorized and empowered to execute on behalf of The City of San Diego the acceptance form

attached to said permit.

Approved as to form by H. B. DANIEL Passed and adopted by the said Council of the said City of San Diego, California, this 24th day of September, 1940 by the following vote, to-wit:
YEAS - Councilmen: Simpson, Weggenman, Housh, Fish, Knox, Flowers and Mayor Benbough

NAYS - Councilmen: None ABSENT-Councilmen: None

ATTEST: P. J. BENBOUGH Mayor of the City of San Diego, California

(SEAL)

FRED W. SICK

City Clerk of the City of San Diego, California
By AUGUST M. WADSTROM

Deputy

I HEREBY CERTIFY that the above and foregoing resolution was passed by the Council of the said City of San Diego, at the time and by the vote, above stated.

(SEAL)

FRED W. SICK
City Clerk of the City of San Diego, California
By AUGUST M. WADSTROM

Deputy

RESOLUTION NO. 72302

BE IT RESOLVED by the Council of the City of San Diego, as follows:

That the deed of Vernon R. Dennis and Linna B. Dennis, executed in favor of The City of San Diego, bearing date August 30, 1940, conveying to said City an easement and right of way for sewer purposes through, along and across a portion of the southeast quarter of the northwest quarter of Pueblo Lot 1167 of the Pueblo lands of San Diego, according to the map thereof made by James Pascoe in the year 1870, a copy of which map is filed as Miscellaneous Map No. 36 in the office of the County Recorder of San Diego County, California, be, and the same is hereby accepted on the conditions therein expressed;

And the City Clerk of said City is hereby authorized and directed to file the said deed of record in the office of the County Recorder of San Diego County, California, together

with a certified copy of this resolution.

RESOLUTION NO. 72303

BE IT RESOLVED by the Council of the City of San Diego, as follows:
That the deed of Harry C. Van Buren and Mabel E. Van Buren, executed in favor of
The City of San Diego, bearing date March 27, 1940, conveying to said City an easement and
right of way for sewer purposes through, along and across the north 40 feet of Lot 522, in
Talmadge Park Unit Three, according to the Map thereof No. 1900, filed for record in the
office of the County Recorder of San Diego County, California, be, and the same is hereby
accepted on the conditions therein expressed;

And the City Clerk of said City is hereby authorized and directed to file the said deed of record in the office of the County Recorder of San Diego County, California, together

with a certified copy of this resolution.

I HEREBY CERTIFY that the above and foregoing is a full, true and correct copy of Resolutions Nos. 72275 to 72303 inclusive of the Resolutions of the City of San Diego, California, as passed and adopted by the Council of said City on the 24th day of September, 1940.

FRED W. SICK City Clerk of the City of San Diego, California

By Kelen in Willia Deputy

RESOLUTION NO. 72304 Pacific Highway Lighting District

No. 1

BE IT RESOLVED by the Council of the City of San Diego, as follows:

That the proposed assessment of the total amount of the costs and expenses of the work or improvement of furnishing electric current for the lighting of PACIFIC HIGHWAY, between the northerly line of Broadway and the southerly line of Harasthy Street, in the City of San Diego, California, made and filed with the Clerk of said Council by the City Engineer of said City of San Diego, and which said proposed assessment is contained in the document entitled, "Engineer's Report and Assessment for Pacific Highway Lighting District No. 1," filed in the office of said City Clerk August 26, 1940, be, and the same is hereby confirmed BE IT FURTHER RESOLVED, that the report of said City Engineer, heretofore made and filed with the Clerk of said Council, being contained in said document hereinabove referred

to, be, and the same is hereby adopted as a whole.

RESOLUTION NO. 72305

BE IT RESOLVED by the Council of the City of San Diego, as follows:

The petition of Tony Covina for license to conduct public dance on premises where intoxicating liquor is sold, at 4693 University Avenue, is hereby referred to a conference consisting of the Mayor and members of the City Council, the Chief of Police and Social Welfare Director.

Mr. Jean D. Ratelle, 3180 University Avenue, telephone J-0720 is to be notified of the time and place of the conference so that he may attend, representing the petitioner.

RESOLUTION NO. 72306

BE IT RESOLVED by the Council of the City of San Diego, as follows:

Permission is hereby granted to Union Title Insurance and Trust Company, to erect a single-family residence on Lot 9 Yacht Club Terrace, with a side yard of 5 feet, a rear yard of 10 feet and a lot coverage of 40 per cent.

Variance to the restrictions of Section 8a of Ordinance No. 8924, as amended, be

and it is hereby granted on the property mentioned above.

RESOLVED by the Council of the City of San Diego, as follows:

Permission is hereby granted to Jessie B. Sweet, 1744 - 2nd Avenue, to remodel a cottage on the north 33.33 feet of the east 90 ft of Lot 24 Block 7 Cleveland Heights, with a side yard of 3 feet, a rear yard of 6-1/2 feet and a lot coverage of 50 per cent.

Variance to the restrictions of Section 8a of Ordinance No. 8924, as amended, be and it is hereby granted on the property mentioned above.

RESOLUTION NO 72308

RESOLUTION NO. 72308
BE IT RESOLVED by the Council of the City of San Diego, as follows:
Permission is hereby granted to Rudolph Grah and Margo E. Miller to erect a residence on Lots 1-3 Block D Montelair, not closer to the property/line on Boundary Street than O feet.

The provisions of Setback Ordinance No. 12321 be and they are hereby suspended on the property mentioned above.

RESOLUTION NO. 72309
BE IT RESOLVED by the Council of the City of San Diego, as follows:
Permission is hereby granted to M. M. Brown, by Estella Cardozo, to erect a residence on Lots 1-2 Blobk 65 Roseville, on the existing foundation, not closer to the property line on Garrison Street than 9 feet.

The provisions of setback ordinance No. 12321 be, and they are hereby suspended in so far as they relate to the property mentioned above.

R E S O L U T I O N NO. 72310 BE IT RESOLVED by the Council of the City of San Diego, as follows: Permission is hereby granted to John W. and Thelma B. Percival to erect pump island and pumps in connection with a service station, on Lots 1 & 2 (Ex. Ry. R/W) Block 251 Middletown, not closer to the property line on Pacific Highway than 12.5 feet. The provisions of Setback Ordinance No. 401 New Series, be and they are hereby suspended on the property mentioned above.

RESOLUTION NO. 72311

BE IT RESOLVED by the Council of the City of San Diego, as follows: Permission is hereby granted to Mary A. Riling, 1702 West Washington Street, to remodel the triplex dwelling on Lots 7, 8, 9, 10 Block 87 Middletown Addition, by the addition of a new entrance on the front.

Variance to the restrictions of Ordinance No. 12990 be and it is hereby granted

on the property mentioned above.

RESOLUTION NO. 72312

BE IT RESOLVED by the Council of the City of San Diego, as follows: Permission is hereby granted to Grace W. Pease, 3221 Lucinda Street, Box 464 Point Loma Station, to erect two residences and garages on Lots 15 & 16 Block 3 Golden Park; one residence to be located on the corner lot, 80' x 100', one residence to be located on the interior lot, 60' x 100'.

> This permit is granted on the following conditions: (1) That no garage be built on the northerly 80 feet of Lot 15 closer to Lot 14,

than 20 feet. (2) That the Planning Commission pass upon the exterior design of the building, prior to the issuance of a building permit.

Variance to the restrictions of Ordinance No. 32 New Series, be and it is hereby granted on the property mentioned above.

R E S O L U T I O N NO. 72313

BE IT RESOLVED by the Council of the City of San Diego, as follows: The petition of H. F. Harrington, 5045 - 67th Street, for variance to the restrictions of Ordinance No. 13558 on Lot B La Mesa Colony, for erecting and operating a commercial chicken range with 2,000 chickens, be and it is hereby denied.

RESOLUTION NO. 72314

BE IT RESOLVED by the Council of the City of San Diego, as follows: Permission is hereby granted to Bekins Van & Storage Co., 1202 Kettner Boulevard, to erect and operate a storage warehouse and canopy for merchandise and household goods on the South 53.65 feet of the North 153.65 feet, and the West 79.67 feet of the North 100 feet of Lot 2 Block J Teralta.

Variance to the restrictions of Ordinance No. 12989 be and it is hereby granted

on the property mentioned above.

RESOLUTION NO. 72315

BE IT RESOLVED by the Council of the City of San Diego, as follows: The petition of Reuther Equipment & Paint Co., et al, for enactment of an ordinance requiring that installation, repairing, adjustment and testing of gasoline meter pumps and connecting piping shall be done only by competent workmen having qualifications established by examination, be and it is hereby referred to the City Attorney for a report on the present regulations.

RESOLUTION NO. 72316

BE IT RESOLVED by the Council of the City of San Diego, as follows: The City Attorney is hereby authorized and directed to prepare and present to Council an ordinance changing the name of Outlook Drive in La Jolla to Rhoda Drive.

R E S O L U T I O N NO. 72317 BE IT RESOLVED by the Council of the City of San Diego, as follows: Permission is hereby granted to Cole Brothers Circus, by W. J. Lester, Agent, to erect and operate a tent, with a seating capacity of approximately 4000, using their own electrical wiring and equipment, at the foot of Market Street, on October 19 and 20, 1940, providing the circus is safely operated and properly equipped; subject to inspection and approval before being opened to the public.

RESOLUTION OF AWARD NO. 72318

Siesta Drive, Madison Avenue and Cajon Way
RESOLVED, that the Council of the City of San Diego, California, having in open
session on the 24th day of September, 1940, opened, examined and publicly declared all sealed proposals or bids for the following work to be done and improvement to be made in said City, to-wit:

All the street work and improvement described in Resolution of Intention No.71938. adopted by the Council on July 30, 1940, and on file in the office of the City Clerk of said City for the grading, paving and otherwise improving of SIESTA DRIVE, MADISON AVENUE and CAJON WAY, in the City of San Diego, California, within the limits and as particularly described in said Resolution of Intention.

For a particular description of the work reference is hereby made to said Resolu-

tion of Intention.

The costs and expenses of said work and improvement are to be assessed upon the district which is more particularly described 1n said Resolution of Intention.

The said Council determined that serial bonds extending over a period ending nine years from the second day of January next succeeding the fifteenth day of the next October following their date, bearing interest at the rate of six per cent. per annum, shall be issued to represent assessments of twenty-five dollars or more for the expenses of said work and improvement, as provided by the Improvement Act of 1911, and amendments thereto.

For further particulars, reference is hereby made to said Resolution of Intention. Said Council hereby rejects all of said proposals or bids, except the next herein mentioned, and hereby awards the contract for said work or improvement to the lowest, regular responsible bidder, to-wit: To GRIFFITH COMPANY, a corporation, at the prices named in its bid, for said work, on file in the office of the Clerk of said City of San Diego, to-witk

Excavation, per cubic yard, Embankment, per cubic yard, Preparation of subgrade, per square foot 0.01 Pavement, per square foot, 0.117 4" sewer laterals, installed, each 345.00 3/4" water services, installed, each

The City Clerk of said City is hereby directed to cause a notice of this award to be published twice in the San Diego Union, a daily newspaper published and circulated in

said City, and hereby designated for that purpose by said Council.

Passed and adopted by the said Council of the said City of San Diego, California,

this 1st day of October, 1940, by the following vote, to-wit: YEAS - Councilmen: Simpson, Weggenman, Housh, Fish, Knox, Flowers and Mayor Benbough

NAYS - Councilmen: None ABSENT-Councilmen: None

(SEAL)

ATTEST: P. J. BENBOUGH Mayor of the City of San Diego, California FRED W. SICK

City Clerk of the City of San Diego, California By AUGUST M. WADSTROM

I HEREBY CERTIFY that the above and foregoing resolution was passed by the Council of the said City of San Diego, at the time and by the vote, above stated.

(SEAL)

FRED W. SICK City Clerk of the City of San Diego, California By AUGUST M. WADSTROM

Deputy

RESOLUTION NO. 72319

BE IT RESOLVED by the Council of the City of San Diego, as follows: The communication from the Mission Beach Chamber of Commerce, by Sam L. Crocker, President, bearing Document No. 323049, and communication under date of September 25, 1940 signed by B. D. Phelps, Assistant City Engineer, approved by City Manager F. A. Rhodes, be and they are hereby referred to the City Attorney and City Engineer for further study on the matter of possible construction of a seawall from its present southern end in Mission Beach to the Ocean Beach Bridge, and for the purpose of establishing the location for such a seawall extension.

RESOLUTION NO. 72320

BE IT RESOLVED by the Council of the City of San Diego, as follows: Mayor P. J. Benbough is hereby authorized and requested to set a conference to be attended by the Mayor and members of the City Council and a committee, not to exceed three members of the Veterans of Foreign Wars and a committee, not to exceed three members of the Zoological Society of San Diego, relative to the occupancy of the O'Rourke Building located in the zoo grounds in Balboa Park now occupied by the Veterans of Foreign Wars, as requested in a communication from Harry M. Wegeforth, M.D., President of the Zoological Society of San Diego, bearing Document No. 323359.

R E S O L U T I O N NO. 72321 BE IT RESOLVED by the Council of the City of San Diego, as follows: The petition for the closing of a portion of Coast Boulevard South, and the acquisition of a portion of Lot 25, Block 16, La Jolla Park for the widening of Prospect Street, as petitioned for under Document No. 323360, and in accordance with plat attached thereto,

be and it is hereby granted. The City Engineer is directed to furnish a description of the district of lands to be affected and benefited by, and to be assessed to pay the costs, damages and expenses thereof.

R E S O L U T I O N NO. 72322

BE IT RESOLVED by the Council of the City of San Diego, as follows: Mayor P. J. Benbough is hereby authorized and requested to call a confernece regarding proposed development of Water Street and Pacific Highway in the vicinity of the Marine Corps Base, to be attended by the Mayor, members of the Council, W. P. Upshur, Major General U. S. Marine Corps, the City Planning Engineer and others interested in said develop

RESOLUTION NO. 72323 BE IT RESOLVED by the Council of the City of San Diego, as follows: The license of George H. Francis, to drive a taxicab, (taxicab driver's license #79) be and it is hereby revoked.

RESOLUTION NO. 72324 BE IT RESOLVED by the Council of the City of San Diego, as follows: The license of Horace B. Carlisle, to drive a taxicab (taxicab driver's license #156) be and it is hereby revoked.

RESOLUTION NO. 72325 BE IT RESOLVED by the Council of the City of San Diego, as follows: The license of Wade Z. Johnson, to drive a taxicab, (taxicab driver's license #143) be and it is hereby revoked.

RESOLUTION NO. 72326

BE IT RESOLVED by the Council of the City of San Diego, as follows:

The petition of San Diego City Schools for establishment of a loading zone before
the freight elevator of the Spreckels Theatre Building on Second Avenue, be and it is hereby granted.

The City Manager is hereby authorized and directed to cause a zone to be painted on the west side of Second Avenue, extending for a distance of thirty feet south from a point on the curb directly opposite the north side of the Second Avenue entrance to the Spreckels Theatre Building.

RESOLUTION NO. 72327

BE IT RESOLVED by the Council of the City of San Diego, as follows:

The City Attorney is hereby authorized and directed to prepare and present to the
Council a revised traffic ordinance, in accordance with recommendation of the Traffic Commission, contained in Document No. 322792.

RESOLUTION NO. 72328

BE IT RESOLVED by the Council of the City of San Diego, as follows:

The City Attorney is hereby authorized and directed to prepare and present the necessary papers for the establishment of a "No Parking" zone on the east side of 28th Street from the south property line on University Avenue to a point 60 feet southerly thereof, and on the west side of 28th Street from the south property line on University Avenue to a point 60 feet southerly thereof, as recommended by the Traffic Commission in Document No. 322946.

Resolution No. 72110, adopted on the 28th day of August, 1940, be and it is hereby repealed.

RESOLUTION NO. 72329

BE IT RESOLVED by the Council of the City of San Diego, as follows:
The petition for installation of a traffic signal at the intersection of 58th
Street and El Cajon Boulevard, contained in Document No. 323349, be and it is hereby denied, as recommended by the Traffic Commission.

RESOLUTION NO. 72330

BE IT RESOLVED by the Council of the City of San Diego, as follows:

The City Attorney is hereby authorized and directed to prepare and present to the
Council an ordinance amending Ordinance No. 1738, providing for the use of license plates on
taxicabs, showing the permit number issued by the City, and providing for the enforcement
thereof, as recommended by the Traffic Commission in communication under Document No. 323348

RESOLUTIO'N NO. 72331

BE IT RESOLVED by the Council of the City of San Diego, as follows:

The communication from the Traffic Commission regarding the report of Lt.L.M.Kreml
International Association of Chiefs of Police, and recommending adoption of his suggested
program for traffic enforcement, be and it is hereby referred to Council conference. The
communication from the Traffic Commission referred to herein bears Document No. 323347.

RESOLUTION NO. 72332

BE IT RESOLVED by the Council of the City of San Diego, as follows:

The City Engineer is hereby authorized and directed to prepare and submit a plat
of the district to be assessed for the construction of a sewer system, by public proceedings,
to serve the district approximately bounded by El Cajon Boulevard, 53rd Street, Dwight Street
and Euclid Avenue.

/ RESOLUTION NO. 72333

WHEREAS, Paul T. Cavanagh has made application for a Class "A" dine and dance license under City Ordinance No. 581 (New Series) covering the premises at 4095 Pacific

Boulevard, in the City of San Diego; and

WHEREAS, it appears to this Council that the applicant and the person to have the direct management of said premises are suitable and proper persons to carry on the business for which said license is sought; that the premises proposed to be used in the conduct of the business so to be licensed are suitable and proper therefor; and that no protests or objections of private residents in the immediate vicinity of said premises have been interposed; and that the health, welfare or public morals of the community will not be involved or affected by the granting of such license; and

WHEREAS, said applicant has in all respects complied with the requirements of said Ordinance No. 581 (New Series) of the ordinances of The City of San Diego, save and except that the arrangement of the building in which the business proposed to be licensed is to be carried on renders it impossible to have a greater dance floor space than 297 square feet;

NOW, THEREFORE,

BE IT RESOLVED, By the Council of The City of San Diego, as follows:

That Paul T. Cavanagh be, and he is hereby given permission, pending the amendment of said ordinance in certain particulars now under consideration by this Council, to maintain a dance floor in the premises at 4095 Pacific Boulevard, in the City of San Diego, containing less than 400 square feet; and that he be, and he is hereby granted a temporary Class "A" dine and dance license covering said premises.

BE IT FURTHER RESOLVED, that the Treasurer of The City of San Diego be, and he is hereby directed to issue to the said Paul T. Cavanagh, for said premises, a Class "A" dine and dance license, which license shall indicate thereon that the same is authorized and

granted pursuant to this resolution.

Passed and adopted by the said Council of the said City of San Diego, California,

this 1st day of October, 1940, by the following vote, to-wit: YEAS - Councilmen: Simpson, Weggenman, Housh, Fish, Knox, Flowers and Mayor Benbough

NAYS -- Councilmen: None

ABSENT-Councilmen: None

(SEAL)

ATTEST: P. J. BENBOUGH
Mayor of the City of San Diego, California
FRED W. SICK
ty Clerk of the City of San Diego, Californ

City Clerk of the City of San Diego, California By AUGUST M. WADSTROM

I HEREBY CERTIFY that the above and foregoing resolution was passed by the Council

of the said City of San Diego, at the time and by the vote, above stated.

(SEAL)

FRED W. SICK
City Clerk of the City of San Diego, California
By AUGUST M. WADSTROM,

Deputy

RESOLUTION NO. 72334 Monroe Avenue and Ohio Street

BE IT RESOLVED, by the Council of the City of San Diego, as follows:

That the plans, drawings, typical cross-sections, profiles and specifications for the grading, paving and otherwise improving of MONROE AVENUE, between the east line of 30th Street and the west line of Ohio Street; and OHIO STREET, between the south line of Madison Avenue and the westerly prolongation of the south line of Tract 3, Partition of the East 1/2 of Pueblo Lot G, in said City, as prepared by the City Engineer of The City of San Diego and filed in the office of the City Clerk of said City on September 13, 1940, under Document No. 323027, be, and the same are hereby approved and adopted as the official plans, drawings typical cross-sections, profiles and specifications for said work and improvement.

BE IT FURTHER RESOLVED, that that certain Plat No. 1775, showing the exterior boundaries of the district to be included in the assessment for the work and improvement upon the said streets hereinabove mentioned, be, and the same is hereby approved; and the City Clerk of said City is hereby directed to file said plat in the office of the City

Engineer of said City.

RESOLUTION ORDERING WORK NO. 72335

41st and Broadway

RESOLVED, By the Council of The City of San Diego, California, that the public interest and convenience require the work hereinafter described to be done, and therefore the said Council hereby orders the following work to be done and improvement to be made in said City, to-wit:

All the improvement described in Resolution of Intention No. 72070, adopted by the Council on August 20, 1940, and on file in the office of the City Clerk of said City for the improvement of 41ST STREET and BROADWAY, in the City of San Diego, California, within the limits and as particularly described in said Resolution of Intention.

For a particular description of the work reference is hereby made to said Resolu-

tion of Intention.

The costs and expenses of said work and improvement are to be assessed upon the

district which is more particularly described in said Resolution of Intention.

The said Council determined that serial bonds extending over a period ending nine years from the second day of January next succeeding the fifteenth day of the next October following their date, bearing interest at the rate of six per cent per annum, shall be issued to represent assessments of twenty-five dollars or more for the expenses of said work and improvement, as provided by the Improvement Act of 1911, and amendments thereto.

For further particulars, reference is hereby made to said Resolution of Intention. The City Clerk of said City is hereby directed to post conspicuously for five (5) days, on or near the Council chamber door of the said Council, in the manner and form required by law, a notice, with specifications, together with a copy of the prevailing wage adopted by Resolution No. 71945, adopted on the 30th day of July, 1940, all of which is more particularly set forth in the Resolution of Intention, inviting sealed proposals or bids for doing the work ordered; and said Clerk is hereby directed to publish twice in the San Diego Union a daily newspaper published and circulated in said City, and hereby designated for that purpose by said Council a notice inviting such proposals for doing the said work, and referring to the specifications and prevailing wage schedule posted or on file:

Passed and adopted by the said Council of the said City of San Diego, California,

this 1st day of October, 1940, by the following vote, to-wit:

YEAS - Councilmen: Simpson, Weggenman, Housh, Fish, Knox, Flowers and Mayor Benbough NAYS - Councilmen: None

ABSENT-Councilmen: None

(SEAL)

ATTEST: P. J. BENBOUGH

Mayor of the City of San Diego, California

FRED W. SICK

City Clerk of the City of San Diego, California

By AUGUST M. WADSTROM,

I HEREBY CERTIFY that the above and foregoing resolution was passed by the Council of the said City of San Diego, at the time and by the vote, above stated.

(SEAL)

FRED W. SICK
City Clerk of the City of San Diego, California
By AUGUST M. WADSTROM,

Deputy

RESOLUTION ORDERING WORK NO. 72336 Alley in Block 1, Carmel Heights

RESOLVED, By the Council of The City of San Diego, California, that the public interest and convenience require the work hereinafter described to be done, and therefore the said Council hereby orders the following work to be done and improvement to be made in said City, to-wit:

All the street work and improvement described in Resolution of Intention No.72127, adopted by the Council on August 28, 1940, and on file in the office of the City Clerk of said City for the grading, paving and otherwise improving of the ALLEY IN BLOCK 1, CARMEL HEIGHTS, in the City of San Diego, California, within the limits and as particularly described in said Resolution of Intention.

For a particular description of the work reference is hereby made to said Resolution of Intention.

The costs and expenses of said work and improvement are to be assessed upon the district which is more particularly described in said Resolution of Intention

district which is more particularly described in said Resolution of Intention.

The said Council determined that serial bonds extending over a period ending nine years from the second day of January next succeeding the fifteenth day of the next october following their date, hearing interest at the rate of six per cent per appum, shall be is

following their date, bearing interest at the rate of six per cent per annum, shall be issued to represent assessments of twenty-five dollars or more for the expenses of said work and improvement, as provided by the Improvement Act of 1911, and amendments thereto.

For further particulars, reference is hereby made to said Resolution of Intention. The City Clerk of said City is hereby directed to post conspicuously for five (5) days, on or near the Council chamber door of the said Council, in the manner and form required by law, a notice, with specifications, together with a copy of the prevailing wage adopted by Resolution No. 71995, adopted on the 6th day of August, 1940, all of which is more particularly set forth in the Resolution of Intention, inviting sealed proposals or

bids for doing the work ordered; and said Clerk is hereby directed to publish twice in the San Diego Union, a daily newspaper published and circulated in said City, and hereby designated for that purpose by said Council a notice inviting such proposals for doing the said work, and referring to the specifications and prevailing wage schedule posted or on file.

Passed and adopted by the said Council of the said City of San Diego, California, this 1st day of October, 1940, by the following vote, to-wit:

YEAS - Councilmen: Simpson, Weggenman, Housh, Fish, Knox, Flowers and Mayor Benbough

NAYS - Councilmen: None ABSENT-Councilmen: None

(SEAL)

ATTEST: P. J. BENBOUGH
Mayor of the City of San Diego, California
FRED W. SICK

City Clerk of the City of San Diego, California By AUGUST M. WADSTROM,

Deputy

I HEREBY CERTIFY that the above and foregoing resolution was passed by the Council of the said City of San Diego, at the time and by the vote, above stated.

(SEAL)

FRED W. SICK
City Clerk of the City of San Diego, California
By AUGUST M. WADSTROM,

Deputy

RESOLUTION NO. 72337
APPROVING ENGINEER'S REPORT AND FIXING TIME AND PLACE FOR HEARING THEREON - ALLEY IN BLOCK 6, SUBDIVISION OF BLOCKS 3, 6, 9 and 12, CITY HEIGHTS ANNEX NO. 1; AND PORTION OF WIGHTMAN STREET

WHEREAS, the City Engineer of The City of San Diego, California, having made and filed on the 23rd day of September, 1940, with the Clerk of the Council of said City of San Diego, a report in writing, on the proposed improvement of the ALLEY IN BLOCK 6, SUBDIVISION OF BLOCKS 3, 6, 9 and 12, CITY HEIGHTS ANNEX NO. 1, between the north line of Wightman Street and the south line of University Avenue; and WIGHTMAN STREET, between the southerly prolongation of the west line of the Alley in Block 6, Subdivision of Blocks 3, 6, 9 and 12, City Heights Annex No. 1 and the southerly prolongation of the east line of said alley, in the City of San Diego, California, in conformity with the provisions of the Special Assessment, Investigation, Limitation and Majority Protest Act of 1931; and

WHEREAS, this Council has duly considered said report; NOW, THEREFORE, BE IT RESOLVED, By the Council of The City of San Diego, as follows:

That said report of the City Engineer be, and the same is hereby approved by this

Council.

BE IT FURTHER RESOLVED, that Wednesday, the 6th day of November, 1940, at 10:00 o'clock in the forenoon of said day and the Council Chamber on the second floor of the City Hall, in said City of San Diego, be, and the same hereby are appointed as the time and place for hearing on said report; that it be, and it is hereby ordered that such hearing shall be held before the Council of said City; and that the City Clerk of said City be, and he is hereby authorized and directed to mail notice, with postage thereon prepaid, to each person to whom land in the proposed assessment district is assessed on the last equalized assessment County assessment roll, at his address as shown on said roll, and to any person, whether owner in fee or having a lien upon or legal or equitable interest in any land within the proposed district, who has filed his name and address and a designation of the lands in which he is interested with said Clerk; said notice to be mailed at least thirty (30) days prior to the date of said hearing.

Passed and adopted by the said Council of the said City of San Diego, California,

this 1st day of October, 1940, by the following vote, to-wit:

YEAS - Councilmen: Simpson, Weggenman, Housh, Fish, Knox, Flowers and Mayor Benbough

NAYS - Councilmen: None ABSENT-Councilmen: None

(SEAL)

ATTEST: P. J. BENBOUGH
Mayor of the City of San Diego, California
FRED W. SICK
City Clerk of the City of San Diego, California
By AUGUST M. WADSTROM,

Deputy
I HEREBY CERTIFY that the above and foregoing resolution was passed by the Council
of the said City of San Diego, at the time and by the vote, above stated.

(SEAL)

FRED W. SICK
City Clerk of the City of San Diego, California
By AUGUST M. WADSTROM,

Deputy

R E S O L U T I O N NO. 72338 APPROVING ENGINEER'S REPORT AND FIXING TIME AND PLACE FOR HEARING THEREON - PORTION OF HUGO STREET.

WHEREAS, the City Engineer of The City of San Diego, California, having made and filed on the 23rd day of September, 1940, with the Clerk of the Council of said City of San Diego, a report in writing, on the proposed improvement of HUGO STREET, between the north-westerly line of Rosecrans Street and the southeasterly line of Willow Street, in the City of San Diego, California, in conformity with the provisions of the Special Assessment, Investigation, Limitation and Majority Protest Act of 1931; and

WHEREAS, this Council has duly considered said report; NOW, THEREFORE, BE IT RESOLVED, By the Council of The City of San Diego, as follows:
That said report of the City Engineer be, and the same is hereby approved by this

BE IT FURTHER RESOLVED, that Wednesday, the 6th day of November, 1940, at 10:00 o'clock in the forenoon of said day and the Council Chamber on the second floor of the City Hall, in said City of San Diego, be, and the same hereby are appointed as the time and place for hearing on said report; that it be, and it is hereby ordered that such hearing shall be held before the Council of said City; and that the City Clerk of said City be, and he is hereby authorized and directed to mail notice, with postage thereon prepaid, to each person to whom land in the proposed assessment district is assessed on the last equalized assessment County assessment roll, at his address as shown on said roll, and to any person, whether owner in fee or having a lien upon or legal or equitable interest in any land within the proposed district, who has filed his name and address and a designation of the lands in which he is interested with said Clerk; said notice to be mailed at least thirty (30) days prior

to the date of said hearing.

Passed and adopted by the said Council of the said City of San Diego, California,

this 1st day of October, 1940, by the following vote, to-wit:

YEAS - Councilmen: Simpson, Weggenman, Housh, Fish, Knox, Flowers and Mayor Benbough

NAYS - Councilmen: None ABSENT-Councilmen: None

ATTEST: P. J. BENBOUGH

Mayor of the City of San Diego, California

FRED W. SICK

City Clerk of the City of San Diego, California
By AUGUST M. WADSTROM,

Deputy

I HEREBY CERTIFY that the above and foregoing resolution was passed by the Council of the said City of San Diego, at the time and by the vote, above stated.

(SEAL)

(SEAL)

FRED W. SICK
City Clerk of the City of San Diego, California
By AUGUST M. WADSTROM,

Deputy

R E S O L U T I O N NO. 72339 DIRECTING NOTICE OF FILING OF ASSESSMENT AND OF THE TIME AND PLACE OF HEARING THEREOF

RESOLVED, By the Council of The City of San Diego, California;

That the City Clerk of said City be, and he is hereby, authorized and directed to give notice of the filing by the City Engineer of said City of his assessment No. 1711 made to cover the costs and expenses of the work done upon THE ALLEY IN BLOCK 147 MISSION BEACH in said City, under Resolution of Intention No. 71296, adopted April 30, 1940, by said Council and also of the time and the place, to be therein fixed by said Clerk, when all persons interested in said work or assessment will be heard by said Council, by posting, mailing and publishing such notice in manner and form required by law, requiring all persons interested therein and feeling aggrieved thereby, to file in writing their appeals therefrom, prior to the day fixed for said hearing. Such notice shall be published twice in the SAN DIEGO UNION, a newspaper published and circulated daily in said City and hereby designated for that purpose. The first publication of such notice shall be not less than fifteen (15) days before the time fixed for such hearing.

RESOLUTION NO. 72340 RELATING TO PROPOSED ASSESSMENT FOR IMPROVEMENTS IN A PORTION OF FRONT STREET.

BE IT RESOLVED, By the Council of The City of San Diego, California, that it contemplates the passage of a resolution of intention to make certain improvements for which an assessment will be levied, and that it is hereby determined as follows:

l. That the proposed improvement consists of the grading, sidewalking and curbing, and otherwise improving of FRONT STREET, between the westerly prolongation of the northerly line of Palm Street and the southerly line of Quince Street, in the City of San Diego, California.

2. That the boundary of the proposed district of lands to be assessed to pay the costs and expenses of said contemplated improvement is shown upon that certain plat on file in the office of the City Clerk of said City under Document No. 323166. Reference is hereby made to said plat for a particular description of such district.

3. That said proposed improvement and said proposed assessment is to be done and made under the provisions of that certain act of the legislature of California commonly known and designated as the "Improvement Act of 1911" (Statutes of 1911, p. 730), and amendments thereto.

4. That, after considering the preliminary report of the City Engineer thereon and having determined the above matters, the initial view of this Council is that the said contemplated improvement is one in which the probable assessments will not exceed the limitations set up by the "Special Assessment, Investigation, Limitation and Majority Protest Act of 1931."

BE IT FURTHER RESOLVED, that the City Clerk of said City of San Diego be, and he is hereby authorized and directed to mail, prepaid, post cards, each with an addressed reply post card attached thereto, with the return postage thereon guaranteed, giving notice of said contemplated action, by addressing and mailing said cards to each person to whom land in the proposed assessment district is assessed on the last equalized County Assessment Roll at his address as shown upon such roll, and to any person, whether owner in fee or having a lien upon, or legal or equitable interest in any land within said proposed district, who has filed his name and address and the designation of the land in which he is interested with the said City Clerk. Said return post card as sent out shall be addressed to the City Clerk of San Diego; said Clerk shall file his affidavit of mailing such notices and must include therein a list of the names and addresses to whom such notices were sent, all in manner and form as provided by law.

Passed and adopted by the said Council of the said City of San Diego, California, this 1st day of October, 1940, by the following vote, to-wit:

YEAS - Councilmen: Simpson, Weggenman, Housh, Fish, Knox, Flowers and Mayor Benbough NAYS - Councilmen: None

ABSENT-Councilmen: None

(SEAL)

(SEAL)

ATTEST: P. J. BENBOUGH
Mayor of the City of San Diego, California
FRED W. SICK

City Clerk of the City of San Diego, California By AUGUST M. WADSTROM,

I HEREBY CERTIFY that the above and foregoing resolution was passed by the Council d City of San Diego, at the time and by the vote, above stated.

of the said City of San Diego, at the time and by the vote, above stated. FRED W. SICK

City Clerk of the City of San Diego, California
By AUGUST M. WADSTROM,

Deputy

RESOLUTION DIRECTING THE WORK TO BE DONE UNDER THE DIRECTION OF THE CITY ENGINEER-41st STREET AND BROADWAY.

WHEREAS, the Council of The City of San Diego did, on the 20th day of August, 1940, pass its Resolution of Intention No. 72070 to order certain work to be done and improvement to be made in portions of 41st STREET and BROADWAY, which Resolution of Intention is hereby expressly referred to for further particulars, and said Council did thereafter on the 1st day of October, 1940, duly pass its Resolution Ordering Work No. 72335, ordering said work to be done and said improvement to be made in said 41st Street and Broadway, which said Resolution Ordering Work is also hereby referred to for further particular; and

WHEREAS, said Council desires that said work be done under the direction of the City Engineer of said City; NOW, THEREFORE,

BE IT RESOLVED, By the Council of The City of San Diego, as follows:

That said Council does hereby direct that the aforesaid work shall be done under the direction of the City Engineer of said City, and the materials used shall comply with said specifications and be to the satisfaction of said City Engineer, instead of the Superintendent of Streets of said City.

Passed and adopted by the said Council of the said City of San Diego, California,

this 1st day of October, 1940, by the following vote, to-wit:

YEAS - Councilmen: Simpson, Weggenman, Housh, Fish, Knox, Flowers and Mayor Benbough NAYS - Councilmen: None

ABSENT-Councilmen: None

(SEAL)

ATTEST: P. J. BENBOUGH

Mayor of the City of San Diego, California FRED W. SICK

City Clerk of the City of San Diego, California By AUGUST M. WADSTROM,

I HEREBY CERTIFY that the above and foregoing resolution was passed by the Council of the said City of San Diego, at the time and by the vote, above stated.

(SEAL)

FRED W. SICK City Clerk of the City of San Diego, California By AUGUST M. WADSTROM,

RESOLUTION NO. 72342 RESOLUTION DIRECTING THE ASSESSMENT TO BE MADE AND SIGNED

BY THE CITY ENGINEER - 41st AND BROADWAY

WHEREAS, the Council of The City of San Diego, did on the 20th day of August, 1940, pass Resolution of Intention No. 72070, ordering certain work and improvements to be made in pursuance of proceedings taken under the "Improvement Act of 1911" and which are described in said Resolution of Intention, reference to said Resolution being hereby expressly made for further particulars; and

WHEREAS, said Council desires that the assessment hereafter to be made in the

proceeding shall be made and signed by the City Engineer; NOW, THEREFORE,

BE IT RESOLVED, By the Council of The City of San Diego, as follows: That the assessment hereafter to be made, covering cost and expenses of the work to be done and improvement to be made, as described in said Resolution of Intention No. 72070, shall be made and signed by the City Engineer instead of by the Superintendent of Streets of said City.

Passed and adopted by the said Council of the said City of San Diego, California,

this 1st day of October, 1940, by the following vote, to-wit:

YEAS - Councilmen: Simpson, Weggenman, Housh, Fish, Knox, Flowers and Mayor Benbough

NAYS - Councilmen: None ABSENT-Councilmen: None

(SEAL)

ATTEST: P. J. BENBOUGH Mayor of the City of San Diego, California FRED W. SICK

City Clerk of the City of San Diego, California By AUGUST M. WADSTROM,

I HEREBY CERTIFY that the above and foregoing resolution was passed by the Council of the said City of San Diego, at the time and by the vote, above stated.

(SEAL)

FRED W. SICK City Clerk of the City of San Diego, California By AUGUST M. WADSTROM,

Deputy

RESOLUTION NO. 72343 RESOLUTION DIRECTING THE WORK TO BE DONE UNDER THE DIRECTION OF THE CITY ENGINEER - ALLEY IN BLOCK 1, CARMEL HEIGHTS.

WHEREAS, the Council of The City of San Diego did, on the 28th day of August, 1940, pass its Resolution of Intention No. 72127 to order certain work to be done and improvement to be made in the ALLEY IN BLOCK 1, CARMEL HEIGHTS, which Resolution of Intention is hereby expressly referred to for further particulars, and said Council did thereafter on the 1st day of October, 1940, duly pass its Resolution Ordering work No. 72336 ordering said work to be done and said improvement to be made in said Alley in Block 1, Carmel Heights, which said Resolution Ordering Work is also hereby referred to for further particulars; and

WHEREAS, said Council desires that said work be done under the direction of the

City Engineer of said City; NOW, THEREFORE,

BE IT RESOLVED, By the Council of The City of San Diego, as follows: That said Council does hereby direct that the aforesaid work shall be done under the direction of the City Engineer of said City, and the materials used shall comply with said specifications and be to the satisfaction of said City Engineer, instead of the Superintendent of Streets of said City.

Passed and adopted by the said Council of the said City of San Diego, California, this 1st day of October, 1940, by the following vote, to-wit:

YEAS - Councilmen: Simpson, Weggenman, Housh, Fish, Knox, Flowers and Mayor Benbough NAYS - Councilmen: None

ABSENT-Councilmen: None .

(SEAL)

ATTEST: P. J. BENBOUGH Mayor of the City of San Diego, California FRED W. SICK

City Clerk of the City of San Diego, California By AUGUST M. WADSTROM,

Deputy I HEREBY CERTIFY that the above and foregoing resolution was passed by the Council of the said City of San Diego, at the time and by the vote, above stated.

(SEAL)

FRED W. SICK City Clerk of the City of San Diego, California By AUGUST M. WADSTROM,

Deputy

RESOLUTION NO. 72344

RESOLUTION DIRECTING THE ASSESSMENT TO BE MADE AND SIGNED BY THE CITY ENGINEER - ALLEY IN BLOCK 1, CARMEL HEIGHTS.

WHEREAS, the Council of The City of San Diego, did on the 28th day of August, 1940, pass Resolution of Intention No. 72127, ordering certain work and improvements to be made in pursuance of proceedings taken under the "Improvement Act of 1911" and which are described in said Resolution of Intention, reference to said Resolution being hereby expressly made for further particulars; and

WHEREAS, said Council desires that the assessment hereafter to be made in the pro-

ceeding shall be made and signed by the City Engineer; NOW, THEREFORE,

BE IT RESOLVED, By the Council of The City of San Diego, as follows:

That the assessment hereafter to be made, covering cost and expenses of the work to be done and improvement to be made, as described in said Resolution of Intention No. 72127, shall be made and signed by the City Engineer instead of by the Superintendent of Streets of said City.

Passed and adopted by the said Council of the said City of San Diego, California, this 1st day of October, 1940, by the following vote, to-wit:

This ist day of October, 1940, by the following vote, to-wit:

YEAS - Councilmen: Simpson, Weggenman, Housh, Fish, Knox, Flowers and Mayor Benbough. NAYS - Councilmen: None

ABSENT-Councilmen: None

Welder

Skilled labor not above listed

(SEAL)

ATTEST: P. J. BENBOUGH
Mayor of the City of San Diego, California
FRED W. SICK
City Clerk of the City of San Diego, California
By AUGUST M. WADSTROM,

Deputy

I HEREBY CERTIFY that the above and foregoing resolution was passed by the Council

of the said City of San Diego, at the time and by the vote, above stated. FRED W. SICK

(SEAL)

City Clerk of the City of San Diego, California
By AUGUST M. WADSTROM,

Deputy

RESOLUTION NO. 72345 Alley in Block K, Altadena.

WHEREAS, the Council of The City of San Diego proposes to adopt a resolution of intention under the Improvement Act of 1911, Stat. 1911, p. 730, and amendments thereto, for the grading and paving of the ALLEY IN BLOCK K, ALTADENA, between the north line of Redwood Street and the south line of Thorn Street, in the City of San Diego, California; and

WHEREAS, the Council of The City of San Diego, pursuant to the authority vested in them by the provisions of the Improvement Act of 1911, and amendments thereto, will invite sealed proposals or bids for doing all of the work hereinbefore described, within said above described limits: NOW, THEREFORE,

above described limits; NOW, THEREFORE,

BE IT RESOLVED, By the Council of The City of San Diego, as follows:

That in connection with said work and in accordance with the provisions of Art.

XII of the Charter of The City of San Diego, this Council does hereby ascertain and declare that the prevailing rate of per diem wages paid by private employers in the City of San Diego for the same quality of service for a day of eight (8) hours for each craft, laborer, type of workman or mechanic needed to execute said work is as follows:

orkman or mechanic needed to execut	e said work is as follow	s:
		Per hour
Asphalt raker	\$ 5.00	\$ 0.625
Asphalt spreader	5.00	0.625
Auto mechanic	6.00	0.75
Backfill machine operator	6.00	0.75
Blacksmith	6.00	0.75
Blademan	6.00	0.75
Bricklayer	12:00	1.50
Bricklayer tender	7.00	0.875
Bulldozer operator	6.00	0.75
Bulldozer operator over 50 HP	10.00	1.25
Carpenter	8.00	1.00
Caulker	6:00	0.75
Cement finisher	10.00	1.25
Clerk	6.00	0.75
Compressor operator	10.00	1.25
Concrete mixerman	7.00	0.875
Concrete spreader	5.00	0.625
Concrete tamper	5.00	0.625
Crane operator	9:00 .	1.125
Driller	7.00	0.875
Drill sharpener	6:00	0.75
Electrician	10.00	1.25
Engineer, hoisting	10.00	1.25
Engineer, asphalt plant	10.00	1.25
Finish machine operator	6.00	0.75
Form setter	6.00	0.75
Jackhammer man	7.00	0.875
Kettleman, asphalt or lead	6.00	0.75
Laborer, common	5.00	0.625
Materialman ·	6.00	0.75
Pipelayer	6.00	0.75
Plumber · ·	10.00	1.25
Powderman	6.00	0.75
Pumpman	6:00	0.75
Reinforcing steel worker	10:00	1.25
Road grader operator	6.00	0.75
Roller operator	10.00	1.25
Shovel operator, 1 yard and over	10:00	1.25
Shovel operator, less than 1 yard	8.00	1:00
Shovel fireman and watchman	7.00	0:875
Shovel oiler	6.00	0.75
Teamster	5.00	0:625
Tractor operator, over 50 HP	10.00	1:25
Tractor operator, 50 HP and under	6:00	0.75
Timekeeper	6.00	0.75
Trenching machine operator	10.00	1:25
Truck driver, 15,500 lbs and under		0.68
Truck driver, over 15,500 lbs	6.00	0.75

11.00

8.00

1.375

1.00

Legal holidays, including Sundays and Saturdays where crafts work a five day week, and other overtime when permitted by law, to be paid for at the rate of time and one half.

The foregoing schedule of prevailing rates of per diem wages and rates for overtime and legal holidays, is based, unless otherwise specified, upon a working day of eight hours. In the event that laborers, workmen and mechanics are employed less than eight hours per day, or other basis specified, the per diem wages shall be deemed to be that fraction of the foregoing rates that the number of hours of employment bears to eight hours or other basis specified.

Passed and adopted by the said Council of the said City of San Diego, California,

this 1st day of October, 1940, by the following vote, to-wit:

YEAS - Councilmen: Simpson, Weggenman, Housh, Fish, Knox, Flowers and Mayor Benbough NAYS - Councilmen: None

ABSENT-Councilmen: None

(SEAL)

ATTEST: P. J. BENBOUGH

Mayor of the City of San Diego, California
FRED W. SICK

City Clerk of the City of San Diego, California
By AUGUST M. WADSTROM,

I HEREBY CERTIFY that the above and foregoing resolution was passed by the Council of the said City of San Diego, at the time and by the vote, above stated.

(SEAL)

FRED W. SICK
City Clerk of the City of San Diego, California
By AUGUST M. WADSTROM,

Deputy

RESOLUTION NO. 72346

Portion of Polk Avenue.

WHEREAS, the Council of The City of San Diego proposes to adopt a resolution of intention under the Improvement Act of 1911, Stat. 1911, p. 730, and amendments thereto, for the grading, paving, sidewalking and curbing of POLK AVENUE, between the westerly line of Arizona Street and the easterly line of Louisiana Street, in the City of San Diego, California; and

WHEREAS, the Council of The City of San Diego, pursuant to the authority vested in them by the provisions of the Improvement Act of 1911, and amendments thereto, will invite sealed proposals or bids doing all of the work hereinbefore described, within said

above described limits; NOW, THEREFORE,

BE IT RESOLVED, By the Council of The City of San Diego, as follows:

That in connection with said work and in accordance with the provisions of Art.

XII of the Charter of The City of San Diego, this Council does hereby ascertain and declare that the prevailing rate of per diem wages paid by private employers in the City of San Diego for the same quality of service for a day of eight (8) hours for each craft, laborer, type of workman or mechanic needed to execute said work is as follows:

PER 8 HOUR DAY

PER HOUR

orkman or mechanic needed to execute	PER 8 HOUR DAY	PER HOUR
Agnhalt maken	\$ 5.00	\$ 0.625
Asphalt raker	φ 5. 00	0.625
Asphalt spreader Auto mechanic	5.00 6.00	0.75
Backfill machine operator	6.00	0.75
Blacksmith	6.00	0.75
Blademan	6.00	0.75
Bricklayer	12.00	1.50
Bricklayer tender	7:00	0.875
Bulldozer operator	6.00	0.75
Bulldozer operator over 50 HP	10.00	1.25
Carpenter	8.00	1.00
Caulker	6.00	0.75
Cement finisher	10.00	1.25
Clerk	6.00	0.75
Compressor operator	10.00	1.25
Concrete mixerman	7.00	0.875
Concrete spreader	5.00	0.625
Concrete tamper	5.00	0.625
Crane operator	9.00	1.125
Driller	7.00	0.875
Drill sharpener	6.00	0.75
Electrician	10.00	1.25
Engineer, hoisting	10.00	1.25
Engineer, asphalt plant	10.00	1.25
Finish machine operator	6.00	0.75
Form setter	6.00	0.75
Jackhammer man	7.00	0.875
Kettleman, asphalt or lead	6.00	0.75
Laborer, common	5.00	0.625
Materialman	6:00	0.75
Pipelayer	6:00	0.75
Plumber	10.00	1:25
Powderman	6.00	0.75
Pumpman	6.00	0.75
Reinforcing steel worker	10.00	1.25
Road grader operator	6.00	0.75
Roller operator	10:00	1.25
Shovel operator, 1 yard and over	10.00	1.25
Shovel operator, less than 1 yard	8.00	1.00
Shovel fireman and watchman	7.00	0.875
Shovel offer	6.00	0.75
Teamster	_5.00	0.625
Tractor operator, over 50 HP	10.00	1.25
Tractor operator, 50 HP and under	6.00	0.75
Time keeper	6.00	0.75
Trenching machine operator	10.00	1.25
Truck driver; 15,500 lbs and under	5 • 44	0.68
Truck driver, over 15,500 lbs	6.00	0.75
Watchman	5.00	0.625
Welder	11:00	1:375
Skilled labor not above listed	8.00	1.00
	•	,

Legal holidays, including Sundays and Saturdays where crafts work a five day week, and other overtime when permitted by law, to be paid for at the rate of time and one-half.

The foregoing schedule of prevailing rates of per diem wages and rates for overtime and legal holidays, is based, unless otherwise specified, upon a working day of eight hours. In the event that laborers, workmen and mechanics are employed less than eight hours per day, or other basis specified, the per diem wages shall be deemed to be that fraction of the foregoing rates that the number of hours of employment bears to eight hours, or other basis specified.

Passed and adopted by the said Council of the said City of San Diego, California, this 1st day of October, 1940, by the following vote, to-wit:

YEAS - Councilmen: Simpson, Weggenman, Housh, Fish, Knox, Flowers and Mayor Benbough NAYS - Councilmen: None

ABSENT-Councilmen: None

(SEAL)

ATTEST: P. J. BENBOUGH
Mayor of the City of San Diego, California
FRED W. SICK

City Clerk of the City of San Diego, California
By AUGUST M. WADSTROM,

Deputy

I HEREBY CERTIFY that the above and foregoing resolution was passed by the Council of the said City of San Diego, at the time and by the vote, above stated.

(SEAL)

FRED W. SICK City Clerk of the City of San Diego, California By AUGUST M. WADSTROM,

Deputy

RESOLUTION NO. 72347

Portions of Dickens Street and Emerson Street.

WHEREAS, the Council of The City of San Diego proposes to adopt a resolution of intention under the Improvement Act of 1911, Stat. 1911, p. 730, and amendments thereto, for the grading, paving and otherwise improving of DICKENS STREET, between the southeasterly line of Evergreen Street and the northeasterly prolongation of the southeasterly line of Lot 10, Block 29, Roseville; and EMERSON STREET, between the southeasterly line of Rosecrans Street and the northwesterly line of Scott Street, in the City of San Diego, California; and WHEREAS, the Council of The City of San Diego, pursuant to the authority vested in them by the provisions of the Improvement Act of 1911, and amendments thereto, will invite sealed proposals or bids for doing all of the work hereinbefore described, within said above

described limits; NOW, THEREFORE,

BE IT RESOLVED, By the Council of The City of San Diego, as follows:

That in connection with said work and in accordance with the provisions of Art.

XII of the Charter of The City of San Diego, this Council does hereby ascertain and declare that the prevailing rate of per diem wages paid by private employers in the City of San Diego for the same quality of service for a day of eight (8) hours for each craft, laborer, type of workman or mechanic needed to execute said work is as follows:

Per 8 hour day

Per hour

	•		ay rer nour
Asphalt raker	•	\$ 5.00	\$ 0.625
Asphalt spreader	• .	5.00	0.625
Auto mechanic		6.00	0.75
Backfill machine operat	\mathtt{or}	6.00	0.75
Bla c ksmith		6.00	0.75
Blademan		6.00	0.75
Bricklayer		12.00	1.50
Bricklayer tender		7.00	0.875
Bulldoz e r operator		6.00	0.75
Bulldozer operator over	50 HP	10.00	1.25
Carpenter.	•	8.00	1.00
Caulker		6.00	0.75
Cement finisher	•	10.00	1.25
Clerk .	V.	6.00	0.75
Compressor operator		10.00	<u> </u>
Concrete mixerman		7.00	0.875
Concrete Spreader	•	5.00	0.625
Concrete tamper		5.00	0,625
Crane operator		9.00	1.125
Driller .		7.00	0.875
Drill sharpener	•	6.00	0.75
Electrician		10.00	1.25
Engineer, hoisting		10.00	1:25
Engineer, asphalt plant	•	10.00	1.25
Finish machine operator	•	6.00	0.75
Form setter	•	6.00	0.75
Jackhammer man	•	7.00	0.875
Kettleman, asphalt or 1	ead	6.00	0.75
Laborer, common	•	5.00	0.625
Materialman	•	6.00	0.75
Pipelayer	•	6.00	0.75
Plumber	•	10.00	1.25
Powderman.	•	6.00	0.75
Pumpman	•	6.00.	0.75
Reinforcing steel worke	r.	10.00	1.25
Road grader operator	•	6.00	0.75
Roller operator		10.00	1.25
Shovel operator, 1 yard		10.00	1.25
Shovel operator, less t		8.00	1.00
Shovel fireman and watch	hman	7.00	0.875
Shovel oiler	e	6.00	0.75
Teamster	- · · ·	5.00	0.625
Tractor operator, over		10.00	1.25
Tractor operator, 50 HP	and under	6.00	0.75
Timekeeper		6.00	0.75
Trenching machine opera		10.00	1.25
Truck, driver, 15,500 lb		5.44	0.68
Truck driver, over 15,5	OO TDS	6.00	0.75
Watchman .	• ,	5.00	0.625
Welder .	·	11.00	1.375
Skilled labor not above	listed	8.00	1.00

Legal holidays, including Sundays and Saturdays where crafts work a five day week, and other overtime when permitted by law, to be paid for at the rate of time and one half.

The foregoing schedule of prevailing rates of per diem wages and rates for overtime and legal holidays, is based, unless otherwise specified, upon a working day of eight hours. In the event that laborers, workmen and mechanics are employed less than eight hours per day, or other basis specified, the per diem wages shall be deemed to be that fraction of the foregoing rates that the number of hours of employment bears to eight hours, or other basis specified.

Passed and adopted by the said Council of the said City of San Diego, California,

this 1st day of October, 1940, by the following vote, to-wit:

YEAS - Councilmen: Simpson, Weggenman, Housh, Fish, Knox, Flowers and Mayor Benbough NAYS - Councilmen: None

ABSENT-Councilmen: None

(SEAL)

ATTEST: P. J. BENBOUGH Mayor of the City of San Diego, California

FRED W. SICK City Clerk of the City of San Diego, California

By MUGUST M. WADSTROM,

I HEREBY CERTIFY that the above and foregoing resolution was passed by the Council of the said City of San Diego, at the time and by the vote, above stated.

(SEAL)

FRED W. SICK City Clerk of the City of San Diego, California By AUGUST M. WADSTROM,

RESOLUTION NO. 72348 . Alley in Block 164, Mission Beach.

WHEREAS, the Council of The City of San Diego proposes to adopt a resolution of intention under the Improvement Act of 1911, Stat. 1911, p. 730, and amendments thereto, for the grading, paving and otherwise improving of the ALLEY IN BLOCK 164, MISSION BEACH, between the easterly line of Strandway and the westerly line of Mission Boulevard, in the City of San Diego, California; and

WHEREAS, the Council of The City of San Diego, pursuant to the authority vested in them by the provisions of the Improvement Act of 1911, and amendments thereto, will invite sealed proposals or bids for doing all of the work hereinbefore described, within said above

described limits; NOW, THEREFORE,

BE IT RESOLVED, By the Council of The City of San Diego, as follows: That in connection with said work and in accordance with the provisions of Art. XII of the Charter of The City of San Diego, this Council does hereby ascertain and declare that the prevailing rate of per diem wages paid by private employers in the City of San Diego for the same quality of service for a day of eight (8) hours for each craft, laborer, type of workman or mechanic needed to execute said work is as follows:

orkman or medianic needed to execute sar		
	Per 8 hour day	Per hour
Asphalt raker	\$ 5.00	\$0.625
Asphalt spreader	5.00	0.625
Auto mechanic	6.00	0.75
Backfill machine operator	. 6.00	0.75
Blacksmith	6.00	0 . 75
Blademan	6.00	0:75
Brickl e yer	12.00	1.50
Bricklayer tender	7.00	0.875
Bulldozer operator	6.00	0.75
Bulldozer operator over 50 HP	10.00	1.25
Carpenter.	8.00	1.00
Caulker	6.00	0.75
Cement finisher	10.00	1.25
Clerk	6.00	0.75
Compressor operator .	10.00	1.25
Concrete mixerman	7.00	0.875
Concrete spreader	5.00	0.625
Concrete tamper	5.00	0.625
Crane operator	9.00	1.125
Driller	7.00	0.875
Drill sharpener .	6.00	0.75
Electriciann .	10.00	1.25
Engineer, hoisting	10.00	1.25
Engineer, asphalt plant	10.00	1.25
Finish machine operator.	6.00	0.75
Form setter .	6.00	0.75
Jackhammer man	7.00	0.875
Kettleman, asphalt or lead	6.00	0.75
Laborer, common	5.00	0.625
Materialman	6.00	0.75
Pipelayer.	6.00	0.75
Plumber .		
Powderman, .	10.00	1.25
	6.00	0.75
Pumpman .	6.00	0.75
Reinforcing steel worker.	10.00	1.25
Road grader operator	6.00	0.75
Roller operator	10.00	1.25
Shovel operator, 1 yard and over	10.00	
Shovel operator, less than 1 yard	8.00	— • <u>-</u> •
Shovel fireman and watchman	7.00	0.875
Shovel oiler .	6.00	0.75
Teamster .	5.00	0.625
Tractor operator, over 50 HP	10.00	1.25
Tractor operator, 50 HP and under	6.00	0.75
Time keeper	6.00	9. 75
Trenching machine operator	10.00	1.25
Truck driver, 15,500 lbs and under	5.44	0.68
Truck driver, over 15,500 lbs	6.00	0.75
Watchman		0.625
Welder .	11.00	1.375
Skilled labor not above listed	8.00	1.00
Legal holidays, including Sundays and	Saturdavs where cr	afts work a five
don wools and athem monthly then norms		

day week, and other voertime when permitted by law, to be paid for at the

<u>rate of time and one half</u>

The foregoing schedule of prevailing rates of per diem wages and rates for overtime and legal holidays, is based, unless otherwise specified, upon a working day of eight hours. In the event that laborers, workmen and mechanics are employed less than eight hours per day, or other basis specified, the per diem wages shall be deemed to be that fraction of the foregoing rates that the number of hours of employment bears to eight hours, or other basis specified.

Passed and adopted by the said Council of the said City of San Diego, California,

this 1st day of October, 1940, by the following vote, to-wit:

YEAS - Councilmen: Simpson, Weggenman, Fish, Housh, Knox, Flowers and Mayor Benbough

NAYS - Councilmen: None ABSENT-Councilmen: None

(SEAL)

ATTEST: P. J. BENBOUGH Mayor of the City of San Diego, California FRED W. SICK City Clerk of the City of San Diego, California By AUGUST M. WADSTROM,

I HEREBY CERTIFY that the above and foregoing resolution was passed by the Council

of the said City of San Diego, at the time and by the vote, above stated. FRED W. SICK

(SEAL)

City Clerk of the City of San Diego, California By AUGUST M. WADSTROM,

RESOLUTION OF INTENTION NO. 72349 SEVENTH AVENUE LIGHTING DISTRICT NUMBER ONE.

RESOLVED, that it is the intention of the Council of the City of San Diego, California, pursuant to the provisions of the "Lighting District Ordinance of 1938" to order the following work to be done and improvement to be made in said City, to-wit:

The furnishing of electric current for the lighting of the ornamental street lights located on SEVENTH AVENUE between the north line of Upas Street and a line parallel to and distant 680 feet north of the north line of Upas Street, in the City of San Diego, California.

Such furnishing of electric current shall be for a period of one year from and

including January 1, 1941, to-wit, to and including December 31, 1941.

Said work of improvement shall be done in all respects according to, at the places shown by, and of the materials provided for in the plans and specifications therefor to be hereafter prepared by the City Engineer of said City, and furnished to this Council, as hereinafter set forth.

That the exterior boundaries of the district in said City of San Diego to be benefited by said improvement, and to be assessed to pay the costs and expenses thereof, and to

be known as the assessment district, are hereby specified as follows, to-wit:

Beginning at a point on the north line of Upas Street distant 25 feet west of the west line of Seventh Avenue; thence north along a line parallel to and distant 25 feet west of the west line of Seventh Avenue to a point distant 155 feet north of the north line of Upas Street; thence west along a line parallel to and distant 155 feet north of the north line of Upas Street to a point distant 140 feet west of the west line of Seventh Avenue; thence north along a line parallel to and distant 140 feet west of the west line of Seventh Avenue to a point distant 680.00 feet north of the north line of Upas Street; thence east along a line parallel to and distant 680 feet north of the north line of Upas Street to a point distant 150 feet east of the east line of Seventh Avenue; thence south along a line parallel to and distant 150 feet east of the east line of Seventh Avenue to a point distant 147.50 feet north of the north line of Upas Street; thence west along a line parallel to and distant 147.50 feet north of the north line of Upas Street to a point distant 25.00 feet east of the east line of Seventh Avenue; thence south along a line parallel to and distant 25.00 feet east of the east line of Seventh Avenue to the north line of Upas Street; thence west along the north line of Upas Street to the point or place of beginning; excepting therefrom all public streets, roads, alleys, avenues and highways.

Said Council does hereby order that the entire amount of the costs and expenses

of said improvement shall be assessed upon the district above described.

That the proposed improvement is hereby referred to the City Engineer of said City, and said City Engineer is hereby directed to make and file, with the Clerk of said Council, a report, in writing, presenting the following:

1. Plans and specifications for the work required in order to make said improvements; 2. An estimate of the cost of said improvement and of the incidental expenses in connection therewith;

3. A diagram showing the district referred to, and also the boundaries and dimensions of the respective subdivisions of the land within said district, each of which sub-

divisions shall be given a separate number in red ink upon said diagram.

4. A proposed assessment of the total amount of the costs and expenses of the pro posed improvement upon the several subdivisions of land in said district in proportion to the estimated benefits to be received by such subdivisions, respectively, from said improvement. Said assessment shall refer to such subdivisions upon said diagram by the respective red ink numbers thereof, and shall show the names of the owners, if known, otherwise designating them as unknown. No mistake in the name of the owner of any percel of land shall affect the validity of the assessment thereon.

5. BE IT FURTHER RESOLVED, that this Council by virtue of authority vested in it by provisions of "Lighting District Ordinance of 1938" does hereby determine to exercise the right, to the exclusion of all other bidders, to acquire in the name of the City of San Diego, California, at the sale for any delinquency arising from the non-payment of any assessment which shall be made and levied in these proceedings, any lien which shall accrue, or any property which is required to be sold, under the provisions of said ordinance appertaining to said proceedings, for the non-payment of any such assessment or any delinquency incurred by the non-payment thereof.

6. That the Auditor and Comptroller of the City of San Diego, California, be, and he is hereby designated for the purpose and is hereby directed to attend at any sale of property to be made for any delinquency of any assessment to be made and levied in this proceeding and at such sale he is hereby empowered to bid in and acquire, in the name of the City of San Diego, California, to the exclusion of other bidders, all liens and delinquent property at such delinquent sales.

This proceeding shall be designated as Seventh Avenue Lighting District Number One Passed and adopted by the said Council of the said City of San Diego, California,

this 1st day of October, 1940, by the following vote, to-wit: YEAS - Councilmen: Simpson, Weggenman, Housh, Fish, Knox, Flowers and Mayor Benbough

NAYS - Councilmen: None ABSENT-Councilmen: None

> ATTEST: P. J. BENBOUGH Mayor of the City of San Diego, California

(SEAL)

FRED W. SICK

City Clerk of the City of San Diego, California By AUGUST M. WADSTROM,

Deputy

I HEREBY CERTIFY that the above and foregoing resolution was passed by the Council of the said City of San Diego, at the time and by the vote, above stated.

FRED W. SICK

(SEAL)

City Clerk of the City of San Diego, California By AUGUST M. WADSTROM,

Deputy

RESOLUTION OF INTENTION NO. 72350 Eighth Avenue Lighting District No. 1

RESOLVED, that it is the intention of the Council of the City of San Diego, California, pursuant to the provisions of the "Lighting District Ordinance of 1938", to order the following work to be done and improvement to be made in said City, to-wit:

The furnishing of electric current for the lighting of the ornamental street light located on EIGHTH AVENUE between the northerly line of Pennsylvania Avenue produced easterly and a line parallel to and distant 125 feet north of the north line of Brookes Avenue; and on PENNSYLVANIA AVENUE between the west linecof Eighth Avenue and the east line of the alley in Block 7, Crittenden's Addition, produced south, in the City of San Diego, California.

Such furnishing of electric current shall be for the period of one year, from and

including January 1, 1941, to-wit, to and including December 31, 1941.

Said work of improvement shall be done in all respects according to, at the places shown by, and of the materials provided for, in the plans and specifications therefor to be prepared by the City Engineer of said City and furnished to this Council, as hereinafter set forth.

That the exterior boundaries of the district in said City of San Diego to be benefited by said improvement, and to be assessed to pay the costs and expenses of said improvement, and to be known as the assessment district, are hereby specified as follows, to-wit:

Beginning at the point of intersection of the north line of Pennsylvania Avenue as it formerly existed, with the east line of the alley in Block 7, Crittenden's Addition; thence east along the original north line of Pennsulvania Avenue to an intersection with the west line of Eighth Avenue; thence southeasterly in a direct line to the point of intersection of the original center line of Pennsylvania Avenue with the east line of Eighth Avenue; thence east along the original center line of Pennsylvania Avenue a distance of 90.00 feet to a point; thence south along a line parallel to and distant 90.00 feet east of the east line of Eighth Avenue and its southerly prolongation, to an intersection with a line parallel to and distant 125 feet north of the north line of Brookes Avenue; thence west along a line parallel to and distant 125 feet north of the north line of Brookes Avenue to an intersection with the east line of the Alley in Block 8, Crittenden's Addition; thence north along the east line of said alley and its northerly prolongation to the point or place of beginning; excepting therefrom all public streets, roads, alleys, avenues and highways. Said Council does hereby order that the entire amount of the costs and expenses

of said improvement shall be assessed upon the district above described. That the proposed improvement is hereby referred to the City Engineer of said City, and said City Engineer is hereby directed to make and file, with the Clerk of said Council,

a report, in writing, presenting the following:

1. Plans and specifications for the work required in order to make said improvements;

2. An estimate of the cost of said improvement and of the incidental expenses in connection therewith;

3. A diagram showing the district referred to, and also the boundaries and dimensions of the respective subdivisions of the land within said district, each of which sub-

divisions shall be given a separate number in red ink upon said diagram.

4. A proposed assessment of the total amount of the costs and expenses of the proposed improvement upon the several subdivisions of land in said district in proportion to the estimated benefits to be received by such subdivisions, respectively, from said improvement. Said assessment shall refer to such subdivisions upon said diagram, by the respective red ink numbers thereof, and shall show the names of the owners, if known, otherwise designating them as unknown. No mistake in the name of the owners of any parcel of land shall affect the validity of the assessment thereon.

5. BE IT FURTHER RESOLVED, that this Council by virtue of authority vested in it by provisions of "Lighting District Ordinance of 1938" does hereby determine to exercise the right, to the exclusion of all other bidders, to acquire in the name of the City of San Diego, California, at the sale for any delinquency arising from the non-payment of any assessment which shall be made and levied in these proceedings, any lien which shall accrue, or any property which is required to be sold, under the provisions of said ordinance appertaining to said proceedings, for the non-payment of any such assessment or any delinquency

incurred by the non-payment thereof. 6. That the Auditor and Comptroller of the City of San Diego, California, be, and he is hereby designated for the purpose and is hereby directed to attend at any sale of property to be made for any delinquency of any assessment to be made and levied in this proceeding and at such sale he is hereby empowered to bid in and acquire, in the name of the City of San Diego, California, to the exclusion of other bidders, all liens and delin-

quent property at such delinquent sales.

This proceeding shall be designated as EIGHTH AVENUE LIGHTING DISTRICT NO. 1. Passed and adopted by the said Council of the said City of San Diego, California, this 1st day of October, 1940, by the following vote, to-wit: YEAS - Councilmen: Simpson, Weggenman, Housh, Fish, Knox, Flowers and Mayor Benbough NAYS - Councilmen: None ABSENT-Councilmen: None

(SEAL)

ATTEST: P. J. BENBOUGH Mayor of the City of San Diego, California FRED W. SICK City Clerk of the City of San Diego, California By AUGUST M. WADSTROM,

Deputy I HEREBY CERTIFY that the above and foregoing resolution was passed by the Council of the said City of San Diego, at the time and by the vote, above stated. FRED W. SICK

City Clerk of the City of San Diego, California. (SEAL)

. By AUGUST M. WADSTROM,

Deputy

RESOLUTION OF INTENTION NO. 72351 La Jolla Lighting District Number One.

RESOLVED, that it is the intention of the Council of the City of San Diego, California, pursuant to the provisions of the "Lighting District Ordinance of 1938", to order the following work to be done and improvement to be made, in said City, to-wit: The furnishing of electric current for the lighting of the ornamental street lights located on the following streets, in the City of San Diego, California, to-wit:

LA JOLLA BOULEVARD between the westerly production of the southerly line of Genter Street and the southeasterly line of Prospect Street;

PROSPECT STREET between La Jolla Boulevard and Cave Street; PROSPECT PLACE between Cave Street and Blue Bird Lane; GIRARD AVENUE between Silverado Street and Prospect Street; HERSCHEL AVENUE between Silverado Street and Prospect Street; and WALL STREET between Girard Avenue and Ivanhoe Avenue.

Such furnishing of electric current shall be for the period of one year from and including January 1, 1941, to-wit, to and including December 31, 1941.

Said work of improvement shall be done in all respects according to at the places shown by, and of the materials provided for, in the plans and specifications therefor to be hereafter prepared by the City Engineer of said City, and furnished to this Council, as

hereinafter set forth.

That the exterior boundaries of the district in said City of San Diego to be benefited by said improvement, and to be assessed to pay the costs and expenses thereof, and to be known as the assessment district, are hereby specified as follows, to-wit: Beginning at the southeasterly corner of Lot 20, Block 10, First Addition to South La Jolla; thence westerly along the southerly line of said Lot 20 to the southwesterly corner thereof; thence northerly along the westerly lines of Lots 20 and 24, Block 10, First Addition to South La Jolla to the northwesterly corner of said Lot 24; thence northerly in a direct line to the southwesterly corner of Lot 17, Block 8, La Jolla Beach; thence northerly along a line parallel to and distant 100 feet westerly from the westerly line of La Jolla Boulevard to the northwesterly corner of Lot 24, Block 8, La Jolla Beach; thence easterly along the northerly line of said Lot 24, to the southwesterly corner of Lot 1, Block 8, La Jolla Beach; thence northerly along the westerly line of said Lot 1 to the northwesterly corner thereof; thence northeasterly in a direct line to the southwesterly corner of Block A, F.T.Scripps Addition; thence northerly along the westerly line of said Block A, to the northwesterly corner thereof; thence westerly along the southerly line of La Jolla Park to a point distant 140 feet westerly from the westerly line of La Jolla Boulevard; thence northerly along a line parallel to and distant 140 feet westerly from the westerly line of La Jolla Boulevard to the southerly line of Pearl Street; thence northwesterly in a direct line to the southwesterly corner of Lot 8, Block 14, La Jolla Park; thence northerly along the westerly line of said Lot 8 to the northwesterly corner thereof; thence easterly along the northerly line of said Lot 8 to the southwesterly corner of Lot 7; Block 14, La Jolla Park; thence northerly along the westerly line of said Lot 7 and its northerly prolongation to the southeasterly line of Ravina Street; thence northerly in a direct line to the intersection of the northwesterly line of La Jolla Boulevard with the southeasterly prolongation of the southwesterly line of Lot 17, Block 15, La Jolla Park; thence northwesterly in a direct line to the most westerly corner of said Lot 17; thence northeasterly along the northwesterly lines of Lots 17, 18, 19 and 20, Block 15, La Jolla Park to the most northerly corner of said Lot 20; thence northwesterly along the southwesterly line of Lot 1, Block 15, La Jolla Park; to the most westerly corner thereof; thence northeasterly along the northwesterly line of said Lot 1 to the most northerly corner thereof; thence northwesterly in a direct line to the most westerly corner of Lot 27, Block 17, La Jolla Park; thence northeasterly along the northwesterly lines of Lots 27 to 49, inclusive, Block 17, La Jolla Park to the most northerly corner of said Lot 49; thence southeasterly along the northeasterly line of said Lot 49 to the southwesterly line of Cuvier Street; thence northeasterly in a direct line to the most southerly corner of Lot 12, Block 35, La Jolla Park; thence northwesterly along the northeasterly line of Cuvier Street to the southeasterly line of Coast Boulevard; thence northeasterly along the southeasterly line of Coast Boulevard to an intersection with the northwesterly prolongation of the northeasterly line of Lot 4, Block 35, La Jolla Park; thence southeasterly in a direct line to the most westerly corner of Lot 13, Block 35, La Jolla Park; thence northeasterly along the northwesterly lines of Lots 13, 14 and 15, Block 35, La Jolla Park, to the most northerly corner of said Lot 15; thence easterly in a direct line to the most westerly corner of Lot 16, Block 55, La Jolla Park; thence northeasterly in a direct line to the most northerly corner of Lot 25, Block 55, La Jolla Park; thence northwesterly along the southwesterly line of Lot 26, Block 55, La Jolla Park to the most westerly corner: thereof; thence northeasterly along the northwesterly lines of Lots 26 to 31, inclusive, Block 55, La Jolla Park to the most northerly corner of said Lot 31; thence northeasterly in a direct line to the southwesterly corner of Lot 5, The Terrace subdivision; thence northwesterly along the southwesterly line of said Lot 5, to the most westerly corner thereof; thence northeasterly along the southeasterly line of the alley in the Terrace Subdivision and its northeasterly prolongation, to the southwesterly line of Ocean Street; thence north easterly in a direct line to a point on the northeasterly line of Ocean Street distant 100 feet southeasterly from the southeasterly line of Coast Boulevard South; thence northeasterly in a direct line to the most northerly corner of Lot 31, The Park Subdivision; thence easterly in a direct line to the point of intersection of the easterly line of Girard Avenue with a line parallel to and distant 50 feet northerly from the northerly line of Prospect Street; thence easterly along said parallel line to the northwesterly line of Cave Street; thence southeasterly in a direct line to the most northerly corner of Lot 1, Block 48, La Jolla Park; thence southeasterly along the northeasterly lines of Lots 1 to 14, inclusive, Block 48, La Jolla Park to the most easterly corner of said Lot 14; thence southeasterly in a direct line to the most northerly corner of Lot 9, Block 46, La Jolla Park; thence southeasterly along the northeasterly lines of Lots 9 and 10, Block 46, La Jolla Park to the most easterly corner of said Lot 10; thence southeasterly in a direct line to the most northerly corner of Lot 14, Block 45, La Jolla Park; thence southeasterly along the northeasterly line of said Lot 14 to the most easterly corner thereof; thence southwesterly along the northwesterly line of Blue Bird Lane to the most southerly corner of Lot 1, Block 44, La Jolla Park; thence northwesterly along the southwesterly line of said Lot 1 to the most westerly corner thereof; thence northwesterly in a direct line to the most southerly corner of Lot 17, Block 47, La Jolla Park; thence northwesterly along the southwesterly lines of Lots 17 and 1, Block 47, La Jolla Park to the most westerly corner of said Lot 1; thence southwester ly in a direct line to the most southerly corner of Lot 9, Block 49, La Jolla Park; thence northwesterly along the southwesterly lines of Lots 9 to 16, inclusive, Block 49, La Jolla Park to the most westerly corner of said Lot 16; thence southwesterly along the southeasterly line of Lot 1, Block 49, La Jolla Park to the most southerly corner of said Lot 1; thence westerly in a direct line to the southeasterly corner of Lot 25, Block 51, La Jolla Park; thence southwesterly along the southeasterly line of said Lot 25, to the most southerly corner thereof; thence northwesterly along the southwesterly line of said Lot 25, to the most westerly corner thereof; thence northwesterly in a direct line to the most southerly corner of Lot 19, Block 52, La Jolla Park; thence northerly along the westerly line

of said Lot 19, and its northerly prolongation to the northerly line of the alley in said Block 52; thence westerly along the northerly line of said alley to the easterly line of Ivanhoe Avenue; thence northwesterly in a direct line to the southeasterly corner of Lot 36, Block 53, La Jolla Park; thence westerly along the southerly line of said Lot 36 to the southwesterly corner thereof; thence southerly along the easterly line of the alley in said Block 53 to a point distant 25 feet northerly from the northerly line of Wall Street; thence easterly along a line parallel to and distant 25 feet northerly from the northerly line of Wall Street to the westerly line of Ivanhoe Avenue; thence southerly along the westerly line of Ivanhoe Avenue to a point distant 25 feet southerly from the southerly line of Wall Street; thence westerly along a line parallel to and distant 25 feet southerly from the southerly line of Wall Street to a point distant 140 feet easterly from the easterly line of Herschel Avenue; thence southerly along a line parallel to and distant 140 feet easterly from the easterly line of Herschel Avenue to the northerly line of Silverado Street; thence westerly along the northerly line of Silverado Street to a point distant 140 feet westerly from the westerly line of Girard Avenue; thence northerly along a line parallel to and distant 140 feet westerly from the westerly line of Girard Avenue to a point distant 75 feet southerly from the southeasterly line of Prospect Street; thence westerly in a direct line to the southwesterly corner of Lot 1, Block 38, La Jolla Park; thence southwesterly in a direct line to the southeasterly corner of Lot 28, Block 37, La Jolla Park; thence westerly along the southerly line of said Lot 28, to the southwesterly corner thereof; thence southerly in a direct line to the southeasterly corner of Lot 3, Block 37, La Jolla Park; thence westerly along the southerly line of said Lot 3, to the southwesterly corner thereof; thence southerly in a direct line to the point of intersection of the westerly line of Eads Avenue with the northerly line of Silverado Street; thence westerly along the northerly line of Silverado Street to the easterly line of Draper Avenue; thence southerly in a direct line to the south easterly corner of Lot 19, Block 33, La Jolla Park; thence westerly along the southerly line of said Lot 19, and its westerly prolongation to the center line of the closed alley in said Block 33; thence southerly along said center line to an intersection with the easterly prolongation of the southerly line of Lot 2, Block 33, La Jolla Park; thence westerly in a direct line to the southwesterly corner of said Lot 2; thence southerly in a direct line to the southeasterly corner of Lot 23, Block 18, La Jolla Park; thence westerly along the south erly line of said Lot 23 to the southwesterly corner thereof; thence southerly along the easterly lines of Lots 1 to 7, inclusive, Block 18, La Jolla Park and along the southerly prolongation of the easterly line of said Lot 7 to the original center line of Ravina Street; thence southwesterly along the original center line of Ravina Street to an intersection with the northerly prolongation of the easterly line of Lot 1, Block 13, La Jolla Park; thence southerly along the northerly prolongation of the easterly line of Lot 1, and along the easterly lines of Lots 1, 2 and 3, Block 13, La Jolla Park, and along a line parallel to and distant 140 feet easterly from the easterly line of La Jolla Boulevard to the southerly line of La Jolla Park; thence westerly along the southerly line of La Jolla Park to the northeasterly corner of Lot 1, Block 1, F.T.Scripps Addition; thence southerly along the easterly line of said Lot 1, to the southeasterly corner thereof; thence southwesterly in a direct line to the northeasterly corner of Lot 1, Block 2, F. T. Scripps Addition; thence southerly along the easterly line of said Lot 1 and its southerly prolongation to the northerly line of Genter Street; thence westerly along the northerly line of Genter Street and its westerly prolongation to the point or place of beginning; excepting therefrom all public streets, roads, alleys, avenues and highways.

Said Council does hereby order that the entire amount of the costs and expenses

of said improvement shall be assessed upon the district above described.

That the proposed improvement is hereby referred to the City Engineer of said City, and said City Engineer is hereby directed to make and file, with the Clerk of said Council, a report, in writing, presenting the following:

1. Plans and specifications for the work required in order to make said improve-

ments;

2. An estimate of the cost of said improvement and of the incidental expenses in connection therewith;

3. A diagram showing the district referred to, and also the boundaries and dimensions of the respective subdivisions of the land within said district, each of which sub-

divisions shall be given a separate number in red ink upon said diagram.

4. A proposed assessment of the total amount of the costs and expenses of the proposed improvement upon the several subdivisions of land in said district in proportion to the estimated benefits to be received by such subdivisions, respectively, from said improvement. Said assessment shall refer to such subdivisions upon said diagram by the respective red ink numbers thereof, and shall show the names of the owners, if known, otherwise designating them as unknown. No mistake in the name of the owner of any parcel of land shall affect the validity of the assessment thereon.

5. BE IT FURTHER RESOLVED, that this Council by virtue of authority vested in it by provisions of "Lighting District Ordinance of 1938" does hereby determine to exercise the right, to the exclusion of all other bidders, to acquire in the name of the City of San Diego, California, at the sale for any delinquency arising from the non-payment of any assessment which shall be made and levied in these proceedings, any lien which shall accrue, or any property which is required to be sold, under the provisions of said ordinance appertaining to said proceedings, for the non-payment of any such assessment or any delinquency

incurred by the non-payment thereof.

6. That the Auditor and Comptroller of the City of San Diego, California, be, and he is hereby designated for the purpose and is hereby directed to attend at any sale of property to be made for any delinquency of any assessment to be made and levied in this proceeding and at such sale he is hereby empowered to bid in and acquire, in the name of the City of San Diego, California, to the exclusion of other bidders, all liens and delinquent property at such delinquent sales.

This proceeding shall be designated as La Jolla Lighting District Number One. Passed and adopted by the said Council of the said City of San Diego, California,

this 1st day of October, 1940, by the following vote, to-wit:

YEAS - Councilmen: Simpson, Weggenman, Housh, Fish, Knox, Flowers and Mayor Benbough

NAYS - Councilmen: None ABSENT-Councilmen: None

(SEAL)

ATTEST: P. J. BENBOUGH

Mayor of the City of San Diego, California

FRED W. SICK

City Clerk of the City of San Diego, California

By AUGUST M. WADSTROM

Deputy
I HEREBY CERTIFY that the above and foregoing resolution was passed by the Council of the said City of San Diego, at the time and by the vote, above stated.
FRED W. SICK

(SEAL)

City Clerk of the City of San Diego, California By AUGUST M. WADSTROM,

Deputy

RESOLUTION NO. 72352 A RESOLUTION DETERMINING AND DECLARING THAT THE PUBLIC INTEREST, CONVENIENCE AND NECESSITY OF THE CITY OF SAN DIEGO, CALIFORNIA, AND THE INHABITANTS THEREOF, REQUIRE THE CONSTRUCTION, OPERATION, AND MAINTENANCE OF DRAIN PIPES UPON PORTIONS OF LOTS 523 AND 556, TALMADGE PARK UNIT NO. 3, IN SAID CITY; AND THAT THE PUBLIC

INTEREST, CONVENIENCE AND NECESSITY DEMAND THE ACQUISITION OF EASEMENTS NECESSARY FOR THE CONSTRUCTION, OPERATION AND MAINTENANCE OF SAID DRAIN PIPES AND FOR EARTH EMBANKMENT SLOPE RIGHTS; DECLARING THE INTENTION OF THE CITY OF SAN DIEGO TO ACQUIRE SAID EASEMENTS AND RIGHTS UNDER EMINENT DOMAIN PROCEEDINGS; AND DIRECTING THE CITY ATTORNEY OF THE CITY OF SAN DIEGO TO COMMENCE AN ACTION IN

THE SUPERIOR COURT OF THE COUNTY OF SAN DIEGO, STATE OF CALIFORNIA, FOR THE PURPOSE OF CONDEMNING AND ACQUIRING SAID EASEMENTS AND RIGHTS. BE IT RESOLVED By the Council of The City of San Diego, as follows:

Section 1. That the public interest, convenience and necessity of The City of San Diego, State of California, and the inhabitants thereof, require the construction, operation and maintenance of drain pipes upon portions of Lots 523 and 556, Talmadge Park Unit No. 3, in The City of San Diego, County of San Diego, State of California, according to Map thereof No. 1900, on file in the office of the County Recorder of said San Diego County.

Section 2. That the public interest, convenience and necessity of said City, and of the inhabitants thereof demand the acquisition of certain easements necessary for the construction, operation and maintenance of said drain pipes and for earth embankment slope rights upon portions of said Lots 523 and 556, Talmadge Park Unit No. 3, as hereinbefore described.

Section 3. That the easements to be acquired by said City hereinabove referred to are described as follows, to-wit:

PARCEL NO. 1: That portion of Lot 523, Talmadge Park Unit No. 3, according to the Map thereof No. 1900, filed in the Office of the County Recorder of the County of San Diego, State of California, particularly described as follows, to-wit:

Commencing at the northwest corner of said Lot 523; thence east along the north line of said Lot 523, a distance of 84.67 feet to the northeast corner thereof; thence south along the east line of said Lot 523, a distance of 50.00 feet to a point; thence west on a line parallel with the north line of said Lot 523, a distance of 84.67 feet to an intersection with the west line of said Lot 523; thence north along the west line of said Lot 523, a distance of 50.00 feet to the point of commencement; containing 4233.5 square feet.

PARCEL NO. 2:

That portion of Lot 556, Talmadge Park Unit No. 3, according to the Map thereof No. 1900, filed in the Office of the County Recorder of the County of San Diego, State of

California, particularly described as follows, to-wit:

Commencing at the southwest corner of said Lot 556; thence east along the south line of said Lot 556, a distance of 125.00 feet to the southeast corner thereof; thence north along

west on a line parallel with the south line of said Lot 556, a distance of 125.00 feet to an intersection with the west line of said Lot 556; thence south along the west line of said Lot 556, a distance of 60.00 feet to the point of commencement; containing 7500 square feet.

Section 4. That the taking and acquiring by said City of San Diego of the easements hereinbefore described is deemed necessary for the construction, operation and maintenance of said drain pipes by The City of San Diego and the inhabitants thereof for municipal purposes; that such use is a public use, and that for such public use it is necessary that said The City of SSan Diego condemn and acquire the said easements hereinbefore described.

Section 5. That the City Attorney of said The City of San Diego be, and he is hereby authorized and directed to commence an action in the Superior Court of the State of California, in and for the County of San Diego, in the name and on behalf of said The City of San Diego against all owners and claimants of the above described lands, for the purpose of condemning and acquiring said easements for the use of said City, as aforesaid.

Section 6. That the public necessity and convenience require, and it is hereby ordered that the plaintiff in said condemnation action, to-wit: The City of San Diego, take immediate possession and use of all, or any portion, of the easements sought to be condemned therein, upon complying with the requirements of the law applicable thereto.

Approved as to form by MOREY P. LEVENSON Passed and adopted by the said Council of the said City of San Diego, California, this 1st day of October, 1940, by the following vote, to-wit:

YEAS - Councilmen: Simpson, Weggenman, Housh, Fish, Knox, Flowers and Mayor Benbough

NAYS - Councilmen: None

ABSENT-Councilmen: None

(SEAL)

ATTEST: P. J. BENBOUGH Mayor of the City of San Diego, California FRED W. SICK City Clerk of the City of San Diego, California

By AUGUST M. WADSTROM, Deputy

I HEREBY CERTIFY that the above and foregoing resolution was passed by the Council of the said City of San Diego, at the time and by the vote, above stated. FRED W. SICK

(SEAL)

City Clerk of the City of San Diego, California By AUGUST M. WADSTROM,

Deputy

RESOLUTION NO. 72353

WHEREAS, the City Manager has recommended that the City purchase a portion of Lots 10, 11, 12 and 17, in Block 79, of Ocean Beach, according to Map thereof No. 279 filed in the office of the County Recorder of San Diego County, California, for recreational purposes, for the sum of \$500.00, said recommendation being filed in the office of the City Clerk under Document No. 323213; NOW, THEREFORE,

BE IT RESOLVED, By the Council of The City of San Diego, as follows: That the City Manager be, and he is hereby authorized to purchase for recreational purposes, as particularly described in said Document No. 323213, the following described real property, to-wit:

Lots 10, 11 and 12, except the southeasterly 25 feet thereof; and all of Lot 17, all being in Block 79, of Ocean Beach, in the City of San Diego, County of San Diego, State of California, according to Map thereof No. 279 filed in the office of the County Recorder of San Diego County, California, May 28, 1887; excepting those portions thereof, if any, now or heretofore lying below the mean high tide line of the Pacific Ocean;

(the (east line of said lot 556 a distance of 60.00 feet to a point;

thence

for the sum of Five Hundred Dollars (\$500.00); and said City Manager is hereby authorized to draw requisition on "Outlay" (Purchase, various properties), General Appropriations, as provided by Section 34 of Ordinance No. 1880 (New Series) of the ordinances of said City, in the amount hereinabove set forth.

BE IT FURTHER RESOLVED, that the City Manager be, and he is hereby authorized to expend the sum of Five Dollars (\$5.00), or any portion thereof, necessary for the payment of one-half of any escrow charges or incidental expenses in connection with the purchase of said property, said funds to be withdrawn by requisition of the City Manager from said "Outlay" (Purchase, various properties), General Appropriations.

Approved as to form by H. B. DANIEL

Passed and adopted by the said Council of the said City of San Diego, California, this 1st day of October, 1940, by the following vote, to-wit: YEAS - Councilmen: Simpson, Weggenman, Housh, Fish, Knox, Flowers and Mayor Benbough

NAYS - Councilmen: None

ABSENT-Councilmen: None

(SEAL)

ATTEST: P. J. BENBOUGH
Mayor of the City of San Diego, California
FRED W. SICK
City Clerk of the City of San Diego, California
By AUGUST M. WADSTROM,

Deputy
I HEREBY CERTIFY that the above and foregoing resolution was passed by the Council
of the said City of San Diego, at the time and by the vote, above stated.

(SEAL)

FRED W. SICK
City Clerk of the City of San Diego, California
By AUGUST M. WADSTROM,

Deputy

RESOLUTION OF INTENTION NO. 72354 Monroe Avenue and Ohio Street

RESOLVED, that it is the intention of the Council of The City of San Diego, California, to order the following work to be done and improvement to be made in said City, to-wit:

That a portion of MONROE AVENUE, in said City, between the east line of 30th Street and the west line of Ohio Street, be graded, and the subgrade prepared and paved with a two-inch asphalt concrete wearing surface laid upon a four inch asphalt concrete base; and that Portland cement concrete curb, Portland cement concrete sidewalk, and cast iron water main, connections, fittings and appurtenances be constructed therein.

That the said work hereinabove described on MONROE AVENUE, between the east line of 30th Street and the west line of Ohio Street, shall be done to the modified grade shown and indicated upon the plans and profiles on file in the office of the City Clerk of said City, and hereinafter referred to; and reference is hereby made to said plans and profiles

for the description of the grade at which the work is to be done.

That a portion of OHIO STREET, in said City, between the south line of Madison Avenue and the westerly prolongation of the south line of Tract 3, Partition of the East 1/2 of Pueblo Lot G, be graded, and the subgrade prepared and paved with a two inch asphalt concrete wearing surface laid upon a four inch asphalt concrete base; and that Portland cement concrete sidewalk, cast iron water main, connections, fittings and appurtenances and copper water service connections and appurtenances be constructed therein.

All of the said work hereinbefore generally described shall be constructed in the manner, at the locations, within the limits, of the materials, and of the dimensions as shown upon and in accordance with the plans, profiles, drawings, typical cross-sections and specifications therefor contained in Document No. 323027, on file in the office of the City Clerk of said City, and copies of which are on file in the office of the City Engineer of said City, and by this reference thereto all said plans, profiles, drawings, typical cross-

sections and specifications are made a part hereof.

The said Council hereby determines and dec

The said Council hereby determines and declares that serial bonds shall be issued to represent each assessment of twenty-five dollars or more remaining unpaid after the full expiration of thirty days from the date of the warrant, to represent the expenses of said work and improvement. Said serial bonds shall extend over a period ending nine years from the second day of January next succeeding the fifteenth day of the next October following their date, and an even annual propertion of the principal sum thereof shall be payable by coupon on the second day of January every year after the fifteenth day of the next October following their date until the whole is paid. Said bonds shall bear interest at the rate of six per cent per annum, interest payable semi-annually by coupon, on all sums unpaid until the whole of said principal and interest are paid. Said bonds shall be issued and the principal and interest thereof shall be paid under and in pursuance of the Improvement Act of 1911, and amendments thereto.

That the contemplated work and improvement hereinbefore mentioned is in the opinion of said Council of more than local and ordinary public benefit, and the expenses of such work and improvement are made chargealbe upon the district hereinafter described, and said Council does hereby declare said district to be the district benefited by said work and improvement, and to be assessed to pay the costs and expenses thereof. Said district is described as follows, to-wit: All that real property in the said City of San Diego included within the exterior boundary lines of said district, as shown upon that certain plat No. 1775, indicating the exterior boundary lines of such district, which plat, approved by the Council, is on file in the office of the City Engineer of said City; excepting therefrom all public streets, roads, alleys, avenue and highways. Reference is hereby made to said plat for a particular description of such district.

The Council in accordance with the provisions of Art. XII of the Charter of said City, have ascertained and declared by the adoption of Resolution No. 72298, adopted on the 24th day of September, 1940, that the prevailing rate of per diem wages paid by private employers in the said City of San Diego, for the same quality of service for a day of eight (8)hours for each craft, labor, type of workman or mechanic needed to execute said work, is assfollows:

,	,	Per 8 hour day	Per hour
Asphalt raker		\$ 5.00	\$ 0.625
Asphalt spreader	,	5.00	0.625
Auto mechanic		6.00	0.75
Backfill machine operator		6.00	0.75
Blacksmith		6.00	0.75
Blademan		. 6.00	0.75
Bricklayer		12.00	1.50
Bricklayer tender.		7.00	0.875
Bulldozer operator		6.00	0.75
Bulldozer operator over 50 HP		10.00	1.25
Carpenter	•	8.00	1.00
Caulker		6.00	0.75

		Per 8 hour day	Per hour
Cement finisher	•	\$10.00	\$1.25
Clerk	, `	6.00	0.75
Compressor operator		10.00	1.25
Concrete mixerman		7.00	0.875
Concrete spreader	•	5.00	0.625
Confrete tamper	•	5.00	0.625
Crane operator		9.00	1.125
Driller	•	7.00	0.875
Drill sharpener		6.00	0.75
Electrician	•	10.00	1.25
Engineer, hoisting		- 10.00	1.25
Engineer, asphalt plant		10.00	1.25
Finish machine operator	•	6.00	0.75
Form setter	3	6.00	0.75
Jackhammer man		7.00	0.875
Kettleman, asphalt or lead	3	6.00	0.75
Laborer, common		5.00	0.625
Materialman		6.00	0.75
Pipelayer		6.00	0.75
Plumber		10.00	1.25
Powderman		6.00	0.75
Pumpman		6.00	0.75
Reinforcing steel worker		10.00	1.25
Road grader operator	•	6.00	0.75
Roller operator	•	10.00	1.25
Shovel operator, 1 yard as	nd over	. 10. 00	1.25
Shovel operator, less than	ı l yard	8.00	1.00
Shovel fireman and watchme	an ·	7.00	0.875
Shovel oiler		6.00	0.75
Teamster		5.00	0.625
Tractor operator, over 50	HP	10.00	1.25
Tractor operator, 50 HP as	nd under	6.00	0.75
Time keeper	*	6:00	0.75
Trenching machine operator		10.00	1.25
Truck driver, 15,500 lbs	and under	5.44	0.68
Truck driver, over 15,500	lbs	6,00	0.75
Watchman		5.00	0.625
Welder		11.00	1.375
Skilled labor not above 1:		8.00	1.00
Legal holidays, including			
a fixa day wask and ather	a arrame ima ish	an manustrad has	1011 to be set?

for at the rate of time and one half.

NOTICE IS HEREBY GIVEN, that on Tuesday, the 29th day of October, 1940, at 10:00 o'clock A.M., in the Council Chamber of the City Hall of said The City of San Diego, any and all persons having any objections to the proposed work or improvement, to the grade at which said work is to be done, or to the extent of the district to be assessed to pay the costs and expenses of said proposed work or improvement, may appear before said Council and show cause why said proposed improvement should not be carried out in accordance with this

a five day week, and other overtime when permitted by law, to be paid

That the Clerk of said City be, and he is hereby directed to cause this Resolution of Intention to be published twice in the San Diego Union, a daily newspaper published and

circulated in said City, and hereby designated for that purpose by the Council.

That the Clerk of said City be and is hereby directed to mail notice

That the Clerk of said City be, and is hereby directed to mail notice of the adoption of this Resolution of Intention, postage prepaid, to all persons owning real property proposed to be assessed, whose names and addresses appear on the last equalized County Assessment Roll, at his address as shown upon such roll, and to any person, whether owner in fee or having a lien upon, or legal or equitable interest in any land within said proposed district, who has filed his name and address and the designation of the land in which he is interested with the Clerk of said City, all in the time, form and manner required by law.

The Clerk of said City shall, upon completion of the mailing of said notices, file with the City Council an affidavit setting forth time and manner of the compliance with the

above requirements for mailing such notices.

That the City Engineer of said City shall, after the adoption of this Resolution of Intention, cause to be conspicuously posted along the line of said contemplated work or improvement, at not more than three hundred feet in distance apart, but not less than three in all, notices of the passage of this Resolution of Intention, and when the work to be done is only upon an entire crossing or intersection, or any part thereof, he shall cause such notices to be conspicuously posted in front of each quarter block or irregular block liable to be assessed, and when the work is chargeable upon a district, he shall cause such notices to be conspicuously posted upon all open streets within such district at not more than three hundred feet in distance apart on each street so posted; all in the time, form and manner required by law; and thereupon said City Engineer shall cause to be filed in the office of the City Clerk of said City, an affidavit showing the posting of said notices of improvement.

All of the herein proposed work shall be done in pursuance of an Act of the Legislature of the State of California, designated as the "Improvement Act of 1911," approved April 7, 1911, and amendments thereto.

Passed and adopted by the said Council of the said City of San Diego, California,

this 1st day of October, 1940, by the following vote, to-wit:
YEAS - Councilmen: Simpson, Weggenman, Housh, Fish, Knox, Flowers and Mayor Benbough

NAYS - Councilmen: None ABSENT-Councilmen: None

(SEAL)

Resolution.

ATTEST: P. J. BENBOUGH
Mayor of the City of San Diego, California
FRED W. SICK

City Clerk of the City of San Diego, California
By AUGUST M. WADSTROM,

I HEREBY CERTIFY that the above and foregoing resolution was passed by the Council of the said City of San Diego, at the time and by the vote, above stated.

FRED W. SICK
City Clerk of the City of San Diego, California
By AUGUST M. WADSTROM,

(Seal)

RESOLUTION NO. 72355

WHEREAS, the City Manager has recommended that the City purchase a right of way for drainage purposes, 26 feet in width and affecting a small parcel of highway frontage approximately 104.3 feet of 209 feet in depth, through a portion of Lot 5, in Pueblo Lot 1105, according to the Partition Map of Pueblo Lots 1104 and 1105, filed in Superior Court Case No. 1029, in the office of the County Clerk of San Diego County, California, for the sum of \$150.00, said recommendation being filed in the office of the City Clerk under Document No. 323211; NOW, THEREFORE,

BE IT RESOLVED, By the Council of The City of San Diego, as follows:

That the City Manager be, and he is hereby authorized to purchase a right of way for drainage purposes, as particularly described in said Document No. 323211, through the following described real property, to-wit:

All that portion of Lot 5, in Pueblo Lot 1105, according to the Partition Map of Pueblo Lots 1104 and 1105, filed in Superior Court Case No. 1029, in the office of the

County Clerk of San Diego County, California, described as follows, to-wit:

The easterly 26 feet of that certain tract or parcel of land described in deed from William M. Peck and Harriett C. Peck, husband and wife, to Fred Lust and Paul R. Acebedo, dated August 23, 1921, recorded in Book 855, at page 364, of Deeds, records of the County Recorder of the County of San Diego, State of California, excepting therefrom that portion of said Lot 5 described in that certain deed of easement for highway purposes from Mary Lust and Paul R. Acebedo, a single man, to The City of San Diego, dated October 1, 1929, recorded October 24, 1929, in Book 1688, at page 372, of Deeds, records of said County Recorder; for the sum of One Hundred Fifty Dollars (\$150.00); and said City Manager is hereby authorized to draw requisition on "Outlay" (Purchase, various properties), General Appropriations, as provided by Section 34 of Ordinance No. 1880 (New Series) of the ordinances of said City, in the amount hereinabove set forth.

Approved as to form by H. B. DANIEL Passed and adopted by the said Council of the said City of San Diego, California,

this 1st day of October, 1940, by the following vote, to-wit:

YEAS - Councilmen: Simpson, Weggenman, Housh, Fish, Knox, Flowers and Mayor Benbough

NAYS - Councilmen: None ABSENT-Councilmen: None

(SEAL)

ATTEST: P. J. BENBOUGH Mayor of the City of San Diego, California FRED W. SICK City Clerk of the City of San Diego, California By AUGUST M. WADSTROM,

Deputy I HEREBY CERTIFY that the above and foregoing resolution was passed by the Council of the said City of San Diego, at the time and by the vote, above stated.

(SEAL)

FRED W. SICK City Clerk of the City of San Diego, California By AUGUST M. WADSTROM,

Deputy

RESOLUTION NO. 72356

BE IT RESOLVED By the Council of The City of San Diego, as follows: That the City Manager or Acting Manager be, and he is hereby authorized and empowered to make, execute and deliver on behalf of The City of San Diego that certain form of contract dated July 11th, 1940, with the U.S. Forest Service, which form of contract is a rewrite of a contract made and entered into between the said City and said Forest Service, likewise dated July 11th, 1940, for financial assistance by the City to said Forest Service for the maintenance of a lookout on Lyons Peak and a Fire Guard Station in San Diego River in the vicinity of El Capitan Dam.

The rewrite is for the purpose of inserting the last paragraph enclosed in the

amended contract.

Presented by F. M. LOCKWOOD

Approved as to form by D. L. AULT Passed and adopted by the said Council of the said City of San Diego, California, this 1st day of October, 1940, by the following vote, to-wit:

YEAS - Councilmen: Simpson, Weggenman, Housh, Fish, Knox, Flowers and Mayor Benbough

NAYS - Councilmen: None ABSENT-Councilmen: None

(SEAL)

ATTEST: P. J. BENBOUGH Mayor of the City of San Diego, California

FRED W. SICK City Clerk of the City of San Diego, California By AUGUST M. WADSTROM,

Deputy passed by the Coun-I HEREBY CERTIFY that the above and foregoing resolution was cil of the said City of San Diego, at the time and by the vote, above stated.

FRED W. SICK City Clerk of the City of San Diego, California (SEAL)

By AUGUST M. WADSTROM., Deputy

RESOLUTION NO. 72357

WHEREAS, the recommendation of the City Manager, filed in the office of the City Clerk under Document No. 322671, that Right of Way Lot 134, as shown on Partition Map of Middletown made by J. E. Jackson, and filed in the office of the County Clerk of San Diego County, California, is not needed, and that the same be sold, was approved and adopted by the Council of said City on September 3, 1940; and

WHEREAS, the above described property is not needed for any useful public pur-

poses; and

WHEREAS, the appraisal of Russel Aber, filed under Document No. 323410 in the office of said City Clerk, sets a value of \$350.00 on said lot; and WHEREAS, the Council does hereby set the sum of \$500.00 as the minimum amount

they will consider for the sale of said parcel of land; NOW, THEREFORE, BE IT RESOLVED By the Council of The City of San Diego, as follows:

That the Purchasing Agent of said City be, and he is hereby authorized to publish a notice in the official newspaper of The City of San Diego of the intention of said Council to dispose of the above described property by a sale at public auction pursuant to the provisions of Section 9.03 of the Administrative Code of said City.

Approved as to form by H. B. DANIEL Passed and adopted by the said Council of the said City of San Diego, California, this 1st day of October, 1940, by the following vote, to-wit:

YEAS - Councilmen: Simpson, Weggenman, Housh, Fish, Knox, Flowers and Mayor Benbough

-NAYS - Councilmen: None

ABSENT-Councilmen: None

(SEAL)

ATTEST: P. J. BENBOUGH

Mayor of the City of San Diego, California

FRED W. SICK City Clerk of the City of San Diego, California

By AUGUST M. WADSTROM; Deputy

I HEREBY CERTIFY that the above and foregoing resolution was passed by the Council of the said City of San Diego, at the time and by the vote, above stated. FRED W. SICK

(SEAL)

City Clerk of the City of San Diego, California By AUGUST M. WADSTROM,

Deputy

RESOLUTION NO. 72358

BE IT RESOLVED, by the Council of the City of San Diego, as follows: The following claims, attached to Transmittal No. 50 of the Administration Building and Grounds Department, are hereby approved and allowed:

Grounds De	bar.omeno,	are hereby approved and arrowed:		
Claim	Order		Net Amount	Claim
				Number
9/24/40				0558
		Austin Safe & Desk Company		0559
9/11/40	0730	McKesson & Robbins, Inc.	8.63	0560
			1.76	0561
9/11/40	0732)			
,		Western Metal Supply Co.	25.74	0562
11		Pacific Chemical Company	8.79	05.63
9/18/40			10.01	0564
9/11/40	0735		6.46	0565
9/18/40	0736	_ ·		0566
9/24/40	0737			0567
1 113 1 1 1 1 1 1 1 1 1 1 1 1 1 1 1 1 1	0742			0568
11		,	4.20	0569
!!		· · · · · · · · · · · · · · · · · · ·	5.10	0570
11			672.69	0571
11 .	0748			0572
			115.50	0573
* !!		- •	12.60	0574
!!			25.45	0575
· !!			9.44	0576
11	0768	Frazee's	4.51	0577
	Claim Date 9/24/40 9/14/40 9/18/40 9/11/40 " 9/18/40 9/11/40 9/18/40 9/18/40 9/24/40 " " "	Claim Order Date Number 9/24/40 0717 9/14/40 0719 9/11/40 0730 9/18/40 0731 9/11/40 0732) 0729) " 0733 9/18/40 0734 9/11/40 0735 9/18/40 0737 " 0742 " 0745 " 0746 " 0747 " 0748 " 0749 " 0753 " 0754	Date Number 9/24/40 0717 County Stores Department 9/14/40 0719 Austin Safe & Desk Company 9/11/40 0730 McKesson & Robbins, Inc. 9/18/40 0731 Hazard Gould & Co. 9/11/40 0732) " 0729) Western Metal Supply Co. Pacific Chemical Company 9/18/40 0734 San Diego Unified School District 9/11/40 0735 Buel Town Company 9/18/40 0736 V. Wankowski & Co. 9/24/40 0737 W. P. Fuller & Co. " 0742 County Telephone Department County Garage Kelley Laundry Co. " 0747 S.D.Consolidated Gas & Electric Co. " 0748 City Water Department " 0749 Otis Elevator Company Pacific Lawnmower Company " 0753 Pacific Lawnmower Company Muehleisen Company Muehleisen Company	Claim

RESOLUTION NO. 72359

BE IT RESOLVED, By the Council of the City of San Diego, as follows: The following claims, attached to Transmittal No. 51 of the Administration Building and Grounds Department, are hereby approved and allowed:

Claim	Order	·	Net Amount	Claim
\mathtt{Date}	Number		of Claim	Number
9/27/40	0728	Balboa Venetian Blind Company	14.83	0578
11.	0743	Austin Safe & Desk Company	10.00	0579 :
!!	0750	W. E. Roberts	25.00	0580
,ii	0752	Coast Electric Company	4.14	0581
!!	0761	Blake Moffitt & Towne	93.37	0582
17	0767	Don Shira-Kelite Products	33.06	0583

RESOLUTION NO. 72360
BE IT RESOLVED by the Council of the City of San Diego, as follows:
That the Bills presented by the San Diego City & County Convention Bureau in the sum of \$1447.30, covering expenses incurred in advertising the City of San Diego thru means of securing conventions, as approved by the Advertising Control Committee under Date of September 27th, 1940, be, and the said bills are hereby approved for payment; and BE IT FURTHER RESOLVED that a requisition be and it is hereby authorized to be

drawn on the allocation setup in the Advertising and Publicity Fund of San Diego for the fiscal year 1940-41 for said amount.

RESOLUTION NO. 72361

BE IT RESOLVED by the Council of the City of San Diego, as follows: That the deed of Chester D. Gunn, Public Administrator, as administrator of the estate of Martina Brown, deceased, executed in favor of The City of San Diego, bearing date September 11, 1940, conveying to said City an easement and right of way for street purposes through, along and across portions of Lots 1, 3 and 4, Block 415, Old San Diego, according to the Map thereof made by James Pascoe in the year 1870, a copy of which Map is filed as Miscellaneous Map No. 40, in the office of the County Recorder of San Diego County, California, together with portions of the northeasterly half of Fort Stockton Drive, shown as Walnut Street on said Miscellaneous Map No. 40, closed to public use May 11, 1925, by Resolution No. 34024 of the Common Council of said City of San Diego lying contiguous to and adjoining said Lots leand 4 on the southwest, be, and the same is hereby accepted on the conditions therein expressed; and the lands therein conveyed are hereby set aside and dedicated to the public use as and for a public street; and the same are hereby named CAMINO DEL RIO:

And the City Clerk of said City is hereby authorized and directed to file the said deed of record in the office of the County Recorder of San Diego County, California,

together with a certified copy of this resolution.

RESOLUTION NO. 72362

BE IT RESOLVED by the Council of the City of San Diego, as follows: That the deed of Chester D. Gunn, Public Administrator, as administrator of the estate of Charles H. Sherman, deceased, and Chester D. Gunn, Public Administrator, as administrator of the estate of James M. Gitchell, deceased, executed in favor of The City of San Diego, bearing date September 11, 1940, conveying to said City an easement and right of way for street purposes through, along and across portions of Five Acre Lot 12, Joseph Reiner's Subdivision of Pueblo Lot 1103, according to the map thereof filed in Book 1, at

page 183 of Deeds, records of the County Recorder of San Diego County, California, be, and the same is hereby accepted on the conditions therein expressed; and the lands therein conveyed are hereby set aside and dedicated to the public use as and for a public street, and the same is hereby named CAMINO DEL RIO;

And the City Clerk of said City is hereby authorized and directed to file the said deed of record in the office of the County Recorder of San Diego County, California, to-

gether with a certified copy of this resolution.

RESOLUTION NO. 72363

That the quitclaim deed of the San Diego Gas & Electric Company, executed in favor of The City of San Diego, bearing date September 25, 1940, remising and releasing unto said City its right, title and interest in and to the east 20.00 feet and the north 20.00 feet of Lot 45, Fleischer's Addition to San Diego, according to the Map thereof No. 811, filed in the Office of the County Recorder of San Diego County, California, be, and the same is hereby accepted on the conditions therein expressed;

And the City Clerk of said City is hereby authorized and directed to file the said deed of record in the office of the County Recorder of San Diego County, California, to-

gether with a certified copy of this resolution.

RESOLUTION NO. 72364

BE IT RESOLVED by the Council of the City of San Diego, as follows:

That the deed of the Union Title Insurance and Trust Company, executed in favor
of The City of San Diego, bearing date September 12, 1940, conveying to said City portions
of Lots 62 to 71, both inclusive, in Gilcher Tract, according to the map thereof No. 1829,
filed for record in the office of the County Recorder of San Diego County, California, be,
and the same is hereby accepted on the conditions therein expressed; and the land therein
conveyed is hereby set aside and dedicated to the public use as and for a public street,
and the same is heeby named COLLEGE AVENUE;

And the City Clerk of said City is hereby authorized and directed to file the said deed of record in the office of the County Recorder of San Diego County, California, togeth-

er with a certified copy of this resolution.

R E S O L U T · I O N NO. 72365

BE IT RESOLVED by the Council of the City of San Diego, as follows:

That the deed of Walter E. Carlile and Mamie E. Carlile, executed in favor of The City of San Diego, bearing date September 18, 1940, conveying to said City an easement and right of way for sewer purposes through, along and across the north 4 feet of the south 10 feet of Lot 22, in Block 17, of City Heights, according to map thereof No. 1007, filed in the office of the County Recorder of San Diego County, California, be, and the same is hereby accepted on the conditions therein expressed:

And the City Clerk of said City is hereby authorized and directed to file the said deed of record in the office of the County Recorder of San Diego County, California, to-

gether with a certified copy of this resolution.

RESOLUTION NO. 72366

BE IT RESOLVED by the Council of the City of San Diego, as follows:

That the deed of Frank M. Linder, executed in favor of The City of San Diego,
bearing date September 23, 1940, conveying to said City Lots 1 and 2, Block 182, University
Heights, according to Amended Map thereof made by G. A. d'Hemecourt, filed in Book 8, at
page 36, et seq., of Lis Pendens, in the office of the County Recorder of San Diego County,
California, bel, and the same is hereby accepted on the conditions therein expressed; and the
land therein conveyed is hereby set aside and dedicated to the public use as and for a
public street and the same is hereby named WASHINGTON STREET;

And the City Clerk of said City is hereby authorized and directed to file the said deed of record in the office of the County Recorder of San Diego County, California, to-

gether with a certified copy of this resolution.

RESOLUTION NO. 72367

BE IT RESOLVED by the Council of the City of San Diego, as follows:

That any liability under the bond of Crowell D. Eddy executed by the said Crowell
D. Eddy and the Fidelity & Deposit Company of Maryland to The City of San Diego, dated
September 4, 1939, for any acts of said Crowell D. Eddy in the performance of his duty as
Ex-Officio City Assessor of The City of San Diego, on and after September 4, 1940, be considered as not covered by the terms of said bond; and that from and after said date of
September 4, 1940, said Fidelity & Deposit Company of Maryland as surety, be released from future liability for act act committed by the said Crowell D. Eddy subsequent to said date.

Approved as to form by HARRY S. CLARK

RESOLUTION NO. 72368

BE IT RESOLVED by the Council of the City of San Diego, as follows:
The City Attorney is hereby authorized and directed to prepare and present an ordinance transferring one hundred dollars from the Unappropriated Balance Fund to the Council's Travel Fund.

I HEREBY CERTIFY that the above and foregoing is a full, true and correct copy of of Resolutions Nos. 72304 to 72368 inclusive of the Resolutions of the City of San Diego, California, as passed and adopted by the Council of said City on the 1st day of October, 1940.

FRED W. SICK

City Clerk of the City of San Diego, California

By Helen m. Willig Deputy

RESOLUTION NO. 72369

BE IT RESOLVED by the Council of the City of San Diego, as follows: That the deed of Marguerite S. Silberberg, executed in favor of The City of San Diego, bearing date September 12, 1940, conveying to said City Lots 10, 11 and 12, except the southeasterly 25 feet thereof; and all of Lot 17, all being in Block 79 of Ocean Beach, according to map thereof No. 279 filed in the office of the County Recorder of San Diego County, California, May 28, 1887; EXCEPTING those portions thereof, if any, now or heretofore lying below the mean high tide line of the Pacific Ocean, be, and the same is hereby accept. ed on the conditions therein expressed;

And the City Clerk of said City is hereby authorized and directed to file the said deed of record in the office of the County Recorder of San Diego County, California, to-

gether with a certified copy of this resolution.

 $\tt R$ E S O L U T I O N NO. 72370 BE IT RESOLVED by the Council of the City of San Diego, as follows: That the Board of Supervisors of the County of San Diego be, and they are hereby requested to enter into a co-operative agreement with The City of San Diego for the improvement by oil surfacing of Birch, Delta, 39th and Woden Streets, all located in the southeastern part of said City, on the following basis, to-wit: That the City of San Diego will furnish the oil required for said surfacing and that the County will furnish the labor and equipment necessary for laying and placing said oil surfacing.

BE IT FURTHER RESOLVED, that the City Clerk is hereby directed to cause a certified copy of this resolution to be transmitted forthwith to said Board of Supervisors.

Approved as to form by H. B. DANIEL

RESOLUTION NO. 72371 A RESOLUTION DESIGNATING POLLING PLACES AND ELECTION OFFICERS FOR EACH OF THE ELECTION PRECINCTS WITHIN THE CITY OF SAN DIEGO, FOR THE SPECIAL MUNICIPAL ELECTION TO BE HELD IN THE CITY OF SAN DIEGO ON TUESDAY, THE 5TH DAY OF NOVEMBER, 1940.

WHEREAS, there will be held in The City of San Diego, California, on Tuesday, the 5th day of November, 1940, a Special Municipal Election, submitting to the qualified electors of said City propositions for the incurring of bonded indebtedness; NOW, THEREFORE,

BE IT RESOLVED By the Council of The City of San Diego, as follows: That there be, and there is hereby designated a polling place for each of the election precincts within The City of San Diego, and that there be and there are hereby appointed for each thereof in which the precinct registration exceeds one hundred, six (6) election officers for each thereof, to-wit: One (1) Inspector, two (2) Judges and three (3) Clerks, for each said election precincts; and there are hereby approinted for each of said precincts in which the precinct registration does not exceed one hundred voters, four (4) election officers for each thereof, to-wit: One (1) Inspector, one (1) Judge and two (2) Clerks; and that said polling places and officers of election shall be the same as provided for the General State and County Election to be held in The City of San Diego on Tuesday, November 5th, 1940; and that said election officers shall hold and conduct said election and make return thereof in the manner provided by law.

BE IT FURTHER RESOLVED that the polling place designated for each of said election precincts, and the names of the election officers appointed for each thereof, shall be as

follows:

PRECINCT NO. 1 Polling Place: Dietrich's Store, Sorrento

Inspector: Florence L. Dietrich

Judges: Edith E. Robinson

Clerks: William W. Dillow, Ernest Dietrich

PRECINCT NO. 2

Polling Place: Garage, 8336 Paseo Del Ocaso

Inspector: Ralph Dempsey

Judges: Katherine P. Dempsey, Melvin G. Knoepp

Clerks: Anna M. Palmer, William H. Frey, Elizabeth S. Frey

PRECINCT NO. 3

Polling Place: American Legion Bldg., 1131 Torrey Pines Road

Ethel H. Calloway Inspector:

Myrtle Rannells, William A. Zimmerman Judges: Clerks: F. Ruth Jimison, Jessie E. Zimmerman, Walter J. Randall

PRECINCT NO. 4

Polling Place: Residence, 1370 Park Row

Diana Curtis Inspector:

Judges: Ida H. Specht, Marion T. Halley

Clerks: Elizabeth C. Specht, Amie M. Jamison, Bessie B. Merritt

PRECINCT NO. 5

Polling Place: Residence, 7929 Herschel Ave.

Agnes M. Hartman

Elizabeth Fugard, Emma G. Stahle Judges: Clerks:

Florence B. Palmer, Daisy E. Mitchell, Walter Boutelle

PRECINCT NO. 6

Polling Place: Residence, 7768 Herschel Ave. Inspector: Willard W. Penry

Judges:

Ella Dow Carter, Lillian G. Peltcher Wilda A. Keller, J. Carter Good, Anna Lee Anderson Clerks:

PRECINCT NO. 7

Polling Place: Community House, Cuvier & Draper on Prospect St.

Inspector:

Evelyn M. Ryder Alice P. Lyall, Mabel O. Bamford Judges:

Mamie Coleman, Ida W. Simmons, Mabel L. Burker Clerks:

PRECINCT NO. 8

Polling Place: Garage, 7855 Fay Ave. Willis H. Frisbee . Inspector:

Judges: Alice G. Payne, Grace B. Frisbee

Clerks: George H. Gregory, Florence E. White, Paul P. Phillips

```
PRECINCT NO. 9
```

Polling Place: Store Building, 6916 La Jolla Blvd.

Ruth Clark Inspector:

Mary K. Robbins, Eleanor A. Savage Judges:

Clerks: Anna M. Lindblad, Helen G. Lewis, Hazel Martino

PRECINCT NO. 10

Polling Place: Garage, 625 Nautilus St.

Norma K. Morgan Inspector:

Maree W. Lind, Mabel M. Galpin Judges:

Clerks: Emma I. Hause, Lola P. Heckelman, Edna E. Jensen

PRECINCT NO. 11

Polling Place: Service Station, 6710 La Jolla Blvd.

Edna May Barkey Inspector:

Judges: John G. Krieger, Maude H. Merryweather

Clerks: Delphine Ferraris, Alfred C. W. Foster, Gladys H. Cornell

PRECINCT NO. 12 Polling Place: Residence, 860 Loring Ave.

Glennie Armstrong Inspector:

Judges: Mary M. LaBaume, Grace R. Canning

Clerks: Mary M. Adams, Josephine H. Hall, Jessie L. Jelliffe

PRECINCT NO. 13

Polling Place: Dunaway Building, 4508 Cass St.

Inspector: Nellie M. Treffenger

Judges: Maude A. Coleman, Dorothy P. Hamre

Clara R. Johnson, Hazel D. Morgan, John H. Clarkson Clerks:

PRECINCT NO. 14

Polling Place: Residence, 745 Windemere St.

Inspector: Mary Přessly

Elizabeth Gray, Winifred M. Kaye Judges:

Lee L. Parker, Ethel M. McElhaney, Olive Hill Clerks:

PRECINCT NO. 15

Polling Place: Store, 3756 Mission Blvd. Inspector: Penelope E. Sieverling

Elizabeth Reid, Wilhelmina Steinheuser Judges:

Mabel O. Asher, Clara B. Einolander, Myrleen B. Huntamer Clerks:

PRECINCT NO. 16

Polling Place: Residence, 833 Santa Clara Place

Florence L. Kenyon Inspector:

Florence A. McNulty, William H. Kenyon Judges:

Elizabeth Potter, Lulu May Minor, Helen Bischoff Clerks:

PRECINCT NO. 17

Polling Place: Garage, 811 San Luis Obispo

Alta Kinnings Inspector:

Judges: Etta A. Williams, Ruth M. Crie

Frank D. Green, Florence W. Chappell, John A. Plint Clerks:

PRECINCT NO. 18

Polling Place: Real Estate Office, 2907 Mission Blvd.

Inspector: Lola M. Mock

Judges: Belle H. Stromberg, Gladys Franks

Amanda E. Underwood, Bernice Bull, Martha Heskett Clerks:

PRECINCT NO. 19

Polling Place: Real Estate Office, 1140 Garnet St. Inspector: Agnes Lehner

Judges: Lillian Van Pelt, Elizabeth Armstrong

Clerks: Faith F. Stone, Virginia M. Cornell, Ruth Denton

PRECINCT NO. 20

Polling Place: Women's Club House, 1721 Hornblend St.

Hazel E. Sherman Inspector:

Judges: Ruth S. Kallusch, Myrtle Morris

Robert P. Falkner, Lucille E. Hasha, Elma Johnston O'Neill Clerks:

PRECINCT No. 21

Polling Place: Grammar School, 1580 Emerald St.

Inspector: Mary E. Murray

Elizabeth M. Tunnell, Ana A. Spencer Judges:

Mildred B. Brookes, Grace Howell, Reva H. LaBar Clerks:

PRECINCT NO. 22

Polling Place: Residence, 1930 Hornblend St. Inspector: Floy H. Churchman

Edna M. Gross, Grace F. White Judges:

Anna L. Underwood, Erma Whalen, Edna J. Lenhart Clerks:

PRECINCT NO. 23
Polling Place: Residence, 2543 Balboa St.

Edna W. Martin Inspector:

Judges: Mary M. Churchman, Ellen Morrell

Dora J. Brenner, Ora E. Fithian, Mary C. Kervin Clerks:

PRECINCT NO. 24

Polling Place: Tract Office, 4121 Ashton St. Bay Park Village

Inspector: Augustus H. Chase

Esther P. Speir, Howard J. Livermore Judges:

Harry R. McGibbons, Florence D. Warner, Elizabeth Gallant Clerks:

PRECINCT NO. 25

Polling Place: Cafe, 4994 Naples St.

Inspector: Jessie B. Gue

Ovie E. Steele, Lillian H. Schmautz Judges:

Grace C. Sechrist, Ira V. Harwerth, Helen H. Gray PRECINCT NO. 26 Clerks:

Polling Place: Bond's Garage, Mission Valley Inspector: Lydia M. Norman

Judge: Agnes Allen Clerks: Rachael Bond, Mildred E. Laird .

PRECINCT NO. 27

Polling Place: Residence, 2152 Bacon St.

Inspector: Ada Dolph

Judges: Agnes Stahl, Marie A. Ruggles

Esther Miller, Linda Faunce, Mabel Farson Clerks:

PRECINCT NO. 28

Polling Place: Residence, 4744 Voltaire St.

Inspector: Minnie B. Kidwell

Emma Coyne, Lilian E. Dodds Judges:

<u> Clerks:</u> <u>Minnie R. Woolley, Jeanette V. Russell</u> Florence_

```
PRECINCT No. 29
Polling Place: Residence, 2336 Etiwanda St.
Inspector:
               William H. Hood
Judges:
               Ethel V. Williams, Luella E. Barlow
Clerks:
               Granville M. Bowman, Emma M. Dolan, Myra Bailey
                          PRECINCT NO. 30
Polling Place: Residence, 4610 Green St.
Inspector:
               Harriet Dumont
Judges:
               Ethel E. Reinhold, Loraine Lang
Clerks:
               Florence K. Holmerud, Ethel Hilliard, Anna M. Corum
                          PRECINCT NO. 31
Polling Place: Residence, 4843 Voltaire St.
               Esther L. Wisdom
Inspector:
Judges:
               Elsa B. Temple, Ella L. Smith
Clerks:
               Phoebe Drinkwater, LaVera Michaels, Francis Wisdom
                          PRECINCT No. 32
Polling Place: Residence, 2005 Bacon St.
Inspector:
               Edna G. Burdette
Judges:
               Maude W. Schumacher, Frederick W. Jackson
Clerks:
            Alice B. Thompson, Jeane Walker, Virginia Fournier
                          PRECINCT NO. 33
Polling Place: Baptist Church, 1951 Sunset Cliffs Blvd.
Inspector:
               Rose C. Whaling
               Nelle C. Horner, Mercy A. Markey
Judges:
Clerks:
               Eileen E. Stone, J. Virginia Elsey, Florence Allen
                          PRECINCT NO. 34
Polling Place: Residence, 2151 Froude St.
Inspector:
               Jennie Pinson
Judges : 🧠
               Ella D. Cole, Ethel A. Blackwell
Clerks:
               Margret E. Hayward, Gertrude J. Conklin, Elizabeth M. Finley
                          PRECINCT NO. 35
Polling Place: Garage, 4369 Saratoga Ave.
               Dora F. Bingham
Inspector:
               Erna K. Barks, Margaret A. Stahlheber
Judges:
Clerks:
               Agnes S. Littlefield, Jessie MacBeth, Edythe F. Kenline
                          PRECINCT NO. 36
Polling Place: Residence, 4677 Santa Monica Ave.
Inspector:
               Ruth I. Kyle
Judges:
               Caroline L. Rock, Faye C. Castanien
Clerks:
             Myra Rife Smith, Kate Spani, Leta Westcott
                          PRECINCT NO. 37
Polling Place: Residence, 1862 Cable St.
               Vesta C. Bowker
Ellen K. Palmateer, Thekla E. Malin
Inspector:
Judges: 🕆
Clerks:
               Bonnie E. Craft, Pearl Strother, Lucy T. Fry
                          PRECINCT NO. 38
Polling Place: Residence, 5030 Narragansett Ave. Inspector: Lavinia A. Watkins
Judges:
               Ellsworth G. Hoover, Tressia A. Williams
Clerks:
               Frances F. Burt, Alice Batte, Mabel P. Fishell
                          PRECINCT NO. 39
Polling Place: Residence, 4824 Coronado Ave.
Inspector:
               Bessie Harrison
Judges:
               Julia T. McGarvey, L. Geraldine Bartel
               Marie A. Thompson, Mary Agnes Davis, Marion Krettler PRECINCT NO. 40
Clerks:
Polling Place: Residence, 4661 Coronado Ave.
Inspector:
               Gladys B. Nelson
               Jean M. Zuern, Julia I. Knox
Judges:
Clerks:
               Sylvia H. Bauer, Mathilda Peebles, Monita M. Mead
                          PRECINCT NO. 41
Polling Place: Administration Bldg. 1099 Sunset Cliffs Blvd.
Inspector:
               Juanita Steiger
Judges:
               Foorence V. Cannon, Ethel Douglass
               Richard L. Cannon, Isabelle Oastler, Betty B. Barksdale PRECINCT No. 42
Clerks:
Polling Place: Residence, 462 Rosecrans Blvd.
Inspector:
               A. Will Angier
Judges:
               Madeline Zeluff, Rose Fernandes
Clerks:
               Edith Orcutt, Delight B. Cook, Patricia D. Rhodes
                         PRECINCT NO. 43
Polling Place: Point Loma Assembly Club House, 3035 Talbot St.
               Eva P. Dale
Inspector:
               Grace W. Pease, Byrd Taft
Judges:
Clerks:
              Emily M. Brelin, Charles A. Woodruff, Mary Alice Ferris
                          PRECINCT NO. 44
Polling Place: Point Loma Garage, 1214 Rosecrans Blvd.
Inspector:
               Lena A. Corum
Judges:
               Gladys Coit, Josephine Heliger
Clerks:
               Fern Marie Collins, Kathryn Korstad, Gloria Jensen
                         PRECINCT NO. 45
Polling Place: Residence, 3747 Dixon Place
Inspector:
               Loretto Malchien
Judges:
               Cora A. Smith, Gladys D. Fisk
Clerks:
              Marguerite F. Kelly, Edith F. Jones, Bonnie Greene
                          PRECINCT NO. 46
Polling Place: Garage, 1376 Evergreen St.
Inspector:
               Esther E. Bradberry
               Averil T. Grade, George Kightlinger
Judges:
Clerks:
               Thomas T. Heath, Grace Beardsley, Charlotte B. Bradberry
                          PRECINCT NO. 47
Polling Place: Garage, 3539 Elliott St.
Inspector:
               Mary L. Webb
Judges:
               Cora E. Nelson, Pauline Giller
               Mildred G. Pribnow, Mabel H. Webber, Lila B. Butler
Clerks:
                          PRECINCT NO. 48
Polling Place: Garage, 3130 Udal St.
```

Inspector:

Judges:

Clerks:

Grace Kearns

Beatrice E. Greife, Cleo J. Zweck

Blanche M. Davis, Elsie B. Sutliff, Marie G. Rockwell

```
PRECINCT NO. 49
Polling Place: Garage, 2677 Locust St.
Inspector:
               Ida Louise Bryant
               Ida T. White, Marie Best
Judges:
               Rowena Bradbeer, Dorothy Landon, Anne E. Whitacre
Clerks:
                         PRECINCT NO. 50
Polling Place: Garage, 2719 Azalea Dr.
               Ada L. Perry
Inspector:
               Hattie L. Fox, Helene G. Lyons
Judges:
               Phebe Phillips, Lena M. Rogers, Lucile Sieck
Clerks:
                         PRECINCT NO. 51
Polling Place: Garage, 2976 Locust St.
               Esther A. Bradt
Inspector:
               Mamie L. Edwards, Mary Wadsworth
Judges:
               Muriel C. Glenn, Ida May Blondin, Mary E. Hyde
Clerks:
                         PRECINCT NO. 52
Polling Place: State Auto Court, 4224 Taylor St.
               Mary B. Parkinson
Inspector:
               Homer F. Burk, Clarence W. Williams
Judge's:
               David E. Taylor, Mary J. Schreffler, Mamie Ensign
Clerks:
                         PRECINCT NO. 53
Polling Place: Club House, 3930 Mason St.
               Margaret E. O'Neal
Inspector:
               David Glasser, Pauline V. Gordon
Judges:
               Ellen H. Schooler, Lela Young, Mary E. Carver
Clerks:
                         PRECINCT NO. 54
Polling Place: Residence, 2482 San Diego Ave.
               Margaret E. Smith
Inspector:
Judges:
               Elnora C. Hughes, Marjorie S. Orcutt
               Elsie Anholzer, Elizabeth W. Gross, Anna Morikawa
Clerks:
                         PRECINCT NO. 55
Polling Place: Residence, 4270 Ampudia St.
               Estelle P. Breed
Inspector:
Judges:
               Marion S. Campbell, Nellie Bailey
               Ella A. Nicklas, Adella V. Taylor, Emma F. Agnew
Clerks:
                         PRECINCT NO. 56
Polling Place: Garage, 2255 Ft. Stockton Dr.
               Mildred H. Moore
Inspector:
               Keo Kelly, Helen LaZelle
Judges: 🔑
               Pauline Schiferle, Helen F. Bassett, Vera A. O'Keefe
Clerks:
                         PRECINCT NO. 57
Polling Place: Garage, 4268 Sierra Vista Dr.
               Ellen Heller
Inspector:
               Robert Deardorf, Sr., William R. Parks
Judges:
               Hilda Buss, Robert T. Deardorf, Flora Butler
Clerks:
                         PRECINCT NO. 58
Polling Place: Garage, 2150 Sunset Blvd.
               Mary F. Morse
Inspector:
               Agnes L. Godfrey, Georgia L. Clark
Judges:
            Leila B. Mayer, Ada Lila Haight, Esten Shreve
Clerks:
                         PRECINCT No. 59
Polling Place: Residence, 1752 W. Lewis St.
Inspector:
               Mary McGann
               Katherine M. Heilbron, Anna E. Sherwin
Judges:
               Elizabeth J. Sherwood, Bee Frazier, Josephine Brown
Clerks:
                         PRECINCT NO. 60
Polling Place: Garage, 1705 Ft. Stockton Dr.
               Flora H. Holbrook
Inspector:
               Norma C. Porter, Jessie J. Kerridge
Judges:
             Helen C. Wayland, J. Dorothea Hosea, Susie M. Woods
Clerks:
                         PRECINCT NO. 61
Polling Place: Garage, 1955 Sunset Blvd.
Inspector:
               Harwood Jackson
               Charles H. Cobb, Fannie Berrie
Judges:
               Lilyan Hastings, Rose J. Ames, Mary Culbertson
Clerks:
                         PRECINCT NO. 62
Polling Place: Residence, 3819 California St.
Inspector:
               Mary E. Harsha
               Laura H. Hubbell, Laura D. Devine
Judges:
               Mildred L. Maus, Ertia Pabst, Harriet B. McAlister
Clerks:
                         PRECINCT NO. 63
Polling Place: Garage, 1808 Titus St.
               Sue J. Edwards
Inspector:
Judges:
               Ruth Dillon, Ettabelle M. Brawner
               Maud M. Robinson, Betty B. Park, Eugenie C. Dann
Clerks:
                         PRECINCT NO. 64
Polling Place: Residence, 3698 India St.
               Hazel C. Williams
Inspector:
Judges:
               Kathrun Schutz, Betta L. Davis
               Mona E. Williams, Pearl Johnson, Mary Wadsworth
Clerks:
                         PRECINCT NO. 65
Polling Place: Garage, 3529 India St.
               Jessie Wallace
Inspector:
               Madeline Page, Ina J. Stillwell
Judges:
               Ethel F. Baker, Maybelle H. Baker, Perry E. Gates
Clerks:
                         PRECINCT NO. 66
Polling Place: Residence, 1327 Torrence St.
               Carrie E. Davis
Inspector:
               Helen C. Lutes, Lawrence M. Washburn
Judges:
               Freda A. Maches, Elizabeth K. Stryker, Milda B. Theobald
Clerks:
                        PRECINCT NO. 67
Polling Place: Residence, 1306 Bush St.
Inspector:
               Hazel E. Baker
               Sally Armistead, Evalyn M. Edwards
Judges:
            Betty C. Black, Frances M. Cutting, Sarah E. Renshaw
Clerks:
                         PRECINCT NO. 68
```

Polling Place: Garage, 1228 Ft. Stockton Dr.

Jennie M. Mengle

Anna C. Fischer, Eddie M. Wallace

Jensine E. Otten, E. Faith Israel, Effie M. Birdsall

Inspector:

Judges:

Clerks:

```
PRECINCT No. 69
Polling Place: Residence, 4112 Ingalls St.
              Kate Mulligan
Inspector:
               Georgia S. Harvey, Kathryn Emery
Judges:
               Mabel Shuyler, Claude F. Butler, Wesley S. Mills
Clerks:
                         PRECINCT NO. 70
Polling Place: Residence, 4169 Jackdaw St.
               Ruth Linscheid
Inspector:
Judges:
               Murl Trittipo, Jessamine Squyres
               Emilie C. Runyon, Helen S. Davis, Mary Goetschl
Clerks:
                         PRECINCT NO. 71
Polling Place: Residence, 4133 Jackdaw St.
Inspector:
               Mary E. Jolliffe
               Elizabeth Myers, Fay Tyler
Judges:
               Ceta Fackler, Star R. Craig, Wella M. Anderson
Clerks:
                         PRECINCT NO. 72
Polling Place: Residence, 4136 Falcon St.
               Julia F. Wright
Inspector:
               Lucile E. Schwartz, Ada M. Brinker
Judges:
               Mary M. Pack, Lillian S. Lausted, Estelle M. Rees
Clerks:
                         PRECINCT NO. 73
Polling Place: Garage, 3931 Falcon St.
Inspector:
               Guy DeBurn
Judges:
               Lena M. Shaw, Frederick Spence
               Grace S. Bradshaw, Edith L. Mentle, Alfred Olson
Clerks:
                         PRECINCT NO. 74
Polling Place: Residence, 3760 Goldfinch St.
Inspector:
               Minerva A. Heuermann
               Vicentia J. McCartney, Kittie L. Sullivan
Judges:
              Ellen Coulton, Bessie Baldwin, Otto P. Erlenborn
Clerks:
                         PRECINCT NO. 75
Polling Place: Residence, 3822 Albatross St.
Inspector:
               Emma D. Andrew
               Lela S. Kittredge, Hattie A. Draper
Judges:
              Edna M. Moore, Ruth M. McCormack, Genevieve M. Blair
Clerks:
                         PRECINCT No. 76
Polling Place: Tailor Shop, 343 W. Washington St.
Inspector:
               Carl Goetz
               Nellie M. Colby, Frances M. Dalton
Judges:
               Mae Kokesh, G. Frederick Clark, Linda N. Groetzinger
Clerks:
                         PRECINCT NO. 77
Polling Place: Residence, 140 Arbor Dr.
               Minnie D. Maxson
Inspector:
Judges:
               Myra R. Anderson, Winnifred Shokneth
               E. Joan Waterman, Matilda A. Henshel, Edita M. Johnson
Clerks:
                         PRECINCT No. 78
Polling Place: Garage, 222 Lewis St.
               Novelle Blanken
Inspector:
               Rose M. Cameron, Mabel Anderson
Alberta Helgren, Willie L. Cook, Flora B. Hildreth
Judges:
Clerks:
                         PRECINCT NO. 79
Polling Place: Reg Stalmer's Garage, 305 Washington St.
               Evelyn B. Nicholson
Inspector:
Judges:
               Daisy B. Hall, Clara E. Willers
              Lillian M. Bray, June L. Thompson, Bestrice Nave.
Clerks:
                         PRECINCT NO. 80
Polling Place: Residence, 4169 Front St.
Inspector:
               Jane F. Rodgers
               Catherine M. Upton, Hazel L. Ward
Judges:
Clerks:
               Sydney Fox, Margaret Rush, Nannie K. Heider
                         PRECINCT NO. 81
Polling Place: Residence, 204 W. Washington St.
               Mary E. Coffield
Inspector:
               Rose H. Patrick, Theo M. Sammis
Judges:
              Robert T. Mellis, Edwina S. Watt, Henrietta Bell
Clerks:
                         PRECINCT NO. 82
Polling Place: Residence, 3828 3rd Ave.
               Lula P. Tripp
Inspector:
Judges:
               Alex Treiber, Elizabeth M. Dougherty
Clerks:
               Bertha W. Truax, Marie L. Froberg, Annie H. Pierce
                         PRECINCT NO. 83
Polling Place: Residence, 3545 Front St.
               Josephine P. Stegkemper
Inspector:
               John H. Jones, Orpha A. Doty
Judges:
               Mildred Perry, Margaret McCollem, Eleanor Judson
Clerks:
                         PRECINCT NO. 84
Polling Place: Garage, 121 Pennsylvania Ave.
Inspector:
               Alice E. Smith
Judges:
               Hazel F. Hemenway, Kay Glynn
Clerks: |
               Eula G. Funk, Charlotte I. West, Hazel Benton
                         PRECINCT NO. 85
Polling Place: Residence, 3594 5th Ave.
               Blanche E. Groshart
Inspector:
               V. Adelaide Miller, Elsie E. Young
Judges:
Clerks:
               Harriet L. Donahue, James H. Sannoner, Laura M. Hathaway
                         PRECINCT NO. 86
Polling Place: Residence, 3665 6th Ave. (rear)
Inspector:
               Anna Robson
Judges:
               Anna L. Taylor, Ethel B. Carter
Clerks:
               Thelma A. Leavers, Ethyl Vallin, Emma Simmons
                         PRECINCT NO. 87
Polling Place: Residence, 3773 5th Ave.
Inspector:
               Ada J. Jones
               Jessie G. Whittlesey, Estelle Warne
Judges:
Clerks:
               Cleopatra B. Stewart, Arthur J. Lindsay, Jean N. Warne
                         PRECINCT NO. 88
Polling Place: Residence, 3777 4th Ave.
```

Inspector:

Judges:

Clerks:

Mary Greenberg

Gertrude Kauffman, Leona Eppler

Wilma B. Messner, Frank E. Drown, Elizabeth Becker

```
PRECINCT NO. 89
```

Polling Place: Residence, 3940 5th Ave.

Nelly Alberti Inspector:

Alice D. McClure, Nellie C. Talbott Judges:

LeNora I. Wilson, Nellie M. Johns, Lura Edens Clerks:

PRECINCT NO. 90 Polling Place: Residence, 830 University Ave.

Grace F. Anderson Inspector:

Mary A. Ross, Frances C. Burkholder Judges:

Eleanor R. Park, Agnes C. Klinger, Emma Kerley Clerks:

PRECINCT NO. 91

Polling Place: Residence, 1259 Lincoln Ave.

Eva B. Adams Inspector:

Judges: Mary M. Rockey, Myrtle Caulkins

Ida M. Powell, Esther Wright, Nina M. Hewitt PRECINCT NO. 92 Clerks:

Polling Place: Rear of Church, 3965 Richmond Ave.

Inspector: Clinton S. Harnish

Judges: Harold M. Otwell, Catherine H. Keirle

Stephen J. Stevens, Zoe Reta Dowell, Ruth E. Smith PRECINCT NO. 93 Clerks:

Polling Place: Residence, 3905 Centre St.

Inspector: Frederick E. Chapin

Judges:

Stella E. Weston, Louise N. Crane Oletha B. Fitzgerald, Mildred G. Middleton, Jennie G. Zemish Clerks:

PRECINCT NO. 94

Polling Place: St. John's Hall, 4027 Normal Ave.

Inspector: Minnie Hansen

Judges: Jessie E. Brown, Ada Claydon

Lewis W. Fletcher, Cordelia B. Fisher, C. Lorretta Drysdale PRECINCT NO. 95 Clerks:

Polling Place: Residence, 4370 Campus Ave.

Inspector: Helen S. Wright

Bessie A. Bradley, Margaret Norton Judges:

Ethel Campbell, Peggy M. Anzer, Bertha H. Neumann Clerks:

PRECINCT NO. 96 Polling Place: Garage, 4318 Maryland Ave.

Inspector: M. Antoinette Wallace Abbie DeSelm, Hazel Wakeman Judges:

Madge Saner, Ruth W. LeRoy, Arleen S. Bryans PRECINCT NO. 97 Clerks:

Polling Place: Residence, 4176 Vermont Ave.

Inspector: Miriam H. Nelsen

Judges:

Katherine A. Booker, Dossie D. Sedman Helen Grant, Edith A. Bower, Winifred Jacobs Clerks:

PRECINCT NO. 98

Polling Place: Garage, 1212 Madison Ave.

Inspector: Kersey R. Battin

Judges:

Blanche B. Fox, Nettie B. McCartney Beulah M. Book, Esther Turner, Elsie M. Reedes Clerks:

PRECINCT NO. 99

Polling Place: Residence, 4640 Campus Ave.

Inez M. Caldwell Inspector:

Emily C. Penrod, Eleanor H. Mack Judges:

Elizabeth S. McNeil, Edythe P. Montgomery, Florence R. Clardy Clerks: PRECINCT NO. 100

Polling Place: Garage, 1404 Meade Ave.

Inspector: Gail Gail Har Winnek

Judges: Ida Petersen, Marguerite Roemer

Gertrude Hulstede, Mary F. Olson, Oneita Allen PRECINCT NO. 101 Clerks:

Polling Place: Residence, 4656 North Ave.

Laurence L. Creelman Inspector:

Jeanne W. Farnon, Gladys Isabel Durbin Judges:

Edith B. Garrett, Margaret E. Young, Mabel C. Sieglinger Clerks:

PRECINCT NO. 102 Polling Place: Residence, 4618 Park Blvd.

Julia V. Gray Inspector:

Julia M. Wallace, Hazel R. H. Hebert Judges:

Mina S. Bloom, Louise Zahm, Elizabeth Herberling Clerks:

PRECINCT NO. 103

Polling Place: Garage, 4393 Georgia St.

Pearl S. Ables Inspector:

Helen E. Leibey, Elizabeth Taylor Judges:

Charles B. Wadleigh, Florence E. Wadleigh, George Sturgis Clerks:

PRECINCT NO. 104

Polling Place: Residence, 1928 Madison Ave.

Margaret F. Jenkins Inspector:

Elma E. Rhodimer, Mary A. Smith Judges:

Mary R. Selleck, Virginia L. Hamel, Grace M. Good Clerks:

PRECINCT NO. 105

Polling Place: Residence, 2011 Madison Ave.

Blanche Stribling Inspector:

Alice Steigerwald, Margaret Moffatt Judges:

Otama Faustina Radlbeck, Grace Capps, Grace Boselli Clerks:

PRECINCT NO. 106

Polling Place: Residence, 4428 Alabama St.

Martha R. Lyons Inspector:

Carolyn M. Cawthon, Evalyn Henson Judges:

Ramona Barnard, Mary R. Baker, Dora E. Fleming Clerks:

PRECINCT NO. 107

Polling Place: Garage, 4350 Hamilton St. Inspector: Vera C. Kidd

Wanda Liljegren, Eleanor E. LeDuke Judges:

Doris E. Bonsfield, John H. Fitzsimmons, Helen F. Poole Clerks:

PRECINCT NO. 108

Polling Place: Garage, 4541 Texas St.

Inspector: Anna M. Dunning

Rosabel S. Goldman, Harry N. Linkenhelt Judges:

Clerks: George L. Jordan, Alice M. Carlisle, SWillie O. Phillips

```
PRECINCT NO. 109
Polling Place: Residence, 2245 Adams Ave.
 Inspector:
                 Lela A. Slater
 Judges:
                 Elmo G. Crabtree, Delia H. Reinbold
 Clerks:
                Allie F. Armstrong, Margaret M. Sprenger, Hazel C. Meyer
                      PRECINCT NO. 110
Polling Place: Garage, 4758 Idaho St. Inspector: Besse C. Bretz
                 Byron W. Caldwell, Margaret L. Fearnley
 Judges:
                 Helen R.B. Kennedy, Annie Johnston, Gertrude F. Jagger
 Clerks:
                      PRECINCT NO. 111
Polling Place: Residence, 4749 Idaho St.
Inspector:
                 Florence E. Giles.
Judges:
                 Marguerite R. Clark, Ada L. Olsen
Clerks:
                 Evlyn Blackwell, Mary E. Rhodes, Frances Chase
                      PRECINCT NO. 112
Polling Place: Residence, 4657 Oregon St.
Inspector:
                 Caroline Martin
Judges:
                 Emma Buck, Maude Davis
                 Fannie Close, Beulah C. Noonan, Alice Coram
Clerks:
                      PRECINCT NO. 113
Polling Place: Residence, 2520 Meade Ave.
Inspector:
                 Mabel D. Cozad
Judges:
                 Anne M. Bay, Florence B. Ferris
                 Sally M. Proupp, Elgie M. Wadsworth, Josephine S. Thompson
Clerks:
                      PRECINCT NO. 114
Polling Place: Residence, 4352 Oregon St.
                 Jennie R. Palmer
Inspector:
Judges:
                 Helen E. Sumner, Eva M. Hanmer
                 Ethel V. Geilenfeldt, Winifred Knox, Caroline W. McGovern
Clerks:
                      PRECINCT NO. 115
Polling Place: Printing Office, 4327 Kansas St.
                 Pansy R. Morse
Inspector:
                 Alice P. Sisson, Myrtle L. Dougherty
Judges:
Clerks:
                 Evelyn M. Weston, Luly M. Bridwell, Josephine S. Wood
                      PRECINCT NO. 116
Polling Place: Garage, 4539 Kansas St.
                 Neva Slape
Inspector:
Judges:
                 Abigal Shea, Alta L. Smith
                 Alta M. Jordan, Jessie Clearwater, Carva A. Gay
Clerks:
                      PRECINCT NO. 117
Polling Place: Residence, 4656 Ohio St.
Inspector:
                 Grace S. Fuller
Judges:
                 Estella H. Kerr, Blanche E. Reyner
Clerks:
                 Minnie Dain, Ruth L. Secor, Jette Jensen
                      PRECINCT NO. 118
Polling Place: Residence, 4710 Kenmore Terrace
Inspector:
                 Elizabeth G. Weyer
Judges:
                 Olive Pease, Ethel Brown
Clerks:
                 Hazel E. Evey, Lucy Deery, William E. Kelly
                      PRECINCT NO. 119
Polling Place: Residence, 3122 N. Mt. View Dr.
                 Ruth Allen Place
Inspector:
Judges:
                 Jennie E. Evans, Ruth J. Hogan
Clerks:
                 Janet Diamond, Jennie V. Osborne, Ruth M. Schultz
                      PRECINCT NO. 120
Polling Place: Residence, 3136 Collier Ave.
Inspector:
                 Hulda J. Lund
Judges:
                 Minnie R. Miller, Adeline M. Dirwanger
Clerks:
                 Ethel E. Reed, Marie M. Robbins, Ellen I. Grant
                      PRECINCT NO. 121
Polling Place: Residence, 4748 - 33rd St.
Inspector:
                 Elsie L. Wahrenbrock
Judges:
                Marjorie M. Grey, Mary E. Rohrbaugh
Clerks:
                Inez I. Cox, Mabel E. Thomas, Jean Porter
                      PRECINCT NO. 122
Polling Place: Residence, 4585 - 33rd St.
Inspector:
                 Ella M. Pullen
                Edward C. Boyce, Catherine Nesbitt
Else C. Lester, Virginia I. Avery, Marjorie M. Mohler
Judges:
Clerks:
                      PRECINCT NO. 123
Polling Place: Garage, 4003 lowa St.
Inspector:
                Clara W. Dean
Judges:
                Mae B. Fauquier, Anna M. Witte
                Edith L. Stoner, Gertrude F. Bub, Zula Locke PRECINCT NO. 124
Clerks:
Polling Place: Residence, 4655 Ohio St.
Inspector:
                Edith A. Dobbins
                Jessie L. White, Dorothy Thomas
Goldie L. Clute, Frieda M. McLauchlan, Edna M. Quiggins
Judges:
Clerks:
PRECINCT NO. 125
Polling Place: Residence, 4439 - 33rd Place
Inspector: Preston M. Gill
                 Edna M. Tobias, Harry J. Rodney
Judges:
                Bonnie R. Restine, Edith M. Berkey, Lola V. Gill
Clerks:
                      PRECINCT NO. 126
Polling Place: Garage, 4384 Iowa St. Inspector: Alice C. Porteous
                Ovidia Stauffer, Maria Williams
Judges:
Clerks:

Emma L. Stauffer, Wilhelmina M. Larson, Marabel Fowler

PRECINCT NO. 127

Polling Place: Residence, 4358 Swift Ave.

Inspector:

Tennie CE : Militaria Committee Center (1988)
Inspector: JennieCE. Milleragen
                Abbie C. Ward, Aagot Kramer
Lizzie J. Lonigan, Alma B. Helland, Bert L. Robinson
Judges:
Clerks:
                      PRECINCT NO. 128
Polling Place: Residence, 3376 Meade Ave.
Inspector:
                Christine Wilson
```

Grace Hardin, Margaret H. Small Clark Louisa Steele, Theresa M. Vonderheyden, John Clark

Judges: Clerks:

```
Polling Place: Residence, 4614 Hawley Blvd.
Inspector:
                 Ione T. Clever
Judges:
                 Magdalene M. Hertel, Willmina H. Whitney
Clerks:
                 Dorothy B. White, Evelyn B. McFarland, Florence Thorton
                      PRECINCT NO. 130
Polling Place: Residence, 4755 Felton St.
                 Cora Bartley Hanson
Inspector:
Judges:
                 Grace G. Brown, Lucretia A. Glenn
                 Estella M. Tout, Adelia C. Roger, Sophie M. Crane
Clerks:
                      PRECINCT NO. 131
Polling Place: Garage, 5022 Mansfield St. Inspector: Goldie M. Marrs
Judges:
                 Mary Fetters, Hazel V. Nellans
Clerks:
                 Bertie Sturges, Mabel Harmer, Mary Johnson
                      PRECINCT NO. 132
Polling Place: Residence, 3462 No. Mt. View Dr.
Inspector:
                 Helen B. Deason
                 Perle A. Jackson, Gertrude Knighton
Judges:
                 Myrtle E. Hood, Dorothy L. Smith, Irene M. Freckleton
Clerks:
PRECINCT NO. 133.
Polling Place: Residence, 4951 E. Mt. View Dr.
Inspector:
                 Cora L. Morrison
Judges:
                 Marguerite O. Listmann, Marjorie E. Hickey
Clerks:
                 Elsie A. Stratton, Faith Farr, Veronica Lewis
                      PRECINCT NO. 134
Polling Place: Residence, 4769 Wilson Ave.
Inspector:
                 Cordelia Bethel
                Hattie G. Swain, Minnie E. Whalley
Emelie P. Drewy, Pinkie V. Overton, Florence R. Rogers
PRECINCT NO. 135
Judges:
Clerks:
Polling Place: Oneira Club House, 4649 Hawley Blvd.
Inspector:
                 Edith M. Ryder
                 Anna M. Hansen, Grace Neary
Judges:
                 Mary Littlepage, John J. Ryder, Margaret Marshall
Clerks:
                      PRECINCT NO. 136
Polling Place: Residence, 4520 Wilson Ave.
                 Marie Moore
Inspector:
                 Lulu G. Brown, Hazel Mossbarger
Agnes M. Stahl, Ruth J. Nolen, Ralph R. Pettit
Judges:
Clerks:
                      PRECINCT NO. 137
Polling Place: Residence, 4454 Cherokee Ave.
Inspector:
                 Samuel Harvey
                 George H. Bray, Rita Macomber
Judges:
                 Frances A. Thompson, Margaret Parker, Fern Shirkey
Clerks:
                      PRECINCT NO. 138
Polling Place: Residence, 4320 Cherokee Ave.
                 Elizabeth Walzer
Inspector:
Judges:
                 Irene Allen, Grace I. Schacht
                Dora Gray, Hazel Tully, Norah Eyman
Clerks:
                      PRECINCT NO. 139
Polling Place: Residence, 4486 - 40th St.
                 Cora O. Smith
Inspector:
                Minnie L. Humphrey, Georgia E. Richey
Judges:
                Blanche S. Ross, Gertrude Engle, Mary Bullock
Clerks:
                      PRECINCT NO. 140
Polling Place: Residence, 4508 - 39th St.
                Ada Zimmerman
Inspector:
                Mary Lockhead, Myrtle M. Douglass
Judges:
Clerks:
                Eloise B. Erwin, Henry W. Burch, Mary L. Lee
                      PRECINCT NO. 141
Polling Place: Residence, 4662 Cherokee Ave.
                 Belle G. Quimby
Inspector:
                Nina Warren, Nellie Harrington
Judges:
Clerks:
                 Emma E. Shattuck, Vera H. Ball, Alice L. Howard
                      PRECINCT NO. 142
Polling Place: Residence, 4080 Terrace Court
Inspector:
                Ruth H. Gunn
                Mary A. Stewart, Virginia B. Schur
                Eleanor M. Lantry, Clement E. Reynolds, Carrie T. Smith
                      PRECINCT NO. 143
Polling Place: Garage, 4901 Canterbury Dr.
                William F. Nash
Inspector:
                Frances L. Cleator, Leta M. Hunzicker
Judges:
              Ruth A. Elliott, Octavia DeVoe, Helge Ohlsson
Clerks:
                      PRECINCT NO. 144
Polling Place: Store, 5102 Marlborough Dr.
Inspector: Kathryn R. Bleifuss
                Virginia S. Hoard, Laura S. Benner
Judges:
                Vinnie A. Thompson, Daniel J. Sullivan, Marion B. Stackable PRECINCT No. 145
Clerks:
Polling Place: Residence, 4179 Norfolk Terrace
                Frances Bunce
Inspector:
Judges:
                Jean B. Clark, Martha A. Pigeon
Clerks: Louise K. Neukom, Hortense H. Booth, Cora C. Roberts
PRECINCT NO. 146
Polling Place: Residence, 4919 Marlborough Dr.
                Nora B. Rickard
Inspector:
                Andrew K. Weir, Augusta Newmark
Helen J. King, J.F. Kotva, Doris J. Aveldson
PRECINCT NO. 147
Judges:
Clerks:
Polling Place: Garage, 4665 Van Kyke Ave. Inspector: Herman VonOehsen
              Edward W. Hume, Joseph Coulthurst
Sylvia Jacobs, Clara E. Brown, Ethel M. Foster
PRECINCT NO. 148
Judges:
Clerks:
Polling Place: Garage, 4535 Highland Ave. Inspector: Blessing M. Holland
```

Sadie Rosenblum, Alice Russo Vivian Schlomer, Edna Cooke, Mary M. Franck

Judges: Clerks:

PRECINCE NO. 129

```
PRECINCT NO. 148-A
Polling Place: Garage, 4630 Norma Dr.
Inspector:
                Mary Peck
Judges:
                Alice R. Lynn, Lockhart R. Platt
                Lucille W. Cahill, Olga T. Whitlock, Bertha Smith
Clerks:
                     PRECINCT NO. 149
Polling Place: Garage, 4327 Adams Ave.
                Ralph H. Beauchamp
Inspector:
                Virginia W. Russell, Andrew L. Fedor
Judges:
                Charles E. Alexander, Edward Whaley, Fay Whaley
Clerks:
                     PRECINCT NO. 150
Polling Place: Residence, 4537 42nd St.
Inspector:
                Harry J. Phillips
Judges:
                Alva E. Sampson, Margaret E. Hallahan
Clerks:
                Eleanor Lobrano, Edith A. Stone, Margaret Hager
                     PRECINCT NO. 151
Polling Place: Garage, 4402 Central Ave.
Inspector:
                Madeline M. Houser
                Edith M. Cupp, Frank Bauder
Judges:
                Mildred Carrillo, Jessie McNerney, Helen R. Patterson
Clerks:
                     PRECINCT NO. 152
Polling Place: Residence, 4427 41st St.
                Hattie C. Wardrip
Inspector:
            Ida Wahlgren, Ella B. Olson
Judges:
Clerks: Myrtle E. Gibson, Louis L. Evje, Ruth E. Reece
                     PRECINCT NO. 153
Polling Place: Garage, 4343 42nd St.
Inspector:
                Ellen Frederickson
Judges:
                Joseph H. Kelly, Clara A. Welsh
                Chloe E. Stacy, Jennie Jacobsen, Hilda W. Urbach PRECINCT NO. 154
Clerks:
Polling Place: Garage, 4326 44th St.
                John Allison
Inspector:
                Mabel R. Krites, Jennie Humphrey
Judges:
               Cora E. Rufing, Mary L. Skees, Maude Allison PRECINCT NO. 155
Clerks:
Polling Place: Residence, 4420 Estrella St.
                Katie T. Doane
Inspector:
Judges:
                Martha R. Stratton, Geneva R. Viora
                Clara E. Harvey, Margaret Isbell, Mildred B. Hartford PRECINCT NO. 156
Clerks:
Polling Place: Residence, 4428 Winona Ave.
Inspector:
                Joseph Treend
Judges:
                Elsie M. Lejonhud, Beatrice Marabotto
                Elda Treend, Mayme M. Miller, Charles E. Washburn PRECINCT NO. 157
Clerks:
Polling Place: Residence, 5218 Monroe Ave.
                Annis B. Ahlson
Inspector:
Judges:
                Julia L. Wilson, Bonnie P. Coxe
Clerks:
                Katherine T. Hemenway, Dorothy Wiker, Anna Powers
                     PRECINCT NO. 158
Polling Place: Residence, 4633 55th St.
                Ethel E. Downs
Inspector:
                Mary E. Gemmell, Mary P. Kenasten
Judges:
Clerks:
              Edith Hester, Selma Barrett, Winifred G. Terrill
                     PRECINCT NO. 159
Polling Place: El Cerrito Hall, 5788 El Cajon Ave.
Inspector:
                Leona Lafrenze
              Elizabeth F. Kratz, Pauline Morin
Judges:
Clerks:
              Arnold LaFrance, Edwin C. Kratz, Virginia M. Dittenhoefer
                     PRECINCT NO. 160
Polling Place: Residence, 4756 63rd St.
Inspector: Theresa B. Whelan
Judges: Areitha V. Gibson, Lily Cassel
Clerks:
                Grace Ruby Ferguson, Etta L. Kase, Bernadette Marrs
                     PRECINCT NO. 161
Polling Place: La Mesa Heights Community Church Annex, 70th & Amherst Sts.
                Mamie R. French
Inspector:
Judges:
                Herbert E. Harrington, Celeste R. Haslam
Clerks:
                Grace Emma Pass, Mabel M. Pearson, Alma E. Shook
                     PRECINCT NO. 162
Polling Place: Store, 5735 El Cajon Ave.
               E. Marie Carney
Inspector:
               Delna Shepard, Trudie Bell
Judges:
               Mary B. Gregory, Clara L. Harvey, Elsie Klopfer PRECINCT NO. 163
Clerks:
Polling Place: Garage, 4135 49th St.
Inspector: Golda E. Bickel

Judges: Blanche A. Parker, Helen M. Barnes
               L. Bessie Martin, Catherine L. Nesbitt, Alice L. McCoy PRECINCT NO. 164
Clerks:
Polling Place: Residence, 4209 47th St. Inspector: Frances E. Pierre
                Bessie E. Jennings, Ola W. Caseldine
Judges:
Clerks:
                Santrilla Tomlinson, Edna M. Fargo, Vesta L. Ross
                     PRECINCT NO. 165
Polling Place: Residence, 4157 Menlo Ave.
Inspector:
               Helen Rodefer
Judges:
                Stella Eckenroth, Effie B. Trefry
Clerks:
               Florence Hache, Eliene Spear, Dollie M. Garner
PRECINCT NO. 166

Polling Place: Residence, 4779 Auburn Dr.
Inspector: Carrie S. Kinsey
Judges:
               Floyd B. Hindman, Margaret Ritchie
Clerks:
                Thelma Walcott, Irene Clifton, Edna F. Cahalan
                     PRECINCT NO. 167
Polling Place: Residence, 3336 Belle Isle Dr. Inspector: Juanita G. Eccles
```

Genevieve DeAryan, Espy E. Eccles

Gertrude Schuler, Irene Baker, Zelma E. Bella

Judges:

Clerks:

```
PRECINCT NO. 168
                 Polling Place: Garage, 3322 Chamoune Ave.
424
                               -Mary-A-Eckert
                 Inspector:-
                 Judges:
                                Mamie C. Sinderholm, Eleanor M. Davey
                              Katherine H. Tappmeyer, Huldah L. Winsted, Julia Holderer PRECINCT NO. 169
                 Clerks:
                 Polling Place: Residence, 3541 42nd St.
                             Josephine Bathke
                 Inspector:
                             May K. Proctor, Lillian Dickinson
Bertha Davidson, Elsie M. Agsten, Mary E. Poteet
                 Judges:
                 Clerks:
                                     PRECINCT NO. 170
                 Polling Place: Residence, 3336 Highland Ave.
                 Inspector: Lillie I. Wallace
                 Judges: Anna B. Truitt, Faye Foreman
                             Ethel Truitt, Pearl L. Twisleton, Gladys Everingham
                                     PRECINCT NO. 171
                 Polling Place: Garage, 3138, Fairmount Ave.
                                Mina C. Holt
                 Inspector:
                                Lucy Vanderpool, Anne M. Steinberg
                 Judges:
                                Beatrix Mitchell, Florence Gudmundson, Caroline L. Thompson
                 Clerks:
                                     PRECINCT NO. 172
                 Polling Place: Residence, 3350 41st St.
                                Edith P. R.Hale
                 Judges:
                                Nellie Slater, George E. Ruiz
                                Florence M. Driver, Leib H. Durar, Frank M. Harder
                 Clerks:
                                     PRECINCT NO. 173
                 Polling Place: Residence, 3661 Central Ave.
                                Jennie W. Tedford
                 Inspector:
                                John C. Salisbury, Julia E. Tinkham
                 Judges:
                                Evelyn Markgraf, E. Evelyn Collins, Jeane Benjamin
                 Clerks:
                                     PRECINCT NO. 174
                 Polling Place: Residence, 3577 40th St.
                              Esther M. Harvie
                 Inspector:
                         Grace E; Greer, Ethel M. Barnes
                 Judges:
                         Betty J. Snell, Hazel L. VanElsberg, Ada Geisler
                                     PRECINCT NO. 175
                 Polling Place: Residence, 3615 Landis St.
                               Pearl Comstock
                 Inspector:
                          Martha Jane Pocklington, Emma Nist
                 Judges:
                 Clerks: Helene M. Hale, Mary Julia Liss, Bernice Vanderslice
                                     PRECINCT NO. 176
                 Polling Place: Garage, 3793 35th St.
                 Inspector: Naomi M. Martin
                               Alice M. Hatch, Anna M. Foster
                 Judges: . .
                 Clerks: Carrie B. Knapp, Bessie E. Edmundson, Cora Shafer
                                     PRECINCT NO. 177
                 Polling Place: Residence, 3821 Cherokee Ave.
                 Inspector: Margaret Pfahler
                                     Amelia Avilla, Irene Hensell
                 Judges:
                 Clerks:
                                     Allie J. Robinson, Ruth Comer, Dorothy L. Nichols
```

PRECINCT NO. 178 Polling Place: Residence, 3815 40th St.

Clara C. Rice Inspector:

Jo Belle Shaw, Nora Hanes Judges:

Myrtle M. Snyder, Seneth Bill, Helen Cornell Clerks: PRECINCT NO. 179

Polling Place: Cottage, 3761 39th St. Inspector: Bertha H. Cutting

Augusta M. Dobbs, Antoinette Michael Judges:

Elsie M. Ernst, Helen C. Dickinson, S. Josephine Carnrike Clerks:

PRECINCT NO. 180

Polling Place: Residence, 3875 Marlborough Ave. Lena A. Hussong Inspector: Myrtle M. Neeley, Zetta LaMotte Judges:

Fern Carey, Ruth A. Washburn, Helen E. Blauvelt PRECINCT No. 181 Clerks:

Polling Place: Residence, 4165 Landis St.

Mercy P. Kerns Inspector:

Florence S. McKay, Gertrude Jenkins Judges:

Edna Draper, Guliza L. Korth, Dorothy Kline PRECINCT NO. 182 Clerks;

Polling Place: Residence, 3729 Van Dyke Ave.

Grace A. King Inspector:

Edna Morris, Martha T. Kurtz Judges:

Alice E. Cox, Birdie Fox, Gertrude Chevaliere PRECINCY NO. 183 Clerks:

Polling Place: Residence, 3829 Fairmount Ave.
Inspector: Louise S. Bailey
Judges: Ardis S. Uren, Sallie E. Kenney

Ethel F. Fisher, Josephine Guerin, Nelle M. Crittenden PRECINCT NO. 184 Clerks:

Polling Place: Garage, 3802 Highland Ave.

Guy P. Jenks Inspector:

Lorena Hodges, Anna H. Easton Judges:

Charlotte B. Torrence, May E. Christensen, Margery T. Smith Clerks:

PRECINCT NO. 185

Polling Place: Garage, 3620 Fairmount Ave. Inspector: Sarah E. Truax

Ruth B. Bellis, Pauline Houston Judges:

Katherine J. Graham, Margaret Robertson, Maude A. Brown PRECINCT NO. 186 Clerks:

Polling Place: Residence, 3606 47th, St.

Eula M. Jamison Inspector:

Maybelle H. Blakeman, Grace Perl Judges:

Nina L. Mantor, Gladys R. Kefalas, Fern J. Handrock Clerks:

PRECINCT NO. 187
Polling Place: Residence, 3754 47th St.
Inspector: Linnie M. Hobbs

Judges:

Lulu C. Kaiser, Laura E. Hurst Vera Getz, Mary Margaret Aplin, Grace I. Bishop Clerks:

PRECINCT NO. 188 Polling Place: Residence, 3871 Chamoune Ave.

-Inspector:--Ma**ry**-B--Boyer-Minnie Enright, Mildred Munger

Judges: Clerks: Claudetta M. Murray, Marie Faber, Fred A. Munger

```
PRECINCT NO. 189
 Polling Place: Residence, 4188 Menlo Ave.
 Inspector:
                Lura S. Carothers
 Judges:
                Helen Donovan, Tuie Carr
Clerks:
                Louise Goldberg, Zora A. Nichols, Lillie E. Collyer
                     PRECINCT NO. 190
 Polling Place: Garage, 4252 46th St.
 Inspector:
                Flossie D. Williams
                Dora Hart, Marie Davidson
 Judges:
Clerks:
                Mary A. McFarlane, Eleanor F. Manning, Anna H. Milne
                      PRECINCT NO. 191
Polling Place: Residence, 4272 645th St.
 Inspector:
                Anna K. Slocum
Judges:
                Anna G. West, Irene L. Reama
Clerks:
                Gladys E. Schenck, Maud Blautis, Ethel M. Youmans
                     PRECINCT NO. 192
Polling Place: Residence, 4091 45th St.
Inspector:
                Jodie L. Hulden
Judges:
                Bertha Harris, Anna L. Creekmur
Clerks:
                Anna Brenton Burrell, Nelle B. Moore, Nan Goad
                     PRECINCT NO. 193
Polling Place: Public Library, Fairmount Ave. betwn Polk & University
Inspector:
                Emma Kirby
Judges:
                Edith Fenton, Effie M. Reed
Clerks:
                Laura Reineck, Daisy G. Peterson, Hazel F. Garwood
                     PRECINCT NO. 194
Polling Place: Residence, 4157 Van Dyke Ave.
                Grace H. Patton
Inspector:
Judges:
                Roxie H. Alexander, Wilhelmina E. Romano
Clerks:
                Nola M. Divan, Blanche Easom, Elsie H. Thompson
                     PRECINCT NO. 195
Polling Place: Residence, 4040 42nd St.
Inspector:
                Lela C. Johnson
Judges:
                Lizzie E. McCarty, Mattie McCaw
Clerks:
                Hattie B. Majors, Effie M. Werly, Ruth Inker
                     PRECINCT NO. 196
Polling Place: Residence, 4230 Van Dyke Ave.
Inspector:
                Ruby E. Kerr
Judges:
                Anna G. Harris, Lucille G. Gumm
Clerks:
                Daisy S. Haffner, Emma Hess, Maybelle Petersen
                     PRECINCT NO. 197
Polling Place: Residence, 4121 Polk Ave.
                Loretta H. Secor
Inspector:
Judges:
                Gladys E. Mitchell, Mary W. Myers
Clerks:
                Daisy A. Abell, Adore M. Marcello, Eva B. Merritt
                     PRECINCT NO. 198
Polling Place: Residence, 4191 40th St.
Inspector:
                Carl F. Dagley
Judges:
                Pearl Thayer, Ellen Teresa Colville
Clerks:
                Genoa D. Phelps, Elizabeth Dickman, Elizabeth Davis
                     PRECINCT NO. 199
Polling Place: Garage, 3683@Orange Ave.
Inspector:
                Columbia L. Rankin
Judges:
                Lucy V. Dunham, Marvin J. Hiatt
Clerks: `
                Lillian E. Ervay, Elizabeth Leslie, Edith L. Tharp
                     PRECINCT NO. 200
Polling Place: Hall - East San Diego Women's Club, 4037 39th St.
Inspector:
                Eleanor Mitchell
Judges:
                Helen M. Guyer, Mamie Mohrbacher
Clerks:
                Naoma Lewis, Marie H. O'Neal, Blanche Chambers
                     PRECINCT NO. 201
Polling Place: Garage, 3648 University Ave.
Inspector:
                Pearl T. French
                Agnes J. Goodwine, EdnaM. McCullough
Judges:
Clerks:
                Meta Kruschke, Luella M. Thompson, Margaret F. Furrow
                     PRECINCT NO. 202
Polling Place: Garage, 4164 Cherokee Ave.
Inspector:
               Harrie E. Pinkerton
               Kathryn N. Neil, W. R. Jacks on
Judges:
Clerks:
               Minnie A. Koch, Lillian S. Groves, Irma N. Sterns
                     PRECINCT NO. 203
Polling Place: Residence, 4205 Swift Ave.
Inspector:
               Vida B. Stephenson
               Celina Olson, Fern Nuttall
Judges:
Clerk s:
               Rhoda W. Foster, Barbara J. Dunmore, Verna E. Hedblom
                     PRECINCT NO. 204
Polling Place: Residence, 4230 Felton St.
               Lelah I. Hansen
Inspector:
Judges:
               Lillian Lee, Elizabeth Slattery
               Helen Crotts, Teanice McIntosh, Alpharetta Hite PRECINCT NO. 205
Clerks:
Polling Place: Residence, 3264 Polk Ave. Inspector: Reginald W. Brindley
               Mabel F. Graves, Mary R. Bench
Judges:
Clerks:
               Katherine Cardwell, Marion J. Brose, Percy Quinby
                     PRECINCT NO. 206
Polling Place: Residence, 4036 34th St. Inspector: Nettie P. Johnston
               Myrtle E. Graham, Anna P. Ford
Judges:
               Mary E. Metcalf, Ánna McCleary, Edna E. Hayward
Clerks:
                     PRECINCT NO. 207
Polling Place: Garage, 3935 32nd St.
               Pearl Schatzel
Inspector:
Judges:
               Zoe M. Schnell, L. Mae Lambert
Clerks:
               Marguerite Swarts, William S. Robinson, Ella Sloane
```

PRECINCT NO. 208

LuDeen Bodmer, Alma L. Dupont

Mabel A. Glenn, Minnie B. McNamara, Carrie F. Doron

Polling Place: Residence, 4203 Illinois St. Inspector: Rachel M. Becker

Inspector: Judges:

Clerks:

```
PRECINCT NO. 209
```

Polling Place: Residence, 4144 Illinois St. Inspector: Mary M. Gabbe Judges:

Arlie L. S. Clark, May Tario Clerks: Margaret V. Mortz, Alda Kaylor, Edith M. Martin

PRECINCT NO. 210

Polling Place: Residence, 3985 Illinois St.

Inspector: Allie B. Mitchell

Judges: Alfreda W. Taylor, Eillian M. Winters

Clerks: Beatrice M. Weseloh, Rena M. Smith, Cora A. Whitaker

PRECINCT NO. 211

Polling Place: Residence, 3921 Kansas St. Minspector: Gussie S. Tyler

Augusta W. Tinker, Edna Dodge Judges:

Laura F. Bowen, A. Grace Bishop, Ida M. Wilkins Clerks:

PRECINCT NO. 212 Polling Place: Work Shop, 4144 30th St.

Inspector: Maude Brems

Judges: Maude M. Sheppard, Lillie S. Cunningham

Clerks: Harriet A. Young, Lois V. Hunter, Mary E. Rose PRECINCT NO. 213

Polling Place: Residence, 4152 Utah St.

May V. Williams Inspector:

Judges: Laura Betteridge, Grace E. Lutz

Clerks: Florence Smith, Tressa E. Harris, Myra Bowker

PRECINCT NO. 214

Polling Place: Residence, 4044 Utah St.

Inspector: Emma L. Fish

Judges: Armilda F. Mathes, Edith Savage

Clerks: Emma C. Lamb, Flossie M. Gibb, Anna M. Epler PRECINCT NO. 215

Polling Place: Garage, 4062 Oregon St. Inspector: Austa F. Mathison

Judges: Frances W. Ellis, Elizabeth S. Stevens

Anna L. Harrison, Lulu K. Gay, Ivah M. Noble PRECINCT NO. 216 Clerks:

Polling Place: Garage, 4021 Louisiana St. Inspector: Olive E. Read

Judges: Edna M. Johnson, Alice Seuss

Elda Haelsig, Bertha Noland, Elizabeth Pappis PRECINCT NO. 217 Clerks:

Polling Place: Residence, 4178 Arizona St.

Inspector: Bessie H. Cooper

Judges: Edna R. Arnold, Emma C. Jones

Clerks: Alberta K. Parker, Matilda E. Muller, Pauline M. Burton PRECINCT NO. 218

Polling Place: Residence, 2203 Howard St.

Inspector: Edith J. Watt

Judges: Caroline McKay, Florence Sessions

Clerks: Sam A. Robinson, Etta Mangold, Louisa Gilbert

PRECINCT NO. 219

Polling Place: City Library Basement, Cor. Park Blvd. & Howard Ave. Rose E. Alexander Inspector:

Judges: Thelma Walters, Nita C. Miller

Clerks:

Hazel L. Dishon, Grace E. Stephens, Eva R. Guedes PRECINCT NO. 220

Polling Place: Garage, 1816 Lincoln Ave.

Laura B. Macpherson Inspector:

Judges: Amelia Staaks, Gertrude E. Lamb

Clerks: Iva Dimmer, Bessie White, Stella Meltzer

PRECINCT NO. 221

Polling Place: Residence, 4018 Alabama St.

Inspector: Anne Bramham

Judges: Carolyn Davis, Carrie Diethold

Rosebeth Bramham, Elma K. Waite, Nelle W. Koop Clerks: PRECINCT NO. 222

Polling Place: Residence, 3940 Mississippi St.

Gertrude Cooper Inspector:

Judges: Annie J. Keating, Lorena Gage Johnson

Clerks: Isabel P.Morrow, Lillie M. Stata, Ethel Hause

PRECINCT NO. 223

Polling Place: Residence, 3969 TexasSt.

Inspector: Gladys L. Gordon

Judges: Maude L. Abell, Loletta M. Cameron

Clerks: Maude Dobbs, Carnella Stamtopoulos, Linnie S. Cessna

PRECINCT NO. 224

Polling Place: Garage, 3770 Pershing Ave.

Inspector: Florence L. Goldsmith Judges:

Louise B. Freeberg, Jessie Lucke Clerks: Spencer Greer, Lora B. Newell, Beth H. Caldwell

PRECINCT NO. 225

Polling Place: Residence, 3770 29th St. Inspector: Esther F. McIntyre

Delia A. Barker, Leslie F. Barrows Georga E. Moore, Edith Farris, Arramenta A. Burch Judges: Clerks:

PRECINCT NO. 226

Polling Place: Residence, 3727 29th St.

Inspector: Leona Dick

Edna M. Green, Mary E. Heffner Judges:

Carrie E. Haines, Gertrude E. Parse, Jean R. Moreland PRECINCT NO. 227 Clerks:

Polling Place: Residence, 3775 Herman Ave. Inspector: Lucile H. Smith

Judges: Edna A. Storer, Alice M. Lacey

Gertrude L. Buck, Mabel H. Curtiss, Anne Freeman Noble PRECINCT NO. 228 Clerks:

Polling Place: Residence, 3761 Boundary St. Inspector: Mary Clark

Judges: Mabel Busnell, Freya Simonides <u>Clerks:</u> Flora A. Philips, Ella Hillix, Jean A. Carpenter

```
PRECINCT NO. 229
 Polling Place: Garage, 3615 Boundary St.
 Inspector:
                Eda M. Sawyer
 Judges:
                 Clara Lula Stephens, Charles Wermouth
 Clerks:
                      Bernard Wiedenbohm, Delcie F. Jenkins, Gertrude D. Hopkins
                      PRECINCT NO. 230
 Polling Place: Garage, 3258 Dwight St.
                Melrose M. Geer
 Inspector:
 Judges:
                Lillie G. Wetterskog, Margaret A. Bryant
 Clerks:
                Edna M. Sparks, Adelaide M. Smith, Mary G. Holmes
                      PRECINCT NO. 231
 Polling Place: Residence, 3620 Herman Ave.
                Anna R. Spafford
 Inspector:
 Judges:
                Charlotte D. Dehm, Della K. Petersen
Clerks:
                Helen F. McLean, Jacoba C. Huisveld, Ann M. Swan
                      PRECINCT NO. 232
Polling Place: Residence, 3038 Dwight St.
 Inspector:
                Clara B. Baskerville
Judges:
                Mildred Granger, Esther Mather
Clerks:
                Irene Brabazon, Mildred B. Larson, Agnes Yett
                      PRECINCT NO. 233
Polling Place: Residence, 3604 30th St.
Inspector:
                Clara T. Scofield
                Hattie E. Liggett, Marjorie H. Moulton
Judges:
                Anna E. Pueschel, Bernice L. Dowd, Kena M. Wildt
Clerks:
                      PRECINCT NO. 234
Polling Place: Garage, 3560 28th St.
Inspector:
                Vera H. Swift
Judges:
                Geraldine H. Zeiss, Jennie May
Clerks:
                Catherine M. Hileman, Clara L. Ruth, Mildred E. White
                      PRECINCT NO. 235
Polling Place: Residence, 3342 Granada Ave.
                Anna A. Walwick
Inspector:
                Ethel C. Aspinwall, Edward W. Amos
Judges:
                Mary E. Wolfe, Dorothea O. Bledsoe, Agnes C. Donnelly
Clerks:
                      PRECINCT NO. 236
Polling Place: Residence, 3128 Dale St.
Inspector:
                Leota N. Hopkins
                Llewella F. Heilman, Flora E. Herzog
Judges:
                Meome N. Jones, Harold Miller, Jennie V. Niederhauser
Clerks:
                     PRECINCT NO. 237
Polling Place: Residence, 3348 Grim St.
Inspector:
                Roberta L. Rose
Judges:
                Carrie M. Mobley, Norine Lindsten
Clerks:
                Elizabeth M. Buchan, Barbara Sangster, Susie Clarkson
                     PRECINCT NO. 238
Polling Place: Residence, 3090 Thorn St.
                Martha E. Masters
Inspector:
Judges:
                Mildred B. Payton, Hulda Jerabek
Clerks:
                Margaret Butcher, Kathryn I. Stoner, William H. Reinhackel
                     PRECINCT NO. 239
Polling Place: Residence, 3233 Herman Ave.
                Avis G. Flagg
inspector:
Judges:
                Cora W. Corneil, Mathilda I. Druebber
                Mary McCartney, Mabel M. Beers, Hilda Clifton
Clerks:
                     PRECINCT NO. 240
Polling Place: Residence, 3364 33rd St.
Inspector:
                Nellie G. Taylor
Judges:
                Alta G. Reed, Rebecca Frank
                Ollie Peterson, Doris G. Powell, Harriet Dowd
Clerks:
                     PRECINCT NO. 241
Polling Place: Residence, 3363 Felton St.
Inspector:
                Adelaide P. Low
                Julia E. Herring, Susan Shoolbraid
Judges:
Clerks:
                Agnes Hanson, Jeannette Krotzer, Mattie J. Dickerson
                     PRECINCT NO. 242
Polling Place: Residence, 3128 McKinley Ave.
Inspector:
                Dorothy M. Stanforth
Judges:
                Ola V. Ricker, Leslie F. Elliott
Clerks:
                Laura I. Cook, Dorothy I. Wise, Frances M. McGauley
                     PRECINCT NO. 243
Polling Place: Garage, 2605 Boundary St. Inspector: June Gertrude S. Anderson, Dorothy G. Roberts
               Ruth Seibert, Mary Truesdale, Stella G. Mathews PRECINCT NO. 244
Polling Place: Garage, 3416 Cooper St.
               Agnes L. Gott
Daffa M. Grant, Mary H. Simmons
Inspector:
Judges:
               Violet Hollinger, Vera Tirrell, Ethel A. Jones PRECINCT NO. 245
Clerks:
Polling Place: Garage 2527 33rd St.
                Mary E. Lyon
Inspector:
               Helen Berry, Effie Johnson
Jacqueline J. Fort, Ruth G. Bishop, Linnea Peterson
Judges:
Clerks:
                     PRECINCT NO. 246
Polling Place: Residence, 3024 Palm St.
                Pearl M. Radford
Inspector:
Judges:
                Joel C. Merritt, Ethel W. Brown
```

Clerks:

Roy J. Myars, Marion L. Blood, Lura J. Fox PRECINCT NO. 247 Polling Place: Residence, 2945 29th St.

Inspector: Dora E. Stringer

Judges:

Emma A. Webber, June H. Heathcote
Elsie B. Hill, Theresa E. Kruse, Jewel Fay Wright
PRECINCT NO. 248 Clerks:

Polling Place: Residence, 2752 29th St. Addie M. Thornton

Inspector: Judges: Helen Ganger, Agnes B. Love

May C. Brynjolfson, Alice R. Talifer, Dorothy L. Burkhardt Clerks: ?

```
PRECINCT NO. 249
Polling Place: Garage, 2433 San Marcos Ave.
                Oral M. Dort
Inspector:
                Anna B. Whitsitt, Fannie L. Johns
Judges:
                Bessie M. Golay, Caroline Getz, Lilly L. Bartel
Clerks:
                     PRECINCT NO. 250
Polling Place: Residence, 2324 29th St.
Inspector:
               Maud E. Brown
               Leslie A. Wright, Frida Gustafson
Judges:
                Josephine Lord, Florence E. Croy, Marie Tuttle
Clerks:
                     PRECINCT NO. 251
Polling Place: Residence, 3057 Juniper St.
                Ella M. Abston
Inspector:
                Georgia K. Auble, Ann E. Thoren
Judges:
                Inez Erwin, Margaret R. Sullivan, Edna M. Gegax
Clerks:
                     PRECINCT NO. 252
Polling Place: Residence, 2228 Bancroft St.
               Elizabeth L. DuVall
Inspector:
                Hazel Gibson, Cyrus E. DuVall
Judges:
                Pauline Wick, Esther K. White, Doris E. Stanford
Clerks:
                     PRECINCT NO. 253
Polling Place: Residence, 3112 Hawthorne St.
                May M. Jones
Inspector:
                Cecile P. Crawford, Jessie W. Wright
Judges:
                Georgiana G. Weinig, Gertrude E. Pennoyer, Alice J. Lyter
Clerks:
                     PRECINCT NO. 254
Polling Place: Residence, 1744 Bancroft St.
                Neva McCan
Inspector:
                Ramona Tweed, Berniece H. German
Judges:
                Maud L. Marshall, Dorothy Adams, Clara E. Forsyth
Clerks:
                     PRECINCT NO. 255
Polling Place: Residence, 1412 31st St.
                Gertrude Seckner
Inspector:
                Elsie H. Oake, Catherine J. Cornell
Judges:
                Geneva M. Nichols, Irene G. Finch, Mabel Atcherson
Clerks:
                     PRECINCT NO. 256
Polling Place: Residence, 1921 31st St.
                Naomi E. Quincey
Inspector:
                Florence G. Nelson, Helen Krause
Judges:
                Elmer J. Dailey, Mary P. Paine, Olive Laret
Clerks:
                     PRECINCT NO. 257
Polling Place: Residence, 3050 Elm St.
                Mary A. Sheilds
Inspector:
                Alice B. Hart, Mary A. Draeger
Judges:
                Anne Kollertz, Vivian I. Lee, Ruth C. Meyer
Clerks:
                     PRECINCT NO. 258
Polling Place: Residence, 1914 Granada Ave.
Inspector: Hans A. Jepsen
                Astraea Nickerson, Ida S. Johnson
Lorraine Mahigan, Violet Johnson, Marie E. McCorkle
Judges:
Clerks:
                     PRECINCT NO. 259
Polling Place: Residence, 1829 Granada Ave.
                E. Lois Lane
Inspector:
                Myrtle Marvin, Adaline L. Blessing
Judges:
                Ildica E. Conklin, Ruth Woodward, Lucy Meltzer
Clerks:
                     PRECINCT NO. 260
Polling Place: Residence, 1725 Dale St. Inspector: Mattie M. Welch
                Bessie B. Somers, John L. Phillips
Judges:
                Ella I. Whitley, Sara D. Wolfe, Clara G. Boardman
Clerks:
                     PRECINCT NO. 261
Polling Place: Garage, 1503 28th St. Inspector: 9 Anna E. McHorney
                Ella L. Kelly, Carrie H. Breen
Judges:
                Blanche M. Parkman, Leila B. Naylor, Marie A. Maguire
Clerks:
                     PRECINCT NO. 262
Polling Place: Residence, 1317 Fern St.
                Mayme S. Thompson
Pansy V. Schneider, Luella C. Sutherland
Inspector:
Judges:
                Will R. Lyon, Marguerite Boerner, Freda Schilling PRECINCT NO. 263
Clerks:
                           1228 31st St.
Polling Place: Residence,
Inspector:
                Mary L. Dalton
               Bertha C. Lewellen, Eva M. Vogt
Nell K. Zimmerman, Agnes H. Anderson, Madeline Daigle
PRECINCT NO. 264
Judges:
Clerks:
Polling Place: Residence, 931 34th St.
Inspector:
                Harold Hogue
                Hazel Johnson, Mary E. Anderson
Judges:
                Elsie G. Morton, Laura A. Awes, Mabel McElvain
Clerks:
                     PRECINCT NÓ. 265
Polling Place: Garage, 812 30th St.
                May E. Creelman
Inspector:
                Velma D. Edwards, Elsie Case
Judges:
                Esther E. Rose, Ruth McNay, Elsie Maydole
Clerks:
                     PRECINCT NO. 266
Polling Place: Garage, 2751 B St.
                Hattie M. Ziegler
Inspector:
                Fannie VanDieken, Rena D. Martin
Judges:
                Bel Knoles, Vera F. Miller, Frank Beers
Clerks:
```

Polling Place: Residence, 736 26th St.
Inspector: Laura K. Flagg
Judges: Lelia A. Kreeger, Margaret M. Griffith
Clerks: Rowland C. Shurtleff, Edna Cochran, Nellie S. Pierce

Blanche W. Bishop, Estella F. Bird

Jessie R. Reed, Lu M. Belmont, Martha E. Mellefort

PRECINCT NO. 267

PRECINCT NO. 268

Polling Place: Residence, 911 26th St.

Inspector:

Judges:

Clerks:

W. Grace Weaver

```
PRECINCT NO. 269
Polling Place: Garage, 2403 F St.
Inspector:
                 Ada K. St.Clair
                 Elizabeth Laird, John H. Langston
Judges:
Clerks:
                Albertina St. Clair, Edith Pl McMurray, W. Clark Weitzel
                      PRECINCT NO. 270
Polling Place: Residence, 830 - 21st St.
                 Lillian G. Malin
Inspector:
                 Anna H. Simmonds, Emma Jennings.
Judges:
                John Carlson, Ada D. Perry, Edna L. Thornton PRECINCT NO. 271
Clerks:
Polling Place: Residence, 2440 C St.
                 Anita Maloney
Inspector:
                 Joy C. Hubbard, Vesta Vogt
Judges:
Clerks:
                 Sabra Pitts, Ida Kuhlman, Pearl H. Sargent
                      PRECINCT NO. 272
Polling Place: The Esther Hall, 2580 C St.
Inspector:
                 Clara K. Barnes
                Blanche C. Jenkins, Alice M. Blain
Judges:
                Hannah Murray, Elsie Denio, Frances Z. Shreve
Clerks:
                      PRECINCT NO. 273
Polling Place: Residence, 2517 A St.
                Nelly F. Bergen
Inspector:
Judges:
                Mabelle F. Garfield, Alma H. Moore
Clerks: Marie M. Sachs, Gertrude DuBarry, Minnie M. Brunt
                      PRECINCT NO. 274
Polling Place: Residence, 2250 B St.
Inspector:
                Emma E. Hanson
Judges:
                Luella Collins, Stephen Barrette
Clerks:
                Katherine A. Tilton, Grace T. Bamford, Helen T. Curt
                      PRECINCT NO. 275
Polling Place: Barney's Repair Shop, 1237 18th St.
Inspector:
                Lillian D. Holbrook
                Emily C. Cooper, Ellen A. Stevenson
Judges:
Clerks:
                M. Ellen C. Barber, Mildred Haptonstal, Lola J. Potter PRECINCT NO. 276
Polling Place: Residence, 908 24th St.
                Frank B. Foster
Inspector:
Judges:
                Nellie L. Mullen, Kate M. Rivers
                Loretta Toothill, Bessie Snyder, Faustena Young PRECINCT NO. 277
Clerks:
Polling Place: Garage, 923 20th St.
Inspector: Rosa E. Snyder
Judges: Ella B. Jones, Imogene Cooper
Clerks: Vida Patterson, Ida C. Stone, Elizabeth Land
PRECINCT NO. 278
Polling Place: Garage - rear - 1935 E St. Inspector: Sarah A. Waugh
                Dorothy Lemon, Angeline Ethridge
Harriett Reid, Harriett Newcomb, Mildred Kezar
Judges:
Clerks:
                      PRECINCT NO. 279
Polling Place: Residence, 743 21st St.
                Irene F. Knouse
Inspector:
                Laura G. Dorsey, Emma M. Engelhorn
Clara C. Reuter, Nellie P. Graeff, Carrie E. Olds
Judges:
Clerks:
                      PRECINCT NO. 280
Polling Place: Apartment, 1640 Market St.
                Charles H. Scott
Inspector:
Judges:
                Emily Bennett, Mabel F. Wineteer.
           Georgiana L. Wilton, James C. Scott, Janet Clemmons PRECINCT NO. 281
Clerks:
Polling Place: Residence, 640 14th St.
Inspector:
                Lewis Mihm
Judges:
                Myrtle S. Painter, Susie Reinhardt
               Rolla M. Moffitt, Laura A. Garcia, Thomas Furling PRECINCT NO. 282
Clerks:
Polling Place: Garage, 730 13th St. Inspector: Lenora Coates
Judges:
                Anna B. Remmen, Robert S. Johns
                Robert S. Coulter, Irene G. Hover, Mary Molloy
Clerks:
                      PRECINCT NO. 283
Polling Place: Residence, 932 13th St.
                Anna L. Maynard
Inspector:
Judges:
                Marie Teufel, Robert F. Higley
                Florence J. Savage, Ruth M. Gall, Clement B. Savage PRECINCT NO. 284
Clerks:
Polling Place: Riviera Garage, 1220 12th Ave.
Inspector:
                Arthur H. Wenman
                Irene M. Klepper, Gladys Dwyer
Judges:
Clerks:
                Clara B. Long, John Dwyer, Elva W. Hurley
                      PRECINCT NO. 285
Polling Place: Garage, 1031 14th St.
                Guy A. Lidstone
Inspector:
Judges:
                Elizabeth Doucette, Jessie Baumgardner
                Anna A. Manyon, Lillian M. Pegg, Minnie L. Sly
Clerks:
                     PRECINCT NO. 286
Polling Place: Crest Apartments, 1445 B St.
Inspector:
                Elsie Hillger
             Ole K. Wilson, Kate Danley
Judges:
Clerks: . . . .
               Anna M. McClure, Elsie Brothers, Nelva J. Babcock
                     PRECINCT NO. 287
Polling Place: Residence, 1491 Russ Blvd.
Inspector:
                Bula B. Thombs
                Gertrude L. Stimson, Ruth F. Disney
Judges:
Clerks:
                Blanche B. Fish, Nellie Crews, Susan F. Stephens
                     PRECINCT NO. 288
Pollint Place: Garage, 1246 13th St.
Inspector:
                Zillah A. Pricer
```

Zuma Jenkins, Arthur M. Cook

Clark Allen, Anna K. Tofte, Ruth V. Early

Judges:

Clerks:

```
PRECINCT NO. 289
 Polling Place: Garage, 3521 Arnold St.
 Inspector:
                Daisy Trostle
 Judges:
                Daisy M. Klemke, Edna A. Sieger
               Florence S. Ray, Bessie L. Estep, Christina Yates
                      PRECINCT NO. 290 .
 Polling Place: Residence, 3588 Arizona St.
                Mary A. Cassin
 Inspector:
                Mabel A. Stoddard, Ona P. Young
 Judges:
 Clerks:
                 Grace Simmons, Florence L. Giddings, Elsie Laney
                      PRECINCT NO. 291
 Polling Place: Garage, 3520 Texas St.
                Stella Parks
 Inspector:
 Judges:
          Adeline C. Stewart, George M. Veatch
                Elsa M. Pearson, Hazel B. Morse, Dora E. Bush
 Clerks:
                     PRECINCT NO. 292
 Polling Place: Garage, 3676 Texas St. Inspector: Ella R. Wildt
                Ethel Richardson, Jeannette Walters
 Judges:
                Eulalia D. Gates, Mary E. Frei, Pearl O. Young
 Clerks:
                     PRECINCT NO. 293
 Polling Place: Garage, 2418 Wightman St.
                Hattie E. Andrews
 Inspector:
                Alice M. Bullard, Marie H. Adams
 Judges:
             Adele Duncan, Ruth F. Warner, Frances Powell PRECINCT NO. 294
 Clerks:
 Polling Place: Garage, 3828 Alabama St.
                Cleon M. Parker
 Inspector:
 Judges:
                Beatrice G. Suter, Mabel G. Butler
                Mabel E. May, Edna P. Long, Edith L. Kelly
 Clerks:
                     PRECINCT NO. 295
 Polling Place: Baptist Church (Rear Room) 3846 Georgia St.
 Inspector:
                Harlan L. Brown
                Eleanor A. Weymiller, Helen A. Munslow
 Judges:
                Marie K. Beynroth, Margaret L. Fleming, Ella H. Brown
 Clerks:
                     PRECINCT NO. 296
 Polling Place: Residence, 3678 Georgia St.
                Emma S. Tombaugh
 Inspector:
                Alta S. Grant, Georgia A. Stooke
 Judges: ...
                Ethel A. Daugherty, Ethyl D. Sherman, Elsie Lien PRECINCT NO. 297
 Clerks:
 Polling Place: Residence, 3625 Georgia St.
                Virginia C. Bruington
 Inspector:
 Judges: Gladys Y. VanReed, Bertha J. Thomas
            Madelon M. Garner, Alwildia B. Stewart, Isolo Traub PRECINCT NO. 298
 Clerks:
 Polling Place: Residence, 3720 Indiana St.
                Daisy M. Wickman
 Inspector:
 Judges:
                Jessie Gaskin, Eric L. Wickman
                Luella Stead, Pearl Stover, Clara Detwiler Wilson
 Clerks:
                     PRECINCT NO. 299
 Polling Place: Garage, 1610 Myrtle Ave.
 Inspector:
                Edwin G. Hopper
                Myrtle Hardberger, Carrie J. Boyle
 Judges:
                Lourine A. Abell, Edith J. Cox, Frances Lundy
 Clerks:
                   PRECINCT NO. 300
 Polling Place: Store, 1601 University Ave.
 Inspector:
                Katherine Chambers
 Judges:
                Abbie S. Keefer, Florence G. Harrington
                Ruth M. Vickery, Elfie L. Tappen, Violet B. Clare
 Clerks:
                     PRECINCT NO. 301
 Polling Place: Office, 1221 University Ave.
 Inspector:
                Leota S. Everman
 Judges:
                Edith M. Saville, Mabel C. Clemmons
                Alma J. Brown, Elizabeth Montney, Rose Felber
 Clerks:
                     PRECINCT NO. 302
 Polling Place: Residence, 1062 Pennsylvania Ave.
                Edith M. Clark
 Inspector:
                Hannah Rafferty, Laura Heighes
 Judges:
                Elizabeth M. Dunavan, Florence B. Ellis, Nina Crosley
 Clerks:
                     PRECINCT NO. 303
 Polling Place: Garage, 3684 Richmond St.
                James T. Coyle
 Inspector:
                Ethel Fibiger, Anna B. Walsh
 Judges:
                Fred W. Stevens, Leon Dancer, Nella A. Hamilton
 Clerks:
                     PRECINCT NO. 304
 Polling Place: Residence, 3620 Herbert St.
                Jennie E. Heilman
 Inspector:
                Elisabeth E. Thorsen, Clara M. Lukens
 Judges:
 Clerks:
                Lillie H. Spaulding, Bessie D. Miley, Clara H. Robertson
                     PRECINCT NO. 305
 Polling Place: Residence, 3823 8th Ave.
                Ray Schultz
 Inspector:
 Judges:
                Florena A. Hayler, Brenda Sanger
              Etta VanSandt, Lois K. Donahue, Charlotte Eigenmann PRECINCT NO. 306
 Clerks:
 Polling Place: Garage, 3241 5th Ave.
 Inspector:
                Ed. B. Moore
 Judges:
                Hulda L. Hanker, Ellen S. Sherlock
                June T. Motheral, Lulu Monson, Margaret Seely
 Clerks:
                     PRECINCT NO. 307
 Polling Place: Store room, 319 Spruce St.
                M. Blanche Haseltine
 Inspector:
 Judges:
                Maude L. Klers, Jessie M. Jones
                Pearl Miller, Ólive F. Pierson, Florence Haddock PRECINCT NO. 308
Clerks:
 Polling Place: Residence, 231 Redwood St.
```

Leona M. Hall

Ora V. Spear, Hilda R. Rottman

Mildred Erickson, Lena Williamson, Malcolm Farnsworth

Inspector:

Judges: Clerks:

```
- PRECINCT NO. 309
Polling Place: Garage, 3055 1st Ave.
Inspector: Celia Schiller
              Edward J. Bohe, Nila Allen
Judges:
Clerks:
           Bertha Schiller, Beulah M. H. Fowler, Minerva P. Jee
                         PRECINCT NO. 310
Polling Place: Garage, 830 West Thorn St.
Inspector:
              Harry D. Gorby
              Esther E. Sampson, Bernice L. Clark
Judges:
              Essie V. Sturm, Thomas N. Atchison, Grace P. Conroe
Clerks:
                         PRECINCT NO. 311
Polling Place: Studio, 2760 India St.
Inspector:
              Rhoda St. Morris
              Genevieve Walters, Clara S. Germo
Judges:
            William Pierce, Ann Henning, Rosaline Bly
Clerks:
                         PRECINCT NO. 312
Polling Place: Vance Grocery Store, 2655 Reynard Way
              Augusta H. Kirkpatrick
Inspector:
               James K. Remick, Lily A. Kocar
Judges:
              Bessie Ingram, Ava C. Grant, James H. Jones
Clerks:
                         PRECINCT NO. 313
Polling Place: Garage, 2542 Albatross St.
Inspector:
              Elizabeth Warfield
               Willard G. Simmons, Imogene Carpenter
Judges:
               Charles H. Scott, Winnifred Simmons, Esther H. Fish
Clerks:
                         PRECINCT NO. 314
Polling Place: Garage, 235 Nutmeg St.
Inspector:
               Arthur Lee Doyle
Judges:
               Fred Bierley, Bertha L. Buchanan
              Lenore N. Key, Wright B. Reynolds, Sallie L. Brockett PRECINCT NO. 315
Clerks:
Polling Place: 5th Ave. Auto Wash, 2400 5th Ave.
              Lilla M. Brewer
Inspector:
               Anna E. Thomas, Thomas A. Brewer
Judges:
Clerks:
        Margaret Bozman-Cattell, Anne Hendry, Pearl Drake
                         PRECINCT NO. 316
Polling Place: Garage, 2425 3rd Ave.
Inspector:
              Walter L. Brown
Judges:
               Amnie L. Hawley, Clyde F. Holmes
            Mary C. Woodworth, Pauline K. Barrow, Dorothy L. Danforth PRECINCT NO. 317
Clerks:
Polling Place: Garage, 2570 1st Ave.
Inspector:
              Marie A. Buskirk
               J. Herbert Ninness, Katherine Toomey
Judges:
              Louie Marcus, Mayme T. Shumate, Gertrude Aiken PRECINCT NO. 318
Clerks:
Polling Place: Residence, 202 West Ivy (West side)
Inspector:
              Laura P. Carlson
Judges:
               Carrie Jungquist, A. Edith Schwartz
              Figure Stork, Hinda Rose, MayBelle P. Bradley
Clerks:
                         PRECINCT NO. 319
Polling Place: Garage, 2130 India St.
Inspector:
              Lysle R. McKenney
               Gertrude M. Branch, Lottie Layman
Judges:
Clerks:
           Bessie M. Lane, Herbert J. Branch, Luella MacKintosh
                         PRECINCT NO. 320
Polling Place: Residence, 1837 India St.
Inspector:
               Swan A. Nelson
               Burton W. Proctor, Oliver A. Goit
Judges:
             Helen McGlenchy, Lucie A. Siebenaler, Myrtle Theoldore PRECINCT NO. 321
Clerks:
Polling Place: Residence, 1710 Union St.
               Rainsford W. Belding
Inspector:
               Mary T. Kelly, Robert A. Miller
Judges:
              Louise K. Ulrich, Fannie F, Gardiner, Ida M. Holt
Clerks:
                         PRECINCT NO. 322
Polling Place: Garage, 2141 Albatross St.
               Edwin A. Woodard
Inspector:
               Lois W. Klee, E. Janie Graham
Judges:
               Channing L. Kunke., Ella Blair, Evelyn E. Klee
Clerks:
                        PRECINCT NO. 323
Polling Place: Residence, 2044 1st Ave.
Inspector:
               Dora H. Stone
               Martha J. Schwartz, Milo R. Hopper
Judges:
            Lillian M. Bennetts, Lula Welch, Ray J. Patchen
Clerks:
                        PRECINCT NO. 324
Polling Place: Ivy Garage, 2210 1st Ave.
Inspector:
              Lillian M. Parker
               Frances Mae Lively, Leslie E. Ainsworth
Judges:
              Alice J. Hulbert, Jessie E. Marker, Helen Ballou
Clerks:
                         PRECINCT NO. 325
Polling Place: Pleasant View Garage, 2231 4th Ave.
Inspector:
               Gerard Landweer
               Flora K. Cunningham, Jerome Wostrel, Sr.
Judges:
             Isabella Churchill, Florence S. Clapp, Beulah France
Clerks:
                        PRECINCT NO. 326
Polling Place: Residence, 2044 4th Ave.
Inspector:
               Maude H. Kennedy
               Tina P. Nordquist, Dora W. Harris
Judges:
             Lenore Silberberg, Evelyn M. Lehman, Dovie Shepard PRECINCT NO. 327
Clerks:
Polling Place: Store Room, 1543 5th Ave.
Inspector:
               Anna E. Marinan
               Evelyn Deane, Vennie Greenfield
Judges:
```

Blanche Lewis, Eugene A. Marinan, Frank L. Tebow

Anna M. McGrath, Mary Downer, Matilda Ritzman

PRECINCT NO. 328

Katherine Deasy, Bertha R. Burt

Polling Place: Store Bldg., 1515 4th Ave.

Arnold C. Ross

Clerks:

Inspector:

Judges:

Clerks:

```
PRECINCT NO. 329
```

Polling Place: Residence, 1857 3rd Ave.

Inspector: E

Edward H. Ferlin

Judges: Vivia O'Toole, John H. Banks

Clerks: Isabel Darling, William E. Holmes, Katherine K. Banks

PRECINCT NO. 330

Polling Place: Residence, 1757 1st Ave.

Inspector: Elizabeth C. Medearis
Judges: Alice R. McCalla, Ruth Weber

Clerks: Elizabeth, C. Ulmen, Harry L. Medearis, Helen Brockman

PRECINCT NO. 331

Polling Place: Residence, 1624 1st Ave.

Inspector: Arthur V. Huntley

Judges: Minnie W. Evans, Anna K. Owen

Clerks: George V. Finacom, Edwin J. West, Ina M. K. Finacom

PRECINCT NO. 332
Polling Place: Hotel Lobby, 1515 Front St.

Inspector: Fred L. Bentzel

Judges: Margaret M. Atwood, Betty C. Aunger

Clerks: Addie Thompson, Mary Josephine Cuddie, Clare M. Seidel

PRECINCT NO. 333

Polling Place: Store, 1652 India St. Inspector: Llewelyn J. Allen

Judges: Warren H. Edmister, James T. Parham

Clerks: Lena Larson, Samuel M. Belwood, Maggie Anna Toston

PRECINCT NO. 334

Polling Place: Bekin Warehouse, 1202 Kettner Blvd.

Inspector: Theresa J. Aillaud

Judges: Mabel B. Chilcott, Thomas F. Johnston

Clerks: Harold Aillaud, Adeline H. Ellison, Helen M. Simpson

PRECINCT NO. 335

Polling Place: Residence, 1341 Union St.

Inspector: Adele V. Clemmons

Judges: Isabelle A. Grainger, Myrtle E. Simpson Clerks: Anna Everts, Sherman Older, Gertrude De Reis

PRECINCT NO. 336 Polling Place: Residence, 1407 2nd Ave.

Inspector: Mary E. Dowell

Judges: Estelle McCue, Lillian H. Scott

Clerks: Andrew Donnelley, Lucile S. Schmitt, Mabel C. Mintier

PRECINCT NO. 337

Polling Place: Residence, 1365 1st Ave.

Inspector: Margaret M. Cesmat

Judges: E. L. Partin, William McLeod

Clerks: Leila McLeod, Adrian Donegan, Evelyn Dubi

PRECINCT NO. 338

Polling Place: Masonic Temple, 1405 5th Ave.

Inspector: Morris Lehman

Judges: Leo Krouskop, Elizabeth M. Mitchell

Clerks: Bessie B. Chesebro, Jessie H. Bangs, Myrtle Green PRECINCT NO. 339

Polling Place: Residence, 949 Ash St.

Inspector: Marguerite Mitchell

Judges: Margaret Hoag, Barbara A. Bratton

Clerks: Ellen F. Thompson, Katie I. Hightower, Lewis O. Hibberd

PRECINCT NO. 340

Polling Place: Residence, 730 Beech St. Inspector: Eva E. Bordner

Judges: Elta E. Johnson, Adah Voisin

Clerks: Julia A. Kortlander, Alice M. Vogt, Lillian M. Adams

PRECINCT NO. 341

Polling Place: Residence, 1629 8th Ave.

Inspector: Nora Callaghan

Judges: Annie E. MacCracken, Jane M. Newman Clerks: Ella Long, Rita Hayman, Macy Easly

Polling Place: Residence, 1572 9th Ave.

Inspector: Mary Fitzgerald

Judges: Eleanor D. Mitchell, Georgia I. Meyer

Clerks: Alexa Wright, Alice Crandall, Mary L. Tucker

PRECINCT NO. 343

Polling Place: Y.W.C.A. 1012 C St. Inspector: Anna D. McConnell

Judges: Willis H. Kimball, Edna A. Carpenter

Clerks: Rose M. Sullivan, Katherine A. McClung, Katherine McWhorter

PRECINCT NO. 344
Polling Place: Residence, 1217 9th Ave.

Inspector: Matthew H. Stockwell

Judges: Edith M. Long, Elma L. Danforth
Clerks: Essie Coronado, Margaret L. Coronado, Albert G. Newbold

PRECINCT NO. 345

Polling Place: Y.M.C.A. 800 C St. Inspector: William R. McClintock

Judges: Ray N. Easton, William A. Fisher

Clerks: Tyrus Barnes, Beulah A. Rousseau, Myrtle L. Shannon

PRECINCT NO. 346

Polling Place: Store, 201 B St.

Inspector: Charles R. Livingston

Judges: George Young, Edward S. Perry
Clerks: John J. Devins, Edward Farrell, Thomas J. Wells

PRECINCT NO. 347

Polling Place: State Employment Office, 151 West B St.

Inspector: Georgia Nelson

Judges: Margaret L. Havens, Neenah L. Wagner

Clerks: Amanda P. Lillicrap, Virginia A. Hixson, Dora S. Phillips

PRECINCT NO. 348
Polling Place: Store Room, 218 West C St.

Inspector: Robert P. Lubin
Judges: Max Winkler, Michael T. Herlihy

Clerks: Lillian O. Baker, William D. Villines, Stella Johnson

```
PRECINCT NO. 349
Polling Place: Hotel Senator Lobby, 105 West F St.
               Earl E. Phipps
Inspector:
Judges:
               Ruth E. Hart, John Huther
Clerks:
               Will A. Richards, William J. Wiemeyer, Archie D. McRae
                         PRECINCT NO. 350
Polling Place: Hotel Lobby, 108 F St.
Inspector:
               Lucile Sperling
               William H. Roth, Julius J. Voigt
Judges:
Clerks:
               Walter E. Holeton, Anna Allman, Edward A. Boerner
                          PRECINCT NO. 351
Polling Place: Golden West Hotel Lobby, 320 G St.
Inspector:
               William J. Smith
Judges:
               William Coffey, Joseph H. Reynolds
               Louis A. Stevens, Levi P. Horner, Frank A. J. McDonald
Clerks:
                          PRECINCT NO. 352
Polling Place: Store, 816 6th Ave.
               Florence Chambers
Inspector:
Judges:
               Grace L. Thomas, Earl L. Thomas
               Nellie H. Jones, Sam C. Hooper, Charles E. Butts
Clerks:
                          PRECINCT NO. 353
Polling Place: Store, 801 6th Ave.
Inspector:
               Jennie M. Kinney
Judges:
               Harold P. Fish, Myrtle R. Fox
Clerks:
               George M. Frey, Burtis J. Van Sandt, Lorene Corder
                          PRECINCT No. 354
Polling Place: Ross Upholstery, 724 E St.
Inspector:
               Gertrude Dort
Judges:
               William F. Mackin, Eva Murray
Clerks:
               Lillian McFarland, Elizabeth Broward, Bertram R. Benton
                          PRECINCT NO. 355
Polling Place: Belden Apartments, 867 10th Ave.
Inspector:
               Alice Hirsch
Judges:
               Grace W. Scott, Delia Berry
               Grace R. Jacques, Rita M. Wensten, Alice C. Bradbere
Clerks:
                         PRECINCT NO. 356
Polling Place: Residence 752 10th Ave.
Inspector:
               M. W. McKinney
               Matilde Winke, Lucy M. Eldredge
Judges:
Clerks:
               Lucas E. Millspaugh, E. Bernice Fenwich, Edward Crolic
                         PRECINCT No. 357
Polling Place: Store, 649 7th Ave.
Inspector:
               James G. Hendricks
               Leota D. Robinson, John B. Greer
Judges:
Clerks:
               Lillian G. Hendricks, Grace Jarvis, Mrs. Ray Comfort
                         PRECINCT NO. 358
Polling Place: Ace Storage, 410 Market St.
Inspector:
               George M. Wakeman
Judges:
               Charles Bosch, Grace M. Bennett
               Dwight, L. Ingram, B. Rae Severn, Esther M. Wakeman PRECINCT No. 359
Clerks:
Polling Place: Garage, 520 4th Ave.
Inspector:
               H. Embert Lee
               Robert H. Williams, Charles R. Stewart
Judges:
Clerks:
               Joseph S. Haller, Henry Quinn, Jim Fowler PRECINCT NO. 360
Polling Place: Residence, 1233 Island Ave.
Inspector:
               Mary F. Nelson
Judges:
               E. Ben Nelson, Joe K. Plummer
Clerks:
               Chester Baughman, Laura A. Turner, John Proschaska
                         PRECINCT No. 361
Polling Place: Palms Hotel, 509 12th Ave.
Inspector:
               John F. Lynch
Judges:
               Clara H. Douglas, Anita Allen
Clerks:
               Ellen E. Isom, Marie Chapman, Cassie A. Helm
                         PRECINCT No. 362
Polling Place: Bell Hotel Lobby, 1492 K St.
Inspector:
               Clarence M. Merrill
               Anna Irmer, Eula L. Smythe
Judges:
Clerks:
               William E. Lynch, Lulu M. Williams, Henry L. Gilligan
                         PRECINCT NO. 363
Polling Place: Garage, 165 21st St.
               Norman J. Leavitt
Inspector:
Judges:
               Cora E. Black, Helen Teuber
               Clara E. Swingle, Stella D. Nelson, Emily McInnes
Clerks:
                         PRECINCT NO. 364
Polling Place: Residence, 1905 J St.
Inspector:
               Alma McCleary
               Bertha L. Seifert, Mark V. Hester
Judges:
Clerks:
               Ida Wilson, Cora E. V. Hullihen, Maybelle Haase
                         PRECINCT NO. 365
Polling Place: Apartment, 1846 Island Ave.
Inspector:
               Dorothy K. Wollgast
Judges:
               John W. Tyle, Amelia Morrison
Clerks:
               Marguerite W. Morris, Helen E. Black, Audry Smith Brown
                         PRECINCT NO. 366
Polling Place: Residence, 345 22nd St.
Inspector:
               Ina B. Lyckberg
               Mary E. Parker, S. May Dickman
Judges:
Clerks:
               Emma E. Rombold, Geneva K. Leach, Bernece A. Barlow
                         PRECINCT NO. 367
Polling Place: Residence, 128 25th St.
Inspector:
               Gladys L. Marshall
Judges:
               Pearl N. Aslin, Louise Hawkins
Clerks:
               Betty Vietti, Gladys E. Marshall, Carrie Scharnikow
                         PRECINCT NO. 368
Polling Place: Garage, 348 25th St.
Inspector:
               William M. Start
```

Roscoe F. Holt, Alice A. Murphy

Chas. A. G. DeNoel, Helen B. Bicknell, Mary E. Smith

Judges:

Clerks:

```
PRECINCT NO. 369
Polling Place: Residence, 525 25th St.
              Etta G. Birchard
Inspector:
               Bertha M. McMorrow, Myrtle H. Randall
Judges:
               Claire M. Dressel, Harold E. Randall, Jr., Mary H. Arnold
Clerks:
                         PRECINCT NO. 370
Polling Place: Residence, 2546 L St.
               Marion A. Hayes
Inspector:
               Pansy M. Thomas, Ruby L. Sikes
Judges:
              Joan Conklin, Lela B. Woodward, Walter T. Strong
Clerks:
                         PRECINCT No. 371
Polling Place: Garage, 2796 K St.
               Fred Perves
Inspector:
               S. William Treptow, Emma Bryan
Judges:
             Lillian Richardson, Tinny M. Cousins, Mary A. Loftus
Clerks:
                         PRECINCT NO. 372
Polling Place: Residence, 2653 L St.
              Minnie L. Gainder
Inspector:
               Lillian D. Works, Gertrude Klepper
Judges:
             Jennie Brakenhoff, Elsie Utley, Pearl Toyn
Clerks:
                         PRECINCT NO. 373
Polling Place: Residence, 2156 Ocean View Blvd.
               Ella M. Parnell
Inspector:
Judges:
               Jeannette Jones, Helen Sewell
Clerks:
               Grace E. Anderson, Willie M. Roberson, Lewis L. Hilles
                         PRECINCT NO. 374
Polling Place: Methodist Hall; 2227 Harrison Ave.
Inspector:
               Ruth Lane
               Rose I. Young, Mildred Vinblad
Judges:
               Linna B. Hawman, Mary Gutmann, Ella M. McCassey
Clerks:
                         PRECINCT NO. 375
Polling Place: Residence, 2140 Kearney Ave.
               Nellie H. Clower
Inspector:
               Laura E. Birchfield, Mary Ann Botts
Judges:
Clerks:
              Bertha E. Hastings, Constance Todal, Grace L. Mentz
                         PRECINCT NO. 376
Polling Place: Residence, 2053 Harrison Ave.
Inspector:
               Mary Rossi
Judges:
               Ellen Marron, Ema De Oliviera
               Marguerite Osborn, Elizabeth E. Merwin, Thelma Castro
Clerks:
                         PRECINCT NO. 377
Polling Place: Residence, 1979 Julian Ave.
               Julius P. Hauser
Inspector:
               Lulu M. Hauser, Nellie M. Hidden
Judges:
Clerks:
               Edith A. Sawtelle, Lila M. Gartner, Mildred Lowe
                         PRECINCT NO. 378
Polling Place: Plumbing Office, 1755 Kearney Ave.
               Agnes H. Johnstone
Inspector:
Judges:
               May Hadley, Emma N. Crane
               Alice Christiansen, Jewell Wofford, Bernice Adams
Clerks:
                         PRECINCT NO. 379
Polling Place: Neighborhood House, 1809 National Ave.
               Merton M. Comstock
Inspector:
               Flora J. Walker, Guadalupe O. Evers
Judges:
               Jessie H. Van Antwerp, Adele M. Comstock, Dodothy E. McGoffin
Clerks:
                         PRECINCT NO. 380
Polling Place: Residence, 2011 Logan Ave.
               Olive L. Crawford
Inspector:
               Minnie M. Gill, Annie S. Teachout
Judges:
               Jennie T. Prout, Ethel M. Holmes, Charlotte Martini
Clerks:
                         PRECINCT NO. 381
Polling Place: Residence, 2322 Newton Ave.
               Mintie Bowman
Inspector:
               Sophie Babcock, George F. Lewis
Judges:
               Effie Buss, Sherman Babcock, Dorothy Rust
Clerks:
                         PRECINCT NO. 382
Polling Place: Residence, 2245 Kearney Ave.
               Jessie Jett
Inspector:
               Catherine Hume, Clara K. Rohlfs
Judges:
               Hattie Munger, Katharina Pohle, Germaine Challet
Clerks:
                         PRECINCT NO. 383
Polling Place: Residence, 2679 Newton Ave.
               Mabel Lewinson
Inspector:
               Katharine L. McDowell, Emma I. Stenzel
Judges:
               Nettie McBrides, Dorothy Witcher, Madie Faulkner
Clerks:
                         PRECINCT NO. 384
Polling Place: Residence, 2825 Boston Ave.
Inspector:
               Willella W. Waite
               Lois L. Humason, Florence E. Murphy
Judges:
               Ellen Bossard, Ella E. Johnson, Edgar A. White
Clerks:
                         PRECINCT NO. 385
Polling Place: Residence, 3086 Main St.
               Rebecca E. Dolson
Inspector:
               Ina M. Manns, Minnie E. Fay
Judges:
```

Clerks: Edna A. Schriefer, Mabel L. Carr, Bernice L. Williams

PRECINCT NO. 386
Polling Place: Residence, 2968 Logan Ave.

Inspector: Delle Wessler
Judges: Sheila F Wol

Judges: Sheila F. Wolfe, Elizabeth Stevens

Clerks: Loraine Hotaling, Gladys M. Smith, May M. Peterson

PRECINCT NO. 387

Polling Place: Store Building, 3047 National Ave.

Inspector: Floy F. Fulton

Judges: Candace A. Wood, Ona D. Herdel

Clerks: Gertrude Milligan, Mary E. Weaver, Ruth E. Walker PRECINCT NO. 388

Polling Place: Store Building, 3133 Ocean View Blvd.

Inspector: Bebe Banks

Judges: Ellen Brooks, Sarah J. McPherson

Clerks: Anna Silvia Newman, Emma B. Gavin, Maud Garrison

```
PRECINCT NO. 389
Polling Place: Residence, 2958 Ocean View Blvd.
Inspector:
                Douglas T. Forbes
Judges:
                Ruby Jones, Bernice J. Warlick
Clerks:
                Cora M. Powell, Hester Hatcher, Mandy Forgey
                          PRECINCT NO. 390
Polling Place: Residence, 2828 Webster Ave.
Inspector:
                May S. Black
Judges:
                Nancy Jones, Helen L. Jensen
Clerks:
                Viva Wickliffe, I. Helen Brown, Ruth Davis
                          PRECINCT No. 391
Polling Place: Residence, 2921 L St.
Inspector:
                Katherine A. Tucker
Judges:
                Carmella Cesena, William G. Tucker
Clerks:
                Hazel Movida, Ida Del Vecchio, Sarah L. Cloud
                          PRECINCT NO. 392
Polling Place: Residence, 202 29th St.
Inspector:
                Lena Krone
                Inez H. Shaw, Jessie Bussey
Judges:
Clerks:
                Stella Maguire, Mary D. Harper, Margaret J. Nash
                           PRECINCT No. 393
Polling Place: Inwood Methodist Church Sunday School Room, 3094 L St.
Inspector:
                Maud C. Penick
Judges:
                Edith Naiman, Ethel Pratt
                Charles W. Baecht, Jennie Hill, Minnie Wiggins PRECINCT NO. 394
Clerks:
Polling Place: Residence, 3234 J St.
Inspector:
                Irene Boyle
Judges:
                Florence Burke, Josephine Flower
                Lillian Giesing, Emilia Linthwaite, Florence Bennis
Clerks:
                          PRECINCT NO. 395
Polling Place: Residence, 3185 Webster Ave.
               Anna E. Donohue
Rosa L. Baker, Rosa Little
Inspector:
Judges:
Clerks:
                Lucille H. Brown, Margaret Donohue, Mildred Luevano
                          PRECINCT No. 396
Polling Place: Residence, 230 No. Francis St.
Inspector:
                Leona N. Rimbach
                Joseph C. Karner, Marguerite Barnes
Judges:
Clerks:
                Alta O. Lawson, Lillian E. Wilson, Bessie V. Hickey
                          PRECINCT NO. 397
Polling Place: Residence, 328 So. Francis St.
Inspector:
                Winifred Gunion
Judges:
                Joseph E. McClard, Edith A. Knowles
Clerks:
                Mabel Roberts, Zella Kennedy, Josephine Crandall
                          PRECINCT NO. 398
Polling Place: Residence, 264 Southlook Ave.
Inspector:
                Mae B. Heck
                Alonzo Kratz, Lenna M. Jones
Judges:
               Elizabeth Gardner, Surena A. Johnson, Mabel M. Leaf
Clerks:
                          PRECINCT NO. 399
Polling Place: Calvary Presbyterian Church, 39th & Franklin Ave.
Inspector:
                Lawrence E. Woolsey
Judges:
                Emma T. Johnson, Marguerite W. Parsons
Clerks:
                Mary Blackburn, Eva M. Newell, Lillian M. King
                          PRECINCT NO. 400
Polling Place: Residence, 3884 Florence St.
Inspector:
                Jeanie C. MacDonald
Judges:
                Nellie E. Perry, Dorothy Matlock
Clerks:
                Eleanor M. Wilkinson, Lucille Novotny, Leila Cunningham
                          PRECINCT NO. 401
Polling Place: Residence, 530 Jewell Dr. Inspector: Esther M. Clarke
Judges:
                Catharine R. Murawski, Marguerite M. Mullins
Clerks:
                May A. Parker, Rose B. Elfers, Lucy McElroy
                          PRECINCT NO. 402
Polling Place: Garage, 3210 Logan Ave.
Inspector:
                Helen Skinner
Judges:
                Alice F. Craik, Lynn W. Barker
Clerks:
                Ina V. Curran, Sue J. Goodin, Lela A. Martin
                          PRECINCT NO. 403
Polling Place: Residence, 3476 Filbert St. (rear)
               Frank Cunningham
Inspector:
Judges:
               Myrtle B. Henry, Beatrice E. Thompson
               Elsie E. Settle, Louise E. Roberts, Ruth J. B. Fillinghame PRECINCT No. 404
Clerks:
Polling Place: Residence, 3738 Newton Ave.
Inspector:
               Emma J. Hubbard
               Bertha C. Zinn, Agnes L. Newport
Judges:
               Nellie M. English, Dollye D. McCormick, Golda Stilwell
PRECINCT NO. 405
Clerks:
Polling Place: Club House, 1728 So. 39th St.
Inspector:
               Marie Anderson
Judges:
                Anna E. Mattoon, Grace M. Ford
Clerks:
               Lura L. Hill, Ida M. Whelan, Anna M. Cox
                          PRECINCT NO. 406
Polling Place: Store Bldg. 3587 Main St. Inspector: Frederick C. Van Pelt
Judges:
               Lula Rea Hyatt, Hattie M. Emes
Clerks:
              Lena Simmerman, Blanch Alnes, Grace H. Van Pelt
                          PRECINCT NO. 407
Polling Place: Balboa School House, Epsilon & 40th St.
Inspector:
               Helen Jennings
Judges:
               Aurelia B. Cooper, Andrea Moore
Clerks:
               Agnes M. Roberts, Minnie L. McAlexander, Betty A. Riley
                          PRECINCT NO. 408
Polling Place: Garage, 4236 Los Pinos St.
Inspector:
               Henrietta Birkel
```

Irene Browning, Thomas P. Nichols

Mabel Eastlick, Jessie Robinett, Anna Lee Harman

Judges:

Clerks:

PRECINCT NO. 409

Polling Place: Office, 701 Raven St.

Inspector:

S. Alice Madden

Judges: Helen B. Cox, Ione B. Strader

Melissa Mellinger, Genevieve M. Ellison, Erna P. Walker Clerks:

PRECINCT NO. 410

Polling Place: Ocean View Club House, Oceanview & Fairmount Ave.

Inspector: Mary A. Noble

Charles Weber, Henry Bennett Judges:

Clerks: Georgiana Ratliff, Grace L. Dye, Clara Eickenbush

PRECINCT NO. 411

Polling Place: Residence, 5314 Churchward St.

Inspector: Bessie Traver

Alice M. Winchester, Alice Applewhite Judges:

Edwin S. Ward, Ferna F. Fishell, Rose Townsley Clerks:

PRECINCT NO. 412 Polling Place: Residence, 1842 Klauber Ave.

Gladys I. Moore Inspector:

Agnes C. Larkins, Estella D. Hunter Judges:

Mabel V. Schwartzkopf, Ethel W. Hendricks, Ethyle Maloney Clerks:

PRECINCT NO. 413 Polling Place: Store, 6389 Imperial Ave.

Ruth Gillespie Inspector:

Louise A. Stannard, Stella Rafalovich Judges:

Clerks: Helen Schiller, Gladys A. Conklin, Florence Nelson

PRECINCT NO. 414 Polling Place: Residence, 6830 Akins St.

Inspector:

Nettie C. Evans Milton M. Mason, Dalphne F. Squires Judges: Mary Alice Rowe, Jewell Rowe, Minto Wise Clerks:

BE IT FURTHER RESOLVED that the City Clerk is hereby directed to publish a notice stating the time of said election, the numbers of the respective election precincts, the polling place designated for each of said precincts, and the names of the election officers appointed for each thereof, once a day for seven (7) days in The San Diego Union, the official newspaper of said City. Said City Clerk is also directed to mail sample ballots and polling place cards, as provided in Section 3711 of the Election Code of the State of California.

Approved as to form by H. B. DANIEL Passed and adopted by the said Council of the said City of San Diego, California, this 4th day of October, 1940, by the following vote, to-wit: YEAS - Councilmen: Simpson, Weggenman, Housh, Fish, Knox, Flowers and Mayor Benbough

NAYS - Councilmen: None ABSENT-Councilmen: None

(SEAL)

ATTEST: P. J. BENBOUGH Mayor of the City of San Diego, California FRED W. SICK

City Clerk of the City of San Diego, California By AUGUST M. WADSTROM,

Deputy

I HEREBY CERTIFY that the above and foregoing resolution was passed by the Council of the said City of San Diego, at the time and by the vote, above stated.

(SEAL)

FRED W. SICK City Clerk of the City of San Diego, California By AUGUST M. WADSTROM,

Deputy

RESOLUTION NO. 72372

THAT WHEREAS, The City of San Diego on or about November 14, 1939, leased from E. Leslie Pickering in her individual capacity and as administratrix of the estate of Ernest Pickering, deceased, all the real and personal property known as Mission Beach Amusement Center, and secured through said lease an option to purchase the lease on said amusement center, together with certain personal property therein and thereon located, for the sum of \$10,000.00, and said sum was made available in the 1940-41 budget; and WHEREAS, in accordance with said lease and option to purchase a Bill of Sale has

been delivered to the City for acceptance and recordation; NOW, THEREFORE,

BE IT RESOLVED By the Council of The City of San Diego, as follows: That said conveyance be, and the same is hereby accepted, and the City Clerk is hereby instructed to file said Bill of Sale for record in the office of the County Recorder of San Diego County, California.

Presented by F. M. LOCKWOOD

Approved as to form by D. L. AULT Passed and adopted by the said Council of the said City of San Diego, California, this 4th day of October, 1940, by the following vote, to-wit:

YEAS - Councilmen: Simpson, Weggenman, Housh, Fish, Knox, Flowers and Mayor Benbough

NAYS - Councilmen: None ABSENT-Councilmen: None

(SEAL)

(SEAL)

ATTEST: P. J. BENBOUGH Mayor of the City of San Diego, California FRED W. SICK

City Clerk of the City of San Diego, California By AUGUST M. WADSTROM,

Deputy I HEREBY CERTIFY that the above and foregoing resolution was passed by the Council

of the said City of San Diego, at the time and by the vote, above stated. · FRED W. SICK

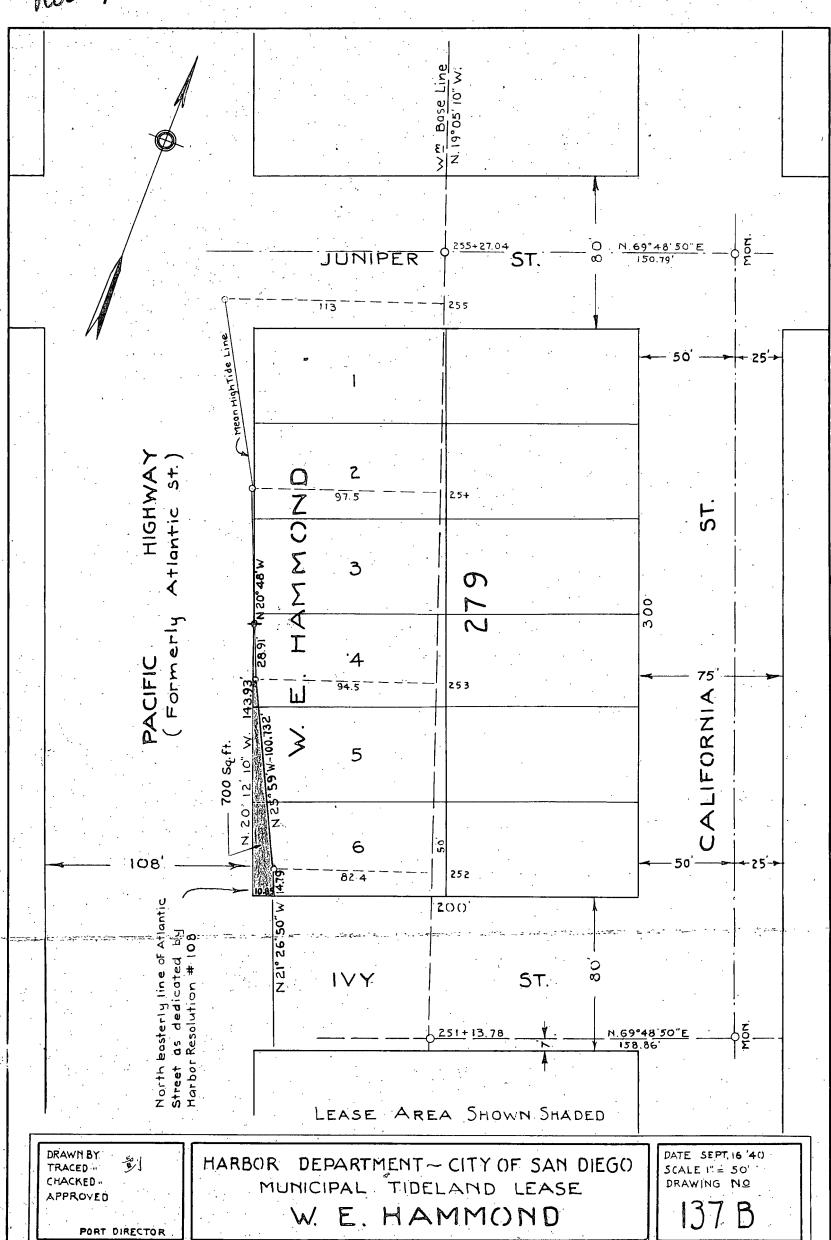
City Clerk of the City of San Diego, California By AUGUST M. WADSTROM,


Deputy

RESOLUTION NO. 72373

BE IT RESOLVED by the Council of the City of San Diego, as follows: The claim of Wayne W. Dailard against the City of San Diego, filed in the office of the City Auditor and Comptroller on August 22, 1940, in the amount of \$163.71; said amount claimed to be due on account of monies advanced on behalf and for the benefit of the City of San Diego, be and said claim is hereby denied.

Reo 12377





RESOLUTION NO. 72374

BE IT RESOLVED by the Council of the City of San Diego, as follows: The amendment to claim of Louis Simponis, Federal Hotel, filed in the office of the City Auditor and Comptroller on September 10, 1940, claiming an additional amount in the sum of \$475.00 to the original claim rejected by Resolution No. 72022, be and said amendment to claim is hereby denied.

RESOLUTION NO. 72375

BE IT RESOLVED by the Council of the City of San Diego, as follows: The claim of Harry J. L. Atwood, c/o William J. Clark, Attorney at law, 317 W. Main St., Alhambra, California, filed in the office of the City Clerk on September 19, 1940 under Document No. 323123, against the City of San Diego in the sum of \$10,000 claimed to be due on account of injuries received when driving off "blind" end of Date Street, be and said claim is hereby denied.

RESOLUTION NO. 72376

BE IT RESOLVED by the Council of the City of San Diego, as follows: That the action of Councilman Albert E. Flowers in going to Salt Lake City at the direction of the Mayor, for a conference with the City Manager, be and the same is hereby ratified, confirmed and approved.

BE IT FURTHER RESOLVED, that Councilman Flowers be reimbursed for the expenses

incurred on said trip out of the Council's Travel Fund.

RESOLUTION NO. 72377

WHEREAS, the Harbor Commission of The City of San Diego, pursuant to the powers vested in said Commission by Section 54 of the Charter of said City, is about to enter into a lease of certain portions of the tidelands with W. E. HAMMOND. for a period of years commencing on the 1st day of October, 1940, and extending to the 30th day of September, 1990, upon the terms and conditions contained in the form of lease, copy of which is hereto at-

tached and made a part of this resolution; NOW, THEREFORE,

BE IT RESOLVED By the Council of The City of San Diego, as follows: That said lease, copy of which is hereto attached, between the Harbor Commission

and W. E. Hammond, be, and the same is hereby in all respects ratified, confirmed and ap-

BE IT FURTHER RESOLVED, that the City Clerk be, and he is hereby directed to cause certified copies of this resolution, omitting therefrom the form of lease, to be attached to the original and duplicate original of said lease.

Approved as to form by D. L. AULT

LEASE

THIS INDENTURE OF LEASE, made and entered into this ____day of ___ , 1940, by and between THE CITY OF SAN DIEGO, a municipal corporation in the County of San Diego, State of California, acting by and through the Harbor Commission of said City, as Lessor, hereinafter sometimes called the City, and W. E. HAMMOND, as Lessee, WITNESSETH:

That the City, lessor as aforesaid, does by these presents demise and let unto the lessee, upon the terms and conditions, and for the purposes and uses hereinafter recited, and the lessee hereby hires and accepts from the City, upon the terms and conditions and for the uses and purposes hereinafter recited, all those lands bordering and extending into the Bay of San Diego, and being a portion of those lands conveyed to The City of San Diego by the State of California under the provisions of that certain Act of the Legislature, entitled, "An Act conveying certain tidelands and lands lying under inland navigable water situated in the Bay of San Diego to the city of San Diego, in furtherance of navigation and commerce and the fisheries, and providing for the government, management and control thereof," approved on the first day of May, 1911, and as subsequently amended, more particularly described as follows, to-wit:

Beginning at the intersection of the northwesterly line of Ivy Street with the Mean High Tide Line of the Bay of San Diego, as said Mean High Tide Line was established by that certain Superior Court Action numbered 35473; thence southwesterly along the south-westerly prolongation of the northwesterly line of Ivy Street to the northeasterly line of Pacific Highway (formerly Atlantic Street, and dedicated by The City of San Diego by Harbor Department Resolution No. 108); thence northwesterly along the northeasterly line of Pacific Highway to the said Mean High Tide Line of the Bay of San Diego; thence southeasterly following along the Mean High Tide Line to the apoint or place of beginning, containing 700

square feet of tideland area.

The lands hereinabove described being shown on the map or plat attached hereto, marked Exhibit "A", and made a part of this lease.

TO HAVE AND TO HOLD the said premises and each and every part thereof unto the said lessee for the period of fifty (50) years beginning on the _____ day of _____, 1940, ar , 1940, and ending on the 1990, unless sooner terminated as herein provided, at the following rental:

The sum of three cents (3ϕ) per square foot per year. All rentals hereunder shall be due and payable monthly in advance upon the first

day of each and every month during the term of this lease.

Neither the whole, nor any part of this lease shall be assignable or transferable nor shall the lessee have the right to sublet the leased premises, or any part thereof, without the consent of the Harbor Commission, evidenced by resolution duly and regularly

passed and adopted.

The Council of said City and the Harbor Commission of said City and the people of said City hereby reserve the right and privilege to annul, change or modify this lease in such manner as may seem proper, upon the payment to said lessee of reasonable compensation for damages occasioned by said annulment, change or modification. The reasonable compensation herein provided to be paid to the lessee shall be based upon and limited to compensation for the actual value of such buildings, structures and physical improvements placed upon the demised premises by the lessee as are required, authorized or permitted under the terms of this lease, and shall not be held to include compensation to said lessee for any damage to, interference with, or loss of business or franchise occasioned by any such annulment, change or modification.

In addition to the foregoing provisions, it is hereby agreed by the parties to this lease that the same is granted and accepted upon the further terms and conditions here

inafter provided, to-wit:

(1) That the demised premises shall be used only for such purposes and uses as are permitted by law upon Lots 4, 5 and 6, in block 279, Middletown, which said lots adjoin the premises hereby leased.

(2) That all plans for buildings and improvements to be erected or placed upon said leased premises shall comply with all the ordinances of The City of San Diego, and shall be subject to the approval of the Harbor Commission and Planning Commission of said City.

(3) That upon the expiration of the term of this lease, or upon the sooner termination thereof, as herein provided, said lessee shall have the right and shall be required to remove from said premises such buildings, structures, appliances and appurtenances as may have been constructed by said lessee on said premises.

(4) At no time during the life of this lease shall The City of San Diego be required to make any improvements on or for the benefit of the said leased lands hereinabove

described.

(5) That said City reserves the right to make such improvements for the development of the facilities of the Bay of San Diego for the purpose of navigation and commerce and the fisheries, at such time and in such manner as may be provided in any general plan of harbor improvement adopted by the Council of said City, or by the Harbor Commission of said City, and that the lessee will remove any structures or buildings placed or erected on said demised premises by the said lessee as shall interfere with carrying out the adopted harbor plan in any way whatsoever, at his own cost and expense, and without any claim or right to damages or compensation therefor; provided, only, that said lessee shall not be disturbed in the possession and use of said premises to any greater degree than is necessary in the carrying out and completion of said general plant of improvement.

(6) In the event the lessee shall fail to fulfill in any manner the uses and purposes for which the said premises are leased as above set forth, or shall fail or refuse to perform any of the obligations by him under this lease undertaken, and shall persist in any such failure or refusal for a period of thirty (30) days after receiving notice from the lessor requiring him to comply with the provisions of this lease in any and all respects wherein the lessee may be in default, then and in that event this lease shall terminate, and said lessee shall have no further rights hereunder, and said lessee shall thereupon forthwith remove from said premises and shall have no further right or claim thereto, and that the said City shall immediately thereupon, without recourse to the courts, have the right to take possession of said premises, and said lessee shall forfeit all rights and claims thereto and thereunder; and said lessee, in accepting this lease, hereby acknowledges the right of said City to take possession of said premises immediately upon the neglect or refusal of said lessee to comply with the terms and conditions hereinbefore mentioned.

(7) Reference is hereby made to all laws as now existing, and as hereafter amended or enacted, applicable to the leasing of tidelands by The City of San Diego, and by such reference all restrictions or conditions imposed or reservations made thereby are made a part of this lease, with like effect as though the same were expressly set forth herein.

IN WITNESS WHEREOF, a majority of the members of the Harbor Commission of The City of San Diego have hereunto subscribed their names as and for the act of said City, and the said Lessee has hereunto subscribed his name, the day and year first hereinabove written.

Passed and adopted by the said Council of the said City of San Diego, California, this 4th day of October, 1940, by the following vote, to-wit: YEAS - Councilmen: Simpson, Weggenman, Housh, Fish, Knox, Flowers and Mayor Benbough

NAYS - Councilmen: None

ABSENT-Councilmen: None

(SEAL)

ATTEST: P. J. BENBOUGH
Mayor of the City of San Diego, California
FRED W. SICK
City Clerk of the City of San Diego, California

By AUGUST M. WADSTROM,
Deputy
I HEREBY CERTIFY that the above and foregoing resolution was passed by the Council
of the said City of San Diego, at the time and by the vote, above stated.

(SEAL)

FRED W. SICK
City Clerk of the City of San Diego, California
By AUGUST M. WADSTROM,

Deputy

RESOLUTION NO. 72378

BE IT RESOLVED by the Council of the City of San Diego, as follows:
That the bills in the sum of \$835.15 incurred in connection with the entertainment of the delegates attending the California League of Cities annual conference, held in San Diego September 16th to 19th, 1940, as approved by the Advertising Control Committee and the City Manager, be and the said bills are hereby approved for payment; and
BE IT FURTHER RESOLVED that requisitions be and they are hereby authorized to be drawn against the allocation set up for said purpose in the Advertising and Publicty Fund of the City of San Diego in the budget for the fiscal year 1940-41 for said amount.

RESOLUTION NO. 72379
WHEREAS, the annual conference of the League of California Cities is being held at San Diego September 16th to 19th, inclusive, and The City of San Diego, the Mayor and City Council are acting as hosts to the representatives and officials of California cities attending said conference; NOW, THEREFORE,

BE IT RESOLVED By the Council of The City of San Diego, as follows:

That the Council does hereby find and declare that the providing of suitable entertainment by The City of San Diego and the payment of the expense thereof by The City of San Diego for said representatives and officials are advantageous to the City in promoting its interests.

BE IT FURTHER RESOLVED that the Mayor of the City be, and he is hereby authorized to incur expense and expend not to exceed the sum of TWELVE HUNDRED FORTY ONE and 57/100 Dollars in and about such entertainment, and that the expense so incurred by the Mayor shall be payable out of the Advertising and Publicity Fund of The City of San Diego created by

Ordinance No. 1456 (New Series), in the manner in said ordinance provided.

Approved as to form by D. L. AULT

Passed and adopted by the said Council of the said City of San Diego, California, this 4th day of October, 1940, by the following vote, to-wit:

YEAS - Councilmen: Simpson, Weggenman, Housh, Fish, Knox, Flowers and Mayor Benbough

NAYS - Councilmen: None

ABSENT-Councilmen: None

(SEAL)

ATTEST: P. J. BENBOUGH Mayor of the City of San Diego, California FRED W. SICK

City Clerk of the City of San Diego, California By AUGUST M. WADSTROM,

I HEREBY CERTIFY that the above and foregoing resolution was passed by the Council of the said City of San Diego, at the time and by the vote, above stated.

(SEAL)

FRED W. SICK City Clerk of the City of San Diego, California
By AUGUST M. WADSTROM,

Deputy

RESOLUTION NO. 72380
BE IT RESOLVED by the Council of the City of San Diego, as follows:
That the bill submitted by the San Diego Chamber of Commerce in the sum of \$680.17, covering expense incurred for advertising the city of San Diego by entertaining Naval Officials and State Officials, as approved by the Advertising Control Committee and City Manager under date of October 2nd, 1940, be and the said bill is hereby approved for payment; and

BE IT FURTHER RESOLVED that a requisition be and it is hereby authorized to be drawn on the allocation setup for this purpose in the Advertising and Publicity Fund of the

City of San Diego for the fiscal year 1940-41.

RESOLUTION NO. 72381

BE IT RESOLVED by the Council of the City of San Diego, as follows: That the bill submitted by A. W. Daniels, Regatta Chairman of San Diego Yacht Club, in the sum of \$200.00 for expenses incurred in advertising the City of San Diego during the 1940 Star Class World's Championship held in San Diego, August 18th to 25th, be and the said bill is hereby approved for payment, as approved by the Advertising Control Committee and City Manager under date of October 2nd, 1940; and

BE IT FURTHER RESOLVED that a requisition be and it is hereby authorized to be drawn on the News Paper allocation of the Advertising and Publicity Fund of the City of

San Diego for 1940-41 for said amount.

RESOLUTION NO. 72382

BE IT RESOLVED by the Council of the City of San Diego, as follows: The Board of Supervisors of San Diego be and they are hereby urged to reconsider their action regarding the proposed partial lighting of the Civic Center Administration Building, in view of the favorable comment from residents and visitors to the city during previous lightings of the building.

I HEREBY CERTIFY that the above and foregoing is a full, true and correct copy of Resolutions Nos. 72369 to 72382 inclusive of the Resolutions of the City of San Diego, California, as passed and adopted by the Council of said City on the 4th day of October, 1940. FRED W. SICK

City Clerk of the City of San Diego, California

Helen m. Willia

RESOLUTION NO. 72383 Logan Avenue Lighting District No. 1

BE IT RESOLVED, by the Council of the City of San Diego, as follows: That the proposed assessment of the total amount of the costs and expenses of the work or improvement of furnishing electric current for the lighting of LOGAN AVENUE, between the northwesterly line of Evans Street and the easterly line of 26th Street; and 26th STREET, between the westerly prolongation of the southerly line of Marcy Avenue and the northerly line of National Avenue, in the City of San Diego, California, made and filed with the Clerk of said Council by the City Engineer of said City of San Diego, and which said proposed assessment is contained in the document entitled, Engineer's Report and Assessment for Logan Avenue Lighting District No. 1", filed in the office of said City Clerk

September 7, 1940, be, and the same is hereby confirmed. BE IT FURTHER RESOLVED, that the report of said City Engineer, heretofore made and filed with the Clerk of said Council, being contained in said document hereinabove

referred to, be, and the same is hereby adopted as a whole.

RESOLUTION NO. 72384

BE IT RESOLVED by the Council of the City of San Diego, as follows: The appeal of Margaret S. Root, filed in the office of the City Clerk October 4, 1940, under Document No. 323466, the appeal of Mary Madsen, et al, filed in the office of the City Clerk October 7, 1940, under Document No. 323489, from the City Engineer's Assessment No. 1708, made to cover the costs and expenses of the work done upon the Alley in Block 152 University Heights, in said City, under Resolution of Intention No. 71109, adopted by the Council on April 2, 1940, be and the said appeals, and all other appeals, be and they are hereby overruled and denied;

And the City Engineer's said Assessment No. 1708 is hereby confirmed and approved, and the City Engineer of said City is hereby authorized and directed to attach his warrant thereto and record and issue the same in the manner and form provided by law. Said warrant

shall bear date of this order.

RESOLUTION NO. 72385

BE IT RESOLVED by the Council of the City of San Diego, as follows:
The appeal of Eleanore A. Lutjens, filed in the office of the City Clerk October 7, 1940, under Document No. 323488, from the City Engineer's Assessment No. 1709, made to cover the costs and expenses of the work done upon Alley in Block 6 Wilshire Place, in said City, under Resolution of Intention No. 71252, adopted by the Council on April 23, 1940,

be, and the said appeal, and all other appeals, be and they are hereby overruled and denied; And the City Engineer's said Assessment No. 1709 is hereby confirmed and approved, and the City Engineer of said City is hereby authorized and directed to attach his warrant thereto and record and issue the same in the manner and form provided by law. Said warrant shall bear date of this order.

RESOLUTION NO. 72386

BE IT RESOLVED, by the Council of the City of San Diego, as follows: This body does hereby approve the efforts being made by the South of Broadway Property Owners' and Business Men's Association to bring about and encourage the improvement of business and residential buildings in the area south of Broadway by conducting a campaign wherein honorary certificates are to be issued to owners making notable property improvements; and be it further

RESOLVED, that the Mayor and the City Clerk are hereby authorized to sign and place the seal of the City of San Diego upon a proper form of certificate, approved by the

City Attorney.

RESOLUTION NO. 72387

BE IT RESOLVED by the Council of the City of San Diego, as follows: Permission is hereby granted to Fred L. Burr, 3678 Mountain View Drive, to erect an additional bedroom onto the residence at 4770 E. Mountain View Drive, on the East 62-1/2 feet of the North 17 feet of Lot 15 and the East 62-1/2 feet of Lot 16 Block 22 Normal Heights, not closer to the property line on Cherokee Avenue than 14 feet 8 inches.

The provisions of Setback Ordinance No. 12321 be and they are hereby suspended on

the property mentioned above.

RESOLUTION NO. 72388

BE IT RESOLVED by the Council of the City of San Diego, as follows: Permission is hereby granted to Clyde W. Weaver, 3219 Herman Avenue, to erect a single garage 55 feet back from the front line of the north 41 feet of Lot 22 Granada Tract, with a side yard of 1 foot, a rear yard of 40 feet and with a lot coverage of 50 per cent. Veriance to the restrictions of Section 8a of Ordinance No. 8924, as amended, be and it is hereby granted on the property mentioned above.

RESOLUTION NO. 72389

BE IT RESOLVED by the Council of the City of San Diego, as follows:
The recommendation of the Acting Chief of Police and the City Manager on the
petition of Mrs. J. Esguerra, 630 Market Street, that the pool hall license be denied, and only that portion of license permitting sale of cigars and tobacco at that address be granted, be and said recommendation is hereby adopted.

R E S O L U T I O N NO. 72390

BE IT RESOLVED by the Council of the City of San Diego, as follows:

The petion of Lions Club of North Park, by O. H. Stevenson, 3415 Olive Street, for free licenses, permits and free inspections for a carnival to be held at the Vasa Club House, 3094 El Cajon Boulevard, on November 7, 8, 9, 1940, be and it is hereby granted. The games, wheels and amusement devices shall comply with existing ordinances and

regulations. The carnival shall be safely maintained and operated, and all cloth and paper

decorations shall be flame-proofed.

R E S O L U T I O N NO. 72391 BE IT RESOLVED by the Council of the City of San Diego, as follows: Permission is hereby granted to L. R. Estep to grade Bowditch Place, for a distance of 125 feet from Cooper Street, at his own expense. The work is to be done to the established grade of the street, and in accordance

with a plan of the work to be done, which shall be submitted to the City Engineer for record!

RESOLUTION NO. 72392

BE IT RESOLVED by the Council of the City of San Diego, as follows: The City Attorney is hereby authorized and directed to prepare and present a resolution authorizing the expenditure of Fifty-two Hundred thirty-five dollars (\$5235.00) for the purchase of Lots 1 to 32, inc., and Lots 34 to 48, inc., Block 68 S.E. Abel's Sub., excepting portions of Lots 1, 2, 3, 4, 5 & 6 described in communication from the City Engineer, bearing Document No. 323492, together with a sum of ten and 50/100 dollars (\$10.50) for escrow fees. The funds are to be used for the purchase of land for a sewage treatment plant and are to be provided from "Outlay" (Sewer Outfall), General Appropriations, Public Works Fund, Series G-GB.

RESOLUTION NO. 72393

BE IT RESOLVED by the Council of the City of San Diego, as follows: The City Attorney is hereby authorized and directed to prepare a form of resolution authorizing the leasing to the United States Government of a portion of the east half of Pueblo Lot 1316, lying south of the Miramar Road, for a period of five years in the amount of \$1.00, and to prepare such a lease. Description of property is in accordance with sketch attached to communication from W. P. Upshur, Major General, U.S. Marine Corps, being Document No. 323357.

RESOLUTION NO. 72394

BE IT RESOLVED by the Council of the City of San Diego, as follows: The bill submitted by SAN DIEGO JUNIOR CHAMBER OF COMMERCE, in the sum of \$97.64 covering expenses incurred in connection with civic dinner and entertainment for U.S.Naval, Marine Corps, and Army officers and guests on August 12, 1940, as approved by the Advertising Control Committee, be and the said bill is hereby approved for payment; and

BE IT FURTHER RESOLVED that a requisition be and it is hereby authorized to be drawn on the allocation set up for the Junior Chamber of Commerce in the Advertising and Publicity Fund of the City of San Diego for the fiscal year 1940-41 for said amount.

```
RESOLUTION OF AWARD NO. 72395
```

Date Street

RESOLVED, that the Council of the City of San Diego, California, having in open session on the 1st day of October, 1940, opened, examined and publicly declared all sealed proposals or bids for the following work to be done and improvement to be made in said City to-wit:

All the street work and improvement described in Resolution of Intention No.71986 adopted by the Council on August 6, 1940, and on file in the office of the City Clerk of said City for the grading, paving and otherwise improving of DATE STREET, in the City of San Diego, California, within the limits and as particularly described in said Resolution of Intention.

For a particular description of the work reference is hereby made to said Resolution of Intention.

The costs and expenses of said work and improvement are to be assessed upon the district which is more particularly described in said Resolution of Intention.

The said Council determined that serial bonds extending over a period ending nine years from the second day of January next succeeding the fifteenth day of the next October following their date, bearing interest at the rate of six per cent. per annum, shall be issued to represent assessments of twenty-five dollars or more for the expenses of said work and improvement, as provided by the Improvement Act of 1911, and amendments thereto.

For further particulars, reference is hereby made to said Resolution of Intention Said Council hereby rejects all of said proposals or bids, except the next herein mentioned, and hereby awards the contract for said work or improvement to the lowest, regular responsible bidder, to-wit: To GRIFFITH COMPANY at the prices named in its bid, for said work, on file in the office of the Clerk of said City of San Diego, to-wit:

Excavation, per cubic yard,
Preparation of subgrade, per square foot,
Pavement, per square foot,
Curb, per lineal foot,
\$0.50
\$0.01
\$0.113

2" cast iron water main, with fittings, connections and appurtenances, as shown on the plans, laid, per

lineal foot, \$0.60

The City Clerk of said City is hereby directed to cause a notice of this award to be published twice in the San Diego Union, a daily newspaper published and circulated in said City, and hereby designated for that purpose by said Council.

Passed and adopted by the said Council of the said City of San Diego, California,

this 8th day of October, 1940, by the following vote, to-wit: YEAS - Councilmen: Simpsoh, Weggenman, Housh, Fish, Knox, Flowers and Mayor Benbough

NAYS - Councilmen: None ABSENT-Councilmen: None

(SEAL)

ATTEST: P. J. BENBOUGH
Mayor of the City of San Diego, California
FRED W. SICK
City Clerk of the City of San Diego, California

By AUGUST M. WADSTROM,
Deputy
I HEREBY CERTIFY that the above and foregoing resolution was passed by the Council

of the said City of San Diego, at the time and by the vote, above stated.

FRED W. SICK

(SEAL)

City Clerk of the City of San Diego

FRED W. SICK
City Clerk of the City of San Diego, California
By AUGUST M. WADSTROM,

Deputy

RESOLUTIONUOF AWARD NO. 72396
Roseville Lighting District No. 1

RESOLVED, that the Council of the City of San Diego, California, having in open session on the 1st day of October, 1940, opened, examined and publicly declared all sealed proposals or bids offered for doing the following work, to-wit:

The furnishing of electric current for the lighting of the ornamental street lights located on the following streets in the City of San Diego, California, to-wit:

VOLTAIRE STREET, between Clove Street and Plum Street; WHITTIER STREET, between Clove Street and Locust Street; XENOPHON STREET, between Clove Street and Willow Street; YONGE STREET, between Clove Street and Willow Street; EDITH LANE, for its entire length; PLUM STREET, between Voltaire Street and Yonge Street; and WILLOW STREET, between Voltaire

Street and Whittier Street.

Such furnishing of electric energy shall be for a period of one year from and

including October 15, 1940, to and including October 14, 1941.

All of said work shall be done strictly in accordance with the plans and specifications contained in the report of the City Engineer of said City, being document entitled, "Engineer's Report and Assessment for Roseville Lighting District No. 1," filed July 22, 1940, in the office of the City Clerk of said City.

Said Council hereby rejects all of said proposals or bids, except the next herein mentioned, and hereby awards the contract for said work to the lowest reponsible bidder, to-wit: To: SAN DIEGO GAS & ELECTRIC COMPANY, at the prices specified in its bid for said work, on file in the office of the Clerk of said City of San Diego, to-wit: TWO HUNDRED THIRTY-ONE DOLLARS (\$231.00).

And said Council does hereby require and fix the sum of FIFTY-EIGHT DOLLARS (\$58.00) as the penal sum of the undertaking to be given for the faithful performance of

The Clerk of said City of San Diego is hereby directed to serve written notice upon the said SAN DIEGO GAS & ELECTRIC COMPANY, the bidder depositing the said lowest responsible bid, that the contract has been awarded to said bidder, for the doing of said work.

AND BE IT FURTHER RESOLVED, that a majority of the members of the Council of said City of San Diego be, and they are, authorized and directed to enter into said contract with said SAN DIEGO GAS & ELECTRIC COMPANY on behalf of said City of San Diego.

Passed and adopted by the said Council of the said City of San Diego, California, this 8th day of October, 1940, by the following vote, to-wit:

YEAS - Councilmen: Simpson, Weggenman, Housh, Fish, Knox, Flowers and Mayor Benbough NAYS - Councilmen: None

NAYS - Councilmen: None ABSENT-Councilmen: None

(SEAL)

ATTEST: P. J. BENBOUGH
Mayor of the City of San Diego, California
FRED W. SICK

City Clerk of the City of San Diego, California
By AUGUST M. WADSTROM,

Deputy

I HEREBY CERTIFY that the above and foregoing resolution was passed by the Council of the said City of San Diego, at the time and by the vote, above stated.

(SEAL)

FRED W. SICK
City Clerk of the City of San Diego, California
By AUGUST M. WADSTROM,
Deputy

RESOLUTION NO. 72397 Polk Avenue

BE IT RESOLVED by the Council of the City of San Diego, as follows:
That the plans, drawings, typical cross-sections, profiles and specifications for
the grading, paving and otherwise improving of POLK AVENUE, between the westerly line of
Arizona Street and the easterly line of Louisiana Street, in said City, as prepared by the
City Engineer of The City of San Diego and filed in the office of the City Clerk of said
City on September 23, 1940, under Document No. 323220, be, and the same are hereby approved
and adopted as the official plans, drawings, typical cross-sections, profiles and specifications for said work and improvement.

BE IT FURTHER RESOLVED, that that certain Plat No. 1818, showing the exterior boundaries of the district to be included in the assessment for the work and improvement upon the said street hereinabove mentioned, be, and the same is hereby approved; and the City Clerk of said City is hereby directed to file said plat in the office of the City

Engineer of said City.

RESOLUTION OF INTENTION NO. 72398 Polk Avenue

RESOLVED, that it is the intention of the Council of The City of San Diego, California, to order the following work to be done and improvement to be made in said City, to-wit:

That portions of POLK AVENUE, in said City, between the westerly line of Arizona Street and the easterly line of Louisiana Street, be graded, and the subgrade prepared and paved with a one and one-half inch asphalt concrete wearing surface laid upon a two and one-half inch asphalt concrete base; and that Portland cement concrete curb and Portland cement concrete sidewalk be constructed therein.

That the said work hereinabove described on POLK AVENUE, between the westerly line of Texas Street and the easterly line of Louisiana Street, shall be done to the modified grade shown and indicated upon the plans and profiles on file in the office of the City Clerk of said City, and hereinafter referred to; and reference is hereby made to said plans and profiles for the description of the grade at which the work is to be done.

All of the said work hereinbefore generally described shall be constructed in the manner, at the locations, within the limits, of the materials, and of the dimensions as shown upon and in accordance with the plans, profiles, drawings, typical cross-sections and specifications therefor contained in Document No. 323220, on file in the office of the City Clerk of said City, and copies of which are on file in the office of the City Engineer of said City, and by this reference thereto all said plans, profiles, drawings, typical cross-sections and specifications are made a part hereof.

The said Council hereby determines and declares that serial bonds shall be issued to represent each assessment of twenty-five dollars or more remaining unpaid after the full expiration of thirty days from the date of the warrant, to represent the expenses of said work and improvement. Said serial bonds shall extend over a period ending nine years from the second day of January next succeeding the fifteenth day of the next October following their date, and an even annual proportion of the principal sum thereof shall be payable by coupon on the second day of January every year after the fifteenth day of the next October following their date until the whole is paid. Said bonds shall bear interest at the rate of six per cent per annum, interest payable semi-annually by coupon, on all sums unpaid until the whole of said principal and interest are paid. Said bonds shall be issued and the principal and interest thereof shall be paid under and in pursuance of the Improvement Act of 1911, and amendments thereto.

That the contemplated work and improvement hereinbefore mentioned is in the opinion of the said Council of more than local and ordinary public benefit, and the expenses of such work and improvement are made chargeable upon the district hereinafter described, and said Council does hereby declare said district to be the district benefited by said work and improvement, and to be assessed to pay the costs and expenses thereof. Said district is described as follows, to-wit: All that real property in the said City of San Diego included within the exterior boundary lines of said district, as shown upon that certain plat No. 1818, indicating the exterior boundary lines of such district, which plat, approved by the Council, is on file in the office of the City Engineer of said City; excepting therefrom all public streets, roads, alleys, avenue and highways. Reference is hereby made to said plat for a particular description of such district.

The Council in accordance with the provisions of Art. XII of the Charter of said City, have ascertained and declared by the adoption of Resolution No. 72346, adopted on the 1st day of October, 1940, that the prevailing rate of per diem wages paid by private employers in the said City of San Diego, for the same quality of service for a day of eight (8) hours for each craft, labor, type of workman or mechanic needed to execute said work, is as follows:

10#5.	Per 8 hour day	Per hour
Asphalt raker	\$ 5.00	\$ 0.625
Asphalt spreader	5.00	0.625
Auto mechanic	6.00	0.75
Backfill machine operator	6.00	0.75
Blacksmith	. 6.00	0.75
Blademan	6.00	0.75
Bricklayer	12.00	1.50
Bricklayer tender	7.00	0.875
Bulldozer operator	6.00	0.75
Bulldozer operator over 50 HP	10.00	1.25
Carpenter	8.00	1.00
Caulker	6.00	0.75
Cement finisher	10.00	1.25
Clerk	6.00	0.75
Compressor operator	10.00	1.25
Concrete mixerman	7.00	0.875
Concrete spreader	5.00	0.625
Concrete tamper	5.00	0.625
Crane operator	9.00	1.125
Driller	7.00	0.875
Drill sharpener	6.00	0.75
Electrician	10.00	1.25
Engineer, hoisting	10.00	1.25
Engineer, asphalt plant	10.00	1.25

	Per 8 hour day	Per hour
Finish machine operator	\$ 6.00	\$ 0.75
Form setter	6.00	0.75
Jackhammer man	7.00	0.875
Kettleman, asphalt or lead	6.00	0.75
Laborer, common	5.00	0.625
Materialman	6.00	0.75
Pipelayer	6.00	0.75
Plumber	10.00	1.25
Powderman	6.00	0.75
Pumpman	6.00	0.75
Reinforcing steel worker	10.00	1.25
Road grader operator	6.00	0.75
Roller operator	10.00	1.25
Shovel operator, 1 yard and over	10.00	1.25
Shovel operator, less than 1 yard	8.00	1.00
Shovel fireman and watchman	7.00	0.875
Shovel oiler	6.00	0.75
Teamster	5.00	0.625
Tractor operator, over 50 HP	10.00	1.25
Tractor operator, 50 HP and under	6.00	0.75
Time keeper	6.00	0.75
Trenching machine operator	10.00	1.25
Truck driver, 15,500 lbs and under	5.44	0.68
Truck driver, over 15,500 lbs	6.00	0.75
Watchman	5.00	0.625
Welder	11.00	1.375
Skilled labor not above listed	8.00	1.00
Indel holidove including Sundawa	and Catumdana mhana	amatta mante a fi

Legal holidays, including Sundays and Saturdays where crafts work a five day week, and other overtime when permitted by law, to be paid for at the rate

of time and one-half.

NOTICE IS HEREBY GIVEN, that on Wednesday, the 6th day of November, 1940, at 10:00 o'clock A.M., in the Council Chamber of the City Hall of said The City of San Diego, any and all persons having any objections to the proposed work or improvement, to the grade at which said work is to be done, or to the extent of the district to be assessed to pay the costs and expenses of said proposed work or improvement, may appear before said Council and show cause why said proposed improvement should not be carried out in accordance with this Resolution.

That the Clerk of said City be, and he is hereby directed to cause this Resolution of Intention to be published twice in the San Diego Union, a daily newspaper published and circulated in said City, and hereby designated for that purpose by the Council.

That the Clerk of said City be, and is hereby directed to mail notice of the adoption of this Resolution of Intention, postage prepaid, to all persons owning real property proposed to be assessed, whose names and addresses appear on the last equalized County Assessment Roll, at his address as shown upon such roll, and to any person, whether owner in fee or having a lien upon, or legal or equitable interest in any land within said proposed district, who has filed his name and address and the designation of the land in which he is interested with the Clerk of said City, all in the time, form and manner required by

The Clerk of said City shall, upon completion of the mailing of said notices, file with the City Council an affidavit setting forth time and manner of the compliance with the

above requirements for mailing such notices.

That the City Engineer of said City shall, after the adoption of this Resolution of Intention, cause to be conspicuously posted along the line of said contemplated work or improvement, at not more than three hundred feet in distance apart, but not less than three in all, notices of the passage of this Resolution of Intention, and when the work to be done is only upon an entire crossing or intersection, or any part thereof, he shall cause such notices to be conspicuously posted in front of each quarter block or irregular block liable to be assessed, and when the work is chargeable upon a district, he shall cause such notices to be conspicuously posted upon all open streets within such district at not more than three hundred feet in distance apart on each street so posted; all in the time, form and manner required by law; and thereupon said City Engineer shall cause to be filed in the office of the City Clerk of said City, an affidavit showing the posting of said notices of improvement.

All of the herein proposed work shall be done in pursuance of an Act of the Legis# lature of the State of California, designated as the "Improvement Act of 1911," approved

April 7, 1911, and amendments thereto.

Passed and adopted by the said Council of the said City of San Diego, California, this 8th day of October, 1940, by the following vote, to-wit: YEAS - Councilmen: Simpson, Weggenman, Housh, Fish, Knox, Flowers and Mayor Benbough

NAYS - Councilmen: None ABSENT-Councilmen: None

(SEAL)

ATTEST: P. J. BENBOUGH Mayor of the City of San Diego, California FRED W. SICK City Clerk of the City of San Diego, California

By AUGUST M. WADSTROM,

I HEREBY CERTIFY that the above and foregoing resolution was passed by the Council of the said City of San Diego, at the time and by the vote, above stated.

(SEAL)

FRED W. SICK City Clerk of the City of San Diego, California By AUGUST M. WADSTROM, Deputy'

RESOLUTION ORDERING WORK NO. 72399

Arthur Avenue

RESOLVED, By the Council of The City of San Diego, California, that the public interest and convenience require the work hereinafter described to be done, and therefore the said Council hereby orders the following work to be done and improvement to be made in said City, to-wit:

All the street work and improvement described in Resolution of Intention No.72071 adopted by the Council on August 20, 1940, and on file in the office of the City Clerk of said City for the grading, paving and otherwise improving of ARTHUR AVENUE, in the City of San Diego, California, within the limits and as particularly described in said Resolution of Intention.

For a particular description of the work reference is hereby made to said Resolution of Intention.

The costs and expenses of said work and improvement are to be assessed upon the

district which is more particularly described in said Resolution of Intention.

The said Council determined that serial bonds extending over a period ending nine years from the second day of January next succeeding the fifteenth day of the next October following their date, bearing interest at the rate of six per cent per annum, shall be issued to represent assessment of twenty-five dollars or more for the expenses of said work and improvement, as provided by the Improvement Act of 1911, and amendments thereto.

For further particulars, reference is hereby made to said Resolution of Intention. The City Clerk of said City is hereby directed to post conspicuously for five (5) days, on or near the Council chamber door of the said Council, in the manner and form required by law, a notice, with specifications, together with a copy of the prevailing wage adopted by Resolution No. 71944, adopted on the 30th day of July, 1940, all of which is more particularly set forth in the Resolution of Intention, inviting sealed proposals or bids for doing the work ordered; and said Clerk is hereby directed to publish twice in the San Diego Union a daily newspaper published and circulated in said City, and hereby designated for that purpose by said Council a notice inviting such proposals for doing the said work, and referring to the specifications and prevailing wage schedule posted or on file.

Passed and adopted by the said Council of the said City of San Diego, California,

this 8th day of October, 1940, by the following vote, to-wit:

YEAS - Councilmen: Simpson, Weggenman, Housh, Fish, Knox, Flowers and Mayor Benbough

NAYS - Councilmen: None ABSENT-Councilmen: None

(SEAL)

ATTEST: P. J. BENBOUGH Mayor of the City of San Diego, California FRED W. SICK City Clerk of the City of San Diego, California By AUGUST M. WADSTROM,

Deputy I HEREBY CERTIFY that the above and foregoing resolution was passed by the Council of the said City of San Diego, at the time and by the vote, above stated.

(SEAL)

FRED W. SICK City Clerk of the City of San Diego, California By AUGUST M. WADSTROM,

Deputy

RESOLUTION ORDERING WORK NO. 72400

Northwesterly and Southeasterly Alley in Block 72, Ocean Beach, and Portion of Newport Avenue and Public Right of Way.

RESOLVED. By the Council of The City of San Diego, California, that the public interest and convenience require the work hereinafter described to be done, and therefore the said Council hereby orders the following work to be done and improvement to be made in said City, to-wit:

All the street work and improvement described in Resolution of Intention No. 72129, adopted by the Council on August 28, 1940, and on file in the office of the City Clerk of said City for the grading, paving and otherwise improving of the SOUTHEASTERLY AND NORTH-WESTERLY ALLEY IN BLOCK 72, OCEAN BEACH, in the City of San Diego, California, within the limits and as particularly described in said Resolution of Intention.

For a particular description of the work reference is hereby made to said Resolu-

tion of Intention.

The costs and expenses of said work and improvement are to be assessed upon the

district which is more particularly described in said Resolution of Intention.

The said Council determined that serial bonds extending over a period ending nine years from the second day of January next succeeding the fifteenth day of the next October following their date, bearing interest at the rate of six per cent per annum, shall be issued to represent assessments of twenty-five dollars or more for the expenses of said work and improvement, as provided by the Improvement Act of 1911, and amendments thereto.

For further particulars, reference is hereby made to said Resolution of Intention. The City Clerk of said City is hereby directed to post conspicuously for five (5) days, on or near the Council chamber door of the said Council, in the manner and form required by law, a notice, with specifications, together with a copy of the prevailing wage adopted by Resolution No. 71946, adopted on the 30th day of July, 1940, all of which is more particularly set forth in the Resolution of Intention, inviting sealed proposals or bids for doing the work ordered; and said Clerk is hereby directed to publish twice in the San Diego Union a daily newspaper published and circulated in said City, and hereby designated for that purpose by said Council a notice inviting such proposals for doing the said work, and referring to the specifications and prevailing wage schedule posted or on file.

Passed and adopted by the said Council of the said City of San Diego, California,

this 8th day of October, 1940, by the following vote, to-wit:

YEAS - Councilmen: Simpson, Weggenman, Housh, Fish, Knox, Flowers and Mayor Benbough

NAYS - Councilmen: None ABSENT-Councilmen: None

(SEAL)

ATTEST: P. J. BENBOUGH Mayor of the City of San Diego, California FRED W. SICK City Clerk of the City of San Diego, California By AUGUST M. WADSTROM,

Deputy I HEREBY CERTIFY that the above and foregoing resolution was passed by the Council of the said City of San Diego, at the time and by the vote, above stated. FRED W. SICK

(SEAL)

City Clerk of the City of San Diego, California By AUGUST M. WADSTROM,

Deputy

RESOLUTION ORDERING IMPROVEMENT NO. 72401 Pacific Highway Lighting District No.1

RESOLVED, by the Council of the City of San Diego, California, that the public interest and convenience of said City require that the following improvement be made within said City, and therefore the said Council hereby orders the said following improvement to be made, to-wit:

The furnishing of electric current for the lighting of the ornamental street lights located on the following streets, in the City of San Diego, California, to-wit:

PACIFIC HIGHWAY, between the northerly line of Broadway and the southerly line of Harasthy Street.

Such furnishing of electric current shall be for a period of one year from and in-

cluding November 5, 1940, to-wit, to and including November 4, 1941.

All of said work shall be done strictly in accordance with the plans and specifications contained in the report of the City, being document entitled, "Engineer's Report

and Assessment for Pacific Highway Light ng District No. 1," filed August 26, 1940, in

the office of the City Clerk of said City.

AND BE IT FURTHER RESOLVED that said Council declares, and said Council does here by declare, that on the 1st day of October, 1940, said Council did by Resolution No.72304 confirm the proposed assessment of the total amount of the costs and expenses of said proposed improvement, heretofore made and filed with the Clerk of said Council by the City Engineer of said City, and which said proposed assessment is contained in document entitled "Engineer's Report and Assessment for Pacific Highway Lighting District No. 1," on file in the office of said City Clerk; and adopted as a whole the report of said City Engineer, as contained in said document.

AND BE IT FURTHER RESOLVED that the said assessment is hereby levied upon the respective subdivisions of land in the assessment district, more particularly described in said assessment and report, and the diagram attached thereto, and made a part thereof.

That the Clerk of said City of San Diego is hereby directed to transmit to the Treasurer of the said City of San Diego, the diagram and assessment contained in said report of said City Engineer.

Passed and adopted by the said Council of the said City of San Diego, California,

this 8th day of October, 1940, by the following vote, to-wit: YEAS - Councilmen: Simpson, Weggenman, Housh, Fish, Knox, Flowers and Mayor Benbough

NAYS - Councilmen: None ABSENT-Councilmen: None

(SEAL)

ATTEST: P.J.BENBOUGH Mayor of The City of San Diego, California FRED W. SICK

City Clerk of The City of San Diego, California By AUGUST M. WADSTROM,

I HEREBY CERTIFY that the above and foregoing resolution was passed by the Council of the said City of San Diego, at the time and by the vote above stated.

(SEAL)

FRED W. SICK City Clerk of the City of San Diego, California By AUGUST M. WADSTROM, Deputy

R E S O L U T I O N NO. 72402

BE IT RESOLVED by the Council of the City of San Diego, as follows: The proceedings taken for the proposed improvement of Euclid Avenue, between the northerly line of El Cajon Boulevard and the southerly line of Monroe Avenue, in the City of San Diego, be and they are hereby abandoned.

The City Manager is hereby authorized and directed to bring in a report and recommendation to the Council on the cost of doing the above-mentioned work by the City of

San Diego, instead of under an assessment district project.

RESOLUTION NO. 72403 SPECIAL ASSESSMENT PROCEEDINGS FOR THE IMPROVEMENT OF THE ALLEY IN BLOCK 60, UNIVERSITY HEIGHTS.

WHEREAS, this Council did by its Resolution No. 72089, do and determine all the things required by Sections 2 and 13 of the "Special Assessment Investigation, Limitation and Majority Protest Act of 1931"; and

WHEREAS, the owners of more than fifteen per cent of the area of the proposed assessment district, as described in said Resolution No. 72089, did by their return post cards demand the investigation provided for by said Act; NOW, THEREFORE,

BE IT RESOLVED by this Council that it be, and it is hereby determined that the owners of more than fifteen per cent of the area of said assessment district by their return post cards did demand the making of the investigation as provided by said Act.

BE IT FURTHER RESOLVED, that the City Engineer of said City be, and he is hereby authorized and directed to prepare a written report upon the proposed improvement of the ALLEY IN BLOCK 60, UNIVERSITY HEIGHTS, between the south line of Madison Avenue and the north line of Tract 3, Partition Map of the East 1/2 of Pueblo Lot G, in the City of San Diego, California, which report shall contain, in addition to the matters mentioned in Section 2 of said Act, the following information, to-wit:

A. Map, plat or diagram showing:

1. The nature, location and extent of the improvement. 2. Each separate lot or parcel of land to be assessed.

The total estimated improvement cost:

- 1. Incidental expenses to be separately shown.
- 2. Cost of each class of construction must be separately shown.
- C. Assessed value as per latest equalized County Assessment Roll.

1. Of each parcel to be assessed.

- 2. The total assessed value of lands to be assessed. The total assessed value of improvements within the district.
- Total true value of all lands to be assessed, determined as per Section 2 of said Act.

The true value of each parcel of the lands to be assessed.

The per parcel, and the total outstanding special assessments (exclusive of interest and penalties); showing:

1. Direct special assessments (as under 1911 Street Act).

2. Unpaid, levied advalorem special assessments. Unlevied advalorem special assessments which will be levied upon each parcel of land to be assessed to pay principal of bonds theretofore issued.

1. Estimated on each parcel of land to be assessed.

- 2. Total estimated amount of such special assessments upon all the lands to be assessed. Said estimates to be proportioned according to the assessed value on said last equalized assessment roll, and also proportioned according to zones (if any), and the percentages of such zones.
- Estimated direct and advalorem special assessments in all proceedings in which a resolution ordering work has been adopted, but assessment unlevied,

1. Such estimates against each parcel of land to be assessed.

- 2. Total upon all the parcels of land to be assessed. The advalorem assessments to be computed in the manner provided in paragraph (1) of Section 3 of said Limitation Act.
- J. Estimated assessments to be levied in this proceeding as follows:
 - 1. Estimated assessments upon each parcel of land to be assessed.
 - 2. Total assessment to be levied upon all the lands to be assessed.

K. Serial bonds to be issued to represent assessments of \$25.00 or over.

1. Number of years to run.

2. Actual rate of interest.

The full report to be made in conformity with the provisions of the "Special Assess"ment Investigation, Limitation and Majority Protest Act of 1931," and particularly with Section 3 thereof, and delivered to the Council.

Passed and adopted by the said Council of the said City of San Diego, California,

this 8th day of October, 1940, by the following vote, to-wit:

YEAS - Councilmen: Simpson, Weggenman, Housh, Fish, Knox, Flores and Mayor Benbough

NAYS - Councilmen: None ABSENT-Councilmen: None

(SEAL)

ATTEST: P. J. BENBOUGH Mayor of the City of San Diego, California FRED W. SICK

City Clerk of the City of San Diego, California By AUGUST M. WADSTROM,

I HEREBY CERTIFY that the above and foregoing resolution was passed by the Council of the said City of San Diego, at the time and by the vote, above stated.

(SEAL)

FRED W. SICK City Clerk of the City of San Diego, California By AUGUST M. WADSTROM,

Deputy

RESOLUTION NO. 72404 RELATING TO PROPOSED ASSESSMENT FOR IMPROVEMENTS IN PORTIONS OF 53rd street, MEADE AVENUE, TROJAN AVENUE AND PUBLIC RIGHTS OF WAY.

BE IT RESOLVED, By the Council of The City of San Diego, California, that it contemplates the passage of a resolution of intention to make certain improvements for which an assessment will be levied, and that it is hereby determined as follows:

1. That the proposed improvement consists of the installation of a sewer system in 53RD STREET, between the southerly line of El Cajon Boulevard and the southerly termination of said 53rd Street in Country Paradise; MEADE AVENUE, between the southerly line of Country Paradise; TROJAN AVENUE, between the southerly prolongation of the easterly line of the west one-half of Lot 13, Lemon Villa and a line parallel to and distant 40 feet westerly therefrom; and PUBLIC RIGHTS OF WAY across Lots 2, 3, 4, 5 and 18, Country Paradise, and Lot 13, Lemon Villa, in the City of San Diego, California.

2. That the boundary of the proposed district of lands to be assessed to pay the costs and expenses of said contemplated improvement is shown upon that certain plat on file in the office of the City Clerk of said City under Document No. 323369. Reference is hereby

made to said plat for a particular description of such district.

3. That said proposed improvement and said proposed assessment is to be done and made under the provisions of that certain act of the legislature of California commonly known and designated as the "Improvement Act of 1911" (Statutes of 1911, p. 730), and amendments thereto.

That, after considering the preliminary report of the City Engineer thereon and having determined the above matters, the initial view of this Council is that the said contemplated improvement is one in which the probable assessments will not exceed the limitations set up by the "Special Assessment, Investigation, Limitation and Majority Protect

BE IT FURTHER RESOLVED, that the City Clerk of said City of San Diego be, and he is hereby authorized and directed to mail, prepaid, post cards, each with an addressed reply post card attached thereto, with the return postage thereon guaranteed, giving notice of said contemplated action, by addressing and mailing said cards to each person to have land in the proposed assessment district is assessed on the last equalized County Assessment Roll at his address as shown upon such roll, and to any person, whether owner in fee or having a lien upon, or legal or equitable interest in any land within said proposed district, who has filed his name and address and the designation of the land in which he is interested with the said City Clerk. Said return post card as sent out shall be addressed to the City Clerk of San Diego; said Clerk shall file his affidavit of mailing such notices and must include therein a list of the names and addresses to whom such notices were sent, all in manner and form as provided by law.

Passed and adopted by the said Council of the said City of San Diego, California,

this 8th day of October, 1940, by the following vote, to-wit:

YEAS - Councilmen: Simpson, Weggenman, Housh, Fish, Knox, Flowers and Mayor Benbough

NAYS - Councilmen: None ABSENT-Councilmen: None

(SEAL)

ATTEST: P. J. BENBOUGH Mayor of the City of San Diego, California FRED W. SICK

City Clerk of the City of San Diego, California By AUGUST M. WADSTROM,

I HEREBY CERTIFY that the above and foregoing resolution was passed by the Council of the said City of San Diego, at the time and by the vote, above stated.

(SEAL)

FRED W. SICK City Clerk of the City of San Diego, California By AUGUST M. WADSTROM,

Deputy

RESOLUTION NO. 72405 RELATING TO PROPOSED ASSESSMENT FOR IMPROVEMENTS IN THE

ALLEY IN BLOCK 150, UNIVERSITY HEIGHTS.

BE IT RESOLVED, By the Council of The City of San Diego, California, that it contemplates the passage of a resolution of intention to make certain improvements for which an assessment will be levied, and that it is hereby determined as follows:

1. That the proposed improvement consists of the grading and paving of the ALLEY IN BLOCK 150, UNIVERSITY HEIGHTS, between the north line of Polk Avenue and the south line of Howard Avenue, in the City of San Diego, California.

2. That the boundary of the proposed district of lands to be assessed to pay the costs and expenses of said contemplated improvement is shown upon that certain plat on file in the office of the City Clerk of said City under Document No. 323374. Reference is hereby made to said plat for a particular description of such district.

3. That said proposed improvement and said proposed assessment is to be done and made under the provisions of that certain act of the legislature of California commonly known and designated as the "Improvement Act of 1911" (Statutes of 1911, p. 730), and amend-<u>ments_thereto.</u>

4. That, after considering the preliminary report of the City Engineer thereon and having determined the above matters, the initial view of this Council is that the said contemplated improvement is one in which the probable assessments will not exceed the limitations set up by the "Special Assessment, Investigation, Limitation and Majority Protest Act of 1931."

BE IT FURTHER RESOLVED, that the City Clerk of said City of San Diego be, and he is hereby authorized and directed to mail, prepaid, post cards, each with an addressed reply post card attached thereto, with the return postage thereon guaranteed, giving notice of said contemplated action, by addressing and mailing said cards to each person to whom land in the proposed assessment district is assessed on the last equalized County Assessment Roll, at his address as shown upon such roll, and to any person, whether owner in fee or having a lien upon, or legal or equitable interest in any land within said proposed district, who has filed his name and address and the designation of the land in which he is interested with the said City Clerk. Said return post card as sent out shall be addressed to the City Clerk of San Diego; said Clerk shall file his affidavit of mailing such notices and must include therein a list of the names and addresses to whom such notices were sent, all in manner and form as provided by law.

Passed and adopted by the said Council of the said City of San Diego, California,

this 8th day of October, 1940, by the following vote, to-wit:

YEAS - Councilmen: Simpson, Weggenman, Housh, Fish, Knox, Flowers and Mayor Benbough

NAYS - Councilmen: None ABSENT-Councilmen: None

(SEAL)

ATTEST: P. J. BENBOUGH
Mayor of the City of San Diego, California
FRED W. SICK
City Clerk of the City of San Diego, California

By AUGUST M. WADSTROM,

I HEREBY CERTIFY that the above and foregoing resolution was passed by the Council of the said City of San Diego, at the time and by the vote, above stated.

FRED W. SICK

(SEAL)

City Clerk of the City of San Diego, California
By AUGUST M. WADSTROM,

Deputy

R E S O L U T I O N NO. 72406
RELATING TO PROPOSED ASSESSMENT FOR IMPROVEMENTS
IN PORTIONS OF MAPLE STREET AND 32ND STREET.

BE IT RESOLVED By the Council of The City of San Diego, California, that it contemplates the passage of a resolution of intention to make certain improvements for which an assessment will be levied, and that it is hereby determined as follows:

1. That the proposed improvement consists of the grading, paving, sidewalking and curbing of MAPLE STREET, between the easterly line of 32nd Street and the center line of 33rd Street; and 32ND STREET, between the westerly prolongation of the northerly and southerly lines of Maple Street, in the City of San Diego, California.

2. That the boundary of the proposed district of lands to be assessed to pay the costs and expenses of said contemplated improvement is shown upon that certain plat on file in the office of the City Clerk of said City under Document No. 323440. Reference is hereby made to said plat for a particular description of such district.

3. That said proposed improvement and said proposed assessment is to be done and made under the provisions of that certain act of the legislature of California commonly known and designated as the "Improvement Act of 1911" (Statutes of 1911, p. 730), and amendments thereto.

4. That, after considering the preliminary report of the City Engineer thereon and having determined the above matters, the initial view of this Council is that the said contemplated improvement is one in which the probable assessments will not exceed the limitations set up by the "Special Assessment, Investigation, Limitation and Majofity Protest Act of 1931."

BE IT FURTHER RESOLVED, that the City Clerk of said City of San Diego be, and he is hereby authorized and directed to mail, prepaid, post cards, each with an addressed reply post card attached thereto, with the return postage thereon guaranteed, giving notice of said contemplated action, by addressing and mailing said cards to each person to whom land in the proposed assessment district is assessed on the last equalized County Assessment Roll, at his address as shown upon such roll, and to any person, whether owner in fee or having a lien upon, or legal or equitable interest in any land within said proposed district, who has filed his name and address and the designation of the land in which he is interested with the said City Clerk. Said return post card as sent out shall be addressed to the City Clerk of San Diego; said Clerk shall file his affidavit of mailing such notices and must include therein a list of the names and addresses to whom such notices were sent, all in manner and form as provided by law.

Passed and adopted by the said Council of the said City of San Diego, California, this 8th day of October, 1940, by the following vote, to-wit:

this 8th day of October, 1940, by the following vote, to-wit:

YEAS - Councilmen: Simpson, Weggenman, Housh, Fish, Knox, Flowers and Mayor Benbough NAYS - Councilmen: None

ABSENT-Councilmen: None

(SEAL)

ATTEST: P. J. BENBOUGH
Mayor of the City of San Diego, California
FRED W. SICK

City Clerk of the City of San Diego, California
By AUGUST M. WADSTROM,

Deputy

I HEREBY CERTIFY that the above and foregoing resolution was passed by the Council of the said City of San Diego, at the time and by the vote, above stated.

FRED W. SICK
City Clerk of the City of San Diego, California
By AUGUST M. WADSTROM,
Deputy

RESOLUTION DIRECTING THE ASSESSMENT TO BE MADE AND SIGNED BY THE CITY ENGINEER --- ARTHUR AVENUE

WHEREAS, the Council of The City of San Diego, did on the 20th day of August, 1940, pass Resolution of Intention No. 72071, ordering certain work and improvements to be made in pursuance of proceedings taken under the "Improvement Act of 1911" and which are described in said Resolution of Intention, reference to said Resolution being hereby expressly made for further particulars; and

WHEREAS, said Council desires that the assessment hereafter to be made in the

proceeding shall be made and signed by the City Engineer; NOW, THEREFORE,

BE IT RESOLVED, By the Council of The City of San Diego, as follows: That the assessment hereafter to be made, covering cost and expenses of the work to be done and improvement to be made, as described in said Resolution of Intention No.72071, shall be made and signed by the City Engineer instead of by the Superintendent of Streets of said City.

Passed and adopted by the said Council of the said City of San Diego, California,

this 8th day of October, 1940 by the following vote, to-wit:

YEAS - Councilmen: Simpson, Weggenman, Housh, Fish, Knox, Flowers and Mayor Benbough

NAYS - Councilmen: None ABSENT-Councilmen: None

(SEAL)

ATTEST: P. J. BENBOUGH

Mayor of the City of San Diego, California FRED W. SICK

City Clerk of the City of San Diego, California By AUGUST M. WADSTROM,

Deputy

I HEREBY CERTIFY that the above and foregoing resolution was passed by the Council of the said City of San Diego, at the time and by the vote, above stated.

(SEAL)

FRED W. SICK City Clerk of the City of San Diego, California By AUGUST M. WADSTROM,

Deputy

RESOLUTION NO. 72408

RESOLUTION DIRECTING THE WORK TO BE DONE UNDER THE DIRECTION OF THE CITY ENGINEER ARTHUR AVENUE

WHEREAS, the Council of The City of San Diego did, on the 20th day of August, 1940, pass its Resolution of Intention No. 72071, to order certain work to be done and improvements to be made in a portion of Arthur Avenue, which Resolution of Intention is hereby expressly referred to for further particulars, and said Council did thereafter on the 1st day of October, 1940, duly pass its Resolution Ordering Work No. 72399, ordering said work to be done and said improvement to be made in said Arthur Avenue, which said Resolution Ordering Work is also hereby referred to for further particulars; and

WHEREAS, said Council desires that said work be done under the direction of the

City Engineer of said City; NOW, THEREFORE,

BE IT RESOLVED, By the Council of The City of San Diego, as follows: That said Council does hereby direct that the aforesaid work shall be done under the direction of the City Engineer of said City, and the materials used shall comply with said specifications and be to the satisfaction of said City Engineer, instead of the Superintendent of Streets of said City.

Passed and adopted by the said Council of the said City of San Diego, California,

this 8th day of October, 1940, by the following vote, to-wit:

YEAS - Councilmen: Simpson, Weggenman, Housh, Fish, Knox, Flowers and Mayor Benbough

NAYS - Councilmen: None ABSENT-Councilmen: None

(SEAL)

ATTEST: P. J. BENBOUGH

Mayor of the City of San Diego, California

FRED W. SICK City Clerk of the City of San Diego, California

By AUGUST M. WADSTROM,

Deputy

I HEREBY CERTIFY that the above and foregoing resolution was passed by the Council of the said City of San Diego, at the time and by the vote, above stated.

FRED W. SICK (SEAL)

City Clerk of the City of San Diego, California By AUGUST M. WADSTROM,

Deputy

RESOLUTION NO. 72409

NORTHWESTERLY AND SOUTHEASTERLY ALLEY IN BLOCK 72, OCEAN BEACH,

AND PORTION OF NEWPORT AVENUE AND PUBLIC RIGHT OF WAY. WHEREAS, the Council of The City of San Diego did, on the 28th day of August, 1940,

pass its Resolution of Intention No. 72129 to order certain work to be done and improvement to be madeein the NORTHWESTERLY AND SOUTHEASTERLY ALLEY IN BLOCK 72, OCEAN BEACH, and PORTION OF NEWPORT AVENUE and PUBLIC RIGHT OF WAY, which Resolution of Intention is hereby expressly referred to for further particulars, and said Council did thereafter on the 1st day of October, 1940, duly pass its Resolution Ordering Work No. 72400, ordering said work to be done and said improvement to be made in said Northwesterly and Southeasterly Alley in Block 372, Ocean Beach, and Portion of Newport Avenue and Public Right of Way, which said Resolution Ordering Work is also hereby referred to for further particulars; and

WHEREAS, said Council desires that said work be done under the direction of the City Engineer of said City; NOW, THEREFORE,

BE IT RESOLVED, By the Council of The City of San Diego, as follows: That said Council does hereby direct that the aforesaid work shall be done under the direction of the City Engineer of said City, and the materials used shall comply with said specifications and be to the satisfaction of said City Engineer, instead of the Super-

intendent of Streets of said City. Passed and adopted by the said Council of the said City of San Diego, California,

this 8th day of October, 1940, by the following vote, to-wit:

YEAS - Councilmen: Simpson, Weggenman, Housh, Fish, Knox, Flowers and Mayor Benbough

NAYS - Councilmen: None

ABSENT-Councilmen: None

(SEAL)

ATTEST: P. J. BENBOUGH Mayor of the City of San Diego, California FRED W. SICK

City Clerk of the City of San Diego, California By AUGUST M. WADSTROM,

Deputy I HEREBY CERTIFY that the above and foregoing resolution was passed by the Council of the said City of San Diego, at the time and by the vote, above stated.

(SEAL)

FRED W. SICK City Clerk of the City of San Diego, California By AUGUST M. WADSTROM,

Deputy

RESOLUTION NO. 72410 RESOLUTION DIRECTING THE ASSESSMENT TO BE MADE AND SIGNED BY THE CITY ENGINEER - NORTHWESTERLY AND SOUTHEASTERLY ALLEY IN BLOCK 72, OCEAN BEACH, AND PORTION OF NEWPORT AVENUE AND PUBLIC RIGHT OF WAY.

WHEREAS, the Council of The City of San Diego, did on the 28th day of August, 1940, pass Resolution of Intention No. 72129, ordering certain work and improvements to be made in pursuance of proceedings taken under the "Improvement Act of 1911" and which are described in said Resolution of Intention, reference to said Resolution being hereby expressly made for further particulars; and

WHEREAS, said Council desires that the assessment hereafter to be made in the proceeding shall be made and signed by the City Engineer; NOW, THEREFORE,

BE IT RESOLVED, By the Council of The City of San Diego, as follows:

That the assessment hereafter to be made, covering cost and expenses of the work to be done and improvement to be made, as described in said Resolution of Intention No. 72129, shall be made and signed by the City Engineer instead of by the Superintendent of Streets of said City.

Passed and adopted by the said Council of the said City of San Diego, California,

this 8th day of October, 1940, by the following vote, to-wit:

YEAS - Councilmen: Simpson, Weggenman, Housh, Fish, Knox, Flowers and Mayor Benbough

NAYS - Councilmen: None ABSENT-Councilmen: None

(SEAL)

ATTEST: P. J. BENBOUGH Mayor of the City of San Diego, California FRED W. SICK

City Clerk of the City of San Diego, California By AUGUST M. WADSTROM,

Deputy

I HEREBY CERTIFY that the above and foregoing resolution was passed by the Council of the said City of San Diego, at the time and by the vote, above stated.

(SEAL)

FRED W. SICK City Clerk of the City of San Diego, California By AUGUST M. WADSTROM,

Deputy

RESOLUTION NO. 72411 RESOLUTION DETERMINING THAT THE PROPOSED ASSESSMENT FOR THE IMPROVEMENT OF THE ALLEY IN BLOCK 37, AMENDED MAP OF CITY HEIGHTS, IN THE CITY OF SAN DIEGO, WILL NOT EXCEED THE LIMITATIONS OF THE SPECIAL ASSESSMENT INVESTIGATION, LIMITATION AND MAJORITY PROTEST ACT OF 1931 AND AMENDMENTS THERETO.

WHEREAS, the City Engineer of The City of San Diego, California, did on the 19th day of August, 1940, file with the Clerk of the Council of said City a written report on the proposed improvement of the ALLEY IN BLOCK 37, AMENDED MAP OF CITY HEIGHTS, within the limits and as particularly described in Resolution No. 71203, adopted April 16, 1940, in conformity with the provisions of the Special Assessment Investigation, Limitation and Majority Protest Act of 1931 and amendments thereto; and

WHEREAS, all investigations and reports provided for by said Act in connection with the said proposed improvement have been completed; NOW, THEREFORE,

BE IT RESOLVED, By the Council of The City of San Diego, as follows: That the proposed assessment for the improvement of the ALLEY IN BLOCK 37, AMEND-ED MAP OF CITY HEIGHTS, within the limits and as particularly described in said Resolution No. 71203, will not exceed the limitations of the Special Assessment Investigatinn, Limi-

tation and Majority Protest Act of 1931 and amendments thereto. BE IT FURTHER RESOLVED, that the City Engineer is hereby authorized and directed to prepare the necessary plans and specifications for the grading, paving and otherwise improving of the ALLEY IN BLOCK 37, AMENDED MAP OF CITY HEIGHTS, in said City, within the

limits and as particularly described in said Resolution No. 71203.

Passed and adopted by the said Council of the said City of San Diego, California, this 8th day of October, 1940, by the following vote, to-wit:

YEAS - Councilmen: Simpson, Weggenman, Housh, Fish, Knox, Flowers and Mayor Benbough NAYS - Councilmen: None

ABSENT-Councilmen: None

(SEAL)

ATTEST: P. J. BENBOUGH Mayor of the City of San Diego, California FRED W. SICK City Clerk of the City of San Diego, California By AUGUST M. WADSTROM,

peputy I HEREBY CERTIFY that the above and foregoing resolution was passed by the Council of the said City of San Diego, at the time and by the vote, above stated. FRED W. SICK

(SEAL)

City Clerk of the City of San Diego, California By AUGUST M. WADSTROM,

RESOLUTION NO. 72412 RELATING TO DEMAND OF PROPERTY OWNERS FOR REPORT UNDER THE SPECIAL ASSESSMENT INVESTIGATION, LIMITATION AND MAJORITY
PROTEST ACT OF 1931 - PORTIONS OF SAN JOSE PLACE AND BAYSIDE WALK.

It appearing to the Council that more than thirty (30) days have elapsed since the postcard notices have been served on the property owners in the proposed district to be assessed to pay the costs and expenses of grading and paving SAN JOSE PLACE, between the easterly line of Ocean Front Walk and the westerly line of Bayside Walk; and BAYSIDE WALK, between the easterly prolongation of the northerly and southerly lines of San Jose Place, in the City of San Diego, California; and that the return postcards of such property owners demanding an investigation and report under said Act have been by this Council fully considered and computed; NOW, THEREFORE,

BE IT RESOLVED, and it is hereby ordered and determined that the owners of 15% of the area of the proposed district have not demanded such investigation and report.

BE IT FURTHER RESOLVED, that the City Engineer is hereby authorized and directed to prepare the necessary plans and specifications for the grading and paving of SAN JOSE PLACE and BAYSIDE WALK, within the above described limits.

Passed and adopted by the said Council of the said City of San Diego, California, this 8th day of October, 1940, by the following vote, to-wit:

YEAS - Councilmen: Simpson, Weggenman, Housh, Fish, Knox, Flowers and Mayor Benbough

NAYS - Councilmen: None

ABSENT-Councilmen: None

(SEAL)

ATTEST: P. J. BENBOUGH

Mayor of the city of San Diego, California

FRED W. SICK

City Clerk of the City of San Diego, California By AUGUST M. WADSTROM,

Deputy

I HEREBY CERTIFY that the above and foregoing resolution was passed by the Council of the said City of San Diego, at the time and by the vote, above stated.

FRED W. SICK (SEAL)

City Clerk of the City of San Diego, California

By AUGUST M. WADSTROM,

Deputy

RESOLUTION NO. 72413 RELATING TO DEMAND OF PROPERTY OWNERS FOR REPORT UNDER THE SPECIAL ASSESSMENT INVESTIGATION, LIMITATION AND MAJORITY

PROTEST ACT OF 1931 - PORTION OF BOSTON AVENUE.

It appearing to the Council that more than thirty (30) days have elapsed since the postcard notices have been served on the property owners in the proposed district to be assessed to pay the costs and expenses of the grading, paving and construction of curb on BOSTON AVENUE, between the east line of 28th Street and the west line of 30th Street, in the City of San Diego, and that the return postcards of such property owners demanding an investigation and report under said Act have been by this Council fully considered and computed; NOW, THEREFORE,

BE IT RESOLVED, and it is hereby ordered and determined that the owners of 15% of the area of the proposed district have not demanded such investigation and report.

BE IT FURTHER RESOLVED, that the City Engineer is hereby authorized and directed to prepare the necessary plans and specifications for the grading, paving and construction of curb on BOSTON AVENUE, within the above described limits.

Passed and adopted by the said Council of the said City of San Diego, California,

this 8th day of October, 1940, by the following vote, to-wit:

YEAS - Councilmen: Simpson, Weggenman, Housh, Fish, Knox, Flowers and Mayor Benbough

NAYS - Councilmen: None ABSENT-Councilmen: None

(SEAL)

ATTEST: P. J. BENBOUGH Mayor of the City of San Diego, California FRED W. SICK

City Clerk of the City of San Diego, California By AUGUST M. WADSTROM,

I HEREBY CERTIFY that the above and foregoing resolution was passed by the Council of the said City of San Diego, at the time and by the vote, above stated.

(SEAL)

FRED W. SICK City Clerk of the City of San Diego, California By AUGUST M. WADSTROM,

Deputy

RESOLUTION NO. 72414 RELATING TO DEMAND OF PROPERTY OWNERS FOR REPORT UNDER THE SPECIAL ASSESSMENT INVESTIGATION, LIMITATION AND MAJORITY PROTEST ACT OF 1931 - ALLEY IN BLOCK M, TRACT NUMBER TWO OF

ALTAVISTA SUBURB, AND FRANKLIN AVENUE. It appearing to the Council that more than thirty (30) days have elapsed since the postcard notices have been served on the property owners in the proposed district to be assessed to pay the costs and expenses of the installation of a 6" concrete sewer main, manhole and dead end in the ALLEY IN BLOCK M, TRACT NUMBER TWO OF ALTAVISTA SUBURB, between the south line of Imperial Avenue and the north line of Franklin Avenue; and FRANKLIN AVENUE, between the east line of 47th Street and the west line of Escuela Street, in the City of San Diego, California; and that the return postcards of such property owners demanding an investigation and report under said Act have been by this Council fully considered and computed; NOW, THEREFORE,.

BE IT RESOLVED, and it is hereby ordered and determined that the owners of 15% of

the area of the proposed district have not demanded such investigation and report.

BE IT FURTHER RESOLVED, that the City Engineer is hereby authorized and directed to prepare the necessary plans and specifications for the installation of a 6" concrete sdwer main, manhole and dead end in the ALLEY IN BLOCK M, TRACT NUMBER TWO OF ALTAVISTA SUBURB, and FRANKLIN AVENUE, within the above described limits.

Passed and adopted by the said Council of the said City of San Diego, California,

this 8th day of October, 1940, by the following vote, to-wit:

YEAS - Councilmen: Simpson, Weggenman, Housh, Fish, Knox, Flowers and Mayor Benbough

NAYS - Councilmen: None. ABSENT-Councilmen: None

(SEAL)

ATTEST: P. J. BENBOUGH Mayor of the City of San Diego, California FRED W. SICK

City Clerk of the City of San Diego, California By AUGUST M. WADSTROM,

I HEREBY CERTIFY that the above and foregoing resolution was passed by the Council of the said City of San Diego, at the time and by the vote, above stated.

(SEAL)

FRED W. SICK City Clerk of the City of San Diego, California By AUGUST M. WADSTROM,

Deputy

RESOLUTION NO. 72415 RELATING TO DEMAND OF PROPERTY OWNERS FOR REPORT UNDER THE SPECIAL ASSESSMENT INVESTIGATION, LIMITATION AND MAJORITY PROTEST ACT OF 1931 - ALLEYS IN BLOCKS J AND K, TRACT NUMBER TWO OF ALTAVISTA SUBURB, FRANKLIN AVENUE AND OCEAN VIEW BOULEVARD.

It appearing to the Council that more than thirty (30) days have elapsed since the postcard notices have been served on the property owners in the proposed district to be assessed to pay the costs and expenses of the installation of a 6" concrete sewer main,

manholes and dead end in the ALLEYS IN BLOCKS J AND K, TRACT NUMBER TWO OF ALTAVISTA SUBURB, between the south line of Franklin Avenue and the north line of Ocean View Boulevard; FRANKLIN AVENUE, between the east line of Escuela Street and the west line of 48th Street; and OCEAN VIEW BOULEVARD, between the southerly prolongation of the east line of Escuela Street and the west line of Gloria Street, in the City of San Diego, California; and that the return postcards of such property owners demanding an investigation and report under said Act have been by this Council fully considered and computed; NOW, THEREFORE,

BE IT RESOLVED, and it is hereby ordered and determined that the owners of 15% of the area of the proposed district have not demanded such investigation and report.

BE IT FURTHER RESOLVED, that the City Engineer is hereby authorized and directed to prepare the necessary plans and specifications for the installation of a 6" concrete sewer main, manholes and dead end in the ALLEYS IN BLOCKS J AND K, TRACT NUMBER TWO OF ALTAVISTA SUBURB; FRANKLIN AVENUE; and OCEAN VIEW BOULEVARD, within the above described

Passed and adopted by the said Council of the said City of San Diego, California, this 8th day of October, 1940, by the followint vote, to-wit:

YEAS - Councilmen: Simpson, Weggenman, Housh, Fish, Knox, Flowers and Mayor Benbough

NAYS - Councilmen: None ABSENT-Councilmen: None

(SEAL)

ATTEST: P. J. BENBOUGH
Mayor of the City of San Diego, California
FRED W. SICK
City Clerk of the City of San Diego, California

By AUGUST M. WADSTROM,
Deputy
I HEREBY CERTIFY that the above and foregoing resolution was passed by the Council
of the said City of San Diego, at the time and by the vote, above stated.

(SEAL)

FRED W. SICK
City Clerk of the City of San Diego, California
By AUGUST M. WADSTROM,
Deputy

RESOLUTION NO. 72416
RELATING TO DEMAND OF PROPERTY OWNERS FOR REPORT UNDER THE SPECIAL ASSESSMENT INVESTIGATION, LIMITATION AND MAJORITY PROTEST ACT OF 1931 - PORTION OF SANTA CLARA PLACE.

It appearing to the Council that more than thirty (30) days have elapsed since the postcard notices have been served on the property owners in the proposed district to be assessed to pay the costs and expenses of the grading and paving of SANTA CLARA PLACE, between the easterly line of Ocean Front Walk and the westerly line of Bayside Walk, in the City of San Diego, California; and that the return postcards of such property owners demanding an investigation and report under said Act have been by this Council fully considered and computed; NOW, THEREFORE,

BE IT RESOLVED, and it is hereby ordered and determined that the owners of 15% of the area of the proposed district have not demanded such investigation and report.

BE IT FURTHER RESOLVED, that the City Engineer is hereby authorized and directed to prepare the necessary plans and specifications for the grading and paving of SANTA CLARA PLACE, within the above described limits.

Passed and adopted by the said Council of the said City of San Diego, California, this 8th day of October, 1940, by the following vote, to-wit:

YEAS - Councilmen: Simpson, Weggenman, Housh, Fish, Knox, Flowers and Mayor Benbough NAYS - Councilmen: None

ABSENT-Councilmen: None

(SEAL)

ATTEST: P. J. BENBOUGH
Mayor of the City of San Diego, California
FRED W. SICK
City Clerk of the City of San Diego, California
By AUGUST M. WADSTROM,

Deputy
I HEREBY CERTIFY that the above and foregoing resolution was passed by the Council of the said City of San Diego, at the time and by the vote, above stated.

(SEAL)

FRED W. SICK

City Clerk of the City of San Diego, California

By AUGUST M. WADSTROM,

Deputy

RESOLUTION NO. 72417

WHEREAS, The City of San Diego in the immediate future will invite sealed proposals by advertising in a newspaper of general circulation in The City of San Diego for the installation of 48" concrete pipe in place of Flume 19, Dulzura Conduit, near Dulzura, in the County of San Diego, State of California; NOW, THEREFORE,

BE IT RESOLVED By the Council of The City of San Diego, as follows:

That in accordance with the Charter of The City of San Diego, and particularly

BE IT RESOLVED By the Council of The City of San Diego, as follows:

That in accordance with the Charter of The City of San Diego, and particularly
Section 193 thereof, the City Council has ascertained the general prevailing rate of per
diem wages and rates for legal holiday and overtime work in the locality in which this work
is to be performed, for each classification or type of workman or mechanic needed to execute the contract which will be awarded the successful bidder. The prevailing rates so
determined are as follows:

A GIO GD IOIIOND.	•
<u>Trade or Occupation</u> Backfill Machine Operators	Per Diem Wage 8 Hours \$ 6.00
Bulldozer Operators	6.00
Caulkers	. 6.00
Cement Finishers	10.00
Compressor Operators	10.00
Concrete Mixermen (10 c.f. capacity and under)	7.00
Crane Operators	´ 9 . 00
Dragline Operators	10.00
Drillers	7.00
Pipe Layers	6.00
Powdermen	6.00
Shovel Oilers	6.00
Tractor Operators, over 50 H.P.	10.00
Tractor Operators, 50 H.P. and under Trenching Machine Operators	6.00
Trenching Machine Operators Truck Drivers, under 15,500 pounds,	10.00 5.44
Truck Drivers, under 15,500 pounds, Truck Drivers, over 15,500 pounds	
Truck birtyers, over 19,000 pounds	6.00

Any craft or employment not specifically mentioned in the foregoing schedule of

rates shall be paid not less than \$5.00 per diem of 8 hours.

For overtime, when the same is permitted by law, one and one-half the foregoing rates. For work performed on Sundays and legal holidays, as set forth in Section 10 of the Political Code of the State of California, one and one-half times the above rates.

Approved as to form by H. B. DANIEL Passed and adopted by the said Council of the said City of San Diego, California,

this 8th day of October, 1940, by the following vote, to-wit:

YEAS - Councilmen: Simpson, Weggenman, Housh, Fish, Knox, Flowers and Mayor Benbough

NAYS - Councilmen: None ABSENT-Councilmen: None

(SEAL)

ATTEST: P.J.BENBOUGH

Mayor of the City of San Diego, California FRED W. SICK

City Clerk of the City of San Diego, California By AUGUST M. WADSTROM,

Deputy

I HEREBY CERTIFY that the above and foregoing resolution was passed by the Council of the said City of San Diego, at the time and by the vote, above stated.

(SEAL)

FRED W. SICK City Clerk of the City of San Diego, California By AUGUST M. WADSTROM,

Deputy

RESOLUTION NO. 72418.

WHEREAS, the specifications for the installation of 48" concrete pipe in place of Flume 19, Dulzura Conduit, near Dulzura, in the County of San Diego, State of California, and for excavation and backfill therefor, were filed in the office of the City Clerk of The City of San Diego on the 8th day of October, 1940, and endorsed: "SPECIFICATIONS FOR INSTALLATION OF 48" CONCRETE PIPE IN PLACE OF FLUME 19, DULZURA CONDUIT;" and which said specifications bear official Document No. 323545; and

WHEREAS, said specifications have been submitted to this Council for approval; NOW,

THEREFORE,

BE IT RESOLVED By the Council of The City of San Diego, as follows:

That the Specifications for the excavation, backfill, installation of 48" concrete pipe furnished by the City, and miscellaneous items in connection with the replacement of Dulzura Conduit Flume #19 with concrete pipe, near Dulzura, in the County of San Diego, State of California, filed and endorsed as aforesaid, be, and the same are hereby approved.

BE IT FURTHER RESOLVED that the Purchasing Agent of The City of San Diego be, and he is hereby authorized and directed to proceed to publish in accordance with law, notice to contractors calling for bids for the excavation, backfill and installation of 48" concrete pipe in place of Flume 19, Dulzura Conduit, in accordance with said specifications hereinabove referred to.

Approved as to form by H. B. DANIEL

Passed and adopted by the said Council of the said City of San Diego, California, this 8th day of October, 1940, by the following vote, to-wit:

YEAS - Councilmen: Simpson, Weggenman, Housh, Fish, Knox, Flowers and Mayor Benbough

NAYS - Councilmen: None ABSENT-Councilmen: None

(SEAL)

ATTEST: P.J.BENBOUGH

Mayor of the City of San Diego, California

FRED W. SICK

City Clerk of the City of San Diego, California By AUGUST M. WADSTROM,

Deputy I HEREBY CERTIFY that the above and foregoing resolution was passed by the Council of the said City of San Diego, at the time and by the vote, above stated.

(SEAL)

FRED W. SICK City Clerk of the City of San Diego, California By AUGUST M. WADSTROM,

Deputy

RESOLUTION NO. 72419

BE IT RESOLVED By the Council of the City of San Diego, as follows: That the Diagram of the property affected or benefited by the work of improvement to be done on STRANDWAY, between Ventura Place and San Jose Place, in said City of San Diego, as described in Resolution of Intention No. 71483, and to be assessed to pay the expenses thereof, which said diagram has been made by the City Engineer of The City of San Diego, California, pursuant to directions from this Council, and which said diagram is dated October 4th, 1940, be, and the same is hereby approved.

And the Clerk of said City is directed at the same time of this approval, to certify the fact and date thereof, and to immediately deliver said diagram so certified to

the City Engineer of said City.

RESOLUTION NO. 72420

WHEREAS, the specifications for 340 linear feet of Centrifugally Spun Reinforced Concrete Pressure Pipe for 50 foot head, for replacement of Flume 19, Dulzura Conduit, were filed in the office of the City Clerk of The City of San Diego on the 8th day of October, 1940, and endorsed: "SPECIFICATIONS FOR CENTRIFUGAL REINFORCED CONCRETE PIPE FOR PRESSURE LINES FOR REPLACEMENT OF FLUME 19, DULZURA CONDUIT; and which said specifications bear official Document No. 323546; and

WHEREAS, said specifications have been submitted to this Council for approval;

NOW, THEREFORE,

BE IT RESOLVED By the Council of The City of San Diego, as follows:

That the Specifications for 340 linear feet of Centrifugally Spun Reinforced Concrete Pressure Pipe for 50 foot head, for replacement of Flume 19, Dulzura Conduit, filed and endorsed as aforesaid, be, and the same are hereby approved.

BE IT FURTHER RESOLVED that the Purchasing Agent of the City of San Diego be, and he is hereby authorized and directed to proceed to publish in accordance with law, notice to contractors calling for bids for the said pipe, in accordance with said specifications hereinabove referred to.

Approved as to form by H. B. DANIEL

Passed and adopted by the said Council of the said City of San Diego, California, this 8th day of October, 1940, by the following vote, to-wit:

YEAS - Councilmen: Simpson, Weggenman, Housh, Fish, Knox, Flowers and Mayor Benbough

NAYS - Councilmen: None ABSENT-Councilmen: None

(SEAL)

ATTEST: P. J. BENBOUGH
Mayor of the City of San Diego, California
FRED W. SICK

City Clerk of the City of San Diego, California By AUGUST M. WADSTROM,

Deputy

I HEREBY CERTIFY that the above and foregoing resolution was passed by the Council of the said City of San Diego, at the time and by the vote, above stated.

(SEAL) FRED W. SICK City Clerk of the City

City Clerk of the City of San Diego, California
By AUGUST M. WADSTROM,
Deputy

RESOLUTION NO. 72421

BE IT RESOLVED by the Council of the City of San Diego, as follows:

That the deed of Paul R. Acebedo and Antonette Acebedo, executed in favor of The City of San Diego, bearing date September 10, 1940, conveying to said City an easement and right of way for drainage purposes through, along and across a portion of Lot 5, in Pueblo Lot 1105, according to the Partition Map of Pueblo Lot 1104 and Pueblo Lot 1105, filed in Superior Court case No. 1029 in the office of the County Clerk of San Diego County, California, be, and the same is hereby accepted on the conditions therein expressed;

And the City Clerk of said City is hereby authorized and directed to file the said deed of record in the office of the County Recorder of San Diego County, California,

together with a certified copy of this resolution.

RESOLUTION NO. 72422

BE IT RESOLVED by the Council of the City of San Diego, as follows:

That the deed of the San Diego Gas & Electric Company, executed in favor of The
City of San Diego, bearing date September 25, 1940, conveying to said City an easement and
right of way for sewer purposes through, along and across a portion of the east half of
the southwest quarter of Pueblo Lot 1167, according to the map thereof made by James Pascoe
in the year 1870, a copy of which map is filed as Miscellaneous Map No. 36 in the office of
the County Recorder of San Diego County, California, lying southerly of the right of way of
the Atchison, Topeka & Santa Fe Railway Company, be, and the same is hereby accepted on
the conditions therein expressed;

And the City Clerk of said City is hereby authorized and directed to file the said deed of record in the office of the County Recorder of San Diego County, California,

together with a certified copy of this resolution.

RESOLUTION NO. 72423

BE IT RESOLVED by the Council of the City of San Diego, as follows:
That the deed of Sam A. Claggett as Tax Collector of the County of San Diego,
bearing date September 16, 1940, conveying to said City Lots 44 to 51, inc., and Lot 59
(Ex. Elec. Ry. Co.), Block 103, in Ocean Bay Beach, and all NW of NEly prolongation of line
between Lots 34 and 35 (Ex Street), in Lot 60, Block 103, said Ocean Bay Beach, according
to official map thereof on file in the office of the County Recorder of San Diego County,
California, be, and the same is hereby accepted on the conditions therein expressed;
And the City Clerk of said City is hereby authorized and directed to file the

And the City Clerk of said City is hereby authorized and directed to file the said deed of record in the office of the County Recorder of San Diego County, California,

together with a certified copy of this resolution.

RESOLUTION NO. 72424

BE IT RESOLVED by the Council of the City of San Diego, as follows:

That the deed of Sam A. Claggett as Tax Collector of the County of San Diego,
bearing date September 16, 1940, conveying to said City Lots 85 to 88, inc.; 95 to 99, inc.;
101, 103, 104, 108 to 116, inc.; 122 to 129, inc.; 131, 136, 137, 139, 140, 142 to 145, inc.;
in Addition No. 1 to City Gardens, according to official map thereof on file in the office
of the County Recorder of San Diego County, California, be, and the same is hereby accepted
on the conditions therein expressed;

And the City Clerk of said City is hereby authorized and directed to file the said deed of record in the office of the County Recorder of San Diego County, California, to-

gether with a certified copy of this resolution.

RESOLUTION NO. 72425

BE IT RESOLVED by the Council of the City of San Diego, as follows:
That the deed of Sam A. Claggett as Tax Collector of the County of San Diego,
bearing date September 16, 1940, conveying to said City of San Diego, in Pueblo Lands; und.
one-half of Lot 213 and und. one-half of Lot 213; SW 1/2 of Lot 216; SE 1/2 of NE 1/2 of
Lot 216; NW 1/2 of NE 1/4 of Lot 216 (Ex. St.); Lot 217 (Ex. NE 50 ft. St.); W 1/2 of Lot
245; SW 1/2 of SE 1/2 of Lot 246; (Ex. SWly 50 ft. St.); NE 1/2 of SE 1/2 of Lot 246; NW
1/2 of Lot 246 (Ex. SW 50 Ft. St.); Lot 247 (Ex. SWly 50 ft. St.); und. one-half of N 1/2
of NE 1/4 of Lot 258; und. one-half of N 1/2 of NE 1/4 of Lot 258; N 1/2 of SE 1/2 of Lot
258; SWly 330 ft. of SW 1/4 of Lot 258; und. one-half of N 1/2 of S 1/2 of SW 1/4 Lot 258;
und. one-half of N 1/2 of S 1/2 of SW 1/4 Lot 258; Lot 299; and Lot 300 (Ex. Morena Blvd.
and Ex. NWly 25 ft. SWly of Morena Blvd.) (street), be, and the same is hereby accepted on
the conditions therein expressed;

And the City Clerk of said City is hereby authorized and directed to file the said deed of record in the office of the County Recorder of San Diego County, California,

together with a certified copy of this resolution.

RESOLUTION NO. 72426

BE IT RESOLVED by the Council of the City of San Diego, as follows:
That the deed of Sam A. Claggett as Tax Collector of the County of San Diego,
executed in favor of The City of San Diego, bearing date September 16, 1940, conveying to
said City Lots 1 to 4, Inc., Block 350; Lot 4 (Ex. N. E. 25 Ft. of S.E. 50 ft.) Block 351;
NEly 25 ft. of SEly 50 ft. of Lot 4, Block 351; Lots 1 and 2, Block 352; Lots 1 to 4, Inc.,
Block 359; Lots 3 and 4, Block 384; Lot 3, Block 388; Lot 4, Block 388; Lot 1, Block 443;
Lot 3, Block 443, in Old San Diego, according to official map thereof on file in the office
of the County Recorder of San Diego County, California, be, and the same is hereby accepted
on the conditions therein expressed;

And the City Clerk of said City is hereby authorized and directed to file the said deed of record in the office of the County Recorder of San Diego County, California,

together with a certified copy of this resolution.

RESOLUTION NO. 72427

BE IT RESOLVED by the Council of the City of San Diego, as follows: That the deed of Sam A. Claggett as Tax Collector of the County of San Diego, executed in favor of The City of San Diego, bearing date September 16, 1940, conveying to said City Dots 1 to 17, Inc., Block 14; Lots 25 to 29, Inc., Block 14; Lots 45 to 48, Inc., Block 14 and Lots 14 to 24, Inc., Block 17, in Bayside, according to official map thereof on file in the office of the County Recorder of San Diego County, California, be, and the same is hereby accepted on the conditions therein expressed;

And the City Clerk of said City is hereby authorized and directed to file the said deed of record in the office of the County Recorder of San Diego County, California,

together with a certified copy of this resolution.

RESOLUTION NO. 72428

BE IT RESOLVED by the Council of the City of San Diego, as follows: That the deed of Sam A. Claggett as Tax Collector of the County of San Diego, executed in favor of The City of San Diego, bearing date September 16, 1940, conveying to said City Lots 7, 8 and 15, Block 1; Lots 6 to 15, Inc., Block 3; Lot 14, Block 6; Lots 1 and 20 to 23, Inc., Block 7; Lots 1 to 32, Inc., Block 14 and Lots 1 to 30, Inc., Block 15, Inc., Drugher a Subdivision according to office of the County of San Diego, in Drucker's Subdivision, according to official map thereof on file in the office of the County Recorder of San Diego County, California, be, and the same is hereby accepted on the conditions therein expressed;

And the City Clerk of said City is hereby authorized and directed to file the said deed of record in the office of the County Recorder of San Diego County, California, to-

gether with a certified copy of this resolution.

RESOLUTION NO. 72429
BE IT RESOLVED by the Council of the City of San Diego, as follows: That the deed of Sam A. Claggett as Tax Collector of the County of San Diego, executed in favor of The City of San Diego, bearing date September 16, 1940, conveying to said City Lots 1 to 48, Inc., Block A; Lots 1 to 21, Inc., 26 to 44, Inc., Lots 47, 49 and 50, Block B; Lots 1 to 13, Inc., Lots 16 to 25, Inc., Block "C"; Lots 40 to 50, Inc., Block "C"; Lots 25 to 35, Inc., Lots 38 to 43, Inc., and 45 to 49, Inc., Block "D", in Pacific View, according to official map thereof on file in the office of the County Recorder of San Diego County Collifornia has and the county according to official map thereof on file in the office of the County Recorder of San Diego County Collifornia has and the county Recorder of San Diego County, California, be, and the same is hereby accepted on the conditions therein expressed;

And the City Clerk of said City is hereby authorized and directed to file the said deed of record in the office of the County Recorder of San Diego County, California,

together with a certified copy of this resolution.

RESOLUTION NO. 72430

BE IT RESOLVED by the Council of the City of San Diego, as follows:

That the deed of Sam A. Claggett as Tax Collector of the County of San Diego,
executed in favor of The City of San Diego, bearing date September 16, 1940, conveying to
said City Lots 4, 8, 10, 30, 33, 36, 46, 63, 65 and 66, in City Gardens, according to official map thereof on file in the office of the County Recorder of San Diego County, California, be, and the same is hereby accepted on the conditions therein expressed; And the City Clerk of said City is hereby authorized and directed to file the said deed of record in the office of the County Recorder of San Diego County, California, together with a certified copy of this resolution.

RESOLVED by the Council of the City of San Diego, as follows: The application of El Cortez Sky Room, by A. F. Ohl, for license to conduct public dance at 702 Ash Street, on premises where intoxicating liquor is sold, is hereby granted, subject to compliance with existing regulations.

RESOLUTION NO. 72432

WHEREAS, Mr. Fred A. Rhodes has this day tendered to this Council his resignation as City Manager of The City of San Diego, same to take effect immediately; NOW, THEREFORE, BE IT RESOLVED By the Council of The City of San Diego, as follows:

That the City Council of said City hereby accepts the resignation of Mr. Fred A. Rhodes as such City Manager, same to become effective upon the adoption of this resolution; and

BE IT FURTHER RESOLVED, That this Council is deeply appreciative of the cooperative spirit demonstrated by Mr. Rhodes during this period of National and Municipal Emergency, and by this token expresses to him its sincere thanks for the services so ably rendered as such City Manager.

Approved as to form by D. L. AULT Passed and adopted by the said Council of the said City of San Diego, California,

this 8th day of October, 1940, by the following vote, to-wit: YEAS - Councilmen: Simpson, Weggenman, Housh, Fish, Knox, Flowers and Mayor Benbough

NAYS - Councilmen: None

ABSENT-Councilmen: None

(SEAL)

ATTEST: P. J. BENBOUGH Mayor of the City of San Diego, California FRED W. SICK City Clerk of the City of San Diego, California

By AUGUST M. WADSTROM, Deputy

I HEREBY CERTIFY that the above and foregoing resolution was passed by the Council of the said City of San Diego, at the time and by the vote, above stated. FRED W. SICK

(SEAL)

City Clerk of the City of San Diego, California By AUGUST M. WADSTROM,

Deputy

RESOLUTION NO. 72433

WHEREAS, Mr. Fred A. Rhodes having this day resigned as City Manager of The City of San Diego, a vacancy now exists in that department; and WHEREAS, satisfactory arrangements have heretofore been made for the appointment of Mr. Walter W. Cooper to said position to succeed Mr. Rhodes; NOW, THEREFORE,

> BE IT RESOLVED By the Council of The City of San Diego, as follows: That Walter W. Cooper, of Berkeley, California, be, and he is hereby appointed

City Manager of The City of San Diego, at an annual salary of Twelve Thousand Dollars (\$12,000.00), payable semi-monthly.

Approved as to form by D. L. AULT

Passed and adopted by the said Council of the said City of San Diego, California, this 8th day of October, 1940, by the following vote, to-wit:

YEAS - Councilmen: Simpson, Weggenman, Housh, Fish, Knox, Flowers and Mayor Benbough

NAYS - Councilmen: None ABSENT-Councilmen: None

(SEAL)

ATTEST: P.J.BENBOUGH Mayor of the City of San Diego, California FRED W. SICK

City Clerk of the City of San Diego, California By AUGUST M. WADSTROM,

I HEREBY CERTIFY that the above and foregoing resolution was passed by the Council

of the said City of San Diego, at the time and by the vote, above stated.

(SEAL)

FRED W. SICK City Clerk of the City of San Diego, California By AUGUST M. WADSTROM,

Deputy

RESOLUTION NO. 72434

WHEREAS, there has been filed in the office of the City Clerk of The City of San Diego communication from Walter W. Cooper, requesting to be relieved from his contract of employment as Public Utility Statistician and Utility Rate Counsel; NOW, THEREFORE,

BE IT RESOLVED By the Council of The City of San Diego, as follows: That the contract between The City of San Diego and Walter W. Cooper, dated July 27, 1940, on file in the office of the City Clerk of said City, be and the same is hereby terminated as of this date, to-wit: October 8, 1940.

BE IT FURTHER RESOLVED, that the City Auditor and Comptroller be, and he is hereby authorized and directed to honor a requisition for the sum of \$95.89, being balance due Mr. Cooper under his said contract of employment for the period ending October 7, 1940; said requisition to be drawn against Item 2392, General Appropriations, as provided by Section 34 of Ordinance No. 1880 (New Series).

Approved as to form by D. L. AULT Passed and adopted by the said Council of the said City of San Diego, California,

this 8th day of October, 1940, by the following vote, to-wit: YEAS - Councilmen: Simpson, Weggenman, Housh, Fish, Knox, Flowers and Mayor Benbough

NAYS - Councilmen: None

ABSENT-Councilmen: None

(SEAL)

ATTEST: P.J.BENBOUGH Mayor of the City of San Diego, California FRED W. SICK

City Clerk of the City of San Diego, California By AUGUST M. WADSTROM,

Deputy

I HEREBY CERTIFY that the above and foregoing resolution was passed by the Council of the said City of San Diego, at the time and by the vote, above stated. FRED W. SICK

(SEAL)

City Clerk of the City of San Diego, California By AUGUST M. WADSTROM,

I HEREBY CERTIFY that the above and foregoing is a full, true and correct copy of Resolutions Nos. 72383 to 72434 of the Resolutions of the City of San Diego, California, as

passed and adopted by the Council of said City on the 8th day of October, 1940. FRED W. SICK City Clerk of the City of San Diego, California

Helen in Willia Deputy

RESOLUTION NO. 72435

BE IT RESOLVED by the Council of the City of San Diego, as follows: The petition of residents, bearing Document No. 323657, relative to alleged zone violation at 3195 Kalmia Street is hereby referred to the City Attorney to take action to force compliance with the zoning ordinance in effect covering the property at that address.

RESOLUTION NO. 72436

BE IT RESOLVED by the Council of the City of San Diego, as follows: The verbal protests of Tudor Scripps, representing F. T. Scripps and Al Frost; F. T. Kinnie, representing the Atchison, Topeka & Santa Fe Railway Co.; Emie Lengfelder; Al Frost; J. R. Lowe, representing the San Diego and Arizona Railway Co.; the protest of John W. Allen, filed in the office of the City Clerk on October 14, 1940, under Document No. 323692, against the Engineer's estimate on the cost for the proposed work of improving Market Street, between the east line of Pacific Highway and the southerly prolongation of the east line of State Street, by the installation of an ornamental lighting system, be and they are hereby sustained.

BE IT FURTHER RESOLVED, that the proceedings heretofore taken for said proposed improvement be, and they are hereby abandoned.

RESOLUTION NO. 72437 BE IT RESOLVED by the Council of the City of San Diego, as follows: The protest of William A. Northridge, et al., filed in the office of the City Clerk on October 2, 1940, under Document No. 323427, and the protest of Ewart W. Goodwin, filed in the office of the City Clerk on October 15, 1940, under Document No. 323699, against the work of constructing sidewalk and otherwise improving Main Street between the east line of 32nd Street and the southeasterly boundary line of the City of San Diego, under Resolution of Intention No. 72211, be, and said protests are and each of them is hereby overruled and denied, and all other protests be and they are hereby overruled and denied.

RESOLUTION NO. 72438 BE IT RESOLVED by the Council of the City of San Diego, as follows: The protest of John Eastman, filed in the office of the City Clerk on October 14, 1940, under Document No. 323680, the protest of Edith M. Peterson, filed in the office of

the City Clerk on October 14, 1940, under Document No. 323651, against the work of paving and otherwise improving the Alley in Block 12, Subdivision of Lots 20 to 50, Block N, Teralta, under Resolution of Intention No. 72249, be, and said protests are and each of them is hereby overruled and denied, and all other protests be and they are hereby overruled and denied.

RESOLUTION NO. 72439

CONFIRMING THE CITY ENGINEER'S ASSESSMENT NO. 1710 for work upon the Alley in Block 169, University Heights, in the City of San Diego, California, under Resolution of Intention No. 71484.

Notice of the time and place fixed for the hearing of appeals in the matter of Assessment No. 1710, made by the City Engineer of said City to cover the cost and expenses of the work done upon the Alley in Block 169, University Heights, in said City under Resolution of Intention No. 71484, adopted by the Council on the 28th day of May, 1940, having been duly given and made in the manner required by law, and the legal time for filing such appeals and the time fixed for hearing thereon having passed and elapsed, and no appeals in the matter of said assessment having been filed, and the Council being satisfied with the correctness of said assessment; NOW, THEREFORE,

BE IT RESOLVED by the Council of The City of San Diego, that the said Assessment No. 1710 of the said City Engineer made to cover the cost and expenses of the work done upon the Alley in Block 169, University Heights, within the limits as described in said Resolution of Intention No. 71484, be, and the same is hereby approved and confirmed and the City Engineer is hereby authorized to attach his warrant thereto and record the same in the manner and form required by law. Said warrant shall bear date of this order.

RESOLUTION NO. 72440

BE IT RESOLVED by the Council of the City of San Diego, as follows: Permission is hereby granted to Sarah E. Brittingham, 2126 Albatross Street, to erect an addition to the existing residence on the north 15 feet of the east 60 feet of Lot H, and the south 25 feet of the east 60 feet of Lot I Block 251 Horton's Addition, with a side yard of 3 feet, a rear yard of 8 feet and a lot coverage of 50 per cent.

Variance to the restrictions of Section 8a of Ordinance No. 8924 as amended, be

and it is hereby granted on the property mentioned above.

RESOLUTION NO. 72441

BE IT RESOLVED by the Council of the City of San Diego, as follows: Permission is hereby granted to D. C. Busby, 4794 Kansas Street, to erect an apartment over a garage, on the easterly 100 feet of Lots 47 and 48 Block H University Heights, with a side yard of 0 feet for the garage below, a rear yard of 10 feet and a lot coverage of 50 per cent.

Variance to the restrictions of Section 8a of Ordinance No. 8924, as amended, be

and it is hereby granted on the property mentioned above.

RESOLUTION NO. 72442

BE IT RESOLVED by the Council of the City of San Diego, as follows: Permission is hereby granted to Mary W. Jones, 4214 Madison Avenue, to erect a one-room addition to the existing residence on the east 50 feet of Lot 6 Block A East Kensington Park, with a side yard of 5 feet, a rear yard of 10 feet and a lot coverage of 50 per cent.

Variance to the restrictions of Section 8a of Ordinance No. 8924, as amended, be

and it is hereby granted on the property mentioned above.

RESOLUTION NO. 72443

BE IT RESOLVED by the Council of the City of San Diego, as follows: The communication from Miss Florence Chambers, Chairman of Recreation, Mission Beach Chamber of Commerce, and other communications, urging the City of San Diego to re-open the municipal pool at Mission Beach be, and they are hereby referred to the City Manager, looking toward the re-opening of said pool.

RESOLUTION NO. 72444

BE IT RESOLVED by the Council of the City of San Diego, as follows: Permission is hereby granted to Horace S. Hayden, 3405 Fourth Avenue, to maintain a Neon sign 2'6" x 10' in size, on the W-1/2 of Block 419 Horton's Addition and Lot 3 Block 6 Loma Grande, not closer to the property line of Fourth Avenue than 3'3"; provided that the top of the sign be not more than 5 feet from the ground.

The provisions of setback ordinance No. 12321 be and they are hereby suspended on

the property mentioned above.

RESOLUTION NO. 72445

BE IT RESOLVED by the Council of the City of San Diego, as follows: Permission is hereby granted to George Roy Stevenson, 1816 Sheridan Avenue, to erect a residence on Lot 8 Randolph Terrace, not closer to Randolph Street than 5 feet. The provisions of Setback ordinance No. 12321 be and they are hereby suspended on the property mentioned above.

RESOLUTION NO. 72446

BE IT RESOLVED by the Council of the City of San Diego, as follows: Permission is hereby granted to Susanna S. Head, by C. M. Head, 3720 Utah Street, to erect a residence and garage on Lots 11 and 12 Block 8 Culverwell's & Taggart's Addition, and adjoining portions of 22nd Street closed, not closer to the property line on 22nd Street than 5 feet.

The provisions of setback ordinance No. 12321 be and they are hereby suspended on the property mentioned above.

R E S O L U T I O N NO. 72447

BE IT RESOLVED by the Council of the City of San Diego, as follows:
Resolution No. 72158, adopted by the Council on September 3, 1940, granting Edna
May Martin, 4557-1/2 Terrace Drive, permission to divide Villa Lot 164 Normal Heights into four parcels, be and it is hereby amended, as follows:

Permission be and it is hereby granted to divide Villa Lot 164 Normal Heights to provide for two parcels fronting on Mountain View Drive to be 45 feet each on Mountain View and extending back 112 feet; one parcel facing on Copley with 56 feet frontage by 90 feet in depth, and the balance to be left in one parcel, as shown on sketch contained in Document No. 323683, being a communication from said Edna May Martin under date of October 4, 1940.

Variance to the restrictions of Ordinance No. 12989 be and it is hereby granted on the property mentioned above; provided that only one house is built on each 5000 square

feet of area.

RESOLUTION NO. 72448

BE IT RESOLVED by the Council of the City of San Diego, as follows: Permission is hereby granted to Griffith Co., by A. E. Kelly, California Theatre Building, Agent, to erect two single-family residences on Lots 4 and 5 Block 1 Roseville Heights, facing the houses on UllmannStreet instead of Akron Street, as shown on sketch attached to Document No. 323686.

Variance to the restrictions of Ordinance No. 32 New Series, be and it is hereby

granted on the property mentioned above.

RESOLUTION NO. 72449

BE IT RESOLVED by the Council of the City of San Diego, as follows: Permission is hereby granted to Vivian R. Wood, 4329 Copeland Avenue, to erect an addition to the front of the existing dwelling on Lots 17 and 18 Block 3 Wilshire Place, not closer to the front property line than 9 feet 10 inches, for use as a beauty parlor. Variance to the restrictions of Ordinance No. 12988 be and it is hereby granted on the property mentioned above.

RESOLUTION NO. 72450

BE IT RESOLVED by the Council of the City of San Diego, as follows: The petition of Mrs. Elva Maynard, 7002 Mohawk Street, for variance to the restrictions of Ordinance No. 13558 for permission to operate a restaurant on the South half of Lots 21-24 Block 10 La Mesa Colony, be and it is hereby denied.

RESOLUTION NO. 72451

BE IT RESOLVED by the Council of the City of San Diego, as follows: Permission is hereby granted to Kelley Laundry Co., 1912 India Street, by Wilbur S. Kelley, Jr., Vice President, to build an addition to its existing laundry on Lots 10 and 11 Block 42 Middletown.

Variance to the restrictions of Ordinance No. 12987 be, and it is hereby granted on the property mentioned above.

The petition of San Diego Unified School District, by R. C. Dailard, et al., for the closing of Capistrano Street and Mendota Street, between Macaulay Street and Lowell Street Extension, as shown on Maps Nos. 5894L and 5799L on file in the City Engineer's office and the Alleys in Blocks 2 and 1 from the edge of Lot 10 eastward, be and it is hereby granted, excepting from the closings those portions of the streets and alleys within the lines of the proposed extension of Lowell Street and Narragansett Avenue.

The City Engineer is directed to furnish this Council with a description of the district of lands to be affected and benefited by, and to be assessed to pay the costs,

damages and expenses of said closing.

 $\tt R$ E S O L U T I O N NO. 72453 BE IT RESOLVED by the Council of the City of San Diego, as follows: The week of October 21, 1940 being observed throughout the State of California as DENTAL HEALTH WEEK, this Council recognizing this important phase of public health, hereby goes on record as endorsing said DENTAL HEALTH WEEK.

BE IT FURTHER RESOLVED, that the City Clerk be and he is hereby authorized and directed to send a certified copy of this resolution to J. Edwin Armstrong, D.D.S., chairman public relations committee of the San Diego County Dental Society, Bank of America Building

RESOLUTION NO. 72454

BE IT RESOLVED by the Council of the City of San Diego, as follows: The communication from San Diego Highway Development Assn., by Thomas M. Hamilton, President, regarding meetings of the Association, and requesting the Council to assign one or more of its members and a member or members of the administrative personnel to attend each meeting of the State Highway Commission, be and said communication is hereby referred to Council conference.

RESOLUTION NO. 72455

BE IT RESOLVED by the Council of the City of San Diego, as follows: The petition of Ace Lumber Company for increase in length of loading zone at 3136 Kettner Boulevard from eighteen feet to thirty-six feet, be and it is hereby granted. The City Manager is hereby authorized and directed to cause said loading zone to be painted.

RESOLUTION NO. 72456

BE IT RESOLVED by the Council of the City of San Diego, as follows: The recommendation of the Traffic Commission that "Signal Ahead" be painted on the pavement and similar notices be placed on posts at the curb, warning motorists of the traffic signal at Pacific Highway and Cedar Street, be and it is hereby adopted.

The City Manager is hereby authorized and directed to comply with the recommendation, and cause said wording to be painted on the pavement and notices erected on posts

at the curb.

RESOLUTION NO. 72457

BE IT RESOLVED by the Council of the City of San Diego, as follows: The petition for establishment of a two-hour parking zone on Sixth Avenue between Beech and Date Streets, be and it is hereby denied, as recommended by the Traffic Commission

RESOLVED by the Council of the City of San Diego, as follows: The recommendation of the Traffic Commission that taxicab ordinance No. 1738 N.S. be amended, be and it is hereby adopted, and the City Attorney is hereby authorized and

directed to prepare the following ordinance amending said Ordinance No. 1738 N.S.:

1. That Section 2, paragraph c, be amended to provide that no applicant to obtain a permit to oerate a taxicab in San Diego shall be considered unless and until he shall have been a continuous resident of the County of San Diego for at least sixty days immediately preceding the application; providing, however, that a temporary permit only shall be granted for a period not to exceed sixty days, after which time said license shall be made permanent if, after investigation, the applicant is found to be a fit and proper person.

2. That the first sentence of Section 5, paragraph d, be amended to read: "Rates. It shall be unlawful for the owner or driver of any taxicab, as defined in Section 1 of this ordinance, to fix a rate in excess of fifty cents (\$.50) for the first mile and twenty cents

(\$.20) for each additional mile or fraction thereafter.

RESOLUTION NO. 72459

BE IT RESOLVED by the Council of the City of San Diego, as follows: The communication from Ryan Aeronautical Company, addressed to Dr. Clarence E. Rees, chairman of the Traffic Commission, and the recommendation from the Traffic Commission, bearing Document No. 323676, attached thereto regarding the installation of traffic signals at Pacific Highway and Laurel Street and the stationing of traffic officers at that intersection, be and said communications are hereby referred to the City Manager for recommendation.

RESOLUTION NO. 72460

BE IT RESOLVED by the Council of the City of San Diego, as follows: The communication from the Traffic Commission offering to submit plan for revision of loading and unloading zones in the central business district to the Mayor and Council in conference be, and said communication, bearing Document No. 323671, be and it is hereby referred to conference.

Mayor P. J. Benbough is hereby authorized and directed to call such a conference and notify interested persons of the date and place thereof.

RESOLUTION NO. 72461

BE IT RESOLVED by the Council of the City of San Diego, as follows: The communication from the Traffic Commission, bearing Document No. 323663, and map attached thereto, recommending revision of parking restrictions, and that there be no other thirty-minute parking zone than the one shown on three sides of the Post Office building, be and it is hereby referred to the City Attorney for an ordinance adopting the plan.

RESOLUTION NO. 72462

BE IT RESOLVED by the Council of the City of San Diego, as follows: The communication from the Traffic Commission, bearing Document No. 323664, recommending the assignment of additional officers to the Traffic Division of the Police Department, be and it is hereby referred to the City Manager for report.

RESOLUTION NO. 72463

BE IT RESOLVED by the Council of the City of San Diego, as follows: The communication from the Traffic Commission, bearing Document No. 323665, re City chauffeur licenses, making the following recommendations:

First, that the Chief of Police be instructed, through the proper channel, to make a very careful investigation of the past history of all applicants when these licenses come

up for renewal before reissuing licenses. Second, that an ordinance be passed providing that, whenever any holder of a City chauffeur license shall be charged with a felony, that license shall be temporarily suspended until the final determination of the case. is hereby referred to the City Manager with the recommendation of approval of the Council.

RESOLUTION NO. 72464

BE IT RESOLVED by the Council of the City of San Diego, as follows: The City Manager and Director of Public Works are hereby notified that an obligation on the part of the City of San Diego exists for the opening of Palm Street and Vine Street in the vicinity of the tidelands, and that the Council recommends such opening.

RESOLUTION NO. 72465

BE IT RESOLVED by the Council of the City of San Diego, as follows: The Council recommends to the City Manager that the three traffic lights heretofore considered for installation on Pacific Highway be installed.

RESOLUTION NO. 72466
BE IT RESOLVED by the Council of the City of San Diego, as follows: The interested City departments are hereby authorized and directed to accept the amounts shown below for delinquent street improvement bonds held in Mount Hope Cemetery Fund as recommended by the City Funds Commission, under Document No. 323703: Bonds 24, 25, 26, 27, Series 599 - amount offered by San Diego Securities Company \$202.14.

RESOLUTION NO. 72467

BE IT RESOLVED by the Council of the City of San Diego, as follows: The communication from the Director of Public Works, recommending extension of contract for one year from October 31, 1940, with Spreckels Theatre (Theatrical Enterprises Corp.) for the placing and maintaining trash receptacles on the streets, be and it is hereby referred to the City Manager with power to act.

RESOLUTION NO. 72468

BE IT RESOLVED by the Council of the City of San Diego, as follows: Permission is hereby granted to Fourth Church of Christ, Scientist, to erect one

directional sign at the southwest corner of Cave Street and Exchange Place, and one directional sign at the southwest corner of Torrey Pines Road and Ivanhoe Street, at their own expense. The size and design shall be subject to approval of the City Manager.

RESOLUTION NO. 72469

BE IT RESOLVED by the Council of the City of San Diego, as follows: The recommendation of the City Manager that the request of James G. Hendricks, Chairman of Draft Board 163, for the use of the old City Hall on the following basis, be and it is hereby granted:

The rent shall be \$1.00 per year and conditioned upon the payment by the draft board of all utility bills and any other incidental expenses that may be involved in the use of the building for the purpose indicated; and the further condition that the building be returned to the City, at any time that the City may require it, in as good condition as at the date of the lease.

The City Attorney is hereby authorized and instructed to prepare a lease for the purposes and on the conditions as outlined above.

RESOLUTION NO. 72470

WHEREAS, the United States in connection with its National Defense Program is contemplating the immediate establishment of a cavalry cantonment near the Mexican border in the vicinity of the City's Morena Reservoir, and desires to take its requirements of water for said cantonment from said Morena Reservoir; and

WHEREAS, the establishment of such a cavalry cantonment will afford a valuable

protection to the City's said reservoir; NOW, THEREFORE,

BE IT RESOLVED By the Council of The City of San Diego, as follows: That the application of the United States to take its water requirements from Morena Reservoir for the cavalry cantonment to be established in the vicinity of Morena Reservoir, be, and the same is hereby granted upon the following terms and conditions, towit:

That the expense of installing and operating a pipeline, meter, pumps and water treatment facilities shall be borne by the United States, and that the United States shall pay for all water taken by it from said source the same rate that it pays for water used by its other governmental agencies receiving water from the City, as set forth in paragraph 4 of Ordinance No. 1482 (New Series) of the ordinances of The City of San Diego establishing water rates for services and water furnished by The City of San Diego.

Presented by WALTER W. COOPER

Approved as to form by H. B. DANIEL Passed and adopted by the said Council of the said City of San Diego, California, this 15th day of October, 1940, by the following vote, to-wit:

YEAS - Councilmen: Simpson, Weggenman, Housh, Fish, Knox, Flowers and Mayor Benbough

NAYS - Councilmen: None ABSENT-Councilmen: None

(SEAL)

ATTEST: P.J.BENBOUGH Mayor of the City of San Diego, California FRED W. SICK

City Clerk of the City of San Diego, California By AUGUST M. WADSTROM,

Deputy I HEREBY CERTIFY that the above and foregoing resolution was passed by the Council of the said City of San Diego, at the time and by the vote, above stated.

(SEAL)

FRED W. SICK City Clerk of the City of San Diego, California By AUGUST M. WADSTROM,

Deputy

RESOLUTION OF INTENTION NO. 72471 Cóast Boulevard South

BE IT RESOLVED, By the Council of The City of San Diego, that the public interest and convenience of said City require the closing up of a portion of the street hereinafter

BE IT FURTHER RESOLVED, that it is the intention of said Council to order the closing of all that portion of COAST BOULEVARD SOUTH bounded and described as follows: Commencing at the northeasterly corner of Lot 25, Block 16, La Jolla Park, according to the map thereof No. 352, filed for record in the office of the County Recorder of San Diego County, California, said point of commencement being on the westerly line of Prospect Street, from which said spoint of commencement the northerly line of said Lot 25 bears N 86° 38' 00" W; thence southerly along the arc of a curve concaved easterly having a radius of 425.00 feet and whose center bears N 86° 33' 10" E from said point of commencement a distance of 6.16 feet to a point; thence S 4° 16' 40" E tangent to said curve a distance of 58.91 feet to the point of a tangent curve concaved westerly having a radius of 20.00 feet; thence southerly along the arc of the last described curve to an intersection with the southerly line of said Lot 25, the true point of beginning, said true point of beginning being on the northerly line of said Coast Boulevard South; thence continuing southwesterly along the arc of the last described curve to the point of a compound curve concaved northerly having a radius of 92.00 feet and whose center bears N 11° 52' 00" W from said last described point; thence westerly and northwesterly along the arc of the last described curve a distance of 76.83 feet to a point; thence N 54° 01' 00" W tangent to the last described curve a distance of 59.70 feet to the southwesterly corner of said Lot 25 from which corner the westerly line of said Lot 25 bears N 3° 22' 00" E; thence southeasterly and easterly along the southwesterly and southerly line of said Lot 25, being also along the northeasterly and northerly line of said Coast Boulevard South, to the true point of beginning.

That it is not deemed necessary that any land be taken therefor. That the exterior boundaries of the district of lands in said City to be affected by said work and improvement, and to be assessed to pay the damages, costs and expenses thereof, are described as follows:

Beginning at the northeasterly corner of Lot 25, Block 16, La Jolla Park, according to the map thereof No. 352, filed for record in the office of the County Recorder of San Diego County, California; thence southerly along the easterly line of said Lot 25 to the southeasterly corner thereof; thence westerly and northwesterly along the southerly and southwesterly line of said Lot 25 to the southwesterly corner thereof; thence northerly along the westerly line of said Lot 25 to the northwesterly corner thereof; thence easterly along the northerly line of said Lot 25 to the point of beginning; excepting therefrom all public streets, roads, alleys, avenues and highways.

That The San Diego Union, a daily newspaper published and circulated, and of general circulation, in the said City of San Diego, be, and it is hereby designated as the newspaper in which the Director of Public Works of said City shall cause to be published in the manner and form required by law, notice of the passage of this Resolution of Intention, and the said Director of Public Works is hereby directed to cause notices of the passage of this resolution to be posted in the manner and form required by law, and to cause a notice similar in substance to be published in said newspaper for a period of ten days in the manner required by law.

Passed and adopted by the said Council of the said City of San Diego, California,

this 15th day of October, 1940, by the following vote, to-wit:

YEAS - Councilmen: Simpson, Weggenman, Housh, Fish, Knox, Flowers and Mayor Benbough

NAYS - Councilmen: None ABSENT-Councilmen: None

(SEAL)

ATTEST: P.J.BENBOUGH
Mayor of the City of San Diego, California

FRED W. SICK
City Clerk of the City of San Diego, California
By AUGUST M. WADSTROM,

Deputy

I HEREBY CERTIFY that the above and foregoing resolution was passed by the Council of the said City of San Diego, at the time and by the vote, above stated.

(SEAL)

FRED W. SICK
City Clerk of the City of San Diego, California
By AUGUST M. WADSTROM,

Deputy

R E S.O L U T I O N NO. 72472

BE IT RESOLVED by the Council of the City of San Diego, as follows:
The petition of residents for the removal of a laundry operated at 3251 L Street,
is hereby referred to the City Attorney, together with reports of the City Planning Engineer
The Boiler Inspector and communication from Edward C. Hall, for an opinion if the occupancy
of the premises has been abandoned for laundry purposes.

RESOLUTION NO. 72473 Alley in Block K, Altadena.

BE IT RESOLVED, by the Council of the City of San Diego, as follows:
That the plans, drawings, typical cross-sections, profiles and specifications for
the grading and paving of the ALLEY IN BLOCK K, ALTADENA, in said City, between the north
line of Redwood Street and the south line of Thorn Street, as prepared by the City Engineer
of The City of San Diego and filed in the office of the City Clerk of said City on September
23, 1940, under Document No. 323174, be, and the same are hereby approved and adopted as the
official plans, drawings, typical cross-sections, profiles and specifications for the said
work and improvement.

BE IT FURTHER RESOLVED, that that certain Plat No. 1804, showing the exterior boundaries of the district to be included in the assessment for the work and improvement upon the said alley hereinabove mentioned, be, and the same is hereby approved; and the City Clerk of said City is hereby directed to file said plat in the office of the City Engineer

of said City.

RESOLUTION OFINTENTION NO. 72474 Alley in Block K, Altadena.

RESOLVED, that it is the intention of the Council of The City of San Diego, California, to order the following work to be done and improvement to be made in said City, to-wit:

That a portion of the ALLEY IN BLOCK K, ALTADENA, in said City, between the north line of Redwood Street and the south line of Thorn Street, be graded, and the subgrade prepared and paved with a one and one-half inch asphalt concrete wearing surface laid upon a two and one-half inch asphalt concrete base.

All of the said work hereinbefore generally described shall be constructed in the manner, at the locations, within the limits, of the materials, and of the dimensions as shown upon and in accordance with the plans, profiles, drawings, typical cross-sections and specifications therefor contained in Document No. 323174, on file in the office of the City Clerk of said City, and copies of which are on file in the office of the City Engineer of said City, and by this reference thereto all said plans, profiles, drawings, typical cross-

sections and specifications are made a part hereof.

The said Council hereby determines and declares that serial bonds shall be issued to represent each assessment of twenty-five dollars or more remaining unpaid after the full expiration of thirty days from the date of the warrant, to represent the expenses of said work and improvement. Said serial bonds shall extend over a period ending nine years from the second day of January next succeeding the fifteenth day of the next October following their date, and an even annual proportion of the principal sum thereof shall be payable by coupon on the second day of January every year after the fifteenth day of the next October following their date until the whole is paid. Said bonds shall bear interest at the rate of six per cent per annum, interest payable semi-annually by coupon, on all sums unpaid until the whole of said principal and interest are paid. Said bonds shall be issued and the principal and interest thereof shall be paid under and in pursuance of the Improvement Act of 1911, and amendments thereto.

That the contemplated work and improvement hereinbefore mentioned is in the opinion of said Council of more than local and ordinary public benefit, and the expenses of such work and improvement are made chargeable upon the district hereinafter described, and said Council does hereby declare said district to be the district benefited by said work and improvement, and to be assessed to pay the costs and expenses thereof. Said district is described as follows, to-wit: All that real property in the said City of San Diego included within the exterior boundary lines of said district, as shown upon that certain plat No. 1804, indicating the exterior boundary lines of such district, which plat, approved by the Council, is on file in the office of the City Engineer of said City; excepting therefrom all public streets, roads, alleys, avenue and highways. Reference is hereby made to said plat for a

particular description of such district.

The Council in accordance with the provisions of Art. XII of the Charter of said City, have ascertained and declared by the adoption of Resolution No. 72345, adopted on the 1st day of October, 1940, that the prevailing rate of per diem wages paid by private employers in the said City of San Diego, for the same quality of service for a day of eight (8) hours for each craft, labor, type of workman or mechanic needed to execute said work, is as follows:

*		_
,	Per 8 hour day	Per hour
Asphalt raker	\$ 5.00	\$ 0.625
Asphalt spreader	5.00	0.625
Auto mechanic	6.00	0.75
Backfill machine operator	6.00	0.75
Blacksmith	6.00	0.75
Blademan	6.00	√ 0 . 75
Bricklayer	12.00	1.50
Bricklayer tender	7.00	0.875
Bulldozer operator	6.00	0.75
Bulldozer operator over 50 HP	10.00	1.25
Carpenter	8.00	1.00
Caulker	6.00	0.75
Cement finisher	10.00	1.25
Clerk	6.00	0.75
	10.00	1.25
Compressor operator Concrete mixerman	7.00	0.875
		0.625
Concrete spreader	5.00	
Concrete tamper	5.00	0.625
Crane operator	9.00	1.125
Driller	7.00	0.875
Drill sharpener	6.00	0.75
Electrician	10.00	1.25
Engineer, hoisting	10.00	1.25
Engineer, asphalt plant	10.00	1.25
Finish machine operator	6.00	0.75
Form setter	6.00	0.75
Jackhammer man	7.00	0.875
Kettleman, asphalt or lead	6.00	0.75
Laborer, common	5.00	0.625
Materialman	6.00	0.75
Pipelayer	6.00	0.75
Plumber	10.00	1.25
Powderman	6.00	0.75
Pumpman	6.00	0.75
Reinforcing steel worker	10.00	1.25
Road grader operator	6.00	0.75
Roller operator	10.00	1.25
Shovel operator, 1 yard and over	10.00	1.25
Shovel operator, less than 1 yard	8.00	1.00
Shovel fireman and watchman	7.00	0.875
Shovel oiler	6.00	0.75
Teamster	5.00	0.625
Tractor operator, over 50 HP	10.00	1.25
Tractor operator, 50 HP and under	6.00	0.75
Time keeper	6.00	0.75
Trenching machine operator	10.00	1.25
Truck driver, 15,500 lbs and under	5.44	0.68
Truck driver, over 15,500 lbs	6.00	0.75
Watchman	5.00	0.625
Welder	11.00	1.375
Skilled labor not above listed	8.00	1.00
Legal holidays, including Sundays	and Saturdays where	crafts work

Legal holidays, including Sundays and Saturdays where crafts work a five day week, and other overtime when permitted by law, to be paid for at the rate of time and one half.

NOTICE IS HEREBY GIVEN, that on Tuesday, the 12th day of November, 1940, at 10:00 A.M., in the Council Chamber of the City Hall of said The City of San Diego, any and all persons having any objections to the proposed work or improvement, to the grade at which said work is to be done, or to the extent of the district to be assessed to pay the costs and expenses of said proposed work or improvement, may appear before said Council and show cause why said proposed improvement should not be carried out in accordance with this Resolution.

That the Clerk of said City be, and he is hereby directed to cause this Resolution of Intention to be published twice in the San Diego Union, a daily newspaper published and circulated in said City, and hereby designated for that purpose by the Council.

That the Clerk of said City be, and is hereby directed to mail notice of the adoption of this Resolution of Intention, postage prepaid, to all persons owning real property proposed to be assessed, whose names and addresses appear on the last equalized County Assessment Roll, at his address as shown upon such roll, and to any person, whether owner in fee or having a lien upon, or legal or equitable interest in any land within said proposed district, who has filed his name and address and the designation of the land in which he is interested with the Clerk of said City, all in the time, form and manner required by law.

The Clerk of said City shall, upon completion of the mailing of said notices, file with the City Council an affidavit setting forth time and manner of the compliance with the above requirements for mailing such notices.

That the City Engineer of said City shall, after the adoption of this Resolution of Intention, cause to be conspicuously posted along the line of said contemplated work or improvement, at not more than three hundred feet in distance apart, but not less than three in all, notices of the passage of this Resolution of Intention, and when the work to be done is only upon an entire crossing or intersection, or any part thereof, he shall cause such notices to be conspicuously posted in front of each quarter block or irregular block liable to be assessed, and when the work is chargeable upon a district, he shall cause such notices to be conspicuously posted upon all open streets within such district at not more than three hundred feet in distance apart on each street so posted; all in the time, form and manner required by law; and thereupon said City Engineer shall cause to be filed in the office of the City Clerk of said City, an affidavit showing the posting of said notices of improvement.

All of the herein proposed work shall be done in pursuance of an Act of the Legislature of the State of California, designated as the "Improvement Act of 1911," approved April 7, 1911, and amendments thereto.

Passed and adopted by the said Council of the said City of San Diego, California, this 15th day of October, 1940, by the following vote, to-wit:

YEAS - Councilmen: Simpson, Weggenman, Housh, Fish, Knox, Flowers and Mayor Benbough NAYS - Councilmen: None

ABSENT-Councilmen: None

ATTEST: P.J.BENBOUGH

Mayor of the City of San Diego, California

FRED W. SICK

City Clerk of the City of San Diego, California By AUGUST M. WADSTROM,

Deputy

I HEREBY CERTIFY that the above and foregoing resolution was passed by the Council of the said City of San Diego, at the time and by the vote, above stated.

(SEAL)

FRED W. SICK
City Clerk of the City of San Diego, California
By AUGUST M. WADSTROM,

RESOLUTION ORDERING WORK No. 72475 Elizabeth Street and Ocean View Boulevard

RESOLVED, By the Council of The City of San Diego, California, that the public interest and convenience require the work hereinafter described to be done, and therefore the said Council hereby orders the following work to be done and improvement to be made in said City, to-wit:

All the improvement described in Resolution of Intention No. 72175, adopted by the Council on September 3, 1940, and on file in the office of the City Clerk of said City for the construction of a sewer main in ELIZABETH STREET and OCEAN VIEW BOULEVARD, in the City of San Diego, California, within the limits and as particularly described in said Resolution of Intention.

For a particular description of the work reference is hereby made to said Resolution of Intention.

The costs and expenses of said work and improvement are to be assessed upon the district which is more particularly described in said Resolution of Intention.

The said Council determined that serial bonds extending over a period ending nine years from the second day of January next succeeding the fifteenth day of the next October following their date, bearing interest at the rate of six per cent per annum, shall be issued to represent assessments of twenty-five dollars or more for the expenses of said work and improvement, as provided by the Improvement Act of 1911, and amendments thereto.

For further particulars, reference is hereby made to said Resolution of Intention. The City Clerk of said City is hereby directed to post conspicuously for five (5) days, on or near the Council chamber door of the said Council, in the manner and form required by law, a notice, with specifications, together with a copy of the prevailing wage adopted by Resolution No. 72083, adopted on the 20th day of August, 1940, all of which is more particularly set forth in the Resolution of Intention, inviting sealed proposals or bids for doing the work ordered; and said Clerk is hereby directed to publish twice in the San Diego Union, a daily newspaper published and circulated in said City, and hereby designated for that purpose by said Council a notice inviting such proposals for doing the said work, and referring to the specifications and prevailing wage schedule posted or on file.

Passed and adopted by the said Council of the said City of San Diego. California

Passed and adopted by the said Council of the said City of San Diego, California, this 15th day of October, 1940, by the following vote, to-wit:
YEAS - Councilmen: Simpson, Weggenman, Housh, Fish, Knox, Flowers and Mayor Benbough

NAYS - Councilmen: None ABSENT-Councilmen: None

(SEAL)

ATTEST: P.J.BENBOUGH
Mayor of the City of San Diego, California
FRED W. SICK
City Clerk of the City of San Diego, California
By AUGUST M. WADSTROM,

I HEREBY CERTIFY that the above and foregoing resolution was passed by the Council of the said City of San Diego, at the time and by the vote, above stated.

(SEAL)

FRED W. SICK
City Clerk of the City of San Diego, California
By AUGUST M. WADSTROM,
Deputy

RESOLUTION ORDERING IMPROVEMENT NO. 72476 Logan Avenue Lighting District No. 1

RESOLVED, by the Council of the City of San Diego, California, that the public interest and convenience of said City require that the following improvement be made within said City, and therefore the said Council hereby orders the said following improvement to be made, to-wit:

The furnishing of electric current for the lighting of the ornamental street lights located on the following streets in the City of San Diego, California, to-wit:

LOGAN AVENUE, between the northwesterly line of Evans Street and the easterly line of 26th Street:

26TH STREET, between the westerly prolongation of the southerly line of Marcy Avenue and the northerly line of National Avenue.

Such furnishing of electric current shall be for a period of one year from and including November 16, 1940, to-wit, to and including November 15, 1941.

including November 16, 1940, to-wit, to and including November 15, 1941.

All of said work shall be done strictly in accordance with the plans and specifications contained in the report of the City Engineer of said City, being document entitled, "Engineer's Report and Assessment for Logan Avenue Lighting District No. 1," filed Septem-

ber 7, 1940, in the office of the City Clerk of said City.

AND BE IT FURTHER RESOLVED that said Council declares, and said Council does here-by declare, that on the 8th day of October, 1940, said Council did by Resolution No. 72383 confirm the proposed assessment of the total amount of the costs and expenses of said proposed improvement, heretofore made and filed with the Clerk of said Council by the City Engineer of said City, and which said proposed assessment is contained in document entitled, "Engineer's Report and Assessment for Logan Avenue Lighting District No. 1," on file in the office of said City Clerk; and adopted as a whole the report of said City Engineer, as contained in said document.

AND BE IT FURTHER RESOLVED that the said assessment is hereby levied upon the respective subdivisions of land in the assessment district, more particularly described in said assessment and report, and the diagram attached thereto, and made a part thereof.

That the Clerk of said City of San Diego is hereby directed to transmit to the Treasurer of the said City of San Diego, the diagram and assessment contained in said report of said City Engineer.

Passed and adopted by the said Council of the said City of San Diego, California, this 15th day of October, 1940, by the following vote, to-wit:
YEAS - Councilmen: Simpson, Weggenman, Housh, Fish, Knox, Flowers and Mayor Benbough.

NAYS - Councilmen: None · ·

ABSENT-Councilmen: None

(SEAL)

ATTEST: P.J.BENBOUGH Mayor of the City of San Diego, California FRED W. SICK

City Clerk of the City of San Diego, California

By AUGUST M. WADSTROM,

Deputy I HEREBY CERTIFY that the above and foregoing resolution was passed by the Council of the said City of San Diego, at the time and by the vote above stated.

(SEAL)

FRED W. SICK City Clerk of the City of San Diego, California By AUGUST M. WADSTROM,

Deputy

RESOLUTION NO. 72477 DIRECTING NOTICE INVITING SEALED PROPOSALS, PACIFIC HIGHWAY LIGHTING DISTRICT NO. 1

BE IT RESOLVED By the Council of the City of San Diego, California, as follows: That the City Clerk of the City of San Diego, California, be, and he hereby is, directed to publish for two days, in the newspaper hereinafter designated, in the manner and form required by law, notice inviting sealed proposals or bids for doing all of the following work, to-wit:

The furnishing of electric current for the lighting of the ornamental street lights located on the following streets, in the City of San Diego, California, to-wit: PACIFIC HIGHWAY, between the northerly line of Broadway and the southerly line

of Harasthy Street.

Such furnishing of electric current shall be for a period of one year from and including November 5, 1940, to-wit, to and including November 4, 1941.

All of said work shall be done strictly in accordance with the plans and specifications contained in the report of the City Engineer of said City, being document entitled, "Engineer's Report and Assessment for Pacific Highway Lighting District No. 1," filed August 26, 1940, in the office of the City Clerk of said City.

That The San Diego Union, a daily newspaper, published and circulated and of general circulation in said City of San Diego, is hereby designated as the newspaper in which said notice inviting sealed proposals for doing the said work, shall be published,

in the manner and form, and by the persons required by law. Passed and adopted by the said Council of the said City of San Diego, California, this 15th day of October, 1940, by the following vote, to-wit:

YEAS - Councilmen: Simpson, Weggenman, Housh, Fish, Knox, Flowers and Mayor Benbough NAYS - Councilmen: None

ABSENT-Councilmen: None

(SEAL)

ATTEST: P.J.BENBOUGH Mayor of the City of San Diego, California FRED W. SICK

City Clerk of the City of San Diego, California By AUGUST M. WADSTROM,

Deputy I HEREBY CERTIFY that the above and foregoing resolution was passed by the Council of the said City of San Diego, at the time and by the vote above stated.

(SEAL)

FRED W. SICK City Clerk of the City of San Diego, California By AUGUST M. WADSTROM, Deputy

RESOLUTION NO. 72478 RELATING TO DEMAND OF PROPERTY OWNERS FOR REPORT UNDER THE SPECIAL ASSESSMENT INVESTIGATION, LIMITATION AND MAJORITY PROTEST ACT OF 1931 - ALLEY IN BLOCK 173, UNIVERSITY HEIGHTS,

AND LINCOLN AVENUE It appearing to the Council that more than thirty (30) days have elapsed since the postcard notices have been served on the property owners in the proposed district to be assessed to pay the costs and expenses of grading, paving, removal of paving and otherwise improving of the ALLEY IN BLOCK 173, UNIVERSITY HEIGHTS, between the south line of Polk Avenue and the north line of Lincoln Avenue; and LINCOLN AVENUE, between the southerly production of the easterly and westerly lines of the Alley in Block 173, University Heights, in the City of San Diego, California; and that the return postcards of such property owners demanding an investigation and report under said Act have been by this Council fully considered and computed; NOW, THEREFORE,

BE IT RESOLVED, and it is hereby ordered and determined that the owners of 15% of

the area of the proposed district have not demanded such investigation and report.

BE IT FURTHER RESOLVED, that the City Engineer is hereby authorized and directed to prepare the necessary plans and specifications for the grading, paving, removal of paving and otherwise improving of the ALLEY IN BLOCK 173, UNIVERSITY HEIGHTS, and LINCOLN AVENUE, within the above described limits.

Passed and adopted by the said Council of the said City of San Diego, California, this 15th day of October, 1940, by the following vote, to-wit: YEAS - Councilmen: Simpson, Weggenman, Housh, Fish, Knox, Flowers and Mayor Benbough

NAYS - Councilmen: None ABSENT-Councilmen: None

(SEAL)

ATTEST: P.J.BENBOUGH Mayor of the City of San Diego, California FRED W. SICK City Clerk of the City of San Diego, California By AUGUST M. WADSTROM,

Deputy I HEREBY CERTIFY that the above and foregoing resolution was passed by the Council of the said City of San Diego, at the time and by the vote, above stated.

(SEAL)

FRED W. SICK City Clerk of the City of San Diego, California By AUGUST M. WADSTROM,

Deputy

RESOLUTION OF INTENTION NO. 72479

Mission Boulevard

RESOLVED, that it is the intention of the Council of The City of San Diego, California, to change the curb grades of MISSION BOULEVARD, between the northerly end of Mission Bay Bridge and the southwesterly prolongation of the northwesterly line of San Diego Place, in the City of San Diego, California, as shown on that certain map entitled,

"MAP SHOWING OFFICIAL CURB GRADES TO BE CHANGED ON MISSION BOULEVARD between the northerly end of Mission Bay Bridge and the southwesterly prolongation of the northwesterly line of San Diego Place," signed by H. W. Jorgensen, City Engineer, and filed under Document No. 323646 in the office of the City Clerk of the City of San Diego, California, October 11,1940 And the grades of said Mission Boulevard, between the points hereinbefore mentioned, shall have a uniform ascent and descent.

And that all of said grade elevations are to be above or below the datum line of

levels as fixed by Ordinance No. 3950 of the ordinances of said City.

And said Council hereby elects to proceed in making said change of grade under the

provisions of the "Change of Grade Act of 1909.

That the SAN DIEGO UNION, a daily newspaper published and circulated, and of general circulation, in the said City of San Diego, be, and it is hereby designated as the newspaper in which this Resolution of Intention shall be published for two days, and the notice of the passage thereof shall be published for six days in the manner and by the persons required by law.

That the Clerk of the said City of San Diego be, and he is hereby directed to post this Resolution of Intention conspicuously for two days on or near the chamber door of the said Council, and to cause the same to be published by two insertions in said daily

newspaper in the manner required by law.

That the Director of Public Works of the City of San Diego shall thereupon cause to be conspicuously posted along the street designated in this Resolution of Intention where said change or modification of grade is proposed to be made, at not more than one hundred feet in distance apart, but not less than three in all, notices of the passage of this Resolution of Intention, in the manner and in the form required by law, and shall also cause a notice similar in substance to be published for six days in said daily newspaper in the manner required by law.

Passed and adopted by the said Council of the said City of San Diego, California,

this 15th day of October, 1940, by the following vote, to-wit:

YEAS - Councilmen: Simpson, Weggenman, Housh, Fish, Knox, Flowers and Mayor Benbough

NAYS - Councilmen: None ABSENT-Councilmen: None

(SEAL)

ATTEST: P.J.BENBOUGH Mayor of the City of San Diego, California FRED W. SICK

City Clerk of the City of San Diego, California By AUGUST M. WADSTROM,

Deputy

I HEREBY CERTIFY that the above and foregoing resolution was passed by the Council of the said City of San Diego, at the time and by the vote, above stated.

(SEAL)

FRED W. SICK City Clerk of the City of San Diego, California By AUGUST M. WADSTROM, Deputy

RESOLUTION OF INTENTION NO. 72480 Mission Boulevard

RESOLVED, that it is the intention of the Council of The City of San Diego, California, to change the grade of MISSION BOULEVARD, between a line drawn easterly from the intersection of the westerly line of Mission Boulevard with the northeasterly line of West Way to the intersection of the easterly line of Mission Boulevard with the northwesterly line of East Way and the southerly line of San Fernando Place, in the City of San Diego, California, as shown on that certain map entitled, "MAP SHOWING OFFICIAL PROPERTY LINE GRADES TO BE CHANGED ON MISSION BOULEVARD between a line drawn easterly from the intersection of the westerly line of Mission Boulevard with the northeasterly line of West Way to the intersection of the easterly line of Mission Boulevard with the northwesterly line of East Way and the southerly line of San Fernando Place," signed by H. W. Jorgensen, City Engineer, and filed under Document No. 323647 in the office of the City Clerk of the City of San Diego, California, October 11, 1940.

And that the grades of said Mission Boulevard, between the points hereinbefore

mentioned, shall have an uniform ascent and descent.

And that all of said grade elevations are to be above or below the datum line of levels as fixed by Ordinance No. 3950 of the ordinances of said City.

And said Council hereby elects to proceed in making said change of grade under the provisions of the "Change of Grade Act of 1909."

That THE SAN DIEGO UNION, a daily newspaper published and circulated, and of general circulation, in the said City of San Diego, be, and it is hereby designated as the newspaper in which this Resolution of Intention shall be published for two days, and the notice of the passage thereof shall be published for six days in the manner and by the persons required by law.

That the Clerk of the said City of San Diego be, and he is hereby directed to post this Resolution of Intention conspicuously for two days on or hear the chamber door of the said Council, and to cause the same to be published by two insertions in said daily

newspaper in the manner required by law.

That the Director of Public Works of the City of San Diego shall thereupon cause to be conspicuously posted along the street designated in this Resolution of Intention where said change or modification of grade is proposed to be made, at not more than one hundred feet in distance apart, but not less than three in all, notices of the passage of this Resolution of Intention, in the manner and in the form required by law, and shall also cause a notice similar in substance to be published for six days in said daily newspaper in the manner required by law.

Passed and adopted by the said Council of the said City of San Diego, California, this 15th day of October, 1940, by the following vote, to-wit:

YEAS - Councilmen: Simpson, Weggenman, Housh, Fish, Knox, Flowers and Mayor Benbough NAYS - Councilmen: None

ABSENT-Councilmen: None

(SEAL)

ATTEST: P.J.BENBOUGH Mayor of the City of San Diego, California FRED W. SICK

City Clerk of the City of San Diego, California By AUGUST M. WADSTROM,

I HEREBY CERTIFY that the above and foregoing resolution was passed by the Council of the said City of San Diego, at the time and by the vote, above stated. FRED W. SICK

(SEAL)

City Clerk of the City of San Diego, California By AUGUST M. WADSTROM,

RESOLUTION NO. 72481

BE IT RESOLVED by the Council of the City of San Diego, as follows:

That the City Engineer is hereby directed to furnish the Council with a diagram of the property affected and benefited by the work and improvement on The Alley in Block 8, Teralta as particularly described in Resolution of Intention No. 71760 and to be assessed to pay the expenses thereof.

RESOLUTION NO. 72482

BE IT RESOLVED by the Council of the City of San Diego, as follows:

That the City Engineer is hereby directed to furnish the Council with a diagram of the property affected and benefited by the work and improvement on Menlo Avenue between El Cajon Boulevard and the north line of Granada Tract as particularly described in Resolution of Intention No. 71730 and to be assessed to pay the expenses thereof.

RESOLUTION .NO. 72483

RESOLUTION DIRECTING THE ASSESSMENT TO BE MADE AND SIGNED BY THE CITY ENGINEER-ELIZABETH STREET AND OCEAN VIEW BOULEVARD.

WHEREAS, the Council of The City of San Diego, did on the 3rd day of September, 1940, pass Resolution of Intention No. 72175, ordering certain work and improvements to be made in pursuance of proceedings taken under the "Improvement Act of 1911" and which are described in said Resolution of Intention, reference to said Resolution being hereby expressly made for further particulars; and

WHEREAS, said Council desires that the assessment hereafter to be made in the proceeding shall be made and signed by the City Engineer; NOW, THEREFORE,

BE IT RESOLVED, By the Council of The City of San Diego, as follows:

That the assessment hereafter to be made, covering cost and expenses of the work to be done and improvement to be made, as described in said Resolution of Intention No. 72175, shall be made and signed by the City Engineer instead of by the Superintendent of Streets of said City.

Passed and adopted by the said Council of the said City of San Diego, California this 15th day of October, 1940, by the following vote, to-wit:

YEAS - Councilmen: Simpson, Weggenman, Housh, Fish, Knox, Flowers and Mayor Benbough

NAYS - Councilmen: None ABSENT-Councilmen: None

(SEAL)

ATTEST: P.J.BENBOUGH
Mayor of the City of San Diego, California
FRED W. SICK

City Clerk of the City of San Diego, California
By AUGUST M. WADSTROM,

Deputy
I HEREBY CERTIFY that the above and foregoing resolution was passed by the Council
of the said City of San Diego, at the time and by the vote, above stated.

(SEAL)

FRED W. SICK
City Clerk of the City of San Diego, California
By AUGUST M. WADSTROM,

Deputy

R E S O L U T I O N NO. 72484
RESOLUTION DIRECTING THE WORK TO BE DONE UNDER THE DIRECTION
OF THE CITY ENGINEER-ELIZABETH STREET AND OCEAN VIEW BOULEVARD

WHEREAS, the Council of The City of San Diego did, on the 3rd day of September, 1940, pass its Resolution of Intention No. 72175 to order certain work to be done and improvement to be made in portions of ELIZABETH STREET and OCEAN VIEW BOULEVARD, which Resolution of Intention is hereby expressly referred to for further particulars, and said Council did thereafter on the 8th day of October, 1940, duly pass its Resolution Ordering Work No. 72475, ordering said work to be done and said improvement to be made in said Elizabeth Street and Ocean View Boulevard, which said Resolution Ordering Work is also hereby referred to for further particulars; and

WHEREAS, said Council desires that said work be done under the direction of the City Engineer of said City; NOW, THEREFORE,

BE IT RESOLVED, By the Council of The City of San Diego, as follows:

BE IT RESOLVED, By the Council of The City of San Diego, as follows:

That said Council does hereby direct that the aforesaid work shall be done under
the direction of the City Engineer of said City, and the materials used shall comply with
said specifications and be to the satisfaction of said City Engineer, instead of the Superintendent of Streets of said City.

Passed and adopted by the said Council of the said City of San Diego, California, this 15th day of October, 1940, by the following vote, to-wit: YEAS - Councilmen: Simpson, Weggenman, Housh, Fish, Knox, Flowers and Mayor Benbough

NAYS - Councilmen: None ABSENT-Councilmen: None

(SEAL)

ATTEST: P.J.BENBOUGH

Mayor of the City of San Diego, California

FRED W. SICK

City Clerk of the City of San Diego, California

By AUGUST M. WADSTROM,

Deputy
I HEREBY CERTIFY that the above and foregoing resolution was passed by the Council
of the said City of San Diego, at the time and by the vote, above stated.

(SEAL)

FRED W. SICK
City Clerk of the City of San Diego, California
By AUGUST M. WADSTROM,

Deputy

RESOLUTION NO. 72485
WHEREAS, pursuant to Resolution No. 72094, adopted by the Council of The City of San Diego on the 20th day of August, 1940, authorizing the Purchasing Agent of said City to publish a notice in the official newspaper of said City of the intention of said Council to dispose of the real property described therein, pursuant to the provisions of Section 9.03 of the Administrative Code of said City, the following described property situate in the City of San Diego, State of California, was offered for sale at public auction:

The southerly half of Lot 4 in Block 436 of Old San Diego, in the City of San Diego, California; and

WHEREAS, said property is more particularly described as follows:

That portion of Lot 4, Block 436, Old San Diego, according to the Map thereof
made by James Pascoe in the year 1870, a copy of which map is filed as "Miscellaneous Map

No. 40, in the Office of the County Recorder of the County of San Diego, California, particu-

larly described as follows, to-wit:

Commencing at the most southerly corner of Lot 4, said Block 436; thence northwesterly along the southwesterly line of said Lot 4, a distance of 131.25 feet to the most westerly corner of said Lot 4; thence northeasterly along the northwesterly line of said Lot 4, a distance of 74.91 feet to a point; thence southeasterly on a direct line a distance of 131.25 feet to a point on the southeasterly line of said Lot 4 distant therealong 74.98 feet northeasterly from the most southerly corner of said Lot 4; thence southwesterly along the southeasterly line of said Lot 4, a distance of 74.98 feet to the point of commencement; and

WHEREAS, at said auction sale Edward F. Anholzer offered the sum of Six Hundred Seventy-five Dollars (\$675.00) for said property, which was the highest and best bid made at said sale, and said property was sold to the said Edward F. Anholzer; NOW, THEREFORE, BE IT RESOLVED By the Council of The City of San Diego, as follows:

That the Mayor and City Clerk of The City of San Diego be, and they are hereby authorized and directed to execute for and on behalf of The City of San Diego a deed granting and conveying to the said Edward F. Anholzer the property hereinabove described.

Approved as to form by JAMES J. BRECKENRIDGE

Passed and adopted by the said Council of the said City of San Diego, California, this 15th day of October, 1940, by the following vote, to-wit:

YEAS - Councilmen: Simpson, Weggenman, Housh, Fish, Knox, Flowers and Mayor Benbough

NAYS - Councilmen: None ABSENT-Councilmen: None

(SEAL)

ATTEST: P.J.BENBOUGH Mayor of the City of San Diego, California FRED W. SICK City Clerk of the City of San Diego, California

By AUGUST M. WADSTROM, I HEREBY CERTIFY that the above and foregoing resolution was passed by the Council of the said City of San Diego, at the time and by the vote, above stated.

(SEAL)

FRED W. SICK City Clerk of the City of San Diego, California By AUGUST M. WADSTROM,

Deputy

RESOLUTION NO. 72486

WHEREAS, the City Manager has recommended that the City purchase Lots 1 to 32, inclusive, and Lots 34 to 48 inclusive, Block 68, S.E.Abel's Subdivision, being also according to Partition Map of Pueblo Lot 1168, filed in the office of the County Recorder of San Diego County, California, excepting portions of Lots 1, 2, 3, 4, 5 and 6 hereinafter particularly described, for the construction of a sewage treatment plant thereon, for the sum of \$5,235.00, said recommendation being filed in the office of the City Clerk under Document No. 323492; NOW, THEREFORE,

BE IT RESOLVED, By the Council of The City of San Diego, as follows: That the City Manager be, and he is hereby authorized to purchase for the construction of a sewage treatment plant thereon, as particularly described in said Document

No. 323492, the following described real property, to-wit:

Lots 1 to 32 inclusive, and Lots 34 to 48 inclusive, Block 68, S.E.Abel's Subdivision, being also according to Partition Map of Pueblo Lot 1168, filed in the office of the County Recorder of San Diego County, California, excepting those portions of said Lots

4, 5 and 6, particularly described as follows:

Commencing at the most westerly corner of said Lot 1; thence northeasterly along the northwesterly line of said Lot 1, a distance of 7.37 feet to a point on a curve concaved northeasterly having a radius of 1450.00 feet and whose center bears North 45° 03' 46" East from said last described point; thence southeasterly along the arc of said curve a distance of 145.91 feet to a point on the southwesterly line of said Lot 6 which bears North 50° 42' 10" West 4.65 feet from the most southerly corner of said Lot 6; thence North 50° 42' 10" West along the southwesterly line of said Lots 6, 5, 4, 3, 2 and 1, a distance of 145.67 feet to the point of commencement; for the sum of Five Thousand Two Hundred Thirty-five Dollars (\$5,235.00); and said City Manager is hereby authorized to draw requisition on "Outlay" (Sewer Outfall), Division of Sewers, Department of Public Works Fund, as provided by Section 31 of Ordinance No. 1880 (New Series) of the ordinances of said City, in the amount hereinabove set forth.

BE IT FURTHER RESOLVED, that the City Manager be, and he is hereby authorized to expend the sum of Ten and 50/100 Dollars (\$10.50), or any portion thereof, necessary for the payment of any escrow charges or incidental expenses in connection with the purchase of said property, said funds to be withdrawn by requisition of the City Manager from said "Outlay

(Sewer Outfall), Division of Sewers, Department of Public Works Fund. Approved as to form by H. B. DANIEL Passed and adopted by the said Council of the said City of San Diego, California, this 15th day of October, 1940, by the following vote, to-wit:

YEAS - Councilmen: Simpson, Weggenman, Housh, Fish, Knox, Flowers and Mayor Benbough NAYS - Councilmen: None

ABSENT-Councilmen: None

(SEAL)

ATTEST: P.J.BENBOUGH Mayor of the City of San Diego, California FRED W. SICK

City Clerk of the City of San Diego, California By AUGUST M. WADSTROM,

I HEREBY CERTIFY that the above and foregoing resolution was passed by the Council of the said City of San Diego, at the time and by the vote, above stated.

(SEAL)

FRED W. SICK City Clerk of the City of San Diego, California By AUGUST M. WADSTROM,

Deputy

R E S O L U T I O N NO. 72487 BE IT RESOLVED by the Council of the City of San Diego, as follows: That the quitclaim deed of The First National Trust and Savings Bank of San Diego, executed in favor of The City of San Diego, bearing date September 27, 1940, quitclaiming unto said City an easement and right of way for street purposes through, along and across the northeasterly 5 feet of Lot 2, in Block 519 of Old San Diego, in the City of San Diego, County of San Diego, State of California, according to the map thereof made by James Pascoe in 1870, a copy of which said Map was filed in the office of the Recorder of San Diego County, California, on December 12, 1921 and is known as Miscellaneous Map No. 40, said 5-foot strip lying southwesterly of and adjoining the southwesterly line of Juan Street, and ALSO over the northeasterly 5 feet of the vacated portion of the southeasterly half of Ampudia Street lying northwesterly of and adjoining said Lot 2, be, and the same is hereby accepted on the conditions therein expressed; and the lands therein conveyed are hereby set aside and dedicated to the public use as and for a public street, and the same is hereby named JUAN STREET; And the City Clerk of said City is hereby authorized and directed to file the said quitclaim deed of record in the office of the County Recorder of San Diego County, California, together with a certified copy of this resolution.

RESOLUTION NO. 72488

BE IT RESOLVED by the Council of the City of San Diego, as follows:

That the deed of J. S. Perry, executed in favor of The City of San Diego, bearing date August 16, 1940, conveying to said City an easement and right of way for street purposes through, along and across the east 15.00 feet of Lot 8, Marcellena Tract, according to the Map thereof No. 828, filed in the office of the County Recorder of San Diego County, California; ALSO, portions of Lots 7 and 10, said Marcellena Tract, be, and the same is hereby accepted on the conditions therein expressed; and the lands therein conveyed are hereby set aside and dedicated to the public use as and for a public street, and the same are hereby named 55TH STREET;

And the City Clerk of said City is hereby authorized and directed to file the said deed of record in the office of the County Recorder of San Diego County, California,

together with a certified copy of this resolution.

RESOLUTION NO. 72489

BE IT RESOLVED by the Council of the City of San Diego, as follows:
That the deed of Griffith Company, executed in favor of The City of San Diego,
bearing date August 19, 1940, conveying to said City an easement and right of way for
street purposes through, along and across the west 15.00 feet of Lot 9, Marcellena Tract,
according to the Map thereof No. 828, filed in the office of the County Recorder of San
Diego County, California, be, and the same is hereby accepted on the conditions therein
expressed; and the land therein conveyed is hereby set aside and dedicated to the public
use as and for a public street, and the same is hereby named 55TH STREET;

And the City Clerk of said City is hereby authorized and directed to file the said deed of record in the office of the County Recorder of San Diego County, California,

together with a certified copy of this resolution.

RESOLUTION NO. 72490

BE IT RESOLVED by the Council of the City of San Diego, as follows:
That the deed of Angela Pergola Mancino, executed in favor of The City of San
Diego, bearing date September 11, 1940, conveying to said City an easement and right of
way for street purposes through, along and across a portion of Lot 28, in Block 11 of
Electric Line Addition, in the City of San Diego, County of San Diego, State of California,
according to the Map thereof No. 861, filed in the office of the County Recorder of said
County of San Diego, be, and the same is hereby accepted on the conditions therein expressed;
and the land therein conveyed is hereby set aside and dedicated to the public use as and
for a public street, and the same is hereby named PACIFIC HIGHWAY;

And the City Clerk of said City is hereby authorized and directed to file the said deed of record in the office of the County Recorder of San Diego County, California,

together with a certified copy of this resolution.

RESOLUTION NO. 72491

BE IT RESOLVED by the Council of the City of San Diego, as follows:
That the deed of Joseph A. Gerspacher and Ruth L. Gerspacher, executed in favor of The City of San Diego, bearing date October 8, 1940, conveying to said City an easement and right of way for sewer purposes through, along and across the east 4 feet of the south 70 feet of Lot 47, Block 16 of Ocean Beach, according to Map thereof No. 279, filed in the office of the County Recorder of San Diego County, May 28, 1887, be, and the same is hereby accepted on the conditions therein expressed;

And the City Clerk of said City is hereby authorized and directed to file the said deed of record in the office of the County Recorder of San Diego County, California,

together with a certified copy of this resolution.

RESOLUTION NO. 72492

BE IT RESOLVED by the Council of the City of San Diego, as follows:
That the deed of San Diego Trust & Savings Bank, executed in favor of The City
of San Diego, bearing date October 10, 1940, conveying to said City an easement and right
of way for sewer purposes through, along and across Lot 1, Block 32 of Normal Heights,
according to Map thereof No. 985, filed in the office of the Recorder of San Diego County,
California, May 9, 1906, be, and the same is hereby accepted on the conditions therein
expressed;

And the City Clerk of said City is hereby authorized and directed to file the said deed of record in the office of the County Recorder of San Diego County, California,

together with a certified copy of this resolution.

RESOLUTION NO. 72493

BE IT RESOLVED by the Council of the City of San Diego, as follows:

That the deed of Earl W. Gray and Florence E. Gray, executed in favor of The City
of San Diego, bearing date October 3, 1940, conveying to said City an easement and right of
way for sewer purposes through, along and across the southwest 40 feet of Lots 45 to 48
inclusive, Block 39 of Ocean Beach, according to the Map thereof No. 279 filed in the
office of the County Recorder of San Diego County, California, May 28, 1887, be, and the
same is hereby accepted on the conditions therein expressed;

And the City Clerk of said City is hereby authorized and directed to file the said deed of record in the office of the County Recorder of San Diego County, California,

together with a certified copy of this resolution.

RESOLUTION NO. 72494
WHEREAS, the Commanding Officer of the United States Naval Training Station, located within The City of San Diego, has requested that the Fire Department of said City be authorized to respond to fire alarms emanating from within said Naval Training Station, which said request is contained in Document No. 323454, filed in the office of the City Clerk on October 4, 1940; and

WHEREAS, it appears to the Council that the co-operation of the City's Fire

Department in said respect would be beneficial to the City as well as a protection to said Naval Training Station in the event of fires originating in said area; NOW, THEREFORE,

BE IT RESOLVED By the Council of The City of San Diego, as follows:

That the Fire Department of The City of San Diego be, and it is hereby authorized to respond to any fire alarms originating within the grounds of the United States Naval Training Station within The City of San Diego.

BE IT FURTHER RESOLVED that the City Manager be, and he is hereby requested to issue the necessary orders to the Chief of the City Fire Department, pursuant to this resolution.

BE IT FURTHER RESOLVED that the City Clerk be, and he is hereby directed to cause a certified copy of this resolution to be transmitted to the Commanding Officer of said United States Naval Training Station.

Approved as to form by H. B. DANIEL

Passed and adopted by the said Council of the said City of San Diego, California,

this 15th day of October, 1940, by the following vote, to-wit:

YEAS - Councilmen: Simpson, Weggenman, Housh, Fish, Knox, Flowers and Mayor Benbough

NAYS - Councilmen: None ABSENT-Councilmen: None

(SEAL)

ATTEST: P.J.BENBOUGH

Mayor of the City of San Diego, California

FRED W. SICK

City Clerk of the City of San Diego, California

By AUGUST M. WADSTROM,

I HEREBY CERTIFY that the above and foregoing resolution was passed by the Council of the said City of San Diego, at the time and by the vote, above stated.

(SEAL)

FRED W. SICK
City Clerk of the City of San Diego, California
By AUGUST M. WADSTROM,

Deputy

RESOLUTION NO. 72495
DECLARING THE RESULT OF THE SPECIAL ELECTION HELD IN CERTAIN
TERRITORY DESIGNATED AS A PORTION OF PARTITION OF RANCHO MISSION
OF SAN DIEGO, IN THE COUNTY OF SAN DIEGO, STATE OF CALIFORNIA,
FOR THE PURPOSE OF THE SUBMISSION OF A PROPOSITION TO ANNEX
CERTAIN ADDITIONAL TERRITORY DESIGNATED AS A PORTION OF PARTITION
OF RANCHO MISSION OF SAN DIEGO, TO THE CITY OF SAN DIEGO, ON THE
9TH DAY OF OCTOBER, 1940.

WHEREAS, a Special Election was held in certain territory designated as a portion of Partition of Rancho Mission of San Diego, in the County of San Diego, California, on the 9th day of October, A.D. 1940, in pursuance of the provisions of Ordinance No. 1907 (New Series) of the ordinances of The City of San Diego, entitled, "An ordinance calling a special election for the submission of a proposition to annex to The City of San Diego certain additional territory designated as a portion of Partition of Rancho Mission of San Diego to the qualified electors residing therein," adopted on the 13th day of August, 1940; and

WHEREAS, at said special election the proposition mentioned in said ordinance, and hereinafter particularly set out was actually submitted to the qualified electors of said

territory; and

WHEREAS, the election board appointed in said ordinance has made returns of the said election to the City Clerk of said City of San Diego, and to the Council of said City,

all as required by law; and

WHEREAS, all the said returns have been at a regular meeting next after the expiration of three days from and after the date of said election, publicly opened and canvassed by the said Council, and the vote for and against the annexation voted upon at said election has been duly determined, and the result thereof ascertained; NOW, THEREFORE,

BE IT RESOLVED, By the Council of The City of San Diego, as follows: The result of said election is, and is hereby declared to be, as follows: The whole number of votes cast in said territory on said proposition is Four (4).

That upon the proposition which reads as follows:

"Shall a portion of Partition of Rancho Mission of San Diego be annexed to The City of San Diego, and the property therein be, after such annexation, subject to taxation equally with the property within said City, to pay the following outstanding bonded indebtedness and indebtedness heretofore authorized and to be represented by bonds hereafter to be issued:

Improvement or improvements for which said indebtedness was incurred.		Amount of bonded indebtedness incurred.	Outstanding at date of first publication of notice.	Maximum rate of interest payable.
Water,	\$,	31,000.00	4-1/2%
Fire Improvement,		37,000.00	1,000.00	4-1/2%
Sewer Extension,		140,000.00	14,000.00	4-1/2%
Water Improvement,		199,000.00	19,900.00	4-1/2%
B Street Conduit,	•	75,000.00	11,250.00	4-1/2%
30th Street Main,		54,000.00	8,100.00	4-1/2%
Water Extension,		59,108.55 265,891.45	9,608.55	4-1/2%
Water Enlargement & Extensions, Reservoir,			35,391.45	4-1/2%
Boulevard and Road,		151,933.71 70,000.00	19,933.71	4-1/2% 4-1/2%
Concrete culvert,		50,000.00	4,000.00 500.00	4-1/2%
Sewer Improvement,		52,894.54	3,394.54	4-1/2%
La Jolla Sewer,		34,112.00	1,112.00	4-1/2%
Water Addition,		340,000.00	79,000.00	4-1/2%
North Park Sewer,		92,500.00	20,000.00	4-1/2%
Switzer Canyon Sewer,	*	26,000.00	7,150.00	4-1/2%
West Side Sewer,		74,500.00	16,500.00	4-1/2%
Park Improvement,		1,000,000.00	276,000.00	4-1/2%
Harbor Improvement, 1912,		1,000,000.00	300,000.00	4-1/2%
Fire Department,		80,000.00	24,000.00	4-1/2%
North & East Sewer Extensions,		120,000.00	36,000.00	4-1/2%
Street Improvement,	,	54,000.00	15,500.00	4-1/2%
Water Extension, 1913,		340,000.00	102,000.00	4-1/2%
Playgrounds Purchase,		75,000.00	22,500.00	4-1/2%
Water Improvement, 1913	•	2,500,000.00	813,500.00	4-1/2%
Water Development,		275,000.00	96,250.00	4-1/2%
Park Improvement No. 2,	,	850,000.00	297,500.00	5%

Improvement or Improvements for which said indebtedness was incurred.	Amount of bonded indebtedness incurred.	Outstanding a date of first publication of notice.	
Water Conservation,	705,000.00	253,375.00	5%
Water Improvement,	1,500,000.00	563,000.00	5% 4-1/2%
Harbor Improvement, 1914,	400,000.00	150,000.00	5%
Dulzura Conduit,	100,000.00	42,500.00	5%
Lower Otay Dam,	682,200.00	279,700.00	5% 5%
Barrett Dam,	1,000,000.00	500,000.00	5%
Otay Pipe Line & Distributing System,	200,000.00	100,000.00	5%
Tide Street Improvement,	80,000.00	40,000.00	5% 5% 5% 5%
San Diego Pier,	250,000.00		5%
Barrett Dam Completion,	500,000.00		5%
Stand Pipe and Mains,	325,000.00		5%
Municipal Pier No. 2,	495,500.00		5%
Bonita Pipe Line,	400,000.00		5%
Harbor Bulkhead,	250,000.00		5% 5% 5%
South Warehouse,	225,000.00	135,000.00	5%
El Capitan Dam,	4,500,000.00	(2,532,000.00	5%
· · · · · · · · · · · · · · · · · ·		(96,000.00	4-1/2%
	• • • •	(184,000.00	4%
Trunk Line Sewer,	100,000.00	52,500.00	6%
San Dieguito Water,	500,000.00	150,000.00	4-1/2%
Sutherland Dam,	2,000,000.00	1,350,000.00	4-1/2%
Municipal Airport,	650,000.00	455,000.00	4-1/4%
Dirigible Base,	250,000.00		4-3/4%
Pipeline & Reservoir,	2,100,000.00	(1,050,000.00	5%
		(525,000.00	4-3/4%
Acquisition and Investigation	250,000.00	(125,000.00	5%
-	·	(62,500.00	4-3/4%
Municipal Improvement Bond Fund, 1931,	300,000.00	60,000.00	5%
Acquisition, San Dieguito Water System,	2,600,000.00	(1,137,500.00	-3%
-		(1,462,500.00	2%
Total bonded indebtedness of T	The City of San Diego a		incurred being

Total bonded indebtedness of The City of San Diego authorized and incurred being \$29,373,640.25.

Total outstanding bonded indebtedness of The City of San Diego being \$14,828,915.25.

YES

the vote was: Four (4) votes.

That upon the proposition which reads as follows:

"Shall a portion of Partition of Rancho Mission of San Diego be annexed to The City of San Diego, and the property therein be, after such annexation, subject to taxation equally with the property within said City, to pay the following outstanding bonded indebtedness and indebtedness heretofore authorized and to be represented by bonds hereafter to be issued:

Improvement or improvements for which said indebtedness was incurred.	Amount of bonded indebtedness incurred.	Outstanding at date of first publication of notice.	Maximum rate of interest payable.
Water,	\$ 600,000.00	31,000.00	4-1/2%
Fire Improvement,	37,000.00	1,000.00	4-1/2%
Sewer Extension,	140,000.00	14,000.00	4-1/2%
Water Improvement,	199,000.00	19,900.00	4-1/2%
B Street Conduit,	75,000.00	11,250.00	4-1/2%
30th Street Main,	54,000.00	8,100.00	4-1/2%
Water Extension,	59,108,55	9,608.55	4-1/2%
Water Enlargement & Extensions,	265,891.45	35,391.45	4-1/2%
Reservoir,	151,933.71	19,933.71	4-1/2%
Boulevard and Road,	70,000.00	4,000.00	4-1/2%
Concrete Culvert,	50,000.00	500.00	4-1/2%
Sewer Improvement,	52,894.54	3,394.54	4-1/2%
La Jolla Sewer,	34,112.00	1,112.00	4-1/2%
Water Addition,	340,000.00	79,000.00	4-1/2%
North Park Sewer,	92,500.00	20,000.00	4-1/2%
Switzer Canyon Sewer,	26,000.00	7,150.00	4-1/2%
West Side Sewer,	74,500.00	16,500.00	4-1/2%
Park Improvement,	1,000,000.00	276,000.00	4-1/2%
Harbor Improvement, 1912,	1,000,000.00	300,000.00	4-1/2%
Fire Department,	80,000.00	24,000.00	4-1/2%
North & East Sewer Extensions,	120,000.00	36,000.00	4-1/2%
Street Improvement,	54,000.00	15,500.00	4-1/2%
Water Extension, 1913,	340,000.00	102,000.00	4-1/2%
Phaygrounds Purchase,	75,000.00	22,500.00	4-1/2%
Water Improvement, 1913,	2,500,000.00	813,500.00	4-1/2%
Water Development,	275,000.00	96,250.00	4-1/2%
Park Improvement No. 2,	850,000.00	297,500.00	5% 5%
Water Conservation,	705,000.00	253,375.00	5% 1 1/0d/
Water Improvement,	1,500,000.00	563,000.00	4-1/2%
Harbor Improvement, 1914, Dulzura Conduit,	400,000.00	150,000.00	5% 5% 5%
Lower Otay Dam,	100,000.00 682,200.00	42,500.00 279,700.00	ン7º 5ď
Barrett Dam,	1,000,000.00	500,000.00	. 50%
Otay Pipe Line & Distributing System,	200,000.00	100,000.00	5% 5%
Tide Street Improvement,	80,000.00	40,000.00	ンパ 5%
San Diego Pier,	250,000.00	125,250.00	ンパ 5%
Barrett Dam Completion,	500,000.00	275,000.00	5% 5%
Stand Pipe and Mains,	325,000.00	192,000.00	5%
Municipal Pier No. 2,	495,500.00	295,500.00	5%
Bonita Pipe Line,	400,000.00	240,000.00	5%
Harbor Bulkhead,	250,000.00	130,000.00	5%
South Warehouse,	225,000.00	135,000.00	55555555555555555555555555555555555555
200011 1101 0110000)		±//,000,00	<i></i>

Improvement or improvements for which said indebtedness was incurred.	Amount of Outstanding at Maximum bonded date of first? rate of indebtedness publication interest incurred. of notice. payable.
El Capitan Dam,	4,500,000.00 (2,532,000.00 5% (96,000.00 4-1/2% (184,000.00 4%
Trunk Line Sewer, San Dieguito Water,	100,000.00 52,500.00 6% 500,000.00 150,000.00 4-1/2%
Sutherland Dam, Municipal Airport,	2,000,000.00 1,350,000.00 4-1/2% 650,000.00 455,000.00 4-1/4%
Dirigible Base, Pipeline & Reservoir,	250,000.00 4-3/4% 2,100,000.00 (1,050,000.00 5% (525,000.00 4-3/4%
Acquisition and Investigation,	250,000.00 (125,000.00 5% (62,500.00 4-3/4%
Municipal Improvement Bond Fund, 1931, Acquisition, San Dieguito Water System	300,000.00 60,000.00 5% 2,600,000.00 (1,137,500.00 3% (1,462,500.00 2%

Total bonded indebtedness of The City of San Diego authorized and incurred being \$29,373,640.25.

Total outstanding bonded indebtedness of The City of San Diego being \$14,828,915.25.

NO

the vote was: No votes.

That the whole number of votes given in said territory in favor of annexation was four (4); that the whole number of votes given in said territory against annexation was none and therefore said proposition has received the vote of a majority of the qualified voters voting thereon at said election.

Approved as to form by JAMES J. BRECKENRIDGE Passed and adopted by the said Council of the said City of San Diego, California, this 15th day of October, 1940, by the following vote, to-wit: YEAS - Councilmen: Simpson, Weggenman, Housh, Fish, Knox, Flowers and Mayor Benbough

NAYS - Councilmen: None ABSENT-Councilmen: None

(SEAL)

ATTEST: P.J.BENBOUGH Mayor of the City of San Diego, California FRED W. SICK City Clerk of the City of San Diego, California By AUGUST M. WADSTROM,

Deputy I HEREBY CERTIFY that the above and foregoing resolution was passed by the Council of the said City of San Diego, at the time and by the vote, above stated. FRED W. SICK

(SEAL)

City Clerk of the City of San Diego, California By AUGUST M. WADSTROM,

Deputy

RESOLUTION NO. 72496
BE IT RESOLVED by the Council of the City of San Diego, as follows: That the bill presented by B.D.Phelps in the sum of \$40.00, covering portion of expense incurred in connection with the entertainment of delegates to the California Sewage Works Association annual meeting held in conjunction with the League of California Cities meeting, as approved by the Advertising Control Committee under date of October 14th, 1940, be and the said bill is hereby approved for payment; and

BE IT FURTHER RESOLVED that a requisition be and it is hereby authorized to be drawn on the allocation set up for the League of California Cities in the 1940-41 Advertising and Publicity Fund of the City of San Diego for said amount.

I HEREBY CERTIFY that the above and foregoing is a full, true and correct copy of Resolutions Nos. 72435 to 72496 inclusive of the Resolutions of the City of San Diego, California, as passed and adopted by the Council of said City on the 15th day of October, 1940 FRED W. SICK

City Clerk of the City of San Diego, California

Helin M. Willia Deputy

RESOLUTION NO. 72497

BE IT RESOLVED by the Council of the City of San Diego, as follows: That the proceedings heretofore taken for the construction of cast iron water main connections, fittings and appurtenances, and cast iron gate valve, etc., in 41st Street, between the south line of Hilltop Drive, and in Broadway, between the west line of 41st Street and the west line of 42nd Street, as described in Resolution of Intention No. 72070, adopted by the Council on August 20, 1940, be and they are hereby abandoned.

RESOLUTION NO. 72498

BE IT RESOLVED by the Council of the City of San Diego, as follows: The proceedings heretofore taken under Resolution of Intention No. 72070, and abandoned by Resolution No. 72497, for the construction of cast iron water main, connections fittings and appurtenances, and cast iron gate valve, etc., in 41st Street, between the south line of Hilltop Drive and the south line of Broadway, and in Broadway, between the west line of 41st Street and the west line of 42nd Street, be and they are hereby referred to the City Manager for report on the necessity for the construction of such improvement. If the City Manager finds it to be a necessary improvement he is requested to recommend a method for making such improvement.

RESOLUTION NO. 72499

BE IT RESOLVED by the Council of the City of San Diego, as follows: The proceedings for the proposed improvement of FENELON STREET, between the northwesterly line of Rosecrans Street and the southeasterly line of Willow Street, be and they are hereby abandoned.

RESOLUTION NO. 72500

BE IT RESOLVED by the Council of the City of San Diego, as follows: The City Engineer is hereby authorized and directed to start Debt Limitation proceedings for the improvement of Fenelon Street, between the northwesterly line of Rosecrans Street and the southeasterly line of Willow Street.

RESOLUTION NO. 72501

BE IT RESOLVED by the Council of the City of San Diego, as follows: The appeal of John M. Roehl, filed in the office of the City Clerk October 22, 1940, under Document No. 323886, from the City Engineer's Assessment No. 1711, made to cover the costs and expenses of the work done upon the Alley in Block 147 Mission Beach, between the easterly line of Mission Boulevard and the westerly line of Bayside Lane, in said City, under Resolution of Intention No. 71296, adopted by the Council on April 30, 1940, be, and the said appeal, and all other appeals, be and they are hereby overruled and denied.

And the City Engineer's said Assessment No. 1711 is hereby confirmed and approved and the City Engineer of said City is hereby authorized and directed to attach his warrant thereto and record and issue the same in the manner and form provided by law. Said warrant

shall bear date of this order.

RESOLUTION NO. 72502 Adams Avenue Lighting District No. 1

BE IT RESOLVED, by the Council of the City of San Diego, as follows: That the proposed assessment of the total amount of the costs and expenses of the work or improvement of furnishing electric current for the lighting of ADAMS AVENUE, between Boundary Street and 36th Street, in the City of San Diego, California, made and filed with the Clerk of said Council by the City Engineer of said City of San Diego, and which said proposed assessment is contained in the document entitled, "Engineer's Report and Assessment for Adams Avenue Lighting District No. 1," filed in the office of said City Clerk September 20, 1940, be, and the same is hereby confirmed.

BE IT FURTHER RESOLVED, that the report of said City Engineer, heretofore made and filed with the Clerk of said Council, being contained in said document hereinabove

referred to, be, and the same is hereby adopted as a whole.

RESOLUTION NO. 72503 El Cajon Boulevard Lighting District No. 1

BE IT RESOLVED, by the Council of the City of San Diego, as follows: That the proposed assessment of the total amount of the costs and expenses of the work or improvement of furnishing electric current for the lighting of EL CAJON BOULEVARD, between the west line of Texas Street and the west line of Fairmount Avenue, in the City of San Diego, California, made and filed with the Clerk of said Council by the City Engineer of said City of San Diego, and which said proposed assessment is contained in the document "Engineer's Report and Assessment for El Cajon Boulevard Lighting District No. 1, filed in the office of said City Clerk September 16, 1940, be, and the same is hereby confirmed.

BE IT FURTHER RESOLVED, that the report of said City Engineer, heretofore made and filed with the Clerk of said Council, being contained in said document hereinabove referred to, be, and the same is hereby adopted as a whole.

RESOLUTION NO. 72504

BE IT RESOLVED by the Council of the City of San Diego, as follows: The City Manager is hereby authorized and directed to have the Cabrillo Playground lighted on Halloween night, October 31, 1940.

RESOLUTION NO. 72505 BE IT RESOLVED by the Council of the City of San Diego, as follows: Communications from the Cabrillo School P.T.A., La Playa Improvement Association, and others, requesting the lighting of the Cabrillo Playgrounds be, and they are hereby referred to the City Manager for report, as soon as possible.

RESOLUTION NO. 72506 BE IT RESOLVED by the Council of the City of San Diego, as follows: The communication from R.V.Perry, Major, Q.M.C., applying for a lease on Pueblo Lands, and communication from the City Manager, recommending the leasing of said Pueblo Lands to the United States of America for use as a cantonment site and gun firing positions for the armed forces, be and they are hereby referred to the City Manager and City Attorney

for lease, said lease to be submitted to the Council for approval.

RESOLUTION NO. 72507 WHEREAS, The City of San Diego did on the 5th day of February, 1939 lease and let to Oliver Sexson 491 acres of land contained in Pueblo Lots 1314, 1323 and 1326 of the Pueblo Lands of San Diego for a period of three (3) years from February 5, 1939 for grazing

purposes; and WHEREAS, said lease contains a provision providing for termination of said lease

by said City, which provision reads as follows:

"It is understood and agreed by the said parties that the said City may terminate this lease at any time by giving 60 days notice of such termination to the Lessee and by tendering said Lessee a proportionate part of any rentals paid in advance by said Lessee;

and

WHEREAS, the Government is desirous of securing a lease on all or a portion of said leased premises for use in its National Defense Program and the City Council of the City of San Diego finds it is to the best interests of the City to make said lands available to the Government for such use; NOW, THEREFORE,

BE IT RESOLVED, By the Council of The City of San Diego, as follows: That the City Manager be, and he is hereby authorized and instructed to serve upon the Lessee named in said lease a notice of intention to terminate the present existing lease in accordance with this above quoted provision.

Presented by WALTER W. COOPER

Approved as to form by D. L. AULT Passed and adopted by the said Council of the said City of San Diego, California,

this 22nd day of October, 1940, by the following vote, to-wit: YEAS - Councilmen: Simpson, Weggenman, Housh, Fish, Knox and Mayor Benbough

NAYS - Councilmen: None

ABSENT-Councilman: Flowers

(SEAL)

ATTEST: P.J.BENBOUGH

Mayor of the City of San Diego, California FRED W. SICK

City Clerk of the City of San Diego, California By AUGUST M. WADSTROM,

Deputy

I HEREBY CERTIFY that the above and foregoing resolution was passed by the Council of the said City of San Diego, at the time and by the vote, above stated.

(SEAL)

FRED W. SICK City Clerk of the City of San Diego, California By AUGUST M. WADSTROM,

Deputy

RESOLUTION NO. 72508

BE IT RESOLVED by the Council of the City of San Diego, as follows: Permission is hereby granted to R. E. Chenhall, 3092 University Avenue, to construct two residences on Lots 4-6 Block 459 Winder's Subdivision.

Variance to the restrictions of Ordinance No. 12988 be and it is hereby granted on the property mentioned above.

RESOLUTION NO. 72509

BE IT RESOLVED by the Council of the City of San Diego, as follows: Permission is hereby granted to Fortune Dogneaux, 2880 El Cajon Boulevard, to construct an auto court consisting of twenty-two units and owner's residence on Lots 7 to 17 Block 367 E.O. Rogers Subdivision, at Gaines Street and Pacific Highway.

RESOLUTION NO. 72510

BE IT RESOLVED by the Council of the City of San Diego, as follows: Permission is hereby granted to Leota E. McGaw and Hazel C. Collins, Joint Tenants 2227 Dale Street, to erect apartments and garages with steps on Lots 11 and 12 Block 21 Ocean Beach Park not closer to the property line on Lotus Street than five feet - the proposed structure to maintain the 15-foot setback, with the stairway projecting to the 5-foot line.

The provisions of Setback Ordinance No. 12321 be and they are hereby suspended on the property mentioned above.

RESOLUTION NO. 72514

BE IT RESOLVED by the Council of the City of San Diego, as follows:

Permission is hereby granted to Paul T. Cavanagh, 2331 "E" Street, to conduct a
floor show with paid entertainment at the "Shalimar Cafe", 4095 Pacific Highway, where
dencing is conducted and liquor is sold. This permission is subject to the regular license fee, and to compliance with existing regulations.

RESOLUTION NO. 72512

BE IT RESOLVED by the Council of the City of San Diego, as follows: Permission is hereby granted to Church of God in Christ, by Rev. Earl Denny, 3051 38th Street, to continue religious services in the tent at the southwest corner of 32nd Street and Clay Avenue, for a period of thirty days from October 14, 1940. This extension shall be under the same provisions as originally granted by Resolution No. 71795, adopted July 16, 1940.

RESOLUTION NO. 72513

BE IT RESOLVED by the Council of the City of San Diego, as follows: Permission is hereby granted to Harry Radin, 3505 - 5th Avenue, to conduct an auction sale at 3404 Adams Avenue, on October 24, 1940, for one day only, for the purpose of selling out a stock of merchandise consisting of bakery equipment formerly owned and operated by See's Bakery.

All regulations regarding auction sales shall be observed. Harry Radin will act

as auctioneer.

R E S O L U T I O N NO. 72514

BE IT RESOLVED by the Council of the City of San Diego, as follows: The petition of Concessionaires of the Mission Beach Amusement zone requesting revision of license fees, be and it is hereby referred to the City Manager.

RESOLUTION NO. 72515

BE IT RESOLVED by the Council of the City of San Diego, as follows:

The petition for paving the Alley in Block L Altadena, between the north line of Redwood Street and the south line of Lot 4, Block L, contained in Document No. 323617, be and it is hereby granted. Type of pavement to be 4 asphalt concrete.

The City Engineer is hereby authorized and directed to prepare and submit a plat of the district to be assessed for the proposed improvement.

RESOLVED by the Council of the City of San Diego, as follows: The petition for paving Landis Street, between Alabama Street and Mississippi Street, contained in Document No. 322468, be and it is hereby granted. Type of pavement to be 4" asphalt concrete.

The City Engineer is hereby authorized and directed to prepare and submit a plat

of the district to be assessed for the proposed improvement.

RESOLUTION NO. 72517

BE IT RESOLVED by the Council of the City of San Diego, as follows: The communication from Margaret Shepperd, Civic Affairs Day Secretary, and Floyd A. Johnson, Principal of the Herbert Hoover Senior High School, 4474 El Cajon Boulevard, announcing the intention of the Hoover High School to sponsor Civic Affairs Day on December 5, 1940, be and it is hereby approved.

BE IT FURTHER RESOLVED, that the City Clerk be and he is hereby authorized to

notify the sponsors that the date is acceptable to the Council.

RESOLUTION NO. 72518

BE IT RESOLVED by the Council of the City of San Diego, as follows: The claim of Jack C. Gainder, 2653 "L" Street, against The City of San Diego, for damage done to his bicycle on account of running into an open drain at Chatsworth and Alcott Streets, on or about September 14th, damaging his bicycle in the sum of one and 75/100 Dollars (\$1.75) be, and it is hereby allowed.

The City Auditor and Comptroller is hereby authorized to pay said claim from the

Small Claims Payment Fund of said City.

RESOLUTION NO. 72519

BE IT RESOLVED by the Council of the City of San Diego, as follows: The claim of Bonnie Newell, 2962 Long Branch Avenue, San Diego, against the City of San Diego, in the amount of \$25,000.00; said amount claimed to be due on account of damages for personal injuries caused when the automobile claimant was riding in struck a pile of dirt and debris on West Date Street, between Kettner Boulevard and California Street, about the 13th of August, 1940, be and said claim is hereby denied.

R E S O L U T I O N NO. 72520 BE IT RESOLVED by the Council of the City of San Diego, as follows: The claim of Ethel Palmer, 2962 Long Branch Avenue, filed in the office of the City Auditor and Comptroller on October 4, 1940, against the City of San Diego, in the amount of \$15,000.00; said amount claimed to be due on account of damages for personal injuries caused when the automobile claimant was riding in struck a pile of dirt and debris on West Date Street, between Kettner Boulevard and California Street, about the 13th of August, 1940, be and said claim is hereby denied.

RESOLUTION NO. 72521

BE IT RESOLVED by the Council of the City of San Diego, as follows: The claim of A. F. Denniss, 291 Third Street, Chula Vista, California, against the City of San Diego, in the amount of \$16.00; said amount claimed to be due on account of damages to his garages at 1326 - 18th Street, by a City motorcycle, on September 21, 1940, be and it is hereby allowed.

The City Auditor and Comptroller be and he is hereby authorized and directed to

pay said claim from the Small Claims Payment Fund of said City.

R E S O L U T I O N NO. 72522

BE IT RESOLVED by the Council of the City of San Diego, as follows: The communication from R. E. Riesland, Ramona, California, and the communication from City Engineer, bearing Document No. 323837, requesting and recommending the execution of a severance agreement covering the South half of the Northeast quarter of Section 32, Township 12 South, Range 1 East, S.B.B. & M., leased to the said R. E. Riesland by the City of San Diego, be and they are hereby referred to the City Attorney for the preparation of the necessary papers to authorize said agreement.

RESOLUTION NO. 72523

BE IT RESOLVED by the Council of the City of San Diego, as follows: The San Diego Gas & Electric Company is hereby authorized and directed to install a 400 c.p. overhead street lamp at each of the following intersections: Monitor Road and Plainview Road; Elevation Road and Plainview Road.

R E S O L U T I O N NO. 72524 BE IT RESOLVED by the Council of the City of San Diego, as follows: The San Diego Gas & Electric Company is hereby authorized and directed to install an overhead street lamp at each of the following intersections:

60th Street at Adams Avenue Goldfinch Street at Barr Avenue Jackdaw Street at Pole #3654; (3600 Block) Florida Street at Upas Street in Park; 33rd Street at Nutmeg Street.

600 c.p.

Reynard Way at Palm Street West Point Loma Blvd. at Rialto Street West Point Loma Blvd. at Famosa Street

RESOLUTION NO. 72525

BE IT RESOLVED by the Council of the City of San Diego, as follows: The communication from the City Engineer, bearing Document No. 323802, recommending that Eminent Domain proceedings be authorized to secure public sewer easements for completion of the main Chollas Valley trunk sewer, be and it is hereby referred to the City Attorney for the proper papers to commence such proceedings.

RESOLUTION NO. 72526

BE IT RESOLVED by the Council of the City of San Diego, as follows: The communication from the Director of Public Works, bearing Document No. 323914, recommending that the City Manager be authorized to call for bids for the improvement of Euclid Avenue between the northerly line of El Cajon Boulevard and the southerly line of Monroe Avenue, at such time as the money can be made available by the Department of Public Works, be and said recommendation is hereby adopted.

RESOLUTION OF AWARD NO. 72527 Alley in Block 18, Subdivision of Lots 20 to 50, Block N, Teralta.

RESOLVED, that the Council of the City of San Diego, California, having in open session on the 8th day of October, 1940, opened, examined and publicly declared all sealed proposals or bids for the following work to be done and improvement to be made in said City to-wit:

All the street work and improvement described in Resolution of Intention No. 72037, adopted by the Council on August 13, 1940, and on file in the office of the City Clerk of said City for the grading, paving and otherwise improving of the ALLEY IN BLOCK 18, SUB-DIVISION OF LOTS 20 to 50, BLOCK N, TERALTA, in the City of San Diego, California, within the limits and as particularly described in said Resolution of Intention.

For a particular description of the work reference is hereby made to said Resolution of Intention.

The costs and expenses of said work and improvement are to be assessed upon the district which is more particularly described in said Resolution of Intention.

The said Council determined that serial bonds extending over a period ending nine years from the second day of January next succeeding the fifteenth day of the next October following their date, bearing interest at the rate of six per cent. per annum, shall be issued to represent assessments of twenty-five dollars or more for the expenses of said work and improvement, as provided by the Improvement Act of 1911, and amendments thereto.

For further particulars, reference is hereby made to said Resolution of Intention Said Council hereby rejects all of said proposals or bids, except the next herein mentioned, and hereby awards the contract for said work or improvement to the lowest, regular responsible bidder, to-wit: To GRIFFITH COMPANY, at the prices named in its bid, for said work, on file in the office of the Clerk of said City of San Diego, to-wit:

Excavation, per cubic yard, \$0.01 Preparation of subgrade, per square foot, \$0.121 Pavement, per square foot,

cast iron water main, with fittings, connections and appurtenances, as shown on the plans, laid, per lineal foot

The City Clerk of said City is hereby directed to cause a notice of this award to be published twice in the San Diego Union, a daily newspaper published and circulated in said City, and hereby designated for that purpose by said Council.

Passed and adopted by the said Council of the said City of San Diego, California,

this 22nd day of October, 1940, by the following vote, to-wit:

YEAS - Councilmen: Simpson, Weggenman, Fish, Knox and Mayor Benbough

NAYS - Councilmen: None

ABSENT-Councilmen: Housh and Flowers.

ATTEST: P.J.BENBOUGH Mayor of the City of San Diego, California (SEAL)

FRED W. SICK City Clerk of the City of San Diego, California By AUGUST M. WADSTROM,

Deputy I HEREBY CERTIFY that the above and foregoing resolution was passed by the Council of the said City of San Diego, at the time and by the vote, above stated.

(SEAL)

FRED W. SICK City Clerk of the City of San Diego, California By AUGUST M. WADSTROM,

Deputy

RESOLUTION ORDERING WORK NO. 72528 Main Street

RESOLVED, By the Council of The City of San Diego, California, that the public interest and convenience require the work hereinafter described to be done, and therefore the said Council hereby orders the following work to be done and improvement to be made in said City, to-wit:

All the street work described in Resolution of Intention No. 72211, adopted by the Council on September 10, 1940, and on file in the office of the City Clerk of said City for the grading and construction of sidewalk on MAIN STREET, in the City of San Diego, California, within the limits and as particularly described in said Resolution of Intention For a particular description of the work reference is hereby made to said Resolu-

tion of Intention. The said Council determined that serial bonds extending over a period ending nine years from the second day of January next succeeding the fifteenth day of the next October following their date, bearing interest at the rate of six per cent per annum, shall be issued to represent assessments of twenty-five dollars or more for the expenses of said work and improvement, as provided by the Improvement Act of 1911, and amendments thereto.

For further particulars, reference is hereby made to said Resolution of Intention The City Clerk of said City is hereby directed to post conspicuously for five (5) days, on or near the Council chamber door of the said Council, in the manner and form required by law, a notice, with specifications, together with a copy of the prevailing wage adopted by Resolution No. 72137, adopted on the 28th day of August, 1940, all of which is more particularly set forth in the Resolution of Intention, inviting sealed proposals or bids for doing the work ordered; and said Clerk is hereby directed to publish twice in the San Diego Union a daily newspaper published and circulated in said City, and hereby designated for that purpose by said Council a notice inviting such proposals for doing the said work, and referring to the specifications and prevailing wage schedule posted or on file.

Passed and adopted by the said Council of the said City of San Diego, California, this 22nd day of October, 1940, by the following vote, to-wit:

YEAS - Councilmen: Simpson, Weggenman, Fish, Knox and Mayor Benbough

NAYS - Councilmen: None

ABSENT-Councilmen: Housh and Flowers

(SEAL)

ATTEST: P.J.BENBOUGH Mayor of the City of San Diego, California FRED W. SICK City Clerk of the City of San Diego, California By AUGUST M. WADSTROM,

Deputy I HEREBY CERTIFY that the above and foregoing resolution was passed by the Council of the said City of San Diego, at the time and by the vote, above stated.

FRED W. SICK City Clerk of the City of San Diego, California (SEAL) By AUGUST M. WADSTROM,

Deputy

RESOLUTION NO. 72529
APPOINTING TIME AND PLACE FOR HEARING PROTESTS, AND DIRECTING
CLERK TO GIVE NOTICE OF SAID HEARING-LA JOLLA LIGHTING DISTRICT
NO. 1

WHEREAS, the City Engineer of the City of San Diego, California, having made and filed on the 11th day of October 1940, with the Clerk of the Council of said City of San Diego, a report, in writing, as required by Resolution of Intention No. 72351, adopted by said Council on the 1st day of October 1940, and on file in the office of the City Clerk of said City, and said Clerk having presented the said report to said Council for consideration, and said report appearing in all particulars to be in the form and substance required by law, NOW THEREFORE,

BE IT RESOLVED, by the Council of the City of San Diego, as follows:
That Tuesday, the 19th day of November, 1940, at 10:00 o'clock in the forenoon of
said day, and the Council Chamber on the third floor of the City Hall, in said City of San
Diego, be, and the same hereby are, appointed as the time and place for hearing protests in
relation to the following proposed improvement, to-wit:

The furnishing of electric current for the lighting of the ornamental street lights located on the following streets, in the City of San Diego, California, to-wit: LA JOLLA BOULEVARD, between the westerly production of the southerly line of

Genter Street and the southeasterly line of Prospect Street;

PROSPECT STREET, between La Jolla Boulevard and Cave Street; PROSPECT PLACE, between Cave Street and Blue Bird Lane; GIRARD AVENUE, between Silverado Street and Prospect Street; HERSCHEL AVENUE, between Silverado Street and Prospect Street;

and

WALL STREET, between Girard Avenue and Ivanhoe Avenue.

Such furnishing of electric current shall be for the period of one year from and including January 1, 1941, to-wit, to and including December 31, 1941.

And said Clerk of said Council is hereby directed to cause to be conspicuously posted along all streets and parts of streets and other public places and rights of way owned or held by said City where any work or improvement described in said Resolution of Intention is to be done or made, notices of the passage of said Resolution of Intention and of the filing of said report, in the manner and in the form required by law, and shall also cause a notice similar in substance to be published by two consecutive insertions in The San Diego Union, a daily newspaper published and circulated in the City of San Diego, said newspaper being hereby designated by said Council for that purpose.

And said Clerk is hereby further directed to post and publish the said notice, as above provided, at least ten days before the date set for the hearing of said protests.

Passed and adopted by the said Council of the said City of San Diego, California,

this 22nd day of October, 1940, by the following vote, to-wit:

YEAS - Councilmen: Simpson, Weggenman, Fish, Knox and Mayor Benbough

NAYS - Councilmen: None

ABSENT-Councilmen: Housh and Flowers

(SEAL)

ATTEST: P.J.BENBOUGH

Mayor of The City of San Diego, California

FRED W. SICK

City Clerk of The City of San Diego, California

By AUGUST M. WADSTROM,

Deputy
I HEREBY CERTIFY that the above and foregoing resolution was passed by the Council of the said City of San Diego, at the time and by the vote, above stated.

(SEAL)

FRED W. SICK
City Clerk of The City of San Diego, California
By AUGUST M. WADSTROM,
Deputy

RESOLUTION NO. 72530
APPOINTING TIME AND PLACE FOR HEARING PROTESTS, AND DIRECTING
CLERK TO GIVE NOTICE OF SAID HEARING-EIGHTH AVENUE LIGHTING
DISTRICT NO. 1.

WHEREAS, the City Engineer of the City of San Diego, California, having made and filed on the 11th day of October 1940, with the Clerk of the Council of said City of San Diego, a report, in writing, as required by Resolution of Intention No. 72350, adopted by said Council on the 1st day of October 1940, and on file in the office of the City Clerk of said City, and said Clerk having presented the said report to said Council for consideration, and said report appearing in all particulars to be in the form and substance required by law, NOW THEREFORE,

BE IT RESOLVED, by the Council of the City of San Diego, as follows:

That Tuesday, the 19th day of November, 1940, at 10:00 o'clock in the forenoon of said day, and the Council Chamber on the third floor of the City Hall, in said City of San Diego, be, and the same hereby are, appointed as the time and place for hearing protests in relation to the following proposed improvement, to-wit:

The furnishing of electric current for the lighting of the ornamental street lights located on EIGHTH AVENUE, between the northerly line of Pennsylvania Avenue produced easterly and a line parallel to and distant 125 feet north of the north line of Brookes Avenue; and on PENNSYLVANIA AVENUE, between the west line of Eighth Avenue and the east line of the Alley in Block 7, Crittenden's Addition, produced south, in the City of San Diego, California.

And said Clerk of said Council is hereby directed to cause to be conspicuously posted along all streets and parts of streets and other public places and rights of way owned or held by said City where any work or improvement described in said Resolution of Intention is to be done or made, notices of the passage of said Resolution of Intention and of the filing of said report, in the manner and in the form required by law, and shall cause a notice similar in substance to be published by two consecutive insertions in The San Diego Union, a daily newspaper published and circulated in the City of San Diego, said newspaper being hereby designated by said Council for that purpose.

And said Clerk is hereby further directed to post and publish the said notice, as above provided, at least ten days before the date set for the hearing of said protests.

Passed and adopted by the said Council of the said City of San Diego, California, this 22nd day of October, 1940, by the following vote, to-wit:

YEAS - Councilmen: Simpson, Weggenman, Fish, Knox and Mayor Benbough

NAYS - Councilmen: None

ABSENT-Councilmen: Housh and Flowers

(SEAL)

ATTEST: P.J.BENBOUGH

Mayor of The City of San Diego, California
FRED W. SICK

City Clerk of The City of San Diego, California
By AUGUST M. WADSTROM,

Deputy

I HEREBY CERTIFY that the above and foregoing resolution was passed by the Council of the said City of San Diego, at the time and by the vote, above stated. FRED W. SICK

(SEAL)

City Clerk of The City of San Diego, California By AUGUST M. WADSTROM,

Deputy

RESOLUTION NO. 72531 APPOINTING TIME AND PLACE FOR HEARING PROTESTS, AND DIRECTING CLERK TO GIVE NOTICE OF SAID HEARING-SEVENTH AVENUE LIGHTING DISTRICT NO. 1.

WHEREAS, the City Engineer of the City of San Diego, California, having made and filed on the 11th day of October 1940, with the Clerk of the Council of said City of San Diego, a report, in writing, as required by Resolution of Intention No. 72349, adopted by said Council on the 1st day of October 1940, and on file in the office of the City Clerk of said City, and said Clerk having presented the said report to said Council for consideration, and said report appearing in all particulars to be in the form and substance required by law, NOW THEREFORE,

BE IT RESOLVED, by the Council of the City of San Diego, as follows: That Tuesday, the 19th day of November 1940, at 10:00 o'clock in the forenoon of said day, and the Council Chamber on the third floor of the City Hall, in said City of San Diego, be, and the same hereby are, appointed as the time and place for hearing protests

in relation to the following proposed improvement, to-wit:

The furnishing of electric current for the lighting of the ornamental street lights located on SEVENTH AVENUE, between the north line of Upas Street and a line parallel to and distant 680 feet north of the north line of Upas Street, in the City of San Diego, California. Such furnishing of electric current shall be for a period of one year from and in-

cluding January 1, 1941, to-wit, to and including December 31, 1941.

And said Clerk of said Council is hereby directed to cause to be conspicuously posted along all streets and parts of streets and other public places and rights of way owned or held by said City where any work or improvement described in said Resolution of Intention is to be done or made, notices of the passage of said Resolution of Intentinn and of the filing of said report, in the manner and in the form required by law, and shall also cause a notice similar in substance to be published by two consecutive insertions in The San Diego Union, a daily newspaper published and circulated in the City of San Diego, said newspaper being hereby designated by said Council for that purpose.

And said Clerk is hereby further directed to post and publish the said notice, as above provided, at least ten days before the date set for the hearing of said protests.

Passed and adopted by the said Council of the said City of San Diego, California, this 22nd day of October, 1940, by the following vote, to-wit:

YEAS - Councilmen: Simpson, Weggenman, Fish, Knox and Mayor Benbough

NAYS - Councilmen: None

ABSENT-Councilmen: Housh and Flowers

(SEAL)

ATTEST: P.J.BENBOUGH Mayor of The City of San Diego, California FRED W. SICK City Clerk of The City of San Diego, California By AUGUST M. WADSTROM,

Deputy I HEREBY CERTIFY that the above and foregoing resolution was passed by the Council of the said City of San Diego, at the time and by the vote, above stated.

(SEAL)

FRED W. SICK City Clerk of The City of San Diego, California By AUGUST M. WADSTROM,

Deputy

RESOLUTION NO. 72532 DIRECTING NOTICE INVITING SEALED PROPOSALS-LOGAN AVENUE LIGHTING DISTRICT NO. 1

BE IT RESOLVED By the Council of the City of San Diego, California, as follows: That the City Clerk of the City of San Diego, California, be, and he hereby is directed to publish for two days, in the newspaper hereinafter designated, in the manner and form required by law, notice inviting sealed proposals or bids for doing all of the following work, to-wit:

The furnishing of electric current for the lighting of the ornamental street lights located on the following streets in the City of San Diego, California, to-wit:

LOGAN AVENUE, between the northwesterly line of Evans Street and the easterly line

of 26th Street; 26TH STREET, between the westerly prolongation of the southerly line of Marcy Avenue and the northerly line of National Avenue.

Such furnishing of electric current shall be for a period of one year from and

including November 16, 1940, to-wit, to and including November 15, 1941.

All of said work shall be done strictly in accordance with the plans and specifications contained in the report of the City Engineer of said City, being document entitled, Engineer's Report and Assessment for Logan Avenue Lighting District No. 1," filed September 7, 1940, in the office of the City Clerk of said City.

That The San Diego Union, a daily newspaper, published and circulated and of general circulation in said City of San Diego, is hereby designated as the newspaper in which said notice inviting sealed proposals for doing the said work, shall be published, in the manner

and form, and by the persons required by law.

Passed and adopted by the said Council of the said City of San Diego, California, this 22nd day of October, 1940, by the following vote, to-wit:

YEAS - Councilmen: Simpson, Weggenman, Fish, Knox and Mayor Benbough

NAYS - Councilmen: None

ABSENT-Councilmen: Housh and Flowers

ATTEST: P.J.BENBOUGH Mayor of The City of San Diego, California FRED W. SICK

City Clerk of The City of San Diego, California By AUGUST M. WADSTROM,

Deputy. I HEREBY CERTIFY that the above and foregoing resolution was passed by the Council of the said City of San Diego, at the time and by the vote above stated. FRED W. SICK

(SEAL)

(SEAL·)

City Clerk of The City of San Diego, California By AUGUST M. WADSTROM,

Deputy

RESOLUTION NO. 72533 Alley in Block A, Altadena.

BE IT RESOLVED, by the Council of the City of San Diego, as follows:

That the plans, drawings, typical cross-sections, profiles and specifications for the grading, paving and otherwise improving of the ALLEY IN BLOCK A, ALTADENA, in said City between the north line of Thorn Street and the south line of Upas Street, as prepared by the City Engineer of The City of San Diego and filed in the office of the City Clerk of said City on September 19, 1940, under Document No. 323126, be, and the same are hereby approved and adopted as the official plans, drawings, typical cross-sections, profiles and specifications for said work and improvement.

BE IT FURTHER RESOLVED, that that certain Plat No. 1803, showing the exterior boundaries of the district to be included in the assessment for the work and improvement upon the said alley hereinabove mentioned, be, and the same is hereby approved; and the City Clerk of said City is hereby directed to file said plat in the office of the City Engineer

of said City.

RESOLUTION OF INTENTION NO. 72534 Alley in Block A, Altadena.

RESOLVED, that it is the intention of the Council of The City of San Diego, California, to order the following work to be done and improvement to be made in said City, to-wit:

That the ALLEY IN BLOCK A, ALTADENA, in said City, between the north line of Thorn Street and the south line of Upas Street, be graded, and the subgrade prepared and paved with a one and one-half inch asphalt concrete wearing surface laid upon a two and one-half inch asphalt concrete base, and that a cement concrete sewer lateral and appurtenances be constructed therein.

All of the said work hereinbefore generally described shall be constructed in the manner, at the locations, within the limits, of the materials, and of the dimensions as shown upon and in accordance with the plans, profiles, drawings typical cross-sections and specifications therefor contained in Document No. 323126, on file in the office of the City Clerk of said City, and copies of which are on file in the office of the City Engineer of said City, and by this reference thereto all said plans, profiles, drawings, typical cross-

secionts and specifications are made a part hereof.

The said Council hereby determines and declares that serial bonds shall be issued to represent each assessment of twenty-five dollars or more remaining unpaid after the full expiration of thirty days from the date of the warrant, to represent the expenses of said work and improvement. Said serial bonds shall extend over a period ending nine years from the second day of January next succeeding the fifteenth day of the next October following their date, and an even annual proportion of the principal sum thereof shall be payable by coupon on the second day of January every year after the fifteenth day of the next October following their date until the whole is paid. Said bonds shall bear interest at the rate of six per cent per annum, interest payable semi-annually by coupon, on all sums unpaid until the whole of said principal and interest are paid. Said bonds shall be issued and the principal and interest thereof shall be paid under and in pursuance of the Improvement Act of 1911, and amendments thereto.

That the contemplated work and improvement hereinbefore mentioned is in the opinion of said Council of more than local and ordinary public benefit, and the expenses of such work and improvement are made chargeable upon the district hereinafter described, and said Council does hereby declare said district to be the district benefited by said work and improvement, and to be assessed to pay the costs and expenses thereof. Said district is described as follows, to-wit: All that real property in the said City of San Diego included within the exterior boundary lines of said district, as shown upon certain plat No. 1803, indicating the exterior boundary lines of such district, which plat, approved by the Council, is on file in the office of the City Engineer of said City; excepting therefrom all public streets, roads, alleys, avenue and highways. Reference is hereby made to

said plat for a particular description of such district.

The Council in accordance with the provisions of Art. XII of the Charter of said City, have ascertained and declared by the adoption of Resolution No. 72297, adopted on the 24th day of September, 1940, that the prevailing rate of per diem wages paid by private employers in the said City of San Diego, for the same quality of service for a day of eight (8) hours for each craft, labor, type of workman or mechanic needed to execute said work,

is as follows:

•	Per 8 hour day	Per hour
Asphalt raker	\$ 5.00	\$ 0.625
Asphalt spreader	5.00	0.625
Auto mechanic	6.00	0.75
Backfill machine operator	6.00	0.75
Blacksmith	6.00	0.75
Blademan	6.00	0.75
Bricklayer	12.00	1.50
Bricklayer tender	7.00	0.875
Bulldozer operator	6.00	0.75
Bulldozer operator over 50 HP	10.00	1.25
Carpenter	8.00	1.00
Caulker .	6.00	0.75
Cement finisher	10.00	1.25
Clerk	6.00	0.75
Compressor operator	10.00	1.25
Concrete mixerman	7.00	0.875
Concrete spreader	5.00	0.625
Concrete tamper	5.00	0.625
Crane operator	9.00	1.125
Driller	7.00	0.875
Drill sharpener	6.00	0.75
Electrician	10.00	1.25
Engineer, hoisting	10.00	1.25
Engineer, asphalt plant	10.00	1.25
Finish machine operator	6.00	0.75
Form setter	6.00	0.75
Jackhammer man	7.00	0.875
Kettleman, asphalt or lead	6.00	0.75
Laborer, common	5.00	0.625
Materialman	6.00	0.75
Pipelayer	6.00	0.75
Plumber	10.00	1.25
Powderman	6.00	0.75
Pumpman	6.00	0.75
- ombinon	0.00	. 0.15

	Per 8 hour day	Per hour
Reinforcing steel worker	\$10.00	\$ 1.25
Road grader operator	6.00	0.75
Roller operator	10,.00	1.25
Shovel operator, 1 yard and over,	10.00	1.25
Shovel operator, less than 1 yard	8.00	1.00
Shovel fireman and watchman	7.00	0.875
Shovel oiler	б.00	0.75
Teamster	5.00	0.625
Tractor operator, over 50 HP	10.00	1.25
Tractor operator, 50 HP and under	6.00	0.75
Time keeper	6.00	0.75
Trenching machine operator	10.00	1. 25
Truck driver, 15,500 lbs and under	5.44	0.68
Truck driver, over 15,500 lbs	6.00	0.75.
Watchman	5.00	0.625
Welder	11.00	. 1. 375
Skilled labor not above listed	8.00	1.00
Legal holidays, including Sundays	and Saturdays wher	e crafts work a

NOTICE IS HEREBY GIVEN, that on Tuesday, the 19th day of November, 1940, at 10:00 o'clock A.M., in the Council Chamber of the City Hall of said The City of San Diego, any and all persons having any objections to the proposed work or improvement, to the grade at which said work is to be done, or to the extent of the district to be assessed to pay the costs and expenses of said proposed work or improvement, may appear before said Council and show cause why said proposed improvement should not be carried out in accordance with this Resolution.

five day week, and other overtime when permitted by law, to be paid for

That the Clerk of said City be, and he is hereby directed to cause this Resolution of Intention to be published twice in the San Diego Union, a daily newspaper published and

circulated in said City, and hereby designated for that purpose by the Council.

That the Clerk of said City be, and is hereby directed to mail notice of the adoption of this Resolution of Intention, postage prepaid, to all persons owning real property proposed to be assessed, whose names and addresses appear on the last equalized County Assessment Roll, at his address as shown upon such roll, and to any person, whether owner in fee or having a lien upon, or legal or equitable interest in any land within said proposed district, who has filed his name and address and the designation of the land in which he is interested with the Clerk of said City, all in the time, form and manner required by law.

The Clerk of said City shall, upon completion of the mailing of said notices, file with the City Council an affidavit setting forth time and manner of the compliance with the

above requirements for mailing such notices.

at the rate of time and one half.

of Intention, cause to be conspicuously posted along the line of said contemplated work or improvement, at not more than three hundred feet in distance apart, but not less than three in all, notices of the passage of this Resolution of Intention, and when the work to be done is only upon an entire crossing or intersection, or any part thereof, he shall cause such notices to be conspicuously posted in front of each quarter block or irregular block liable to be assessed, and when the work is chargeable upon a district, he shall cause such notices to be conspicuously posted upon all open streets within such district at not more than three hundred feet in distance apart on each street so posted; all in the time, form and manner required by law; and thereupon said City Engineer shall cause to be filed in the office of the City Clerk of said City, an affidavit showing the posting of said notices of improvement

All of the herein proposed work shall be done in pursuance of an Act of the Legislature of the State of California, designated as the "Improvement Act of 1911," approved

April 7, 1911, and amendments thereto.

Passed and adopted by the said Council of the said City of San Diego, California,

this 22nd day of October, 1940, by the following vote, to-wit:

YEAS - Councilmen: Simpson, Weggenman, Fish, Knox and Mayor Benbough

NAYS - Councilmen: None

ABSENT-Councilmen: Housh and Flowers

(SEAL)

ATTEST: P.J.BENBOUGH
Mayor of the City of San Diego, California
FRED W. SICK

City Clerk of the City of San Diego, California
By AUGUST M. WADSTROM,

Deputy

I HEREBY CERTIFY that the above and foregoing resolution was passed by the Council of the said City of San Diego, at the time and by the vote, above stated.

FRED W. SICK

(SEAL)

City Clerk of the City of San Diego, California
By AUGUST M. WADSTROM,

Deputy

RESOLUTION OF INTENTION NO. 72535

Whittier Street

BE IT RESOLVED, By the Council of The City of San Diego, that the public interest and convenience of said City require the closing up of a portion of the street hereinafter mentioned; and

BE IT FURTHER RESOLVED, that it is the intention of said Council to order the closing of WHITTIER STREET, in said City, for its entire width, between the southwesterly prolongation of the southeasterly line of Lot 4, Block 192, Roseville, according to the map thereof No. 165, filed in the office of the County Recorder of San Diego County, California, and the northwesterly line of said Roseville.

That it is not deemed necessary that any land be taken therefor.

That the exterior boundaries of the district of lands in said City to be affected by said work and improvement, and to be assessed to pay the damages, costs and expenses

thereof, are described as follows:

Beginning at the most southerly corner of Lot 4, Block 192, Roseville, according to the map thereof No. 165 filed in the office of the County Recorder of San Diego County, California; thence northeasterly along the southeasterly line of said Lot 4 a distance of 50.00 feet to a point; thence northwesterly parallel to the southwesterly line of said Block 192 to the northwesterly line of said Roseville; thence southwesterly along the northwesterly line of said Roseville to and distant 50.00 feet southwesterly from the northeasterly line of Block 178, said Roseville; thence southeasterly along said last described parallel line to the southeasterly line of Lot 9, Block 178, said Roseville; thence northeasterly along the southeasterly line of said Lot 9 to the northeasterly corner thereof; thence northeasterly in a direct line to the point of beginning; excepting therefrom all public streets, roads, alleys, avenues and highways.

That the San Diego Union, a daily newspaper published and circulated, and of general circulation, in the said City of San Diego, be, and it is hereby designated as the newspaper in which the City Manager and Director of Public Works of said City shall cause to be published, in the manner and form required by law, notice of the passage of this Resolution of Intention, and the said City Manager and Director of Public Works is hereby directed to cause notices of the passage of this resolution to be posted in the manner and form required by law, and to cause a notice similar in substance to be published in said newspaper for a period of ten days in the manner required by law.

Passed and adopted by the said Council of the said City of San Diego, California,

this 22nd day of October, 1940, by the following vote, to-wit:

YEAS - Councilmen: Simpson, Weggenman, Fish, Knox and Mayor Benbough

NAYS - Councilmen: None

ABSENT-Councilmen: Housh and Flowers

(SEAL)

ATTEST: P.J.BENBOUGH Mayor of the City of San Diego, California

FRED W. SICK City Clerk of the City of San Diego, California By AUGUST M. WADSTROM,

Deputy

I HEREBY CERTIFY that the above and foregoing resolution was passed by the Council of the said City of San Diego, at the time and by the vote, above stated.

(SEAL)

FRED W. SICK City Clerk of the City of San Diego, California By AUGUST M. WADSTROM,

RESOLUTION NO. 72536. APPROVING ENGINEER'S REPORT AND FIXING TIME AND PLACE FOR

HEARING THEREON - ALLEY IN BLOCK 83, CITY HEIGHTS.
WHEREAS, the City Engineer of The City of San Diego, California, having made and filed on the 14th day of October, 1940, with the Clerk of the Council of said City of San Diego, a report in writing, on the proposed improvement of the ALLEY IN BLOCK 83, CITY HEIGHTS, between the north line of Dwight Street and the south line of Landis Street, in the City of San Diego, California, in conformity with the provisions of the Special Assessment, Investigation, Limitation and Majority Protest Act of 1931; and

WHEREAS, this Council has duly considered said report; NOW, THEREFORE, BE IT RESOLVED, By the Council of The City of San Diego, as follows:

That said report of the City Engineer be, and the same is hereby approved by this

Council.

BE IT FURTHER RESOLVED, that Tuesday, the 26th day of November, 1940, at 10:00 o'clock in the forenoon of said day and the Council Chamber on the athird floor of the City Hall, in said City of San Diego, be, and the same hereby are appointed as the time and place for hearing on said report; that it be, and it is hereby ordered that such hearing shall be held before the Council of said City; and that the City Clerk of said City be, and he is hereby authorized and directed to mail notice, with postage thereon prepaid, to each person to whom land in the proposed assessment district is assessed on the last equalized assessment County assessment roll, at his address as shown on said roll, and to any person, whether owner in fee or having a lien upon or legal or equitable interest in any land within the proposed district, who has filed his name and address and a designation of the lands in which he is interested with said Clerk; said notice to be mailed at least thirty (30) days prior to the date of said hearing.

Passed and adopted by the said Council of the said City of San Diego, California,

this 22nd day of October, 1940, by the following vote, to-wit:

YEAS - Councilmen: Simpson, Weggenman, Fish, Knox and Mayor Benbough

NAYS - Councilmen: None

ABSENT-Councilmen: Housh and Flowers

(SEAL)

ATTEST: P.J.BENBOUGH Mayor of the City of San Diego, California

FRED W. SICK City Clerk of the City of San Diego, California

By AUGUST M. WADSTROM,

I HEREBY CERTIFY that the above and foregoing resolution was passed by the Council of the said City of San Diego, at the time and by the vote, above stated. FRED W. SICK

(SEAL)

City Clerk of the City of San Diego, California By AUGUST M. WADSTROM,

RESOLUTION NO. 72537 SPECIAL ASSESSMENT PROCEEDINGS FOR THE IMPROVEMENT OF THE NORTH AND SOUTH ALLEY IN BLOCK 107, UNIVERSITY HEIGHTS.

WHEREAS, this Council did by its Resolution No. 72181, do and determine all the things required by Sections 2 and 13 of the "Special Assessment Investigation, Limitation and Majority Protest Act of 1931"; and

WHEREAS, the owners of more than fifteen per cent of the area of the proposed assessment district, as described in said Resolution No. 72181, did by their return host cards demand the investigation provided for by said Act; NOW, THEREFORE,

BE IT RESOLVED by this Council that it be, and it is hereby determined that the owners of more than fifteen per cent of the area of said assessment district by their return post cards did demand the making of the investigation as provided by said Act.

BE IT FURTHER RESOLVED, that the City Engineer of said City be, and he is hereby

authorized and directed to prepare a written report upon the proposed improvement of the NORTH AND SOUTH ALLEY IN BLOCK 107, UNIVERSITY HEIGHTS, between the south line of Meade Avenue and the north line of the east and west alley in said Block 107, in the City of San Diego, California, which report shall contain, in addition to the matters mentioned in

Section 2 of said Act, the following information, to-wit:

A. Map, plat or diagram showing:

1. The nature, location and extent of the improvement. 22 Each separate lot or parcel of land to be assessed.

B. The total estimated improvement cost:

1. Incidental expenses to be separately shown. 2. Cost of each class of construction must be separately shown. C. Assessed value as per latest equalized County Assessment Roll.

1. Of each parcel to be assessed

2 The total assessed value of lands to be assessed

D. The total assessed value of improvements within the district. Total true value of all lands to be assessed, determined as per Section 2 of

said Act.

The true value of each parcel of the lands to be assessed.

The per parcel, and the total outstanding special assessments (exclusive of interest and penalties); showing:

1. Direct special assessments (as under 1911 Street Act).

2. Unpaid, levied advalorem special assessments. Unlevied advalorem special assessments which will be levied upon each parcel of land to be assessed to pay principal of bonds theretofore issued.

1. Estimated on each parcel of land to be assessed.

2. Total estimated amount of such special assessments upon all the lands to be assessed. Said estimates to be proportioned according to the assessed value on said last equalized assessment roll, and also proportioned according to zones (if any), and the percentages of such zones.

Estimated direct and advalorem special assessments in all proceedings in which a resolution ordering work has been adopted, but assessment unlevied, showing:

1. Such estimates against each parcel of land to be assessed.

2. Total upon all the parcels of land to be assessed. The advalorem assessments to be computed in the manner provided in paragraph (1) of Section 3 of said Limitation Act.

Estimated assessments to be levied in this proceeding as follows:

1. Estimated assessments upon each parcel of land to be assessed. 2. Total assessment to be levied upon all the lands to be assessed.

Serial bonds to be issued to represent assessments of \$25.00 or over.

1. Number of years to run.

2. Actual rate of interest.

The full report to be made in conformity with the provisions of the "Special Assessment Investigation, Limitation and Majority Protest Act of 1931," and particularly with Section 3 thereof, and delivered to the Council.

Passed and adopted by the said Council of the said City of San Diego, California,

this 22nd day of October, 1940, by the following vote, to-wit:

YEAS - Councilmen: Simpson, Weggenman, Fish, Knox and Mayor Benbough

NAYS - Councilmen: None

ABSENT-Councilmen: Housh and Flowers

(SEAL)

ATTEST: P.J.BENBOUGH

Mayor of the City of San Diego, California

FRED W. SICK

City Clerk of the City of San Diego, California By AUGUST M. WADSTROM,

Deputy

I HEREBY CERTIFY that the above and foregoing resolution was passed by the Council of the said City of San Diego, at the time and by the vote, above stated.

(SEAL)

FRED W. SICK City Clerk of the City of San Diego, California By AUGUST M. WADSTROM,

Deputy

RESOLUTION NO. 72538 RESOLUTION DETERMINING THAT THE PROPOSED ASSESSMENT FOR THE IMPROVEMENT OF A PORTION OF STRANDWAY, IN THE CITY OF SAN DIEGO; WILL NOT EXCEED THE LIMITATIONS OF THE SPECIAL ASSESSMENT INVESTIGATION, LIMITATION AND MAJORITY PROTEST ACT OF 1931 AND

WHEREAS, the City Engineer of The City of San Diego, California, did on the 28th day of August, 1940, file with the Clerk of the Council of said City a written report on the proposed improvement of STRANDWAY, within the limits and as particularly described in Resolution No. 71171, adopted by the Council of said City April 9, 1940, in conformity with the provisions of the Special Assessment Investigation, Limitation and Majority Protest Act of 1931 and amendments thereto; and

WHEREAS, all investigations and reports provided for by said Act in connection with the said proposed improvement have been completed; NOW, THEREFORE,

AMENDMENTS THERETO.

BE IT RESOLVED, By the Council of The City of San Diego, as follows: That the proposed assessment for the improvement of STRANDWAY, within the limits and as particularly described in said Resolution No. 71171, will not exceed the limitations of the Special Assessment Investigation, Limitation and Majority Protest Act of 1931 and amendments thereto.

BE IT FURTHER RESOLVED, that the City Engineer is hereby authorized and directed to prepare the necessary plans and specifications for the grading and paving of STRANDWAY, in said City, within the limits and as particularly described in said Resolution No. 71171.

Passed and adopted by the said Council of the said City of San Diego, California, this 22nd day of October, 1940, by the following vote, to-wit:

YEAS - Councilmen: Simpson, Weggenman, Fish, Knox and Mayor Benbough

NAYS - Councilmen: None

ABSENT-Councilmen: Housh and Flowers

(SEAL)

ATTEST: P.J.BENBOUGH

Mayor of the City of San Diego, California

FRED W. SICK City Clerk of the City of San Diego, California

By AUGUST M. WADSTROM, Deputy

I HEREBY CERTIFY that the above and foregoing resolution was passed by the Council of the said City of San Diego, at the time and by the vote, above stated. FRED W. SICK

(SEAL)

City Clerk of the City of San Diego, California By AUGUST M. WADSTROM,

Deputy

RESOLUTION NO. 72539 RESOLUTION DETERMINING THAT THE PROPOSED ASSESSMENT FOR THE IMPROVEMENT OF A PORTION OF IBSEN STREET, IN THE CITY OF SAN DIEGO, WILL NOT EXCEED THE LIMITATIONS OF THE SPECIAL ASSESSMENT INVESTIGATION, LIMITATION AND MAJORITY PROTEST ACT OF 1931 AND AMENDMENTS THERETO.

WHEREAS, the City Engineer of The City of San Diego, California, did on the 29th day of August, 1940, file with the Clerk of the Council of said City a written report on the proposed improvement of IBSEN STREET, within the limits and as particularly described in Resolution No. 71257; adopted by the Council of said City April 23, 1940, in conformity with the provisions of the Special Assessment Investigation, Limitation and Majority Protest Act of 1931 and amendments thereto; and

WHEREAS, all investigations and reports provided for by said Act in connection

with the said proposed improvement have been completed; NOW, THEREFORE,

BE IT RESOLVED, By the Council of The City of San Diego, as follows: That the proposed assessment for the improvement of IBSEN STREET, within the limits and as particularly described in said Resolution No. 71257, will not exceed the limitations of the Special Assessment Investigation, Limitation and Majority Protest Act of 1931 and amendments thereto.

BE IT FURTHER RESOLVED, that the City Engineer is hereby authorized and directed to prepare the necessary plans and specifications for the grading and paving of IBSEN STREET, in said City, within the limits and as particularly described in said Resolution No. 71257.

Passed and adopted by the said Council of the said City of San Diego, California, this 22nd day of October, 1940, by the following vote, to-wit:

YEAS - Councilmen: Simpson, Weggenman, Fish, Knox and Mayor Benbough

NAYS - Councilmen: None

ABSENT-Councilmen: Housh and Flowers

(SEAL)

ATTEST: P.J.BENBOUGH Mayor of the City of San Diego, California FRED W. SICK City Clerk of the City of San Diego, California By AUGUST M. WADSTROM,

Deputy I HEREBY CERTIFY that the above and foregoing resolution was passed by the Council of the said City of San Diego, at the time and by the vote, above stated.

(SEAL)

FRED W. SICK City Clerk of the City of San Diego, California By AUGUST M. WADSTROM,

Deputy

RESOLUTION NO. 72540 RESOLUTION DIRECTING THE ASSESSMENT TO BE MADE AND SIGNED MAIN STREET. BY THE CITY ENGINEER

WHEREAS, the Council of The City of San Diego, did on the 10th day of September, 1940, pass Resolution of Intention No. 72211, ordering certain work and improvements to be made in pursuance of proceedings taken under the "Improvement Act of 1911" and which are described in said Resolution of Intention, reference to said Resolution being hereby expressly made for further particulars; and

WHEREAS, said Council desires that the assessment hereafter to be made in the pro

ceeding shall be made and signed by the City Engineer; NOW, THEREFORE,

BE IT RESOLVED, By the Council of The City of San Diego, as follows: That the assessment hereafter to be made, covering cost and expenses of the work to be done and improvement to be made, as described in said Resolution of Intention No. 72211, shall be made and signed by the City Engineer instead of by the Superintendent of Streets of said City.

Passed and adopted by the said Council of the said City of San Diego, California,

this 22nd day of October, 1940, by the following vote, to-wit:

YEAS - Councilmen: Simpson, Weggenman, Fish, Knox and Mayor Benbough

NAYS - Councilmen: None

ABSENT-Councilmen: Housh and Flowers

(SEAL)

ATTEST: P.J.BENBOUGH Mayor of the City of San Diego, California FRED W. SICK City Clerk of the City of San Diego, California By AUGUST M. WADSTROM,

I HEREBY CERTIFY that the above and foregoing resolution was passed by the Council of the said City of San Diego, at the time and by the vote, above stated.

FRED W. SICK Clerk of the City of San Diego, Cali By AUGUST M. WADSTROM,

RESOLUTION NO. 72541 RESOLUTION DIRECTING THE WORK TO BE DONE UNDER THE DIRECTION OF THE CITY ENGINEER - MAIN STREET.

WHEREAS, the Council of The City of San Diego did, on the 10th day of September, 1940, pass its Resolution of Intention No. 72211 to order certain work to be done and improvement to be made in MAIN STREET, which Resolution of Intention is hereby expressly referred to for further particulars, and said Council did thereafter on the 22nd day of October, 1940, duly pass its Resolution Ordering Work No. 72528, ordering said work to be done and said improvement to be made in said Main Street, which said Resolution Ordering Work is also hereby referred to for further particulars; and

WHEREAS, said Council desires that said work be done under the direction of the City Engineer of said City; NOW, THEREFORE,

BE IT RESOLVED, By the Council of The City of San Diego, as follows: That said Council does hereby direct that the aforesaid work shall be done under the direction of the City Engineer of said City, and the materials used shall comply with said specifications and be to the satisfaction of said City Engineer, instead of the Superintendent of Streets of said City.

Passed and adopted by the said Council of the said City of San Diego, California, this 22nd day of October, 1940, by the following vote, to-wit:

YEAS - Councilmen: Simpson, Weggenman, Fish, Knox and Mayor Benbough

NAYS - Councilmen: None

ABSENT-Councilmen: Housh and Flowers

ATTEST: P.J.BENBOUGH Mayor of the City of San Diego, California (SEAL)

(SEAL)

FRED W. SICK

City Clerk of the City of San Diego, California
By AUGUST M. WADSTROM,

Deputy

I HEREBY CERTIFY that the above and foregoing resolution was passed by the Council of the said City of San Diego, at the time and by the vote, above stated.

FRED W. SICK

Per 8 hour day

City Clerk of the City of San Diego, California
By AUGUST M. WADSTROM,

Deputy

Per hour

RESOLUTION NO. 72542-ALLEY IN BLOCK M, TRACT NUMBER TWO OF ALTAVISTA SUBURB, AND FRANKLIN AVENUE.

WHEREAS, the Council of The City of San Diego proposes to adopt a resolution of intention under the Improvement Act of 1911, Stat. 1911, p. 730, and amendments thereto, for the installation of a 6" concrete Sewer main, manhole and dead end in the ALLEY IN BLOCK M, TRACT NUMBER TWO OF ALTAVISTA SUBURB, between the south line of Imperial Avenue and the north line of Franklin Avenue; and FRANKLIN AVENUE, between the east line of 47th Street and the west line of Escuela Street, in the City of San Diego, California; and

WHEREAS, the Council of The City of San Diego, pursuant to the authority vested in them by the provisions of the Improvement Act of 1911, and amendments thereto, will invite sealed proposals or bids for doing all of the work hereinbefore described, within said

above described limits; NOW, THEREFORE,

BE IT RESOLVED, By the Council of The City of San Diego, as follows:
That in connection with said work and in accordance with the provisions of Art.
XII of the Charter of The City of San Diego, this Council does hereby ascertain and declare that the prevailing rate of per diem wages paid by private employers in the City of San Diego for the same quality of service for a day of eight (8) hours for each craft, laborer, type of workman or mechanic needed to execute said work is as follows:

Annhalt malean		\$ 5.00		ф-	0.625
Asphalt raker				Ψ.	0.625
Asphalt spreader		5.00			
Auto mechanic		6.00		• •	0.75
Backfill machine operator		6.00			0.75
Blacksmith		6.00			0.75
Blademan		6.00			0.75
Bricklayer		12.00			1.50
Bricklayer tender		7.00			0.875
Bulldozer operator		6.00			0.75
Bulldozer operator over 50 HP		10.00			1.25
Carpenter		8.00			1.00
Caulker		6.00			0.75
Cement finisher		10.00			1.25
Clerk		6.00			0.75
Compressor operator		10.00			1.25
Concrete mixerman		7.00			0.875
Concrete spreader		5.00			0.625
Concrete tamper		5.00		-	0.625
Crane operator		9.00			1.125
Driller		7.00			0.875
		6.00			0.75
Drill sharpener		10.00			1.25
Electrician				•	
Engineer, hoisting		10.00			1.25
Engineer, asphalt plant		10.00		•	1.25
Finish machine operator		6.00		• •	·· 0.75
Form setter		6.00			0.75
Jackhammer man		7.00	,	:	0.875
Kettleman, asphalt or lead		6.00			0.75
Laborer, common		5.00	-	•	0.625
Materialman		6.00			0.75
Pipelayer		6.00			0.75
Plumber		10.00	,		1.25
Powderman		6.00			0.75
Pumpman		6.00			0.75
Reinforcing steel worker		10.00			1.25
Road grader operator		6.00			0.75
Roller operator		10.00			1.25
Shovel operator, 1 yard and over		10.00			1.25
Shovel operator, less than 1 yard		8.00			1.00
Shovel fireman and watchman		7.00			0.875
Shovel oiler		6.00			0.75
Teamster		5.00			0625
Tractor operator, over 50 HP		10.00	•		1.25
Tractor operator, 50 HP and under		6.00			0.75
Time keeper		6.00			0.75
Trenching machine operator		10.00		,	1.25
Truck driver, 15,500 lbs and under		5.44			0.68
Truck driver, over 15,500 lbs		6.00		,	0.75
Watchman		5.00			0.625
Welder		11.00			1.375
Skilled labor not above listed		8.00			1.00
Legal holidays, including Sundays	and		where	crafts	
					-

Legal holidays, including Sundays and Saturdays where crafts work a five day week, and other overtime when permitted by law, to be paid for at the rate of time and one half.

The foregoing schedule of prevailing rates of per diem wages and rates for overtime and legal holidays, is based, unless otherwise specified, upon a working day of eight hours. In the event that laborers, workmen and mechanics are employed less than eight hours per day, or other basis specified, the per diem wages shall be deemed to be that fraction of the foregoing rates that the number of hours of employment bears to eight hours, or other basis specified.

Passed and adopted by the said Council of the said City of San Diego, California,

this 22nd day of October, 1940, by the following vote, to-wit:

YEAS - Councilmen: Simpson, Weggenman, Housh, Fish, Knox and Mayor Benbough

NAYS - Councilmen: None ABSENT-Councilman: Flowers (SEAL)

ATTEST: P.J.BENBOUGH Mayor of the City of San Diego, California FRED W. SICK

City Clerk of the City of San Diego, California By AUGUST M. WADSTROM,

I HEREBY CERTIFY that the above and foregoing resolution was passed by the Council of the said City of San Diego, at the time and by the vote, above stated.

(SEAL)

FRED W. SICK City Clerk of the City of San Diego, California By AUGUST M. WADSTROM,

Deputy

RESOLUTION NO. 72543 ALLEYS IN BLOCKS J AND K, TRACT NUMBER TWO OF ALTAVISTA SUBURB; FRANKLIN AVENUE, AND OCEAN VIEW BOULEVARD.

WHEREAS, the Council of The City of San Diego proposes to adopt a resolution of intention under the Improvement Act of 1911, Stat. 1911, p. 730, and amendments thereto, for the installation of a 6" concrete sewer main, manholes and dead end in the ALLEYS IN BLOCKS J AND K, TRACT NUMBER TWO OF ALTAVISTA SUBURB, between the south line of Franklin Avenue and the north line of Ocean View Boulevard; FRANKLIN AVENUE, between the east line of Escuela Street and the west line of 48th Street; and OCEAN VIEW BOULEVARD, between the southerly prolongation of the east line of Escuela Street and the west line of Gloria

Street, in the City of San Diego, California; and
WHEREAS, the Council of The City of San Diego, pursuant to the authority vested in them by the provisions of the Improvement Act of 1911, and amendments thereto, will invite sealed proposals or bids for doing all of the work hereinbefore described, within said

above described limits; NOW, THEREFORE,

BE IT RESOLVED, By the Council of The City of San Diego, as follows: That in connection with said work and in accordance with the provisions of Art. XII of the Charter of The City of San Diego, this Council does hereby ascertain and declare that the prevailing rate of per diem wages paid by private employers in the City of San Diego for the same quality of service for a day of eight (8) hours for each craft, laborer, type of workman or mechanic needed to execute said work is as follows:

organization medication theeded to execute	said work is as lottows:	
d.	Per 8 hour day	Per hour
Asphalt raker	\$ 5.00	\$ 0. 6 25
Asphalt spreader	5.00	0.625
Auto mechanic	6.00	0.75
Backfill machine operator	6.00	0.75
Blacksmith	6.00	0.75
Blademan	6.00	
Bricklayer		0.75
	12.00	1.50
Bricklayer tender	7.00	0.875
Bulldozer operator	6.00	0.75
Bulldozer operator over 50 HP	10.00	1.25
Carpenter	8.00	1.00
Caulker	6.00	0.75
Cement finisher	10.00	1.25
·Clerk	6.00	0.75
Compressor operator	10.00	1.25
Concrete mixerman	7.00	0.875
Concrete spreader	5.00	0.625
Concrete tamper	5.00	0.625
Crane operator	9.00	1.125
Driller	7.00	0.875
Drill sharpener	6.00	0.75
Electrician	10.00	
Engineer, hoisting	10.00	1.25
Engineer, asphalt plant		1.25
	10.00	1.25
Finish machine operator Form setter	6.00	0.75
	6.00	0.75
Jackhammer man	7.00	0.875
Kettleman, asphalt or lead	6.00	0.75
Laborer, common	5.00	0.625
Materialman	6.00	0.75
Pipelayer	6.00	0.75
Plumber	10.00	1.25
Powderman	6.00	0.75
Pumpman	6.00	0.75
Reinforcing steel worker	10.00	1.25
Road grader operator	6.00	0.75
Roller operator	10.00	1.25
Shovel operator, 1 yard and over	10.00	1.25
Shovel operator, less than 1 yard	8.00	1.00
Shovel fireman and watchman	7.00	0.875
Shovel oiler	6.00	0.75
Teamster	5.00	0.625
Tractor operator, over 50 HP	10.00	1.25
Tractor operator, 50 HP and under	6.00	0.75
Time keeper	6.00	0.75
Trenching machine operator	10.00	1.25
Truck driver, 15,500 lbs and under	5.44	0.68
Truck driver, over 15,500 lbs	6.00	0.75
Watchman	5.00	
Welder	11.00	0.625 1.375
Skilled labor not above listed	8.00	1.375
		1.00
Legal holidays, including Sundays	and partirdays where craft	s Mork g

five day week, and other overtime when permitted by law, to be paid for at the rate of time and one half.

The foregoing schedule of prevailing rates of per diem wages and rates for overtime and legal holidays, is based, unless otherwise specified, upon a working day of eight hours. In the event that laborers, workmen and mechanics are employed less than eight hours per day, or other basis specified, the per diem wages shall be deemed to be that fraction of the foregoing rates that the number of hours of employment bears to eight hours, or other basis specified.

Passed and adopted by the said Council of the said City of San Diego, California,

this 22nd day of October, 1940, by the following vote, to-wit:

YEAS - Councilmen: Simpson, Weggenman, Housh, Fish, Knox and Mayor Benbough

NAYS - Councilmen: None

ABSENT- Councilman: Flowers

(SEAL)

ATTEST: P.J.BENBOUGH

Mayor of the City of San Diego, California FRED W. SICK

City Clerk of the City of San Diego, California By AUGUST M. WADSTROM,

Deputy

I HEREBY CERTIFY that the above and foregoing resolution was passed by the Council of the said City of San Diego, at the time and by the vote, above stated. FRED W. SICK

(SEAL)

City Clerk of the City of San Diego, California By AUGUST M. WADSTROM,

Deputy

RESOLUTION NO. 72544

Portion of Boston Avenue

WHEREAS, the Council of The City of San Diego proposes to adopt a resolution of intention under the Improvement Act of 1911, Stat. 1911, p. 730, and amendments thereto, for the grading, paving and construction of curb on BOSTON AVENUE, between the east line of 28th Street and the west line of 30th Street, in the City of San Diego, California; and

WHEREAS, the Council of The City of San Diego, pursuant to the authority yested in them by the provisions of the Improvement Act of 1911, and amendments thereto, will invite sealed proposals or bids for doing all of the work hereinbefore described, within said above described limits; NOW, THEREFORE,

BE IT RESOLVED, By the Council of The City of San Diego, as follows: That in connection with said work and in accordance with the provisions of Art. XII of the Charter of The City of San Diego, this Council does hereby ascertain and declare that the prevailing rate of per diem wages paid by private employers in the City of San Diego for the same quality of service for a day of eight (8) hours for each craft, laborer, type of workman or mechanic needed to execute said work is as follows:

orkman or mechanic needed to execute		
	Per 8 hour day	Per hour
Asphalt raker	\$ 5.00	\$ 0.625
Asphalt spreader	5.00	0.625
Auto mechanic	6.00	0.75
Backfill machine operator	6.00	0.75
Blacksmith	6.00	0.75
Blademan	6.00	0.75
Bricklayer	12.00	1.50
		0.875
Bricklayer tender	7.00	
Bulldozer operator	6.00	0.75
Bulldozer operator over 50 HP	10.00	1.25
Carpenter	8.00	1.00
Caulker	6.00	0.75
Cement finisher	10.00	1.25
Clerk	6 . 00	0.75
Compressor operator	10.00	1.25
Concrete mixerman	7.00	0.875
Concrete spreader	5.00	0.625
Concrete tamper	5.00	0.625
Crane operator	9.00	1.125
Driller	7.00	0.875
Drill sharpener	6.00	0.75
Electrician	10.00	1.25
Engineer, hoisting	10.00	1.25
Engineer, asphalt plant	10.00	1.25
Finish machine operator	6.00	0.75
Form setter	6.00	0.75
Jackhammer man	7.00	0.875
	6.00	0.75
Kettleman, asphalt or lead	5.00	0.625
Laborer, common	6.00	0.75
Materialman	6.00	0.75
Pipelayer Plumber	10.00	1.25
· · · · · · · · · · · · · · · · · · ·	6.00	0.75
Powderman		
Pumpman	6.00 10.00	0.75
Reinforcing steel worker	_	1.25
Road grader operator	6.00	0.75
Roller operator	10.00	1.25
Shovel operator, 1 yard and over	10.00	1.25
Shovel operator, less than 1 yard	8.00	1.00
Shovel fireman and watchman	7.00	0.875
Shovel oiler	6.00	0.75
Teamster	5.00	0.625
Tractor operator, over 50 HP	10.00	1.25
Tractor operator, 50 HP and under	6.00	0.75
Time keeper	6.00	0.75
Trenching machine operator	10.00	1.25
Truck driver, 15,500 lbs and under	5.44	0.68
Truck driver, over 15,500 lbs	6.00	0.75
Watchman	5.00	0.625
Welder	11.00	1.375
Skilled labor not above listed	8.00	1.00
Legal holidays, including Sundays		
five day week, and other over time w		

five day week, and other over time when permitted by law, to be paid for at the rate of time and one-half.

The foregoing schedule of prevailing rates of per diem wages and rates for overtime and legal holidays, is based, unless otherwise specified, upon a working day of eight hours. In the event that laborers, workmen and mechanics are employed less than eight hours per day or other basis specified, the per diem wages shall be deemed to be that fraction of the fore going rates that the number of hours of employment bears to eight hours, or other basis specified.

Passed and adopted by the said Council of the said City of San Diego, California, this 22nd day of October, 1940, by the following vote, to-wit:

YEAS - Councilmen: Simpson, Weggenman, Housh, Fish, Knox and Mayor Benbough

NAYS - Councilmen: None

ABSENT-Councilman: Flowers

(SEAL)

ATTEST: P.J.BENBOUGH

Mayor of the City of San Diego, California

FRED W. SICK

City Clerk of the City of San Diego, California
By AUGUST M. WADSTROM,

Deputy

I HEREBY CERTIFY that the above and foregoing resolution was passed by the Council of the said City of San Diego, at the time and by the vote, above stated.

FRED W. SICK

(SEAL)

City Clerk of the City of San Diego, California
By AUGUST M. WADSTROM,

Deputy

RESOLUTION NO. 72545

BE IT RESOLVED by the Council of the City of San Diego, as follows:
That the City Engineer is hereby directed to furnish the Council with a diagram of the property affected and benefited by the work and improvement on the Alley in Block 27, Resubdivision of Blocks K and L, Teralta, as particularly described in Resolution of Intention No. 71874 and to be assessed to pay the expenses thereof.

RESOLUTION NO. 72546

That the Diagram of the property affected or benefited by the work of improvement to be done on Garrison Street and Evergreen Street in said City of San Diego, as described in Resolution of Intention No. 71582, and to be assessed to pay the expenses thereof, which said diagram has been made by the City Engineer of The City of San Diego, California, pursuant to directions from this Council, and which said diagram is dated October 21st, 1940, be, and the same is hereby approved. And the Clerk of said City is directed at the same time of this approval, to certify the fact and date thereof, and to immediately deliver said diagram so certified to the City Engineer of said City.

R E S O L U T I O N NO. 72547

WHEREAS, an urgent need exists in local industries essential to the National Defense Program for large numbers of skilled workers; and WHEREAS, Federal funds have been made available for the establishment of voca-

tional training facilities for said purposes, which said facilities will be under the direction of the San Diego Unified School District; and

WHEREAS, said School District has made application to the City for the temporary occupancy of certain space in a building in Balboa Park for the establishment of a vocational training school; NOW, THEREFORE,

BE IT RESOLVED By the Council of The City of San Diego, as follows:
That the City Manager be, and he is hereby authorized to grant to the San Diego
Unified School District a revocable use and occupancy permit for the Ford Building in Balbos
Park, for the establishment and maintenance therein of vocational training facilities;
provided, however, that The City of San Diego shall not be required to incur any expense in connection with such occupancy.

Approved as to form by H. B. DANIEL

Passed and adopted by the said Council of the said City of San Diego, California this 22nd day of October, 1940, by the following vote, to-wit:

YEAS - Councilmen: Simpson, Weggenman, Housh, Fish, Knox and Mayor Benbough NAYS - Councilmen: None ABSENT-Councilman: Flowers

(SEAL)

ATTEST: P.J.BENBOUGH
Mayor of the City of San Diego, California
FRED W. SICK

City Clerk of the City of San Diego, California
By AUGUST M. WADSTROM,

Deput

I HEREBY CERTIFY that the above and foregoing resolution was passed by the Council of the said City of San Diego, at the time and by the vote, above stated.

FRED W. SICK

(SEAL)

(SEAL)

City Clerk of the City of San Diego, California
By AUGUST M. WADSTROM,
Deputy

RESOLUTION NO. 72548

WHEREAS, pending the collection of taxes levied to meet the bond interest and redemption requirements of the City a shortage exists in the Bond Interest and Redemption Fund; NOW, THEREFORE,

BE IT RESOLVED By the Council of The City of San Diego, as follows:
That pursuant to the provisions of Article IV, Section 31, of the Constitution of
the State of California, the City Treasurer be, and he is hereby authorized to transfer the
sum of \$10,668.32 from the General Fund of the City to the Bond Interest and Redemption
Fund.

BE IT FURTHER RESOLVED that the City Treasurer be, and he is hereby directed to return said sum hereby authorized to be transferred out of the first receipts of tax money to said General Fund.

Approved as to form by H. B. DANIEL

Passed and adopted by the said Council of the said City of San Diego, California, this 22nd day of October, 1940, by the following vote, to-wit:

YEAS - Councilmen: Simpson, Weggenman, Housh, Fish, Knox and Mayor Benbough

NAYS - Councilmen: None ABSENT-Councilman: Flowers

ATTEST: P.J.BENBOUGH

Mayor of the City of San Diego, California FRED W. SICK City Clerk of the City of San Diego, California

ity Clerk of the City of San Diego, California
By AUGUST M. WADSTROM,

Deputy

Deputy_

I HEREBY CERTIFY that the above and foregoing resolution was passed by the Council of the said City of San Diego, at the time and by the vote, above stated.

FRED W. SICK

(SEAL)

City Clerk of the City of San Diego, California
By AUGUST M. WADSTROM,

RESOLUTION NO. 72549

BE IT RESOLVED by the Council of the City of San Diego, as follows: That the deed of John Jerauld Ingle, executed in favor of The City of San Diego, bearing date August 26, 1940, conveying to said City Lots 13 to 30, inclusive, of Block 68, all in S. E. Abel's Subdivision, according to Map thereof No. 222 on file in the office of the County Recorder of San Diego County, California; also according to Partition Map of Pueblo Lot 1168, in the City of San Diego, No. 160, filed in the office of the County Record er of said County, May 8, 1882, be, and the same is hereby accepted on the conditions therein expressed;

And the City Clerk of said City is hereby authorized and directed to file the said deed of record in the office of the County Recorder of San Diego County, California, to-

gether with a certified copy of this resolution.

RESOLUTION NO. 72550

BE IT RESOLVED by the Council of the City of San Diego, as follows: That the deed of Eva A. Fly, executed in favor of The City of San Diego, bearing date August 1, 1940, conveying to said City Lots 1 to 12, both inclusive, Lots 31 and 32, Lots 34 to 48, both inclusive, in Block 68, all in S.E.Abel's Subdivision according to Map thereof No. 222 on file in the office of the County Recorder of San Diego County, California also, according to Partition Map of Pueblo Lot 1168 in the City of San Diego, No. 160, filed in the office of said County Recorder May 8, 1882; EXCEPTING THEREFROM those portions of Lots 1, 2, 3, 4, 5 and 6, Block 68, Abel's Subdivision, particularly described in said deed, be, and the same is hereby accepted on the conditions therein expressed;

And the City Clerk of said City is hereby authorized and directed to file the said deed of record in the office of the County Recorder of San Diego County, California, togeth-

er with a certified copy of this resolution.

RESOLUTION NO. 72551.

BE IT RESOLVED by the Council of the City of San Diego, as follows: The application of San Diego & Arizona Eastern Railway Company, to renew its franchise and authority to operate and maintain a railroad, bearing Document No. 320532, communication from City Manager, bearing Document No. 321551 and Ordinance (unadopted) grant ing said franchise, be and they are hereby referred to the City Manager to see if details regarding sewer right of way which the City seeks from said Railway Company can be worked out in connection with said application.

RESOLUTION NO. 72552

BE IT RESOLVED, by the Council of the City of San Diego, as follows: That the Board of Supervisors of the County of San Diego be, and they are hereby requested to enter into a co-operative agreement with The City of San Diego for the improvement by oil surfacing of Lisbon Street, from the easterly line of Imperial Avenue in Encanto to the easterly city limits, on the following basis, to-wit: That The City of San Diego will furnish the oil required for said surfacing, and that the County will furnish the labor and equipment necessary for laying and placing said oil surfacing; and that the City Manager of said City be, and he is hereby authorized to enter into said co-operative agreement with the Board of Supervisors of the County of San Diego.

BE IT FURTHER RESOLVED, that the City Clerk is hereby directed to cause a certified copy of this resolution to be transmitted forthwith to said Board of Supervisors.

Approved as to form by H. B. DANIEL

RESOLUTION NO. 72553

BE IT RESOLVED by the Council of the City of San Diego, as follows: F. A. Rhodes, Director of Public Works, and Councilman Fred W. Simpson, be, and they are hereby authorized to attend the State Highway Commission meeting in Sacramento on Friday, October 25, 1940, for the purpose of presenting highway projects in the budget session, and to incur the necessary expense therefor.

BE IT FURTHER RESOLVED, that Mr. Rhodes and Mr. Simpson be and they are hereby authorized to invite Larry Barrett, Chairman; Chas. Purcell, Chief Engineer; Frank Grum, Engineer of Maps and Surveys; Frank Clark, State Director of Public Works to come to San

Diego, in connection with projects of interest to the City of San Diego.

I HEREBY CERTIFY that the above and foregoing is a full, true and correct copy of Resolutions Nos. 72497 to 72553 inclusive of the Resolutions of the City of San Diego, California, as passed and adopted by the Council of said City on the 22nd day of October, 1940. FRED W. SICK

City Clerk of the City of San Diego, California

RESOLUTION NO. 72554

BE IT RESOLVED by the Council of the City of San Diego, as follows: That the protest of J.J. Franklin, filed in the office of the City Clerk on October 29, 1940, under Document No. 324068, against the Engineer's estimate on the cost for the proposed work of improving Ivy Street, between the west line of Bancroft Street and the west line of 33rd Street, be and it is hereby denied, and all other protests are hereby denied.

RESOLUTION NO. 72555

BE IT RESOLVED by the Council of the City of San Diego, as follows: Permission is hereby granted to Homer H. Hostetter, 717 Ostend Court, to erect a residence not closer to the property line on Yonge Street than 10 feet, on Lot 10 Block 194 Roseville.

The provisions of Setback Ordinance No. 12321 be and they are hereby suspended on the property mentioned above.

RESOLUTION NO. 72556

BE IT RESOLVED by the Council of the City of San Diego, as follows: Permission is hereby granted to Richard A. and Ingegard Leijonflycht, 1059 Albion Street, to erect two residences on Lots 13-16 Block 13, Roseville Heights, facing them on Albion Street instead of on Inez Street, as originally platted. The setback lines shall be observed on both streets.

Variance to the restrictions of Ordinance No. 32 New Series, be and it is hereby

granted on the property mentioned above.

RESOLUTION NO. 72557

BE IT RESOLVED by the Council of the City of San Diego, as follows:
Permission is hereby granted to Estate of F.W.Kellogg, by Wm. S. Kellogg and
Walter J. Schneider, Special Administrator, 2000 Spindrift, La Jolla, to erect and operate
a 4' x 12' Neon sign directing the public to the La Jolla Beach Club Apartments, out to the
front property line on Lot 12 Block 4 La Jolla Shores.

Variance to the restrictions of Ordinance No. 13294, and setback suspension be and they are hereby granted on the property mentioned above.

RESOLUTION NO. 72558

BE IT RESOLVED by the Council of the City of San Diego, as follows:
Permission is hereby granted to L.D.Lewis, 2521 B Street, to erect two residences on an unsubdivided portion of Lot 12 Ex Mission Rancho, each to be on a plot approximately one-half acre in size, and each to have frontage on a dedicated street, as shown on sketch attached to petition bearing Document No. 324006.

attached to petition bearing Document No. 324006.

Variance to the restrictions of Ordinance No. 117 New Series, be and it is hereby

granted on the property mentioned above.

RESOLUTION NO. 72559

BE IT RESOLVED by the Council of the City of San Diego, as follows:

The petitions of Pacific Beach Chamber of Commerce, by Homer H. Hacker, President, and Pacific Beach Post No. 552 American Legion, by Thomas C. Ryan, Adjutant, for changing the name of Lamont Street, in Pacific Beach, to Mt. Soledad Drive, be and they are hereby denied.

RESOLUTION NO. 72560

BE IT RESOLVED by the Council of the City of San Diego, as follows:

The petition of Building Committee, Veterans of Foreign Wars of the U.S., V.F.W.
Building, Balboa Park, by Thomas C. Ryan, Treasurer Building Committee, for permission to hold Clark's Greater Shows at the foot of Market Street for eleven days, November 7 to 17, inc., with free inspection permits, and a carnival license fee of \$50.00 per day, be and it is hereby granted, providing the circus is safely operated and properly equipped; subject to inspection and approval before being opened to the public.

RESOLUTION NO. 72561

BE IT RESOLVED by the Council of the City of San Diego, as follows:

Permission is hereby granted to San Diego El Cortez Co., by L. Fry, Auditor, to conduct a floor show with paid entertainment at the El Cortez Hotel, where dancing is conducted and liquor is sold. This permission is subject to the regular license fee, and to compliance with existing regulations.

RESOLUTION NO. 72562

BE IT RESOLVED by the Council of the City of San Diego, as follows:
Permission is hereby granted to Kelley Laundry Co., 1912-32 India Street, by
Wilbur S. Kelley, Sr. to install driveways on India Street, Grape Street and Kettner Boulevard, as follows:

India Street - 100-foot driveway, beginning at the northerly line of the building

and extending southerly

Grape Street - beginning at the easterly line of Kettner Boulevard going easterly:

12 feet of curb, 40-foot driveway, 20 feet of curb, 40-foot driveway

Kettner Boulevard - beginning at the southerly line of Grape Street going southerly: 14 feet of curb, 34-foot driveway, 27 feet of curb, 28-foot driveway, 22 feet of curb, 28-foot driveway, 11 feet of curb

The dimensions of curb and driveway spaces are in accordance with sketch attached to petition bearing Document No. 324077.

RESOLUTION NO. 72563

BE IT RESOLVED by the Council of the City of San Diego, as follows:
The petition of residents for the change of the name of Scott Street, between
Bessemer and Talbot Streets, to San Antonio Blace, be and it is hereby denied.

RESOLUTION NO. 72564

BE IT RESOLVED by the Council of the City of San Diego, as follows:

The communication from James M. Lee, District Manager, Works Projects Administration, by W.L.Dean, District Supervisor, San Diego WPA Music Project, requesting an allotment of funds for the WPA Music Project in San Diego, be and it is hereby referred to the City Manager to see if he can find funds for said project.

RESOLUTION NO. 72565

BE IT RESOLVED by the Council of the City of San Diego, as follows:

The interested City departments are hereby authorized and directed to accept the amount shown below for delinquent street improvement bond held in Mount Hope Cemetery Fund, as recommended by the City Funds Commission, under Document No. 324011:

Bond 59, Series 1236 - Lot 1 Block 394 Old San Diego - amount offered by J.Sakamote,

2946 Sunset Street, North San Diego - \$172.21.

RESOLUTION NO. 72566

BE IT RESOLVED by the Council of the City of San Diego, as follows:

The petition of Buel Town Co., 2554275 Fifth Avenue, for a loading zone on the north side of their building to serve the sidewalk elevator at that point, be and it is hereby granted.

The City Manager is hereby authorized and directed to cause a loading zone to be painted, to extend 27 feet east from a point 12 feet east of the east property line of Fifth Avenue on the south curb of "K" Street.

RESOLUTION NO. 72567

BE IT RESOLVED by the Council of the City of San Diego, as follows:

The petition of Don M. Stewart, Postmaster, for the establishment of a loading zone at 966 Second Avenue, be and it is hereby granted.

The City Manager is hereby authorized and directed to cause a loading zone to be painted, to be a 23-foot extension of the loading zone now located on the west side of Second

Avenue in front of the elevator entrance to the Spreckels Theatre Building - the addition to extend north from a point 3 feet north of the north side of the entrance to the Spreckels Building Garage driveway.

RESOLUTION OF AWARD NO. 72568
ALLEY IN BLOCK 1, CARMEL HEIGHTS.

RESOLVED, that the Council of the City of San Diego, California, having in open session on the 22nd day of October, 1940, opened, examined and publicly declared all sealed proposals or bids for the following work to be done and improvement to be made in said City to-wit:

All the street work and improvement described in Resolution of Intention No. 72127 adopted by the Council on August 28, 1940, and on file in the office of the City Clerk of said City for the grading, paving and otherwise improving of the ALLEY IN BLOCK 1, CARMEL HEIGHTS, in the City of San Diego, California, within the limits and as particularly described in said Resolution of Intention.

For a particular description of the work reference is hereby made to said Resolu-

tion of Intention.

The costs and expenses of said work and improvement are to be assessed upon the district which is more particularly described in said Resolution of Intention.

The said Council determined that serial bonds extending over a period ending nine years from the second day of January next succeeding the fifteenth day of the next October following their date, bearing interest at the rate of six per cent. per annum, shall be issued to represent assessments of twenty-five dollars or more for the expenses of said work

and improvement, as provided by the Improvement Act of 1911, and amendments thereto.

For further particulars, reference is hereby made to said Resolution of Intention.

Said Council hereby rejects all of said proposals or bids, except the next herein mentioned, and hereby awards the contractafor said work or improvement to the lowest, regular responsible bidder, to-wit: To CRIFFITH COMPANY at the prices named in its bid, for said work, on file in the office of the Clerk of said City of San Diego, to-wit:

The City Clerk of said City is hereby directed to cause a notice of this award to be published twice in the San Diego Union, a daily newspaper published and circulated in said City, and hereby designated for that purpose by said Council.

Passed and adopted by the said Council of the said City of San Diego, California, this 29th day of October, 1940, by the following vote, to-wit: YEAS-Councilmen: Simpson, Weggenman, Housh, Fish, Knox, Flowers and Mayor Benbough

NAYS-Councilmen: None ABSENT-Councilmen. None

ATTEST: P.J.BENBOUGH

Mayor of the City of San Diego, California

FRED W. SICK

City Clerk of the City of San Diego, California

By AUGUST M. WADSTROM

(SEAL)

I HEREBY CERTIFY that the above and foregoing resolution was passed by the Council of the said City of San Diego, at the time and by the vote, above stated.

(SEAL) FRED W. SICK City Clerk of the City of Same

City Clerk of the City of San Diego, California
By AUGUST M. WADSTROM

Deputy.

R E S O L U T I O N NO. 72569
ALLEYS IN BLOCKS J AND K, TRACT NUMBER TWO OF ALTA VISTA
SUBURB, FRANKLIN AVENUE, AND OCEAN VIEW BOULEVARD.

BE IT RESOLVED, by the Council of the City of San Diego, as follows:

That the plans, drawings, typical cross-sections, profiles and specifications for the improvement of the ALLEYS IN BLOCKS J AND K, NTRACT NUMBER TWO OF ALTA VISTA SUBURB, be tween the south line of Franklin Avenue and the north line of Ocean View Boulevard; FRANKLIN AVENUE, between the east line of Escuela Street and the west line of 48th Street; and OCEAN VIEW BOULEVARD, between the southerly prolongation of the east line of Escuela Street and the west line of Gloria Street, in said City, as prepared by the City Engineer of the City of San Diego and filed in the office of the City Clerk of said City on October 16, 1940, under Document No. 323755, be, and the same are hereby approved and adopted as the official plans, drawings, typical cross-sections, profiles and specifications for said work and improvement.

BE IT FURTHER RESOLVED, that that certain Plat No. 1826, showing the exterior boundaries of the district to be included in the assessment for the work and improvement upon the said streets hereinabove mentioned, be, and the same is hereby approved; and the City Clerk of said City is hereby directed to file said plat in the office of the City Engineer of said City.

RESOLUTION OF INTENTION NO. 72570
ALLEYS IN BLOCKS J AND K, TRACT NUMBER TWO OF ALTA VISTA
SUBURB, FRANKLIN AVENUE, AND OCEAN VIEW BOULEVARD.

SUBURB, FRANKLIN AVENUE, AND OCEAN VIEW BOULEVARD.

RESOLVED, that it is the intention of the Council of the City of San Diego, California, to order the following work to be done and improvement to be made in said City, towit:

That cement concrete sewer mains, connections and appurtenances; cement concrete manholes and appurtenances, and cement concrete dead end and appurtenances be constructed in portions of the ALLEYS IN BLOCKS J AND K, TRACT NUMBER TWO OF ALTA VISTA SUBURB, in said City, between the south line of Franklin Ave nue and the north line of Ocean View Boulevard.

That a cement concrete sewer main, connections and appurtenances be constructed in a portion of FRANKLIN AVENUE, in said City, between the east line of Escuela Street and the west line of 48th Street.

That cement concrete sewer mains, connections and appurtenances and cement concrete manholes and appurtenances be constructed in portions of OCEAN VIEW BOULEVARD, in said City, between the southerly prolongation of the east line of Escuela Street and the west line of Cloria Street.

All of the said work hereinbefore generally described shall be constructed in the manner, at the locations, within the limits, of the materials, and of the dimensions as shown upon and in accordance with the plans, profiles, drawings, typical cross-sections and specifications therefor contained in Document No. 323755, on file in the office of the City Clerk of said City, and copies of which are on file in the office of the City Engineer of said City, and by this reference thereto all said plans, profiles, drawings, typical cross-

sections and specifications are made a part hereof.

The said Council hereby determines and declares that serial bonds shall be issued to represent each assessment of twenty-five dollars or more remaining unpaid after the full expiration of thirty days from the date of the warrant, to represent the expenses of said work and improvement. Said serial bonds shall extend over a period ending nine years from the second day of January next succeeding the fifteenth day of the next October following their date, and an even annual proportion of the principal sum thereof shall be payable by coupon on the second day of January every year after the fifteenth day of the next October following their date until the whole is paid. Said bonds shall bear interest at the rate of six per cent per annum, interest payable semi-annually by coupon, on all sums unpaid until the whole of said principal and interest are paid. Said bonds shall be issued and the principal and interest thereof shall be paid under and in pursuance of the Improvement Act of 1911, and amendments thereto.

That the contemplated work and improvement hereinbefore mentioned is in the opinion of said Council of more than local and ordinary public benefit, and the expenses of such work and improvement are made chargeable upon the district hereinafter described, and said Council does hereby declare said district to be the district benefited by said work and improvement, and to be assessed to pay the costs and expenses thereof. Said district is described as follows, to-wit: All that real property in the said City of San Diego included within the exterior boundary lines of said district as shown upon that certain plat No. 1826, indicating the exterior boundary lines of such district, which plat, approved by the Council, is on file in the office of the City Engineer of said City; excepting therefrom all public streets, roads, alleys, avenue and highways. Reference is hereby made to said plat for a

The Council in accordance with the provisions of Art. XII of the Charter of said City, have ascertained and declared by the adoption of Resolution No. 72543, adopted on the 22nd day of October, 1940, that the prevailing rate of per diem wages paid by private employers in the said City of San Diego, for the same quality of service for a day of eight

(8) hours for each craft, labor, type of workman or mechanic needed to execute said work, is

as follows:

S:	7 4 1 1	~ ,
Asphalt raker Asphalt spreader Auto mechanic Backfill machine operator Blacksmith Blademan Bricklayer Bricklayer tender Bulldozer operator Bulldozer operator Bulldozer operator over 50 HP Carpenter Caulker Cement finisher Clerk Compressor operator Concrete mixerman Concrete spreader	Per 8 hour day \$ 5.00 5.00 6.00 6.00 6.00 7.00 6.00 10.00 8.00 6.00 10.00 7.00 5.00 10.00 5.00	Per hour \$0.625 0.625 0.75 0.75 0.75 1.50 0.875 1.25 1.00 0.75 1.25 0.75 1.25 0.625
Concrete tamper Crane operator Driller Drill sharpener Electrician Engineer, hoisting Engineer, asphalt plant Finish machine operator Form setter Jackhammer man Kettleman, asphalt or lead Laborer, common Materialman Pipelayer Plumber Powderman	5.00 9.00 7.00 6.00 10.00 10.00 6.00 6.00 7.00 6.00 5.00 6.00 6.00 10.00 6.00	0.625 1.125 0.875 0.75 1.25 1.25 1.25 0.75 0.75 0.75 0.75 0.75
Pumpman Reinforcing steel worker Road grader operator Roller operator Shovel operator, 1 yard and over Shovel operator, less than 1 yard Shovel fireman and watchman Shovel oiler Teamster Tractor operator, over 50 HP Tractor operator, 50 HP and under Time keeper Trenching machine operator Truck driver, 15,500 lbs and under Truck driver, over 15,500 lbs Watchman Welder Skilled labor not above listed Legal holidays, including Sundays and	6.00 10.00 6.00 10.00 8.00 7.00 6.00 5.00 10.00 6.00 6.00 10.00 5.44 6.00 5.00 11.00 8.00	0.75 1.25 0.75 1.25 1.00 0.875 0.625 1.25 0.75 0.75 1.25 0.75 1.25

Legal holidays, including Sundays and Saturdays where crafts work a five day week, and other overtime when permitted by law, to be paid for at the rate of time and one half.

NOTICE IS HEREBY GIVEN, that on Tuesday, the 20th day of November, 1940, at 10:00 o'clock A.M., in the Council Chamber of the City of San Diego, any and all persons having any objections to the proposed work or improvement, to the grade at which said work is to be done, or to the extent of the district to be assessed to pay the costs and expenses of said proposed work or improvement, may appear before said Council and show cause why said proposed improvement should not be carried out in accordance with this Resolution.

That the Clerk of said City be, and he is hereby directed to cause this Resolution of Intention to be published twice in the San Diego Union, a daily newspaper published and

circulated in said City, and hereby designated for that purpose by the Council.

That the Clerk of said City be, and is hereby directed to mail notice of the adoption of this Resolution of Intention, postage prepaid, to all persons owning real property proposed to be assessed, whose names and addresses appear on the last equalized County Assessment Roll, at his address as shown upon such roll, and to any person, whether owner in fee or having a lien upon, or legal or equitable interest in any land within said proposed district, who has filed his name and address and the designation of the land in which he is interested with the Clerk of said City, all in the time, form and manner required by law.

The Clerk of said City shall, upon completion of the mailing of said notices, file with the City Council an affidavit setting forth time and manner of the compliance

with the above requirements for mailing such notices.

That the City Engineer of said City shall, after the adoption of this Resolution of Intention, cause to be conspicuously postedmalong the line of said contemplated work or improvement, at not more than three hundred feet in distance apart, but not less than three in all, notices of the passage of this Resolution of Intention, and when the work to be done is only upon an entire crossing or intersection, or any part thereof, he shall cause such notices to be conspicuously posted in front of each quarter block or irregular block liable to be assessed, and when the work is chargeable upon a district, he shall cause such notice's to be conspicuously posted upon all open streets within such district at not more than three hundred feet in distance apart on each street so posted; all in the time, form and manner required by law; and thereupon said City Engineer shall cause to be filed in the office of the City Clerk of said City, an affidavit showing the posting of said notices of improvement. All of the herein proposed work shall be done in pursuance of an Act of the Legis lature of the State of California, designated as the "Improvement Act of 1911," approved

April 7, 1911, and amendments thereto. Passed and adopted by the said Council of the said City of San Diego, California,

this 29th day of October, 1940, by the following vote, to-wit:

YEAS-Councilmen: Simpson, Weggenman, Housh, Fish, Knox, Flowers and Mayor Benbough

NAYS-Councilmen: None ABSENT-Councilmen: None

ATTEST: P.J.BENBOUGH Mayor of the City of San Diego, California FRED W. SICK City Clerk of the City of San Diego, California By AUGUST M. WADSTROM

(SEAL)

Deputy. I HEREBY CERTIFY that the above and foregoing resolution was passed by the Council of the said City of San Diego, at the time and by the vote, above stated.

(SEAL)

FRED W. SICK Kity Clerk of the City of San Diego, California By AUGUST M. WADSTROM

Deputy.

RESOLUTION NO. 72571 ALLEY IN BLOCK M, TRACT NUMBER TWO OF ALTA VISTA SUBURB AND FRANKLIN AVENUE.

BE IT RESOLVED by the Council of the City of San Diego, as follows: That the plans, drawings, typical cross-sections, profiles and specifications for the improvement of the ALLEY IN BLOCK M, TRACT NUMBER TWO OF ALTA VISTA SUBURB, between the south line of Imperial Avenue and the north line of Franklin Avenue; and FRANKLIN AVENUE, between the east line of 47th Street and the west line of Escuela Street, in said City, as prepared by the City Engineer of the City of San Diego and filed in the office of the City Clerk of said City on October 16, 1940, under Document No. 323757, be, and the same are hereby approved and adopted as the official plans, drawings, typical cross-sections, profiles and specifications for said work and improvement.

BE IT FURTHER RESOLVED, that that certain Plat No. 1825, showing the exterior boundaries of the district to be included in the assessment for the work and improvement upon the said streets hereinabove mentioned, be, and the same is hereby approved; and the City Clerk of said City is hereby directed to file said plat in the office of the City En-

gineer of said City.

RESOLUTION OF INTENTION NO. 72572 ALLEY IN BLOCK M, TRACT NUMBER TWO OF ALTA VISTA SUBURB AND FRANKLIN AVENUE.

RESOLVED, that it is the intention of the Council of the City of San Diego, California, to order the following work to be done and improvement to be made in said City, to-

That a cement concrete sewer main, connections and appurtenances; cement concrete manhole and appurtenances, and cement concrete dead end and appurtenances, be constructed in a portion of the ALLEY IN BLOCK M, TRACT NUMBER TWO OF ALTA VISTA SUBURB, in said City, between the south line of Imperial Avenue and the north line of Franklin Avenue.

That a cement concrete sewer main, connections, and appurtenances, be constructed in a portion of FRANKLIN AVENUE, in said City, between the east line of 47th Street and the

west line of Escuela Street.

All of the said work hereinbefore generally described shall be constructed in the manner, at the locations, within the limits, of the materials, and of the dimensions as shown upon and in accordance with the plans, profiles, drawings, typical cross-sections and specifications therefor contained in Document No. 323757, on file in the office of the City Clerk of said City, and copies of which are on file in the office of the City Engineer of said City, and by this reference thereto all said plans, profiles, drawings, typical

cross-sections and specifications are made a part hereof.

The said Council hereby determines and declares that serial bonds shall be issued to represent each assessment of twenty-five dollars or more remaining unpaid after the full expiration of thirty days from the date of the warrant, to represent the expenses of said work and improvement. Said serial bonds shall extend over a period ending nine years from the second day of January next succeeding the fifteenth day of the next October following their date, and an even annual proportion of the principal sum thereof shall be payable by coupon on the second day of January every year after the fifteenth day of the next October following their date until the whole is paid. Said bonds shall bear interest at the rate of six per cent per annum, interest payable semi-annually by coupon, on all sums unpaid until the whole of said principal and interest are paid. Said bonds shall be issued and the principal and interest thereof shall be paid under and in pursuance of the Improvement Act of 1911, and amendments thereto.

That the contemplated work and improvement hereinbefore mentioned is in the opinion of said Council of more than local and ordinary public benefit, and the expenses of such work and improvement are made chargeable upon the district hereinafter described, and said Council does hereby declare said district to be the district benefited by said work and improvement, and to be assessed to pay the costs and expenses thereof. Said district is described as follows, to-wit: All that real property in the said City of San Diego included within the exterior boundary lines of said district, as shown upon that certain plat No.1825 indicating the exterior boundary lines of such district, which plat, approved by the Council, is on file in the office of the City Engineer of said City; excepting therefrom all public streets, roads, alleys, avenue and highways. Reference is hereby made to said plat for a particular description of such district.

The Council in accordance with the provisions of Art. XII of the Charter of City, have ascertained and declared by the adoption of Resolution No. 72542, adopted of

22nd day of October, 1940, that the prevailing rate of per diem wages paid by private employers in the said City of San Diego, for the same quality of service for a day of eight (8) hours for each craft, labor, type of workman or mechanic needed to execute said work, is as follows:

	Per 8 hour day	Per hour
Asphalt raker	\$ 5.00	\$0.625
Asphalt spreader	5.00	0.625
Auto mechanic	6.00	0.75
Backfill machine operator	6.00	0.75
Blacksmith	6.00	0.75
Blademan	6.00	0.75
Bricklayer	12.00	1.50
Bricklayer tender	7.00	0.875
Bulldozer operator	6.00	0.75
Bulldozer operator over 50 HP	10.00	1.25
Carpenter	8.00	1.00
Caulker	6.00	0.75
Cement finisher	10.00	1.25
Clerk	6.00	0.75
Compressor operator	10.00	1.25
Concrete mixerman	7.00	0.875
Concrete spreader	5.00	0.625
Concrete tamper	5.00	0.625
Crane operator	9.00	1.125
Driller	7.00	0.875
Drill sharpener	6.00	0.75
Electrician	10.00	1.25
Engineer, hoisting	10.00	1.25
Engineer, asphalt plant	10.00	1.25
Finish machine operator	6.00	0.75
Form setter	6.00	0;75
Jackhammer man	7.00	0.875
Kettleman, asphalt or lead	6.00	0.75
Laborer, common	5.00	0.625
Materialman	6.00	0.75
Pipelayer	6.00	0.75
Plumber	10.00	1.25
Powderman	6.00	0.75
Pumpman	6.00	0.75
Reinforcing steel worker	10.00	1.25
Road grader operator	6.00	0.75
Roller operator	10.00	1.25
Shovel operator, 1 yard and over	10.00	1.25
Shovel operator, less than 1 yard	8.00	1.00
Shovel fireman and watchman	7.00	0.875
Shovel oiler	6.00	0.75
Teamster	5.00	0.625
Tractor operator, over 50 HP	10.00	1.25
Tractor operator, 50 HP and under	:6.00	0.75
Time keeper	. 6.00	0.75
Trenching machine operator	10.00	1.25
Truck driver, 15,500 lbs and under	5.44	0.68
Truck driver, over 15,500 lbs	6.00	0.75
Watchman	5.00	0.625
Welder	11.00	1.375
Skilled labor not above listed	8.00	1.00
Legal holidays, including Sundays and		

Legal holidays, including Sundays and Saturdays where crafts work a five day week, and other overtime when permitted by law, to be paid for at the rate of time and one half.

NOTICE IS HEREBY GIVEN, that on Tuesday, the 26th day of November, 1940, at 10;00 o'clock A.M., in the Council Chamber of the City Hall of said The City of San Diego, any and all persons having any objections to the proposed work or improvement, to the grade at which said work is to be done, or to the extent of the district to be assessed to pay the costs and expenses of said proposed work or improvement, may appear before said Council and show cause why said proposed improvement should not be carried out in accordance with this Resolution.

That the Clerk of said City be, and he is hereby directed to cause this Resolution of Intention to be published twice in the San Diego Union, a daily newspaper published and circulated in said City, and hereby designated for that purpose by the Council.

That the Clerk of said City be, and is hereby directed to mail notice of the adoption of this Resolution of Intention, postage prepaid, to all persons owning real property proposed to be assessed, whose names and addresses appear on the last equalized County Assessment Roll, at his address as shown upon such roll, and to any person, whether owner in fee or having a lien upon, or legal or equitable interest in any land within said proposed district, who has filed his name and address and the designation of the land in which he is interested with the Clerk of said City, all in the time, form and manner required by law.

The Clerk of said City shall, upon completion of the mailing of said notices, file with the City Council an affidavit setting forth time and manner of the compliance with the above requirements for mailing such notices.

That the City Engineer of said City shall, after the adoption of this Resolution of Intention, cause to be conspicuously posted along the line of said contemplated work or improvement, at not more than three hundred feet in distance apart, but not less than three in all, notices of the passage of this Resolution of Intention, and when the work to be done is only upon an entire crossing or intersection, or any part thereof, he shall cause such notices to be conspicuously posted in front of each quarter block or irregular block liable to be assessed, and when the work is chargeable upon a district, he shall cause such notices to be conspicuously posted upon all open streets within such district at not more than three hundred feet in distance apart on each street so posted; all in the time, form and manner required by law; and thereupon said City Engineer shall cause to be filed in the office of the City Clerk of said City, an affidavit showing the posting of said notices of improvement.

All of the herein proposed work shall be done in pursuance of an Act of the Legislature of the State of California, designated as the "Improvement Act of 1911," approved April 7, 1911, and amendments thereto.

Passed and adopted by the said Council of the said City of San Diego, California, this 29th day of October, 1940, by the following vote, to-wit: YEAS-Councilmen: Simpson, Weggenman, Housh, Fish, Knox, Flowers and Mayor Benbough

NAYS-Councilmen: None
ABSENT-Councilmen: None

ATTEST: P.J.BENBOUGH
Mayor of the City of San Diego, California.

(SEAL)

FRED W. SICK City Clerk of the City of San Diego, California

By AUGUST M. WADSTROM

Deputy. I HEREBY CERTIFY that the above and foregoing resolution was passed by the Coun-

cil of the said City of San Diego, at the time and by the vote, above stated. FRED W. SICK

(SEAL)

City Clerk of the City of San Diego, California By AUGUST M. WADSTROM

Deputy.

RESOLUTION NO. 72573 DIRECTING NOTICE OF FILING OF ASSESSMENT AND OF THE TIME AND PLACE OF HEARING THEREOF. GARRISON STREET AND EVERGREEN STREET.

RESOLVED, by the Council of the City of San Diego, California: That the City Clerk of said City be, and he is hereby authorized and directed to give notice of the filing by the City Engineer of said City of his assessment No. 1712 made to cover the costs and expenses of the work done upon Garrison Street and Evergreen Street, in said City, under Resolution of Intention No. 71582, adopted June 11th, 1940, by said Council and also of the time and the place, to be therein fixed by said Clerk, when all persons interested in said work or assessment will be heard by said Council, by posting, mailing and publishing such notice in manner and form required by law, requiring all persons interested therein and feeling aggrieved thereby, to file in writing their appeals therefrom, prior to the day fixed for said hearing. Such notice shall be published twice in the San Diego Union, a newspaper published and circulated daily in said City and hereby designated for that purpose. The first publication of such notice shall be not less than fifteen (15) days before the time fixed for such hearing.

RESOLUTION ORDERING WORK NO. 72574

ALLEY BLOCK 12, SUBDIVISION OF LOTS 20 to 50, BLOCK N, TERALTA. RESOLVED, by the Council of the City of San Diego, California, that the public interest and convenience require the work hereinafter described to be done, and therefore the said Council hereby orders the following work to be done and improvement to be made in said City, to-wit:

All street work and improvement described in Resolution of Intention No. 72249, and adopted by the Council on September 17, 1940, and on file in the office of the City Clerk of said City for the grading, paving and otherwise improving of the ALLEY IN BLOCK 12, SUB-DIVISION OF LOTS 20 TO 50, BLOCK N, TERALTA, in the City of San Diego, California, within the limits and as particularly described in said Resolution of Intention.

For a particular description of the work reference is hereby made to said Resolution of Intention.

The costs and expenses of said work and improvement are to be assessed upon the district which is more particularly described in said Resolution of Intention.

The said Council determined that serial bonds extending over a period ending nine years from the second day of January next succeeding the fifteenth day of the next October following their date, bearing interest at the rate of six per cent per annum, shall be issue#i to represent assessments of twenty-five dollars or more for the expenses of said work and im provement, as provided by the Improvement Act of 1911, and amendments thereto.

For further particulars, reference is hereby made to said Resolution of Intention. The City Clerk of said City is hereby directed to post conspicuously for five (5) days, on or near the Council chamber door of the said Council, in the manner and form required by law, a notice, with specifications, together with a copy of the prevailing wage adopted by Resolution No. 72186, adopted on the 3rd day of September, 1940, all of which is more particularly set forth in the Resolution of Intention, inviting sealed proposals or bids for doing the work ordered; and said Clerk is hereby directed to publish twice in the San Diego Union, a daily newspaper published and circulated in said City, and hereby designated for that purpose by said Council a notice inviting such proposals for doing the said work, and referring to the specifications and prevailing wage schedule posted or on file.

Passed and adopted by the said Council of, the said City of San Diego, California, this 29th day of October, 1940, by the following vote, to-wit:

YEAS Councilmen: Simpson, Weggenman, Housh, Fish, Knox, Flowers and Mayor Benbough

NAYS-Councilmen: None ABSENT-Councilmen: None

ATTEST: P.J.BENBOUGH Mayor of the City of San Diego, California FRED W. SICK Čity Clerk of the City of San Diego, California By AUGUST M. WADSTROM

(SEAL)

Deputy. I HEREBY CERTIFY that the above and foregoing resolution was passed by the Council of the said City of San Diego, at the time and by the vote, above stated. FRED W. SICK

(SEAL)

City Clerk of the City of San Diego, California By AUGUST M. WADSTROM

Deputy.

RESOLUTION ORDERING IMPROVEMENT NO. 72575 EL CAJON BOULEVARD LIGHTING DISTRICT NO.1:

RESOLVED, by the Council of the City of San Diego, California, that the public interest and convenience of said City require that the following improvement be made within said City, and therefore the said Council hereby orders the said following improvement to be made, to-wit:

The furnishing of electric current for the lighting of the ornamental street light located on EL CAJON BOULEVARD, between the west line of Texas Street and the west line of Fairmount Avenue, in the City of San Diego, California.

Such furnishing of electric current shall be for the period of one year from and

including December 1, 1940, to-wit: to and including November 30, 1941.

All of said work shall be done strictly in accordance with the plans and specifications contained in the report of the City Engineer of said City, being document entitled, "Engineer's Report and Assessment for El Cajon Boulevard Lighting District No. 1," filed in the office of the City Clerk of said City on September 16, 1940.

AND BE IT FURTHER RESOLVED that said Council declares, and said Council does hereby declare, that on the 22nd day of October, 1940, said Council did by Resolution No. 72503 confirm the proposed assessment of the total amount of the costs and expenses of said proposed improvement, heretofore made and filed with the Clerk of said Council by the City Engineer of said City, and which said proposed assessment is contained in document entitled,

"Engineer's Report and Assessment for El Cajon Boulevard Lighting District No. 1," on file in the office of said City Clerk; and adopted as a whole the report of said City Engineer, as contained in said document.

AND BE IT FURTHER RESOLVED that the said assessment is hereby levied upon the respective subdivisions of land in the assessment district, more particularly described in said assessment and report, and the diagram attached thereto, and made a part thereof.

That the Clerk of said City of San Diego is hereby directed to transmit to the Treasurer of the said City of San Diego, the diagram and assessment contained in said report of said City Engineer.

Passed and adopted by the said Council of the said City of San Diego, California, this 29th day of October, 1940, by the following vote, to-wit:

YEAS-Councilmen: Simpson, Weggenman, Housh, Fish, Knox, Flowers and Mayor Benbough

NAYS-Councilmen: None ABSENT-Councilmen: None

ATTEST: P.J.BENBOUGH
Mayor of the City of San Diego, California
FRED W. SICK
City Clark of the City of San Diego. California

(SEAL()

City Clerk of the City of San Diego, California
By AUGUST M. WADSTROM

I HEREBY CERTIFY that the above and foregoing resolution was passed by the Council of the said City of San Diego, at the time and by the vote above stated.

(SEAL)

FRED W. SICK
City Clerk of the City of San Diego, California
By AUGUST M. WADSTROM

Deputy.

RESOLUTION ORDERING IMPROVEMENT NO. 72576 ADAMS AVENUE LIGHTING DISTRICT NO.1.

RESOLVED, by the Council of the City of San Diego, California, that the public interest and convenience of said City require that the following improvement be made within said City, and therefore the said Council hereby orders the said following improvement to be made, to-wit:

The furnishing of electric current for the lighting of the ornamental street lights located on ADAMS AVENUE, between Boundary Street and 36th Street, in the City of San Diego, California. Such furnishing of electric current shall be for a period of one year from and including August 28, 1940, to-wit, to and including August 27, 1941.

All of said work shall be done strictly in accordance with the plans and specifications contained in the report of the City Engineer of said City, being document entitled, "Engineer's Report and Assessment for Adams Avenue Lighting District No. 1," filed September 20, 1940, in the office of the City Clerk of said City.

AND BE IT FURTHER RESOLVED that said Council declares, and said Council does hereby declare, that on the 22nd day of October, 1940, said Council did by Resolution No.72502 confirm the proposed assessment of the total amount of the costs and expenses of said proposed improvement, heretofore made and filed with the Clerk of said Council by the City Engineer of said City, and which said proposed assessment is contained in document entitled, "Engineer's Report and Assessment for Adams Avenue Lighting District No. 1," on file in the office of said City Clerk; and adopted as a whole the report of said City Engineer, as contained in said document.

AND BE IT FURTHER RESOLVED that the said assessment is hereby levied upon the respective subdivisons of land in the assessment district, more particularly described in said assessment and report, and the diagram attached thereto, and made a part thereof.

That the Clerk of said City of San Diego is hereby directed to transmit to the Treasurer of the said City of San Diego, the diagram and assessment contained in said report of said City Engineer.

Passed and adopted by the said Council of the said City of San Diego, California, this 29th day of October, 1940, by the following vote, to-wit:

YEAS-Councilmen: Simpson, Weggenman, Housh, Fish, Knox, Flowers and Mayor Benbough NAYS-Councilmen: None

ABSENT-Councilmen: None

ATTEST: P.J.BENBOUGH

Mayor of the City of San Diego, California

FRED W. SICK

City Clerk of the City of San Diego, California

By AUGUST M. WADSTROM

(SEAL)

Deputy.

I HEREBY CERTIFY that the above and foregoing resolution was passed by the Council of the said City of San Diego, at the time and by the vote above stated.

(SEAL)

FRED W. SICK
City Clerk of the City of San Diego, California
By AUGUST M. WADSTROM

Deputy.

RESOLUTION CHANGING GRADE NO. 72577

WASHINGTON STREET

WHEREAS, all the acts and things required by law to confer jurisdiction upon the Council of the City of San Diego, California, to order the change of grade of WASHINGTON STREET, between the westerly line of 8th Avenue and a line drawn southerly from a point on the northerly line of Washington Street distant 111.32 feet easterly from the northerly prolongation of the east line of 9th Avenue to a point on the south line of Washington Street distant 100.00 feet east of the east line of 9th Avenue, as described in Resolution of Intention No. 72078, on file in the office of the City Clerk of said City, have been done, and no protests against such proposed change or modification of grade having been filed with the

Clerk of said Council within the time provided by law; NOW, THEREFORE,

BE IT RESOLVED that the Council of the City of San Diego, California, hereby orders the change and modification of the grade of said Washington Street, between the above described limits, to be made as proposed by and described by reference in said Resolution of Intention; also, as shown on that certain map entitled, "Map showing official grades to be changed on Washington Street between the westerly line of 8th Avenue and a line drawn southerly from a point on the northerly line of Washington Street distant 111.32 feet easterly from the northerly prolongation of the east line of 9th Avenue to a point on the south line of Washington Street distant 100.00 feet east of the east line of 9th Avenue," signed by H.W.Jorgensen, City Engineer, and filed under Document No. 322302, in the office of the City Clerk of the City of San Diego, California August 10, 1940.

And the grade of said Washington Street, between the points shown on said map here inbefore mentioned, shall have a uniform ascent and descent.

All of said grade elevations to be above the datum line of levels, as fixed by Or-

dinance No. 3950 of the ordinances of said City.

That the San Diego Union, a daily newspaper published and circulated, and of general circulation, in the said City of San Diego, be, and it is hereby designated as the newspaper in which this resolution ordering change of grade shall be published for two days, in the manner and by the persons required by law.

That the Clerk of the said City of San Diego be, and he is hereby directed to cause this resolution ordering change of grade to be published by two insertions in said

daily newspaper in the manner required by law.

Passed and adopted by the said Council of the said City of San Diego, California, this 29th day of October, 1940, by the following vote, to-wit:

YEAS - Councilmen: Simpson, Weggenman, Housh, Fish, Knox, Flowers and Mayor Benbough

NAYS - Councilmen: None ABSENT-Councilmen: None

(SEAL)

ATTEST: P.J.BENBOUGH

Mayor of the City of San Diego, California FRED W. SICK

City Clerk of the City of San Diego, California By AUGUST M. WADSTROM,

Deputy

I HEREBY CERTIFY that the above and foregoing resolution was passed by the Council of the said City of San Diego, at the time and by the vote, above stated.

(SEAL)

FRED W. SICK
City Clerk of the City of San Diego, California
By AUGUST M. WADSTROM,

Deputy

RESOLUTION NO. 72578
RELATING TO PROPOSED ASSESSMENT FOR IMPROVEMENTS
IN THE ALLEY IN BLOCK 5, CHESTER PARK ADDITION.

BE IT RESOLVED, By the Council of The City of San Diego, California, that it contemplates the passage of a resolution of intention to make certain improvements for which an assessment will be levied, and that it is hereby determined as follows:

1. That the proposed improvement consists of the grading, paving and otherwise improving of the ALLEY IN BLOCK 5, CHESTER PARK ADDITION, between the north line of Orange Avenue and the southerly line of El Cajon Boulevard, in the City of San Diego, California.

2. That the boundary of the proposed district of lands to be assessed to pay the costs and expenses of said contemplated improvement is shown upon that certain plat on file in the office of the City Clerk of said City under Document No. 323803. Reference is hereby made to said plat for a particular description of such district.

3. That said proposed improvement and said proposed assessment is to be done and made under the provisions of that certain act of the legislature of California commonly known and designated as the "Improvement Act of 1911" (Statutes of 1911, p. 730), and amendments thereto.

4. That, after considering the preliminary report of the City Engineer thereon and having determined the above matters, the initial view of this Council is that the said contemplated improvement is one in which the probable assessments will not exceed the limitations set up by the "Special Assessment, Investigation, Limitation and Majority Protest Act of 1931."

BE IT FURTHER RESOLVED, that the City Clerk of said City of San Diego be, and he is hereby authorized and directed to mail, prepaid, post cards, each with an addressed reply post card attached thereto, with the return postage thereon guaranteed, giving notice of said contemplated action, by addressing and mailing said cards to each person to whom land in the proposed assessment district is assessed on the last equalized County Assessment Roll, at his address as shown upon such roll, and to any person, whether owner in fee or having a lien upon, or legal or equitable interest in any land within said proposed district, who has filed his name and address and the designation of the land in which he is interested with the said City Clerk. Said return post card as sent out shall be addressed to the City Clerk of San Diego; said Clerk shall file his affidavit of mailing such notices and must include therein a list of the names and addresses to whom such notices were sent, all in manner and form as provided by law.

Passed and adopted by the said Council of the said City of San Diego, California,

this 29th day of October, 1940, by the following vote, to-wit:

YEAS - Councilmen: Simpson, Weggenman, Housh, Fish, Knox, Flowers and Mayor Benbough

NAYS - Councilmen: None ABSENT-Councilmen: None

(SEAL)

ATTEST: P.J.BENBOUGH
Mayor of the City of San Diego, California
FRED W. SICK
City Clerk of the City of San Diego, California
By AUGUST M. WADSTROM,

Deputy
I HEREBY CERTIFY that the above and foregoing resolution was passed by the Council of the said City of San Diego, at the time and by the vote, above stated.

(SEAL)

FRED W. SICK
City Clerk of the City of San Diego, California
By AUGUST M. WADSTROM,

Deputy

RESOLUTION NO. 72579
APPROVING ENGINEER'S REPORT AND FIXING TIME AND PLACE FOR HEARING
THEREON-ALLEY IN BLOCK 6, HARTLEY'S NORTH PARK AND BLOCK C,
McFADDEN AND BUXTON'S NORTH PARK.

WHEREAS, the City Engineer of The City of San Diego, California, having made and filed on the 21st day of October, 1940, with the Clerk of the Council of said City of San Diego, a report in writing, on the proposed improvement of the ALLEY IN BLOCK 6, HARTLEY'S NORTH PARK AND BLOCK C, MC FADDEN AND BUXTON'S NORTH PARK, between the northerly line of Landis Street and the southerly line of Wightman Street, in the City of San Diego, California, in conformity with the provisions of the Special Assessment, Investigation, Limitation and Majority Protest Act of 1931; and

WHEREAS, this Council has duly considered said report; NOW, THEREFORE, BE IT RESOLVED, By the Council of The City of San Diego, as follows: That said report of the City Engineer be, and the same is hereby approved by this

BE IT FURTHER RESOLVED, that Tuesday, the 3rd day of December, 1940, at 10:00 o'clock in the forenoon of said day and the Council Chamber on the third floor of the City Hall, in said City of San Diego, be, and the same hereby are appointed as the time and place for hearing on said report; that it be, and it is hereby ordered that such hearing shall be held before the Council of said City; and that the City Clerk of said City be, and he is

hereby authorized and directed to mail notice, with postage thereon prepaid, to each person to whom land in the proposed assessment district is assessed on the last equalized assessment County assessment roll, at his address as shown on said roll, and to any person, whether owner in fee or having a lien upon or legal or equitable interest in any land within the proposed district, who has filed his name and address and a designation of the lands in which he is interested with said Clerk; said notice to be mailed at least thirty (30) days prior to the date of said hearing.

Passed and adopted by the said Council of the said City of San Diego, California,

this 29th day of October, 1940, by the following vote, to-wit:

YEAS - Councilmen: Simpson, Weggenman, Housh, Fish, Knox, Flowers and Mayor Benbough

NAYS - Councilmen: None ABSENT-Councilmen: None

(SEAL)

ATTEST: P.J.BENBOUGH Mayor of the City of San Diego, California FRED W. SICK City Clerk of the City of San Diego, California By AUGUST M. WADSTROM,

Deputy

I HEREBY CERTIFY that the above and foregoing resolution was passed by the Council of the said City of San Diego, at the time and by the vote, above stated.

(SEAL)

FRED W. SICK City Clerk of the City of San Diego, California By AUGUST M. WADSTROM, Deputy

RESOLUTION OF INTENTION NO. 72580

Palm Street

RESOLVED, that it is the intention of the Council of The City of San Diego, California, to change the grade of PALM STREET, between the northeasterly line of Kettner Boulevard and the southwesterly line of California Street, in the City of San Diego, California, as shown on that certain map entitled "MAP SHOWING OFFICIAL PROPERTY LINE GRADES TO BE CHANGED ON PALM STREET between the northeasterly line of Kettner Boulevard and the southwesterly line of California Street," signed H.W. Jorgensen, City Engineer, and filed under Document No. 323929 in the office of the City Clerk of the City of San Diego, California, October 22, 1940.

And the grade of said Palm Street, between the points shown on the map above

referred to, shall have a uniform ascent and descent.

All of said grade elevations to be above the datum line of levels, as fixed by Ordinance No. 3950 of the ordinances of said City.

And said Council hereby elects to proceed, in making said change of grade, under the provisions of the "Change of Grade Act of 1909.

That THE SAN DIEGO UNION, a daily newspaper published and circulated, and of general circulation, in the said City of San Diego, be, and it is hereby designated as the newspaper in which this Resolution of Intention shall be published for two days, and the notice of the passage thereof shall be published for six days in the manner and by the persons required by law.

That the Clerk of the said City of San Diego be, and he is hereby directed to post this Resolution of Intention conspicuously for two days on or near the chamber door of the said Council, and to cause the same to be published by two insertions in said daily

newspaper in the manner required by law.

That the Director of Public Works of the City of San Diego shall thereupon cause to be conspicuously posted along the street designated in this Resolution of Intention where said change or modification of grade is proposed to be made, at not more than one hundred feet in distance apart, but not less than three in all, notices of the passage of this Resolution of Intention, in the manner and in the form required by law, and shall also cause a notice similar in substance to be published for six days in said daily newspaper in the manner required by law.

Passed and adopted by the said Council of the said City of San Diego, California,

this 29th day of October, 1940, by the following vote, to-wit:

YEAS - Councilmen: Simpson, Weggenman, Housh, Fish, Knox, Flowers and Mayor Benbough

NAYS - Councilmen: None ABSENT-Councilmen: None

(SEAL)

ATTEST: P.J.BENBOUGH Mayor of the City of San Diego, California FRED W. SICK City Clerk of the City of San Diego, California By AUGUST M. WADSTROM,

Deputy I HEREBY CERTIFY that the above and foregoing resolution was passed by the Council of the said City of San Diego, at the time and by the vote, above stated.

(SEAL)

City Clerk of the City of San Diego, California By AUGUST M. WADSTROM, Deputy

FRED W. SICK

RESOLUTION OF INTENTION NO. 72581

Vine Street

RESOLVED, that it is the intention of the Council of The City of San Diego, California, to change the grade of VINE STREET, between the southwesterly line of Kettner Boulevard and the Mean High Tide Line of San Diego Bay, in the City of San Diego, California, as shown on that certain map entitled "MAP SHOWING OFFICIAL PROPERTY LINE GRADES TO BE CHANGED ON VINE STREET between the southwesterly line of Kettner Boulevard and the Mean High Tide Line of San Diego Bay," signed H.W.Jorgensen, City Engineer, and filed under Document No. 323930 in the office of the City Clerk of The City of San Diego, California, October 22, 1940.

And the grade of said Vine Street, between the points hereinbefore mentioned,

shall have a uniform ascent and descent.

All of said grade elevations to be above the datum line of levels, as fixed by Ordinance No. 3950 of the ordinances of said City.

And said Council hereby elects to proceed, in making said change of grade, under

the provisions of the "Change of Grade Act of 1909.

That the SAN DIEGO UNION, a daily newspaper published and circulated, and of general circulation, in the said City of San Diego, be, and it is hereby designated as the newspaper in which this Resolution of Intention shall be published for two days, and the notice of the passage thereof shall be published for six days in the manner and by the persons required by law.

That the Clerk of the said City of San Diego be, and he is hereby directed to post this Resolution of Intention conspicuously for two days on or near the chamber door of the said Council, and to cause the same to be published by two insertions in said daily newspaper in the manner required by law.

That the Director of Public Works of the City of San Diego shall thereupon cause to be conspicuously posted along the street designated in this Resolution of Intention where said change or modification of grade is proposed to be made, at not more than one hundred feet in distance apart, but not less than three in all, notices of the passage of this Resolution of Intention, in the manner and in the form required by law, and shall also cause a notice similar in substance to be published for six days in said daily newspaper in the manner required by law.

Passed and adopted by the said Council of the said City of San Diego, California, this 29th day of October, 1940, by the following vote, to-wit:

YEAS - Councilmen: Simpson, Weggenman, Housh, Fish, Knox, Flowers and Mayor Benbough

NAYS - Councilmen: None ABSENT-Councilmen: None

(SEAL)

ATTEST: P.J.BENBOUGH

Mayor of the City of San Diego, California FRED W. SICK

City Clerk of the City of San Diego, California

By AUGUST M. WADSTROM,

I HEREBY CERTIFY that the above and foregoing resolution was passed by the Council of the said City of San Diego, at the time and by the vote, above stated.

(SEAL)

FRED W. SICK City Clerk of the City of San Diego, California By AUGUST M. WADSTROM,

Deputy

RESOLUTION NO. 72582 RESOLUTION DIRECTING THE ASSESSMENT TO BE MADE AND SIGNED BY THE CITY ENGINEER - ALLEY BLOCK 12, SUBDIVISION OF LOTS 20 to 50, BLOCK N, TERALTA.

WHEREAS, the Council of The City of San Diego, did on the 17th day of September, 1940, pass Resolution of Intention No. 72249, ordering certain work and improvements to be made in pursuance of proceedings taken under the "Improvement Act of 1911" and which are described in said Resolution of Intention, reference to said Resolution being hereby expressly made for further particulars; and

WHEREAS, said Council desires that the assessment hereafter to be made in the

proceeding shall be made and signed by the City Engineer; NOW, THEREFORE,

BE IT RESOLVED, By the Council of The City of San Diego, as follows: That the assessment hereafter to be made, covering cost and expenses of the work to be done and improvement to be made, as described in said Resolution of Intention No. 72249, shall be made and signed by the City Engineer instead of by the Superintendent of Streets of said City.

Passed and adopted by the said Council of the said City of San Diego, California,

this 29th day of October, 1940, by the following vote, to-wit:

YEAS - Councilmen: Simpson, Weggenman, Housh, Fish, Knox, Flowers and Mayor Benbough

NAYS - Councilmen: None ABSENT-Councilmen: None

(SEAL)

ATTEST: P.J.BENBOUGH Mayor of the City of San Diego, California

FRED W. SICK City Clerk of the City of San Diego, California By AUGUST M. WADSTROM,

Deputy

I HEREBY CERTIFY that the above and foregoing resolution was passed by the Council of the said City of San Diego, at the time and by the vote, above stated. FRED W. SICK

(SEAL)

City Clerk of the City of San Diego, California By AUGUST M. WADSTROM,

Deputy

RESOLUTION NO. 72583 RESOLUTION DIRECTING THE WORK TO BE DONE UNDER THE DIRECTION OF THE CITY ENGINEER - ALLEY BLOCK 12, SUBDIVISION OF LOTS 20 to 50, BLOCK N, TERALTA.

WHEREAS, the Council of The City of San Diego did, on the 17th day of September, 1940, pass its Resolution of Intention No. 72249 to order certain work to be done and improvement to be made in the ALLEY IN BLOCK 12, SUBDIVISION OF LOTS 20 to 50, BLOCK N, TERALTA, which Resolution of Intention is hereby expressly referred to for further particulars, and said Council did thereafter on the 22nd day of October, 1940, duly pass its Resolution Ordering Work No. 72574, ordering said work to be done and said improvement to be made in said Alley in Block 12, Subdivision of Lots 20 to 50, Block N, Teralta, which said Resolution Ordering Work is also hereby referred to for further particulars; and

WHEREAS, said Council desires that said work be done under the direction of the

City Engineer of said City; NOW, THEREFORE,

BE IT RESOLVED, By the Council of The City of San Diego, as follows:

That said Council does hereby direct that the aforesaid work shall be done under the direction of the City Engineer of said City, and the materials used shall comply with said specifications and be to the satisfaction of said City Engineer, instead of the Superintendent of Streets of said City.

Passed and adopted by the said Council of the said City of San Diego, California, this 29th day of October, 1940, by the following vote, to-wit:

YEAS - Councilmen: Simpson, Weggenman, Housh, Fish, Knox, Flowers and Mayor Benbough NAYS - Councilmen: None

ABSENT-Councilmen: None

(SEAL)

ATTEST: P.J.BENBOUGH Mayor of the City of San Diego, California

FRED W. SICK City Clerk of the City of San Diego, California By AUGUST M. WADSTROM,

Deputy

I HEREBY CERTIFY that the above and foregoing resolution was passed by the Council of the said City of San Diego, at the time and by the vote, above stated.

FRED W. SICK

(SEAL)

City Clerk of the City of San Diego, California By AUGUST M. WADSTROM,

Deputy

RESOLUTION NO. 72584

WHEREAS, the City Engineer of The City of San Diego, California, in accordance with the provisions of the "Special Assessment Investigation, Limitation and Majority Protest Act of 1931" and amendments thereto, and as directed by Resolution No. 71646 of the Council of said City, has prepared and filed in the office of the City Clerk of said City, under Document No. 322883, a report upon the proposed improvement of the ALIEY IN BLOCK 190 SAN DIEGO LAND AND TOWN COMPANY'S ADDITION, in said City, between the northwesterly line of Sampson Street and the southeasterly line of Evans Street; and

WHEREAS, said report of the City Engineer shows that the estimated total cost of the improvements is less than one-half of the true value of all lands to be assessed, but that in the case of each of two parcels the proposed assessment will exceed one-half of the

true value of that parcel; and

WHEREAS, this Council has considered the said report of the City Engineer; NOW,

THEREFORE,

BE IT RESOLVED, By the Council of The City of San Diego, as follows:
That the proposed improvement of the ALLEY IN BLOCK 190, SAN DIEGO LAND AND TOWN
COMPANY'S ADDITION, in said City, between the northwesterly line of Sampson Street and the
southeasterly line of Evans Street, is hereby determined to be feasible and that the lands
to be assessed therefor will be able to carry the burden of such proposed assessment.

BE IT FURTHER RESOLVED, that the City Engineer is hereby authorized and directed to prepare the necessary plans and specifications for the grading, paving and otherwise improving of the ALLEY IN BLOCK 190, SAN DIEGO LAND AND TOWN COMPANY'S ADDITION, in said City, between the northwesterly line of Sampson Street and the southeasterly line of Evans Street.

Passed and adopted by the said Council of the said City of San Diego, California,

this 29th day of October, 1940, by the following vote, to-wit:

YEAS - Councilmen: Simpson, Weggenman, Housh, Fish, Knox, Flowers and Mayor Benbough

NAYS - Councilmen: None ABSENT-Councilmen: None

(SEAL)

ATTEST: P.J.BENBOUGH
Mayor of the City of San Diego, California
FRED W. SICK

City Clerk of the City of San Diego, California
By AUGUST M. WADSTROM,

Deputy

I HEREBY CERTIFY that the above and foregoing resolution was passed by the Council of the said City of San Diego, at the time and by the vote, above stated.

(SEAL)

FRED W. SICK
City Clerk of the City of San Diego, California
By AUGUST M. WADSTROM,

Deputy

RESOLUTION NO. 72585
RELATING TO DEMAND OF PROPERTY OWNERS FOR REPORT UNDER THE SPECIAL ASSESSMENT INVESTIGATION, LIMITATION AND MAJORITY PROTEST ACT OF 1931 - NORTH AND SOUTH ALLEY IN BLOCK 46, W. P. HERBERT'S SUBDIVISION.

It appearing to the Council that more than thirty (30) days have elapsed since the postcard notices have been served on the property owner in the proposed district to be assessed to pay the costs and expenses of grading and paving the NORTH AND SOUTH ALLEY IN BLOCK 46, W.P.HERBERT'S SUBDIVISION, between the south line of Meade Avenue and the north line of the east and west alley in said Block 46, in the City of San Diego, California; and that the return postcards of such property owners demanding an investigation and report under said Act have been by this Council fully considered and computed; NOW, THEREFORE,

BE IT RESOLVED, and it is hereby ordered and determined that the owners of 15% of the proposed district have not demanded such investigation and report

the area of the proposed district have not demanded such investigation and report.

BE IT FURTHER RESOLVED, that the City Engineer is hereby authorized and directed to prepare the necessary plans and specifications for the grading and paving of said NORTH AND SOUTH ALLEY IN BLOCK 46, W.P.HERBERT'S SUBDIVISION, within the above described limits.

Passed and adopted by the said Council of the said City of San Diego, California,

this 29th day of October, 1940, by the following vote, to-wit: YEAS - Councilmen: Simpson, Weggenman, Housh, Fish, Knox, Flowers and Mayor Benbough

NAYS - Councilmen: None ABSENT-Councilmen: None

(SEAL)

ATTEST: P.J.BENBOUGH
Mayor of the City of San Diego, California
FRED W. SICK

City Clerk of the City of San Diego, California
By AUGUST M. WADSTROM,

I HEREBY CERTIFY that the above and foregoing resolution was passed by the Council

of the said City of San Diego, at the time and by the vote, above stated.

FRED W. SICK

(SEAL)

City Clerk of the City of San Diego, California By AUGUST M. WADSTROM,

Deputy

RESOLUTION NO. 72586

WHEREAS, the City Engineer of The City of San Diego, California, in accordance with the provisions of the "Special Assessment Investigation, Limitation and Majority Protest Act of 1931" and amendments thereto, and as directed by Resolution No. 71448 of the Council of said City, has prepared and filed in the office of the City Clerk of said City, under Document No. 322885, a report upon the proposed improvement of 44th STREET, in said City, between the north line of El Cajon Boulevard and the north line of Orangewood, according to Map No. 1293, filed in the office of the Recorder of San Diego County, California;

WHEREAS, said report of the City Engineer shows that the estimated total cost of the improvements is less than one-half of the true value of all lands to be assessed, but that in the case of one parcel the proposed assessment will exceed one-half of the true value of that parcel; and

WHEREAS, this Council has considered the said report of the City Engineer; NOW, THEREFORE,

BE IT RESOLVED, By the Council of The City of San Diego, as follows:

That the proposed improvement of 44th STREET, in said City, between the north line of El Cajon Boulevard and the north line of Orangewood, according to Map No. 1293, filed in the office of the Recorder of San Diego County, California, is hereby determined to be feasible and that the lands to be assessed therefor will be able to carry the burden of such

proposed assessment.

BE IT FURTHER RESOLVED, that the City Engineer is hereby authorized and directed to prepare the necessary plans and specifications for the grading, paving and otherwise improving of 44th STREET, in said City, between the north line of El Cajon Boulevard and the north line of Orangewood, according to Map No. 1293, filed in the office of the Recorder of San Diego County, California.

Passed and adopted by the said Council of the said City of San Diego, California, this 29th day of October, 1940, by the following vote, to-wit:

YEAS - Councilmen: Simpson, Weggenman, Housh, Fish, Knox, Flowers and Mayor Benbough

NAYS - Councilmen: None ABSENT-Councilmen: None

(SEAL)

ATTEST: P.J.BENBOUGH

Mayor of the City of San Diego, California FRED W. SICK

City Clerk of the City of San Diego, California By AUGUST M. WADSTROM,

Deputy

I HEREBY CERTIFY that the above and foregoing resolution was passed by the Council of the said City of San Diego, at the time and by the vote, above stated.

(SEAL)

FRED W. SICK City Clerk of the City of San Diego, California By AUGUST M. WADSTROM,

Per 8 hour day

Deputy

Per hour

RESOLUTION NO. 72587

Santa Clara Place

WHEREAS, the Council of The City of San Diego proposes to adopt a resolution of intention under the Improvement Act of 1911, Stat. 1911, p. 730, and amendments thereto, for the grading and paving of SANTA CLARA PLACE, between the easterly line of Ocean Front Walk and the westerly line of Bayside Walk, in the City of San Diego, California; and

WHEREAS, the Council of The City of San Diego, pursuant to the authority vested in them by the provisions of the Improvement Act of 1911, and amendments thereto, will invite sealed proposals or bids for doing all of the work hereinbefore described, within said above

described limits; NOW, THEREFORE,

BE IT RESOLVED, By the Council of The City of San Diego, as follows: That in connection with said work and in accordance with the provisions of Art. XII of the Charter of The City of San Diego, this Council does hereby ascertain and declare that the prevailing rate of per diem wages paid by private employers in the City of San Diego for the same quality of service for a day of eight (8) hours for each craft, laborer, type of workman or mechanic needed to execute said work is as follows:

	rer o nour day	rer nour
Asphalt raker	\$ 5.00	\$ 0.625
Asphalt spreader	5.00	0.625
Auto mechanic	6.00	0.75
Backfill machine operator	6.00	0.75
Blacksmith	6.00	0.75
Blademan	6.00	0.75
Bricklayer	12.00	1.50
Bricklayer tender	7.00	0.875
Bulldozer operator	6.00	0.75
Bulldozer operator over 50 HP	10.00	1.25
Carpenter	8.00	1.00
Caulker	6.00	0.75
	10.00	1.25
Cement finisher		
Clerk	6.00	0.75
Compressor operator	10.00	1.25
Concrete mixerman	7.00	0.875
Concrete spreader	5.00	0.625
Concrete tamper	5.00	0.625
Crane operator	9.00	1.125
Driller	7.00	0.875
Drill sharpener	, 6. 00	0.75
Electrician	10.00	1.25
Engineer, hoisting	10.00	1.25
Engineer, asphalt plant	10.00	1.25
Finish machine operator	6.00	0.75
Form setter	6.00	0.75
Jackhammer man	7.00	0.875
Kettleman, asphalt or lead	6.00	0.75
Laborer, common	5.00	0.625
Materialman	6.00	0.75
Pipelayer	6.00	0.75
Plumber	10.00	1.25
Powderman	6.00	0.75
Pumpman	6.00	0.75
Reinforcing steel worker	10.00	1.25
Road grader operator	6.00	0.75
Roller operator	10.00	1.25
Shovel operator, 1 yard and over	10.00	1.25
Shovel operator, less than 1 yard	8.00	1.00
Shovel fireman and watchman	7.00	0.875
Shovel oiler	6.00	0.75
Teamster FO W	5.00	0.625
Tractor operator, over 50 HP	10.00	1.25
Tractor operator, 50 HP and under	6.00	0.75
Time keeper	6.00	0.75
Trenching machine operator	10.00	1.25
Truck driver, 15,500 lbs and under	5.44	0.68
Truck driver, over 15,500 lbs	6.00	0.75
Watchman	5.00	0.625
Welder	11.00	1.375
Skilled labor not above listed	8.00	1.00
Legal holidays, including Sundays an	d Saturdays where	crafts work a

five day week, and other overtime when permitted by law, to be paid for at the rate of time and one half.

The foregoing schedule of prevailing rates of per diem wages and rates for overtime and legal holidays, is based, unless otherwise specified, upon a working day of eight hours. In the event that laborers, workmen and mechanics are employed less than eight hours per day, or other basis specified, the per diem wages shall be deemed to be that fraction of the foregoing rates that the number of hours of employment bears to eight hours, or other basis specified.

Passed and adopted by the said Council of the said City of San Diego, California, this 29th day of October, 1940, by the following vote, to-wit: YEAS - Councilmen: Simpson, Weggenman, Housh, Fish, Knox, Flowers and Mayor Benbough

NAYS - Councilmen: None

ABSENT- Councilmen: None

(SEAL)

ATTEST: P.J.BENBOUGH
Mayor of the City of San Diego, California
FRED W. SICK
TO Clerk of the City of San Diego. California

City Clerk of the City of San Diego, California By AUGUST M. WADSTROM,

I HEREBY CERTIFY that the above and foregoing resolution was passed by the Council of the said City of San Diego, at the time and by the vote, above stated.

(SEAL)

FRED W. SICK
City Clerk of the City of San Diego, California
By AUGUST M. WADSTROM,

Deputy

Per hour

RESOLUTION NO. 72588

Alley in Block 37, Amended Map of City Heights.

WHEREAS, the Council of The City of San Diego proposes to adopt a resolution of intention under the Improvement Act of 1911, Stat. 1911, p. 730, and amendments thereto, for the grading, paving and otherwise improving of the ALLEY IN BLOCK 37, AMENDED MAP OF CITY HEIGHTS, in said City, between the north line of University Avenue and the south line of Polk Avenue; and

WHEREAS, the Council of The City of San Diego, pursuant to the authority vested in them by the provisions of the Improvement Act of 1911, and amendments thereto, will invite sealed proposals or bids for doing all of the work hereinbefore described, within said above

described limits; NOW, THEREFORE,

BE IT RESOLVED, By the Council of The City of San Diego, as follows:

That in connection with said work and in accordance with the provisions of Art.

XII of the Charter of The City of San Diego, this Council does hereby ascertain and declare that the prevailing rate of per diem wages paid by private employers in the City of San Diego for the same quality of service for a day of eight (8) hours for each craft, laborer, type of workman or mechanic needed to execute said work is as follows:

Per 8 hour day

Asphalt raker	\$ 5.00	\$ 0.625
Asphalt spreader	5.00	0.625
Auto mechanic	6.00	0.75
Backfill machine operator	6.00	
Blacksmith		0.75
Blademan	6.00	0.75
	6.00	0.75
Bricklayer	12.00	1.50
Bricklayer tender	7.00	0.875
Bulldozer operator	6.00	0.75
Bulldozer operator over 50 HP	10.00	1.25
Carpenter	8.00	1.00
Caulker	6.00	0.75
Cement finisher	10.00	1.25
Clerk	6.00	0.75
Compressor operator	10.00	1.25
Concrete mixerman	7.00	0.875
Concrete spreader	5.00	0.625
Concrete tamper	5.00	0.625
Crane operator	9.00	1.125
Driller	7.00	0.875
Drill sharpener	6.00	
Electrician	10.00	0.75
Engineer, hoisting	10.00	1.25
	,	1.25
Engineer, asphalt plant	10.00	1.25
Finish machine operator	6.00	0.75
Form setter	6.00	0.75
Jackhammer man	7.00	0.875
Kettleman, asphalt or lead	6.00	0.75
Laborer, common	5.00	0.625
Materialman	6. 00	0.75
Pipelayer	6.00	0.75
Plumber	10.00	1.25
Powderman	6.00	0.75
Pumpman	6.00	0.75
Reinforcing steel worker	10.00	1.25
Road grader operator	6.00	0.75
Roller operator	10.00	1.25
Shovel operator, 1 yard and over	10.00	1.25
Shovel operator, less than 1 yard	8.00	1.00
Shovel fireman and watchman	7.00	0.875
Shovel oiler	6.00	0.75
Teamster	5.00	0.625
Tractor operator, over 50 HP	10.00	1.25
Tractor operator, 50 HP and under	6.00	0.75
Time keeper	6.00	0.75
Trenching machine operator	10.00	
Truck driver, 15,500 lbs and under		1.25
Truck driver, over 15,500 lbs	5.44	0.68
	6.00	0.75
Watchman	5.00	0.625
Welder	11.00	1.375
Skilled labor not above listed	8.00	1.00
Legal holidays, including Sundays and	a Saturdays where	craits work a

five day week, and other overtime when permitted by law, to be paid for at the rate of time and one half.

The foregoing schedule of prevailing rates of per diem wages and rates of the foregoing schedule of prevailing rates of per diem wages and rates of the foregoing schedule of prevailing rates of per diem wages and rates of the foregoing schedule of prevailing rates of the diem wages and rates of the foregoing schedule of prevailing rates of the diem wages and rates of the diem wages and rates of the diem wages and rates of the diem wages are diem wages.

The foregoing schedule of prevailing rates of per diem wages and rates for overtime and legal holidays, is based, unless otherwise specified, upon a working day of eight hours. In the event that laborers, workmen and mechanics are employed less than eight hours per day, or other basis specified, the per diem wages shall be deemed to be that fraction of the foregoing rates that the number of hours of employment bears to eight hours, or other basis specified.

Passed and adopted by the said Council of the said City of San Diego, California,

this 29th day of October, 1940, by the following vote, to-wit:

YEAS - Councilmen: Simpson, Weggenman, Housh, Fish, Knox, Flowers and Mayor Benbough

NAYS - Councilmen: None ABSENT-Councilmen: None

(SEAL)

ATTEST: P.J.BENBOUGH Mayor of the City of San Diego, California FRED W. SICK

City Clerk of the City of San Diego, California By AUGUST M. WADSTROM,

I HEREBY CERTIFY that the above and foregoing resolution was passed by the Council of the said City of San Diego, at the time and by the vote, above stated.

(SEAL)

FRED W. SICK City Clerk of the City of San Diego, California By AUGUST M. WADSTROM,

Deputy

RESOLUTION NO. 72589

BE IT RESOLVED by the Council of the City of San Diego, as follows: That the City Engineer is hereby directed to furnish the Council with a diagram of the property affected and benefited by the work and improvement on 36th Street, between the north line of Adams Avenue and the southwesterly line of East Mountain View Drive as particularly described in Resolution of Intention No. 71811 and to be assessed to pay the expenses thereof.

R E S O L U T I O N NO. 72590 BE IT RESOLVED By the Council of the City of San Diego, as follows: That the Diagram of the property affected or benefited by the work of improvement to be done on the Alley in Block 8, Subdivision of Lots 20 to 50, Block N, Teralta in said City of San Diego, as described in Resolution of Intention No. 71760, and to be assessed to pay the expenses thereof, which said diagram has been made by the City Engineer of The City of San Diego, California, pursuant to directions from this Council, and which said diagram is dated October 25th, 1940, be, and the same is hereby approved.

And the Clerk of said City is directed at the same time of this approval, to certify the fact and date thereof, and to immeddately deliver said diagram so certified to the

City Engineer of said City.

RESOLUTION NO. 72591

BE IT RESOLVED by the Council of the City of San Diego, as follows: That the City Engineer is hereby directed to furnish the Council with a diagram of the property affected and benefited by the work and improvement on Siesta Drive, Madison Avenue and Cajon Way as particularly described in Resolution of Intention No. 71938 and to be assessed to pay the expenses thereof.

RESOLUTION NO. 72592

WHEREAS, pursuant to the request of The City of San Diego the Board of Supervisors of the County of San Diego on the 14th day of October, 1940, passed a resolution, entitled, "In the Matter of a Cooperative Agreement Between the County of San Diego and the City of San Diego for the Oiling of Certain Streets in The City of San Diego," wherein and whereby, on condition that The City of San Diego furnish all oil necessary for oil surfacing the streets named in said resolution, the County of San Diego agrees to use its roadbuilding equipment and to supply the necessary labor to improve said streets by oil surfacing the same; NOW, THEREFORE,

BE IT RESOLVED By the Council of The City of San Diego, as follows: That the offer of the County of San Diego contained in the resolution hereinabove

described, be, and the same is hereby accepted.

Approved as to form by H. B. DANIEL Passed and adopted by the said Council of the said City of San Diego, California, this 29th day of October, 1940, by the following vote, to-wit:

YEAS - Councilmen: Simpson, Weggenman, Housh, Fish, Knox, Flowers and Mayor Benbough

NAYS - Councilmen: None

ABSENT-Councilmen: None

(SEAL)

ATTEST: P.J.BENBOUGH Mayor of the City of San Diego, California FRED W. SICK

City Clerk of the City of San Diego, California By AUGUST M. WADSTROM,

Deputy

I HEREBY CERTIFY that the above and foregoing resolution was passed by the Council of the said City of San Diego, at the time and by the vote, above stated.

(SEAL)

FRED W. SICK City Clerk of the City of San Diego, California By AUGUST M. WADSTROM,

Deputy

RESOLUTION NO. 72593

BE IT RESOLVED, by the Council of the City of San Diego, as follows: That the Purchasing Agent be, and he is hereby authorized and directed to advertise for bids or sealed proposals for the construction and completion of a new composition roof upon Shed No. 1, B Street Pier, in accordance with Notice to Bidders, Specifications, Bidding Instructions and Requirements, on file in the office of the City Clerk bearing Document No. 323978.

BE IT FURTHER RESOLVED, that in accordance with the Charter of The City of San Diego, and particularly Section 193 thereof, the City Council has ascertained the general prevailing rate of per diem wages and rates for legal holiday and overtime work in the locality in which said work is to be performed, for each classification or type of workman or mechanic needed to execute the contract which will be awarded the successful bidder. The

prevailing rates so determined are as follows:

Trade or Occupation Roofers, foreman Roofers, journeyman Roofers, kettleman Laborers Apprentices, minimum Per Diem Wage 8 Hours \$9.00 8.00 7.00 5.00 4.00

Any craft or employment not specifically mentioned in the foregoing scale of rates shall be not less than \$5.00 per diem of 8 hours.

For overtime, when the same is permitted by law, one and one-half the foregoing rates. For work performed on Sundays and legal holidays, as set forth in Section 10 of the Political Code of the State of California, one and one-half times the above rates. It is required that no labor other than citizens of the City of San Diego shall

be employed on all construction contemplated hereunder.

Presented by F.M.LOCKWOOD J.H.S. Approved as to form by H. B. DANIEL

RESOLUTION NO. 72594

BE IT RESOLVED by the Council of the City of San Diego, as follows: That the City Manager be, and he is hereby authorized and instructed to make and execute for and on behalf of The City of San Diego a certain lease to The United States of America, for the use and occupancy of the Old City Hall situated at the southwest corner of Fifth Avenue and G Street, in said City, to be used exclusively for Headquarters Selective Service Local Board Number 163.

Approved as to form by D. L. AULT

RESOLUTION. NO. 72595

BE IT RESOLVED by the Council of the City of San Diego, as follows: That the bill submitted by Western City in the sum of \$150.00 for advertising the City of San Diego in the August and September issues in connection with the annual meeting of the League of California Cities, held in San Diego, September 16th to 19th, 1940, as approved by the Advertising Control Committee under date of October 25th, 1940, be, and the same is hereby approved for payment; and

BE IT FURTHER RESOLVED that a requisition be and it is hereby authorized to be drawn on the allocation set up for the League of Cities in the Advertising and Publicity

Fund of San Diego for the fiscal year 1940-41 for said amount.

RESOLVED by the Council of the City of San Diego, as follows: That the deed of Herbert Kelly, executed in favor of The City of San Diego, bearing date October 17, 1940, conveying to said City an easement and right of way for sewer purposes through, along and across portions of Lots 27, 28 and 29, in Block 65 of City Heights, according to Amended Map thereof No. 1007, filed for record in the office of the County Recorder of San Diego County, California, be, and the same is hereby accepted on the conditions therein expressed;

And the City Clerk of said City is hereby authorized and directed to file the said deed of record in the office of the County Recorder of San Diego County, California, to-

gether with a certified copy of this resolution.

RESOLUTION NO. 72597

BE IT RESOLVED by the Council of the City of San Diego, as follows: That the deed of Laura B. Imhaus, executed in favor of The City of San Diego, bearing date October 8, 1940, conveying to said City an easement and right of way for sewer purposes through, along and across a portion of the north half of the southwest quarter of the southeast quarter of the northeast quarter Section 33, Township 16 South, Range 2 West, S.B.M., lying within the exterior boundary lines of a strip of land 12 feet in width, be, and the same is hereby accepted on the conditions therein expressed;

And the City Clerk of said City is hereby authorized and directed to file the said deed of record in the office of the County Recorder of San Diego County, California,

together with a certified copy of this resolution.

RESOLUTION NO: 72598

BE IT RESOLVED by the Council of the City of San Diego, as follows: That the deed of Albert L. Jenkins and May M. Jenkins, executed in favor of The City of San Diego, bearing date October 14, 1940, conveying to said City an easement and right of way for sewer purposes through, along and across a portion of Lot 26, in Block 92 of City Heights, according to the Amended Map thereof No. 1007, filed for record in the office of the County Recorder of San Diego County, California, be, and the same is hereby accepted on the conditions therein expressed;

And the City Clerk of said City is hereby authorized and directed to file the said deed of record in the office of the County Recorder of San Diego County, California, to-

gether with a certified copy of this resolution.

RESOLUTION NO: 72599

BE IT RESOLVED by the Council of the City of San Diego, as follows: That the deed of Mary Gay Sullivan, executed in favor of The City of San Diego, bearing date October 10, 1940, conveying to said City an easement and right of way for sewer purposes through, along across portions of Lots 40 to 48, both inclusive, in Block 93 in City Heights, according to the Amended Map thereof No. 1007, filed for record in the office of the County Recorder of San Diego County, California, be, and the same is hereby accepted on the conditions therein expressed;

And the City Clerk of said City is hereby authorized and directed to file the said deed of record in the office of the County Recorder of San Diego County, California,

together with a certified copy of this resolution.

RESOLUTION NO. 72600

BE IT RESOLVED by the Council of the City of San Diego, as follows: That the quitclaim deed of the San Diego Securities Company, executed in favor of The City of San Diego, bearing date October 18, 1940, releasing and quitclaiming unto said City an easement and right of way for street purposes through, along and across certain portions of Rosecrans Street closed to public use by Resolution No. 40224 and Resolution No. 41592 of the Common Council of the City of San Diego, California, dated January 10,

1927, and May 9, 1927, respectively, lying contiguous to and adjoining Pueblo Lots 222 and 223 of the Pueblo Lands of San Diego, according to the Map thereof made by James Pascoe in the year 1870, a copy of which map is filed as Miscellaneous Map No. 36 in the office of the County Recorder of San Diego County, California, be, and the same is hereby accepted on the conditions therein expressed; and the lands therein quitclaimed are hereby set aside and dedicated to the public use as and for a public street, and the same are hereby named ROSECRANS STREET:

And the City Clerk of said City is hereby authorized and directed to file the said quitclaim deed of record in the office of the County Recorder of San Diego County, California,

together with a certified copy of this resolution.

RESOLUTION NO. 72601

BE IT RESOLVED by the Council of the City of San Diego, as follows:
That the deed of W. B. Miller and Gertrude C. Miller, Husband and wife, executed in favor of The City of San Diego, bearing date October 22, 1940, granting and conveying to said City an easement for the purpose of a right of way for a public highway and incidents thereto, through, over, along and across a portion of the Southwest Quarter of Pueblo Lot 1107 of the Pueblo Lands of San Diego, according to Map thereof made by James Pascoe in the year 1870, a copy of which map is filed as Miscellaneous Map No. 36, in the Office of the County Recorder of said County of San Diego, as particularly described in said deed, be, and the said deed is hereby accepted; and the lands therein conveyed are hereby set aside and dedicated to the public use as and for a public street in said City, and the same is hereby named CAMINO DEL RIO.

And the City Clerk of said City is hereby authorized and directed to file the said deed of record in the Office of the County Recorder of San Diego County, California, together

with a certified copy of this resolution.

RESOLUTION NO. 72602

BE IT RESOLVED by the Council of the City of San Diego, as follows:

That the deed of Hurlburt, Frank & Slaughter, Inc., executed in favor of The City of San Diego, bearing date October 1, 1940, conveying to said City an easement and right of way for street purposes through, along and across a portion of Lot 3, Block 450 of Old San Diego, according to the Map thereof made by James Pascoe in 1870, be, and the same is hereby accepted on the conditions therein expressed; and the land therein conveyed is hereby set aside and dedicated to the public use as and for a public street, and the same is hereby named SUNSET BOULEVARD;

And the City Clerk of said City is hereby authorized and directed to file the said deed of record in the office of the County Recorder of San Diego County, California,

together with a certified copy of this resolution.

RESOLUTION NO. 72603

BE IT RESOLVED by the Council of the City of San Diego, as follows:
That the City Manager be, and he is hereby authorized and instructed to make and execute on behalf of The City of San Diego that certain form of contract, a copy of which is on file in the office of the City Clerk bearing Document No. 324094, between The City of San Diego, a municipal corporation in the State of California, and The Theatrical Enterprises Corporation, dated the 31st day of October, 1940, for a period of one year, for the concession right and privilege to place not less than 150 nor more than 200 sanitary refuse cans on the premises of the City, all described in said agreement, upon the delivery to the City Manager of a good and sufficient bond in the sum of One Thousand Dollars (\$1,000.00) executed by a bonding company registered with the County Clerk of the County of San Diego, California, commonly known as a faithful performance bond, same to be approved by the City Attorney of The City of San Diego.

Approved as to form by D. L. AULT

RESOLUTION NO. 72604

BE IT RESOLVED by the Council of the City of San Diego, as follows:

That the Purchasing Agent of the City of San Diego be, and he is hereby authorized and directed to advertise for sealed proposals or bids for furnishing the City of San Diego with two 1 1/2-ton 160" wheelbase stake body trucks and one 1/2-ton pickup truck, in accordance with Notice to Bidders, Specifications, Bidding Instructions and Requirements, on file in the office of the City Clerk bearing Document No. 324046.

Approved as to form by H. B. DANIEL

RESOLUTION NO. 72605

BE IT RESOLVED by the Council of the City of San Diego, as follows:
That the bid of the American Concrete & Steel Pipe Co. to furnish the City of San
Diego with 340 linear feet of 48" reinforced concrete pipe for the sum of \$2,292.00 be, and
the same is hereby accepted; and the contract for furnishing same is hereby awarded to said
American Concrete & Steel Pipe Co.

Be it further resolved that the City Manager of the City of San Diego is hereby authorized and instructed to enter into and execute on behalf of the City of San Diego, a contract with said American Concrete & Steel Pipe Co. for furnishing of said concrete pipe pursuant to the Plans and Specifications therefor on file in the office of the City Clerk.

Approved as to form by H. B. DANIEL

To be paid out of 5536 FAA. Not to exceed \$2292.00

CERTIFICATE OF CITY AUDITOR AND COMPTROLLER

I HEREBY CERTIFY that the indebtedness and obligation to be incurred by the contract or agreement authorized by the hereto attached resolution, can be incurred without the violation of any of the provisions of the Charter of The City of San Diego; and I do hereby further certify, in conformity with the requirements of Section 80 of the Charter of The City of San Diego, that sufficient moneys to meet the obligations of said contract are actually in the Treasury, or are anticipated to come into the Treasury, to the credit of the appropriation from which the same are to be drawn, and that the said moneys now actually in the Treasury, together with the moneys anticipated to come into the Treasury, to the credit of said appropriation, are otherwise unencumbered.

Dated Oct. 29, 1940.

J.S.BARBER

Auditor and Comptroller of the City of San Diego, California

RESOLUTION NO. 72606

BE IT RESOLVED by the Council of the City of San Diego, as follows: That the bid of Walter H. Barber for the construction of Flume 19, Dulzura Conduit, for the sum of \$1,758.00 be, and the same is hereby accepted; and the contract for furnishing same is hereby awarded to said Walter H. Barber.

BE IT FURTHER RESOLVED that the City Manager of the City of San Diego is hereby authorized and instructed to enter into and execute on behalf of the City of San Diego, a contract with said Walter H. Barber for furnishing of said construction pursuant to the Plans and Specifications therefor on file in the office of the City Clerk.

Approved as to form by H. B. DANIEL

CERTIFICATE OF CITY AUDITOR AND COMPTROLLER I HEREBY CERTIFY that the indebtedness and obligation to be incurred by the contract or agreement authorized by the hereto attached resolution can be incurred without the violation of any of the provisions of the Charter of The City of San Diego; and I do hereby further certify, in conformity with the requirements of Section 80 of the Charter of The City of San Diego, that sufficient moneys to meet the obligations of said contract are actually in the Treasury, or are anticipated to come into the Treasury, to the credit of the appropriation from which the same are to be drawn, and that the said moneys now actually in the Treasury, together with the moneys anticipated to come into the Treasury, to the credit of said appropriation, are otherwise unencumbered.

Dated Oct. 29, 1940.

J. S. BARBER

Auditor and Comptroller of the City of San Diego, California To be paid out of 5536 FAA - Not to exceed \$1758.00.

RESOLUTION NO. 72607 BE IT RESOLVED by the Council of the City of San Diego, as follows: That a majority of the members of the City Council be, and they are hereby author ized to execute for and on behalf of The City of San Diego that certain right of way agreement for a County highway for the relocation of certain portions of County Road Survey 627 (H.C.20), Mission Gorge Road, across certain lands owned by The City of San Diego, subject to the right of the City to flood any or all of the lands included within said right of way up to elevation 353 U.S.G.S., a copy of which said right of way agreement is on file in the office of the City Clerk bearing Document No. 324095. Approved as to form by JAMES J. BRECKENRIDGE

RESOLUTION NO. 72608 BE IT RESOLVED by the Council of the City of San Diego, as follows: The application of Tony Covina, 3596 University Avenue, for license to conduct public dance at 4693 University Avenue, on premises where intoxicating liquor is sold, is hereby granted, subject to compliance with existing regulations, on the following conditions: First: That there be no loud, blaring, brass instruments used in providing dance music.

Second: That the licensee cooperates and makes arrangements to the end that the cars of his patrons may not be parked in front of residences in the vicinity.

RESOLUTION NO. 72609 BE IT RESOLVED By the Council of The City of San Diego, as follows: That hereafter property owners desiring to initiate special assessment street improvement proceedings under the Improvement Act of 1911 shall, before circulating or obtaining signatures to any petition for presentation to the City Council, secure a form of petition from the City Clerk, which shall contain certain information indicated thereon, which shall be supplied by the City Engineer, together with his recommendation relative to

the proposed improvement. BE IT FURTHER RESOLVED that said petition shall be in the following form: "PETITION FOR THE INITIATION OF STREET

IMPROVEMENTS. The City Engineer furnishes herewith the average cost per square foot of paving surfaces of different types during the period 19___ to 19___. Excavation, subgrade, paving, incidental expense.

	6" Concrete	Streets	•
	6" Asphalt 4" Asphalt 3" Asphalt-3" Rock		
specifica	Because of soil and other conditions, the City tion of for the above project, to be	Engineer recommende done under the	nds a minimum Improvement Act
-	For the guidance of property owners concerned, the probable cost of this project:	the following ro	
	Paving, Excavation, Subgrade and Incidental Over Water Mains	erhead\$	·
	Curb TOTAL ESTIMATED AVERAGE COST PER FRONT FOOT		
	To the Honorable, the Council,	Engineer.	
	San Diego, California. Gentlemen: The undersigned petition as follows: That Street and Street, E		eet, between

BE IT FURTHER RESOLVED that the City Clerk be, and he is hereby directed to procure a sufficient number of printed petitions in the form hereinabove prescribed, and that he cause this resolution to be published at least once in the official newspaper of The City of San Diego.

Approved as to form by H. B. DANIEL

Passed and adopted by the said Council of the said City of San Diego, California, this 29th day of October, 1940, by the following vote, to-wit:

YEAS - Councilmen: Simpson, Weggenman, Housh, Fish, Knox, Flowers and Mayor Benbough

NAYS - Councilmen: None ABSENT-Councilmen: None

(SEAL)

ATTEST: P.J.BENBOUGH

Mayor of the City of San Diego, California FRED W. SICK

City Clerk of the City of San Diego, California By AUGUST M. WADSTROM,

Deputy

I HEREBY CERTIFY that the above and foregoing resolution was passed by the Council of the said City of San Diego, at the time and by the vote, above stated.

(SEAL)

FRED W. SICK City Clerk of the City of San Diego, California By AUGUST M. WADSTROM,

Deputy

RESOLUTION NO. 72610

WHEREAS, pursuant to the request of The City of San Diego the Board of Supervisors of the County of San Diego on the 21st day of October, 1940, passed a resolution, entitled, "In the Matter of a co-operative Agreement between the County of San Diego and the City of San Diego for the oil surfacing of a portion of Lisbon Street in the City of San Diego, wherein and whereby, on condition that The City of San Diego furnish all oil necessary for oil surfacing Lisbon Street, from the easterly line of Imperial Avenue to the easterly city limits of the City of San Diego, the County of San Diego agrees to use its roadbuilding equipment and to supply the necessary labor to improve said street by oil surfacing the same NOW, THEREFORE,

BE IT RESOLVED By the Council of The City of San Diego, as follows: That the offer of the County of San Diego contained in the resolution hereinabove described, be, and the same is hereby accepted.

Presented by F. A. RHODES

Approved as to form by H. B. DANIEL

Passed and adopted by the said Council of the said City of San Diego, California, this 29th day of October, 1940, by the following vote, to-wit:

YEAS - Councilmen: Simpson, Weggenman, Housh, Fish, Knox, Flowers and Mayor Benbough

NAYS - Councilmen: None ABSENT-Councilmen: None

(SEAL)

ATTEST: P.J.BENBOUGH

Mayor of the City of San Diego, California

FRED W. SICK City Clerk of the City of San Diego, California

By AUGUST M. WADSTROM,

Deputy I HEREBY CERTIFY that the above and foregoing resolution was passed by the Council of the said City of San Diego, at the time and by the vote, above stated.

(SEAL)

FRED W. SICK City Clerk of the City of San Diego, California By AUGUST M. WADSTROM,

Deputy

Deputy

RESOLUTION NO. 72611

BE IT RESOLVED by the Council of the City of San Diego, as follows: That the quitclaim deed of the Union Title Insurance and Trust Company, formerly Union Trust Company of San Diego, a corporation, executed in favor of The City of San Diego, bearing date October 26, 1940, quitclaiming to said City an easement and right of way for placement and maintenance of earth material embankment slopes and for the construction, operation and maintenance of drainage structures, through, over, along and across the South 60.00 feet of Lot 556, Talmadge Park, Unit Three, according to the Map thereof No. 1900, filed in the Office of the County Recorder of the County of San Diego, California, be, and the said deed is hereby accepted on the conditions therein expressed;

And the City Clerk of said City is hereby authorized and directed to file the said quitclaim deed of record in the office of the County Recorder of San Diego, California.

RESOLUTION NO. 72612

WHEREAS, it appears to this Council that the business interests of The City of San Diego and the County of San Diego would be very seriously and injuriously affected should the racing dates heretofore accorded to the Del Mar Turf Club by the California State Racing Board be changed; and that it is common knowledge that if racing after Labor Day were imposed upon the Del Mar track the plant would operate at a loss, with the result that this community might be deprived of this important attraction entirely; NOW, THEREFORE, BE IT RESOLVED By the Council of The City of San Diego, as follows:

That the California State Racing Board be, and it is hereby urgently requested not to make any change in the racing dates heretofore accorded the Del Mar Turf Club.

Approved as to form by H.B.DANIEL Passed and adopted by the said Council of the said City of San Diego, California, this 29th day of October, 1940, by the following vote, to-wit:

YEAS - Councilmen: Simpson, Weggenman, Housh, Fish, Knox, Flowers and Mayor Benbough

NAYS - Councilmen: None ABSENT-Councilmen: None

ATTEST: P.J.BENBOUGH

Mayor of the City of San Diego, California

FRED W. SICK

(SEAL)

City Clerk of the City of San Diego, California By AUGUST M. WADSTROM, Deputy

I HEREBY CERTIFY that the above and foregoing resolution was passed by the Council of the said City of San Diego, at the time and by the vote, above stated.

FRED W. SICK (SEAL)

City Clerk of the City of San Diego, California By AUGUST M. WADSTROM,

Deputy I HEREBY CERTIFY that the above and foregoing is a full, true and correct copy of Resolutions Nos: 72554 to 72612 inclusive of the Resolutions of the City of San Diego, California, as passed and adopted by the Council of said City on the 29th day of October, 1940. FRED W. SICK

City Clerk of the City of San Diego, California