# PARK AND RECREATION PROJECTS

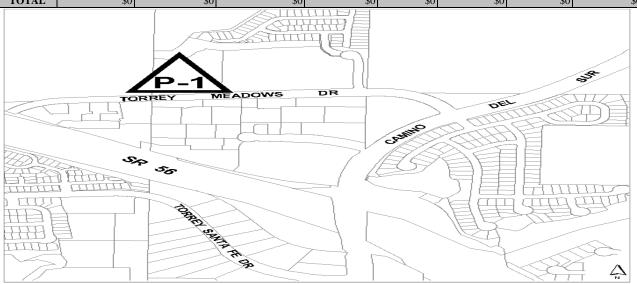
### TITLE: TORREY MEADOWS NEIGHBORHOOD PARK (FORMERLY NEIGHBORHOOD PARK NO. 1 SOUTH)

PROJECT: P-1

DEPARTMENT: PARK AND RECREATION COUNCIL DISTRICT: 1
CIP or JO #: 29-547.0/S-00651 COMMUNITY PLAN: TH

SOURCE	FUNDING:	EXPENDED	CONT APPROP	FY 2013	FY 2014	FY 2015	FY 2016	FY 2017
FBA-TH	\$8,043,527	\$3,596,122		\$4,447,405				
FBA-BMR								
FBA-PHR								
FBA-DMM								
FBA-RP								
DEV. ADV								
DEV/SUBD								
COUNTY								
STATE								
OTHER								
UNIDEN								
TOTAL	\$8,043,527	\$3,596,122	\$0	\$4,447,405	\$0	\$0	\$0	\$0

SOURCE	FY 2018	FY 2019	FY 2020	FY 2021	FY 2022	FY 2023	FY 2024	FY2025- FY2035
FBA-TH	1 1 2016	1.1 2019	11 2020	11 2021	1 1 2022	1.1 2023	11 2024	112033
FBA-BMR								
FBA-PHR								
FBA-DMM								
FBA-RP								
DEV. ADV								
DEV/SUBD								
COUNTY								
STATE								
OTHER								
UNIDEN								
TOTAL	\$0	\$0	\$0	\$0	\$0	\$0	\$0	\$0



### TITLE: TORREY MEADOWS NEIGHBORHOOD PARK (FORMERLY NEIGHBORHOOD PARK NO. 1 SOUTH)

**PROJECT:** P-1 COUNCIL DISTRICT: 1

DEPARTMENT: PARK AND RECREATION
CIP or JO #: 29-547.0/S-00651

COUNCIL DISTRICT: 1
COMMUNITY PLAN: TH

#### DESCRIPTION:

ACQUISITION AND DEVELOPMENT OF A 5.0 USEABLE ACRE NEIGHBORHOOD PARK ADJACENT TO A PROPOSED ELEMENTARY SCHOOL IN THE SOUTHERN PORTION OF TORREY HIGHLANDS. PROJECT INCLUDES TRAILHEAD AND OVERLOOK, AS WELL AS UTILITIES, COMFORT STATION AND HALF-WIDTH STREET IMPROVEMENTS ADJACENT TO THE PROJECT.

#### JUSTIFICATION:

THIS PROJECT IS CONSISTENT WITH THE CITY'S GENERAL PLAN GUIDELINES FOR POPULATION-BASED PARK ACREAGE AND FACILITIES, AND IMPLEMENTS THE TORREY HIGHLANDS SUBAREA PLAN RECOMMENDATIONS.

#### **FUNDING ISSUES:**

SITE ACQUISITION AND PREPARATION IS COMPLETE, AND REIMBURSEMENT HAS BEEN MADE TO DEVELOPER UNDER THE TERMS OF A REIMBURSEMENT AGREEMENT. DEVELOPMENT OF THE PARK WILL MOVE FORWARD AS A CITY PROJECT.

#### NOTES:

### SCHEDULE:

LAND ACQUISITION COMPLETED. DESIGN WILL BE SCHEDULED WHEN FUNDS ARE AVAILABLE. CONSTRUCTION IS SCHEDULED TO BEGIN IN FY 2012 AND 2013. THIS SCHEDULE IS DEPENDENT UPON THE ACTUAL RATE OF DEVELOPMENT WITHIN THE TORREY HIGHLANDS COMMUNITY.

TITLE: TORREY DEL MAR NEIGHBORHOOD PARK

PROJECT: P-2

DEPARTMENT: PARK AND RECREATION

COUNCIL DISTRICT: 1 COMMUNITY PLAN: TH

CIP or JO #: 29-546.0/S-00650

SOURCE	<b>FUNDING:</b>	EXPENDED	CONT APPROP	FY 2013	FY 2014	FY 2015	FY 2016	FY 2017
FBA-TH	\$2,394,744	\$2,394,744						
FBA-BMR								
FBA-PHR								
FBA-DMM								
FBA-RP								
DEV. ADV								
DEV/SUBD								
COUNTY								
STATE								
OTHER								
PDIF-TH	\$2,391,173	\$2,391,173						
TOTAL	\$4,785,917	\$4,785,917	\$0	\$0	\$0	\$0	\$0	\$0

SOURCE	FY 2018	FY 2019	FY 2020	FY 2021	FY 2022	FY 2023	FY 2024	FY2025- FY2035
FBA-TH								
FBA-BMR								
FBA-PHR								
FBA-DMM								
FBA-RP								
DEV. ADV								
DEV/SUBD								
COUNTY								]
STATE								
OTHER								
PDIF-TH								
TOTAL	\$0	\$0	\$0	\$0	\$0	\$0	\$0	\$0



TITLE:	TORREY	DEL	MAR	<b>NEIGHBO</b>	)RHO(	DD PARK

 PROJECT:
 P-2

 DEPARTMENT:
 PARK AND RECREATION
 COUNCIL DISTRICT:
 1

 CIP or JO #:
 29-546.0/S-00650
 COMMUNITY PLAN:
 TH

#### **DESCRIPTION:**

ACQUISITION AND DEVELOPMENT OF A 5.0 USEABLE ACRE NEIGHBORHOOD PARK LOCATED IN THE NORTHERN PORTION OF TORREY HIGHLANDS. THIS PROJECT INCLUDES THE COST OF HALF-WIDTH STREET IMPROVEMENTS AND UTILITIES TO SERVE THE PARK.

#### JUSTIFICATION:

THIS PROJECT IS CONSISTENT WITH THE CITY'S GENERAL PLAN GUIDELINES FOR POPULATION-BASED PARK ACREAGE AND FACILITIES, AND IMPLEMENTS THE TORREY HIGHLANDS SUBAREA PLAN RECOMMENDATIONS.

FUNDING ISSUES:

**NOTES:** 

### SCHEDULE:

PROJECT WAS COMPLETED IN FY2010.

TITLE: COMMUNITY PARK (Black Mountain Ranch)

PROJECT:

		PROJECT:	P-3
DEPARTMENT:	PARK AND RECREATION	COUNCIL DISTRICT:	1
CIP or JO #:	29-427.0/S-00639	COMMUNITY PLAN:	TH

SOURCE	<b>FUNDING:</b>	EXPENDED	CONT APPROP	FY 2013	FY 2014	FY 2015	FY 2016	FY 2017
FBA-TH	\$1,608,784	\$1,258,784					\$350,000	
FBA-BMR	\$17,502,304	\$5,066,304						
FBA-PHR								
FBA-DMM								
FBA-RP								
DEV. ADV	\$282,905	\$282,905						
DEV/SUBD								
COUNTY								
STATE								
DEV ADV 2								
UNIDEN								
TOTAL	\$19,393,993	\$6,607,993	\$0	\$0	\$0	\$0	\$350,000	\$0

								FY2025-
SOURCE	FY 2018	FY 2019	FY 2020	FY 2021	FY 2022	FY 2023	FY 2024	FY2035
FBA-TH								
FBA-BMR								
FBA-PHR								
FBA-DMM								
FBA-RP								
DEV. ADV								
DEV/SUBD								
COUNTY								
STATE								
DEV ADV 2								
UNIDEN								
TOTAL	\$0	\$0	\$0	\$0	\$0	\$0	\$0	\$0
			2		P-3	SS III	\$0	
			OUNTAIN RANCH		BLACK N		RANCHO PE	ÑASQUITOS
	CAMORIS	CA'	RMEL VALLET		MOUNTAIN RD			

#### TITLE: COMMUNITY PARK (Black Mountain Ranch)

PROJECT: P-3
COUNCIL DISTRICT: 1
COMMUNITY PLAN: TH

DEPARTMENT: PARK AND RECREATION CIP or JO #: 29-427.0/S-00639

#### **DESCRIPTION:**

THIS PROJECT PROVIDES FOR THE ACQUISITION, DESIGN AND CONSTRUCTION OF A 30.0 USEABLE ACRE COMMUNITY PARK. PHASE I IMPROVEMENTS ARE COMPLETE, AND INCLUDED ACQUISITION OF THE ENTIRE SITE, AND DEVELOPMENT OF APPROXIMATELY 13 ACRES, INCLUDING ONE LIGHTED AND THREE UNLIGHTED, TURFED, MULTI-PURPOSE SPORTS FIELDS, TWO PARKING AREAS, AND PROVISION OF UTILITIES TO SERVE THE PARK. PHASE II WILL PROVIDE FOR CONSTRUCTION OF THE REMAINING PARK IMPROVEMENTS, INCLUDING THREE SOCCER FIELDS, FOUR BASKETBALL COURTS, TWO COMFORT STATIONS, TWO CHILDREN'S PLAY AREAS, A THIRD PARKING AREA, LIGHTING THE THREE REMAINING MULTI-PURPOSE SPORTS FIELD, AND SECURITY LIGHTING.

#### JUSTIFICATION:

THIS PROJECT IS IN CONFORMANCE WITH THE CITY'S PROGRESS GUIDE AND GENERAL PLAN GUIDELINES FOR POPULATION-BASED PARK ACREAGE, AND IMPLEMENTS THE BLACK MOUNTAIN RANCH SUBAREA PLAN AND TORREY HIGHLANDS SUBAREA PLAN RECOMMENDATIONS.

#### **FUNDING ISSUES:**

LAND IS BEING PROVIDED IN ADVANCE BY BLACK MOUNTAIN RANCH DEVELOPERS. TORREY HIGHLANDS WILL PROVIDE ITS PRORATA SHARE OF THE COST, WITH THE BALANCE COMING FROM BLACK MOUNTAIN RANCH.

THE PRE-FABRICATED RESTROOM FACILITY PLANNED FOR IN PHASE I IS TO BE FUNDED BY THE TORREY HIGHLANDS FBA.

#### NOTES:

*REFERENCE:* BLACK MOUNTAIN RANCH PFFP PROJECT P-1. FOR TIMING OF FUNDING FOR OTHER COMMUNITIES, REFER TO EACH COMMUNITIES PUBLIC FACILITIES FINANCING PLAN.

#### **SCHEDULE:**

DESIGN WAS COMPLETED IN FY 2003. PHASE 1 CONSTRUCTION BEGAN IN FY 2004 AND WAS COMPLETE IN FY 2005. PHASE 2 CONSTRUCTION IS ANTICIPATED IN FY 2016. THIS SCHEDULE IS DEPENDENT ON THE ACTUAL RATE OF DEVELOPMENT IN TORREY HIGHLANDS AND BLACK MOUNTAIN RANCH.

CONTACT: Gus Butt TELEPHONE: (619) 525-8261 EMAIL: DSharpe@sandiego.gov

### TITLE: COMMUNITY PARK-RECREATION BUILDING

PROJECT: P-4

DEPARTMENT: PARK AND RECREATION COUNCIL DISTRICT: 1
CIP or JO #: 29-499.0 COMMUNITY PLAN: TH

SOURCE	<b>FUNDING:</b>	EXPENDED	CONT APPROP	FY 2013	FY 2014	FY 2015	FY 2016	FY 2017
FBA-TH	\$1,684,800							
FBA-BMR	\$7,675,200							
FBA-PHR								
FBA-DMM								
FBA-RP								
DEV. ADV								
DEV/SUBD								
COUNTY								
STATE								
OTHER								
UNIDEN								
TOTAL	\$9,360,000	\$0	\$0	\$0	\$0	\$0	\$0	\$0

IOIAL	φ2,500,000	ΨΟ	ΨΟ	ΨΟ	ΨΟ	ΨΟ	ΨΟ	ΨΟ
								FY2025-
SOURCE	FY 2018	FY 2019	FY 2020	FY 2021	FY 2022	FY 2023	FY 2024	FY2035
FBA-TH FBA-BMR			\$1,684,800					
FBA-PHR								
FBA-DMM								
FBA-RP								
DEV. ADV								
DEV/SUBD								
COUNTY								
STATE								
OTHER								
UNIDEN								
TOTAL	\$0	\$0	\$1,684,800	\$0	\$0	\$0	\$0	\$0
				,		Sport Jan	ed RD	
				\	P-4	L ARLL	į	
	\				<del></del>	7 Paragra		
		BLAC	K MOUNTAIN RANCI	н	(	>'' ,	/	
						í		
	<i>→</i>				∖₽	!		
		>~/		2/1->	호	i		
			Ø.		<u>×</u>			
			TEL VALLE		Ĭ.	RA	NCHO PEÑASQU	JITOS
		Ģ	ARMEL VALLE		BLACK/MOUNTAIN RD			
-	Car	Tem.	_,		공			
	CAMPORT				) -			
			/SS	1	/			$\wedge$

#### COMMUNITY PARK-RECREATION BUILDING TITLE:

PROJECT: P-4

1

TH

DEPARTMENT: PARK AND RECREATION

COUNCIL DISTRICT:

CIP or JO #: 29-499.0

COMMUNITY PLAN:

#### **DESCRIPTION:**

THIS PROJECT PROVIDES FOR THE DESIGN AND CONSTRUCTION OF A 17,000 SQUARE FOOT RECREATION BUILDING TO BE LOCATED AT BLACK MOUNTAIN RANCH COMMUNITY PARK.

### JUSTIFICATION:

THIS PROJECT IS IN CONFORMANCE WITH THE CITY'S GENERAL PLAN GUIDELINES FOR POPULATION-BASED PARK ACREAGE, AND IMPLEMENTS THE BLACK MOUNTAIN RANCH SUBAREA PLAN AND TORREY HIGHLANDS SUBAREA PLAN RECOMMENDATIONS.

#### **FUNDING ISSUES:**

THIS PROJECT WILL PROVIDE FOR TORREY HIGHLANDS' INCREMENTAL SHARE, WITH THE BALANCE COMING FROM BLACK MOUNTAIN RANCH. FOR TIMING OF FUNDING FOR OTHER COMMUNITIES, REFER TO EACH COMMUNITIES PUBLIC FACILITIES FINANCING PLAN.

### NOTES:

REFERENCE: BLACK MOUNTAIN RANCH PFFP PROJECT P-2.

### **SCHEDULE:**

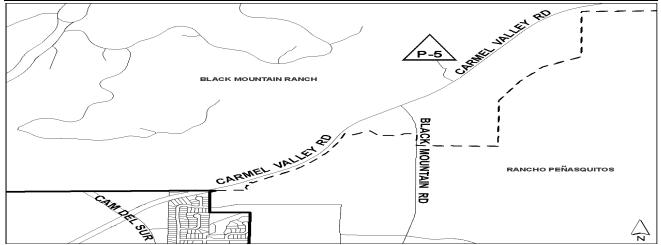
THE SCHEDULE FOR THIS FACILITY IS DEPENDENT UPON THE ACTUAL RATE OF DEVELOPMENT WITHIN BOTH THE TORREY HIGHLANDS AND BLACK MOUNTAIN RANCH COMMUNITIES.

### TITLE: COMMUNITY PARK-SWIMMING POOL

PFOJECT: P-5
DEPARTMENT: PARK AND RECREATION COUNCIL DISTRICT: 1
CIP or JO #: 29-429.0 COMMUNITY PLAN: TH

SOURCE	<b>FUNDING:</b>	EXPENDED	CONT APPROP	FY 2013	FY 2014	FY 2015	FY 2016	FY 2017
FBA-TH	\$1,177,470							
FBA-BMR	\$2,448,390							
FBA-PHR	\$2,348,710							
FBA-DMM	\$255,430							
FBA-RP								
DEV. ADV								
DEV/SUBD								
COUNTY								
STATE								
OTHER								
UNIDEN								
TOTAL	\$6,230,000	\$0	\$0	\$0	\$0	\$0	\$0	\$0

SOURCE	EV 2019	EV 2010	EV 2020	FY 2021	EV 2022	EV 2022	FY 2024	FY2025-
SOURCE	FY 2018	FY 2019	FY 2020	-	FY 2022	FY 2023	F Y 2024	FY2035
FBA-TH			\$1,177,470					
FBA-BMR								
FBA-PHR								
FBA-DMM								
FBA-RP								
DEV. ADV								
DEV/SUBD								
COUNTY								
STATE								
OTHER								
UNIDEN								
TOTAL	\$0	\$0	\$1,177,470	\$0	\$0	\$0	\$0	\$0



#### TITLE: COMMUNITY PARK-SWIMMING POOL

PROJECT: P-5

1

DEPARTMENT: PARK AND RECREATION

COUNCIL DISTRICT:

CIP or JO #: 29-429.0

COMMUNITY PLAN: TH

#### **DESCRIPTION:**

DESIGN AND CONSTRUCTION OF A COMMUNITY SWIMMING POOL AND RELATED FACILITIES TO SERVE THE COMMUNITIES OF THE FORMER NORTH CITY FUTURE URBANIZING AREA (NCFUA). THE POOL IS PLANNED TO BE LOCATED IN THE BLACK MOUNTAIN RANCH COMMUNITY PARK.

#### JUSTIFICATION:

IN ACCORDANCE WITH THE CITY OF SAN DIEGO'S GENERAL PLAN, THIS PROJECT WILL SATISFY POPULATION-BASED PARK GUIDELINES TO SERVE UP TO 50,000 PEOPLE WITHIN A RADIUS OF APPROXIMATELY 6 MILES. THIS PROJECT WILL PROVIDE FOR TORREY HIGHLANDS' INCREMENTAL SHARE OF THE FUNDING OF THIS FACILITY WITH THE BALANCE COMING FROM PACIFIC HIGHLANDS RANCH, BLACK MOUNTAIN RANCH, AND DEL MAR MESA.

#### FUNDING ISSUES:

### NOTES:

REFERENCE: DEL MAR MESA PFFP PROJECT 43-20, BLACK MOUNTAIN RANCH PFFP PROJECT P-3, PACIFIC HIGHLANDS RANCH PFFP PROJECT P-3.3. FOR TIMING OF FUNDING FOR OTHER COMMUNITIES, REFER TO EACH COMMUNITIES PUBLIC FACILITIES FINANCING PLAN.

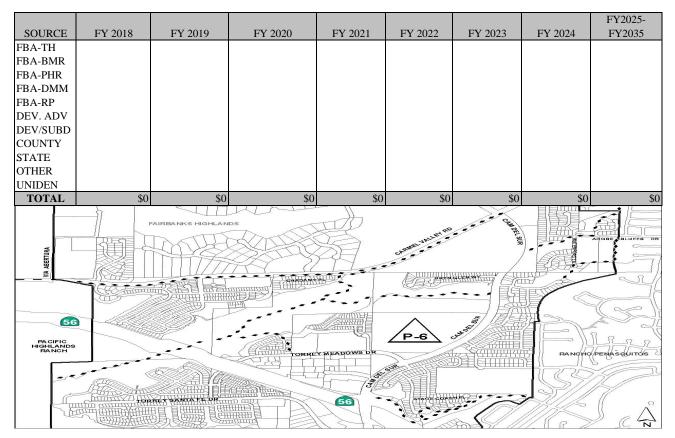
#### **SCHEDULE:**

THE SCHEDULE FOR THIS FACILITY IS DEPENDENT UPON THE ACTUAL RATE OF DEVELOPMENT WITHIN THE TORREY HIGHLANDS (TH), BLACK MOUNTAIN RANCH (BMR), PACIFIC HIGHLANDS RANCH (PHR), AND DEL MAR MESA (DMM) COMMUNITIES.

### TITLE: TORREY HIGHLANDS TRAIL SYSTEM

PROJECT:P-6DEPARTMENT:PARK AND RECREATIONCOUNCIL DISTRICT:1CIP or JO #:29-429.0COMMUNITY PLAN:TH

SOURCE	<b>FUNDING:</b>	EXPENDED	CONT APPROP	FY 2013	FY 2014	FY 2015	FY 2016	FY 2017
FBA-TH	\$1,268,556	\$600,722	\$469,278	\$198,556				
FBA-BMR								
FBA-PHR								
FBA-DMM								
FBA-RP								
DEV. ADV								
DEV/SUBD								
COUNTY								
STATE								
OTHER								
UNIDEN								
TOTAL	\$1,268,556	\$600,722	\$469,278	\$198,556	\$0	\$0	\$0	\$0



#### TITLE: TORREY HIGHLANDS TRAIL SYSTEM

**PROJECT:** P-6 COUNCIL DISTRICT: 1

DEPARTMENT: PARK AND RECREATION
CIP or JO #: 29-429.0

COMMUNITY PLAN: TH

#### **DESCRIPTION:**

DESIGN AND CONSTRUCTION OF APPROXIMATLEY 35,000 LINEAL FEET (6.5 MILES) OF BICYCLE, HIKING AND EQUESTRIAN TRAILS TO BE LOCATED THROUGHOUT THE COMMUNITY IN ACCORDANCE WITH THE TORREY HIGHLANDS SUBAREA PLAN. THE SYSTEM WILL CONSIST OF A NETWORK OF PAVED (8,000 L.F.) IMPROVED MULTI-USE (13,000 L.F.) AND UNPAVED (14,000 L.F.) TRAILS, TOGETHER WITH A FOOTBRIDGE IN THE BOTTOM OF MCGONIGLE CANYON.

#### JUSTIFICATION:

THE SYSTEM OF TRAILS HAS BEEN INCORPORATED AS A CRITICAL COMPONENT OF THE TORREY HIGHLANDS SUBAREA PLAN.

#### FUNDING ISSUES:

#### NOTES:

THE TRAILS SYSTEM WILL PROVIDE ACCESS INTO THE MULTIPLE SPECIES CONSERVATION PRESERVE AREA OF MCGONIGLE CANYON, WILL PROVIDE PATHWAYS ALONG THE CAMINO DEL SUR AND CARMEL VALLEY ROAD ALIGNMENTS, AND WILL PROVIDE ACCESS INTO THE RANCHO PEÑASQUITOS COMMUNITY.

### SCHEDULE:

FUNDING HAS BEEN PHASED TO COINCIDE WITH THE ACQUISITION AND DEVELOPMENT OF THE RIGHT-OF-WAY AND OPEN SPACE PARCELS IN WHICH THE TRAILS WILL BE LOCATED. COMPLETION OF THIS PROJECT WILL BE CONCURRENT WITH DEVELOPMENT BUILD-OUT.

(This page is intentionally left blank.)