

# Downtown San Diego Public Open Space Implementation Plan

## PROJECT SCOPE + SCHEDULE

PART 1 / Outreach | Analysis + Synthesis October - March

PART 2 / Vision and Plan Development May – October

PART 3 / Strategic Implementation Program August – November

PART 4 / Final Document + Public Approval November-January

# PART 1 / Outreach | Analysis + Synthesis what we heard

## Demonstrate VALUE city wide

the plan must demonstrate its significance for all of San Diego and reinforce Downtown's place as the heart of the City.

## Everyone wants to COLLABORATE

capitalize on the strong consensus of stakeholder agencies to collaborate

## STREETS are the untapped resource

because more than just providing destination parks – downtown livability is about moving joyously through the entire public realm – and converting traffic and parking space to park space is the key

## PART 1 / key findings VISION + SYSTEM

Acreage Deficit Exists + Compels Equivalencies

Joint use, partnerships, "out of the box" thinking

Residential Development Is Still Evolving

Design requires thoughtful flexibility

More Linkages and Connections

Link neighborhoods within downtown and beyond

# PART 1 / key findings FRAMEWORK

Overlapping O+M Responsibilities

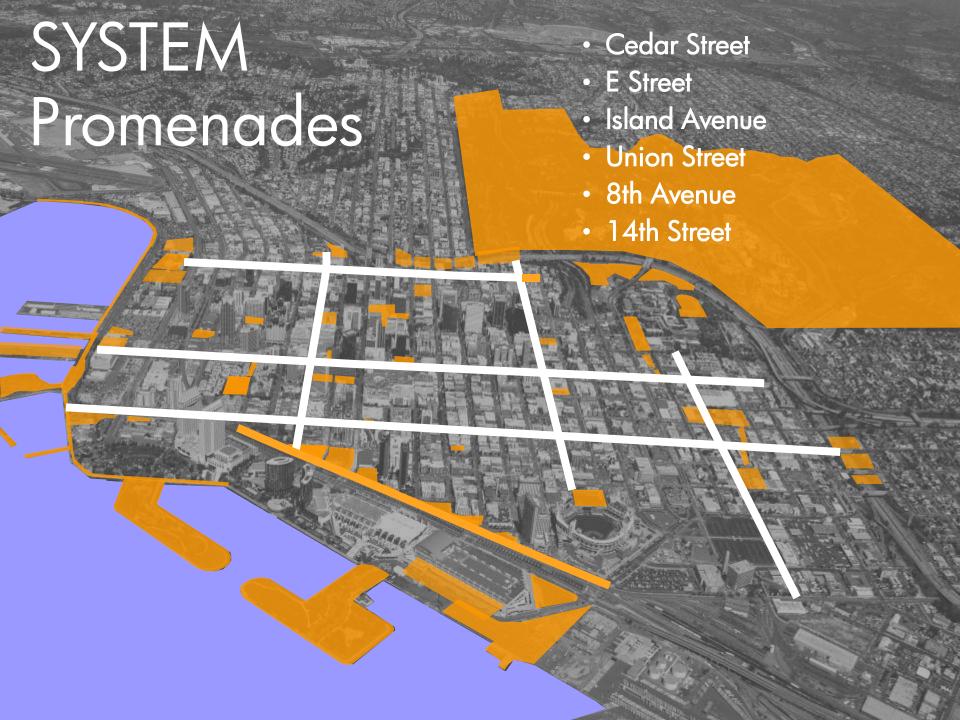
No forum for communication and coordination

Funding Gap

Look for new revenue opportunities

Financial and Governance Instability

Poses new and evolving challenges



## SYSTEM

#### Facilities Use | Program

Proposed Open Space System

-		Acreson	Multi-purpose	Multi-purpose	Dog parks/dog	Playgrounds/t	Jogging paths/	Picnic areas	Outdoor seati	Swimming poo	Community/re	Community ga	Historic/cultur	Historic/cultur	Access to natu	Outdoor amph	Basketball/spo	Soccer fields/a	Youth/teen ce	Skateboard pa	Baseball/softb	Fishing piers	Concessions/f	Interactive for	Restrooms
	Proposed (Spatial Allocation)																								
1	East Village Green	4.1	•		•			•				G			- 20	E	3						C		R
2	Post Office Square	1.4										G		Н		E									R
3	St. Joseph's Park	1.4	•		•	•		•				G		H		E	. 0						C	•	R
5	North Central Square	0.7						•	•			G		H		E	20		Į						R
6	Civic Square	1.4	•				jj.		•			G		I		E	i.						C		R
7	13th Faults 1	0.6	•					•																	
8	13th Faults 2	0.4	•					•									2 6						C		R
9	East Village Linear Park 1	0.4	•				•		•					H											
10	East Village Linear Park 2	0.5	•				•	•	•					H											
11 thru 15	Freeway Lids - Cortez	6.6	•		· ·		•				9				- 6	- 33	· ·		9 9	9		- 5			
16 thru 18	Freeway Lids - East Village	2.1	•		•		•			= 33						- 00	•					- "	2=1		R
	Union Street Promenade		•		•		•	•						Н									C	•	
12	8th Avenue Promenade		•		•		•	•						Н	- 0	100	100						C	•	
	14th Street Promenade		•		•		•	•						н									C		
0	Cedar Street Promenade		•		•		•	•						Н	Α		95						C	•	
	C Street Promenade				•			•						н		- 12	2					_	C	•	
	Island Avenue Promenade		•		•			•						Н		= 18						- 8	C	•	
	Little Italy Gardens											G		H											
3.5	6th Ave. Pre-Lid						•							Н	Α	- 10									
	Other Proposed	40																							
3	North Embarcadero Esplanade		•				•	•	•				0 3	Н	Α	E	8				- 8	0	C	45	R
8	County Admin Ctr. Waterfront	8.8	•		9		•	•						Н	Α	E	00					100		•	R
32	Convention Center Expansion Park												X 5		20	733	() ()			5 8			S (5)		
	Navy Broadway Park														Α										

Recreation Facilities
"Strong need"

open space - Paved

fitness trails

open space - Lawn

Should be considered"

ols/aquatic centers ecreation centers iral areas/Waterfront acces

al centers al features itheater/Event space

thletic fields

sall fields

orts courts

intains/water

#### Use | Program

- Multi-purpose Lawn
- Multi-purpose Paved
- Dog park
- Playarea/tot lot
- Jog/exercise
- Picnic area
- Seating
- **G** Community garden
- H Historic/cultural feature

- Concessions in park
- Interactive fountain/water



## St. Joseph's Park Cortez Hill

Residential neighborhood
Adjacent to 3rd Avenue Green Street
Across from St. Joseph's Church
Full block
Over structured parking
Significant grade change across site





## St. Joseph's Park Park Character



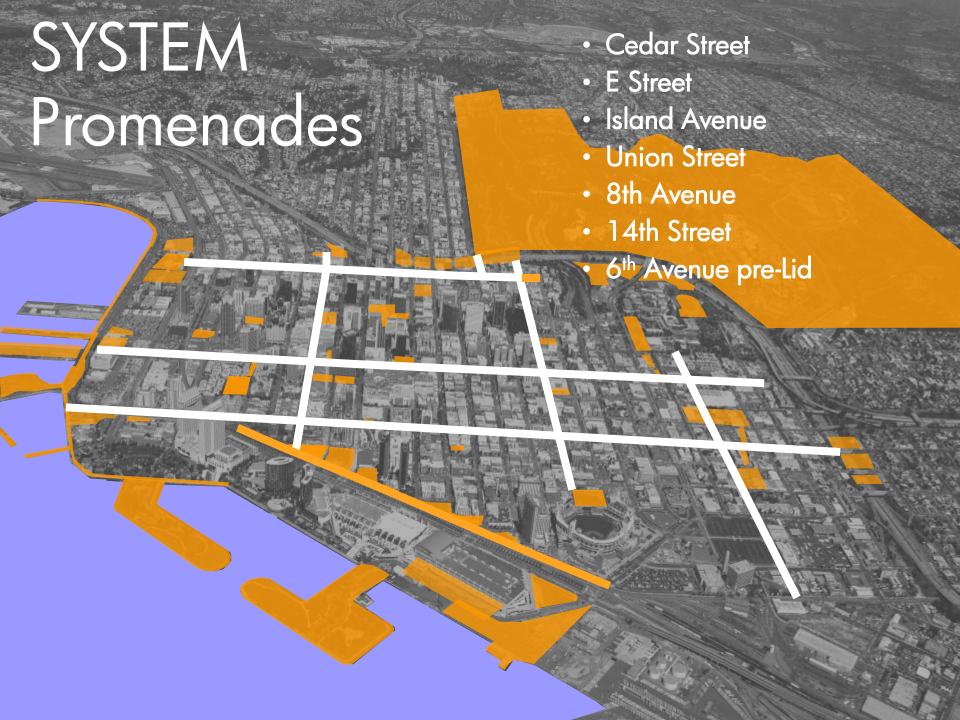


Balboa Park, SD



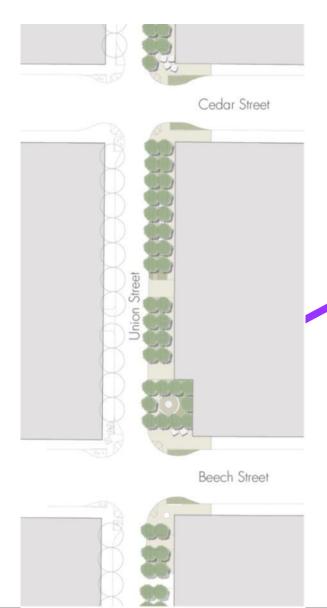
S Street Dog Park, Washington DC





#### Union Street Promenade

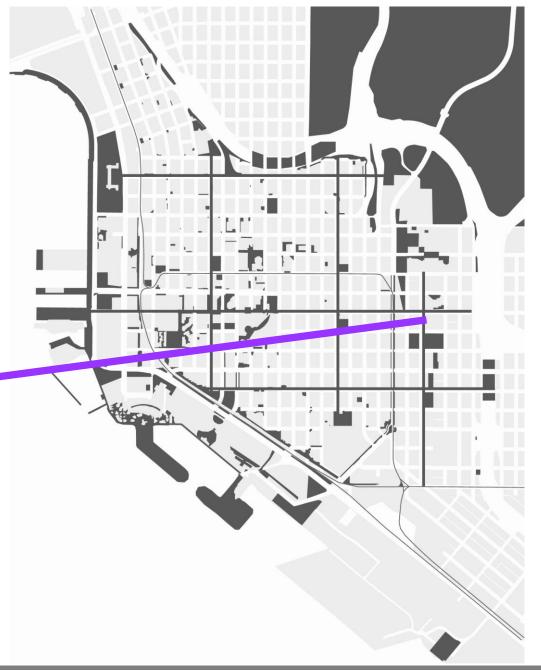
Columbia/ Civic Core



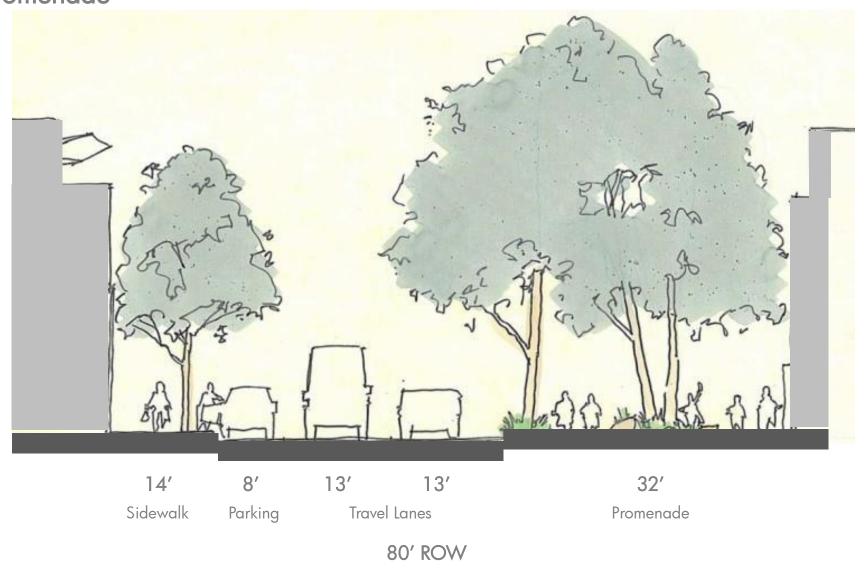


## 14th Street Promenade East Village

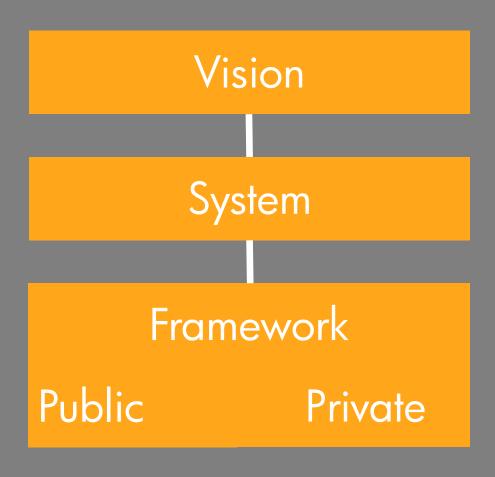


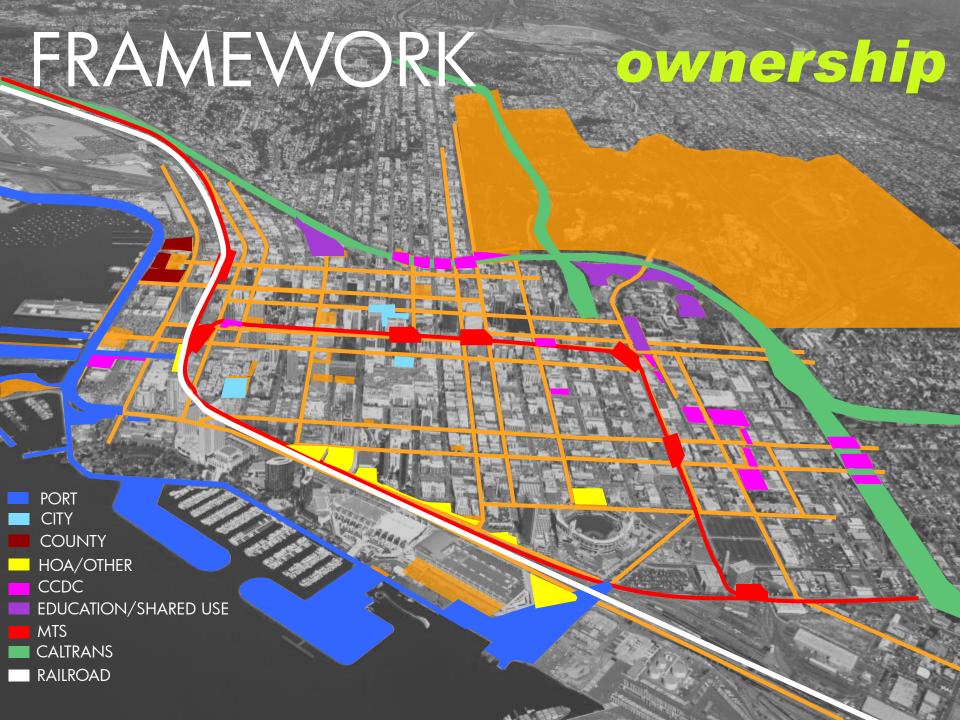


#### 14<sup>th</sup> Street Promenade



#### Downtown Public Open Space Implementation





# FRAMEWORK maintenance base and enhanced

Little Italy M A D

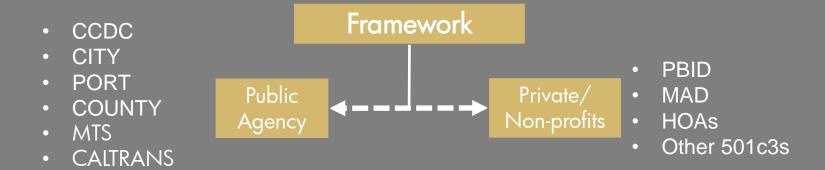
City Park & Recreation
City Streets and Stormwater

- Federal
- State / CalTrans
- County
- Schools
- MTS / Railroad
- HOA's

טטע Clean and Safe Program

Port of San Diego

#### Downtown Public Open Space Framework



Coordination within and between public and non-profit entities is critical for open space implementation and O & M

How formal do these relationships need to be?

What are the first steps to improving relationships and process?

**SCHOOLS** 

## **Downtown Public Open Space**Current Problems to Solve related to Framework

- Inequities in maintenance
- Redundancy of efforts
- Lack of coordinated oversight of Downtown Open Space O + M, programming
- Parallel efforts by various agencies on implementation
- Different levels of contribution from various Downtown Districts
- Better coordinated design/ health/ safety review and permitting process between Agencies and City.
- Funding gaps

#### Downtown Public Open Space

#### **Revenue Sources**

REVENUE SOURCE	CAPITAL	OPERATING
General Fund		
Community Facilities District		
Assessments / PBID		
Assessments/ TOT+TMD		
Public / Private Development		
FAR bonus		
Real Estate Proceeds / DIF		
Grants		
Concessions		
Events		
Fees & Permits / Parking District		
Corporate Sponsorship		
Philanthropy		

#### Framework Alternative Overseeing Entities

- City
- CCDC
- Port
- County
- etc.

Vision and Stewardship of Downtown Public Open Space

All Existing
Plans for
Open Space

Other Open Space Opportunities

- Districts
- Private
- etc.

#### Public Corporation

Created legislatively: such as JPA, Public Benefit Corporation, etc. Non-Profit Foundation

Created independently: such as Parks Conservancy, etc.

Board of Trustees (public and private representation)

Oversight, accountability

Management

Service Delivery

#### Downtown Public Open Space

#### **Implementation Process**

Vision and Ideas

**Planning** 

Financing and Acquisition

Design

**Public Input and Outreach** 

Review, Approvals and Permitting

Construction

**Operations and Management** 

Maintenance

**Programming** 

Security

Revenue Capture and Reinvestment

CCDC MTS
CITY CALTRANS
PORT SDUSD
COUNTY COUNTY
STATE MADs
FEDERAL

PBID MTS
LIA CALTRANS
CITY HOAS
PORT SDUSD
STATE COUNTY
FEDERAL

#### **POSIP Next steps:**

- Refine Framework :
  - Preliminary order of magnitude cost models for park construction
  - Refined management and governance plan based on input
  - Operations, management and maintenance cost modeling
  - Funding strategies
- Review with Stakeholders
  - Executive Project Working Group
  - Technical Working Groups
  - Open House
- Prepare Strategic implementation program summary report

## Thank you