

THE CITY OF SAN DIEGO

REPORT TO THE PLANNING COMMISSION

DATE ISSUED:	May 24, 2012	REPORT NO. PC-12-060
ATTENTION:	Planning Commission, Agenda	of May 31, 2012
SUBJECT:	SANTA MONICA PROJECT - P PROCESS THREE.	ROJECT NO. 260180;
OWNER/ APPLICANT:	Santa Monica Avenue LLC/ CG A	Alan Development, LLC (Attachment 11)

SUMMARY

<u>Issue</u>: Should the Planning Commission uphold the Hearing Officer's decision to approve the Santa Monica Avenue project, within the Ocean Beach Community Planning Area?

Staff Recommendation:

- 1. **DENY** the appeal;
- 2. APPROVE Coastal Development Permit No. 917658 (Lots 45-48);
- 3. APPROVE Coastal Development Permit No. 917659 and Variance No. 917693 (Lot 45);
- 4. APPROVE Coastal Development Permit No. 917660 and Variance No. 917694 (Lot 46);
- 5. APPROVE Coastal Development Permit No. 917661 and Variance No. 917695 (Lot47);
- 6. APPROVE Coastal Development Permit No. 917662 and Variance No. 917696 (Lot 48).

<u>Community Planning Group Recommendation</u>: The Ocean Beach Community Planning Committee considered the project and voted 9-0-1 to recommend approval of the project with conditions at their meeting of March 7, 2012.

<u>Environmental Review</u>: This project is exempt from the California Environmental Quality Act pursuant to Section 15301(1) (Existing Facilities) and Section 15303 (New Construction) of the State CEQA Guidelines. This project was determined to be categorically exempt from the California Environmental Quality Act on March 9, 2012 and the opportunity to appeal that determination ended March 23, 2012 (Attachment 9). This project is not pending an appeal of the environmental determination.

Fiscal Impact Statement: None with this action. All costs associated with the processing of this project are paid from a deposit account maintained by the applicant.



Code Enforcement Impact: None with this action.

<u>Housing Impact Statement</u>: None with this action. Four (4) new single-family housing units will be added to the Ocean Beach community in place of an existing day care facility.

BACKGROUND

The 13,968-square-foot (0.32 acre) project site is located at 4689 Santa Monica Avenue, at the southeast corner of the intersection of Ebers Street and Santa Monica Avenue (Attachment 1). The property lies within the RM-1-1 Zone, the Coastal Overlay (non-appealable), Coastal Height Limit, Airport Influence Area, Airport Approach, Ocean Beach Cottage Emerging Historical District, within the Ocean Beach Precise Plan area. The property is zoned RM-1-1 (Residential--Multiple Unit), a zone intended to allow for multiple dwelling unit development at varying densities by consolidating common development regulations, accommodating specific dwelling types and responding to locational issues regarding adjacent land uses.

The property is comprised of 4 legal lots which were created by Map No. 279 on May 28, 1887, and each lot is previously conforming to the current RM-1-1 base zone minimum standards for lot size and lot width. The Ocean Beach Precise Plan designates the site for Low-Medium density multi-family residential land use, with a density of 8-14 dwelling unit per acre (Attachment 3). The property is currently developed with an existing structure built in 1941 which was previously used as a daycare center. Surrounding development includes a mix of single-family homes, multi-family housing, educational and recreational land use; the Ocean Beach Recreation Center facility lie across Ebers Street to the west (Attachment 2).

In accordance with San Diego Municipal Code (SDMC) Section 126.0702, a Process 3 Coastal Development Permit is required for development in the Coastal Overlay zone for demolition of existing structures and new construction. Additionally, the project requires approval of variances to the RM-1-1 zone per SDMC Section 126.0805 to allow the new garages to observe a zero foot side-yard setback where 3'-0" is required, and for the new structure on Lot No. 48 to observe a 5'-0" street yard setback where 10'-0" is required. The proposed project requires a public hearing in accordance with Process Three (Hearing Officer as decision maker). The decision of the Hearing Officer is appealable to the Planning Commission. The proposed development is being processed under one project application (PTS 260180), however, in order for future implementation of the new development approved for each parcel, a separate coastal development permit has been prepared for each of the four (4) individual lots (Lots 45, 46, 47 and 48).

On July 5, 2006, the Hearing Officer approved the Santa Monica LLC Project (PTS No. 85366), which proposed a very similar project design and allowed setback variances identical to those being proposed under this current application (Attachment 12). The coastal development permits and associated variances for the Santa Monica LLC Project expired July 5, 2009.

On March 28, 2012, the Hearing Officer approved the Santa Monica Project including the associated coastal development permits and variances to allow demolition of an existing daycare center and construction of four new single-family homes. On April 10, 2012 four (4) appeals of the Hearing Officer's decision were filed with the Development Services Department.

DISCUSSION

The project application includes five (5) separate but inter-related jobs located on one premises consisting of four (4) individual parcels (Lots 45, 46, 47 and 48), with associated entitlements as follows:

- 1. <u>Lots 45-48</u>: Coastal Development Permit No. 917658 allows demolition of the existing structure (previously used as a daycare center).
- 2. <u>Lot No. 45</u>: Coastal Development Permit No. 917659 and Variance 917693 allows construction of a new 2,196 square foot single family residence with detached, 2-car garage (400 square feet) and a variance to the RM-1-1 zone to allow the new garage to observe a zero foot side-yard setback where 3'-0" is required.
- 3. <u>Lot No. 46</u>: Coastal Development Permit No. 917660 and Variance 917694 allows construction of a new 2,196 square foot single family residence with detached, 2-car garage (400 square feet) and a variance to the RM-1-1 zone to allow the new garage to observe a zero foot side-yard setback where 3'-0" is required.
- 4. <u>Lot No. 47</u>: Coastal Development Permit No. 917661 and Variance 917695 allows construction of a new 2,196 square foot single family residence with detached, 2-car garage (400 square feet) and a variance to the RM-1-1 zone to allow the new garage to observe a zero foot side-yard setback where 3'-0" is required.
- 5. <u>Lot No. 48</u>: Coastal Development Permit No. 917662 and Variance 917696 allows construction of a new 2,196 square foot single family residence with detached, 2-car garage (400 square feet) and a variance to the RM-1-1 zone to allow the new garage to observe a zero foot side-yard setback where 3'-0" is required, and allow the residential structure to observe a 5'-0" street yard setback on Ebers Street where 10'-0" is required.

Project Description:

The project is requesting five (5) coastal development permits to allow demolition of the existing structure on site (previously used as a daycare center) and construction of four (4) new single family residences. To be located on each of the four (4) existing lots, the proposed 2,196-square-foot two-storey homes will have detached 2-car garages (400 square feet each). The project proposes variances to the RM-1-1 zone to allow the new garages to observe a zero foot side-yard setback where 3'-0" is required, and for the new home on Lot No. 48 to observe a 5'-0" street yard setback where 10'-0" is required. Vehicular access to the site will be provided via the existing alley at the rear of the property which fronts Ebers Street, and will lead to individual garages providing the two (2) off-street parking spaces required for each development by the SDMC Parking Regulations. Each property will utilize cedar fencing 6-feet in height along the rear and side property lines, tapering to 3-feet in height within the front yard setback area. Besides the setback variances described below, the project meets all other development regulations.

Santa Monica Avenue along the site frontage and the alley along the rear of the property both

slope uphill to the east from Ebers Street. The site has been previously graded and is relatively flat with an approximate elevation of 66 mean see level (MSL). Fill soil is currently being supported via a 5-foot high retaining wall along the Ebers Street frontage and at the southwest corner of the property where the alley meets Ebers Street (Attachment 17). The alley along the rear of the property slopes gently uphill from Ebers Street, starting at 58 feet MSL (mean sea level) and climbs east gradually to an elevation of approximately 66.2 feet MSL. To facilitate access to the proposed garages at the alley, existing fill materials will be removed and approximately 1,226 cubic yards of soil will be exported. The site will be graded so each lot will step down westerly towards Ebers Street, resulting in Lot $48 = 61.0^{\circ}$ MSL, Lot $47 = 61.6^{\circ}$ MSL, Lot $46 = 63.8^{\circ}$ MSL and Lot $45 = 65.9^{\circ}$ MSL (Attachment 9).

Community Plan Analysis:

The Ocean Beach Precise Plan (OBPP) and Local Coastal Program (LCP) designates the site and surrounding area to the north, south and east as Low-Medium density multi-family residential land use, with a density of 8-14 dwelling unit per acre. The project is consistent with this residential use designation. By providing a 2 car garage for each residence the project will support the OBPP/LCP goal of providing adequate on-site parking. The project is located approximately 4 blocks from the Pacific Ocean and is not identified in the OBPP/LCP as a provider of physical or visual coastal access. As proposed the project will be consistent with the bulk and scale of the surrounding neighborhood. The proposed development project complies with the policies in effect for the project site per the Ocean Beach Precise Plan and Local Coastal Program and all other City regulations (as allowed through the variance process), policies, guidelines, design standards and adopted land use plans applicable to this site.

Project-Related Issues:

<u>Variance Requests</u>: The project requests a variance on each property to allow the proposed garages to observe a zero foot side-yard setback where 3'-0" is required by the RM-1-1 zone; additionally, Lot No. 48 is requesting a second variance to allow the new structure to observe a 5'-0" street yard setback where 10'-0" is required. The existing condition of having a narrow lot width challenges the properties to redevelop each lot to meet standard 3'-0" setbacks while also providing a 2 car garage as required by the RM-1-1 zone for off-street parking, and for Lot 48 to also provide a 10' building street yard side setback. The site is comprised of 4 legal lots, each substandard in width and lot size due their subdivision in 1887, prior to current zoning standards. At 24.95 feet wide each, Lots 45, 46 and 47 are approximately half the width of the current 50 foot minimum width requirement of the RM-1-1 zone; and as a corner lot, Lot 48's existing width of 24.95 feet is less than half the width of the current 55-foot minimum width requirement for corner lots in the RM-1-1 zone.

A typical 2 car garage is approximately 20 feet in width (parking spaces within a garage need to be 9'-6" wide due to the adjacent walls), which leaves 5'-0" of unencumbered lot width remaining. The 5 feet of width remaining could potentially provide setbacks between 2 and 3 feet on each side of the garage structure, but under any variety of design options, the existing circumstance of having a narrow 24.95 foot lot width compromises the project's ability to fully meet the required 3 foot setback on each side on the garage. Additionally, such a situation would leave little space for pedestrian access from the front of the lot to the alley/garage area. The

project is requesting to shift the garage over to observe a zero foot setback, and use the full 5 feet remaining to accommodate a pathway. The residences will otherwise meet the minimum setbacks, except the home on Lot No. 48, which for this same reasoning is requesting to observe a 5'-0" setback instead of the 10'-0" typically required for a street-yard. Existing residential structures on property immediately to the south (1917 Ebers Street), and property to the north (2076 Ebers Street), both observe reduced street-side setbacks where 10 feet is required, so the proposed street yard variance for Lot 48 will be in line with the existing development pattern along this portion of Ebers Street. Staff reviewed the variance requests carefully and has determined that the variance requests are reasonable considering the site constraints, are the minimum variances necessary to accommodate reasonable use of the land (a home with on-site parking and pedestrian access), and will not result in adverse impacts to the neighborhood. The zero foot setbacks of the one story garages will not be visible to the general public as they occur only at the garages in the rear portion of the lots at the alley (Attachment 5).

Community Planning Group Recommendation:

At their meeting of March 7, 2012, the Ocean Beach Community Planning Committee (OBPC) considered the project and voted 9-0-1 to recommend approval of the project with conditions. The OBPC supported all the variance requests except the variance proposed on Lot 45 to allow the garage to observe a zero side yard setback. In this case, the OBPC expressed concerns about potential impacts to the easterly property owner, and supported a zero foot side yard variance with the condition that the garage location on Lot 45 would be shifted 5'-0" west, so that the westerly garage wall would observe a zero foot setback on the opposite side of the parcel, along the property line adjacent to the garage on Lot 46. The OBPC also suggested greater setbacks along the Santa Monica Avenue street frontage. Subsequent to the meeting of March 7, 2012, the applicant's engineer reviewed the possibility of fulfilling the OBPC's recommendation to flip the garage location on Lot 45. The project engineer reported that the uphill slope of the alley's topography in this location precludes accommodating vehicular access into side by side garage door openings at the same elevation; therefore, the project has not incorporated the recommendation. However, in an effort to balance the overall building setbacks for the new development, the project plans were revised to increase setbacks in other areas where feasible. An additional 3 feet of front yard setback area has been provided on Lot 46 and Lot 48 resulting in these two homes stepping back a distance of 23-feet, and homes on Lot 45 and 47 have been increased to observe a 20'-0" setback, where a 15'/20' off-setting front yard setback is allowed through the RM-1-1 zone (Attachment 5).

Appeal of Hearing Officer Decision:

On March 28, 2012, the Hearing Officer approved the project after hearing public testimony. As a condition of approval, the Hearing Officer required that the proposed garage roof overhang be modified so as not to extend beyond the property line and the plans have been revised to implement this condition (Attachment 15). To address concerns expressed during public testimony regarding the architectural design of the Ebers Street façade of the proposed home on Lot 48, the applicant volunteered during the hearing to increase the extent of architectural detailing (siding and rock facing) along the Ebers Street building elevation (Attachment 16). Appeals of the Hearing Officer's decision were filed with the Development Services Department on April 10, 2012 (Attachment 14). Issues cited in the appeals generally concern public noticing of the project, legal lot status of the property, project ownership disclosure and granting of the

variance requests. Following is a summary of appeal issues and staff responses:

<u>Issue – Public Notice</u>: SDMC Section 112.0301 requires public notice before a decision is made on an application for a permit, map, or other matter acted upon in accordance with Process Three. Public notice is provided at various stages of the project processing in the form of a mailed Notice of Application, a posted public notice at the project site, a mailed Notice of Public Hearing and a published public notice in at least one newspaper of general daily circulation within the City. SDMC Section 112.0302(b) identifies persons entitled to notice, including the applicant, the officially recognized community planning group, tenants located on the project site, and tenants and property owners within 300 feet of the boundary of the project site. Additionally, SDMC Section 112.0310 requires that a Notice of Right to Appeal Environmental Determination be posted at the City of San Diego, Development Services Department, when a project has been determined to be exempt from the Environmental Quality Act (CEQA). The project has been properly noticed and all persons entitled to notice were provided public notice. All appellants own property within 300 feet of the project site and are on the project public notice mailing list (Attachment 18).

<u>Issue - Legal Lot Status</u>: The project is comprised of four (4) legal lots which were created by Map No. 279 on May 28, 1887, and each lot is previously conforming to the current RM-1-1 base zone minimum standards for lot size and lot width. Prior to the OBPC vote on the project March 7, 2012, the Chair requested clarification regarding the legal lot status of the project site as current San Diego County Assessor records were indicating four assessor parcel numbers (APNs) where previously there had been one APN assigned to the property. City mapping staff reviewed the County information and the grant deed for the properties, and confirmed that the project site is comprised of four individual legal lots. Staff further clarified that regardless of how the County decides to assign APNs for property tax purposes, a property's grant deed determines legal lot status.

<u>Issue – Project Ownership Disclosure</u>: A requirement of the project application is to disclose project ownership interests by filing an Ownership Disclosure Statement. The project's Ownership Disclosure Statement identifies the property owner as Santa Monica Avenue LLC and the applicant as CG Alan Development, LLC. The Ownership Disclosure Statement was filed with the application and was included as Attachment 11 of the Report to the Hearing Officer dated March 28, 2012 (Attachment 11). The draft permits and resolution also identify the project property owner and the permittee (Attachments 7, 8).

<u>Issue – Variance Requests</u>: As discussed previously, the project is requesting a variance on each property to allow the proposed garages to observe a zero foot side-yard setback where 3'-0" is required by the RM-1-1 zone. Additionally, Lot No. 48 is requesting a second variance to allow the new structure on to observe a 5'-0" street yard setback where 10'-0" is required. Staff supports the variance requests and believes they are reasonable considering the existing lot width constraints, are the minimum variances necessary to accommodate reasonable use of the land and they will not result in adverse impacts to the neighborhood.

Conclusion:

Staff has reviewed the proposed project and finds that the project meets all development standards (excepting the reduced building setbacks as allowed through the variance process) and complies with the applicable regulations of the Land Development Code. Additionally, the project meets the purpose and intent of the adopted Ocean Beach Precise Plan/LCP, Council Policies, and the General Plan. Staff has received both letters of concern and in support of the project (Attachment 19).

ALTERNATIVE

- APPROVE Coastal Development Permit No. 917658 (Lots 45-48), and Coastal Development Permit No. 917659/ Variance No. 917693 (Lot 45), and Coastal Development Permit No. 917660/ Variance No. 917694 (Lot 46), and Coastal Development Permit No. 917661/ Variance No. 917695 (Lot 47), and Coastal Development Permit No. 917662/ Variance No. 917696 (Lot 48), with modifications.
- DENY Coastal Development Permit No. 917658 (Lots 45-48), and Coastal Development Permit No. 917659/ Variance No. 917693 (Lot 45), and Coastal Development Permit No. 917660/ Variance No. 917694 (Lot 46), and Coastal Development Permit No. 917661/ Variance No. 917695 (Lot 47), and Coastal Development Permit No. 917662/ Variance No. 917696 (Lot 48), if the findings required to approve the project cannot be affirmed.

Respectfully submitted,

Mike Westlake Program Manager Development Services Department

Patricia J. FitzGerald Development Project Manger Development Services Department

WESTLAKE/PJF

Attachments:

- 1. Aerial Photograph
- 2. Project Location Map
- 3. Ocean Beach Community Plan Land Use Map
- 4. Project Data Sheet
- 5. Project Plans Lots 45-48
- 6. Cross section through site
- 7. Draft CDP Permits with Conditions (7A: Demolition; 7B: Lots 45, 46, 47; 7C: Lot 48)
- 8. Draft CDP Resolution with Findings

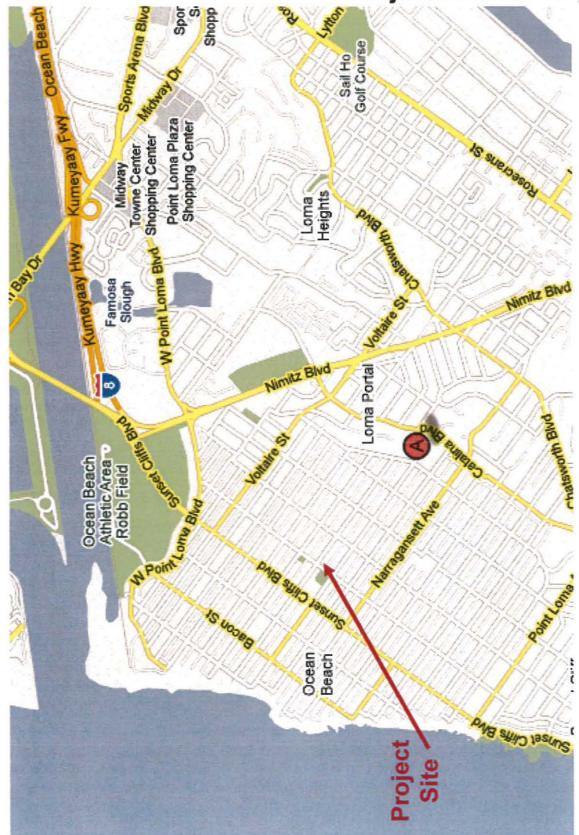
- 9. Copy of CEQA Exemption
- 10. Copy of Hearing Officer "Exhibit A" PTS No. 85366
- 11. Ownership Disclosure Statement
- 12. Copy of Planning Commission Appeals
- 13. Revised roof overhang detail
- 14. Revised Ebers Street building elevation
- 15. Existing alley condition
- 16. Public Notice
- 17. Public Correspondence to the Planning Commission

Attachment 1 Aerial Photograph



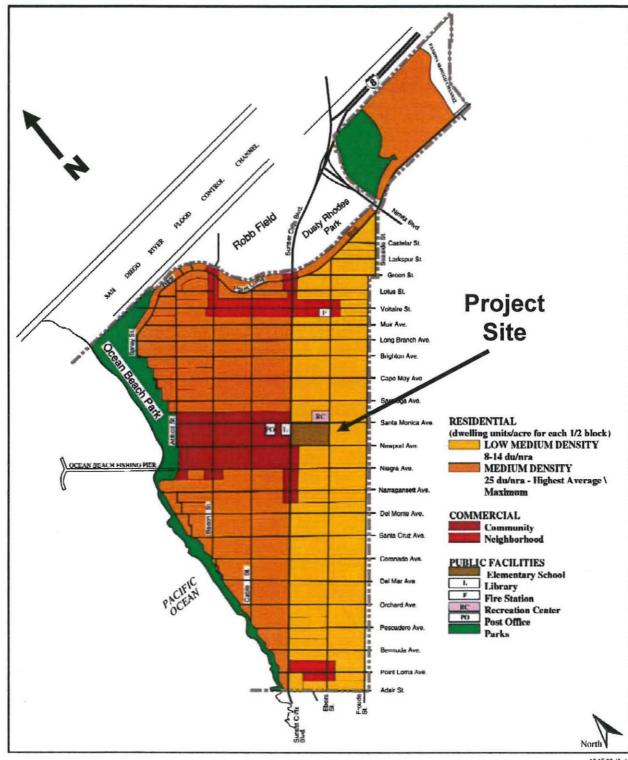
~ ~

Attachment 2 Project Location Map



× z

Attachment 3 Community Plan – Land Use Map





Community Plan Land Use Ocean Beach Community Plan Area City of San Diego Planning Department 10-15-02 JA.cb1

ATTACHMENT 4

PRC	DJECT DATA SH	IEET			
PROJECT NAME:	SANTA MONICA PRO	SANTA MONICA PROJECT - PROJECT NO. 260180			
PROJECT DESCRIPTION:	construction of four (4) r	Demolition of existing daycare center structure and construction of four (4) new 2,196-square-foot single family residences with 400-square-foot detached, 2-car garages			
COMMUNITY PLAN ARE.	NITY PLAN AREA: Ocean Beach				
DISCRETIONARY ACTIONS:	Coastal Development Permits, Variances				
COMMUNITY PLAN LAN USE DESIGNATION:	D Low-Medium Density Re	esidential (8-14 du/ac)			
HEIGHT LIMIT: LOT SIZE: FLOOR AREA RATIO: FRONT SETBACK: SIDE SETBACK: STREET SIDE SETBACK: REAR SETBACK:	l unit/3,000 sq.ft. / Proposed 1 30-feet min. 6,000-sq.ft / Existing lot s max. 0.75 / Proposed 0.74 min. 20'-0" / Proposed 23'-0" min. 3'-0" / Proposed 3'-0" an min 10'-0"/ Proposed 5'-0" (h min. 5'-0" (15' minus 10' alle min. 2 spaces/dwelling unit / 1 LAND USE DESIGNATION & ZONE	unit/3,000 sq.ft. size: 3,492-sq.ft (Lots 47, 45), 20'-0" (Lots 48, 46) ad 4'-0" (homes) and 0' (garages) ome on Lot 48) y)/ Proposed 5'-0" Proposed 2 spaces/dwelling unit EXISTING LAND USE			
NORTH:	Residential (8-14 du/ac); RM-1-1	Single-Family			
SOUTH:	Residential (8-14 du/ac); RM-1-1	Single-Family/ Multi-family			
EAST:	Residential (8-14 du/ac); RM-1-1	Single-Family/ Multi-family			
WEST:	Public Facilities– School/ Recreation Center	Ocean Beach Recreation facility/Elementary School			
DEVIATIONS OR VARIANCES REQUESTED:	side-yard setback where 3'-0"	ariances to the RM-1-1 zone allowing garages to observe a 0' de-yard setback where 3'-0" is required; allow Lot 48 home to serve a 5'-0" street yard setback where 10'-0" required.			
COMMUNITY PLANNING GROUP RECOMMENDATION:	The Ocean Beach Community recommend approval of the pr of March 7, 2012.	ne Ocean Beach Community Planning Committee voted 9-0-1 to commend approval of the project with conditions at their meeting March 7, 2012.			

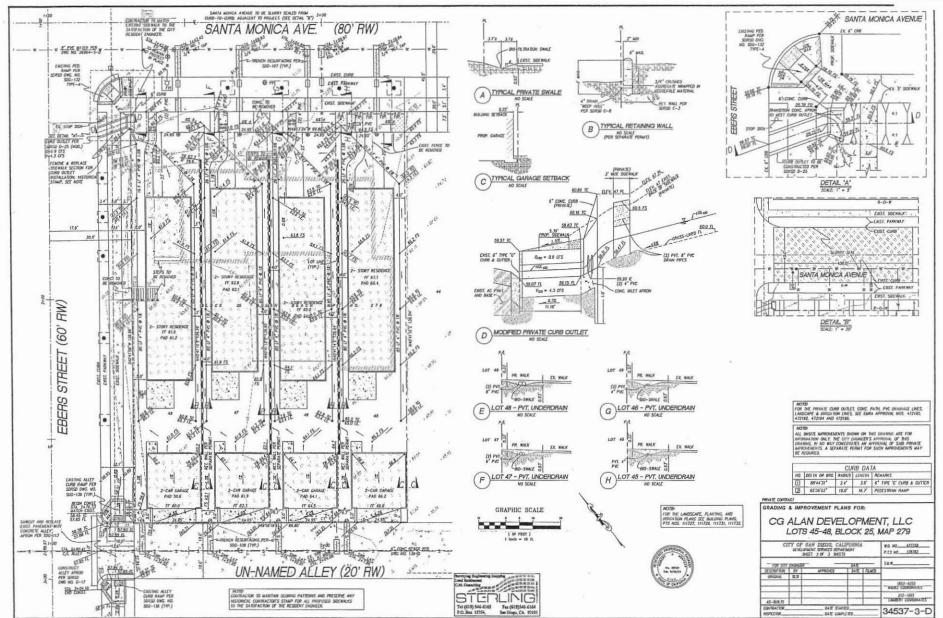
ATTACHMENT 5

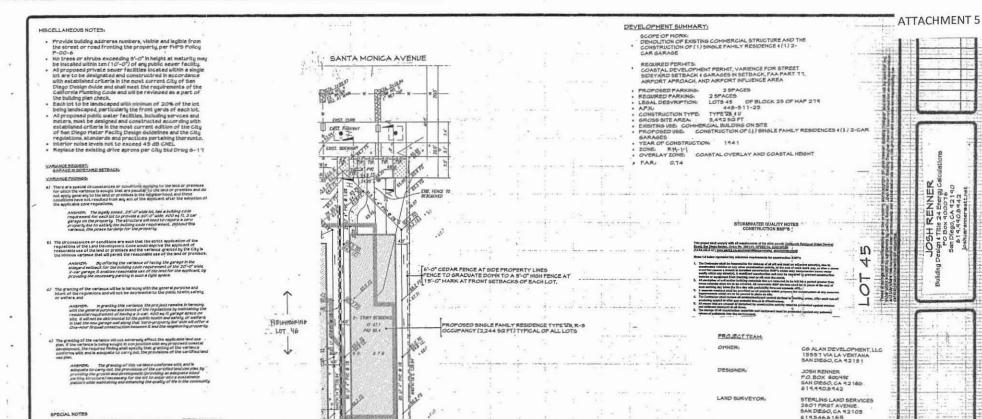
PLANT LEGEND

	ANT		EGEND TBOTANICAL NAME	COMMON NAME	PLANT SPACING	MATURE HT.	EA. PT.	TOTAL PT
		-	TREES - STREET YARD-BLDG. A					
ME	24° BOX	1	METROSIDEROS EXCELSUS	N.Z. CHRISTMAS TREE	PER FLAN	30	20	20
			SHRUBS - STREET YARD-BLDG. A	-		4		
C	I GAL	4	CISTUS X PURPURZUS	ORCHID ROCKROSE CLIMPING GAZANIA	PER PLAN PER PLAN	4	1	4
Ga	I GAL	3	GAZANIA - CLUMPING MIX COLORS ROSMARINUS OFF. MAJORCA PINK	ROSEMARY - PINK	PER PLAN	2.4	1	3
ĸ	TIGAL	1.0	TOTAL STREET YARD POINTS +	(REQUIRED POINTS: 22	4	6.4		34
-	_	-	Street Yard: = 447 Sq. Ft. x .50 =				-	54
		_	TREES - REMAINING YARD-DLDG, A					
LL.	30" BOX	1-	LEPTOSPERMUM LAEVIGATUM	AUSTRALIA TEA TREE	PER PLAN	10-30	30	30
	30 000	1-	SHRUBS - REMAINING YARD-BLDG A	Toone an inter	1 Gerben	10-00		
C	I GAL	1	CISTUS X PURPUREUS	ORCHID ROCKROSE	PER PLAN	4'	1	1
Gr	I GAL	3	GAZANIA - CILIMPING MIX COLORS	GAZANIA - CLUMPING	PER PLAN	1,	1	3
Gr	5 GAL	5	LANTANA RADIATION	LANTANA	PERFLAN	4	1	3
N	I GAL	0	NANDINA DOMESTICA	HEAVENLY BAMBOO	PER FLAN	4'	1.	8
P .:	I GAL	6	PELARGONIUM - MARTHA WASHINGTO	N GERAMIUM	PER FLAN	3	1	6
R	5 GAL	2	ROSMARIINUS OFT. MAJORCA FINE	ROSEMARY - PINK	PER PLAN	2.4	2	4
-		1.1	TOTAL REMAINING YARD POINTS	(REQUIRED POINTS: GO	7	_		62
-			resident to be the training to be		1000			1
_			TREES - STREET YARD-DLDG. D					-
AU	24° BCX	11	ARELITUS UNEDO	STRAWBERRY TREE	PERPLAN	8-35	20	20
-	I GAL	4	SHIRLIDS - STREET YARD-BLDG, B ANIGOZANTHOS HYBRIDS BIG RED	KANGARDO FAMS-RED	PT0 PL 11	3.4	1-	4
Ah LR	I GAL	6	LANIGOZANTHOS HYDRIDS BIG RED LANTANA RADIATION	LANTANA	PER PLAN	4		6
F	I GAL	10	INTT. TOBIRA SHEELERIY	DWART MOCK DRAGNE		2	i	10
-	oras !		TOTAL STREET YARD POINTS	REQUIRED POINTS: 20				40
			Street Yandi = 572 Sq. Pt. x .50 = 2					
		_	TREES - REMAINING YARD-BLDG. B	1977 - 1977				
11	30" BOX		LEPTOSPERMUM LAEVIGATUM	AUSTRALIA TEA TREE	PER PLAN	10-30	30	50
-	au duit	-	SHRUBS - REMAINING YARD-BLDGB	Cardinana in INCL	Text Par		- 24	30
Ab	5 GAL	7	ANICOZANTHOS HYBRIDS BIG RED	KANGARDO PAWS-RED	PER PLAN	3'-4'	2	14
Gr	I GAL	2	GAZANIA - CLUMPING MIX COLORS		PER PLAN	41	1	2
N	I GAL	8	NANDINA DOMESTICA	HEAVENLY BAMBOO	FTR FLAN	4	1	8
r -	I GAL	6	PELARGONILIM -MARTHA WASHINGTO	N GERAMIUM	PER PLAN	3'	P ¹	6
			TOTAL REMAINING YARD POINTS	(REQUIRED POINTS: GO	71			60
		-	Romanning Yard (Big. FL): = 1053 Sq.	Pt. = 60 Ponta				
_	1	-	TREED - STREET YARD-BULD. C	1			1	_
ME	24" BOX	1	METROSIDEROS EXCELSUS	N.Z. CHRISTMAS TREE	PER FLAN	30'	20	20
			SHRUBS - STREET YARD-BLDG, C	State and	and the second s		1.11	
C	I GAL	з	CISTUS X PURPUREUS	ORCHID ROCKROSE	PCR FLAN	4'	1	3
Gz	I GAL	5	GAZANIA - CLUMPING MIX COLORS	GAZANIA - CLUMPING	PER FLAN	12	4	5
L	I GAL	3	LAVANDULA DENTATA	PRENCH LAVENDER	PER PLAN	3	-	3
r	I GAL	5	FELARGONIUM -MARTHA WASHINGTON	REQUIRED POINTS: 22		3'	-	5
			TOTAL STREET YARD POINTS] Street Yardi = 447 Se. Pt. x .50 =	223.5 sq. Pt. + 0.05 = 1				36
_		-			La. Tronic		-	
		_	TREES - REMAINING YARD-BLDG.C	1.20				
ц.	30" BCK	1	LEPTOSPERMUM LAEVIGATUM	AUSTRALIA TEA TREE	PER FLAN	10-30	30	30
Ah	5 GAL	-	SHRUDS - REMAINING YARD-BLDG; C ANIGOZANTHOS HYBRIDS BIG RED	KANGARDO PAWS-RED		34	2	2
		1	ANIGUZANIHUS HIDRUS DIG KLU	NONGARDO FAWS-ALD	PER PLAN	11	-	
Gr	I GAL	9	GAZANIA - CLUMPING MIX COLORS . LAVANDULA DENTATA I	GAZANIA - CLUMPING FRENCH LAVENDER	PER FLAN	3'		9
N	I GAL	8	NANDINA DOMESTICA	HEAVENLY BAMBOO	PER PLAN	4	11	0
P	I GAL	G	PELARGONIUM -MARTHA WASHINGTON		PER PLAN	3'	1	6
			TOTAL REMAINING YARD POINTS	IRPOLIBED POINTS: GO				60
-			Romaning Yard (5q. Ft.): - 1184 5q.	rt. = 60 Points	_			1
-		-	THETTA - STREET YARD-BUDG, D	1				_
-	-		ARBUTUS UNEDO	STRAWBERRY TREE	PER PLAN	8-35	20	20
AU	24" BOX	1						
ALI	24° BOX	1	SHRUBS - STREET YARD-BLDG.D	1				4
ALI	24" BOX	1		PETER PAN	PER PLAN	2'	1	
A			SHRUBS - STREET YARD-BLDG.D : AGAPANTHUS AFRICANUS TETER PAN CARISSA MACROCARPA	NATAL PLUM	PER PLAN	3'		4
	I GAL	4 4 9	AGAPANTHUS APRICANUS TETER PAN CARISSA MACROCARPA 1 GAZANIA - CLUMPING MIX COLORS	RATAL PLUM GAZANIA - CLUMPING	PER PLAN	3'	+	9
A Cm	I GAL	4	AGAPANTHUS APRICANUS PETER PAN CARISSA MACROCARPA GAZANIA - CLIMPING MIX COLORS LAYANDULA DENTATA	AATAL FLUM GAZANIA - CLUMPING FRENCH LAVENDER	PER PLAN PER PLAN PER PLAN	3'		9
A Cm	I GAL	4 4 9	AGAPANTHUS APRICANUS YETER PAN CARUSSA MACROCARPA GAZANIA - CLUMPING MIX COLORS LAYANDULA DENTATA - TOTAL STREET YARD POINTS	NATAL FUUM GAZANIA - CUUMPING FRENCH LAVENDER (REQUIRED POINTS: 28	PER PLAN PER PLAN PER PLAN	3'		
A Cm	I GAL	4 4 9	AGAPANTHUS APRICANUS PETER PAN CARISSA MACROCARPA GAZANIA - CLIMPING MIX COLORS LAYANDULA DENTATA	NATAL FUUM GAZANIA - CUUMPING FRENCH LAVENDER (REQUIRED POINTS: 28	PER PLAN PER PLAN PER PLAN	3'		9
A Cm	I GAL I GAL I GAL I GAL	4 4 9 3	AGAPANTHUS APRICANUS YETER PAN CARUSSA MACROCARPA GAZANIA - CLUMPING MIX COLORS LAYANDULA DENTATA - TOTAL STREET YARD POINTS	NATAL PLUM GAZANIA - CLUMPING FRENCH LAVENDER (REQUIRED POINTS: 22 BG 34, FL x 0.05 - 28.0	FER FLAN FER FLAN FER FLAN 5.G) 5 Points	3' ' 3'		9 3 40
A Cm Gi	I GAL	4 4 9 3	AGAYASTIRLIS APRICANUS TETER PAN CANIDAA MACINOCARIA GATANIA - CLIMIMIG MK COLORS LAYANDLA DENTATA TOTAL STREET YAAD PONTS Bireat Yandi T 572 39, TL x 30 + 2 TREED - REMAINING YARD-BLOG LIPTOSPENJUM LAPVIGATUM	NATAL PLUM GAZANIA - CLUMPING FRENCH LAVENDER (REQUIRED POINTS: 22 BG 34, FL x 0.05 - 28.0	PER PLAN PER PLAN PER PLAN	3'	30	9
A Cm Gi	1 GAL 1 GAL 1 GAL 1 GAL 1 GAL	4 4 9 3	AGAPANTHUS ARRICANUS YETER PAN CARISSA MACROCARIA GAZANIA - CLIMPING MK COLORS LAVANDUA DENTATA TOTAL STREET YARD PONTS Street Yardi+ 572 So, FL x .50 + 2	NATAL PLUM GAZANIA - CLUMPING FRENCH LAVENDER (REQUIRED POINTS: 22 86 34. FL × 0.05 - 20.4 AUSTRALIA TEA TREE	PER PLAN PER PLAN PER PLAN 5.61 5 Points PER PLAN	3' 1' 3' 10' - 30'		9 3 40
A Cm G1 L	1 GAL 1 GAL 1 GAL 1 GAL 30° BOX 5 GAL	4 4 9 3	AGAYMITHUS AFRICANUS YETER PAN CAREISA MACROCARA GAZIMA - CLIMITHIG MIX COLDES LAVAGULA DEVINA Street YAOH DONT UTAL STREET YAO FONT STREET YAOH TSZ S.P. Lx. 5.0 + 2 TREES - REMAINING YAOS-BLOG. DETTOSTRUMI KAVIGATUM STREIDS - REMAINING YAOS-BLOG. DETTOSTRUM KAVIGATUM STREIDS - REMAINING YAOS-BLOG. DITTOSTRUM KAVIGATUM	NATAL PLUM GAZANIA - CLUMPING FRENCH LAVENDER (REQUIRED POINTS: 28 26 sq. Ft. x 0.05 = 28.0 AUSTRALIA TEA TREE KANGARDO PAWS-RED	PER PLAN PER PLAN PER PLAN S.G) S. Points PER PLAN PER PLAN	3' 1' 3' 10'-30'	30	9 3 40 30
A Cm G1 L	1 GAL. 1 GAL. 1 GAL. 1 GAL. 30° BOX 5 GAL. 1 GAL.	4 4 9 3 3 1 2 2	АйАУМПНИЗ АГРІСАНИЗ РСТЕК РАК САКІЗА МАСКСАРКА САКІЗА МАСКСАРКА (ИАМОЦА ВИТАК) ВОГОКТА ВИСКТАРИСТИКАР СОПТВ ВИСОКТИКАР ВИСОКТИКАР ПРЕД - КЕНАЦІНІК ТАКОТА ПЕРГОРГИЛИ LAVIGATIM ВИСКТАРАНТІКА ПЕРГОРГИЛИ LAVIGATIM ВИСКТАРАЛІВ ТОКОТОВ ВІС КО ОКАЗИНА С ЦИМИТІК МИК СОДОВ АНЦІОВ - КАНАЛІК ТАКО-ВІДСВ АНЦІОВ ГАКИНА С ДОКОТОВ ВІС КО САХИНА С ЦИМИТІК МИК СОДОВ	NATAL FUJM GAZANIA - CUIMPING FRENCH LAVENDER (REQUIRED POINTS: 22 G6 24, PT. X 0.05 - 22.4 AUSTRALIA TEA TREE KANGARDO PAWS-RED GAZANIA - CUIMPING GAZANIA - CUIMPING	PER PLAN PER PLAN PER PLAN S.G) Points PER PLAN PER PLAN PER PLAN	3' 1' 3' 10' - 30'		9 3 40 30 4 2
A Ga L L L Ah Ga	1 GAL 1 GAL 1 GAL 1 GAL 1 GAL 30° BOX 5 GAL 1 GAL 1 GAL	4 4 9 3 1 1 2 2 0	АСАРИТНИЗ АГЕСАНИЗ ТСТВЯ РАК САКЕЗА МАСЕСАНИ ОГАНИА - СШАЛТНІЄ МАК СОЦОВЗ ЦАЙАНСІЛА БОГЛАТ ВІТАСТ УКЛІТ 372 5.9, Г. к. 5.0 + 2 ЦАТОЛА ЗПЕКТ ГАКО ГОЛТЗ - ВІТАСТ УКЛІТ 372 5.9, Г. к. 5.0 + 2 ЦАТОЛА ЗПЕКТ ГАКО ГОЛТЗ - ЦАТОЛА У ПАКТАКАТА ПРЕСТ УКЛІТ 372 5.9, Г. к. 5.0 + 2 ЦАТОЛА У ПАКТАКАТА ЦАТОЛА У ПАКТАКАТА ПОСТАНТОВ - КСАЛАНКА УКО-ВІСКО ОКАЗАНА - СШАНТКА МАК СОЦОБЗ ПАКЛИА - СШАНТКА МАК СОЦОБЗ	NATAL FUJM GAZMIA - CUIMPING FRENCH LAVENDER (REQUIRED POINTS: 28 S6 sq. FL × 0.05 - 28.4 AUSTRALIA TEA TR2E KANGARDO PAWS-RED GAZMIA - CUIMPING HEAVEDRY BAMBOO	PER PLAN PER PLAN PER PLAN SG S Points	3' ' 3' 10 - 30 10 - 30		9 3 40 30 30 .4 2 8
A Ga L L L Ah Ga	1 GAL. 1 GAL. 1 GAL. 1 GAL. 30° BOX 5 GAL. 1 GAL.	4 4 9 3 3 1 2 2	АйАУМПНИЗ АГРІСАНИЗ РТІТЯ РАК САКИЗО МАСКСАРКА САКИЗО МАСКСАРКА ОСАКИЗО МАСКСАРКА И ОКАКИ СТАНТИКА И ОКАКИ СТАНТИКА ВИТОК ТАКИТ КАКИТА ВИТОК ТАКИТ КАКИТА ВИТОК ТАКИТА ВИТОК ТАКИТА ВИТОК ТАКИТА ВИТОК ТАКИТА ВИТОК ТАКИТА ВИТОК ТАКИТА ПЕДУ ТАКИТАКАТА ОТАКИТА ВИТОК ТАКИТА ОТАСТ ОТАС ОТАСТ ОТАСО ОТАСТ ОТАС ОТАС	NATAL PLUM GAZANIA - CLIMPTING TRENCT LAVENDER (REQUIRED FOINTS- 22 86 3-9, TL, x 0.05 = 28.4 AUSTRALIA TEA TREE GAZANIA - CLIMPTING INEXATIALY BAMBOO	PER PLAN PER PLAN PER PLAN S.G) Points PER PLAN PER PLAN PER PLAN	3' 1' 3' 10' - 30'		9 3 40 30 30 4 2 6
A Ga L L L Ah Ga	1 GAL 1 GAL 1 GAL 1 GAL 1 GAL 30° BOX 5 GAL 1 GAL 1 GAL	4 4 9 3 1 1 2 2 0	AGAYNTHUS ATRICANUS TCTER PAR CANESS MACROARYA CANESS MACROARYA UAYANOLA DENTAL TOTAL STREET YARD FORTS I TOTAL STREET YARD FORTS I TREES - REMAINING YARD BLDG. D LETTOSPTRUMUM LACIGATUM STREES - REMAINING YARD BLDG. DETTOSPTRUMUM LACIGATUM STREES - REMAINING YARD BLDG. TREES - REMAINING YARD BLDG. TCT, ARCHMING YARD BLDG. TCT, ARCHMING YARD BLDG.	NATAL PLAN GAZANIA - GLIMPING REQUIRED FOINTS: 22 GE SH, TL: X 0.05 - 20.1 ALISTRALIA TEA TREE KANGARDO FAMS-REE GAZANIA - GLIMPING IRAVINLY BAMBOO I GERANIUM (REQUIRED FOINTS) EC	PER PLAN PER PLAN PER PLAN SG S Points	3' ' 3' 10 - 30 10 - 30		9 3 40 30 30 .4 2 8
A Ga L L L Ah Ga	1 GAL 1 GAL 1 GAL 1 GAL 1 GAL 30° BOX 5 GAL 1 GAL 1 GAL	4 4 9 3 1 1 2 2 0	АйАУМПНИЗ АГРІСАНИЗ РТІТЯ РАК САКИЗО МАСКСАРКА САКИЗО МАСКСАРКА ОСАКИЗО МАСКСАРКА И ОКАКИ СТАНТИКА И ОКАКИ СТАНТИКА ВИТОК ТАКИТ КАКИТА ВИТОК ТАКИТ КАКИТА ВИТОК ТАКИТА ВИТОК ТАКИТА ВИТОК ТАКИТА ВИТОК ТАКИТА ВИТОК ТАКИТА ВИТОК ТАКИТА ПЕДУ ТАКИТАКАТА ОТАКИТА ВИТОК ТАКИТА ОТАСТ ОТАС ОТАСТ ОТАСО ОТАСТ ОТАС ОТАС	NATAL PLAN GAZANIA - GLIMPING REQUIRED FOINTS: 22 GE SH, TL: X 0.05 - 20.1 ALISTRALIA TEA TREE KANGARDO FAMS-REE GAZANIA - GLIMPING IRAVINLY BAMBOO I GERANIUM (REQUIRED FOINTS) EC	PER PLAN PER PLAN PER PLAN SG S Points	3' ' 3' 10 - 30 10 - 30		9 3 40 30 30 4 2 6
A Ga L L L Ah Ga	1 GAL 1 GAL	4 4 9 3 1 1 2 2 0	АйА-ЖИТНЫЗ АГЕСАНИЗ РЕТЕК РАК САКИЗО МАСКСАКРА (ОКИЗОМ АСКСАКРА (ИАКИСКА) ВИКСОЛОВ ВИСКАТАКА ОТАКИТАТИКАТ ТАКОТОКАТА ВИСКАТАКАТАКАТАКАТАКАТАКАТАКАТАКАТАКАТАКАТ	NATAL PLAK GAZANIA - CLIMPING REDUCCI LAVENDER IPROLIEZ POINTS 22 BEG JER DOINTS 22 ALISTRALIA TAA TR2E KANGARDO PAWS-RED GOZANIA - CLIMPING REDURED PAWS-RED GOZANIA - CLIMPING REDURED POINTS-RED GERANDM REDURED POINTS-RED LORDRED POINTS-RED COLMERD POINTS-RED LORDRED POI	FER FLAN FER FLAN FER FLAN FER FLAN FER FLAN FER FLAN FER FLAN FER FLAN FER FLAN	9' 1' 3' 10'-30' 3'-4' 1' 4' 3'	2	9 3 40 30 4 2 6 6 6 6
A Ga L L L Ah Ga	1 GAL 1 GAL 1 GAL 1 GAL 1 GAL 30° BOX 5 GAL 1 GAL 1 GAL	4 4 9 3 1 1 2 2 0	АйАРАЛПИЗ АГЕСАНИЗ РЕТЕКТАР САКЕЗА МАСКОСАРКА САКЕЗА МАСКОСАРКА (ИАКОКА СОКЛАК) ТОТАК ЭТКЕТ ТАКО ГОЛТВО ТОТАК ЭТКЕТ ТАКО ГОЛТВО ТИСКА ТАКИТАТАР ТИСКА ЭТКЕТ ТАКО ГОЛТВО ТИСКА ТАКАТАР ТИСКА ТОКАТ ТАКОТАТЬМ ТИСКА ТАКАТАР ТИСКА ТАКАТАР ТИСКА ТАКАТАР ТИСКА ТАКАТАР ТИСКА ТАКАТАР ТИСКА ТАКАТАР ТОТАК ТАКАТАНАК ТАКАТАР ТИСКАТАР ТОТАК ТАКАТАНАК ТАКАТАР ТОТАК ТАКАТАНАК ТАКАТАР ТОТАК ТАКАТАНАК ТАКАТАР ТАКАТАР ТОТАК ТАКАТАНАК ТАКАТАР ТАКАТАР	NATAL PLAK CAZANIA - CLIMITING RESOLOTI LAVENDER RECOLIEZD FOINTS: 22 RECOLIEZD FOINTS: 22 AUSTRALIA TEA TR2E KANGARDO PAWS-RED GAZANIA - CLIMITING RECOLIEZD FOINTS: 22 RECOLIEZD FOINTS: 22 RECOLIEZD FOINTS: 22 RECOLIEZD FOINTS: 62 RECOLIEZD FOINTS: 62 FLAVED FOINTS: 62 CATANIA INSTRACTORY RECOLIEZD FOINTS: 62	FER FLAN FER FLAN	3' 1 3' 3' 10'-30' 10' 10'	2	9 3 40 30 30 4 2 8 6 60
A Cm Ga L L L Ah Ga N P	1 GAL 1 GAL 1 GAL 1 GAL 1 GAL 30° BOX 5 GAL 1 GAL 1 GAL 1 GAL 1 GAL 1 GAL	4 4 9 3 1 1 2 2 0	А САУМИТНИЗ А ГРЕСАНИЗ РЕТЕК РАК САКИЗО МАСКСАКРА САКИЗО МАСКСАКРА (2000) С САКИЗА МАСКСАКРА (2000) С САКИЗА С САКИЗА ВИСКТАКИ С САКИЗА ВИСКТАКИЗА С САКИЗА ВИСКТАКИЗА (2000) С САКИЗА (2000)	NATAL PLAK CAZANIA - CLIMPING GAZANIA - CLIMPING RECOURCE DOINTS: 22 RECOURCE DOINTS: 22 ALISTRALIA TEA TREE CALMAR - CLIMPING GAZANIA - CLIMPING GESARD - PANG-REC GAZANIA - CLIMPING GAZANIA - CLIMPING GAZANIA - CLIMPING GAZANIA - CLIMPING UPBOLIEZO FOINTS: EC FL- GO Forts CET W TRALING GAZANIA CREZPRIG TITALE	FER FLAN FER FLAN	9' 1' 3' 10'-30' 3'-4' 1' 4' 3'	2	9 3 40 30 40 30 4 2 6 6 60 0 0
A Cm Gu L L L L Ah G2 N P	1 GAL 1 GAL	4 4 9 3 1 1 2 2 0	АйАРАЛПИЗ АГЕСАНИЗ РЕТЕКТАР САКЕЗА МАСКОСАРКА САКЕЗА МАСКОСАРКА (ИАКОКА СОКЛАК) ТОТАК ЭТКЕТ ТАКО ГОЛТВО ТОТАК ЭТКЕТ ТАКО ГОЛТВО ТИСКА ТАКИТАТАР ТИСКА ЭТКЕТ ТАКО ГОЛТВО ТИСКА ТАКАТАР ТИСКА ТОКАТ ТАКОТАТЬМ ТИСКА ТАКАТАР ТИСКА ТАКАТАР ТИСКА ТАКАТАР ТИСКА ТАКАТАР ТИСКА ТАКАТАР ТИСКА ТАКАТАР ТОТАК ТАКАТАНАК ТАКАТАР ТИСКАТАР ТОТАК ТАКАТАНАК ТАКАТАР ТОТАК ТАКАТАНАК ТАКАТАР ТОТАК ТАКАТАНАК ТАКАТАР ТАКАТАР ТОТАК ТАКАТАНАК ТАКАТАР ТАКАТАР	NATAL PLAK CAZANIA - CLIMPING GAZANIA - CLIMPING RECOURCE DOINTS: 22 RECOURCE DOINTS: 22 ALISTRALIA TEA TREE CALMAR - CLIMPING GAZANIA - CLIMPING GESARD - PANG-REC GAZANIA - CLIMPING GAZANIA - CLIMPING GAZANIA - CLIMPING GAZANIA - CLIMPING UPBOLIEZO FOINTS: EC FL- GO Forts CET W TRALING GAZANIA CREZPRIG TITALE	FER FLAN FER FLAN	3' 1 3' 3' 10'-30' 10' 10'	2	9 3 40 30 30 4 2 8 6 60
A Cm Gu L L L L Ah G2 N P	1 GAL 1 GAL 1 GAL 1 GAL 1 GAL 1 GAL 5 GAL 1	4 4 9 3 1 1 2 2 0	А САРАНТНИЗ А ГРЕСАНИЗ РЕТЕКТАРА САКИЗА МАСКСАРКА САКИЗА МАСКСАРКА (ИАНОВА) С ВИМИК СОСЛОВ ВИСКОТ И КАРОНТАТА ТОТАХ ЭТКЕТ ТАКО ГОЛТЯ .	INTAL TUAN CAZNINA - CUMPING GAZNINA - CUMPING GAZNINA - CUMPING REBORD FORMS-22 BERGURED FORMS-22 GE 34, TL, X. 0.05 - 26.1 BAUSTRAUM TEA TREE AUSTRAUM TEA TREE CAUGARCO FINUS-BERG GAZNARA - CUMPING GAZNARA - CUMPING GAZNARA - CUMPING GAZNARA - CUMPING INSAMERY SMARGO: GAZNARA - CUMPING (ESCANUM) (ESCANUM) (ESCANUM) (ESCANUM) (ESCANUM) (COT) (COT) COT (CIC) CUCPTING GAZANAA CAZRAS - CUMPING SCANUAA CAZRAS - SUMING SCANUMA	FER FLAN FER FLAN	3' 1 3' 3' 10'-30' 10' 10'	2	9 3 40 30 40 30 4 2 6 6 60 0 0
A Cm Gu L L L L Ah G2 N P	1 GAL 1 GAL 1 GAL 1 GAL 1 GAL 1 GAL 5 GAL 1	4 4 9 3	А САУМИТНИЗ А ГРЕСАНИЗ РЕТЕК РАК САКИЗО МАСКСАКРА САКИЗО МАСКСАКРА (2000) С САКИЗА МАСКСАКРА (2000) С САКИЗА С САКИЗА ВИСКТАКИ С САКИЗА ВИСКТАКИЗА С САКИЗА ВИСКТАКИЗА (2000) С САКИЗА (2000)	INTAL TUAN CAZNINA - CUMPING GAZNINA - CUMPING GAZNINA - CUMPING REBORD FORMS-22 BERGUREZ DORTS-22 GE 34, TL, X. 0.05 - 26, I AUSTRAUM TEA TREE AUSTRAUM TEA TREE CAUGARCO FINUS-RED GAZNARA - CUMPING GAZNARA - CUMPING GAZNARA - CUMPING CAUNA TEA TREE GAZNARA - CUMPING GAZNARA - CUMPING (BEGARIUM) (RECAURED POINTS- EC (RECORDER POINTS- EC COPINS (CE) COPINS (CE) CAZANA - CUMPING SCADIA (CE) COEPING (CE) TRAILING SCADIA (CE) TRAILING SCADIA	FER FLAN FER FLAN FER FLAN J.G. F Donts F PORTAN PER FLAN 169 O.C. 12° O.C. 2° OEEF	3' 1 3' 3' 10'-30' 10' 10'	2	9 3 40 30 40 30 4 2 6 6 60 0 0

104		ATTACHIVIE
NOTE: ALL FRONT AND REAR YARD PRIVATE YARD PLANTING ON ALL FOUR LOT'S IS OPTIONAL	NOTE ALL STREET. XWY SANTA MONICA AVE. (80' RW)	
		12
NOTE: ALL STREET TREES ARE REQUIRED FER. CITY CODE		G PLAN
		PLANTING PLAN
	G LOT 47 BLDC A BLDC BLDC C DLOT 45 BLDC C D BLDC D BLDC D	OPMENT, LLC MONICA AVE.
		CG ALAN DEVELOPMENT, LLC 3 AT 4689 SANTA MONICA AVE SAN DIEGO, CA 92107
		TC
	GARAGE CARAGE GARAGE GARAGE GARAGE	CG ALAN DEVELOPMENT, LLC 1887 VALLVENTMA 8M DIEGO, CA 82131
	UNNAMED ALLEY (20' RW)	ALAN DEV VIA LA VENT DIEGO, CA 921
	GENERAL NOTE: ALL PLANTING AND IRRIGATION WORK SHALL COMPLY WITH THE SAN DIEGO MUNICIPAL CODE, LAND DEVELOPMENT CODE, LANDSCAPE STANDARDS.	SCALE: 1"=10' DESIGN:L. BROWN
	STREET TREES SHALL BE SEPARATED FROM PUBLIC Sheet Improvements IMPROVEMENTS BY THE MINIMUM DISTANCE LISTED: TRATFIC SIGNAL OR STOP SIGN 2 0 PT. IPLANTING PETALES + NOTES UNDERGROUND UTILITIES - 5 FT. Sever Stop Structures - 10 PT. VOT INCLUDED IN THIS SETI: NOTERSECTIONS - 25 PT. 3 IRRIGATION PLAN 4 IRRIGATION PLAN 4	DATE: MAY 8, 2006 REV 1: AUG. 10,200 REV 2: SHEET:
	NOTE: NON-BIODEGRADABLE ROOT BARRIERS SHALL BE 5 IRRIGATION DETAILS & NOTES INSTALLED AROUND ALL NEW STREET TREES.	

ATTACHMENT 5





CALL NOTES The contractor shaft verify with the owner and designer the data of the most correct of annually of effect to lead. The contractions and associated the state of the state the contractions and associated the state of annually avanted and annually to obtain first than contractions and and annually to obtain first than owner and analyzer prior to attempt whether that are owner and analyzer prior to attempt work and are design associated and annually and the state of the state of a state of the state of the state of the state of the owner and analyzer prior to a tempt the state of the state attempt and and contractions of the state of the state of the contracting and and contractions hard to end the state of the stat SITE NOTES .

The accessible and and accession for some and conform to a symphote humble codes and body like inductions, which regulars building provided mes. India and the symphote symphote symphote symphote and the symphote symphote symphote performance of works, notify the general contractor, unter, or adapted on the submitted of bid or performance of works, notify the general contractor, unter, or adapted on the symphote symphote drawings, all the symphote symphote and the symphote symphote and the symphote symphote and the symphote symphote and the symphote symphot

ensues as an available for concern profiles a concern that the compraints are not the third profiles and concern that the concerning and develops are in the prostantion of the concerning and develops are in the prostantion of the profiles of the develops are in the prostantion of the profiles of the source of the source of the source of the source and the source and the market to the development of the development and the source of the source and the source and the source of the source of the source and the source of the source of the source and the source of the source of the source and the source of the source of the source and the s

will be sized in accordance with Appendix "A" or

an the set in a ton atreet or allert. Humbers shall be

usied \$5, expansive add

ety loss inal transmett, an rta, and

R.ge willing of timeter 1920 is he protected by an ann

R

55.0 TC

WALL 100

T20

63

· AA 14

志

-

3.00

and for many a

T-PAD CARACE PAD 56.2

IT 65.5

. 1.25

24.95

1922

\$3.15 32 =

1286 TEL

.4

PLOT PLAN C LEGAL DESCRIPTION:

PROPOSED 2-CAR GARAGE, TYPE TB, I OCCUPANCY (400 5G FT) TYPICAL OF ALL LOTS

A" CONC OFFICE FOR

AN THE A UNNAMED ALLEY NO EXISTING OR PROPOSED EASEMENTS
 NO EXISTING OR PROPOSED BUS STOPS
 NO MECHANICAL EQUIPMENT VISIBLE, ALL EQUIPMENT TO BE IN SIDE YARD AND SCREIPED BY 6-0"

1510-67

. LOTS 45-48 OF BLOCK 25 OF OCEAN BEACH MAP 279 APN 448-511-25

PREPARED BY: JOSH RENNER DESIGN P.O. BOX 600455 RAN DIEGO, CA 92100 918.890.8942 PROJECT ADDRESS: LOT 45 OF 4589 SANTA MONICA AVENUE SAN IDEGO, CA 92107 PROJECT NAME: SANTA MONICA DOO IECT

SHEET TITLE: PLOT PLAN SHEET 4 OF 1 REVISION DATE: REVISION DATE: REVISION DATE:

REVISION DATE REVISION DATE REVISION DATE

REVISION DATE

all as and addressions

NE ENNER 4 Energy Ca

N

T

ő

υ

-

N DEVELOPMENT, L

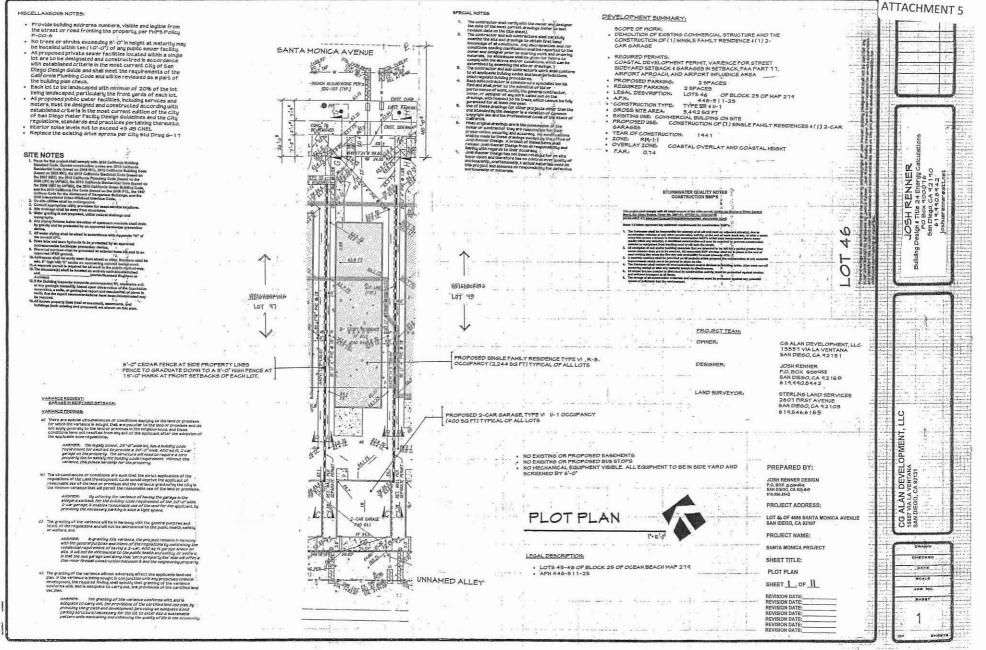
VIALAV

CG

......


NTAN/ 92131

a

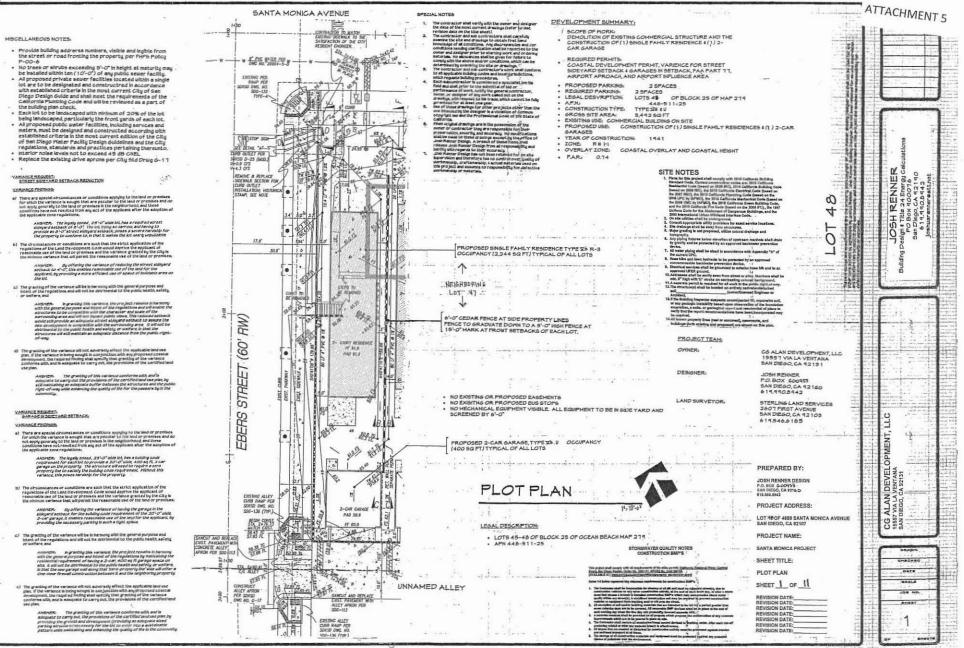


.

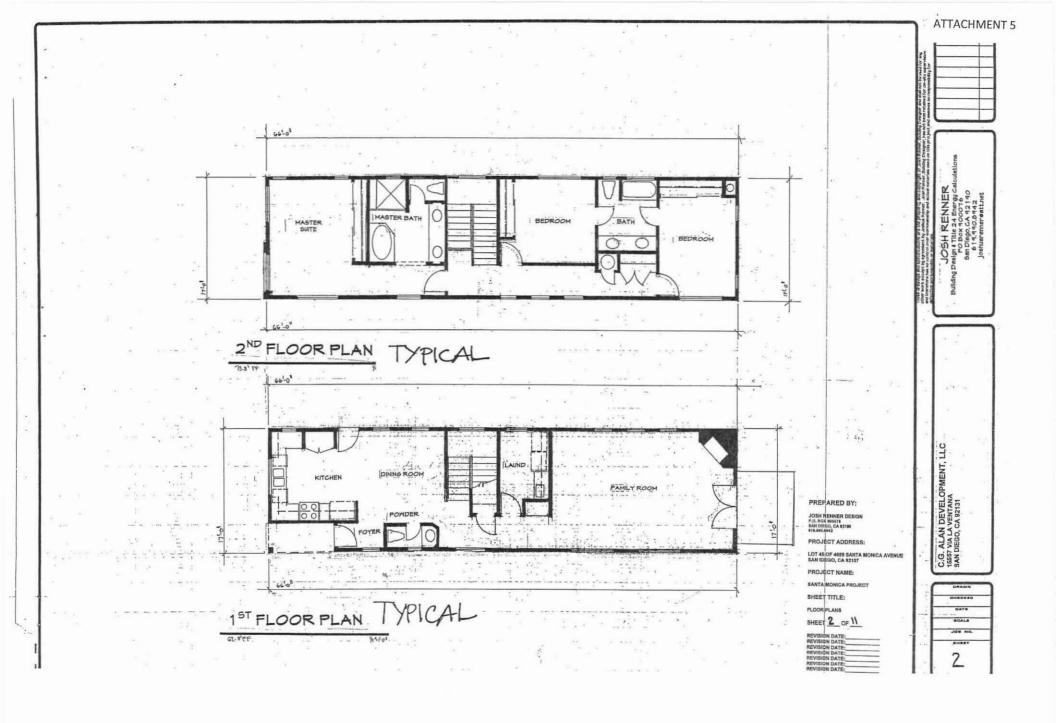
And and a second second

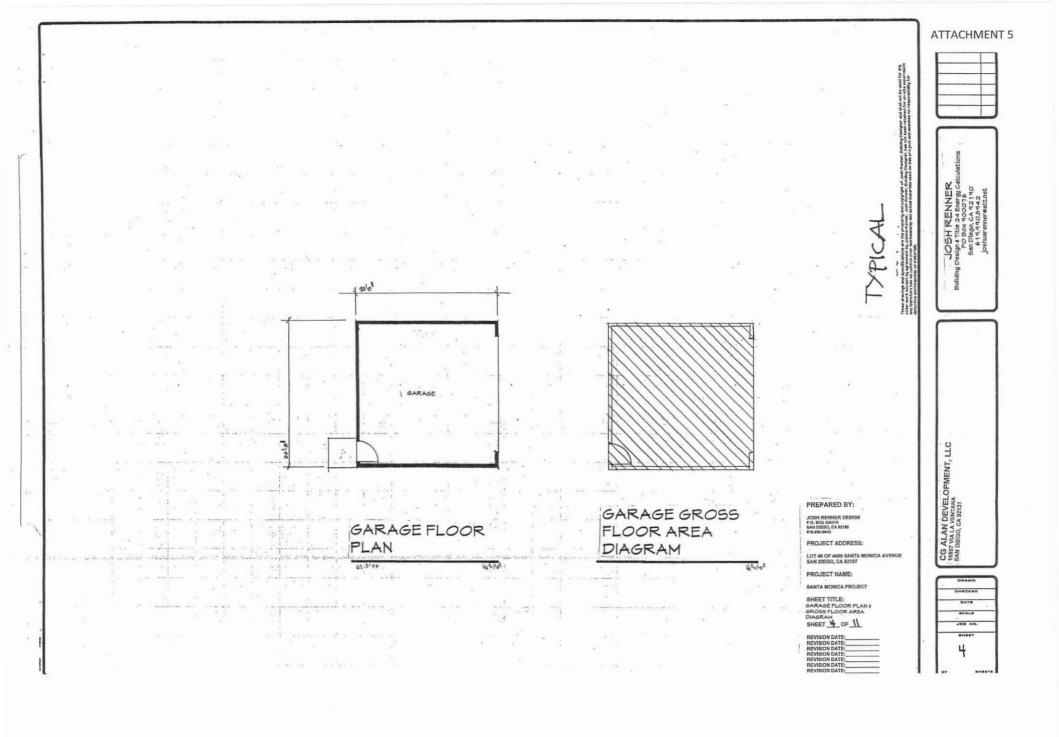


and the second s

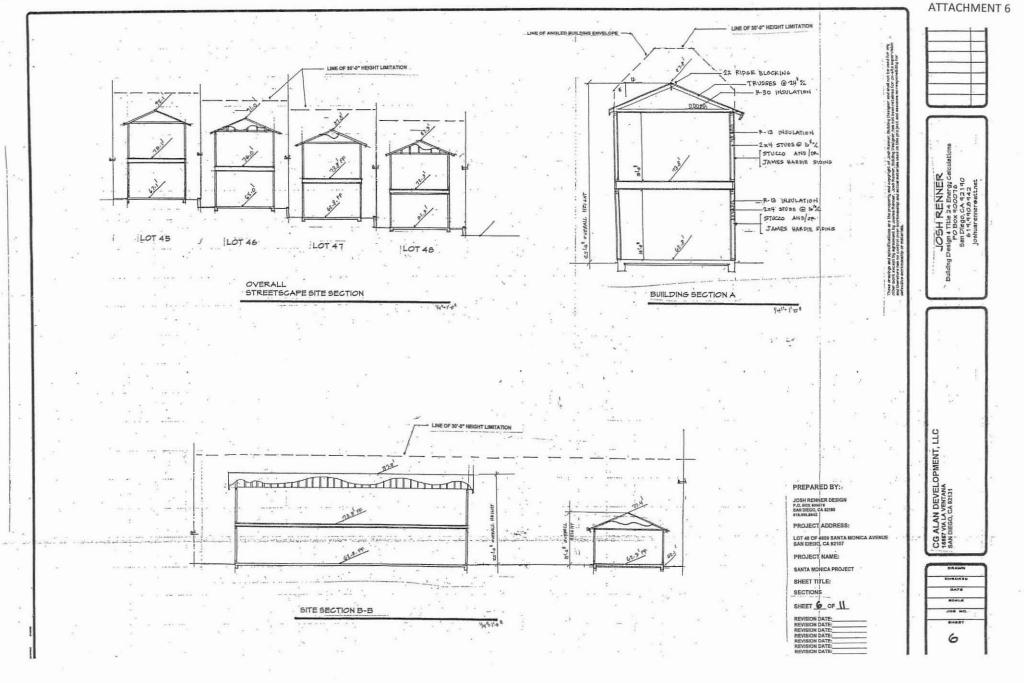


a second and the second s





.



ATTACHMENT 7A

RECORDING REQUESTED BY CITY OF SAN DIEGO DEVELOPMENT SERVICES PERMIT INTAKE, MAIL STATION 501

WHEN RECORDED MAIL TO PROJECT MANAGEMENT PERMIT CLERK MAIL STATION 501

Draft Permit for demolition (Lots 45, 46, 47 and 48)

SPACE ABOVE THIS LINE FOR RECORDER'S USE

INTERNAL ORDER NUMBER: 24002253

COASTAL DEVELOPMENT PERMIT NO. 917658 SANTA MONICA PROJECT (LOTS 45-48) - PROJECT NO. 260180 PLANNING COMMISSION

DEVELOPMENT SERVICES DEPARTMENT

This Coastal Development Permit No. 917658 is granted by the Planning Commission of the City of San Diego to SANTA MONICA AVENUE, LLC, Owner, and CG Alan Development, LLC, Permittee, pursuant to San Diego Municipal Code [SDMC] Section 126.0701. The 13,968-square-foot (0.32 acre) project site is located at 4689 Santa Monica Avenue in the RM-1-1 Zone, Coastal Overlay Zone (non-appealable area), Coastal Height Limit Overlay Zone, Airport Approach Overlay Zone, Airport Environs Overlay Zone and the Ocean Beach Emerging Historic District, within the Ocean Beach Precise Plan and Local Coastal Program Land Use Plan. The project site is legally described as Lots 45, 46, 47 and 48, Block 25 of Ocean Beach, Map No. 279.

Subject to the terms and conditions set forth in this Permit, permission is granted to Owner/Permittee to demolish an existing structure, described and identified by size, dimension, quantity, type, and location on the approved exhibits [Exhibit "A"] dated May 31, 2012, on file in the Development Services Department.

The project shall include:

a. Demolition of the existing daycare center structure which crosses over Lots 45, 46, 47 and 48.

STANDARD REQUIREMENTS:

1. This permit must be utilized within thirty-six (36) months after the date on which all rights of appeal have expired. If this permit is not utilized in accordance with Chapter 12, Article 6, Division 1 of the SDMC within the 36 month period, this permit shall be void unless an Extension of Time has been granted. Any such Extension of Time must meet all SDMC requirements and applicable guidelines in effect at the time the extension is considered by the appropriate decision maker.

2. No permit for the construction, occupancy, or operation of any facility or improvement described herein shall be granted, nor shall any activity authorized by this Permit be conducted on the premises until:

- a. The Owner/Permittee signs and returns the Permit to the Development Services Department; and
- b. The Permit is recorded in the Office of the San Diego County Recorder.

3. While this Permit is in effect, the subject property shall be used only for the purposes and under the terms and conditions set forth in this Permit unless otherwise authorized by the appropriate City decision maker.

4. This Permit is a covenant running with the subject property and all of the requirements and conditions of this Permit and related documents shall be binding upon the Owner/Permittee and any successor(s) in interest.

5. The continued use of this Permit shall be subject to the regulations of this and any other applicable governmental agency.

6. Issuance of this Permit by the City of San Diego does not authorize the Owner/Permittee for this Permit to violate any Federal, State or City laws, ordinances, regulations or policies including, but not limited to, the Endangered Species Act of 1973 [ESA] and any amendments thereto (16 U.S.C. § 1531 et seq.).

7. The Owner/Permittee shall secure all necessary building permits. The Owner/Permittee is informed that to secure these permits, substantial building modifications and site improvements may be required to comply with applicable building, fire, mechanical, and plumbing codes, and State and Federal disability access laws.

8. Demolition plans shall be in substantial conformity to Exhibit "A." Changes, modifications, or alterations to the construction plans are prohibited unless appropriate application(s) or amendment(s) to this Permit have been granted.

9. All of the conditions contained in this Permit have been considered and were determinednecessary to make the findings required for approval of this Permit. The Permit holder is required to comply with each and every condition in order to maintain the entitlements that are granted by this Permit.

If any condition of this Permit, on a legal challenge by the Owner/Permittee of this Permit, is found or held by a court of competent jurisdiction to be invalid, unenforceable, or unreasonable, this Permit shall be void. However, in such an event, the Owner/Permittee shall have the right, by paying applicable processing fees, to bring a request for a new permit without the "invalid" conditions(s) back to the discretionary body which approved the Permit for a determination by

that body as to whether all of the findings necessary for the issuance of the proposed permit can still be made in the absence of the "invalid" condition(s). Such hearing shall be a hearing de novo, and the discretionary body shall have the absolute right to approve, disapprove, or modify the proposed permit and the condition(s) contained therein.

10. The Owner/Permittee shall defend, indemnify, and hold harmless the City, its agents, officers, and employees from any and all claims, actions, proceedings, damages, judgments, or costs, including attorney's fees, against the City or its agents, officers, or employees, relating to the issuance of this permit including, but not limited to, any action to attack, set aside, void, challenge, or annul this development approval and any environmental document or decision. The City will promptly notify Owner/Permittee of any claim, action, or proceeding and, if the City should fail to cooperate fully in the defense, the Owner/Permittee shall not thereafter be responsible to defend, indemnify, and hold harmless the City or its agents, officers, and employees. The City may elect to conduct its own defense, participate in its own defense, or obtain independent legal counsel in defense of any claim related to this indemnification. In the event of such election, Owner/Permittee shall pay all of the costs related thereto, including without limitation reasonable attorney's fees and costs. In the event of a disagreement between the City and Owner/Permittee regarding litigation issues, the City shall have the authority to control the litigation and make litigation related decisions, including, but not limited to, settlement or other disposition of the matter. However, the Owner/Permittee shall not be required to pay or perform any settlement unless such settlement is approved by Owner/Permittee.

INFORMATION ONLY:

- The issuance of this discretionary use permit alone does not allow the immediate commencement or continued operation of the proposed use on site. The operation allowed by this discretionary use permit may only begin or recommence after all conditions listed on this permit are fully completed and all required ministerial permits have been issued and received final inspection.
- Any party on whom fees, dedications, reservations, or other exactions have been imposed as conditions of approval of this Permit, may protest the imposition within ninety days of the approval of this development permit by filing a written protest with the City Clerk pursuant to California Government Code-section 66020.
- This development may be subject to impact fees at the time of construction permit issuance.

APPROVED by the Planning Commission of the City of San Diego on May 31, 2012.

ATTACHMENT 7A

Permit Type/PTS Approval No.: CDP No. 917658 Date of Approval: May 31, 2012

AUTHENTICATED BY THE CITY OF SAN DIEGO DEVELOPMENT SERVICES DEPARTMENT

Patricia J. FitzGerald Development Project Manager

NOTE: Notary acknowledgment must be attached per Civil Code section 1189 et seq.

The undersigned Owner/Permittee, by execution hereof, agrees to each and every condition of this Permit and promises to perform each and every obligation of Owner/Permittee hereunder.

By_

SANTA MONICA AVENUE, LLC Owner

NOTE: Notary acknowledgments must be attached per Civil Code section 1189 et seq.

By

CG ALAN DEVELOPMENT, LLC Permittee

ATTACHMENT 7B

RECORDING REQUESTED BY CITY OF SAN DIEGO DEVELOPMENT SERVICES PERMIT INTAKE, MAIL STATION 501

WHEN RECORDED MAIL TO PROJECT MANAGEMENT PERMIT CLERK MAIL STATION 501

Draft Permit typical to Lots 45, 46 and 47

SPACE ABOVE THIS LINE FOR RECORDER'S USE

INTERNAL ORDER NUMBER: 24002253

COASTAL DEVELOPMENT PERMIT NO. 917660 VARIANCE NO. 917694 SANTA MONICA PROJECT (LOT 46) - PROJECT NO. 260180 PLANNING COMMISSION DEVELOPMENT SERVICES DEPARTMENT

This Coastal Development Permit No. 917660 and Variance No. 917694 is granted by the Planning Commission of the City of San Diego to SANTA MONICA AVENUE, LLC, Owner, and CG ALAN DEVELOPMENT, LLC, Permittee, pursuant to San Diego Municipal Code [SDMC] Section 126.0701 and Section 126.0805. The 3,492-square-foot project site is located at 4689 Santa Monica Avenue in the RM-1-1 Zone, Coastal Overlay Zone (non-appealable area), Coastal Height Limit Overlay Zone, Airport Approach Overlay Zone, Airport Environs Overlay Zone and the Ocean Beach Emerging Historic District, within the Ocean Beach Precise Plan and Local Coastal Program Land Use Plan. The project site is legally described as Lot 46, Block 25 of Ocean Beach, Map No. 279.

Subject to the terms and conditions set forth in this Permit, permission is granted to Owner/Permittee to construct a single-family residence, described and identified by size, dimension, quantity, type, and location on the approved exhibits [Exhibit "A"] dated May 31, 2012, on file in the Development Services Department.

The project shall include:

- a. Construction of a new 2,196-square-foot single family residence with a 400-square-foot detached, 2-car garage, site walls, fences and other miscellaneous site improvements;
- b. Variance to the RM-1-1 zone to allow the new garage to observe a zero foot side-yard setback where 3'-0" is required;
- c. Landscaping (planting, irrigation and landscape related improvements);

- d. Off-street parking for two (2) vehicles;
- e. Public and private accessory improvements determined by the Development Services Department to be consistent with the land use and development standards for this site in accordance with the adopted community plan, the California Environmental Quality Act [CEQA] and the CEQA Guidelines, the City Engineer's requirements, zoning regulations, conditions of this Permit, and any other applicable regulations of the SDMC.

STANDARD REQUIREMENTS:

1. This permit must be utilized within thirty-six (36) months after the date on which all rights of appeal have expired. If this permit is not utilized in accordance with Chapter 12, Article 6, Division 1 of the SDMC within the 36 month period, this permit shall be void unless an Extension of Time has been granted. Any such Extension of Time must meet all SDMC requirements and applicable guidelines in effect at the time the extension is considered by the appropriate decision maker.

2. No permit for the construction, occupancy, or operation of any facility or improvement described herein shall be granted, nor shall any activity authorized by this Permit be conducted on the premises until:

- a. The Owner/Permittee signs and returns the Permit to the Development Services Department; and
- b. The Permit is recorded in the Office of the San Diego County Recorder.

3. While this Permit is in effect, the subject property shall be used only for the purposes and under the terms and conditions set forth in this Permit unless otherwise authorized by the appropriate City decision maker.

4. This Permit is a covenant running with the subject property and all of the requirements and conditions of this Permit and related documents shall be binding upon the Owner/Permittee and any successor(s) in interest.

5. The continued use of this Permit shall be subject to the regulations of this and any other applicable governmental agency.

6. Issuance of this Permit by the City of San Diego does not authorize the Owner/Permittee for this Permit to violate any Federal, State or City laws, ordinances, regulations or policies including, but not limited to, the Endangered Species Act of 1973 [ESA] and any amendments thereto (16 U.S.C. § 1531 et seq.).

7. The Owner/Permittee shall secure all necessary building permits. The Owner/Permittee is informed that to secure these permits, substantial building modifications and site improvements

may be required to comply with applicable building, fire, mechanical, and plumbing codes, and State and Federal disability access laws.

8. Demolition plans shall be in substantial conformity to Exhibit "A." Changes, modifications, or alterations to the construction plans are prohibited unless appropriate application(s) or amendment(s) to this Permit have been granted.

9. All of the conditions contained in this Permit have been considered and were determinednecessary to make the findings required for approval of this Permit. The Permit holder is required to comply with each and every condition in order to maintain the entitlements that are granted by this Permit.

If any condition of this Permit, on a legal challenge by the Owner/Permittee of this Permit, is found or held by a court of competent jurisdiction to be invalid, unenforceable, or unreasonable, this Permit shall be void. However, in such an event, the Owner/Permittee shall have the right, by paying applicable processing fees, to bring a request for a new permit without the "invalid" conditions(s) back to the discretionary body which approved the Permit for a determination by that body as to whether all of the findings necessary for the issuance of the proposed permit can still be made in the absence of the "invalid" condition(s). Such hearing shall be a hearing de novo, and the discretionary body shall have the absolute right to approve, disapprove, or modify the proposed permit and the condition(s) contained therein.

10. The Owner/Permittee shall defend, indemnify, and hold harmless the City, its agents, officers, and employees from any and all claims, actions, proceedings, damages, judgments, or costs, including attorney's fees, against the City or its agents, officers, or employees, relating to the issuance of this permit including, but not limited to, any action to attack, set aside, void, challenge, or annul this development approval and any environmental document or decision. The City will promptly notify Owner/Permittee of any claim, action, or proceeding and, if the City should fail to cooperate fully in the defense, the Owner/Permittee shall not thereafter be responsible to defend, indemnify, and hold harmless the City or its agents, officers, and employees. The City may elect to conduct its own defense, participate in its own defense, or obtain independent legal counsel in defense of any claim related to this indemnification. In the event of such election, Owner/Permittee shall pay all of the costs related thereto, including without limitation reasonable attorney's fees and costs. In the event of a disagreement between the City and Owner/Permittee regarding litigation issues, the City shall have the authority to control the litigation and make litigation related decisions, including, but not limited to, settlement or other disposition of the matter. However, the Owner/Permittee shall not be required to pay or perform any settlement unless such settlement is approved by Owner/Permittee.

AFFORDABLE HOUSING REQUIREMENTS:

11. Prior to the issuance of any building permits, the Owner/Permittee shall comply with the affordable housing requirements of the City's Inclusionary Affordable Housing Regulations (SDMC § 142.1301 et seq.).

AIRPORT REQUIREMENTS:

12. Prior to submitting building plans to the City for review, the Owner/Permittee shall place a note on all building plans indicating that an avigation easement has been granted across the property to the San Diego County Regional Airport Authority as the operator of the San Diego International Airport (easement accepted by the SDCRAA on March 20, 2008). The note shall include the County Recorder's recording number for the avigation easement.

ENGINEERING REQUIREMENTS:

13. Prior to the issuance of a building permit, the Owner/Permittee shall obtain a bonded grading permit for the grading proposed for this project. All grading shall conform to requirements in accordance with the City of San Diego Municipal Code in a manner satisfactory to the City Engineer.

14. Prior to the issuance of any construction permits, the Owner/Permittee shall submit a Water Pollution Control Plan (WPCP). The WPCP shall be prepared in accordance with the guidelines in Appendix E of the City's Storm Water Standards, satisfactory to the City Engineer.

15. Prior to the issuance of any construction permits, the Owner/Permittee shall incorporate any construction Best Management Practices necessary to comply with Chapter 14, Article 2, Division 1 (Grading Regulations) of the San Diego Municipal Code, into the construction plans or specifications, satisfactory to the City Engineer.

16. The drainage system proposed for this development is private and subject to approval by the City Engineer.

17. Prior to the issuance of any building permits, the Owner/Permittee shall obtain an Encroachment Maintenance and Removal Agreement (EMRA) for the sidewalk underdrains, satisfactory to the City Engineer.

PLANNING/DESIGN REQUIREMENTS:

18. A topographical survey conforming to the provisions of the SDMC may be required if it is determined, during construction, that there may be a conflict between the building(s) under construction and a condition of this Permit or a regulation of the underlying zone. The cost of any such survey shall be borne by the Owner/Permittee.

19. Roof Design: the proposed garage roof overhang shall not to extend beyond the property line.

20. All private outdoor lighting shall be shaded and adjusted to fall on the same premises where such lights are located and in accordance with the applicable regulations in the SDMC.

TRANSPORTATION REQUIREMENTS

21. A minimum of two (2) automobile spaces are required by the Land Development Code. All on-site parking stalls and aisle widths shall be in compliance with requirements of the City's Land Development Code and shall not be converted and/or utilized for any other purpose, unless otherwise authorized in writing by the Development Services Director.

LANDSCAPE REQUIREMENTS:

22. Prior to issuance of any construction permits for public right-of-way improvements, complete landscape construction documents for right-of-way improvements shall be submitted to the City Manager for approval. Improvement plans shall take into account a 40 square foot area around each tree which is unencumbered by utilities. Driveways, utilities, drains, water and sewer laterals shall be designed so as not to prohibit the placement of street trees.

23. Prior to issuance of any construction permits for buildings (including shell), complete landscape and irrigation construction documents consistent with the Land Development Manual: Landscape Standards shall be submitted to the City Manager for approval. The construction documents shall be in substantial conformance with Exhibit 'A,' Landscape Development Plan, on file in the Office of the Development Services Department. Construction plans shall take into account a 40 square foot area around each tree which is unencumbered by hardscape and utilities as set forth under LDC 142.0403(b)5.

24. Prior to issuance of any Certificate of Occupancy, it shall be the responsibility of the Permittee or subsequent Owner to install all required landscape and obtain all required landscape inspections. A "No Fee" Street Tree Permit shall be obtained for the installation, establishment, and on-going maintenance of all street trees.

25. All required landscape shall be maintained in a disease, weed and litter free condition at all times. Severe pruning or "topping" of trees is not permitted. The trees shall be maintained in a safe manner to allow each tree to grow to its mature height and spread.

26. If any required landscape (including existing or new plantings, hardscape, landscape features, etc.) indicated on the approved construction document plans is damaged or removed during demolition or construction, it shall be repaired and/or replaced in kind and equivalent size per the approved documents to the satisfaction of the City Manager within 30 days of damage or Certificate of Occupancy or a Final Landscape Inspection.

WATER AND SEWER UTILITIES REQUIREMENTS:

27. Prior to the issuance of any building permits, the Owner/Permittee shall assure, by permit and bond, the design and construction of any new water and sewer service(s) outside of any driveway, and the disconnection of the existing unused water and sewer services adjacent to the project site, in a manner satisfactory to the Director of Public Utilities and the City Engineer.

28. Prior to the issuance of any certificates of occupancy, all public water and sewer facilities shall be complete and operational in a manner satisfactory to the Director of Public Utilities and the City Engineer.

29. The Owner/Permittee shall design and construct all proposed public water and sewer facilities in accordance with established criteria in the current edition of the City of San Diego Water and Sewer Facility Design Guidelines and City regulations, standards and practices.

INFORMATION ONLY:

- The issuance of this discretionary use permit alone does not allow the immediate commencement or continued operation of the proposed use on site. The operation allowed by this discretionary use permit may only begin or recommence after all conditions listed on this permit are fully completed and all required ministerial permits have been issued and received final inspection.
- Any party on whom fees, dedications, reservations, or other exactions have been imposed as conditions of approval of this Permit, may protest the imposition within ninety days of the approval of this development permit by filing a written protest with the City Clerk pursuant to California Government Code-section 66020.
- This development may be subject to impact fees at the time of construction permit issuance.

APPROVED by the Planning Commission of the City of San Diego on May 31, 2012.

ATTACHMENT 7B

Permit Type/PTS Approval No.: CDP No. 917660/Var No. 917694 Date of Approval: May 31, 2012

AUTHENTICATED BY THE CITY OF SAN DIEGO DEVELOPMENT SERVICES DEPARTMENT

Patricia J. FitzGerald Development Project Manager

NOTE: Notary acknowledgment must be attached per Civil Code section 1189 et seq.

The undersigned Owner/Permittee, by execution hereof, agrees to each and every condition of this Permit and promises to perform each and every obligation of Owner/Permittee hereunder.

By_

SANTA MONICA AVENUE, LLC Owner

NOTE: Notary acknowledgments must be attached per Civil Code section 1189 et seq.

By_

CG ALAN DEVELOPMENT, LLC Permittee

ATTACHMENT 7C

RECORDING REQUESTED BY CITY OF SAN DIEGO DEVELOPMENT SERVICES PERMIT INTAKE, MAIL STATION 501

Draft Permit for Lot 48

WHEN RECORDED MAIL TO PROJECT MANAGEMENT PERMIT CLERK MAIL STATION 501

INTERNAL ORDER NUMBER: 24002253

SPACE ABOVE THIS LINE FOR RECORDER'S USE

COASTAL DEVELOPMENT PERMIT NO. 917662 VARIANCE NO. 917696 SANTA MONICA PROJECT (LOT 48) - PROJECT NO. 260180 PLANNING COMMISSION DEVELOPMENT SERVICES DEPARTMENT

This Coastal Development Permit No. 917662 and Variance No. 917696 is granted by the Planning Commission of the City of San Diego to SANTA MONICA AVENUE, LLC, Owner, and CG ALAN DEVELOPMENT, LLC, Permittee, pursuant to San Diego Municipal Code [SDMC] Section 126.0701 and Section 126.0805. The 3,492-square-foot project site is located at 4689 Santa Monica Avenue in the RM-1-1 Zone, Coastal Overlay Zone (non-appealable area), Coastal Height Limit Overlay Zone, Airport Approach Overlay Zone, Airport Environs Overlay Zone and the Ocean Beach Emerging Historic District, within the Ocean Beach Precise Plan and Local Coastal Program Land Use Plan. The project site is legally described as Lot 48, Block 25 of Ocean Beach, Map No. 279.

Subject to the terms and conditions set forth in this Permit, permission is granted to Owner/Permittee to construct a single-family residence, described and identified by size, dimension, quantity, type, and location on the approved exhibits [Exhibit "A"] dated May 31, 2012, on file in the Development Services Department.

The project shall include:

- a. Construction of a new 2,196-square-foot single family residence with a 400-square-foot detached, 2-car garage, site walls, fences and other miscellaneous site improvements;
- b. Variance to the RM-1-1 zone to allow the new garage to observe a zero foot side-yard setback where 3'-0" is required;
- c. Variance to the RM-1-1 zone to allow the new home to observe a 5'-0" street side-yard setback where 10'-0" is required;

- d. Landscaping (planting, irrigation and landscape related improvements);
- e. Off-street parking for two (2) vehicles;
- f. Public and private accessory improvements determined by the Development Services Department to be consistent with the land use and development standards for this site in accordance with the adopted community plan, the California Environmental Quality Act [CEQA] and the CEQA Guidelines, the City Engineer's requirements, zoning regulations, conditions of this Permit, and any other applicable regulations of the SDMC.

STANDARD REQUIREMENTS:

1. This permit must be utilized within thirty-six (36) months after the date on which all rights of appeal have expired. If this permit is not utilized in accordance with Chapter 12, Article 6, Division 1 of the SDMC within the 36 month period, this permit shall be void unless an Extension of Time has been granted. Any such Extension of Time must meet all SDMC requirements and applicable guidelines in effect at the time the extension is considered by the appropriate decision maker.

2. No permit for the construction, occupancy, or operation of any facility or improvement described herein shall be granted, nor shall any activity authorized by this Permit be conducted on the premises until:

- a. The Owner/Permittee signs and returns the Permit to the Development Services Department; and
- b. The Permit is recorded in the Office of the San Diego County Recorder.

3. While this Permit is in effect, the subject property shall be used only for the purposes and under the terms and conditions set forth in this Permit unless otherwise authorized by the appropriate City decision maker.

4. This Permit is a covenant running with the subject property and all of the requirements and conditions of this Permit and related documents shall be binding upon the Owner/Permittee and any successor(s) in interest.

5. The continued use of this Permit shall be subject to the regulations of this and any other applicable governmental agency.

6. Issuance of this Permit by the City of San Diego does not authorize the Owner/Permittee for this Permit to violate any Federal, State or City laws, ordinances, regulations or policies including, but not limited to, the Endangered Species Act of 1973 [ESA] and any amendments thereto (16 U.S.C. § 1531 et seq.).

7. The Owner/Permittee shall secure all necessary building permits. The Owner/Permittee is informed that to secure these permits, substantial building modifications and site improvements may be required to comply with applicable building, fire, mechanical, and plumbing codes, and State and Federal disability access laws.

8. Demolition plans shall be in substantial conformity to Exhibit "A." Changes, modifications, or alterations to the construction plans are prohibited unless appropriate application(s) or amendment(s) to this Permit have been granted.

9. All of the conditions contained in this Permit have been considered and were determinednecessary to make the findings required for approval of this Permit. The Permit holder is required to comply with each and every condition in order to maintain the entitlements that are granted by this Permit.

If any condition of this Permit, on a legal challenge by the Owner/Permittee of this Permit, is found or held by a court of competent jurisdiction to be invalid, unenforceable, or unreasonable, this Permit shall be void. However, in such an event, the Owner/Permittee shall have the right, by paying applicable processing fees, to bring a request for a new permit without the "invalid" conditions(s) back to the discretionary body which approved the Permit for a determination by that body as to whether all of the findings necessary for the issuance of the proposed permit can still be made in the absence of the "invalid" condition(s). Such hearing shall be a hearing de novo, and the discretionary body shall have the absolute right to approve, disapprove, or modify the proposed permit and the condition(s) contained therein.

10. The Owner/Permittee shall defend, indemnify, and hold harmless the City, its agents, officers, and employees from any and all claims, actions, proceedings, damages, judgments, or costs, including attorney's fees, against the City or its agents, officers, or employees, relating to the issuance of this permit including, but not limited to, any action to attack, set aside, void, challenge, or annul this development approval and any environmental document or decision. The City will promptly notify Owner/Permittee of any claim, action, or proceeding and, if the City should fail to cooperate fully in the defense, the Owner/Permittee shall not thereafter be responsible to defend, indemnify, and hold harmless the City or its agents, officers, and employees. The City may elect to conduct its own defense, participate in its own defense, or obtain independent legal counsel in defense of any claim related to this indemnification. In the event of such election, Owner/Permittee shall pay all of the costs related thereto, including without limitation reasonable attorney's fees and costs. In the event of a disagreement between the City and Owner/Permittee regarding litigation issues, the City shall have the authority to control the litigation and make litigation related decisions, including, but not limited to, settlement or other disposition of the matter. However, the Owner/Permittee shall not be required to pay or perform any settlement unless such settlement is approved by Owner/Permittee.

AFFORDABLE HOUSING REQUIREMENTS:

11. Prior to the issuance of any building permits, the Owner/Permittee shall comply with the affordable housing requirements of the City's Inclusionary Affordable Housing Regulations (SDMC § 142.1301 et seq.).

AIRPORT REQUIREMENTS:

12. Prior to submitting building plans to the City for review, the Owner/Permittee shall place a note on all building plans indicating that an avigation easement has been granted across the property to the San Diego County Regional Airport Authority as the operator of the San Diego International Airport (easement accepted by the SDCRAA on March 20, 2008). The note shall include the County Recorder's recording number for the avigation easement.

ENGINEERING REQUIREMENTS:

13. Prior to the issuance of a building permit, the Owner/Permittee shall obtain a bonded grading permit for the grading proposed for this project. All grading shall conform to requirements in accordance with the City of San Diego Municipal Code in a manner satisfactory to the City Engineer.

14. Prior to the issuance of any construction permits, the Owner/Permittee shall submit a Water Pollution Control Plan (WPCP). The WPCP shall be prepared in accordance with the guidelines in Appendix E of the City's Storm Water Standards, satisfactory to the City Engineer.

15. Prior to the issuance of any construction permits, the Owner/Permittee shall incorporate any construction Best Management Practices necessary to comply with Chapter 14, Article 2, Division 1 (Grading Regulations) of the San Diego Municipal Code, into the construction plans or specifications, satisfactory to the City Engineer.

16. The drainage system proposed for this development is private and subject to approval by the City Engineer.

17. Prior to the issuance of any building permits, the Owner/Permittee shall obtain an Encroachment Maintenance and Removal Agreement (EMRA) for the sidewalk underdrains, satisfactory to the City Engineer.

PLANNING/DESIGN REQUIREMENTS:

18. A topographical survey conforming to the provisions of the SDMC may be required if it is determined, during construction, that there may be a conflict between the building(s) under construction and a condition of this Permit or a regulation of the underlying zone. The cost of any such survey shall be borne by the Owner/Permittee.

19. Roof Design: the proposed garage roof overhang shall not to extend beyond the property line.

20. All private outdoor lighting shall be shaded and adjusted to fall on the same premises where such lights are located and in accordance with the applicable regulations in the SDMC.

TRANSPORTATION REQUIREMENTS

21. A minimum of two (2) automobile spaces are required by the Land Development Code. All on-site parking stalls and aisle widths shall be in compliance with requirements of the City's Land Development Code and shall not be converted and/or utilized for any other purpose, unless otherwise authorized in writing by the Development Services Director.

LANDSCAPE REQUIREMENTS:

22. Prior to issuance of any construction permits for public right-of-way improvements, complete landscape construction documents for right-of-way improvements shall be submitted to the City Manager for approval. Improvement plans shall take into account a 40 square foot area around each tree which is unencumbered by utilities. Driveways, utilities, drains, water and sewer laterals shall be designed so as not to prohibit the placement of street trees.

23. Prior to issuance of any construction permits for buildings (including shell), complete landscape and irrigation construction documents consistent with the Land Development Manual: Landscape Standards shall be submitted to the City Manager for approval. The construction documents shall be in substantial conformance with Exhibit 'A,' Landscape Development Plan, on file in the Office of the Development Services Department. Construction plans shall take into account a 40 square foot area around each tree which is unencumbered by hardscape and utilities as set forth under LDC 142.0403(b)5.

24. Prior to issuance of any Certificate of Occupancy, it shall be the responsibility of the Permittee or subsequent Owner to install all required landscape and obtain all required landscape inspections. A "No Fee" Street Tree Permit shall be obtained for the installation, establishment, and on-going maintenance of all street trees.

25. All required landscape shall be maintained in a disease, weed and litter free condition at all times. Severe pruning or "topping" of trees is not permitted. The trees shall be maintained in a safe manner to allow each tree to grow to its mature height and spread.

26. If any required landscape (including existing or new plantings, hardscape, landscape features, etc.) indicated on the approved construction document plans is damaged or removed during demolition or construction, it shall be repaired and/or replaced in kind and equivalent size per the approved documents to the satisfaction of the City Manager within 30 days of damage or Certificate of Occupancy or a Final Landscape Inspection.

WATER AND SEWER UTILITIES REQUIREMENTS:

27. Prior to the issuance of any building permits, the Owner/Permittee shall assure, by permit and bond, the design and construction of any new water and sewer service(s) outside of any driveway, and the disconnection of the existing unused water and sewer services adjacent to the project site, in a manner satisfactory to the Director of Public Utilities and the City Engineer.

28. Prior to the issuance of any certificates of occupancy, all public water and sewer facilities shall be complete and operational in a manner satisfactory to the Director of Public Utilities and the City Engineer.

29. The Owner/Permittee shall design and construct all proposed public water and sewer facilities in accordance with established criteria in the current edition of the City of San Diego Water and Sewer Facility Design Guidelines and City regulations, standards and practices.

INFORMATION ONLY:

- The issuance of this discretionary use permit alone does not allow the immediate commencement or continued operation of the proposed use on site. The operation allowed by this discretionary use permit may only begin or recommence after all conditions listed on this permit are fully completed and all required ministerial permits have been issued and received final inspection.
- Any party on whom fees, dedications, reservations, or other exactions have been imposed as conditions of approval of this Permit, may protest the imposition within ninety days of the approval of this development permit by filing a written protest with the City Clerk pursuant to California Government Code-section 66020.
- This development may be subject to impact fees at the time of construction permit issuance.

APPROVED by the Planning Commission of the City of San Diego on May 31, 2012.

Permit Type/PTS Approval No.: CDP No. 917662/Var No. 917696 Date of Approval: May 31, 2012

AUTHENTICATED BY THE CITY OF SAN DIEGO DEVELOPMENT SERVICES DEPARTMENT

Patricia J. FitzGerald Development Project Manager

NOTE: Notary acknowledgment must be attached per Civil Code section 1189 et seq.

The undersigned Owner/Permittee, by execution hereof, agrees to each and every condition of this Permit and promises to perform each and every obligation of Owner/Permittee hereunder.

By_

SANTA MONICA AVENUE, LLC Owner

NOTE: Notary acknowledgments must be attached per Civil Code section 1189 et seq.

By

CG ALAN DEVELOPMENT, LLC Permittee

PLANNING COMMISSION RESOLUTION NO. _____ COASTAL DEVELOPMENT PERMIT NO. 917658 (LOTS 45-48) COASTAL DEVELOPMENT PERMIT NO. 917659/ VARIANCE NO. 917693 (LOT 45) COASTAL DEVELOPMENT PERMIT NO. 917660/ VARIANCE NO. 917694 (LOT 46) COASTAL DEVELOPMENT PERMIT NO. 917661/ VARIANCE NO. 917695 (LOT 47) COASTAL DEVELOPMENT PERMIT NO. 917662/ VARIANCE NO. 917696 (LOT 48) SANTA MONICA PROJECT (LOTS 45-48) - PROJECT NO. 237746 DEVELOPMENT SERVICES DEPARTMENT

WHEREAS, SANTA MONICA AVENUE, LLC, Owner, and CG Alan Development, LLC, Permittee, filed an application with the City of San Diego for a Coastal Development Permits and Variances to demolish an existing daycare structure on a 13,968-square-foot (0.32 acre) project site comprised of four adjacent 3,492-square-foot lots and construct four (4) 2,196-square-foot single family residences with 400-square-foot detached, 2-car garages, one on each lot [as described in and by reference to the approved Exhibits "A" and corresponding conditions of approval for the associated Coastal Development Permit No. 917658 (Lots 45-48), Coastal Development Permit No. 917659/ Variance No. 917693 (Lot 45), Coastal Development Permit No. 917661/ Variance No. 917695 (Lot 47), Coastal Development Permit No. 917662/ Variance No. 917696 (Lot 48)]; and

WHEREAS, the project site is located at 4689 Santa Monica Avenue in the RM-1-1 Zone, Coastal Overlay Zone (non-appealable area), Coastal Height Limit Overlay Zone, Airport Approach Overlay Zone, Airport Environs Overlay Zone and the Ocean Beach Emerging Historic District, within the Ocean Beach Precise Plan and Local Coastal Program Land Use Plan; and

WHEREAS, the project site is legally described as Lots 45, 46, 47 and 48, Block 25 of Ocean Beach, Map No. 279; and

WHEREAS, on March 9, 2012 the City of San Diego, as Lead Agency, through the Development Services Department, made and issued an Environmental Determination that the project is exempt from the California Environmental Quality Act (CEQA) (Public Resources Code section 21000 et. seq.) under CEQA Guideline Section 15301(1) (Existing Facilities) and Section 15303 (New Construction) of the State CEQA Guidelines, and there was no appeal of the Environmental Determination filed within the time period provided by San Diego Municipal Code Section 112.0520; and

WHEREAS, on March 28, 2012, the Hearing Officer of the City of San Diego approved Coastal Development Permit No. 917658 (Lots 45-48), Coastal Development Permit No. 917659/ Variance No. 917693 (Lot 45), Coastal Development Permit No. 917660/ Variance No. 917694 (Lot 46), Coastal Development Permit No. 917661/ Variance No. 917695 (Lot 47), Coastal Development Permit No. 917662/ Variance No. 917696 (Lot 48) pursuant to the Land Development Code of the City of San Diego; and

WHEREAS, on April 10, 2012, appeals of the Hearing Officer's decision were filed pursuant to the Land Development Code of the City of San Diego;

NOW, THEREFORE,

BE IT RESOLVED by the Planning Commission of the City of San Diego as follows:

That the Hearing Officer adopts the following written Findings, dated May 31, 2012.

FINDINGS:

A. Coastal Development Permit - Section 126.0708

1. THE PROPOSED COASTAL DEVELOPMENT WILL NOT ENCROACH UPON ANY EXISTING PHYSICAL ACCESSWAY THAT IS LEGALLY USED BY THE PUBLIC OR ANY PROPOSED PUBLIC ACCESSWAY IDENTIFIED IN A LOCAL COASTAL PROGRAM LAND USE PLAN; AND THE PROPOSED COASTAL DEVELOPMENT WILL ENHANCE AND PROTECT PUBLIC VIEWS TO AND ALONG THE OCEAN AND OTHER SCENIC COASTAL AREAS AS SPECIFIED IN THE LOCAL COASTAL PROGRAM LAND USE PLAN.

The project proposes demolition of the existing daycare structure on site and construction of four (4) new 2,196-square-foot single-family residences with detached 400-square-foot 2-car garages and will be located on each of the four (4) existing lots. The project includes variances to the RM-1-1 zone to allow the new garages to observe a zero foot side-yard setback where 3'-0" is required, and for the new structure on Lot No. 48 to observe a 5'-0" street yard setback where 10'-0" is required. The project site is located at 4689 Santa Monica Avenue in the RM-1-1 Zone, Coastal Overlay Zone (non-appealable area), Coastal Height Limit Overlay Zone, Airport Approach Overlay Zone, Airport Environs Overlay Zone and the Ocean Beach Emerging Historic District, within the Ocean Beach Precise Plan and Local Coastal Program Land Use Plan.

The project is located approximately 4 blocks from the Pacific Ocean and does not contain any existing physical access way utilized by the general public to and along the ocean and other scenic coastal areas. The proposed site is not identified in the Ocean Beach Precise Plan or Local Coastal Program Land Use Plan as a proposed access way to be utilized by the general public for providing access to the ocean or other coastal scenic area, and existing coastal access in the area will not be affected by the project in any way. Existing views from public vantage points to and along the ocean, and other scenic coastal areas will not be encroached upon as a result of the proposed development.

2. THE PROPOSED COASTAL DEVELOPMENT WILL NOT ADVERSELY AFFECT ENVIRONMENTALLY SENSITIVE LANDS.

The project proposes demolition of the existing daycare structure on site and construction of four (4) new 2,196-square-foot single-family residences with detached 400-square-foot 2-car garages and will be located on each of the four (4) existing lots. The project includes variances to the RM-1-1 zone to allow the new garages to observe a zero foot side-yard setback where 3'-0" is required, and for the new structure on Lot No. 48 to observe a 5'-0" street yard setback where 10'-0" is required. The project site does not contain environmentally sensitive lands, therefore, the project will not adversely affect these resources. The City of San Diego has conducted a complete review of this site and has determined the project is exempt pursuant to Section

15301(1) (Existing Facilities) and Section 15303 (New Construction) of the State CEQA Guidelines of the California Environmental Quality Act (CEQA), and that there are no environmental issues. The proposed coastal development will not adversely affect environmentally sensitive lands.

3. THE PROPOSED COASTAL DEVELOPMENT IS IN CONFORMITY WITH THE CERTIFIED LOCAL COASTAL PROGRAM LAND USE PLAN AND COMPLIES WITH ALL REGULATIONS OF THE CERTIFIED IMPLEMENTATION PROGRAM.

The project proposes demolition of the existing daycare structure on site and construction of four (4) new 2,196-square-foot single-family residences with detached 400-square-foot 2-car garages and will be located on each of the four (4) existing lots. The project includes variances to the RM-1-1 zone to allow the new garages to observe a zero foot side-vard setback where 3'-0" is required, and for the new structure on Lot No. 48 to observe a 5'-0" street yard setback where 10'-0" is required. The project site is located at 4689 Santa Monica Avenue in the RM-1-1 Zone, Coastal Overlay Zone (non-appealable area) and Coastal Height Limit Overlay Zone within the Ocean Beach Precise Plan and Local Coastal Program Land Use Plan. Ebers Street is not designated as a physical accessway or as a visual access corridor within the adopted Ocean Beach Precise Plan/LCP, and no public view or public access to the water would be adversely affected by the approval of this development. The subject property is surrounded by single and multifamily residential development, and the proposed development project meets all applicable regulations and policy documents, excepting the proposed setback variances as allowed under SDMC Section 126.0805. The project is consistent with the recommended land use, design guidelines, and development standards in effect for this site per the adopted Ocean Beach Precise Plan/LCP, the Progress Guide and General Plan.

4. FOR EVERY COASTAL DEVELOPMENT PERMIT ISSUED FOR ANY COASTAL DEVELOPMENT BETWEEN THE NEAREST PUBLIC ROAD AND THE SEA OR THE SHORELINE OF ANY BODY OF WATER LOCATED WITHIN THE COASTAL OVERLAY ZONE THE COASTAL DEVELOPMENT IS IN CONFORMITY WITH THE PUBLIC ACCESS AND PUBLIC RECREATION POLICIES OF CHAPTER 3 OF THE CALIFORNIA COASTAL ACT.

The project proposes demolition of the existing daycare structure on site and construction of four (4) new 2,196-square-foot single-family residences with detached 400-square-foot 2-car garages and will be located on each of the four (4) existing lots. The project includes variances to the RM-1-1 zone to allow the new garages to observe a zero foot side-yard setback where 3'-0" is required, and for the new structure on Lot No. 48 to observe a 5'-0" street yard setback where 10'-0" is required. The project site is located at 4689 Santa Monica Avenue in the RM-1-1 Zone, Coastal Overlay Zone (non-appealable area) and Coastal Height Limit Overlay Zone within the Ocean Beach Precise Plan and Local Coastal Program Land Use Plan. The project site is located approximately 4 blocks from the Pacific Ocean; no public view or public access to the water, public recreation facilities or public parking facilities would be adversely affected by the approval of this development. As the proposed site is not between the nearest public road and the sea or the shoreline of any body of water located within the Coastal Overlay Zone, the project will have no effect upon public access. Therefore, development is in conformity with the public access and public recreation policies of Chapter 3 of the California Coastal Act.

B. Variance Findings – Municipal Code Section 126.0805:

1. THERE ARE SPECIAL CIRCUMSTANCES OR CONDITIONS APPLYING TO THE LAND OR PREMISES FOR WHICH THE VARIANCE IS SOUGHT THAT ARE PECULIAR TO THE LAND OR PREMISES AND DO NOT APPLY GENERALLY TO THE LAND OR PREMISES IN THE NEIGHBORHOOD, AND THESE CONDITIONS HAVE NOT RESULTED FROM ANY ACT OF THE APPLICANT AFTER THE ADOPTION OF THE APPLICABLE ZONE REGULATIONS.

The project proposes demolition of the existing daycare structure on site and construction of four (4) new 2,196-square-foot single-family residences with detached 400-square-foot 2-car garages and will be located on each of the four (4) existing lots. The project includes variances to the RM-1-1 zone to allow the new garages to observe a zero foot side-yard setback where 3'-0" is required, and for the new structure on Lot No. 48 to observe a 5'-0" street yard setback where 10'-0" is required. The project site is located in the RM-1-1 Zone which has a minimum lot size of 6,000 square feet for newly-created lots. The site is comprised of 4 legal lots, each substandard in width and lot size due their subdivision in 1887, prior to current zoning standards. At 24.95 feet wide each, Lots 45, 46 and 47 are approximately half the width of the current 50 foot minimum width requirement of the RM-1-1 zone; and as a corner lot, Lot 48's existing width of 24.95 feet is less than half the width of the current 55-foot minimum width requirement for corner lots in the RM-1-1 zone. The Municipal Code requires two-off street parking spaces for each residential unit. A twocar garage cannot meet the required 3'-0" side setback requirements for this zone as a typical 2 car garage is approximately 20 feet in width (parking spaces within a garage need to be 9'-6" wide due to the adjacent walls), leaving 5'-0" of unencumbered lot width remaining. The residences will otherwise meet the minimum setbacks, except the home on Lot No. 48, which will observe a 5'-0" setback instead of the 10'-0" typically required for a street-yard. The special conditions outlined above are peculiar to the land or premises and do not apply generally to the land or premises in the neighborhood. These conditions have not resulted from any act of the applicant after the adoption of the applicable RM-1-1 zone regulations.

2. THE CIRCUMSTANCES OR CONDITIONS ARE SUCH THAT THE STRICT APPLICATION OF THE REGULATIONS OF THE LAND DEVELOPMENT CODE WOULD DEPRIVE THE APPLICANT OF REASONABLE USE OF THE LAND OR PREMISES AND THE VARIANCE GRANTED BY THE CITY IS THE MINIMUM VARIANCE THAT WILL PERMIT THE REASONABLE USE OF THE LAND OR PREMISES.

The project proposes demolition of the existing daycare structure on site and construction of four (4) new 2,196-square-foot single-family residences with detached 400-square-foot 2-car garages and will be located on each of the four (4) existing lots. The project includes variances to the RM-1-1 zone to allow the new garages to observe a zero foot side-yard setback where 3'-0" is required, and for the new structure on Lot No. 48 to observe a 5'-0" street yard setback where 10'-0" is required. The project site is located in the RM-1-1 Zone which has a minimum lot size of 6,000 square feet for newly-created lots. The site is comprised of 4 legal lots, each substandard in width and lot size due their subdivision in 1887, prior to current zoning standards. At 24.95 feet wide each, Lots 45, 46 and 47 are approximately half the width of the current 50 foot minimum width

requirement of the RM-1-1 zone; and as a corner lot, Lot 48's existing width of 24.95 feet is less than half the width of the current 55-foot minimum width requirement for corner lots in the RM-1-1 zone. The Municipal Code requires two-off street parking spaces for each residential unit. A two-car garage cannot meet the required 3'-0" side setback requirements for this zone as a typical 2 car garage is approximately 20 feet in width. The site constraints outlined above are such that the strict application of the regulations of the land development code would deprive the applicant of reasonable use of the land or premises (a home with off-site parking and pedestrian access) and the variances granted by the City is the minimum variance that will permit the reasonable use of the land or premises.

3. THE GRANTING OF THE VARIANCE WILL BE IN HARMONY WITH THE GENERAL PURPOSE AND INTENT OF THE REGULATIONS AND WILL NOT BE DETRIMENTAL TO THE PUBLIC HEALTH, SAFETY, OR WELFARE.

The project proposes demolition of the existing daycare structure on site and construction of four (4) new 2,196-square-foot single-family residences with detached 400-square-foot 2-car garages and will be located on each of the four (4) existing lots. The project includes variances to the RM-1-1 zone to allow the new garages to observe a zero foot side-vard setback where 3'-0" is required. and for the new structure on Lot No. 48 to observe a 5'-0" street yard setback where 10'-0" is required. The project site is located in the RM-1-1 Zone which has a minimum lot size of 6,000 square feet for newly-created lots. The site is comprised of 4 legal lots, each substandard in width and lot size due their subdivision in 1887, prior to current zoning standards. At 24.95 feet wide each, Lots 45, 46 and 47 are approximately half the width of the current 50 foot minimum width requirement of the RM-1-1 zone; and as a corner lot, Lot 48's existing width of 24.95 feet is less than half the width of the current 55-foot minimum width requirement for corner lots in the RM-1-1 zone. Existing residential structures on property immediately to the south (1917 Ebers Street), and property to the north (2076 Ebers Street), both observe reduced street-side setbacks where 10 feet is required, so the proposed street vard variance for Lot 48 will be in line with the current development pattern along this portion of Ebers Street. The granting of the variances will be in harmony with the general purpose and intent of the regulations, will not be detrimental to the public health, safety, or welfare and will not result in adverse impacts to the neighborhood. The zero foot setbacks will not be visible to the general public as they occur only at the one story garages in the rear portion of the lots at the alley, and will meet the pattern of garage location on the adjacent property where the garage is shifted to the easterly side of the lot, also abutting its easterly neighbor.

4. THE GRANTING OF THE VARIANCE WILL NOT ADVERSELY AFFECT THE APPLICABLE LAND USE PLAN. IF THE VARIANCE IS BEING SOUGHT IN CONJUNCTION WITH ANY PROPOSED COASTAL DEVELOPMENT, THE REQUIRED FINDING SHALL SPECIFY THAT GRANTING OF THE VARIANCE CONFORMS WITH, AND IS ADEQUATE TO CARRY OUT, THE PROVISIONS OF THE CERTIFIED LAND USE PLAN.

The project proposes demolition of the existing daycare structure on site and construction of four (4) new 2,196-square-foot single-family residences with detached 400-square-foot 2-car garages and will be located on each of the four (4) existing lots. The project includes variances to the RM-1-1 zone to allow the new garages to observe a zero foot side-yard setback where 3'-0" is required, and for the new structure on Lot No. 48 to observe a 5'-0" street yard setback where 10'-0" is

required. Granting of the requested variances will not adversely affect, will conform with, and will adequate carry out the provisions of the City of San Diego's Progress Guide and General Plan and the Ocean Beach Precise Plan and Local Coastal Program Land Use Plan, which designate the project site for residential use and supports the provision of adequate on-site parking.

BE IT FURTHER RESOLVED that, based on the findings hereinbefore adopted by the Hearing Officer, Coastal Development Permit No. 917658 (Lots 45-48), Coastal Development Permit No. 917659/ Variance No. 917693 (Lot 45), Coastal Development Permit No. 917660/ Variance No. 917694 (Lot 46), Coastal Development Permit No. 917661/ Variance No. 917695 (Lot 47), and Coastal Development Permit No. 917662/ Variance No. 917696 (Lot 48) are hereby GRANTED by the Hearing Officer to the referenced Owner/Permittee, in the form, exhibits, terms and conditions as set forth in Coastal Development Permit No. 917658 (Lots 45-48), Coastal Development Permit No. 917659/ Variance No. 917693 (Lot 45), Coastal Development Permit No. 917660/ Variance No. 917694 (Lot 46), Coastal Development Permit No. 917661/ Variance No. 917695 (Lot 47) and Coastal Development Permit No. 917662/ Variance No. 9176661/ Variance No. 917695 (Lot 47) and Coastal Development Permit No. 917662/ Variance No. 917696 (Lot 48), copies of which is attached hereto and made a part hereof.

Patricia J. FitzGerald Development Project Manager Development Services

Adopted on: May 31, 2012

Job Order No. 24002253

NOTICE OF EXEMPTION

(Check one or both)

TO:

X RECORDER/COUNTY CLERK P.O. BOX 1750, MS A-33 1600 PACIFIC HWY, ROOM 260 SAN DIEGO, CA 92101-2422 FROM: CITY OF SAN DIEGO DEVELOPMENT SERVICES DEPARTMENT 1222 FIRST AVENUE, MS 501 SAN DIEGO, CA 92101

OFFICE OF PLANNING AND RESEARCH 1400 TENTH STREET, ROOM 121 SACRAMENTO, CA 95814

PROJECT NO.: 260180

PROJECT TITLE: SANTA MONICA PROJECT

PROJECT LOCATION-SPECIFIC: 4689 Santa Monica Avenue, San Diego, CA 92107 (Lots 45-48 of Block 25 of Map 279)

PROJECT LOCATION-CITY/COUNTY: San Diego/San Diego

DESCRIPTION OF NATURE AND PURPOSE OF THE PROJECT: An application for a Coastal Development Permit (CDP) and Variance (for reduced rear/side yard setbacks) to construct four (4) 2,196-square-foot single dwelling units with four (4) detached 2-car garages. Each new dwelling unit would be built on adjacent 0.08 acre sites located at 4689 Santa Monica Ave in the RM-1-1 Zone, Coastal Overlay (non-appealable), Coastal Height Limit, FAA Part 77, Airport Influence Area, and Airport Approach zones in Council District 2 within the Ocean Beach Community Planning Area.

NAME OF PUBLIC AGENCY APPROVING PROJECT: City of San Diego

NAME OF PERSON OR AGENCY CARRYING OUT PROJECT: Janay Kruger

4660 La Jolla Village Drive Suite 1080 La Jolla, CA 92037 858-454-4326

EXEMPT STATUS: (CHECK ONE)

- () MINISTERIAL (SEC. 21080(b)(1); 15268);
- () DECLARED EMERGENCY (SEC. 21080(b)(3); 15269(a));
- () EMERGENCY PROJECT (SEC. 21080(b)(4); 15269 (b)(c))
- (X) CATEGORICAL EXEMPTION: 15301(1), Existing Facilities demolition and 15303 New construction
- () STATUTORY EXEMPTIONS:

REASONS WHY PROJECT IS EXEMPT: This project is exempt because the existing structure, which was reviewed by the City of San Diego's Historical Resources staff in accordance with the Historical Resources Guidelines, is not historic, minimal grading is proposed, and no additional parking or outside improvements are required. In addition the project meets the criteria set forth in CEQA section 15301(l), which allows for demolition of existing facilities and 15303 New Construction, and where the exceptions listed in CEQA section 15300.2 would not apply. Therefore, no adverse impacts would occur.

LEAD AGENCY CONTACT PERSON: Lizzi

TELEPHONE: (619) 619-446-5159

IF FILED BY APPLICANT:

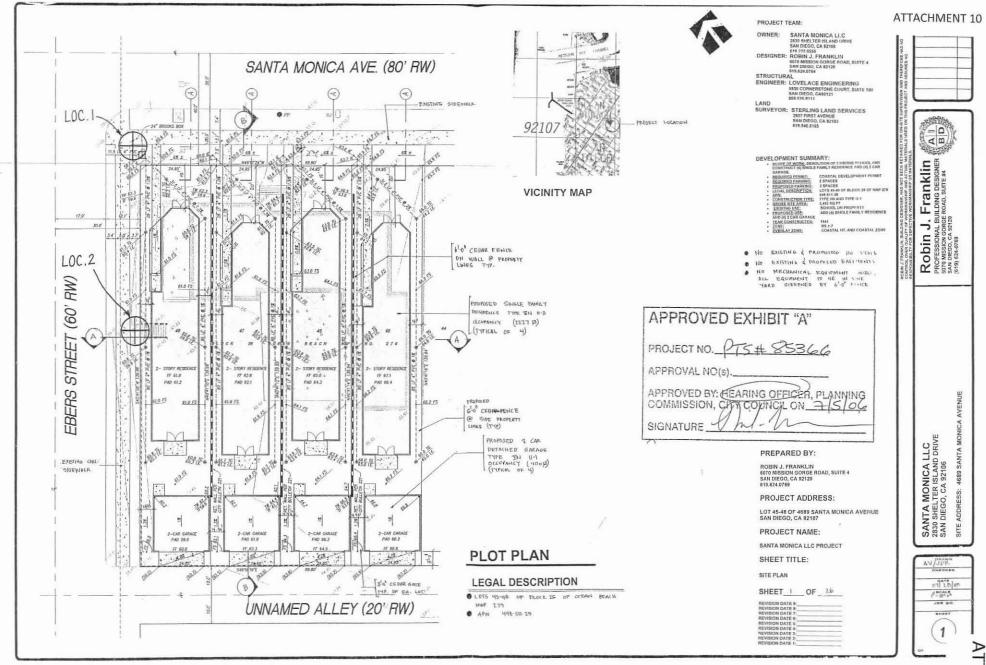
- 1. ATTACH CERTIFIED DOCUMENT OF EXEMPTION FINDING.
- HAS A NOTICE OF EXEMPTION BEEN FILED BY THE PUBLIC AGENCY APPROVING THE PROJECT?
 () YES
 () NO

IT IS HEREBY CERTIFIED THAT THE CITY OF SAN DIEGO HAS DETERMINED THE ABOVE ACTIVITY TO BE EXEMPT FROM CEQA

Senv Harn NATURE/TITLE

CHECK ONE: (X) SIGNED BY LEAD AGENCY () SIGNED BY APPLICANT

DATE RECEIVED FOR FILING WITH COUNTY CLERK OR OPR:



Develo 1222 P San Di	San Diego opment Services First Ave., MS-302 ego, CA 92101 146-5000	Ow	nership Disclosure Statement
	priate box for type of approval (s) requ int Permit 「Site Development Perm p 「Vesting Tentative Map 」 Map		
Project Title 4689 S	anta Monica	6	Project No. For City Use Only 2-60150
Project Address: 468.9	anta Monica Santa Monica	8	
Part I - To be completed w	hen property is held by Individu	al(s)	
below the owner(s) and tenant who have an interest in the pro- individuals who own the proper from the Assistant Executive D Development Agreement (DDA Manager of any changes in ow	(s) (if applicable) of the above referen perty, recorded or otherwise, and state tty). <u>A signature is required of at least</u> irector of the San Diego Redevelopme above approved / executed by the nership during the time the application nirty days prior to any public hearing ay in the hearing process.	ced property. The list must include the type of property interest (e.g., <u>one of the property owners</u> . Atta- nt Agency shall be required for all the City Council. Note: The appli- is being processed or considered	cumbrance against the property. Please list the he names and addresses of all persons tenants who will benefit from the permit, all ach additional pages if needed. A signature project parcels for which a Disposition and cant is responsible for notifying the Project d. Changes in ownership are to be given to to provide accurate and current ownership
Name of Individual (type or	print):	Name of Individual (typ	e or print):
Owner Tenant/Les	see 🔽 Redevelopment Agency	Owner Tenan	/Lessee Redevelopment Agency
Street Address:		Street Address:	
City/State/Zip:		City/State/Zip:	
Phone No:	Fax No:	Phone No:	Fax No:
Signature :	Date:	Signature :	Date:
Name of Individual (type or	- print):	Name of Individual (typ	e or print):
Owner Tenant/Less	see TRedevelopment Agency		Lessee / Redevelopment Agency
Street Address:		Street Address:	
City/State/Zip:		City/State/Zip:	
Phone No:	Fax No:	Phone No:	Fax No:
Signature :	Date:	Signature :	Date:

Printed on recycled paper. Visit our web site at <u>www.sandiego.gov/development-services</u> Upon request, this information is available in alternative formats for persons with disabilities.

C	· (ATTACHMENT 11
Project Title: 489 Santa Monica		Project I
Part II - To be completed when property is held by a co	prporation or partnership	
Legal Status (please check):		
Corporation Limited Liability -or- Ceneral) Wi	at State? Corporate Identifi	ication No
By signing the Ownership Disclosure Statement, the owner as identified above, will be filed with the City of San Diego the property. Please list below the names, titles and addre otherwise, and state the type of property interest (e.g., ten in a partnership who own the property). A signature is rea property. Attach additional pages if needed. Note: The ap ownership during the time the application is being process Manager at least thirty days prior to any public hearing on information could result in a delay in the hearing process.	on the subject property with the interesses of all persons who have an intrants who will benefit from the permit uired of at least one of the corporate plicant is responsible for notifying the ed or considered. Changes in owne the subject property. Failure to prov	ent to record an encumbrance against terest in the property, recorded or a all corporate officers, and all partners <u>e officers or partners who own the</u> e Project Manager of any changes in ership are to be given to the Project vide accurate and current ownership
Corporate/Partnership Name (type or print):	Corporate/Partnership Na	me (type or print):
Xowner Tenant/Lessee	 └── Owner └── Tenant/	Lessee
	Street Address:	
	City/State/Zip:	1 • • • • • • • • • • • • • • • • • • •
City/State/Zip: San Diego, CA 92131 Phone No: 858 220 6241 Fax No: 558 3	Phone No:	Fax No:
858 2 20 6241 ,858	97 [[?]	30 EM-DOL23EH3
Name of Corporate Officer/Partner (type or print):	Name of Corporate Officer/Pa Fermania Title (type or print):	artner (type or print):
Title (type or print):	Title (type or print):	
Signature : Date: (0/17/	Signature :	Date:
Corporate/Partnership Name (type or print):	Corporate/Partnership Na	me (type or print):
C, Owner Tenant/Lessee	Owner Tenant/	/Lessee
Street Address:	Street Address:	
City/State/Zip:	City/State/Zip:	
Phone No: Fax No:	Phone No:	Fax No:
Name of Corporate Officer/Partner (type or print):	Name of Corporate Officer/Pa	artner (type or print):
Title (type or print):	Title (type or print):	
Signature : Date:	Signature :	Date:
Corporate/Partnership Name (type or print):	Corporate/Partnership Na	me (type or print):
Owner Tenant/Lessee	Owner Tenant	/Lessee
Street Address:	Street Address:	
City/State/Zip:	City/State/Zip:	
Phone No: Fax No:	Phone No:	Fax No:
Name of Corporate Officer/Partner (type or print):	Name of Corporate Officer/Pa	artner (type or print):
Title (type or print):	Title (type or print):	
Signature : Date:	Signature :	Date:

THE CITY OF SAN Dieses	City of San Diego Development Services 1222 First Ave., MS-302 San Diego, CA 92101 (619) 446-5000	Ownership Disclosur Statemen
Neighborhood Dev	k appropriate box for type of approval (s) request elopment Permit Site Development Permit tive Map Vesting Tentative Mep Map Wa	ted: T Neighborhood Use Permit Coastal Development Permit Planned Development Permit Conditional Use Permit aiver C Land Use Plan Amendment • Cother
Project Title		Project No. For City Use Only
4689 Santa Monio	a Ave	
roject Address:		
4689 Santa Monic	ca Ave, San Diego, CA 92107	
t Ta ba cample	eted when property is held by Individual	/m)
ove, will be filed with low the owner(s) and to have an Interest in dividuals who own the im the Assistant Exect evelopment Agreemen anager of any change a Project, Manager et	the City of San Diego on the subject property, tenant(s) (if applicable) of the above reference the property, recorded or otherwise, and state th property). A signature is required of at least or utive Director of the San Diego Redevelopment of (DDA) has been approved / executed by the s in ownership during the time the application is least thirty days prior to any public hearing on in a delay in the hearing process.	ige that an application for a permit, map or other matter, as identified with the intent to record an encumbrance against the property. Please list d property. The list must include the names and addresses of all persons to type of property interest (e.g., tenants who will benefit from the permit, all <u>ne of the property owners</u> . Attach additional pages if needed. A signature Agency shall be required for all project parcels for which a Disposition and City Council. Note: The applicant is responsible for notifying the Project being processed or considered. Changes in ownership are to be given to the subject property. Failure to provide accurate and current ownership
lame of Individual (type or print):	Name of Individual (type or print):
	ent/2 arcae	
Owner Ten	ant/Lessee Redevelopment Agency	Owner Tenant/Lessee Redevelopment Agency
Owner Ten	ant/Lessee Redevelopment Agency	Cwner Tenant/Lessee Redevelopment Agency Street Address:
Owner Ten	ant/Lessee Redevelopment Agency	Owner Tenant/Lessee Redevelopment Agency Street Address: City/State/Zip:
Owner Ten Street Address: City/State/Zip:	ant/Lessee Redevelopment Agency Fax No:	Cwner Tenant/Lessee Redevelopment Agency Street Address:
Owner Ten Street Address: City/State/Zip: Phone No:		Owner Tenant/Lessee Redevelopment Agency Street Address; City/State/Zip;
Owner Ten Street Address: City/State/Zip: Phone No: Signature :	Fax No: Date;	Owner Tenant/Lessee Redevelopment Agency Street Address; City/State/Zip; Phone No: Fax No:
Owner Ten Street Address: City/State/Zip: Phone No: Signature :	Fax No: Date;	Owner Tenant/Lessee Redevelopment Agency Street Address: City/State/Zip: Phone No: Fax No: Stignature : Date:
Owner Ten Street Address: City/State/Zip: Phone No: Signature : Name of Individual (Owner Tene	Fax No: Date; type or print):	Owner Tenant/Lessee Redevelopment Agency Street Address; City/State/Zip: Phone No: Fax No: Signature : Date: Name of Individual (type or print):
Owner Ten Street Address: City/State/Zip: Phone No: Signature : Name of Individual (Owner Tens Street Address:	Fax No: Date; type or print):	Owner Tenant/Lessee Redevelopment Agency Street Address; City/State/Zip: Phone No: Fax No: Stignature : Date: Name of Individual (type or print): Tenant/Lessee Covner Tenant/Lessee Redevelopment Agency
Owner Ten Street Address: Street Address: Dity/State/Zip: Street Address: Name of Individual (Tens Street Address: Tens Street Address: Street Address: Dity/State/Zip: Dity/State/Zip:	Fax No: Date; type or print):	Owner Tenant/Lessee Redevelopment Agency Street Address: City/State/Zip: Phone No: Fax No: Signature : Date: Name of Individual (type or print): Tenant/Lessee Covner Tenant/Lessee Redevelopment Agency Street Address: Street Address:
Owner Ten Street Address: City/State/Zip: Phone No: Signature :	Fax No: Date; type or print): ant/Lessee Redevelopment Agency	Owner Tenant/Leesse Redevelopment Agency Street Address: City/State/Zip: Phone No: Fax No: Stignature : Date: Name of Individual (type or print): Tenant/Lessee Cover Tenant/Lessee Street Address: City/State/Zip:
Owner Ten Street Address: Street Address: Dity/State/Zip: Street Address: Name of Individual (Tens Street Address: City/State/Zip: Dity/State/Zip: Dity/State/Zip: Dity/State/Zip: Dity/State/Zip: Dity/State/Zip: Dity/State/Zip:	Fax No: Date: type or print): ant/Lessee Redevelopment Agency Fax No:	Owner Tenant/Lessee Redevelopment Agency Street Address: City/State/Zip: Phone No: Fax No: Stginature : Date: Name of Individual (type or print): Tenant/Lessee Cowner Tenant/Lessee Street Address: City/State/Zip: Phone No: Fax No:
Owner Ten Street Address: Street Address: Sity/State/Zip: Street Address: Name of Individual (Owner Tens Street Address: Street Address: Street Address: Street Address: Street Address: Street Address:	Fax No: Date: type or print): ant/Lessee Redevelopment Agency Fax No:	Owner Tenant/Lessee Redevelopment Agency Street Address: City/State/Zip: Phone No: Fax No: Stignature : Date: Name of Individual (type or print): Tenant/Lessee Cowner Tenant/Lessee Street Address: City/State/Zip: Phone No: Fax No:

Printed on recycled paper, Visit our web site at <u>www.sandiego.gov/development-services</u> Upon request, this information is available in alternative formats for persons with disabilities.

4 ⁴	ATTACHMENT 11
Project Title:	Projec
Part II - To be completed when property is held by a corporati	ion or partnership
Legal Status (please check):	• Se
Corporation K Limited Liability -or- General) What State	e? Corporate Identification No
By signing the Ownership Disclosure Statement, the owner(s) ack as identified above, will be filed with the City of San Diego on the the property Please list below the names, titles and addresses of otherwise, and state the type of property interest (e.g., tenants wh in a partnership who own the property). A signature is required of property. Attach additional pages if needed. Note: The applicant is ownership during the time the application is being processed or or Manager at least thirty days prior to any public hearing on the sub information could result in a delay in the hearing process. Additional additional process.	subject property with the intent to record an encumbrance against if all persons who have an interest in the property, recorded or o will benefit from the permit, all corporate officers, and all partners if at least one of the corporate officers or partners who own the s responsible for notifying the Project Manager of any changes in possidered. Changes in ownership are to be given to the Project ject property. Failure to provide accurate and current ownership
Corporate/Partnership Name (type or print): Santa Monica Avenue LLC	Corporate/Partnership Name (type or print):
X Owner Tenant/Lessee	Cowner Tenant/Lessee
Street Address: 4551 NIAGARA AVE	Street Address:
City/State/Zip: SAN DIEGO CA 92107	City/State/Zip:
Phone No: Fax No: (619)807-6648	Phone No: Fax No:
Name of Corporate Officer/Partner (type or print): Mark Winkler	Name of Corporate Officer/Partner (type or print):
Title (type or print): Managing Partner	Title (type or print):
Signature: Date: Date: 10/27/11	Signature : Date:
Corporate/Partnership Name (type or print):	Corporate/Partnership Name (type or print):
Owner Tenant/Lessee	Owner Tenant/Lessee
Street Address;	Streat Address:
City/State/Zlp:	City/State/Zip:
Phone No: Fax No:	Phone No: Fax No:
Name of Corporate Officer/Partner (type or print):	Name of Corporate Officer/Partner (type or print):
Tide (type or print):	Title (type or print):
Signature : Date:	Signature ; Date:
Corporate/Partnership Name (type or print):	Corporate/Partnership Name (type or print):
Cowner Crenant/Lessee	Owner TenantLesses
Street Address:	Street Address:
City/State/Zip:	City/State/Zip:
Phone No: Fax No:	Phone No: Fax No:
Name of Corporate Officer/Partner (type or print):	Name of Corporate Officer/Partner (type or print);
Title (type or print):	Title (type or print):
Signature : Date:	Signature : Dete:

City of San Diego	Development Permit/ FORM
Development Šervices 1222 First Ave. 3rd Floor San Diego, CA 92101 (619) 446-5210	Environmental Determination DS-3031 Appeal Application May 2010
See Information Bulletin 505. "Development F	Permits Appeal Procedure," for Information on the appeal procedure.
1. Type of Appeal:	
 Process Two Decision - Appeal to Planning Con Process Three Decision - Appeal to Planning Co Process Four Decision - Appeal to City Council 	nmission ommission Environmental Determination - Appeal to City Council Appeal of a Hearing Officer Decision to revoke a permit
2. Appellant Please check one Applicant Applicant 113.0103)	Officially recognized Planning Committee " Interested Person" (Per M.C. Sec.
Name: AMU OCONNOR	E-mail Address: ao of mon ala boo of
Address: 474 San-A Monia 3. Applicant Name (As shown on the Permit/Appro	CA City: SO State: A Zip Code: 107 Telephone: 344-9580 roval being appealed). Complete if different from appellant.
4. Project Information Permit/Environmental Determination & Permit/Pocu 9 17 058 - 91706 2, prover #	260180 Date of Decision/Determination: City Project Manager: 260180 3/28/12 P5 FitzGerald
Decision (describe the permit/approval decision):	
variance was cond	itionally approved
 Factual Error (Process Three and Four decisions Conflict with other matters (Process Three and Findings Not Supported (Process Three and For Description of Grounds for Appeal (Please relate Chapter 11, Article 2, Division 5 of the San Diego In 	s only) New Information (Process Three and Four decisions only) I Four decisions only) Our decisions only) We your description to the allowable reasons for appeal as more fully described in <u>Municipal Code</u> . Attach additional sheets if necessary.)
	RECEIVED
	APR 1 0 2012
	DEVELOPMENT SERVICES
6. Appellant's Signature: I certify under penalty of Signature:	of perjury that the foregoing, including all names and addresses, is true and correct.
Note: Faxed appeals are not accepted. Appeal	I fees are non-refundable.

.

de al

Conflicts in the Municipal Code:

11.

- Code 112.0302(b) regarding Land Development Procedure notices: "Public notice to Property Owners and Tenants within 300 feet and to Community Planning Groups." Not all owners within 300 feet of the Santa Monica Project received notice of the Notice of Application and Notice of Public Hearing (including exemption notice from the California Environmental Quality Act). This conflicts with the Municipal Code.
- 2. Code 111.0102, Purpose of the Land Development Code. "The intent of these procedures and regulations is to facilitate fair and effective decision-making and to encourage public participation." Not all owners within 300 feet nor the community has been notified of plans to demolish the existing structure, previously used as The Children's Energy Center. The building is said to be an old Army Barrack. Not all owners within 300 feet and the community have been informed of this, therefore public participation has not been encouraged, conflicting with the Municipal Code.

E C	City of San Diego		Development	Permit/	FORM
	Development Services 1222 First Ave. 3rd Floor San Diego, CA 92101	Enviro	onmental Determ	ination	DS-3031
THE CITY OF SAN DIEG	(619) 446-5210		Appeal Appl	ication	May 2010
See Information	Bulletin 505 "Development	Permite Anne	al Procedure," for information of	the appeal or	ocedure
			ar Procedure, for information of	i the appeal pi	ocedure.
1. Type of Appea Process Two D Process Three Process Four D	l: ecision - Appeal to Planning Co Decision - Appeal to Planning (Jecision - Appeal to City Counc	ommission Commission II	Environmental Determina Appeal of a Hearing Offic	tion - Appeal to er Decision to re	City Council voke a permit
2. Appellant Plea 113.0103)	se check one 🕒 Applicant 🕻	Officially reco	gnized Planning Committee	terested Person	" (Per M.C. Sec.
Name: PLARE	NCE C. MEKO	SKY	E-mail Address:	NONE	
Address: 1151	5 DEL MONTE	ALLE CIT	SAN DIEGO State: CA. Zip Code;	Telephon	1212-3557
3. Applicant Nam	e (As shown on the Permit/Apr	proval being app	ealed). Complete if different from a	ppellant.	1222-0051
TANAV	KRUEGER				
4. Project Informa	ation				
	tal Determination & Permit/Doc		Date of Decision/Determination:	City Project M	
917658-0	717662 PROJECT NO.	260180	3-28-2012	G.J. FIT	ZGERAUL
Decision (describe	the permit/approval decision):				
Annual	with condition .				10.000
Typroved	WITH CONDITION.	· · · · · · · · · · · · · · · · · · ·	The second s		
E Grounde for A	anoal (Plance abook all that a	nnha			
- Factual Erro	opeal (Please check all that a r (Process Three and Four decision	ns only)	New Information (Process	s Three and Four o	tecisions only)
Conflict with	r (Process Three and Four decision other matters (Process Three an	d Four decisions of	only) City-wide Significance (F	Process Four decis	ions only)
L Findings No	t Supported (Process Three and F	-our decisions only	0		
Description of Gr	ounds for Appeal (Please rela	te your descript	ion to the allowable reasons for app	eal as more full	/ described in
Chapter 11, Article	2, Division 5 of the San Diego	Municipal Code	Attach additional sheets if necess	ary.)	
CEE A	TTACHED 2 pag	o Chada	unit.		
004 1	Thereby openg	C JIGICO	neni .	Common Comm	
		and the second			
					and the second s
				× .	
	(10-1)	,			·····
			Contractory and the second		
			19. (S)		
6. Appellant's Sig	nature: I certify under penalty	of perjury that th	e foregoing, including all names an	d addresses, is	true and correct.
- 0		4	ne foregoing, including all names an	d addresses, is	true and correct.
- 0	nature: I certify under penalty	4	ne foregoing, including all names an Date:9, .	d addresses, is $20/2$	true and correct.
- 0		4	ne foregoing, including all names an Date:	d addresses, is 20/2	true and correct.
Signature:	arence C. Mc Kos	ky	Date: April 9,	d addresses, is 2012 NECEI	true and correct.
Signature:	veals are not accepted. Appea	ky al fees are non-	Date: <u>April 9,</u> F	2012 NECEI	true and correct. VED-
Signature:	Printed on recycled paper	ky al fees are non- er. Visit our web si	Date: <u>April 9</u> , <u>F</u> refundable.	2012 RECEI	VED-
Signature:	Printed on recycled paper	al fees are non- er. Visit our web si tion is available in	Date: April 9,	2012 RECEI	true and correct. VED- 2012

·: ``.

DATE: April 10, 2011

' : ·

APPEAL TO THE SAN DIEGO PALNNING COMMISSION OF "PROCESS THREE" HEARING OFFICER DECISION ON MARCH 28, 2012

HEARING OFFICER REPORT: NO. 12-029

PROJECT NUMBER: 260180

SUBJECT: SANTA MONICA AVENUE PROJECT

GROUNDS ARE, FACTUAL ERROR, NEW INFORMATION, FINDINGS, AND CONFLICTS

Per S.D.M.C. 112.0506 - Process Three Appeals, 112.0506 (C):

(1.) Factual Error PARCEL MAP-not included in hearing officer report. The Factual error that exists is that this parcel described in Hearing Officer Report and Coastal Development Permits No. 917658, 917659, 917660, 917661, and 917662, contain descriptions of lots 45-48 for project site.

The actual project site is APN 448-511-325-00, a 13,968 sq. ft. PARCEL. Per S.D.M.C. 113.0222-Calculating Density- 113.0222 (b)

Single Dwelling Unit Development

"For single dwelling unit development, no more than one dwelling unit is permitted on a *lot*. The maximum number of permitted *lots* that can be created by subdivision is determined by dividing the total lot area of the site by the minimum lot area prescribed by the applicable base zone. The quotient from this calculation is rounded down to the next whole number."

Thus calculation, 13,968 sq. ft. divided by 6,000 sq. ft. minimum in RM-1-1 zone= 2.328 round down to, 2.0 Dwelling Units. In providing, the "harmony" per S.D.M.C. 126.0805 for the existing surrounding development, each parcel is 7,000 sq. ft. comprised of "two lots." R2 zoning intent was Multiple Housing Units, i.e. Duplex, and the current RM-1-1 code does specify that the "minimum lot area" shall be 6,000 sq. ft. Table 131-04G Chapter 13, Article 1, Division 4, Page 42. The project applicant / owners could have interpreted these codes as straight forward as we have laid out here, however, their angle is of 4 "separate lots" and requesting more than 5 variances based on maximizing the project investment and profitability at the expense of the surrounding owners and community as a whole. If the applicant / Owner followed the S.D.M.C they would only have two Parcels to develop, each consisting of 6,984 Sq. Ft. and no variances would be needed. There is only ONE PARCEL AND ONE APN 448-511-25-00, therefore a decision by the Hearing Officer is skewed based on "Factual Error." In the case of 4 separate lots, then the zoning would be RX-1-2, requiring 3,000 sq. ft. lots.

Page 1 of 2

(2). Factual Error-Ownership Disclosure Statement Error- The project site, 4689 Santa Monica Avenue is in escrow and is in a "SALE PENDING" status with no DISCLOSURE as to who the New Owner is. Transaction information should have been provided to the Hearing Officer. Mr. Winkler, owner of SANTA MONICA AVENUE, L.L.C., is in the process of selling, this property. C.G. Alan Development Company may be in escrow to purchase said property, but since two-separate DS-318 (0-05) forms were completed at different times and incomplete, and submitted to the Project Manager, C.J. Fitzgerald, ownership interest is skewed and not clear, especially since the "Applicant" is hired a third party, Janay Kruger, per S.D.M.C. 112.0102 (a) (2).

(3.) Factual error-There are no special circumstances or conditions on said property per S.D.M.C. 126.0805. Any special conditions have been construed and contrived in order to meet this burden for an exception / variance approval.

(4.) PARKING- Parking could be Tandem type within the Tandem Overlay Zone, to prevent encroachments per S.D.M.C. 132.0901

Clarence C. Mc Kosky Signed

april 11, 2012 Date

Page 2 of 2

City of San Diego Development Services 1222 First Ave. 3rd Floor	Development Environmental Determ	
San Diego, CA 92101 THE CITY OF SAN DIEGO (619) 446-5210	Appeal App	
See Information Bulletin 505, "Development	Permits Appeal Procedure," for Information o	n the appeal procedure.
1. Type of Appeal: Process Two Decision - Appeal to Planning Co Process Three Decision - Appeal to Planning Co Process Four Decision - Appeal to City Council	Commission Environmental Determine Commission Appeal of a Hearing Official	ation - Appeal to City Council er Decision to revoke a permit
2. Appellant Please check one Applicant L	Officially recognized Planning Committee	nterested Person" (Per M.C. Sec.
Name: BENEVENTI TRUST Address: 4669 SANTA MONICA HU	City: O State: Zip Code	619-857-1819 6
Jahay KRYEGER	proval being appealed). Complete it different from a	appellant.
4. Project Information Permit/Environmental Determination & Permit/Doc		City Project Manager:
917658 - 917662 Miect M Decision (describe the permit/approval decision):	to 260/BO 3-28-12	C.J. FitzGorald
Curtifica was male condition	nal "and should hove been der	iad
 Factual Error (Process Three and Four decision Conflict with other matters (Process Three and Findings Not Supported (Process Three and F Description of Grounds for Appeal (Please rela Chapter 11, Article 2, Division 5 of the San Diego 	Four decisions only) Four decisions only) ate your description to the allowable reasons for application of the allowa	as Three and Four decisions only) Process Four decisions only) Deal as more fully described in sary.)
PLEASE SEE ATTAC	HED 3 PAGE AMEAL	STATEMENT.
· · · · · · · · · · · · · · · · · · ·		
3		
· · · · · · · · · · · · · · · · · · ·		· · · · · · · · · · · · · · · · · · ·
		- Te
6. Appellant's Signature: I certify under penalty	of perjury that the foregoing, including all names a	nd addresses, is true and correct.
Signature: Kan Benewent.	Date: <u>4/9/12</u>	RECEIVED
Note: Faxed appeals are not accepted. Appea		
Printed on recycled pap Upon request, this informa	er. Visit our web site at <u>www.sandiego.gov/development-s</u> ation is available in alternative formats for persons with dis	abilities. 10 2012
	DS-3031 (05-10)	DEVELOPMENT SERVICES

DATE: April 10, 2011

. .

APPEAL TO THE SAN DIEGO PALNNING COMMISSION OF "PROCESS THREE" HEARING OFFICER DECISION ON MARCH 28, 2012

HEARING OFFICER REPORT: NO. 12-029

PROJECT NUMBER: 260180

SUBJECT: SANTA MONICA AVENUE PROJECT

GROUNDS ARE, FACTUAL ERROR, NEW INFORMATION, FINDINGS, AND CONFLICTS

Per S.D.M.C. 112.0506 – Process Three Appeals, 112.0506 (C):

(1.) Factual Error PARCEL MAP-not included in hearing officer report. The Factual error that exists is that this parcel described in Hearing Officer Report and Coastal Development Permits No. 917658, 917659, 917660, 917661, and 917662, contain descriptions of lots 45-48 for project site.

The actual project site is APN 448-511-325-00, a 13,968 sq. ft. PARCEL. Per S.D.M.C. 113.0222-Calculating Density- 113.0222 (b)

Single Dwelling Unit Development

"For single dwelling unit development, no more than one dwelling unit is permitted on a *lot*. The maximum number of permitted *lots* that can be created by subdivision is determined by dividing the total lot area of the site by the minimum lot area prescribed by the applicable base zone. The quotient from this calculation is rounded down to the next whole number."

Thus calculation, 13,968 sq. ft. divided by 6,000 sq. ft. minimum in RM-1-1 zone= 2.328 round down to, 2.0 Dwelling Units. In providing, the "harmony" per S.D.M.C. 126.0805 for the existing surrounding development, each parcel is 7,000 sq. ft. comprised of "two lots." R2 zoning intent was Multiple Housing Units, i.e. Duplex, and the current RM-1-1 code does specify that the "minimum lot area" shall be 6,000 sq. ft. Table 131-04G Chapter 13, Article 1, Division 4, Page 42. The project applicant / owners could have interpreted these codes as straight forward as we have laid out here, however, their angle is of 4 "separate lots" and requesting more than 5 variances based on maximizing the project investment and profitability at the expense of the surrounding owners and community as a whole. If the applicant / Owner followed the S.D.M.C they would only have two Parcels to develop, each consisting of 6,984 Sq. Ft. and no variances would be needed. There is only ONE PARCEL AND ONE APN 448-511-25-00, therefore a decision by the Hearing Officer is skewed based on "Factual Error." In the case of 4 separate lots, then the zoning would be RX-1-2, requiring 3,000 sq. ft. lots.

Page 1 of 2

(2). Factual Error-Ownership Disclosure Statement Error- The project site, 4689 Santa Monica Avenue is in escrow and is in a "SALE PENDING" status with no DISCLOSURE as to who the New Owner is. Transaction information should have been provided to the Hearing Officer. Mr. Winkler, owner of SANTA MONICA AVENUE, L.L.C., is in the process of selling, this property. C.G. Alan Development Company may be in escrow to purchase said property, but since two-separate DS-318 (0-05) forms were completed at different times and incomplete, and submitted to the Project Manager, C.J. Fitzgerald, ownership interest is skewed and not clear, especially since the "Applicant" is hired a third party, Janay Kruger, per S.D.M.C. 112.0102 (a) (2).

(3.) Factual error-There are no special circumstances or conditions on said property per S.D.M.C. 126.0805. Any special conditions have been construed and contrived in order to meet this burden for an exception / variance approval.

(4.) PARKING- Parking could be Tandem type within the Tandem Overlay Zone, to prevent encroachments per S.D.M.C. 132.0901

Signed Man Benevente; Beneventi Trust dated 1996

4-11-12 Date

.

10:10Am

Date: Wednesday, March 28, 2012 1-10-PM

From: Alan Beneventi <abeneventi@cox.net>

To: hearingofficer@sandlego.gov

Subject: Santa Monica Avenue Project

To the Hearing Officer on this application No. 260108, HO report No. 12-029

The Beneventi Trust (4667-69 Santa Monica Ave. and Beneficiaries of the Trust) are adamantly OPPOSED to the project build.

This project is asking that the laws that govern building in San Diego, be changed to accommodate their project plans. This thinking is backwards. The "potential" Buyers, CG Alan Development Company, should build on the land with it inherent constraints, that they are in escrow to purchase and not use their project to drive the law. The Building code law drives these projects, not the projects themselves in pursuit of the desire to maximize the return on the "potential" purchase and then later development of said property.

This project is too much build able sq footage the dimensions contained in their purchase.

Sincerely,

The Beneventi Trust dated 1996

Alanbereventi 3/28/12

pag 3 4 3

City of San Diego Development Services 1222 First Ave. 3rd Floor Development Services	
San Diego, CA 92101 The City of San Diego (619) 446-5210 Children Children	
See Information Bulletin 505, "Development Permits Appeal Procedure," for Information on the appeal	procedure.
1. Type of Appeal: Process Two Decision - Appeal to Planning Commission Process Three Decision - Appeal to Planning Commission Process Four Decision - Appeal to City Council	o City Council revoke a permit
2. Appellant Please check one Applicant Officially recognized Planning Committee ("Interested Perso 113.0103)	on" (Per M.C. Sec.
Name: ROBERT SHARON SW DIEGO CA 92107 Address: City: State: Zip Code: Telepho 3. Applicant Name (As shown on the Permit/Approval being appealed). Complete If different from appellatet. SANAY KRUEGER	one: 209-9154-
4. Project Information Permit/Environmental Determination & Permit/Document No.: 917658-917668 Date of Decision/Determination: City Project Decision (describe the permit/approval decision):	Manager: 2726ERAM
Approved - Conditional	
 5. Grounds for Appeal (Please check all that apply) Factual Error (Process Three and Four decisions only) Conflict with other matters (Process Three and Four decisions only) Findings Not Supported (Process Three and Four decisions only) Description of Grounds for Appeal (Please relate your description to the allowable reasons for appeal as more ful Chapter 11, Article 2, Division 5 of the San Diego Municipal Code. 	cisions only)
Please see attached 2 pages,	
· · · · · · · · · · · · · · · · · · ·	
6. Appellant's Signature: certify under penalty of perjury that the foregoing, including all names and addresses, i Signature: Date: APRIL 9. 20/ REC	
Note: Faxed appeals are not accepted. Appeal fees are non-refundable. Printed on recycled paper. Visit our web site at www.sandiego.gov/development-services.	
Upon request, this information is available in alternative formats for persons with disabilities.	1 0 2012

DS-3031 (05-10)

DEVELOPMENT SERVICES

DATE: April 3, 2011

APPEAL TO THE SAN DIEGO PALNNING COMMISSION OF "PROCESS THREE" HEARING OFFICER DECISION ON MARCH 28, 2012

HEARING OFFICER REPORT: NO. 12-029

PROJECT NUMBER: 260180

SUBJECT: SANTA MONICA AVENUE PROJECT

GROUNDS ARE, FACTUAL ERROR, NEW INFORMATION, FINDINGS, AND CONFLICTS

Per S.D.M.C. 112.0506 - Process Three Appeals, 112.0506 (C):

(1.) Factual Error PARCEL MAP-not included in hearing officer report. The Factual error that exists is that this parcel described in Hearing Officer Report and Coastal Development Permits No. 917658, 917659, 917660, 917661, and 917662, contain descriptions of lots 45-48 for project site.

The actual project site is APN 448-511-325-00, a 13,968 sq. ft. PARCEL. Per S.D.M.C. 113.0222-Calculating Density- 113.0222 (b)

Single Dwelling Unit Development

"For *single dwelling unit development*, no more than one dwelling unit is permitted on a *lot*. The maximum number of permitted *lots* that can be created by subdivision is determined by dividing the total lot area of the site by the minimum lot area prescribed by the applicable base zone. The quotient from this calculation is rounded down to the next whole number."

Thus calculation, 13,968 sq. ft. divided by 6,000 sq. ft. minimum in RM-1-1 zone= 2.328 round down to, 2.0 Dwelling Units. In providing, the "harmony" per S.D.M.C. 126.0805 for the existing surrounding development, each parcel is 7,000 sq. ft. comprised of "two lots." R2 zoning intent was Multiple Housing Units, i.e. Duplex, and the current RM-1-1 code does specify that the "minimum lot area" shall be 6,000 sq. ft. Table 131-04G Chapter 13, Article 1, Division 4, Page 42. The project applicant / owners could have interpreted these codes as straight forward as we have laid out here, however, their angle is of 4 "separate lots" and requesting more than 5 variances based on maximizing the project investment and profitability at the expense of the surrounding owners and community as a whole. If the applicant / Owner followed the S.D.M.C they would only have two Parcels to develop, each consisting of 6,984 Sq. Ft. and no variances would be needed. There is only ONE PARCEL AND ONE APN 448-511-25-00, therefore a decision by the Hearing Officer is skewed based on "Factual Error." In the case of 4 separate lots, then the zoning would be RX-1-2, requiring 3,000 sq. ft. lots.

Page 1 of 2

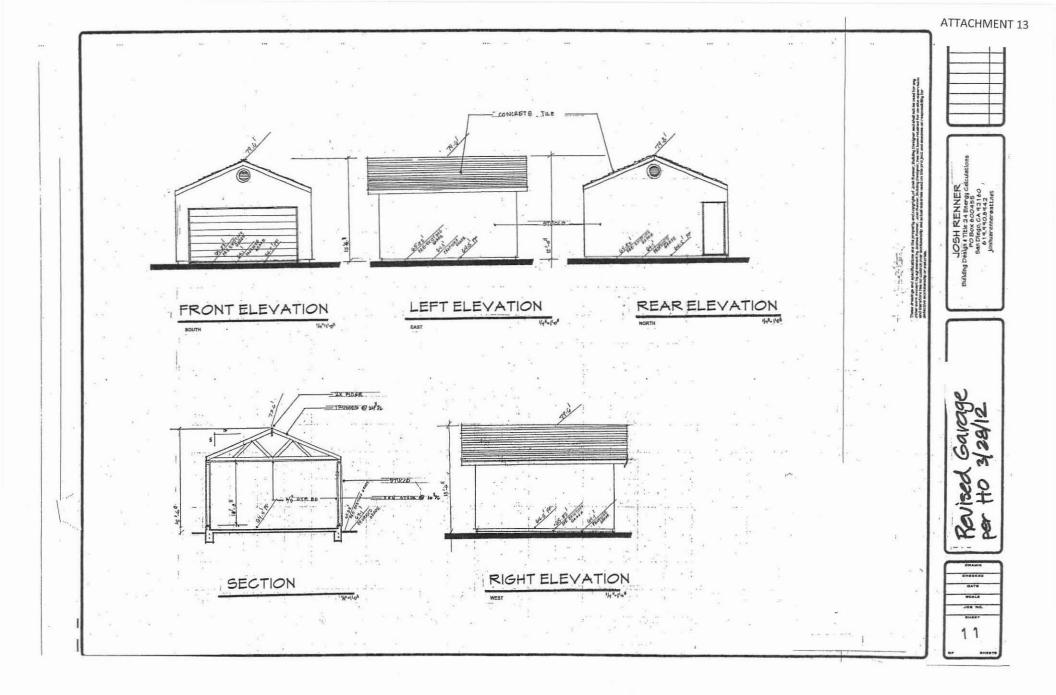
(2). Factual Error-Ownership Disclosure Statement Error- The project site, 4689 Santa Monica Avenue is in escrow and is in a "SALE PENDING" status with no DISCLOSURE as to who the New Owner is. Transaction information should have been provided to the Hearing Officer. Mr. Winkler, owner of SANTA MONICA AVENUE, L.L.C., is in the process of selling, this property. C.G. Alan Development Company may be in escrow to purchase said property, but since two-separate DS-318 (0-05) forms were completed at different times and incomplete, and submitted to the Project Manager, C.J. Fitzgerald, ownership interest is skewed and not clear, especially since the "Applicant" is hired a third party, Janay Kruger, per S.D.M.C. 112.0102 (a) (2).

(3.) Factual error-There are no special circumstances or conditions on said property per S.D.M.C. 126.0805. Any special conditions have been construed and contrived in order to meet this burden for an exception / variance approval.

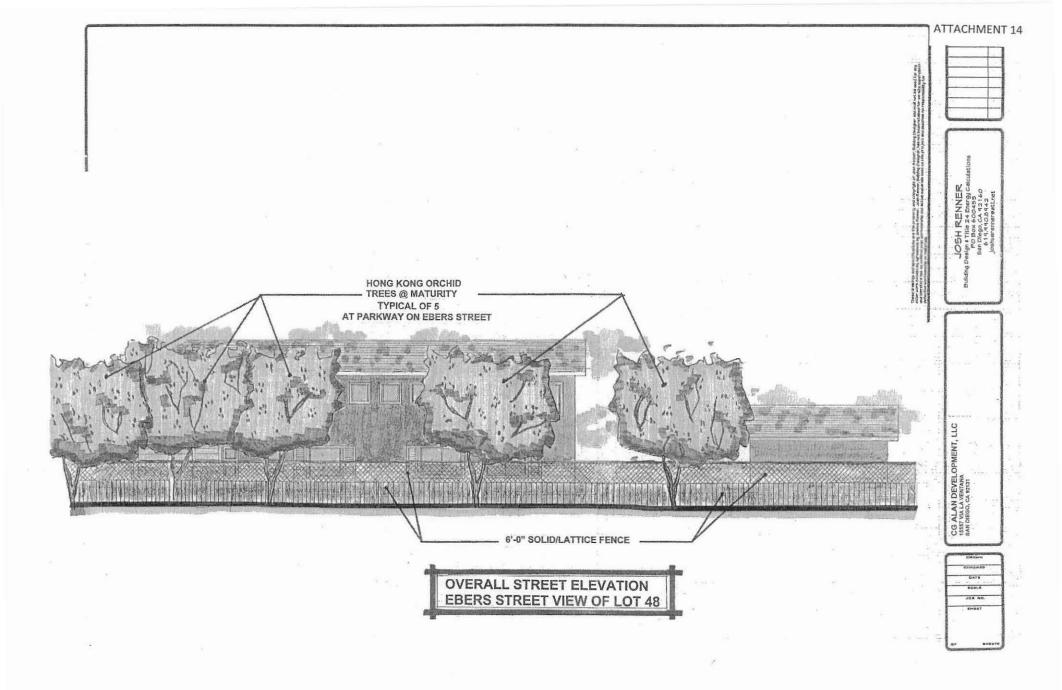
(4.) PARKING- Parking could be Tandem type within the Tandem Overlay Zone, to prevent encroachments per S.D.M.C. 132.0901


Cold a Signed

4-11-2012 Date









Existing Alley Conditions



300' Property Ownership

Parcel Number 448-392-19-00	Robert Gouveia	Mailing Address 4713 Newport Ave	Mailing Address City San Diego	Mailing Address State Ca	Mailing Address Zip 92107
	Carol Burkhardt	4727 Newport Ave	San Diego	Ca	92107
	Carol Burkhardt	4727 Newport Ave	San Diego	Ca	92107
	Benfante-Figueroa Family Trust 0	3787 Poe St	San Diego	Ca	92107
448-502-21-00	Camille Johnson	4655 Newport Ave	San Diego	Ca	92107
448-502-22-00	Thomas Keus	4657 Newport Ave	San Diego	Са	92107
448-502-23-00	Helen Lowe	3022 Ibsen St	San Diego	Са	92106
448-502-24-00	John Carver	4740 Leathers St	San Diego	Са	92117
448-502-25-00	John Carver	4740 Leathers St	San Diego	Са	92117
	J Struck	4612 Orchard Ave	San Diego	Са	92107
	Gregory Foster	1895 Ebers St	San Diego	Са	92107
	Lauren Matthias	PO Box 84815	San Diego	Са	92138
	Betty Bedlion-Westfall	4686 Newport Ave	San Diego	Са	92107
	4676 Newport Ave Trust	3770 Hancock St D	San Diego	Са	92110
	Diane Farrell	924 Hornblend St 310	San Diego	Са	92109
448-511-05-00	Gilbert Carolyn Properties L L C	11620 Via Firul	San Diego	Са	92128
448-511-06-01	William Robinson	4654 Newport Ave	San Diego	Са	92107
448-511-06-02	Robert Osullivan	4658 Newport Ave	San Diego	Са	92107
	Clarence Mckosky	4545 Del Monte Ave	San Diego	Ca	92107
		4636 Newport Ave	San Diego	Са	92107
	Torbett Family Trust 05-14-02	2501 E Chestnut Ave	Orange	Ca	92867
448-511-18-00	Granum Trust 12-16-09	4683 Leathers St	San Diego	Ca	92117
448-511-19-00	Daniel Machado	4641 Santa Monica Ave	San Diego	Ca	92107
448-511-20-00	Patrick Cosgrove	4645 Santa Monica Ave	San Diego	Са	92107
448-511-21-00	Robert Sharon	4655 Santa Monica Ave	San Diego	Ca	92107
448-511-22-00	O B Properties L L C	1875 Sefton PI	San Diego	Ca	92107
448-511-23-00	Beneventi Family Trust 12-03-97	4669 Santa Monica Ave	San Diego	Ca	92107
448-511-24-00	Robert Mincer	4677 Santa Monica Ave	San Diego	Са	92107
448-512-01-00	Rick Ellington	3436 Dumas St	San Diego	Са	92106
448-512-02-00	Robert Curtis	1164 Sorrento Dr	San Diego	Ca	92107
448-512-04-01	Corbin Winters	4670 Santa Monica Ave	San Diego	Ca	92107
448-512-04-02	Andrew Askin	4672 Santa Monica Ave	San Diego	Са	92107
448-512-05-00	Wolfgang L P	4686 Newport Ave	San Diego	Са	92107
	Mary Hurder	3744 Wilcox St	San Diego	Са	92106
			U		

448-512-07-00	Richard Platt	4644 Santa Monica Ave	San Diego	Са	92107
448-512-21-00	Gary Young	4649 Saratoga Ave	San Diego	Са	92107
448-512-22-00	David Wells	PO Box 8107	Rancho Santa Fe	Са	92067
448-512-24-00	Theresa Miles	4667 Saratoga Ave	San Diego	Са	92107
448-512-25-00	Christopher Mcgreal	4677 Saratoga Ave	San Diego	Са	92107
448-512-26-00	J Mcpheeters	4423 Muir Ave	San Diego	Са	92107
448-512-27-00	J Mcpheeters	4423 Muir Ave	San Diego	Са	92107
448-512-29-00	Stanley Cobb	4630 Santa Monica Ave	San Diego	Са	92107
448-512-30-00	Stanley Cobb	4630 Santa Monica Ave	San Diego	Са	92107
448-512-31-00	Amy Oconnor	4678 Santa Monica Ave	San Diego	Ca	92107
448-512-32-00	Richard Mundt	4676 Santa Monica Ave	San Diego	Са	92107
448-512-33-00	Burdette Living Trust	4661 Saratoga Ave	San Diego	Са	92107
448-512-34-00	John Darcey	4663 Saratoga Ave	San Diego	Са	92107
		-			
Interested Parti	ies				
*	Clarence McKosky	4545 Del Monte Ave	San Diego	Са	92107
*	Amy O'Connor	4678 Santa Monica Ave	San Diego	Са	92107
*	Beneventi Family Trust 12-03-97	4669 Santa Monica Ave	San Diego	Са	92107
*	Robert Sharon	4655 Santa Monica Ave	San Diego	Са	92107
	Mary Sharon	4655 Santa Monica Ave	San Diego	Са	92107
	Linda Curtis	1971 Ebers Street	San Diego	Са	92107
	Janay Kruger	4660 La Jolla Village Dr, 3	San Diego	CA	92122
	Scott Peters	PO Box 12754	San Diego	CA	92101
	Joshua Renner	PO Box 600455	San Diego	Са	92071
	Chris Fermanian	15557 Via la Ventana	San Diego	Са	92131
	Robert Mincer	7523 Chevy Chase Drive		тх	77063
		see oner, one of bino			

* = appellent

300' Tenant Noticing

Parcel Number	First Owner First Name	Site Address	Site Address City	Site Address State	Site Address Zip
448-392-20-00	Resident	4719 Newport Ave	San Diego	Са	92107
448-392-34-00	Resident	4707 Newport Ave	San Diego	Са	92107
448-502-23-00	Resident	4659 Newport Ave	San Diego	Са	92107
448-502-24-00	Resident	4671 Newport Ave	San Diego	Са	92107
448-502-25-00	Resident	4679 Newport Ave	San Diego	Са	92107
448-502-27-00	Resident	1883 Ebers St	San Diego	Са	92107
448-511-01-00	Resident	4694 Newport Ave	San Diego	Са	92107
448-511-03-00	Resident	4676 Newport Ave	San Diego	Са	92107
448-511-04-00	Resident	4670 Newport Ave	San Diego	Са	92107
448-511-05-00	Resident	4660 Newport Ave	San Diego	Са	92107
448-511-07-00	Resident	4644 Newport Ave	San Diego	Са	92107
448-511-09-00	Resident	4626 Newport Ave	San Diego	Са	92107
448-511-18-00	Resident	4625 Santa Monica Ave	San Diego	Са	92107
448-511-22-00	Resident	4657 Santa Monica Ave	San Diego	Са	92107
448-512-01-00	Resident	4680 Santa Monica Ave	San Diego	Са	92107
448-512-02-00	Resident	1971 Ebers St	San Diego	Са	92107
448-512-05-00	Resident	4662 Santa Monica Ave	San Diego	Са	92107
448-512-06-00	Resident	4652 Santa Monica Ave	San Diego	Са	92107
448-512-22-00	Resident	4651 Saratoga Ave	San Diego	Са	92107
448-512-26-00	Resident	1989 Ebers St	San Diego	Са	92107
448-512-27-00	Resident	1981 Ebers St	San Diego	Са	92107
448-512-29-00	Resident	4640 Santa Monica Ave	San Diego	Са	92107

Fitzgerald, PJ

From:	al@whitleygroup.com
Sent:	Saturday, May 19, 2012 8:23 AM
To:	Fitzgerald, PJ
Subject:	Project Number 260180 - Santa Monica Project

Dear Ms Fitzgerald

I am a property owner in Ocean Beach and was notified about the upcoming hearing for Project Number 260180. Because of my work schedule, I cannot attend the hearing but wanted to let you know my opinion.

I do not believe that the property owners should receive any setback variances. The property is surrounded on three sides by existing residential buildings which conform to the legal setback requirements.

This project should NOT be provided a variance. The project should observe the legal 3'-0" side yard setback and should observe the legal 10'-0" street yard setback.

Thank you for your time.

If you have any questions, please contact me.

Best Regards

Al Whitley, MBA, AIA Principal

virtual design & construction institute / cadteacher / WHITLEYGroup

3904 Groton Street Suite 200 San Diego CA 92110

www.vdci.com(v)619-758-9888(f)619-758-1888San Diego's UniqueAutodeskAutodeskAuthorized Training Center