

THE CITY OF SAN DIEGO REPORT TO THE PLANNING COMMISSION

DATE ISSUED:	September 19, 2013	REPORT NO. PC-13-094	
ATTENTION:	Planning Commission, Agenda of September 26, 2013		
SUBJECT:	AT&T – VFW PROJECT NO. 261120. PROCESS 4.	·	
OWNER/	VFW DON DIEGO POST 7420/		

APPLICANT: AT&T MOBILITY

SUMMARY

Issue: Should the Planning Commission approve a Wireless Communication Facility (WCF) at 2100 Logan Avenue, within the Barrio Logan community plan area?

Staff Recommendation: APPROVE Site Development Permit No. 1155461, Conditional Use Permit No. 1155462, Coastal Development Permit No. 1155463, and Planned Development Permit No. 1155464.

<u>Community Planning Group Recommendation</u>: There is no recognized Community Planning Group for Barrio Logan. Therefore, no recommendation is available.

Environmental Review: This project was evaluated pursuant to the California Environmental Quality Act (CEQA) and determined to be categorically exempt from CEQA, per State Guidelines, Sections 15301 (Existing Facilities) and 15303 (New Construction). The environmental exemption determination was made on April 26, 2013 and the opportunity to appeal that determination ended July 1, 2013.

Fiscal Impact Statement: AT&T Mobility is the Financially Responsible Party responsible for costs associated with the processing of this application.

Code Enforcement Impact: Not applicable.

Housing Impact Statement: Not applicable.

BACKGROUND

This project is an application for a Barrio Logan Planned District Permit, processed as a Site

Development Permit (SDP) and a Conditional Use Permit (CUP), Coastal Development Permit (CDP), and Planned Development Permit (PDP), Process 4, for a Wireless Communication Facility (WCF). The project is located at 2100 Logan Avenue. The project is located in the Barrio Logan Planned District (BLPD) – Redevelopment Subdistrict zone, within the Barrio Logan Community Plan area (Attachments 1, 2, 3 and 4).

This project consists of a new 50-foot tall faux pine tree, referred to as a "monopine," supporting 12 panel antennas. Equipment associated with the antennas will be located in an enclosure adjacent to the monopine.

The BLPD – Redevelopment Subdistrict zone allows Utilities (which the Planned District defines as to include cellular facilities¹) with the processing of a CUP in this area of the Redevelopment Subdistrict identified as Commercial.

A BLPD Permit is required for all development proposed in the Redevelopment Subdistrict. The BLPD Permit is processed as a SDP. In addition, a CDP is required as this project is located within the Coastal Permit Overlay Zone. The project is *not* located within the 30-foot Coastal Height Limit Overlay Zone.

Two deviations are requested as part of this project and are being permitted with the processing of a Planned Development Permit:

- The BLPD identifies 35 feet as the height limit for this portion of the Redevelopment Subdistrict. In addition, the BLPD [LDC section 152.0317(e)(11)] states that for utilities, "In no case shall any utility or communication infrastructure exceed the height limitations contained in the BLPD." The proposed monopine, at 50 feet tall, deviates from the zone height limit by 15 feet.
- 2. The WCF Regulations, LDC section 141.0420(g)(6) allow WCF designed as faux trees when there are existing trees present, or proposed trees similar in size and species to the proposed faux tree. Space is limited adjacent to the monopine, however two pine trees are proposed. The combination of existing and proposed trees is not sufficient to adequately screen and integrate the proposed monopine, which requires this deviation request.

In order to help support the two deviations requested, AT&T is proposing six 36-inch box size Jacaranda street trees along the project's street frontage. These trees will improve the appearance of the monopine as viewed from the public right-of-way and will help screen and integrate the faux tree with the community.

Community Plan Analysis:

The Barrio Logan Community Plan is currently in the process of being updated and is scheduled to be adopted by the City Council in September. This property, while currently located within the Barrio Logan Planned District – Redevelopment Subdistrict zone, is proposed to be rezoned

¹ LDC section 152.0104

to CN-1-4. The height limit proposed for this new zone is 60 feet. While the project, subject to the current zone development regulations, deviates from the zone 35-foot height limit by 15 feet, under the new zone it would be 10 feet under the height limit.

Under the new community plan, the project would be located in the Historic Core with street frontage in the Logan Avenue Arts District. The project will be consistent with Policy 3.1.8 of the new plan, which encourages shade-producing trees along sidewalks, with an emphasis in the Historic Core area, to improve walkability. In addition, the project is located adjacent to two Pedestrian Routes identified in the new plan: a Neighborhood Route on Evans Street and a Corridor Route on Logan Avenue. The proposed Jacaranda street trees are identified as a theme tree in the Historic Core. (Certain identified theme tree species are recommended for the various Barrio Logan Landscape Districts identified in Appendix A of the new community plan.)

The current and updated Barrio Logan Community Plans do not specifically address WCFs, however the City's General Plan addresses WCFs in UD-A.15 as follows:

Minimize the visual impact of wireless facilities.

- a) Conceal wireless facilities in existing structures when possible, otherwise use camouflage and screening techniques to hide or blend them into the surrounding area.
- b) Design facilities to be aesthetically pleasing and respectful of the neighborhood context.
- c) Conceal mechanical equipment and devices associated with wireless facilities in underground vaults or unobtrusive structures.

The project complies with the General Plan recommendations by utilizing a camouflage technique, in this case a faux tree, to integrate the wireless facility with the surroundings. Proposed live trees adjacent to the monopine and within the public right-of-way will help to screen and blend the facility in with the surrounding neighborhood.

Conclusion:

With the exception of the two requested deviations, this project complies with the applicable regulations of the Land Development Code and the City's General Plan and draft findings (Attachment 5) have been made in the affirmative. Therefore, staff recommends approval of SDP No. 1155461, CUP No. 1155462, CDP No. 1155463, and PDP No. 1155464.

ALTERNATIVES

- 1. Approve SDP No. 1155461, CUP No. 1155462, CDP No. 1155463, and PDP No. 1155464, with modifications.
- 2. Deny SDP No. 1155461, CUP No. 1155462, CDP No. 1155463, and PDP No. 1155464, if the Planning Commission makes written findings based on

substantial evidence that the approval is not authorized by state or local zoning law.

Respectfully submitted,

Mike Westlake Acting Deputy Director Development Services Department

TOMLINSON/AFH

Attachments:

Alex Hempton, AICP Development Project Manager Development Services Department

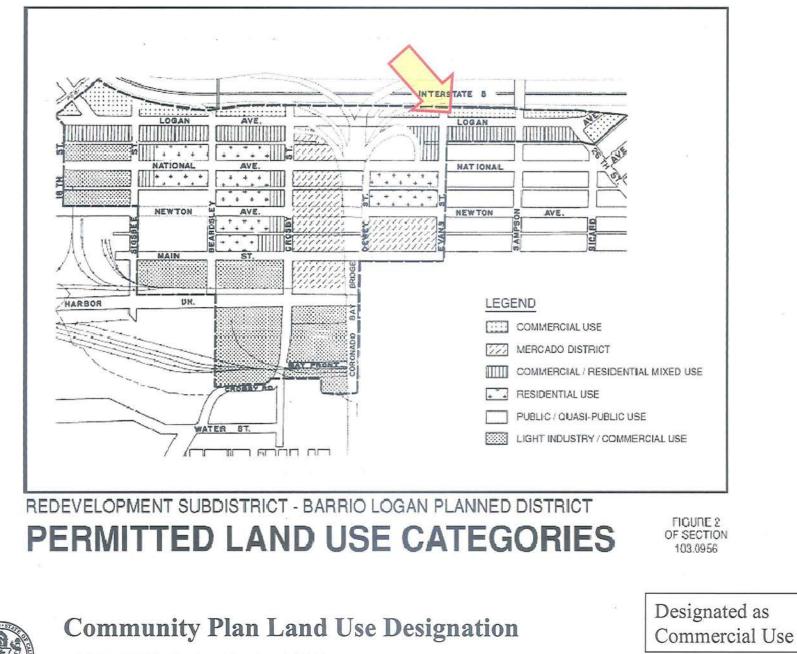
- 1. Aerial Photo
- 2. Community Plan Land Use Map
- 3. Project Location Map
- 4. Project Data Sheet
- 5. Draft Permit Resolution with Findings
- 6. Draft Permit with Conditions
- 7. Notice of (Environmental) Exemption
- 8. Photo Simulations
- 9. Site Justification and Coverage Maps
- 10. Photographic Survey
- 11. Project Plans
- 12. Ownership Disclosure Statement
- 13. Project Chronology
- 14. Notice of Planning Commission Hearing





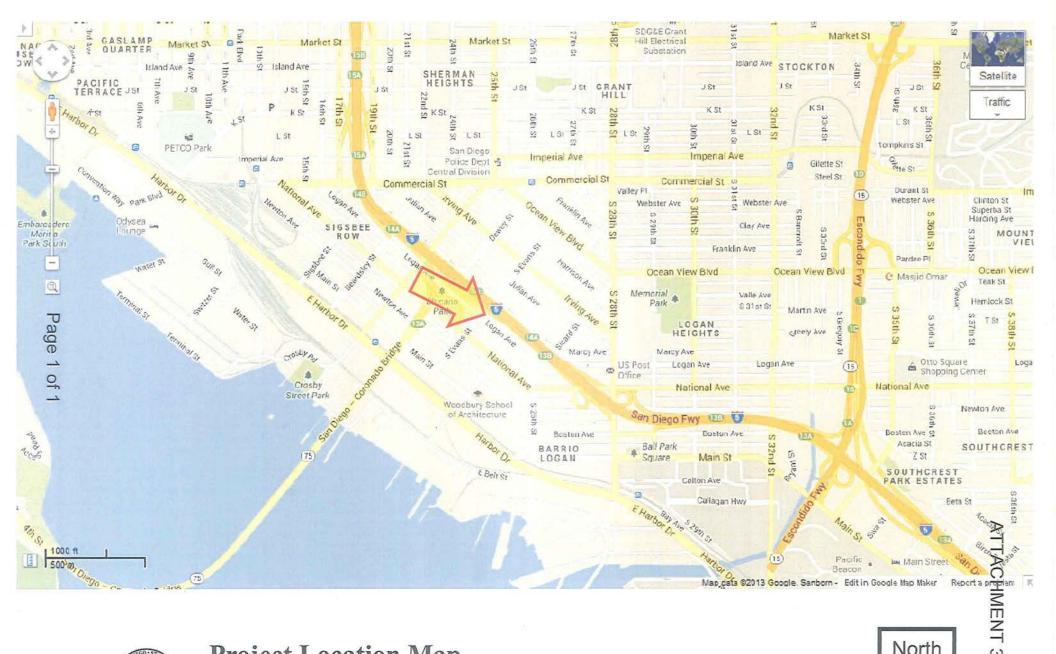
Aerial Photo AT&T - VFW - Project Number 261120

2100 Logan Avenue



2100 Logan Avenue

AT&T - VFW - Project Number 261120





Project Location Map

AT&T - VFW - Project Number 261120

2100 Logan Avenue

North

ω

PROJECT DATA SHEET

PROJECT NAME:	AT&T – VFW
PROJECT DESCRIPTION:	Wireless Communication Facility (WCF) consisting of a new 50 foot tall monopine supporting 12 panel antennas. Equipment is proposed adjacent to the monopine.
COMMUNITY PLAN AREA:	Barrio Logan
DISCRETIONARY ACTIONS:	SDP, CUP, CDP, and PDP (Process 4)
COMMUNITY PLAN LAND USE DESIGNATION:	Commercial

ZONING INFORMATION:

ZONE: Barrio Logan Planned District – Redevelopment Subdistrict HEIGHT LIMIT: 35' FRONT SETBACK: 0' SIDE SETBACK: 0' REAR SETBACK: 0'

ADJACENT PROPERTIES:	LAND USE DESIGNATION & ZONE	EXISTING LAND USE
NORTH:	Freeway, Barrio Logan Planned District (BLPD) – Redevelopment Subdistrict	Freeway
SOUTH:	Commercial/Residential Mixed Use, Barrio Logan Planned District (BLPD) – Redevelopment Subdistrict	Residential/Mixed Uses
EAST:	Commercial, Barrio Logan Planned District (BLPD) – Redevelopment Subdistrict	Residential/Freeway/Mixed Uses
WEST:	Commercial/Residential Mixed Use, Barrio Logan Planned District (BLPD) – Redevelopment Subdistrict Page 1 of 2	Residential/Freeway/Mixed Uses

DEVIATIONS OR VARIANCES REQUESTED:	Deviation to the Barrio Logan Planned District – Redevelopment Subdistrict 35 foot height limit and to the WCF Design Requirements, LDC section 141.0420(g)(6) which require existing and proposed trees to allow a faux tree.	
COMMUNITY PLANNING	No community group recommendation is available as there	
GROUP	is no recognized community planning group for Barrio	
RECOMMENDATION:	Logan.	

PLANNING COMMISSION RESOLUTION NO. PC-XXXX SITE DEVELOPMENT PERMIT NO. 1155461 CONDITIONAL USE PERMIT NO. 1155462 COASTAL DEVELOPMENT PERMIT NO. 1155463 PLANNED DEVELOPMENT PERMIT NO. 1155464 **AT&T – VFW** PROJECT NUMBER 261120

WHEREAS, the VFW DON DIEGO POST 7420, Owner, and AT&T MOBILITY, Permittee, filed an application with the City of San Diego for a permit to construct, operate, and maintain a Wireless Communication Facility (WCF) (as described in and by reference to the approved Exhibits "A" and corresponding conditions of approval for the associated Permit Nos. 1155461, 1155462, 1155463, and 1155464);

WHEREAS, the site is located at 2100 Logan Avenue in the Barrio Logan Planned District, Redevelopment Subdistrict zone of the Barrio Logan Community Plan;

WHEREAS, the project site is legally described as: Lots 1, 2, 3, and 4, in Block 175, of San Diego Land and Town Company's addition, according to Map Thereof No. 379, filed in the Office of the County Recorder of San Diego County, October 30, 1886;

WHEREAS, on April 26, 2013, the City of San Diego, as Lead Agency, through the Development Services Department, made and issued an Environmental Determination that the project is exempt from the California Environmental Quality Act (CEQA) (Public Resources Code section 21000 et. seq.) under CEQA Guideline Sections 15301 (Existing Facilities) and 15303 (New Construction) and there was no appeal of the Environmental Determination filed within the time period provided by San Diego Municipal Code Section 112.0520;

WHEREAS, on September 26, 2013, the Planning Commission of the City of San Diego considered Site Development Permit No. 1155461, Conditional Use Permit No. 1155462, Coastal Development Permit No. 1155463, and Planned Development Permit No. 1155464 pursuant to the Land Development Code of the City of San Diego;

NOW, THEREFORE, BE IT RESOLVED by the Planning Commission of the City of San Diego as follows:

That the Planning Commission adopts the following written Findings, dated September 26, 2013:

FINDINGS:

Site Development Permit - Section 126.0504

1. The proposed development will not adversely affect the applicable land use plan;

While the Barrio Logan Community Plan does not specifically address WCFs, the City's General Plan (UD-15) requires that the visual impact of wireless facilities be minimized by concealing wireless facilities in existing structures or using screening techniques to hide or

blend them into the surrounding area. The plan also calls for these facilities to be designed to be aesthetically pleasing and respectful of the neighborhood context. Furthermore, the plan states that equipment associated with wireless facilities be concealed from view. This project proposes to camouflage antennas on a 50-foot tall faux pine tree, referred to as a "monopine." The proposed faux tree is situated at the rear of the property, between two billboards, adjacent to Interstate 5. Two live pine trees are proposed adjacent to the monopine. Due to the limited space adjacent to the monopine, six 36-inch box size street trees are proposed within the public right-of-way which will act to screen and improve views of the monopine as seen from the public right-of-way. Equipment associated with the facility is located adjacent to the faux tree, behind an existing building, and will be concealed from view. Based on the design of this project, the WCF will not adversely affect the applicable land use plans.

2. The proposed development will not be detrimental to the public health, safety, and welfare; and

The Telecommunication Act of 1996 preempts local governments from regulating the "placement, construction and modification of wireless communication facilities on the basis of the environmental effects of Radio Frequency (RF) emissions to the extent that such facilities comply with the Federal Communication Commission's (FCC) standards for such emissions." The proposed project would be consistent with the FCC's regulations for wireless facilities. To insure that the FCC standards are being met, a condition has been added to the permit to require that AT&T perform a model RF test and submit the findings in a report to the City of San Diego prior to the issuance of a building permit. (Note: This condition is in addition to LDC section 141.0420(b)(1)(A), which requires compliance with federal and state standards and regulations with regards to WCF's.) Therefore, based on the above, the project would not result in any significant health or safety risks to the surrounding area within the jurisdiction of the City.

3. The proposed development will comply with the applicable regulations of the Land Development Code.

WCF are permitted in commercial zones with the processing of a Limited Use, Process 1 approval. In this case, while located in a commercial zone, the project is also located in the Barrio Logan Planned District – Redevelopment Subdistrict, which requires the processing of a CUP and a Barrio Logan Planned District Permit, processed as an SDP. In addition, the project is located within the Coastal Overlay Zone, which requires a CDP. Two deviations are requested, which requires a PDP. Justification for the two requested deviations are provided in the next paragraph. Consistent with Council Policy 600-43, WCF are more preferred on property zoned as commercial or industrial and less preferred on properties with more sensitive uses. Wireless carriers are required to provide coverage within their license area. The WCF, designed as a faux tree is typical of what is in the community landscape and with the addition of two pine trees immediately adjacent to the faux tree and the additional six street trees, the visual impacts will be minimized.

Two deviations are being requested as part of this project. First, the height of the monopine, at 50 feet, exceeds the 35 foot BLPD Redevelopment Subdistrict zone height limit by 15 feet. Second, the number of live trees proposed adjacent to the monopine is less than the number necessary to screen and integrate the faux tree (LDC section

141.0420(g)(6)). The proposed height, at 50 feet, allows AT&T to meet its coverage objective for the area. As demonstrated on AT&T supplied coverage maps, the proposed height of the monopine allows AT&T to provide wireless service to the surrounding area with a design that is unobtrusive and compatible with the surroundings. If AT&T is not able to construct the WCF at 50 feet in height, they have demonstrated that there would be gaps in service coverage which could result in the need for more wireless facilities in the surrounding area. In terms of the second deviation, less than the necessary quantity of live trees are provided to adequately screen and integrate the proposed faux tree. While LDC section 141.0420(g)(6) does not specify a certain quantity of live trees required, each project is analyzed and reviewed to determine whether the existing or proposed trees are of a sufficient size and quantity to screen the proposed faux landscape material. In this case, staff determined that the two live pine trees proposed adjacent to the monopine were less than the necessary number to effectively screen and integrate the monopine. To help support both deviation requests, six 36-inch box size jacaranda street trees are proposed in the public right-of-way. (24-inch box size street trees are the minimum size required by the City's landscape regulations.) The streetscape in front of the project site is largely devoid of landscape and the addition of these trees will result in a more visually appealing project overall, and will help screen and integrate the proposed monopine with the surrounding community. Based on the design of the project and permits required, the project complies with the applicable regulations, with the requested deviations.

Conditional Use Permit - Section 126.0305

1. The proposed development will not adversely affect the applicable land use plan;

While the Barrio Logan Community Plan does not specifically address WCFs, the City's General Plan (UD-15) requires that the visual impact of wireless facilities be minimized by concealing wireless facilities in existing structures or using screening techniques to hide or blend them into the surrounding area. The plan also calls for these facilities to be designed to be aesthetically pleasing and respectful of the neighborhood context. Furthermore, the plan states that equipment associated with wireless facilities be concealed from view. This project proposes to camouflage antennas on a 50-foot tall faux pine tree, referred to as a "monopine." The proposed faux tree is situated at the rear of the property, between two billboards, adjacent to Interstate 5. Two live pine trees are proposed adjacent to the monopine. Due to the limited space adjacent to the monopine, six 36-inch box size street trees are proposed within the public right-of-way which will act to screen and improve views of the monopine as seen from the public right-of-way. Equipment associated with the facility is located adjacent to the faux tree, behind an existing building, and will be concealed from view. Based on the design of this project, the WCF will not adversely affect the applicable land use plans.

2. The proposed development will not be detrimental to the public health, safety, and welfare;

The Telecommunication Act of 1996 preempts local governments from regulating the "placement, construction and modification of wireless communication facilities on the basis of the environmental effects of Radio Frequency (RF) emissions to the extent that such facilities comply with the Federal Communication Commission's (FCC) standards for such emissions." The proposed project would be consistent with the FCC's regulations for

wireless facilities. To insure that the FCC standards are being met, a condition has been added to the permit to require that AT&T perform a model RF test and submit the findings in a report to the City of San Diego prior to the issuance of a building permit. (Note: This condition is in addition to LDC section 141.0420(b)(1)(A), which requires compliance with federal and state standards and regulations with regards to WCF's.) Therefore, based on the above, the project would not result in any significant health or safety risks to the surrounding area within the jurisdiction of the City.

3. The proposed development will comply with the regulations of the Land Development Code; and

Two deviations are being requested as part of this project. First, the height of the monopine, at 50 feet, exceeds the 35 foot BLPD Redevelopment Subdistrict zone height limit by 15 feet. Second, the number of live trees proposed adjacent to the monopine is less than the number necessary to screen and integrate the faux tree (LDC section 141.0420(g)(6)). The proposed height, at 50 feet, allows AT&T to meet its coverage objective for the area. As demonstrated on AT&T supplied coverage maps, the proposed height of the monopine allows AT&T to provide wireless service to the surrounding area with a design that is unobtrusive and compatible with the surroundings. If AT&T is not able to construct the WCF at 50 feet in height, they have demonstrated that there would be gaps in service coverage which could result in the need for more wireless facilities in the surrounding area. In terms of the second deviation, less than the necessary quantity of live trees are provided to adequately screen and integrate the proposed faux tree. While LDC section 141.0420(g)(6) does not specify a certain quantity of live trees required, each project is analyzed and reviewed to determine whether the existing or proposed trees are of a sufficient size and quantity to screen the proposed faux landscape material. In this case, staff determined that the two live pine trees proposed adjacent to the monopine were less than the necessary number to effectively screen and integrate the monopine. To help support both deviation requests, six 36-inch box size jacaranda street trees are proposed in the public right-of-way. (24-inch box size street trees are the minimum size required by the City's landscape regulations.) The streetscape in front of the project site is largely devoid of landscape and the addition of these trees will result in a more visually appealing project overall, and will help screen and integrate the proposed monopine with the surrounding community. Based on the design of the project and permits required, the project complies with the applicable regulations, with the requested deviations.

4. The proposed use is appropriate at the proposed location.

WCF are permitted in commercial zones with the processing of a Limited Use, Process 1 approval. In this case, while located in a commercial zone, the project is also located in the Barrio Logan Planned District – Redevelopment Subdistrict, which requires the processing of a CUP and a Barrio Logan Planned District Permit, processed as an SDP. In addition, the project is located within the Coastal Overlay Zone, which requires a CDP. Two deviations are requested, which requires a PDP. Consistent with Council Policy 600-43, WCF are more preferred on property zoned as commercial or industrial and less preferred on properties with more sensitive uses. This particular zone consists of mixed uses, including commercial and residential, however this particular property contains no residential uses and the WCF is appropriately located. Wireless carriers are required to provide coverage within their license area. The WCF, designed as a faux tree is typical of

what is in the community landscape and with the addition of two pine trees immediately adjacent to the faux tree and the additional six street trees, the visual impacts will be minimized. The WCF will be better integrated into the surroundings and views will be improved with the addition of live trees. Therefore, the proposed use is appropriate at the proposed location.

Coastal Development Permit - Section 126.0708

1. The proposed coastal development will not encroach upon any existing physical accessway that is legally used by the public or any proposed public accessway identified in a Local Coastal Program land use plan; and the proposed coastal development will enhance and protect public views to and along the ocean and other scenic coastal areas as specified in the Local Coastal Program land use plan;

The proposed development will not encroach upon any existing physical accessway that is legally used by the public or any proposed public accessway identified in the Barrio Logan Local Coastal Program Land Use Plan. The proposed WCF will allow the provision of wireless service to the surrounding area utilizing a camouflage design technique. Designed as a monopine, the WCF will blend in with the surrounding proposed live trees adjacent to the faux tree and with the additional trees proposed in the public right-of-way. The proposed development is not in a specific area identified as a view corridor or other public view protection area. The design, as proposed, will act to integrate the WCF in with the surrounding neighborhood in a way that does not draw attention to the WCF.

2. The proposed coastal development will not adversely affect environmentally sensitive lands; and

The proposed WCF is located on a previously developed site and will not adversely affect environmentally sensitive lands as none are present on the premises.

3. The proposed coastal development is in conformity with the certified Local Coastal Program land use plan and complies with all regulations of the certified Implementation Program.

The proposed WCF is in conformance with the certified Local Coastal Program, as identified in the Barrio Logan Community Plan, and it complies with all applicable regulations of the certified Implementation Program.

4. For every Coastal Development Permit issued for any coastal development between the nearest public road and the sea or the shoreline of any body of water located within the Coastal Overlay Zone the coastal development is in conformity with the public access and public recreation policies of Chapter 3 of the California Coastal Act.

The proposed development is not located between the nearest public road and the sea or shoreline of any body of water, therefore this finding is not applicable to this project.

Planned Development Permit - Section 126.0604

1. The proposed development will not adversely affect the applicable land use plan;

While the Barrio Logan Community Plan does not specifically address WCFs, the City's General Plan (UD-15) requires that the visual impact of wireless facilities be minimized by concealing wireless facilities in existing structures or using screening techniques to hide or blend them into the surrounding area. The plan also calls for these facilities to be designed to be aesthetically pleasing and respectful of the neighborhood context. Furthermore, the plan states that equipment associated with wireless facilities be concealed from view. This project proposes to camouflage antennas on a 50-foot tall faux pine tree, referred to as a "monopine." The proposed faux tree is situated at the rear of the property, between two billboards, adjacent to Interstate 5. Two live pine trees are proposed adjacent to the monopine. Due to the limited space adjacent to the monopine, six 36-inch box size street trees are proposed within the public right-of-way which will act to screen and improve views of the monopine as seen from the public right-of-way. Equipment associated with the facility is located adjacent to the faux tree, behind an existing building, and will be concealed from view. Based on the design of this project, the WCF will not adversely affect the applicable land use plans.

2. The proposed development will not be detrimental to the public health, safety, and welfare;

The Telecommunication Act of 1996 preempts local governments from regulating the "placement, construction and modification of wireless communication facilities on the basis of the environmental effects of Radio Frequency (RF) emissions to the extent that such facilities comply with the Federal Communication Commission's (FCC) standards for such emissions." The proposed project would be consistent with the FCC's regulations for wireless facilities. To insure that the FCC standards are being met, a condition has been added to the permit to require that AT&T perform a model RF test and submit the findings in a report to the City of San Diego prior to the issuance of a building permit. (Note: This condition is in addition to LDC section 141.0420(b)(1)(A), which requires compliance with federal and state standards and regulations with regards to WCF's.) Therefore, based on the above, the project would not result in any significant health or safety risks to the surrounding area within the jurisdiction of the City.

3. The proposed development will comply with the regulations of the Land Development Code;

WCF are permitted in commercial zones with the processing of a Limited Use, Process 1 approval. In this case, while located in a commercial zone, the project is also located in the Barrio Logan Planned District – Redevelopment Subdistrict, which requires the processing of a CUP and a Barrio Logan Planned District Permit, processed as an SDP. In addition, the project is located within the Coastal Overlay Zone, which requires a CDP. Two deviations are requested, which requires a PDP. Consistent with Council Policy 600-43, WCF are more preferred on property zoned as commercial or industrial and less preferred on properties with more sensitive uses. Wireless carriers are required to provide coverage within their license area. The WCF, designed as a faux tree is typical of what is in the community landscape and with the addition of two pine trees immediately adjacent to the faux tree and the additional six street trees, the visual impacts will be minimized. The WCF

will be better integrated into the surroundings and views will be improved with the addition of live trees. Therefore, the proposed use is appropriate at the proposed location.

4. The proposed development, when considered as a whole, will be beneficial to the community; and

The proposed WCF consists of a 50-foot high monopine, associated antennas and equipment, along with two live trees adjacent to the monopine, and six street trees within the public right-of-way. The WCF, when considered as a whole, will be beneficial to the community by allowing the provision of wireless service to the community in a way that is respectful of the neighborhood context. The monopine is a type of faux tree utilized to support and camouflage antennas. Live trees are proposed adjacent to the tree, but due to limited space, six 36-inch box size jacaranda street trees are proposed within the public right-of-way. The street trees will act to both improve the appearance of the WCF as viewed from the public right-of-way and will improve the neighborhood's tree cover and streetscape. Therefore, when considered as a whole, this development will be beneficial to the community.

5. Any proposed deviations pursuant to Section 126.0602(b)(1) are appropriate for this location and will result in a more desirable project than would be achieved if designed in strict conformance with the development regulations of the applicable zone.

Two deviations are being requested as part of this project. First, the height of the monopine, at 50 feet, exceeds the 35 foot BLPD Redevelopment Subdistrict zone height limit by 15 feet. Second, the number of live trees proposed adjacent to the monopine is less than the number necessary to screen and integrate the faux tree (LDC section 141.0420(g)(6)). The proposed height, at 50 feet, allows AT&T to meet its coverage objective for the area. As demonstrated on AT&T supplied coverage maps, the proposed height of the monopine allows AT&T to provide wireless service to the surrounding area with a design that is unobtrusive and compatible with the surroundings. If AT&T is not able to construct the WCF at 50 feet in height, they have demonstrated that there would be gaps in service coverage which could result in the need for more wireless facilities in the surrounding area. In terms of the second deviation, less than the necessary quantity of live trees are provided to adequately screen and integrate the proposed faux tree. While LDC section 141.0420(g)(6) does not specify a certain quantity of live trees required, each project is analyzed and reviewed to determine whether the existing or proposed trees are of a sufficient size and quantity to screen the proposed faux landscape material. In this case, staff determined that the two live pine trees proposed adjacent to the monopine were less than the necessary number to effectively screen and integrate the monopine. To help support both deviation requests, six 36-inch box size jacaranda street trees are proposed in the public right-of-way. (24-inch box size street trees are the minimum size required by the City's landscape regulations.) The streetscape in front of the project site is largely devoid of landscape and the addition of these trees will result in a more visually appealing project overall, and will help screen and integrate the proposed monopine with the surrounding community. Based on the design of the project, the requested deviations are appropriate for this location and the project overall will result in a more desirable project than if designed in strict conformance with the regulations.

BE IT FURTHER RESOLVED that, based on the findings hereinbefore adopted by the Planning Commission, SITE DEVELOPMENT PERMIT NO. 1155461, CONDITIONAL USE PERMIT NO. 1155462, COASTAL DEVELOPMENT PERMIT NO. 1155463, and PLANNED DEVELOPMENT PERMIT NO. 1155464 are hereby GRANTED by the Planning Commission to the referenced Owner/Permittee, in the form, exhibits, terms and conditions as set forth in Permit Nos. 1155461, 1155462, 1155463, and 1155464, a copy of which is attached hereto and made a part hereof.

Alexander Hempton, AICP Development Project Manager Development Services

Adopted on: September 26, 2013

Internal Order No. 24002280

RECORDING REQUESTED BY CITY OF SAN DIEGO DEVELOPMENT SERVICES PERMIT INTAKE, MAIL STATION 501

PROJECT MANAGEMENT PERMIT CLERK MAIL STATION 501

SPACE ABOVE THIS LINE FOR RECORDER'S USE

INTERNAL ORDER NUMBER: 24002280

SITE DEVELOPMENT PERMIT NO. 1155461 CONDITIONAL USE PERMIT NO. 1155462 COASTAL DEVELOPMENT PERMIT NO. 1155463 PLANNED DEVELOPMENT PERMIT NO. 1155464 **AT&T – VFW** PROJECT NUMBER 261120

This SITE DEVELOPMENT PERMIT NO. 1155461, CONDITIONAL USE PERMIT NO. 1155462, COASTAL DEVELOPMENT PERMIT NO. 1155463, and PLANNED DEVELOPMENT PERMIT NO. 1155464 are granted by the Planning Commission of the City of San Diego to the VFW DON DIEGO POST 7420, Owner, and AT&T MOBILITY, Permittee, pursuant to San Diego Municipal Code [SDMC] sections 141.0420, 126.0501, 126.0301, 126.0701, and 126.0601. The site is located at 2100 Logan Avenue in the Barrio Logan Planned District, Redevelopment Subdistrict zone of the Barrio Logan Community Plan. The project site is legally described as: Lots 1, 2, 3, and 4, in Block 175, of San Diego Land and Town Company's addition, according to Map Thereof No. 379, filed in the Office of the County Recorder of San Diego County, October 30, 1886.

Subject to the terms and conditions set forth in this Permit, permission is granted to Owner/Permittee to construct, operate, and maintain a Wireless Communication Facility (WCF) described and identified by size, dimension, quantity, type, and location on the approved exhibits [Exhibit "A"] dated September 26, 2013, on file in the Development Services Department.

The project shall include:

- a. A 50-foot tall faux tree, or "monopine," supporting twelve (12) panel antennas with the following dimensions: 75.5" by 11.8" by 6.0";
- b. Two deviations are permitted with this PDP:

- The monopine, at 50-feet tall, deviates from the Barrio Logan Planned District (BLPD) Redevelopment Subdistrict zone height limit of 35-feet and LDC section 152.0317(e)(11) which states that, "In no case shall any utility or communication infrastructure exceed the height limitations contained in the BLPD."
- 2. Less than the necessary number of trees are provided (existing and proposed) adjacent to the monopine to effectively screen and integrate the monopine as is required by LDC section 141.0420(g)(6). In addition to the two pine trees proposed adjacent to the monopine, six 36-inch box size Jacaranda street trees are proposed within the public right-of-way as shown on Exhibit "A".
- c. Landscaping (planting, irrigation and landscape related improvements);
- d. Public and private accessory improvements determined by the Development Services Department to be consistent with the land use and development standards for this site in accordance with the adopted community plan, the California Environmental Quality Act [CEQA] and the CEQA Guidelines, the City Engineer's requirements, zoning regulations, conditions of this Permit, and any other applicable regulations of the SDMC.
- e. This structure is for the dual and equal purposes of providing landscape screening and camouflage, in addition to accommodating the Permittee's Operations on the Premises.

STANDARD REQUIREMENTS:

1. This permit must be utilized within thirty-six (36) months after the date on which all rights of appeal have expired. If this permit is not utilized in accordance with Chapter 12, Article 6, Division 1 of the SDMC within the 36 month period, this permit shall be void unless an Extension of Time has been granted. Any such Extension of Time must meet all SDMC requirements and applicable guidelines in effect at the time the extension is considered by the appropriate decision maker. This permit must be utilized by October 10, 2016.

2. This SDP, CUP, and PDP and corresponding use of this site shall expire on October 10, 2023. Upon expiration of this Permit, the facilities and improvements described herein shall be removed from this site and the property shall be restored to its original condition preceding approval of this Permit.

3. No later than ninety (90) days prior to the expiration of this permit, the Owner/Permittee may submit a new application to the City Manager for consideration with review and a decision by the appropriate decision maker at that time. Failure to submit prior to the deadline will be cause for enforcement for noncompliance, which may include penalties and fines.

4. Under no circumstances, does approval of this permit authorize the Owner/Permittee to utilize this site for wireless communication purposes beyond the permit expiration date. Use of this permit beyond the expiration date of this permit is prohibited.

5. No permit for the construction, occupancy, or operation of any facility or improvement described herein shall be granted, nor shall any activity authorized by this Permit be conducted on the premises until:

- a. The Owner/Permittee signs and returns the Permit to the Development Services Department; and
- b. The Permit is recorded in the Office of the San Diego County Recorder.

6. While this Permit is in effect, the subject property shall be used only for the purposes and under the terms and conditions set forth in this Permit unless otherwise authorized by the appropriate City decision maker.

7. This Permit is a covenant running with the subject property and all of the requirements and conditions of this Permit and related documents shall be binding upon the Owner/Permittee and any successor(s) in interest.

8. The continued use of this Permit shall be subject to the regulations of this and any other applicable governmental agency.

9. Issuance of this Permit by the City of San Diego does not authorize the Owner/Permittee for this Permit to violate any Federal, State or City laws, ordinances, regulations or policies including, but not limited to, the Endangered Species Act of 1973 [ESA] and any amendments thereto (16 U.S.C. § 1531 et seq.).

10. The Owner/Permittee shall secure all necessary building permits. The Owner/Permittee is informed that to secure these permits, substantial building modifications and site improvements may be required to comply with applicable building, fire, mechanical, and plumbing codes, and State and Federal disability access laws.

11. Construction plans shall be in substantial conformity to Exhibit "A." Changes, modifications, or alterations to the construction plans are prohibited unless appropriate application(s) or amendment(s) to this Permit have been granted.

12. All of the conditions contained in this Permit have been considered and were determinednecessary to make the findings required for approval of this Permit. The Permit holder is required to comply with each and every condition in order to maintain the entitlements that are granted by this Permit.

If any condition of this Permit, on a legal challenge by the Owner/Permittee of this Permit, is found or held by a court of competent jurisdiction to be invalid, unenforceable, or unreasonable, this Permit shall be void. However, in such an event, the Owner/Permittee shall have the right, by paying applicable processing fees, to bring a request for a new permit without the "invalid" conditions(s) back to the discretionary body which approved the Permit for a determination by that body as to whether all of the findings necessary for the issuance of the proposed permit can still be made in the absence of the "invalid" condition(s). Such hearing shall be a hearing de novo, and the discretionary body shall have the absolute right to approve, disapprove, or modify the proposed permit and the condition(s) contained therein.

13. The Owner/Permittee shall defend, indemnify, and hold harmless the City, its agents, officers, and employees from any and all claims, actions, proceedings, damages, judgments, or costs, including attorney's fees, against the City or its agents, officers, or employees, relating to the issuance of this permit including, but not limited to, any action to attack, set aside, void, challenge, or annul this development approval and any environmental document or decision. The City will promptly notify Owner/Permittee of any claim, action, or proceeding and, if the City should fail to cooperate fully in the defense, the Owner/Permittee shall not thereafter be responsible to defend, indemnify, and hold harmless the City or its agents, officers, and employees. The City may elect to conduct its own defense, participate in its own defense, or obtain independent legal counsel in defense of any claim related to this indemnification. In the event of such election, Owner/Permittee shall pay all of the costs related thereto, including without limitation reasonable attorney's fees and costs. In the event of a disagreement between the City and Owner/Permittee regarding litigation issues, the City shall have the authority to control the litigation and make litigation related decisions, including, but not limited to, settlement or other disposition of the matter. However, the Owner/Permittee shall not be required to pay or perform any settlement unless such settlement is approved by Owner/Permittee.

AIRPORT REQUIREMENTS:

14. Prior to issuance of a building permit, the Owner/Permittee shall provide a valid "Determination of No Hazard to Air Navigation" issued by the Federal Aviation Administration [FAA].

ENGINEERING REQUIREMENTS:

15. The project proposes to export 232 cubic feet of material from the project site. All excavated material listed to be exported, shall be exported to a legal disposal site in accordance with the Standard Specifications for Public Works Construction (the "Green Book"), 2003 edition and Regional Supplement Amendments adopted by Regional Standards Committee.

16. Prior to the issuance of any construction permit, the Permittee shall obtain a Public Rightof-Way permit for the proposed work in the Evans Street Right-of-Way.

17. Prior to the issuance of any construction permit, the Permittee shall incorporate any construction Best Management Practices necessary to comply with Chapter 14, Article 2, Division 1 (Grading Regulations) of the San Diego Municipal Code, into the construction plans or specifications.

18. Prior to the issuance of any construction permit the Permittee shall submit a Water Pollution Control Plan (WPCP). The WPCP shall be prepared in accordance with the guidelines in Appendix E of the City's Storm Water Standards.

LANDSCAPE REQUIREMENTS:

19. Prior to issuance of any construction permits, the Owner/Permittee shall submit complete landscape and irrigation construction documents consistent with the Land Development Manual, Landscape Standards to the Development Services Department for approval. The construction documents shall be in substantial conformance with Exhibit "A," on file in the Office of the Development Services Department.

20. Prior to issuance of any Certificate of Occupancy or activation of the WCF, it shall be the responsibility of the Owner/Permittee to install all required landscape and obtain all required landscape inspections. A "No Fee" Street Tree Permit shall be obtained for the installation, establishment, and on-going maintenance of all street trees.

21. The Owner/Permittee shall maintain all landscape in a disease, weed and litter free condition at all times. Severe pruning or "topping" of trees is not permitted. The trees shall be maintained in a safe manner to allow each tree to grow to its mature height and spread.

22. The Owner/Permittee shall be responsible for the maintenance of all landscape improvements in the right-of-way consistent with the Land Development Manual, Landscape Standards unless long-term maintenance of said landscaping will be the responsibility of a Landscape Maintenance District or other approved entity. In this case, a Landscape Maintenance Agreement shall be submitted for review by a Landscape Planner.

23. If any required landscape (including existing or new plantings, hardscape, landscape features, etc.) indicated on the approved construction document plans is damaged or removed during demolition or construction, the Owner/Permittee is responsible to repair and/or replace any landscape in kind and equivalent size per the approved documents to the satisfaction of the Development Services Department within 30 days of damage or prior to Final Landscape Inspection.

PLANNING/DESIGN REQUIREMENTS:

24. A topographical survey conforming to the provisions of the SDMC may be required if it is determined, during construction, that there may be a conflict between the building(s) under construction and a condition of this Permit or a regulation of the underlying zone. The cost of any such survey shall be borne by the Owner/Permittee.

25. All proposed hand-holes shall be covered with bark material to match the monopine trunk to the satisfaction of the Development Services Department.

26. Branches shall extend a minimum of 24-inches beyond the face of the proposed antennas to the satisfaction of the Development Services Department.

27. Starting branch height shall be no lower than 10-feet, as illustrated on the stamped, approved Exhibit "A."

28. All exposed cables, brackets and supports shall be painted to match the faux tree foliage to the satisfaction of the Development Services Department.

29. Radio-frequency transparent "socks" fully covering the front and back of the antennas (and any other components) shall be installed.

30. The Owner/Permittee is required to provide color samples of the faux tree prior to Building Permit issuance. This is to ensure that the proposed faux tree integrates with the surrounding landscape. Staff will pre-approve the color sample prior to Building Permit issuance. The exact faux tree color exhibit will be used during the FINAL INSPECTION. The color approved by Planning Staff must be identical to the as-built faux tree.

31. All private outdoor lighting shall be shaded and adjusted to fall on the same premises where such lights are located and in accordance with the applicable regulations in the SDMC.

32. All facilities and related equipment shall be: maintained in good working order; free from trash, debris, graffiti; and designed to discourage vandalism. Any damaged equipment shall be repaired or replaced within thirty (30) calendar days of notification by the City of San Diego.

33. The Owner/Permittee shall notify the City within 30 days of the sale or transfer of this site to any other provider or if the site is no longer operational requiring the removal and the restoration of this site to its original condition.

34. The photosimulation(s) for the proposed project shall be printed (not stapled) on the building plans. This is to ensure the construction team building the project is in compliance with approved the Exhibit "A."

35. No overhead cabling is allowed for this project.

36. Exposed mounting apparatus shall be removed and shall not remain on the monopine absent antennas.

37. The Owner/Permittee shall not cause or allow the antennas located on the monopine to be different sizes (length, width, or height) than as shown on the stamped approved plans.

38. The WCF shall conform to Exhibit "A" (consisting of the stamped approved plans and approved photosimulations) prior to receiving final inspection approval.

39. Prior to the issuance of a construction permit, the telecommunication provider shall provide a certified cumulative radio frequency model study demonstrating compliance with the Federal Communications Commission's Radio Frequency Guidelines. All significant contributors to the ambient RF environment should be considered in the radio frequency model study.

40. All equipment, including transformers, emergency generators and air conditioners belonging to the Permittee shall be designed and operated consistent with the City noise

ordinance. Ventilation openings shall be baffled and directed away from residential areas. Vibration resonance of operating equipment in the equipment enclosures shall be eliminated.

41. The Permittee shall place appropriate signage on the WCF as required by CAL-OSHA/FCC to the satisfaction of the Development Services Department.

INFORMATION ONLY:

- The issuance of this discretionary use permit alone does not allow the immediate commencement or continued operation of the proposed use on site. The operation allowed by this discretionary use permit may only begin or recommence after all conditions listed on this permit are fully completed and all required ministerial permits have been issued and received final inspection.
- A "Telecom Planning Inspection" will be required prior to Final Clearance from the City's Building Inspector to ensure compliance with the approved plans, exhibits, and associated conditions. Prior to calling for your Final Inspection from your building inspection official, please contact the Project Manager listed below at 619-446-5349 to schedule an inspection of the completed WCF. Please request the telecom inspection at least five working days ahead of the requested Final inspection.
 - Any party on whom fees, dedications, reservations, or other exactions have been imposed as conditions of approval of this Permit, may protest the imposition within ninety days of the approval of this development permit by filing a written protest with the City Clerk pursuant to California Government Code-section 66020.
 - This development may be subject to impact fees at the time of construction permit issuance.

APPROVED by the Planning Commission of the City of San Diego on September 26, 2013 and [Approved Resolution Number].

Permit Type/PTS Approval No.: SDP No. 1155461, CUP No. 1155462, CDP No. 1155463, and PDP No. 1155464 Date of Approval: 9/26/2013

AUTHENTICATED BY THE CITY OF SAN DIEGO DEVELOPMENT SERVICES DEPARTMENT

Alex Hempton, AICP Development Project Manager NOTE: Notary acknowledgment must be attached per Civil Code section 1189 et seq.

The undersigned Owner/Permittee, by execution hereof, agrees to each and every condition of this Permit and promises to perform each and every obligation of Owner/Permittee hereunder.

VFW DON DIEGO POST 7420 Owner

By

CHARLES ANFUSO HEAD TRUSTEE

AT&T MOBILITY Permittee

By

KEVIN MCGEE NETWORK MANAGER

NOTE: Notary acknowledgments must be attached per Civil Code section 1189 et seq.



THE CITY OF SAN DIEGO

Date of Notice: 6/10/2013

NOTICE OF RIGHT TO APPEAL ENVIRONMENTAL DETERMINATION

DEVELOPMENT SERVICES DEPARTMENT

JO# 24002280

PROJECT NAME/NUMBER: AT&T VFW/261120

COMMUNITY PLAN AREA: Barrio Logan Community Plan

COUNCIL DISTRICT: 8

LOCATION: The project is located at 2100 Logan Avenue San Diego CA, 92113.

PROJECT DESCRIPTION: A Site Development Permit, Conditional Use Permit, Coastal Development Permit and a Planned Development Permit for a Wireless Communication Facility (WCF) consisting of a proposed 50-foot tall faux tree supporting antennas and a 33-foot tall flag pole. In addition, the project would install ground-mounted equipment cabinets, new landscaping and other improvements.

ENTITY CONSIDERING PROJECT APPROVAL: City of San Diego Planning Commission.

ENVIRONMENTAL DETERMINATION: CEQA Exemption 15301 (Existing Facilities) and 15303 (New Construction)

ENTITY MAKING ENVIRONMENTAL DETERMINATION: City of San Diego

STATEMENT SUPPORTING REASON FOR ENVIRONMENTAL DETERMINATION: The City of San Diego determined that the project would qualify to be categorically exempt from CEQA pursuant to 15303(New Construction). 15303 is appropriate because it allows for the construction and installation of small new equipment and facilities and since the project would construct minor additions to the existing VFW building such as the faux tree with antennas the exemption applies and the exceptions listed in CEQA Section 15300.2 would not apply.

DEVELOPMENT PROJECT MANAGER:	Alex Hempton
MAILING ADDRESS:	1222 First Avenue, MS 501 San Diego, CA
	92101
PHONE NUMBER:	(619) 446-5349
PHONE NUMBER:	(619) 446-5349


On 4/26/2013 the City of San Diego made the above-referenced environmental determination pursuant to the California Environmental Quality Act (CEQA). This determination is appealable to the City Council. If you have any questions about this determination, contact the City Development Project Manager listed above.

Applications to appeal CEQA determination made by staff (including the City Manager) to the City Council must be filed in the office of the City Clerk within 15 business days from the date of the posting of this Notice. The appeal application can be obtained from the City Clerk, 202 'C' Street, Second Floor, San Diego, CA 92101.

This information will be made available in alternative formats upon request.



Photosimulation of proposed telecommunications site



Photosimulation of proposed telecommunications site

SITE JUSTIFICATION AT&T VFW 2100 Logan Avenue

PROJECT DESCRIPTION

The project proposes to install a wireless communication facility behind an existing VFW facility located at 2100 Logan Avenue in the Barrio Logan Community Plan area. The proposed communication facility will contain twelve (12) antennas inside a new 50 foot tower with the associated equipment located at the base of the tower.

The subject property is zoned BLPD – Redevelopment Subdistrict - Commercial and is developed with the VFW building. The property is surrounded by commercial development and the I-5 Freeway.

SITE DESIGN

The antennas will be located inside a new 50 foot tower. The antennas will be concealed from view. VFW signage will be included on the tower. The associated equipment will also be located at the base of the tower behind fencing.

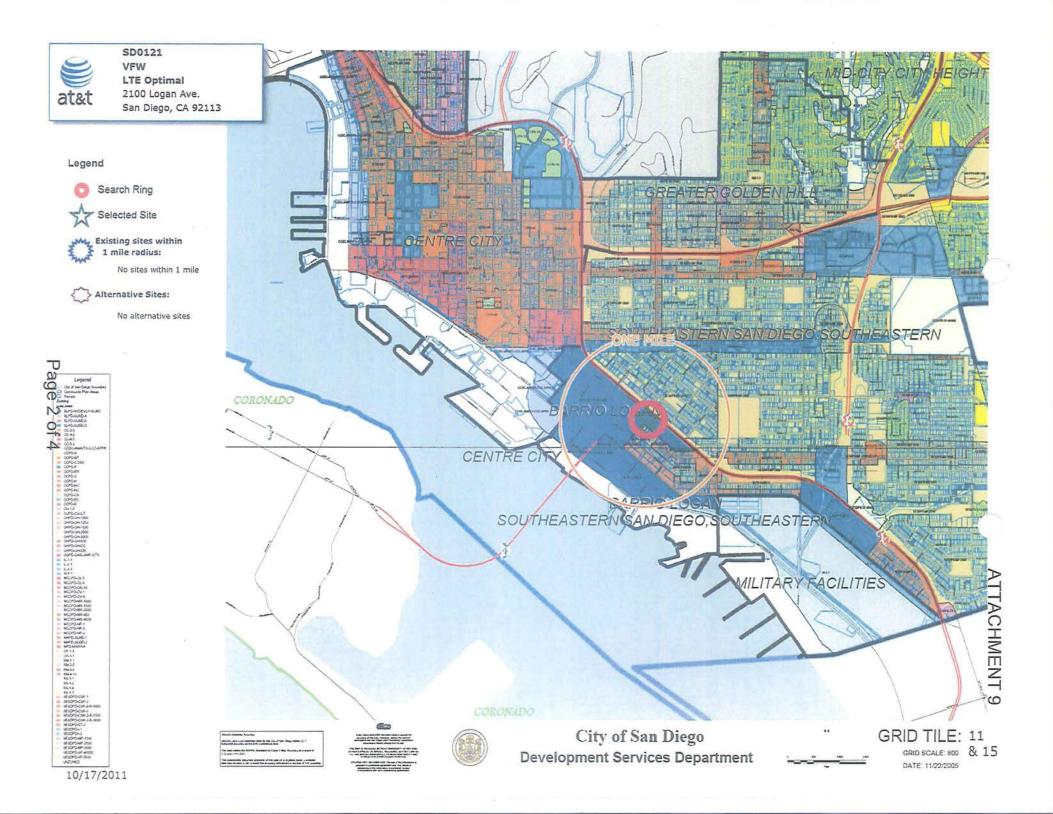
TECHNICAL ANALYSIS/SITE JUSTIFICATION

The proposed facility will provide increased wireless service coverage, including LTE, and capacity to AT&T customers in the surrounding area. The coverage includes the surrounding commercial and residential areas in the vicinity. Coverage plots have been provided to show the existing and proposed service to the area.

PREFERENCE 1 LOCATION – PROCESS 4 DESIGN

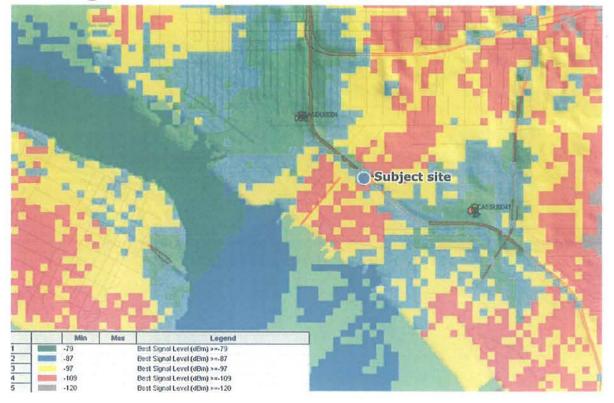
The property is a Preference 1 location because of the commercial use. However, the project requires a Process 4 Planned Development Permit approval because the proposed tower exceeds the 35 foot height limit.

No wireless carriers are located on the property at this time.

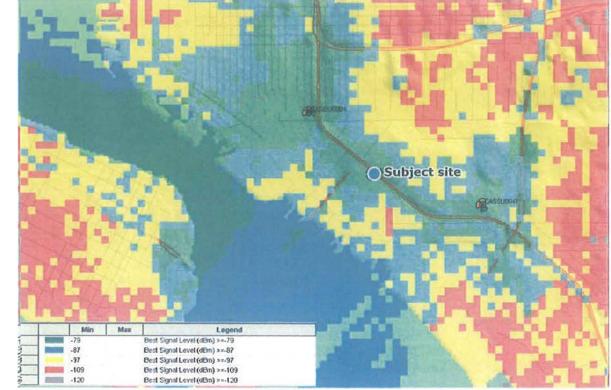




Coverage without site



Composite Coverage Plots with SD0121 at 35 ft.



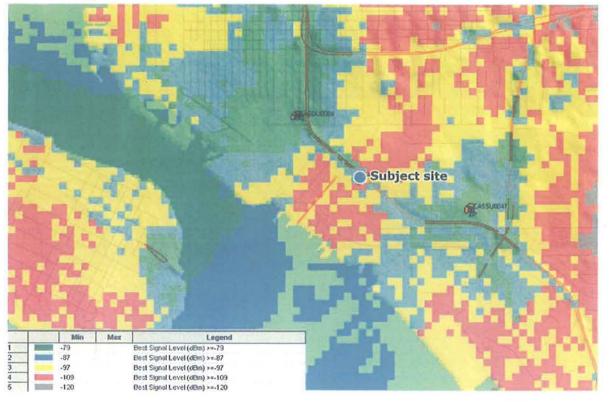


Page 3 of 4

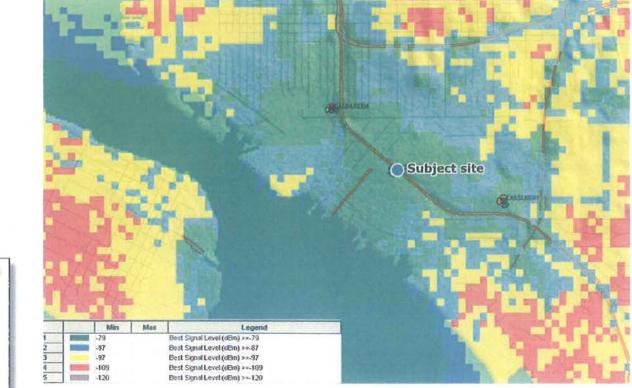
Coverage with site

ATTAC 新聞花NT 9 LTE Optimal at&t 2100 Logan Ave. San Diego, CA 92113

Coverage without site



Composite Coverage Plots with SD0121 at 50 ft.





Page 4 of 4

Coverage with site



PHOTO STUDY & KEY MAP

SD0121 VFW 2100 Logan Avenue San Diego, CA 92113

Prepared for: City of San Diego Department of Planning 1222 First Avenue MS 301 San Diego, CA 92101

Prepared by:

PlanCom, Inc. Contractor Representatives for AT&T Wireless

302 State Place Escondido, CA 92029 Contact: Shelly Kilbourn, Planning Consultant (619) 208-4685

October 18, 2011





Looking at north & west elevation




Looking at west and south elevation





Looking at east elevation



Looking north from site






Looking south from site



Looking east from site



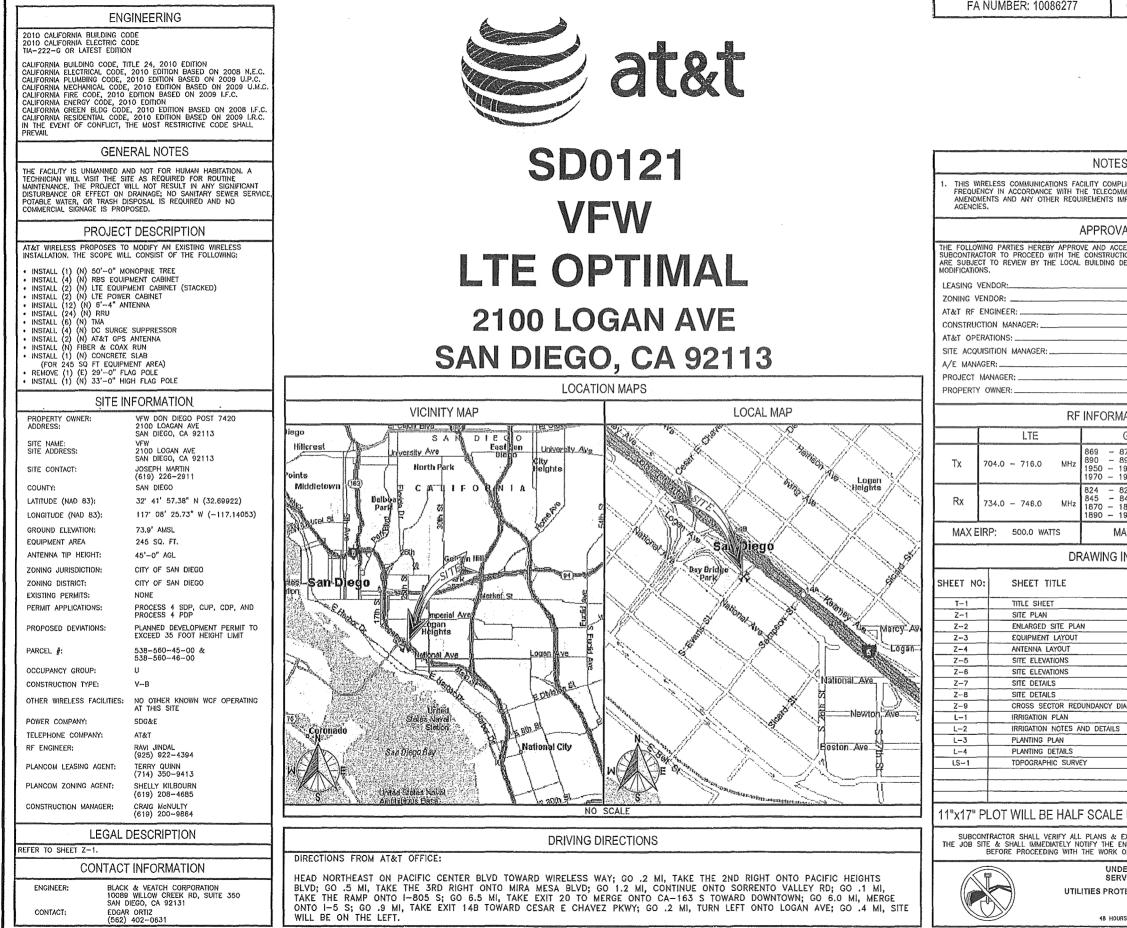


Looking west from site



Aerial photo of site

FA NUMBER: 10086277



A	TTACHMENT	11
CASPR NUMBER: 3601003105	5738 PACIFIC CENTEI SAN DIEGO, CA 92	
TES		
DMPLIES WITH FEDERAL STANDARDS FOR RADIO COMMUNICATIONS ACT OF 1996 AND SUBSEQUENT S IMPOSED BY STATE OR FEDERAL REGULATORY	R	
DVALS	BLACK&VE	ATCH
ACCEPT THESE DOCUMENTS & AUTHORIZE THE UCTION DESCRIBED HEREIN. ALL DOCUMENTS G DEPARTMENT & MAY IMPOSE CHANGES OR DATE:DATE:	10950 GRANDVIEW OVERLAND PARK, KANS/ (913) 458–200	DRIVE \S 66210 0
DATE;	PROJECT NO:	168151
DATE: DATE:	DRAWN BY:	AW
DATE: DATE:	CHECKED BY:	мн
DATE: DATE: DATE: DATE:	M 03/06/13 CITY COMMENTS L 12/04/12 CITY COMMENTS K 09/12/12 MARKET COMME	offe
RMATION	J 08/24/12 MARKET COMME	ars
GSM UMTS	I 07/02/12 MARKET COMME H 05/05/12 LANDLORD COM	
- 874,6 MHz - 891,4 MHz 874.6 - 879.6 MHz	G 01/24/12 CLIENT COMMEN F 12/28/11 CITY COMMENTS	
– 1952,8 MHz 1945 – 1950 MHz – 1980 MHz	E 09/22/11 CLIENT COMMEN	
– 829.4 MHz – 846.4 MHz 829.6 – 834.4 MHz	D 09/02/11 CLIENT COMMEN C 08/12/11 CLIENT COMMEN	
- 1872.8 MHz 1865 - 1869.8 MHz - 1900 MHz	REV DATE DESCRIPTION	
MAX ERP: 850 MHz: 54 WATTS 1900 MHz: 54.5 WATTS		
G INDEX	ENGINEER OF R	CORD
	MAGED SAMIR G. HI	
	CA NO. 80188 BLACK & VEATC	н
	10950 GRANDVIEW OVERLAND PARK, KS	66210
	(913) 458–200	<u> </u>
	IT IS A VIOLATION OF LAW FOR UNLESS THEY ARE ACTING UNDER OF A LICENSED PROFESSIONAL	ANY PERSON,
/ DIAGRAM	OF A LICENSED PROFESSIONAL TO ALTER THIS DOCUM	ENGINEER,
ILS		
	SD0121 VFW	
	2100 LOGAN A SAN DIEGO, CA	
	ZONING	52115
LE UNLESS OTHERWISE NOTED	SHEET TITLE	
& EXISTING DIMENSIONS & CONDITIONS ON E ENGINEER IN WRITING OF ANY DISCREPANCIES RK OR BE RESPONSIBLE FOR SAME	TITLE SHEE	т
NDERGROUND ERVICE ALERT	SHEET NUMBER	
ROTECTION CENTER, INC.		
811	II T-1	1

NOTES:

- 1. NO EXISTING PARKING SPACE WILL BE USED OR REMOVED BY THIS PROJECT.
- 2. THE APPLICANT SHALL OBTAIN A PUBLIC RIGHT-OF-WAY PERMIT FOR THE PROPOSED WORK IN THE EVANS STREET RIGHT-OF-WAY.
- 3. SAN DIEGO MUNICIPAL CODE SECTION 142,0607 REPAIR AND REPLACEMENT OF PUBLIC FACILITIES REQUIRES WHERE IN THE COURSE OF DEVELOPMENT OF PRIVATE PROPERTY, PUBLIC FACILITIES ARE DAMAGED OR REMOVED THE PROPERTY OWNER/PERMITTEE SHALL, AT NO COST TO THE CITY, REPAIR OR REPLACE THE PUBLIC FACILITY TO THE SATISFACTION OF THE CITY ENGINEER.
- 4. PRIOR TO THE ISSUANCE OF ANY CONSTRUCTION PERMIT, THE PERMITTEE SHALL INCORPORATE ANY CONSTRUCTION BEST MANAGEMENT PRACTICES NECESSARY TO COMPLY WITH CHAPTER 14, ARTICLE 2, DIVISION 1 (GRADING REGULATIONS) OF THE SAN DIEGO MUNICIPAL CODE, INTO THE CONSTRUCTION PLANS OR SPECIFICATIONS.
- PRIOR TO THE ISSUANCE OF ANY CONSTRUCTION PERMIT THE PERMITTEE SHALL SUBMIT A WATER POLLUTION CONTROL PLAN (WPCP). THE WPCP SHALL BE PREPARED IN ACCORDANCE WITH THE GUIDELINES IN APPENDIX E OF THE CITY'S STORM WATER STANDARDS
- WCF ENERGY USED: 33,000kWh CONSUMED ANNUALLY, 0% FROM ON-SITE RENEWABLE POWER SOURCES.
- 7. FLAGPOLE IS TO EITHER HAVE LIGHTING AT NIGHT OR SHOULD ONLY HAVE A FLAG DURING THE DAY.

LESSEE'S CERTIFICATE STANDARD WIRELESS FACILITY PROJECT FOR POST CONSTRUCTION BMP'S

I/WE THE UNDERSIGNED, AS A LESSEE OF A PORTION OF THE PROPERTY DESCRIBED AS 2100 LOGAN AVE, SAN DIEGO, CA 92113

(ADDRESS OR LEGAL DESCRIPTION)

UNDERSTAND THAT, IN ACCORDANCE WITH THE SAN DIEGO MUNICIPAL CODE, LAND DEVELOPMENT MANUAL - STORM WATER STANDARDS, THIS PROJECT IS REQUIRED TO "IDENTIFY POLLUTANTS FROM THE PROJECT AREA" AND INCORPORATE "SITE DESIGN" AND "SOURCE CONTROL" EMP'S.

I CERTIFY TO THE BEST OF MY KNOWLEDGE, THAT THE POLLUTANTS ANTICIPATED BY THE PROPOSED LAND USE ARE AS FOLLOWS:

SEDIMENTS

NUTRIENTS TRASH AND DEBRIS OXYGEN DEMANDING SUBSTANCE OIL AND GREASE BACTERIA AND VIRUSES PESTICIDES


I/WE WILL INCORPORATE THE FOLLOWING INTO THE SITE DESIGN:

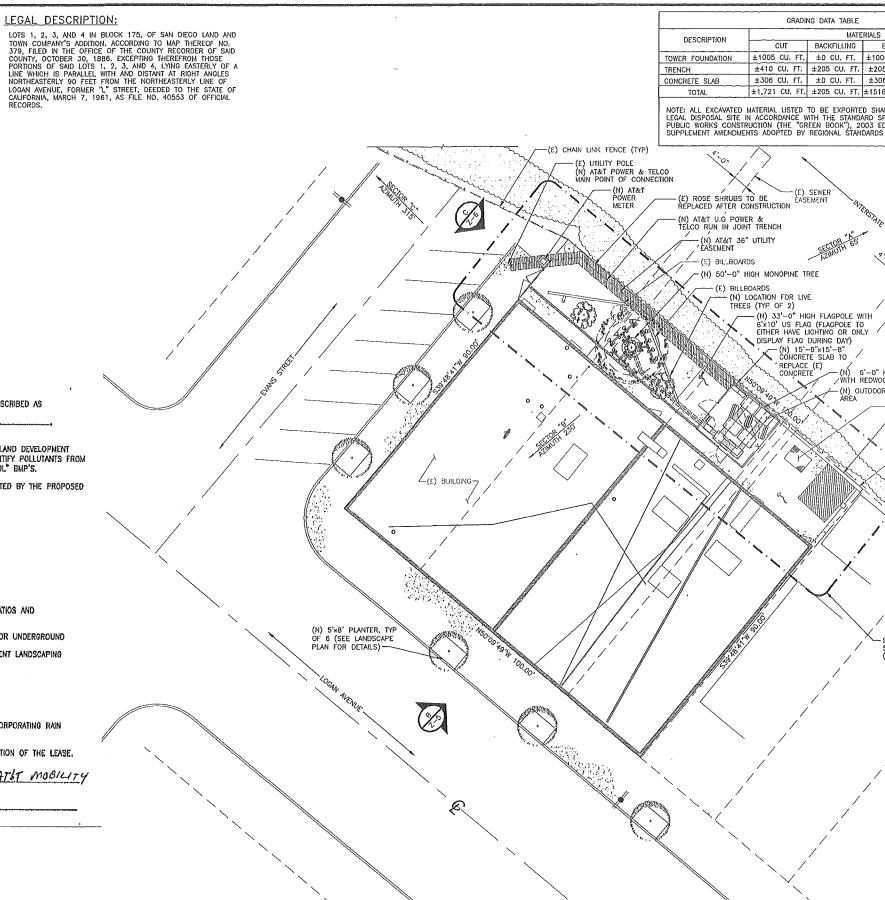
- MAINTAIN PRE-DEVELOPMENT RUNOFF CHARACTERISTICS;
 MINIMIZE IMPERVIOUS FOOT PRINT BY CONSTRUCTING WALKWAYS, PATIOS AND DRIVEWAYS WITH PERMEABLE SURFACES;
- CONSERVE NATURAL AREAS; USE NATURAL DRAINAGE SYSTEMS AS OPPOSED TO LINED SWALES OR UNDERGROUND
- DSE INIONE UNUNDE STATEMS AS DIFUSED TO ENED STATES ON ONDERVICES OF DRAINAGE SYSTEMS;
 DRAIN ROOF TOPS, WALKWAYS, PATIOS AND DRIVEWAYS INTO ADJACENT LANDSCAPING TO DISCHARGING TO THE PUBLIC DRAINAGE SYSTEM;
 PRESERVE EXISTING NATIVE TREES AND SHRUBS;
- PRIOR
- * PROTECT ALL SLOPES FROM EROSION.

ADDITIONALLY, I/WE WILL:

- MINIMIZE THE USE OF PESTICIDES;
- * USE EFFICIENT IRRIGATION SYSTEMS AND LANDSCAPING DESIGN, INCORPORATING RAIN SHUTOFF DEVICES AND FLOW REDUCERS AS NEEDED.

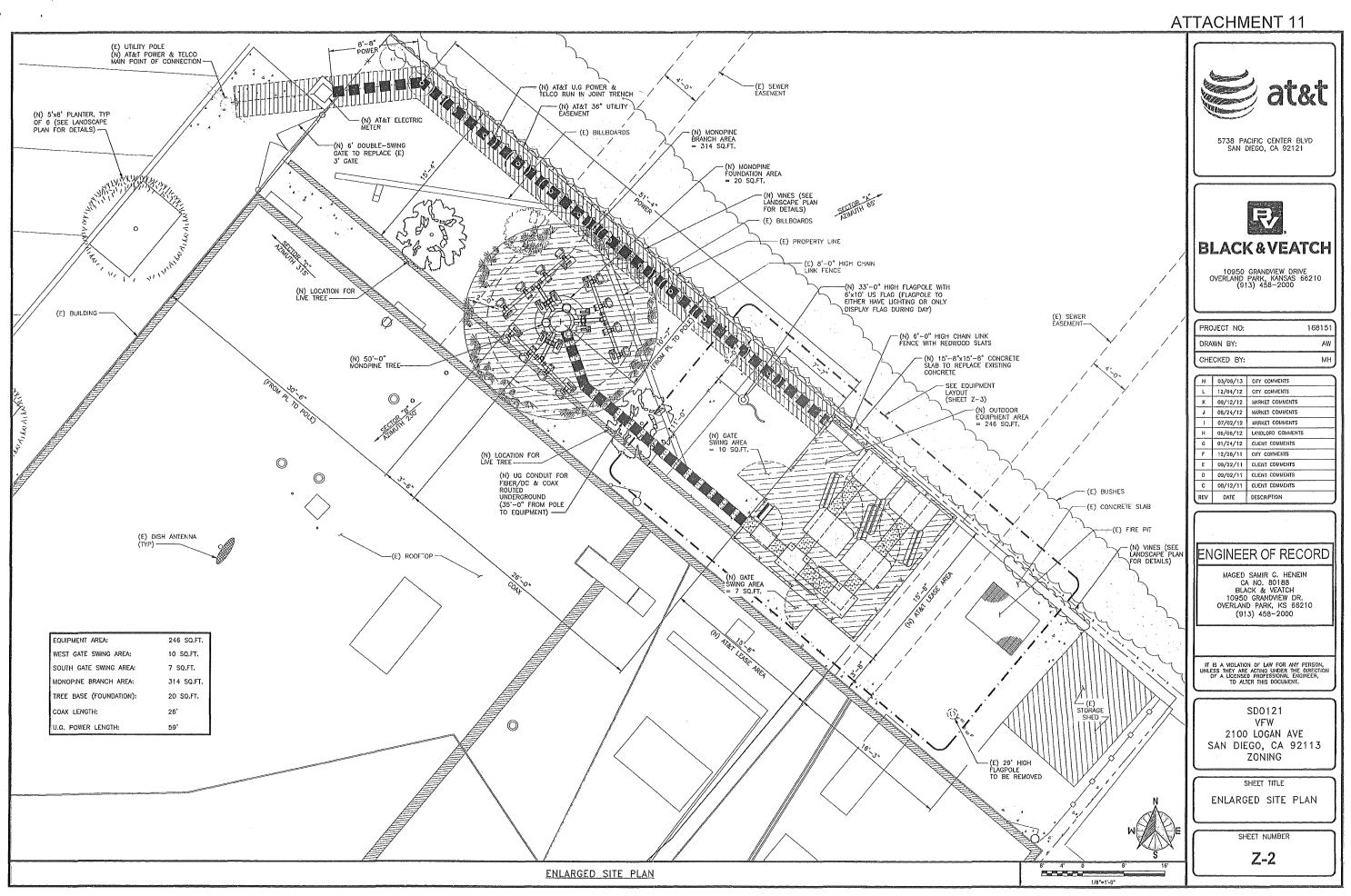
I/WE WILL MAINTAIN THE ABOVE STANDARD PERMANENT BARP'S FOR THE DURATION OF THE LEASE.

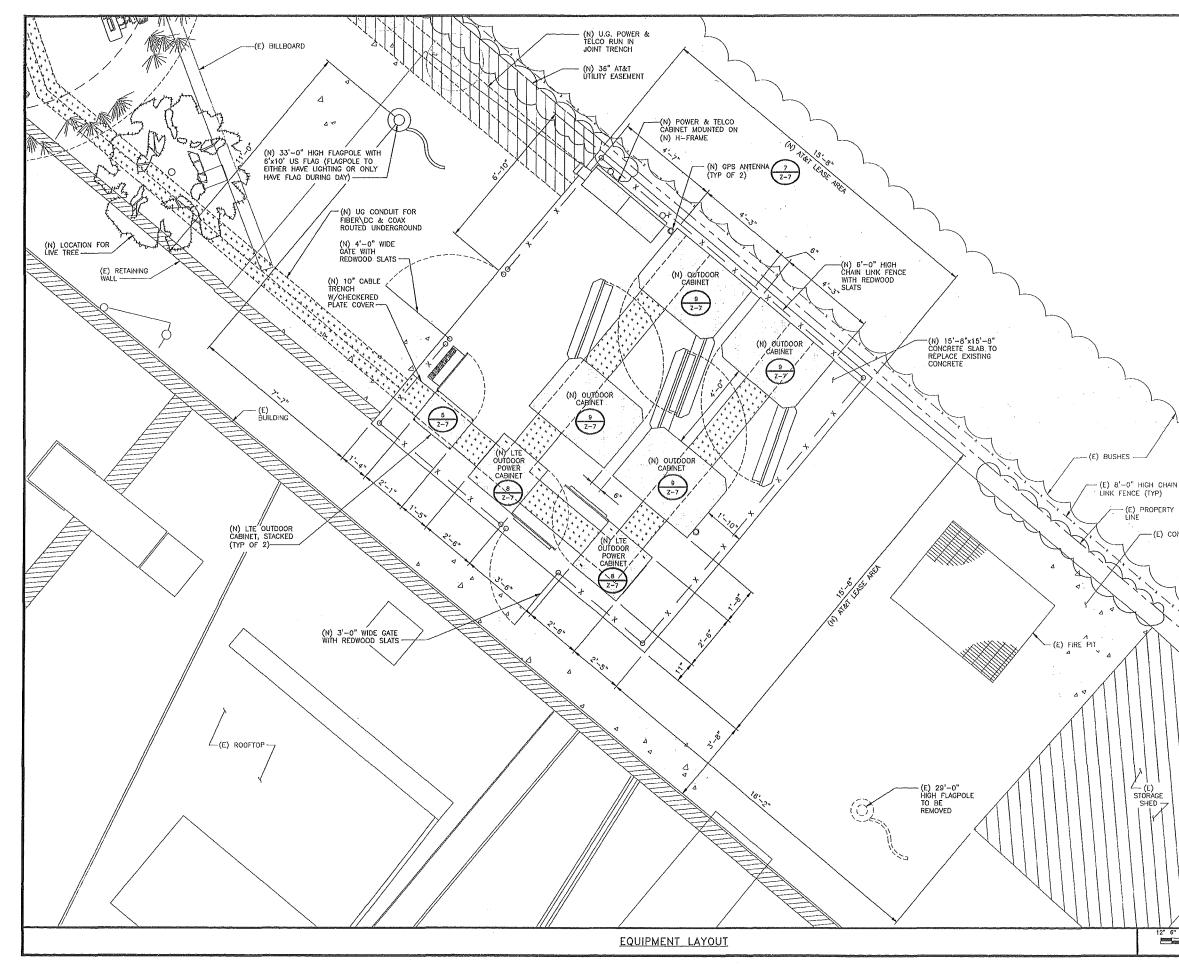




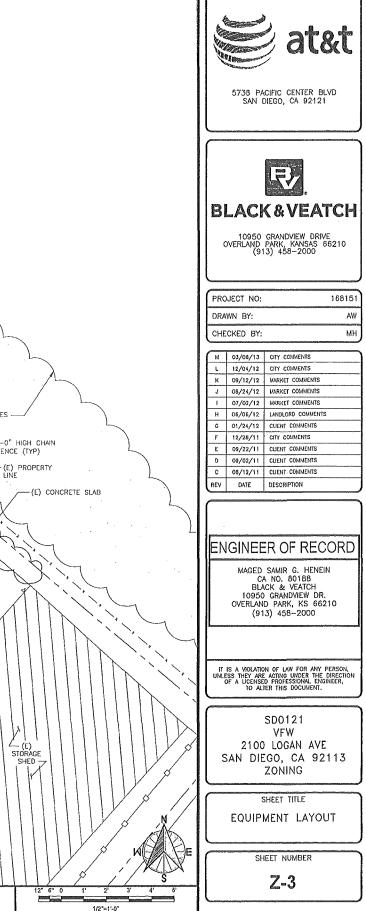
<u>SITE PLAN</u>

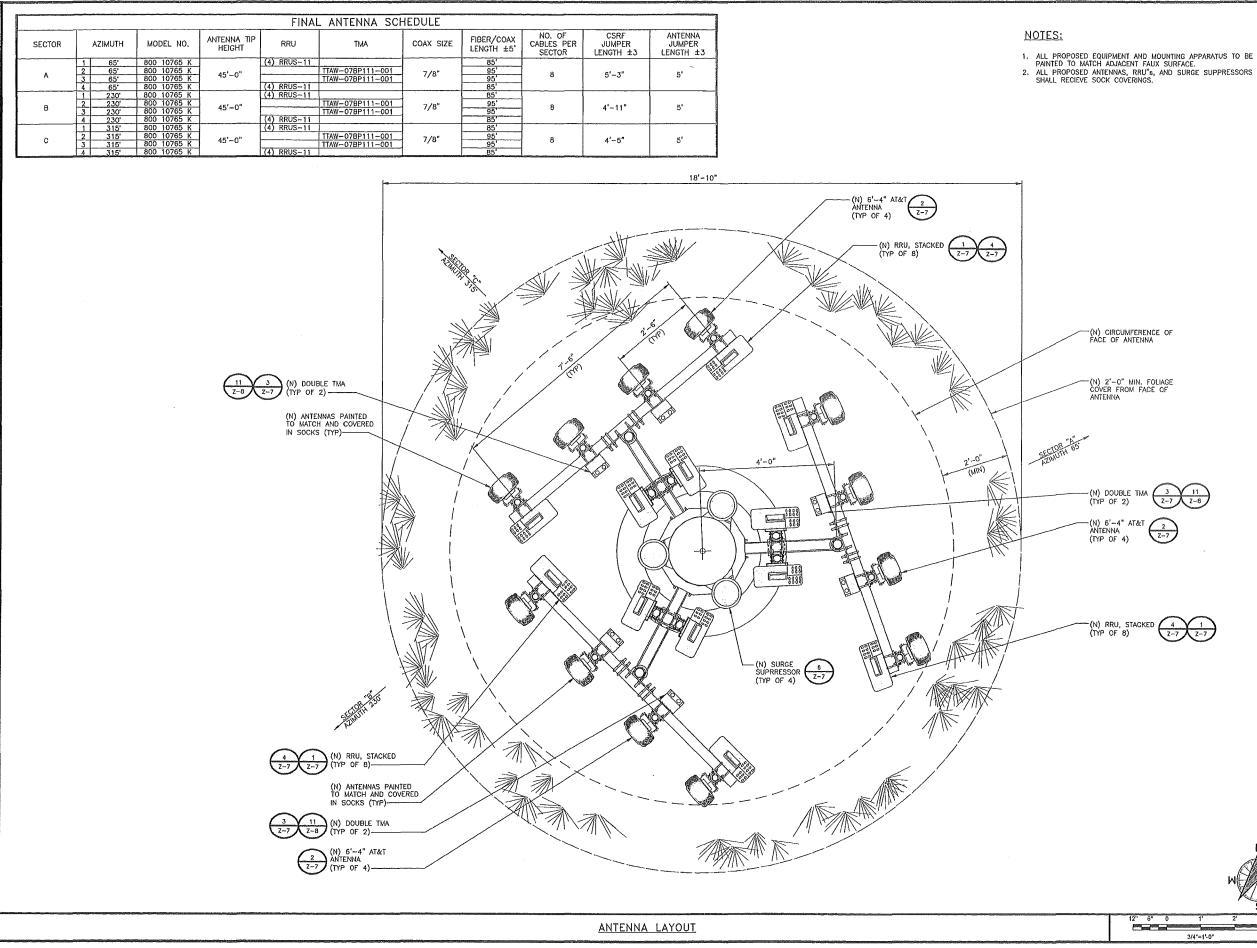
AT	TACHMENT 11
G DATA TABLE MATERIALS BACKFILLING EXPORT IMPORT (SAND) ±0 CU, FT. ±1005 CU, FT. ±32 CU, FT. ±205 CU, FT. ±205 CU, FT. ±59 CU, FT. ±205 CU, FT. ±306 CU, FT. ±153 CU, FT. ±205 CU, FT. ±306 CU, FT. ±153 CU, FT. ±205 CU, FT. ±1616 CU, FT. ±244 CU, FT. ±205 CU, FT. ±1516 CU, FT. ±244 CU, FT. ±205 CU, FT. ±1516 CU, FT. ±244 CU, FT. ±205 CU, FT. ±1516 CU, FT. ±244 CU, FT. ±205 CU, FT. ±1616 CU, FT. ±244 CU, FT. ±205 CU, FT. ±1616 CU, FT. ±244 CU, FT. ±205 CU, FT. ±206 CU, FT. ±207 CU, FT. ±2	S738 PACIFIC CENTER BLVD SAN DIEGO, CA 92121
SEWER MENT HIRRAN SECTOR H STATUS HEE	BLACK & VEATCH 0950 GRANDVIEW DRIVE OVERLAND PARK, KANSAS 66210 (913) 458-2000
H FLAGPOLE WITH (E) SEWER (FLAGPOLE TO GHTING OR ONLY JURING DAY) 8'X15'-8' (E) (N) 6'-0" HIGH CHAIN LINK FENCE (N) OUTDOOR EQUIPMENT AREA (E) FIRE PIT (N) VINES (SEE LANDSCAPE PLAN FOR DETAILS) (E) PROPERTY LINE (TP) (E) BUSHES	PROJECT NO: 168151 DRAWN BY: AW CHECKED BY: MH M 03/05/13 CITY COMMENTS L 12/04/12 CITY COMMENTS L 12/04/12 MARKET COMMENTS J 06/24/12 MARKET COMMENTS J 06/24/12 MARKET COMMENTS I 07/02/12 MARKET COMMENTS B 06/06/12 LIANDLORD COMMENTS F 12/28/11 CITY COMMENTS F 02/21/11 CUENT COMMENTS D 09/02/111 CUENT COMMENTS C 08/12/11 CUENT COMMENTS REV DATE DESCRIPTION
SEE ENLARGED SITE PLAN (SHEET Z-2)	ENGINEER OF RECORD MAGED SAMIR G. HENEIN CA NO. 80188 BLACK & VEATCH 10950 GRANDVIEW DR. OVERLAND PARK, KS 66210 (913) 458-2000
	SD0121 VFW 2100 LOGAN AVE SAN DIEGO, CA 92113 ZONING SHEET TITLE
30' 20' 10' 0 30' 60' 1'=30'	SITE PLAN SHEET NUMBER Z-1





,



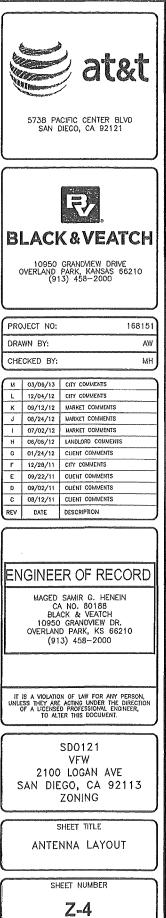


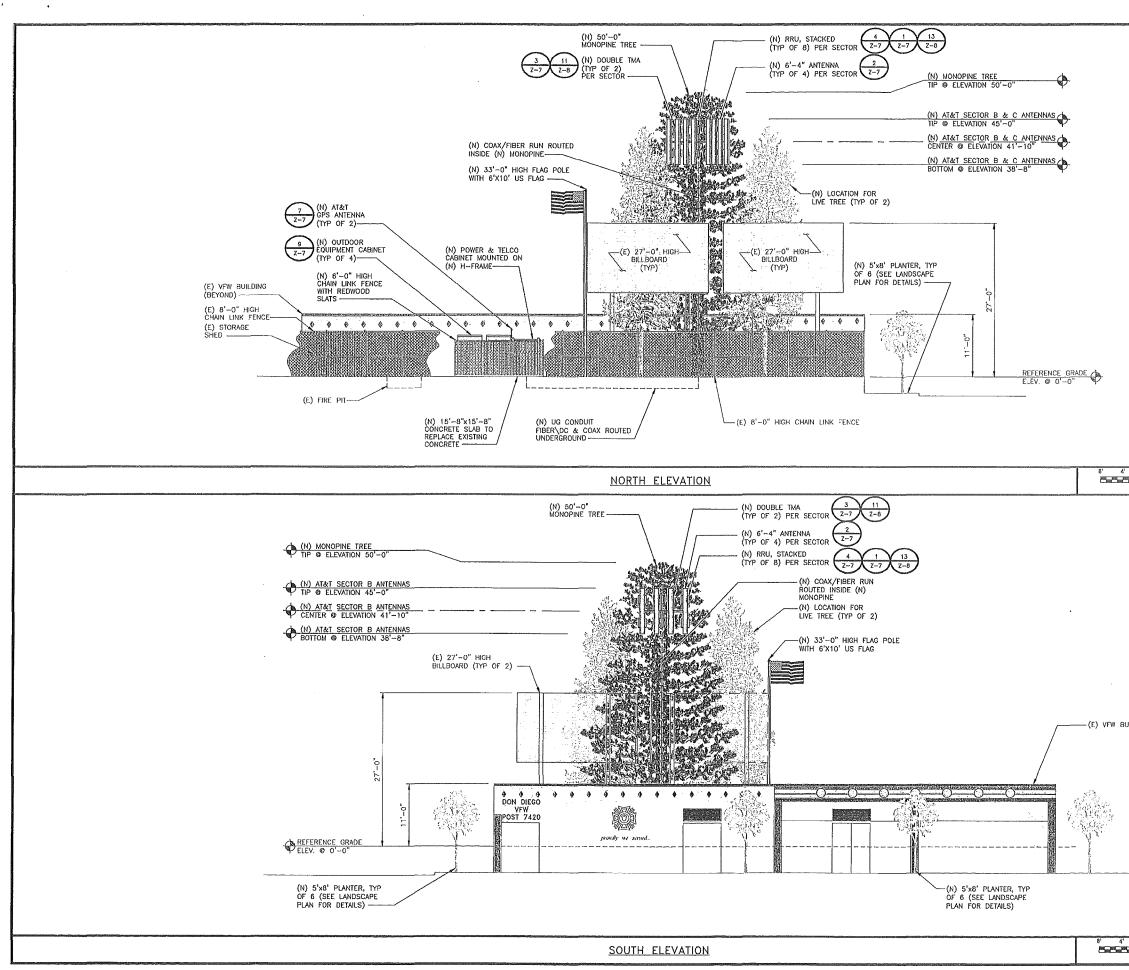
.

ATTACHMENT 11

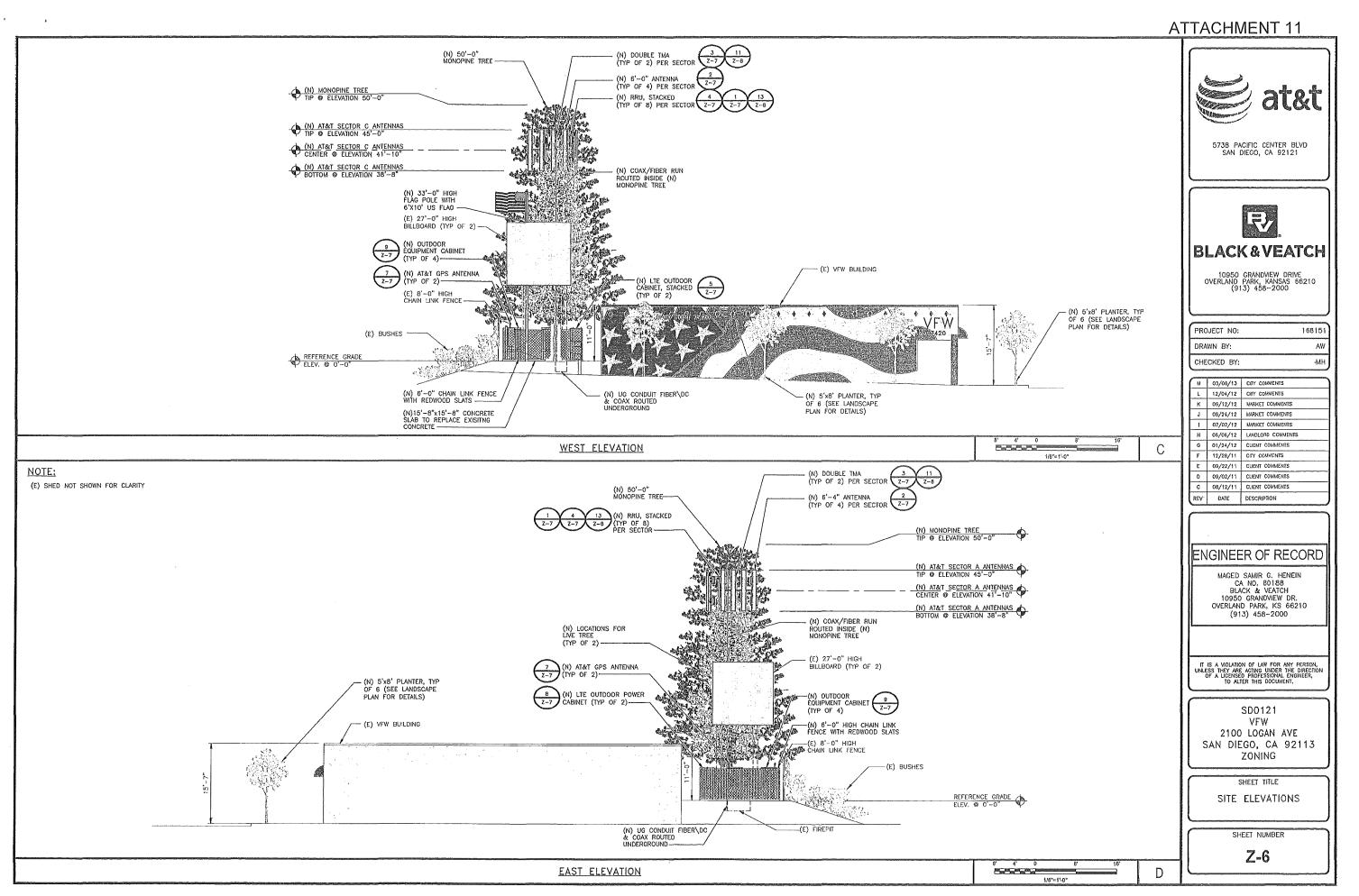
-(N) CIRCUMFERENCE OF FACE OF ANTENNA -(N) 2'-0" MIN. FOLIAGE COVER FROM FACE OF ANTENNA -(N) DOUBLE THA 3 11 (TYP OF 2) Z-7 Z-8 -(N) 6'--4" AT&T ANTENNA (TYP OF 4) $\left(\frac{2}{2-7}\right)$ -(N) RRU, STACKED 4 (TYP OF 8) Z-7 2-7人2-7

3/4"=1'-0"

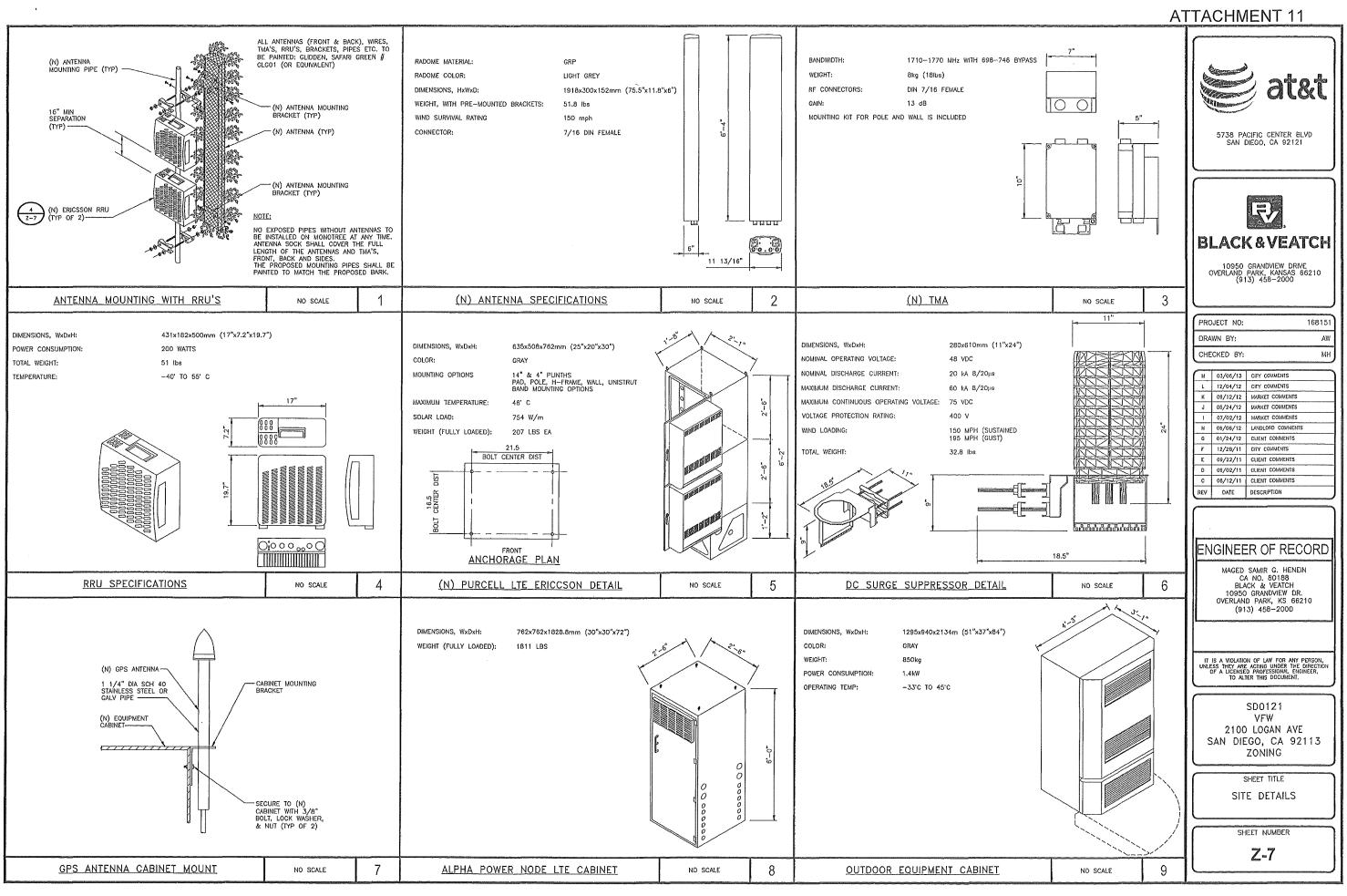


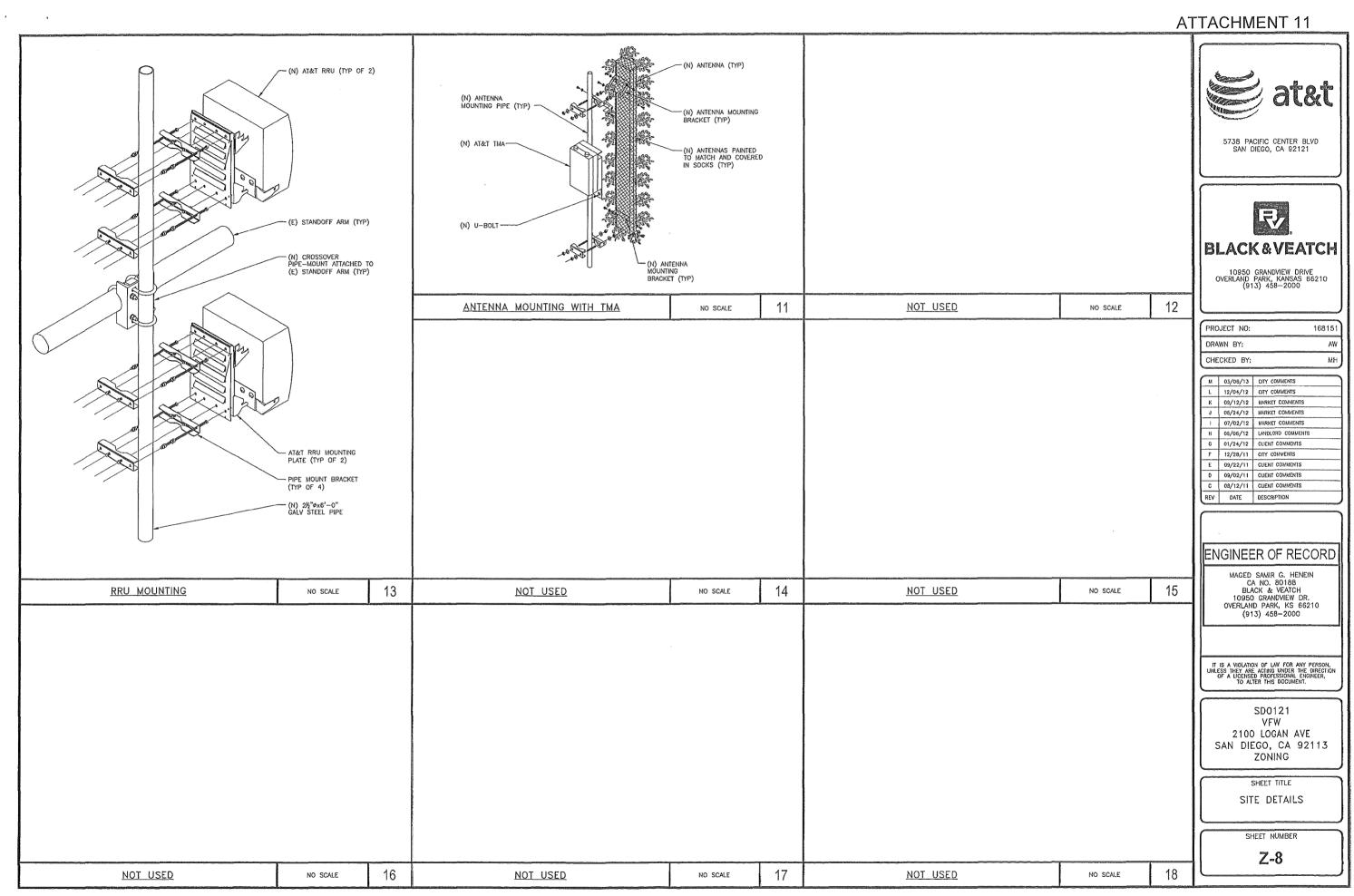


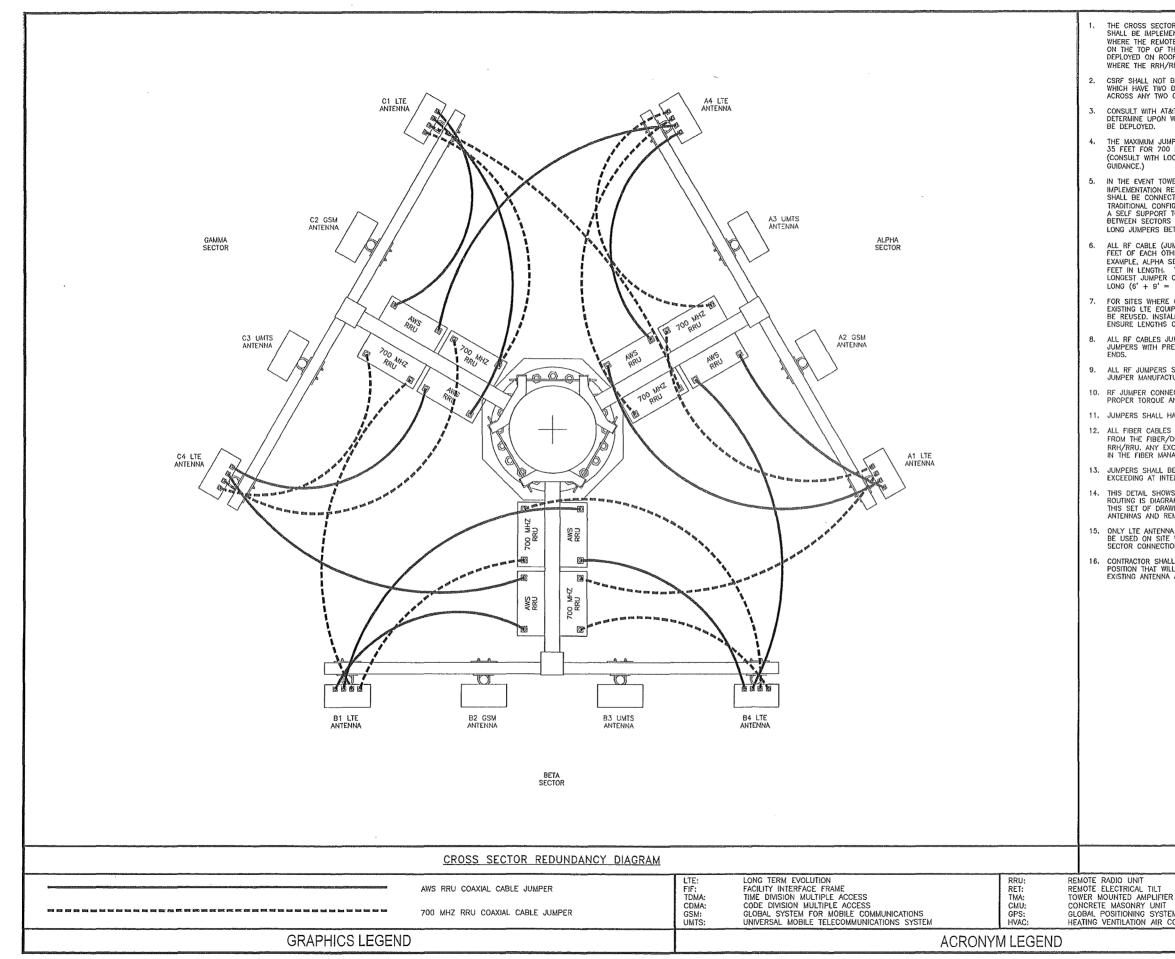
	A	TTACHMENT '	11
		ST38 PACIFIC CENTER SAN DIEGO, CA 921	
		BLACK & VEA 10950 GRANDVIEW DI OVERLAND PARK, KANSAS (913) 458-2000	RIVE 66210
		PROJECT NO:	168151
		DRAWN BY: CHECKED BY;	- WA МН
0 8' 16'	A	M 03/06/13 CITY COMMENTS L 12/04/12 CITY COMMENTS K 09/12/12 MARKET COMMENT J 06/24/12 MARKET COMMENT I 07/02/12 MARKET COMMENT G 01/24/12 LUNDLORD COMMENTS F 12/28/11 CUENT COMMENTS D 09/02/11 CUENT COMMENTS C 08/12/11 CUENT COMMENTS C 08/12/11 CUENT COMMENTS REV DATE DESCRIPTION	
JILDING		IT IS A VIOLATION OF LAW FOR AN UNLESS THEY ARE ACTING UNDER TI OF A LICENSED PROFESSIONAL E TO ALTER THIS DOCUMEN	Y PERSON, IE DIRECTION NGINEER, T,
		SD0121 VFW 2100 LOGAN AV SAN DIEGO, CA 9 ZONING	
		SHEET TITLE SITE ELEVATIO	٧S
		SHEET NUMBER	
0 8' 16'		Z-5	
1/8"=1'-0"	В		



Page 7 of 15







ATTACHMENT 11

THE CROSS SECTOR REDUNDANCY FEATURE (CSRF) SHALL BE IMPLEMENTED ONLY ON TOWER STIES, WHERE THE REMOTE RADIOS (RRH/RRU) ARE MOUNTED ON THE TOP OF THE TOWER. CSRF SHALL NOT BE DEPLOYED ON ROOFTOP SITES DAS SYSTEMS OR WHERE THE RRH/RRU IS MOUNTED ON THE GROUND. CSRF SHALL NOT BE DEPLOYED ON TOWER TOP SITES. WHICH HAVE TWO DIFFERENT RADIATION CENTER LINES ACROSS ANY TWO OR MORE SECTORS. CONSULT WITH AT&T MARKET PERSONNEL TO DETERMINE UPON WHICH LTE WAVE, THE CSRF WILL BE DEPLOYED. THE MAXIMUM JUMPER LENGTH SHOULD NOT EXCEED 35 FEET FOR 700 MHZ AND AWS FREQUENCIES. (CONSULT WITH LOCAL MARKET RF FOR ADDITIONAL IN THE EVENT TOWER TOP SITES CANNOT MEET THESE IMPLEMENTATION RESTRICTIONS, THE RRH'S/RRU'S SHALL BE CONNECTED TO THE ANTENNA IN THE TRADITIONAL CONFIGURATION, (E.G. LOW RF HEIGHT ON A SELF SUPPORT TOWER, WHERE THE DISTANCE BETWEEN SECTORS WOULD REQUIRE EXCESSIVELY LONG JUMPERS BETWEEN ADJACENT SECTORS.) ALL RF CABLE (JUMPER) LENGTHS SHALL BE WITHIN 9 FEET OF EACH OTHER ACROSS ALL SECTORS. FOR EXAMPLE, ALPHA SECTOR'S SHORTEST JUMPER IS 6 FEET IN LENGTH. THEREFORE, GAMMA SECTOR'S LONGEST JUMPER CAN BE NO MORE THAN 15 FEET LONG (6' + 9' = 15')FOR SITES WHERE CSRF WILL BE IMPLEMENTED WITH EXISTING LTE EQUIPMENT, EXISTING RF JUMPER MAY BE REUSED, INSTALLER SHALL MEASURE JUMPERS AND ENSURE LENGTHS COMPLY WITH NOTE 6.

ALL RF CABLES JUMPERS SHALL USE PRE-MADE JUMPERS WITH PRE-INSTALLED CONNECTORS ON BOTH ENDS.

ALL RF JUMPERS SHALL BE FROM APPROVED RF JUMPER MANUFACTURERS.

10. RF JUMPER CONNECTORS SHALL BE INSTALLED WITH PROPER TORQUE AND WEATHERPROOFING.

11. JUMPERS SHALL HAVE RF SWEEP PERFORMED.

12. ALL FIBER CABLES SHALL BE OF THE SAME LENGTH FROM THE FIBER/DC SURGE PROTECTION BOX TO THE RRH/RRU, ANY EXCESS FIBER SHOULD BE SPOOLED IN THE FIBER MANAGEMENT BOX

13. JUMPERS SHALL BE SUPPORTED AT INTERVALS NOT EXCEEDING AT INTERVALS NOT EXCEEDING 3 FEET.

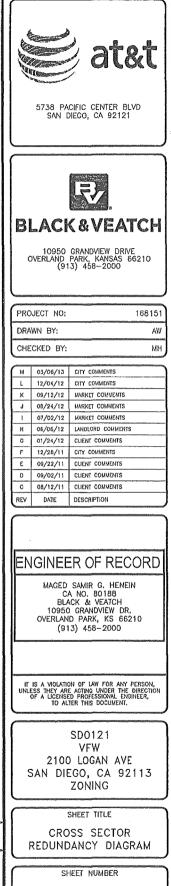
THIS DETAIL SHOWS LTE RF JUMPER CONNECTION. ROUTING IS DIAGRAMMATIC. SEE ANTENNA PLAN IN THIS SET OF DRAWINGS FOR ACTUAL LOCATION OF ANTENNAS AND REMOTE RADIOS.

15. ONLY LTE ANTENNA POSITION 1 OR POSITION 4 WILL BE USED ON SITE WHEN MAKING THE LTE CROSS SECTOR CONNECTIONS,

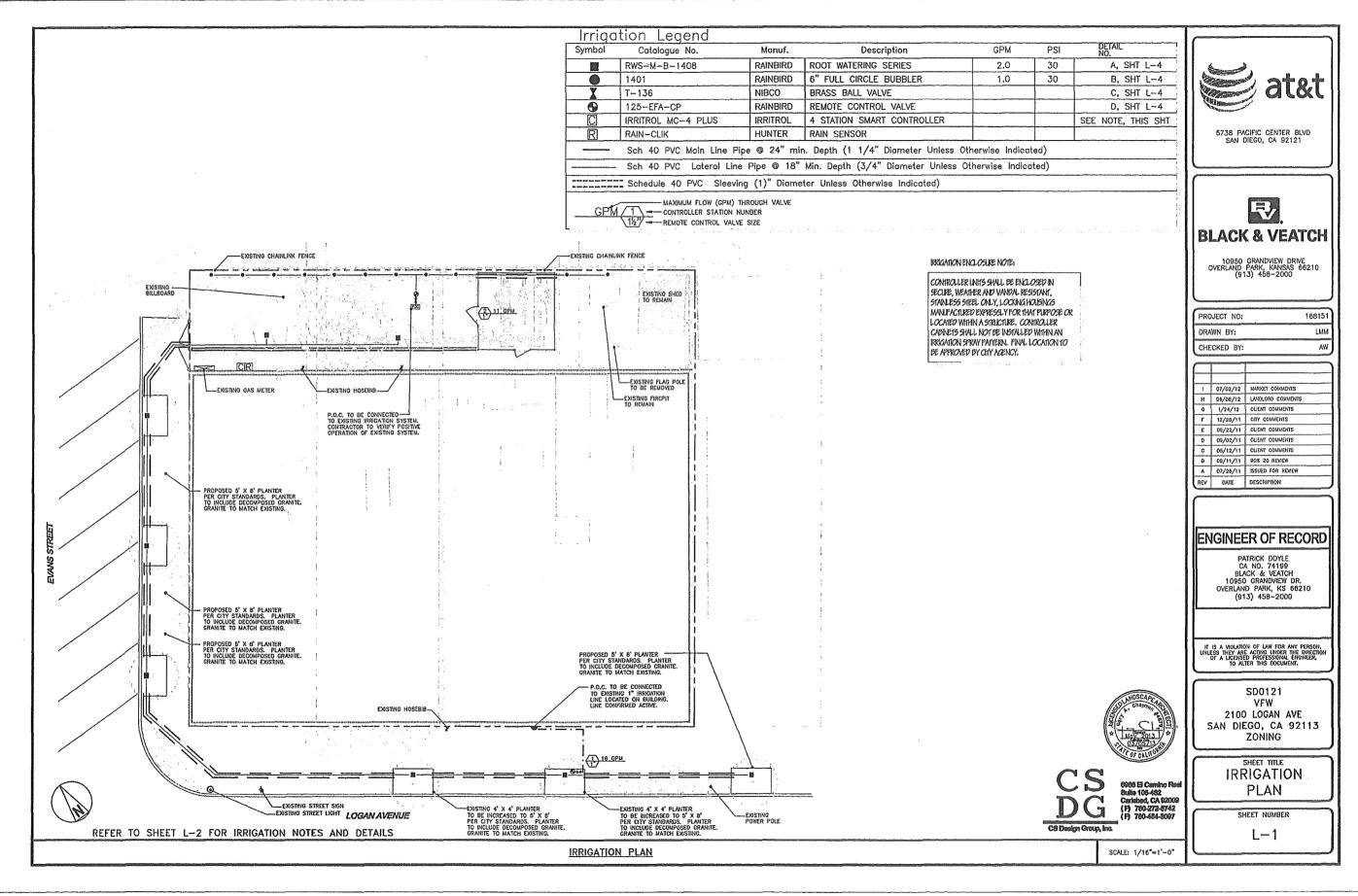
CONTRACTOR SHALL DETERMINE THE LTE ANTENNA POSITION THAT WILL UTILIZE CSRF ON SITE BASED ON EXISTING ANTENNA AZIMUTH.

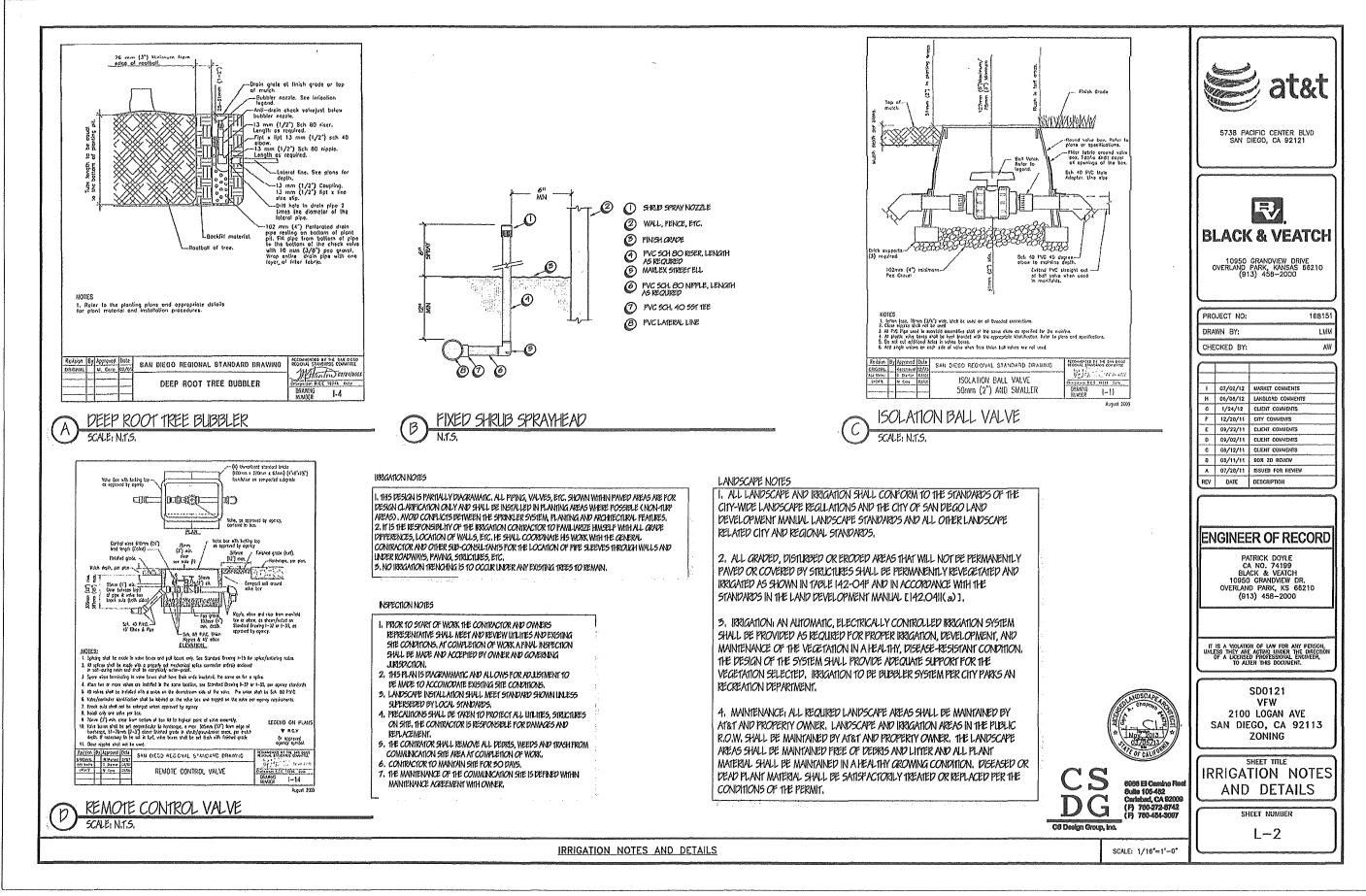


GLOBAL POSITIONING SYSTEM HEATING VENTILATION AIR CONDITIONING



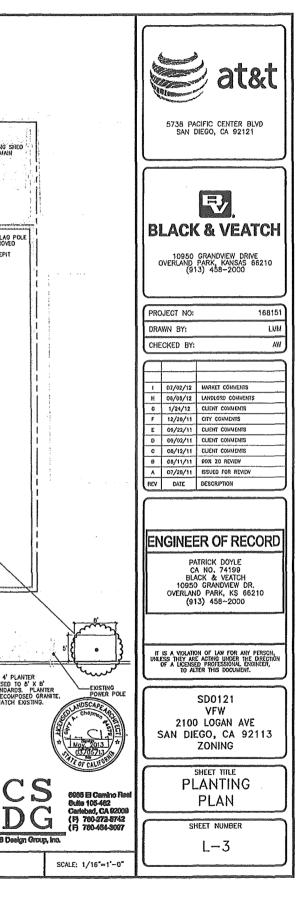
Z-9

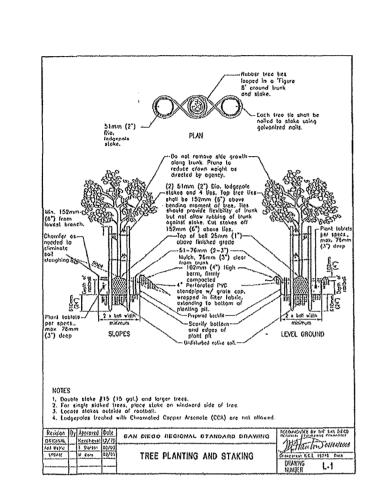




SYMBOL BO	LANT MATERIAL KEY-PROPOSED DTANICAL NAME SIZE COUNT SHIRUBS_					
	Pinus conariensia Conary Island Pine 36" box 2			f	- 	
Ĩ.	Jacaranda mimosifolio Jacaranda 36° box 6		, • °,	EXISTING CHAINLINK FENCE	n Alle Alleran (1997) (1997) Alleran	EXISTING CHAUN
	VINES		· .			
D000400000	Maafadyena unguls-cati Yellow Trumpet Vine 15 gal 21					
P	LANT MATERIAL KEY-EXISTING				$\langle \mathbf{Q} \rangle$	
	2TANICAL NAME (helpht/collper) QUANTITY REMAIN / REMOVE EES.					
(•) AC	CACIA 15' / 5" 2 REMOVE			EXISTING GAS METER	-EXISTING HOSEBIB-	nan ya anana mana ana ana ana ana ana ana ana
	TRUS 12' / multi 1 REMAIN	E E			EXISTING BILLBOARD	
	TRUS 12' / multi t REMAIN	2	June -	- DEVERTED 2, A 0, DI 1912E0		
SH	RUBS.		5'	- PROPOSED 5' X 6' PLANTER PER CITY STANDARDS. PLANTER TO INCLUDE DECOMPOSED GRANTE, GRANITE, TO MATCH EXISTING.		
	DSE SHRUBS 18"-24" 13 REMAIN			· · · · · · · · · · · · · · · · · · ·	-	
LANDSCAPE N			e1			
CHY-MDE LA	SCAPE AND IRRIGATION SHALL CONFORM TO THE STANDARDS OF THE NDSCAPE REGLATIONS AND THE CITY OF SAN DIEGO LAND			:		
1	IT MANUAL LANDSCAPE STANDARDS AND ALL OTHER LANDSCAPE / AND REGIONAL STANDARDS,	Lessi	• 36'	1		
2. ALL GRAD	ed, Distlikbed or Eroded Areas that will not be permanently	EVANS	more !!	-		
PAVED OR CO	WERED BY STRUCTURES SHALL BE PERMANENTLY REVEGETATED AND SHOWN IN TABLE 142-04F AND IN ACCORDANCE WITH THE			- PROPOSED 5' X 8' PLANTER PER CITY STANDARDS, PLANTER TO INCLUDE DECOMPOSED GRANITE.		
STANDARDS IN	N THE LAND DEVELOPMENT MANLAL [142,0411(a)].			GRANITE TO MATCH EXISTING.		
	N: AN AUTOMATIC, ELECTRICALLY CONTROLLED IRRIGATION SYSTEM DVIDED AS REQUIRED FOR PROPER IRRIGATION, DEVELOPMENT, AND			1		
MAINTENANCE	E OF THE VEGETATION IN A HEALTHY, DISEASE-RESISTANT CONDITION. IF THE SYSTEM SHALL PROVIDE ADEQUATE SUPPORT FOR THE	Ę	• }8.			PROPOSED 6' X B' PLANTER PER CITY STANDARDS. PLAY TO INCLUDE DECOMPOSED 67
VEGETATION S	SELECTED. FOR STREET TREES, IRRIGATION TO BE BUBBLER SYSTEM		hind a last	2 C		GRANITE TO MATCH EXISTING EXISTING HOSEBIBEXISTING WATER
	2 BE BUBBLER,			i international and and antipation of the antipation of the antipation of the antipation of the antipation of the antipation of the antipation of the antip	توسط التي التي التي المحمومة التي التي التي التي التي التي التي التي	and the second sec
	NCEI ALL REQUIRED LANDSCAPE AREAS SHALL BE MAINTAINED BY				<u>i</u>	
BE MAINTAINE	WER, LANDSCAPE AND IRRIGATION AREAS IN THE PUBLIC R.O.W. SHALL O BY PROPERTY OWNER/PERMITTEE, THE LANDSCAPE AREAS SHALL IN THE CONTRACT AND LIGHT AND ALL IN ANY MATERIAL CITIL				5 8	
MAINTAINED IN	D FREE OF DEBRIS AND LITTER AND ALL PLANT MATERIAL SHALL BE N A HEALTHY GROWING CONDITION, DISEASED OR DEAD PLANT					EXISTING 4' X 4' PLANTER
	LL BE SATISFACTORILY TREATED OR REPLACED PER THE CONDITIONS			EXISTING STREET LIGHT	LOGAN AVENUE	TO BE INCREASED TO 5' X 8' PER CITY STANDARDS. PLANTER TO INCLUDE DECOUPOSED GRANITE. GRANITE TO MATCH EXISTING.
OF THE PERMI		ROOT BARRIER				
OF THE PERMI	MINIMUM TOPE GEDADATION DICTANCE	I UN KH BARARD		ALLED ALONG THE SIDEWALK AN	1.	
OF THE PERMI	MINIMUM TREE SEPARATION DISTANCE IMPROVEMENT/MINIMUM DISTANCE TO STREET TREE -	CURB AT ALL N		ATIONS. THE ROOT BARRIER MATE		
Of the permi	IMPROVEMENT/ MINIMUM DISTANCE TO STREET TREE - TRAFFIC SIGNALS (STOP SIGN) - 20 FEET	CURB AT ALL N BE A MINIMUM FROM THE TRUN	18" deep and NK OF THE TRE	SHALL EXTEND IO' IN BOTH DIR E, THE ROOT BARRIER MATERIAL	ECTIONS HALL BE	
OF THE PERMI	IMPROVEMENT/ MINIMUM DISTANCE TO STREET TREE - TRAFFIC SIGNALS (STOP SIGN) - 20 FEET UNDERGROUND LITULITY LINES - 5 FEET (10 FEET FOR SEWER) ABOVE GROUND LITULITY STRUCTURES - 10 FEET	CURB AT ALL N BE A MINIMUM FROM THE TRUN	18" deep and NK OF THE TRE	SHALL EXTEND IO' IN BOTH DIR	ECTIONS HALL BE	
OF THE PERMI	IMPROVEMENT/ MINIMUM DISTANCE TO STREET TREE - TRAFFIC SIGNALS (STOP SIGN) - 20 FEET UNDERGROUND UTILITY LINES - 5 FEET (10 FEET FOR SEWER)	CLRB AT ALL N BE A MINIMIM FROM THE TRUN APPROVED BY L-4,	18" deep and NK OF THE TRE	SHALL EXTEND IO' IN BOTH DIR E, THE ROOT BARRIER MATERIAL	ECTIONS HALL BE	

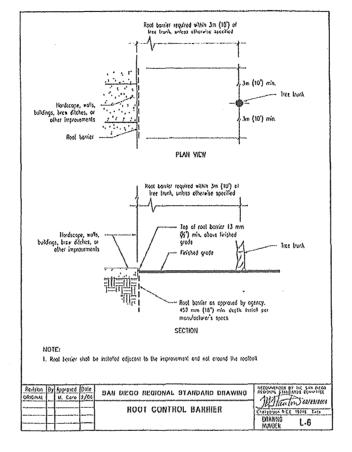
)







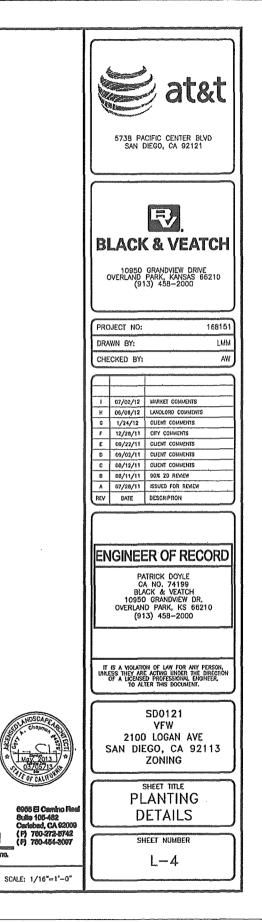
а

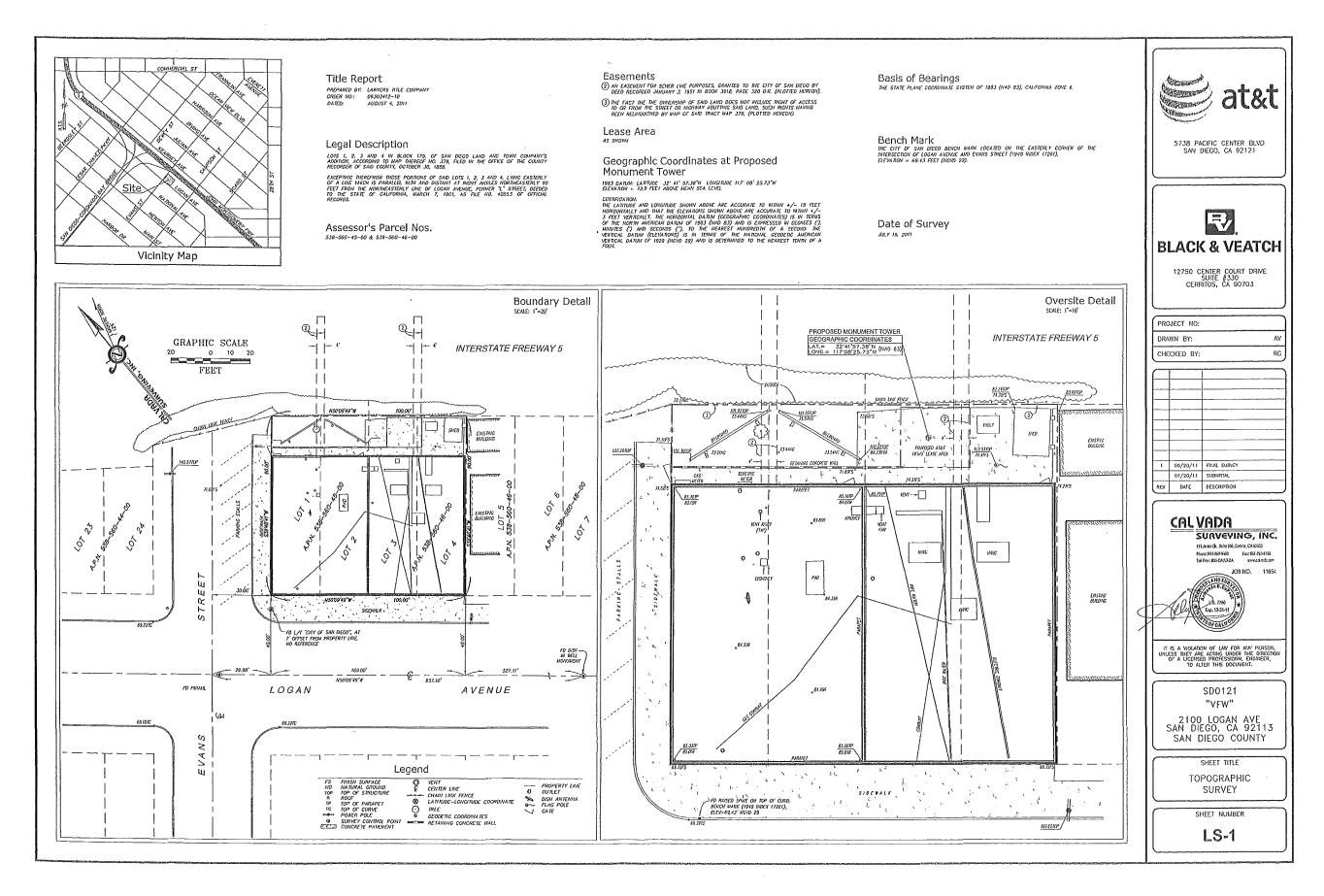




PLANTING DETAILS

CS DG





, •

.

City of San Diego Development Services 1222 First Ave., MS-302 San Diego, CA 92101 The City of Ban Diego (619) 446-5000	Ownership Disclosure Statement
, , , , , , , , , , , , , , , , , , ,) requested: [X Neighborhood Use Permit 「Coastal Development Permit t Permit 「Planned Development Permit 「Conditional Use Permit Map Waiver 「Land Use Plan Amendment • ["Other
Project Title	Project No. For City Use Only
AT&T-VFW	
Project Address: 2100 Logan Ave #6, San Diego, CA 92113	
Part I - To be completed when property is held by Ind	lvidual(s)
above, will be filed with the City of San Diego on the subject p below the owner(s) and tenant(s) (if applicable) of the above re who have an interest in the property, recorded or otherwise, and individuals who own the property). A signature is required of al from the Assistant Executive Director of the San Diego Redevel Development Agreement (DDA) has been approved / executed Manager of any changes in ownership during the time the appli the Project Manager at least thirty days prior to any public he information could result in a delay in the hearing process.	cknowledge that an application for a permit, map or other matter, as identified property, with the intent to record an encumbrance against the property. Please list eferenced property. The list must include the names and addresses of all persons a state the type of property interest (e.g., tenants who will benefit from the permit, all tleast one of the property owners. Attach additional pages if needed. A signature lopment Agency shall be required for all project parcels for which a Disposition and d by the City Council. Note: The applicant is responsible for notifying the Project ication is being processed or considered. Changes in ownership are to be given to aring on the subject property. Failure to provide accurate and current ownership
Additional pages attachedYes No Name of Individual (type or print):	Name of Individual (type or print):
Owner Tenant/Lessee Redevelopment Agence	y Owner Tenant/Lessee Redevelopment Agency
Street Address:	Street Address:
City/State/Zip:	City/State/Zip:
Phone No: Fax No:	Phone No: Fax No:
Signature ; Date:	Signature : Date:
Name of Individual (type or print):	Name of Individual (type or print):
Owner Tenant/Lessee Redevelopment Agency	Owner Tenant/Lessee Redevelopment Agency
Street Address:	Street Address:
City/State/Zip:	City/State/Zip:
Phone No: Fax No:	Phone No: Fax No:
Signature : Date:	Signature : Date:

. /

.

Printed on recycled paper. Visit our web site at <u>www.sandlego.gov/development-services</u> Upon request, this information is available in alternative formats for persons with disabilities. DS-318 (5-05)

Project Title: AT&T - VFW	Project No. (For City Use Only)			
Part II - To be completed when property is held by a corporation or partnership				
Legal Status (please check):				
Corporation Limited Liability -or- General) What State? CA Corporate Identification No. 95-2403336				
in a partnership who own the property). <u>A signature is required or property</u> . Attach additional pages if needed. Note: The applicant is ownership during the time the application is being processed or compared the the the application is being processed or compared to a signature of the sub-information could result in a delay in the hearing process. Additional pages is the signature of the sis sis sis sinclusted of the signature of the signatu	all persons who have an interest in the property, recorded or o will benefit from the permit, all corporate officers, and all partners i at least one of the corporate officers or partners who own the s responsible for notifying the Project Manager of any changes in insidered. Changes in ownership are to be given to the Project ject property. Failure to provide accurate and current ownership ional pages attached Yes No			
Corporate/Partnership Name (type or print): Don Diego Veterans of Foreign Wars Post 7420	Corporate/Partnership Name (type or print):			
X Owner Tenant/Lessee	Owner Tenant/Lessee			
Street Address: 2100 Logan Ave #6	Street Address:			
City/State/Zip: San Diego, CA 92113	Clty/State/Zip:			
Phone No: (619) 239-5373	Phone No: Fax No:			
Name of Corporate Officer/Partner (type or print):	Name of Corporate Officer/Partner (type or print):			
(HARLES ANFUSD Title (type or print): STATE QBS / HEAD TRUSTER Title (type or print):				
Signature:	Signature : Date:			
Corporate/Partnership Name (Kpc/or print):	Corporate/Partnership Name (type or print):			
Cowner C Tenant/Lessee	Owner Tenant/Lessee			
Street Address:	Street Address:			
City/State/Zip:	City/State/Zip:			
Phone No: Fax No:	Phone No: Fax No:			
Name of Corporate Officer/Partner (type or print):	Name of Corporate Officer/Partner (type or print):			
Title (type or print):	Title (type or print):			
Signature : Date:	Signature : Date:			
Corporate/Partnership Name (lype or print):	Corporate/Partnership Name (type or print):			
Owner Tenant/Lessee	Owner Tenant/Lessee			
Street Address:	Street Address:			
City/State/Zip:	City/State/Zip:			
Phone No: Fax No:	Phone No: Fax No:			
Name of Corporate Officer/Partner (type or print):	Name of Corporate Officer/Partner (type or print):			
Title (type or print):	Title (type or print):			
Signature ; Date:	Signature : Date:			

Corporate Governance



Randall L. Stephenson Chairman and Chief Executive Officer AT&T Inc.

Randall Stephenson became chairman and chief executive officer of AT&T Inc. in 2007, and in the years following he has transformed the company into a global leader in mobile Internet services and IP-based business communications solutions.

Under Mr. Stephenson's leadership, AT&T has dramatically expanded its nationwide U.S. wireless business and enhanced its advanced enterprise capabilities, serving millions of business customers including multinational companies on six continents. The company also has expanded its fast-growing AT&T U-verse platform for integrated TV, data and voice services to reach some 30 million living units.

AT&T is today the world's largest telecommunications company with more than \$127 billion in 2012 revenues and 29 consecutive years of dividend growth. Over the past five years, AT&T has invested more capital into the U.S. economy than any other public company.

Mr. Stephenson began his career with Southwestern Bell Telephone in 1982 in Oklahoma. From 2001 to 2004, he was the company's senior executive vice president and chief financial officer, and from 2004 to 2007, he served as the company's chief operating officer. He was appointed to AT&T's board of directors in 2005.

Under Mr. Stephenson's leadership, AT&T has undertaken the largest education initiative in the company's history – AT&T Aspire, a philanthropic program to help improve college/career readiness for students at risk of dropping out of high school. Launched in 2008, Aspire I invested more than \$100 million to support educational initiatives, and in 2012 AT&T announced Aspire II, a new and expanded financial commitment of \$250 million planned over the next five years.

Mr. Stephenson also has led AT&T's breakthrough "It Can Wait" campaign – an education and awareness program encouraging people to never text while driving.

Mr. Stephenson is a member of the board of directors of Emerson Electric Co., a member of the PGA TOUR Policy Board and a National Executive Board member of the Boy Scouts of America.

Leadership

AT&T Board Bios



James H. Blanchard

Randall'L. Stephenson





Reuben V. Anderson



Joyce M. Roché

Page 2 of 2

ATTACHMENT 12



Last Trade 4:00 PM Jun 12 2013 Change ♥ \$-0.14 Change (%) -0.39% Volume 16,955,400 52 Week Low \$32.71 52 Week High \$39.00 Day Low \$35.57 Day High \$36.14 Price Quotes/Charts

Related Content

AT&T Senior Executive Biographies Citizenship and Sustainability Diversity Innovation

AT&T 2013 Annual Meeting of Stockholders

2013 Proxy Statement 2012 Annual Report 2013 Annual Meeting Filed 8-K Voting Results

Project Chronology

AT&T – VFW – Project No. 261120

Date	Action	Description	City Review Time	Applicant Response Time
1/26/2012	First Submittal	Project Deemed Complete		
3/7/2012	First Assessment Letter		41	
7/13/2012	Second Submittal			128
8/24/2012	Second Assessment Letter		42	
9/18/2012	Third Submittal			25
10/9/2012	Third Assessment Letter		21	
12/11/2012	Fourth Submittal			63
1/28/2013	Fourth Assessment Letter		48	
3/6/2013	Fifth Submittal			37
4/26/2013	Issues Resolved		51	
9/26/2013	Public Hearing – Planning Commission		153	
TOTAL STAFF	TIME		356	
TOTAL APPLIC	CANT TIME			253
TOTAL PROJECT RUNNING TIME		From Deemed Complete to Planning Commission Hearing	609 (in calendar days)	



THE CITY OF SAN DIEGO

DATE OF NOTICE: September 12, 2013

NOTICE OF PUBLIC HEARING PLANNING COMMISSION

DATE OF HEARING: TIME OF HEARING: LOCATION OF HEARING:	September 26, 2013 9:00 A.M. Council Chambers, 12th Floor, City Administration Building, 202 C Street, San Diego, California 92101
PROJECT TYPE:	SITE DEVELOPMENT PERMIT (SDP), CONDITIONAL USE PERMIT (CUP), COASTAL DEVELOPMENT PERMIT (CDP), and PLANNED DEVELOPMENT PERMIT (PDP), PROCESS FOUR
PROJECT NUMBER: PROJECT NAME: APPLICANT:	261120 <u>AT&T - VFW</u> Shelly Kilbourn, PlanCom, Inc., agents representing AT&T Mobility
COMMUNITY PLAN AREA: COUNCIL DISTRICT:	Barrio Logan District 8
CITY PROJECT MANAGER: PHONE NUMBER/E-MAIL:	Alex Hempton, Development Project Manager (619) 446-5349 / ahempton@sandiego.gov

As a property owner, tenant or person who has requested notice, you should know that the Planning Commission will hold a public hearing to approve, conditionally approve, or deny an application for a Site Development Permit, Conditional Use Permit, Coastal Development Permit, and Planned Development Permit, Process Four, for a Wireless Communication Facility. The project consists of a new 50-foot tall faux tree, referred to as a "monopine," supporting twelve panel antennas, a 33-foot tall flagpole, and equipment associated with the antennas. The project is located at 2100 Logan Avenue, north of Logan Avenue and east of S. Evans Street.

The decision of the Planning Commission is final unless the project is appealed to the City Council. In order to appeal the decision of the Planning Commission you must be present at the public hearing and file a speaker slip concerning the application or have expressed interest by writing to the Planning

Commission before the close of the public hearing. Please <u>do not</u> e-mail appeals as they will not be accepted. See Information Bulletin 505 "Appeal Procedure", available at <u>www.sandiego.gov/development-services</u> or in person at the office of the City Clerk, 202 "C" Street, Second Floor. The appeal must be made within 10 working days of the Planning Commission decision. If you wish to challenge the City's action on the above proceedings in court, you may be limited to addressing only those issues you or someone else have raised at the public hearing described in this notice, or written in correspondence to the City at or before the public hearing.

This project was determined to be categorically exempt from the California Environmental Quality Act on April 26, 2013 and the opportunity to appeal that determination ended July 1, 2013.

The final decision by the City of San Diego is not appealable to the California Coastal Commission. If you want to receive a Notice of Final Action, you must submit a written request to the City Project Manager listed above.

If you have any questions after reviewing this information, you can contact the City Project Manager listed above.

This information will be made available in alternative formats upon request. To request an agenda in alternative format or to request a sign language or oral interpreter for the meeting, call <u>Support</u> <u>Services at (619) 321-3208</u> at least five working days prior to the meeting to insure availability. Assistive Listening Devices (ALD's) are also available for the meeting upon request.

Internal Order Number: 24002280

Revised 10-4-12 HMD