



# Purpose of PWG The PWG is comprised of residents and business owners from the Research Confider communities of CidiTown, North Bay and Renhould. All member were appointed or nominated to serve as representatives of the PWG through their involvement in the community, or in community, based organizations. Members are responsible for disseminating information about the project to the community, by providing monthly updated to their respective organizations and distribution of event information. The PWG is not a decision making body, and will not be voting on insues. The purpose of this group is to provide guidance on key issues to the project technical team and City staff.

# Mission Statement The mission of the Rosecrans Corridor Mobility, Study, Project Working Group is to provide recommendations to the City of San Diego about potential community sensitive solutions to Improve vehicular, transit, pedestrian, and blayde mobility. In the Rosecrans Corridor study area. The Working Group Will serve as a forum for collaboration, the discussion of insues and exchange of ideas between City, military and all affected communities toward improving mobility, and promoting urban beautification.







A	5. Update on City Projects & Outstanding Issues
Kares	Project Update
	Midway Intersection Improvements
Walter S	Facility Financing Plan Update
	North Harbor Drive Project
W IN	Outstanding Issues:
	Traffic Permit Review – Rock Church
	Communications with Navy regarding traffic concerns & community comments
RBF	<b>3</b>

### September 16<sup>th</sup> Summary Report Over 60 People Participated Most lived in area more than 10 years High interest in Areas 2 & 4 (41% concerned about all areas) Most were residents or property owners Nearly 90% drive as primary form of transportation Most stated they would not change their mode if improvements were made to the corridor Presentation, Preference Survey & Station Activity Presented Potential Alternatives for the Rosecrans Corridor by Study Area Requested Feedback on Particular Elements Feedback used to Develop Preferred Alternative (November 2009)

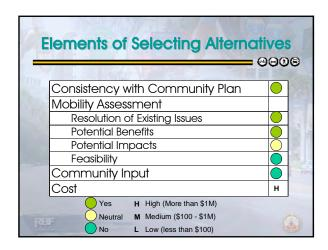


	6. Workshop Summary
Ele	ements with 50% or more support:
	Median at Moore
-	Modify signals at Rosecrans/Womble and Rosecrans/Rooseve
-	Nimitz to Shelter Island - Option 2 (4 lanes with TWLTL and bike lanes)
-	Traffic calming feature liked by majority in Area 4: curb extensions
Ele	ements with 50% or less support:
-	Bicycle lanes from Lytton to Sports Arena
	Modify medians from Roosevelt to Lytton
-	Improve/complete sidewalks in Area 4: Kellogg to Talbot
Ele	ements that were Neutral (even split)
	Parking restrictions from Harbor to Shelter Island
-	Signal at Emerson (Area 3)

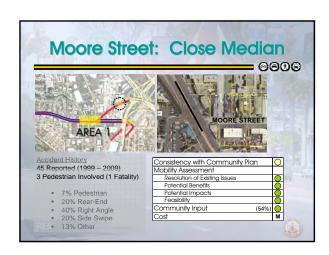
## Follow Up Email/Contacts • Website - 6 emails received • Email campaign by community member - 3 comments received via email - 38 new emails added to the interest list • Phone Calls/Follow Up - Discussed project with 3 different residents either on phone or via email



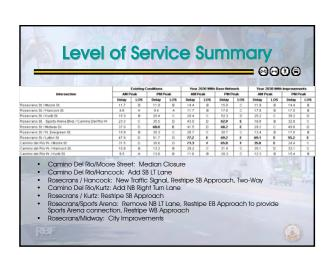









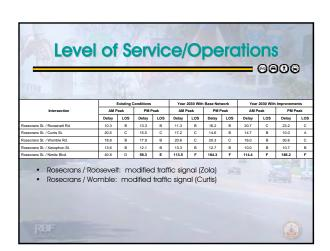
















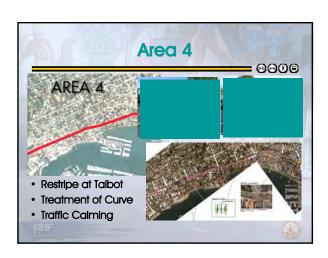




















#### Other Options Under Consideration Bicycle Lanes & Bikeways on Rosecrans Queue Jump Lanes & Transit Priority Dispersion of Traffic Patterns to/from Rosecrans Long-term Transportation Solutions (Caltrans Regional Facilities) Traffic Calming Solutions for Area 4 Pedestrian Linkages through Area 1

