







* BICYCLE/TRANSIT THROUGH LANE VEHICLES RIGHT TURN ONLY.

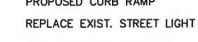
** LOCATIONS APPROXIMATE

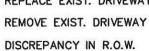
LEGEND



XXXX

PROPOSED CURB RAMP







REPLACE SIDEWALK - 10' WIDE REPLACE/ADD SIDEWALK - 5' WIDE WIDEN EXIST. SIDEWALK - 5'







PROPOSED BUS PAD PROPOSED RAISED MEDIAN REMOVE/RESTRIPE PARKING RELOCATED EXIST. FENCE

54TH STREET SHEET 1 OF SHEET 11

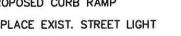
UNIVERSITY AVENUE

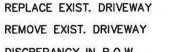
MOBILITY PLAN

OPTION 1

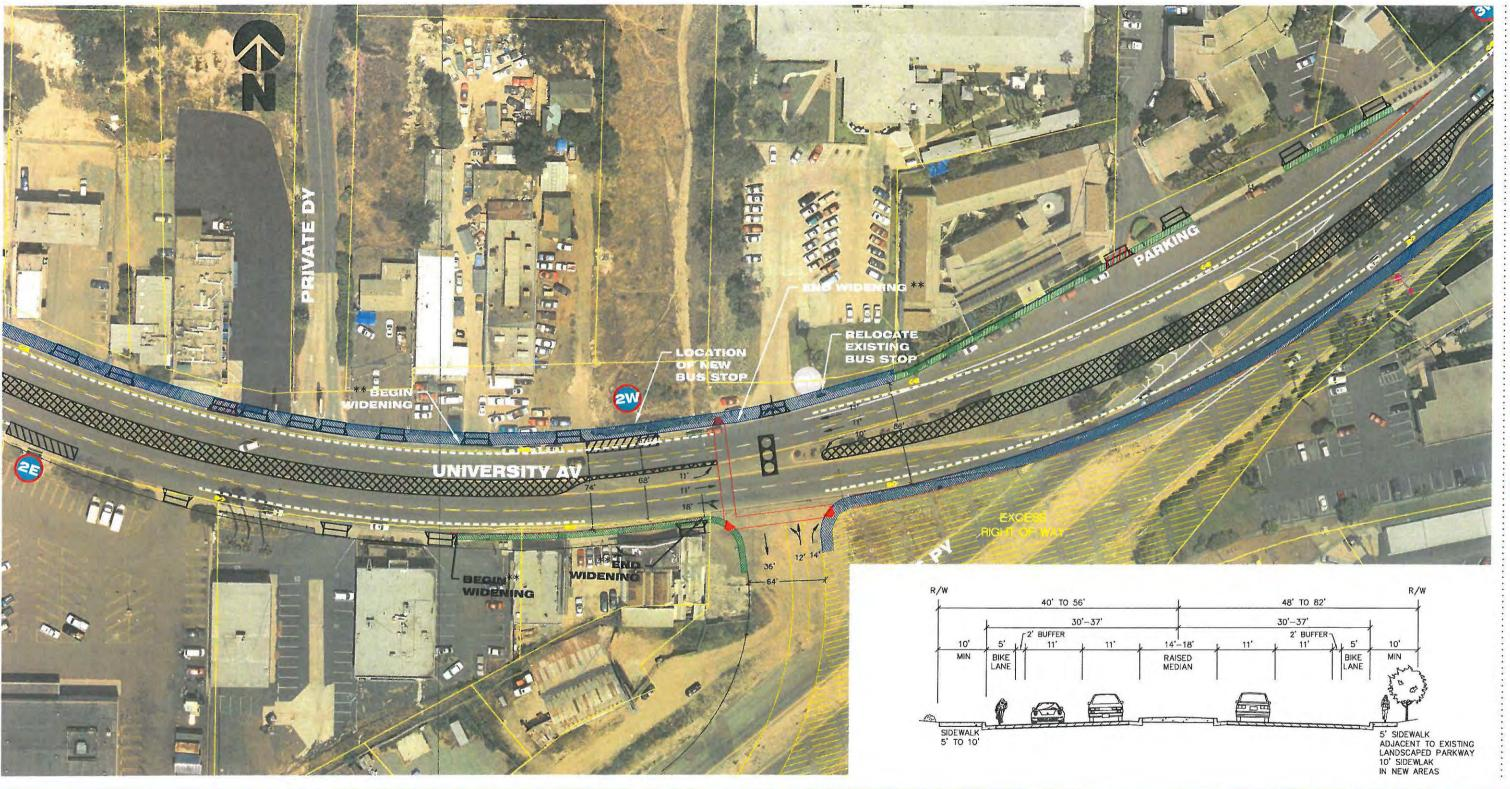
TRAFFIC SIGNAL - NEW/UPGRADE

EXIST. ADA COMPLIANT CURB RAMP















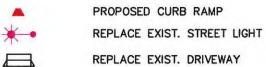
SCALE: 1"=80'

* BICYCLE/TRANSIT THROUGH LANE VEHICLE'S RIGHT TURN ONLY. ** LOCATIONS APPROXIMATE

LEGEND

HH

EXIST. ADA COMPLIANT CURB RAMP PROPOSED CURB RAMP



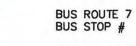
REPLACE EXIST. DRIVEWAY REMOVE EXIST. DRIVEWAY DISCREPANCY IN R.O.W.



The state of the s

(IE)

REPLACE SIDEWALK - 10' WIDE REPLACE/ADD SIDEWALK - 5' WIDE WIDEN EXIST. SIDEWALK - 5'



BUS ROUTE 10 BUS STOP #



PROPOSED BUS PAD PROPOSED RAISED MEDIAN REMOVE/RESTRIPE PARKING RELOCATED EXIST. FENCE

UNIVERSITY AVENUE MOBILITY PLAN OPTION 1

CHOLLAS PARKWAY SHEET 2 OF SHEET 11







SIDEWALK 5' TO 10'



* BICYCLE/TRANSIT THROUGH LANE VEHICLES RIGHT TURN ONLY.

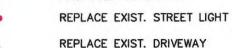
Darnell & ASSOCIATES, INC. TRANSPORTATION PLANNING & TRAFFIC ENGINEERING

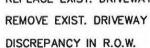


LEGEND

EXIST. ADA COMPLIANT CURB RAMP PROPOSED CURB RAMP

5' SIDEWALK ADJACENT TO EXISTING LANDSCAPED PARKWAY 10' SIDEWLAK IN NEW AREAS

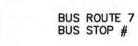




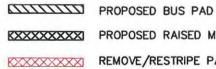


Œ

REPLACE SIDEWALK - 10' WIDE REPLACE/ADD SIDEWALK - 5' WIDE WIDEN EXIST. SIDEWALK - 5'



BUS ROUTE 10 BUS STOP #



38'-43'

PROPOSED RAISED MEDIAN REMOVE/RESTRIPE PARKING RELOCATED EXIST. FENCE

UNIVERSITY AVENUE MOBILITY PLAN OPTION 1

40'-43"

58TH STREET SHEET 3 OF SHEET 11





& ASSOCIATES, INC. TRANSPORTATION PLANNING



* BICYCLE/TRANSIT THROUGH LANE VEHICLE'S RIGHT TURN ONLY.

Darnell & TRAFFIC ENGINEERING



LEGEND

EXIST. ADA COMPLIANT CURB RAMP PROPOSED CURB RAMP

REPLACE EXIST. STREET LIGHT



REPLACE EXIST. DRIVEWAY REMOVE EXIST. DRIVEWAY DISCREPANCY IN R.O.W.



REPLACE SIDEWALK - 10' WIDE REPLACE/ADD SIDEWALK - 5' WIDE WIDEN EXIST. SIDEWALK - 5'



BUS ROUTE 7 BUS STOP # **BUS ROUTE 10**

BUS STOP #

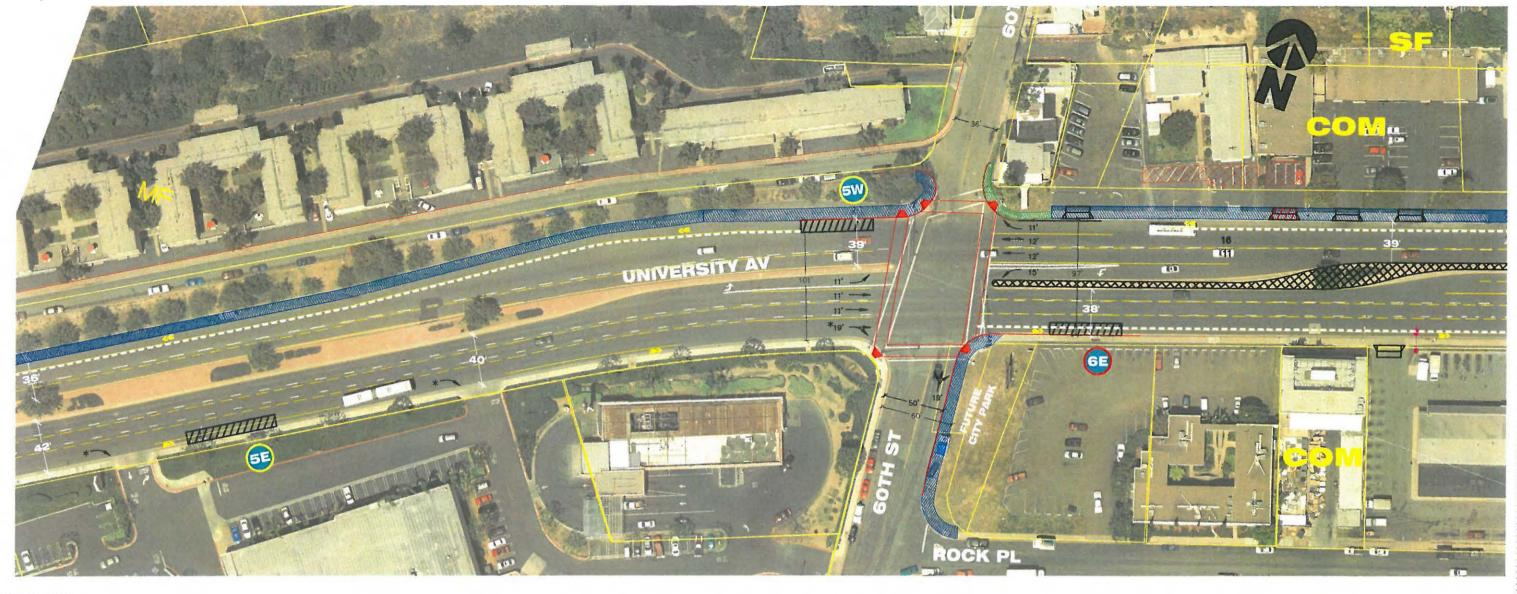


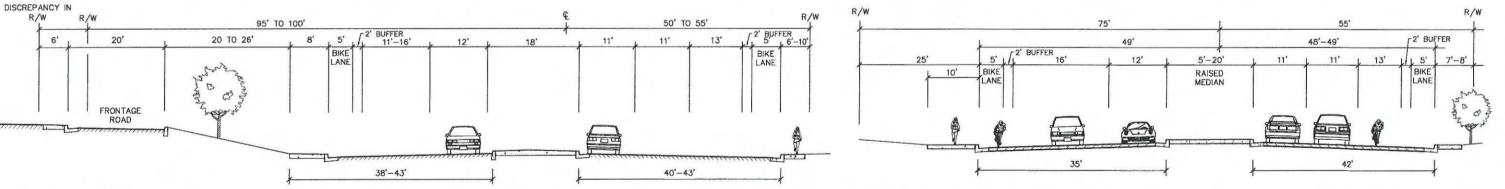
PROPOSED BUS PAD PROPOSED RAISED MEDIAN REMOVE/RESTRIPE PARKING RELOCATED EXIST. FENCE

UNIVERSITY AVENUE MOBILITY PLAN OPTION 1

UNIVERSITY SQUARE SHEET 4 OF SHEET 11

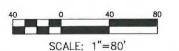








Darnell



* BICYCLE/TRANSIT THROUGH LANE VEHICLE'S RIGHT TURN ONLY.





LEGEND

EXIST. ADA COMPLIANT CURB RAMP

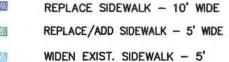
PROPOSED CURB RAMP

REPLACE EXIST. STREET LIGHT

REPLACE EXIST. DRIVEWAY REMOVE EXIST. DRIVEWAY

DISCREPANCY IN R.O.W.







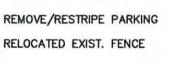




BUS STOP #



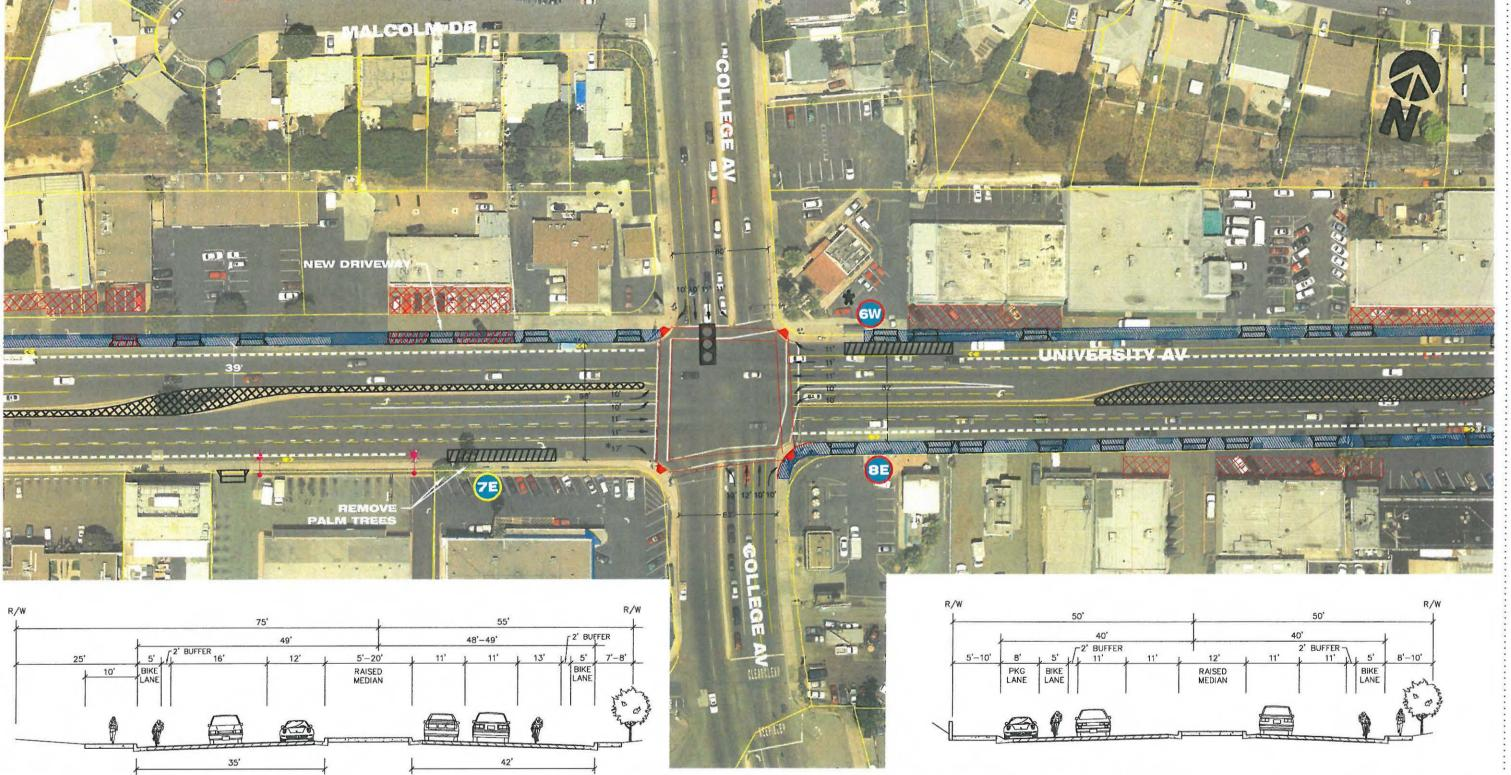
PROPOSED BUS PAD PROPOSED RAISED MEDIAN REMOVE/RESTRIPE PARKING



UNIVERSITY AVENUE MOBILITY PLAN OPTION 1

60TH STREET SHEET 5 OF SHEET 11









* BICYCLE/TRANSIT THROUGH LANE VEHICLES RIGHT TURN ONLY.

LEGEND



EXIST. ADA COMPLIANT CURB RAMP PROPOSED CURB RAMP REPLACE EXIST. STREET LIGHT

REPLACE EXIST. DRIVEWAY REMOVE EXIST. DRIVEWAY DISCREPANCY IN R.O.W.



(IE)

REPLACE SIDEWALK - 10' WIDE REPLACE/ADD SIDEWALK - 5' WIDE WIDEN EXIST. SIDEWALK - 5'



BUS ROUTE 10 BUS STOP #



PROPOSED BUS PAD PROPOSED RAISED MEDIAN REMOVE/RESTRIPE PARKING RELOCATED EXIST. FENCE

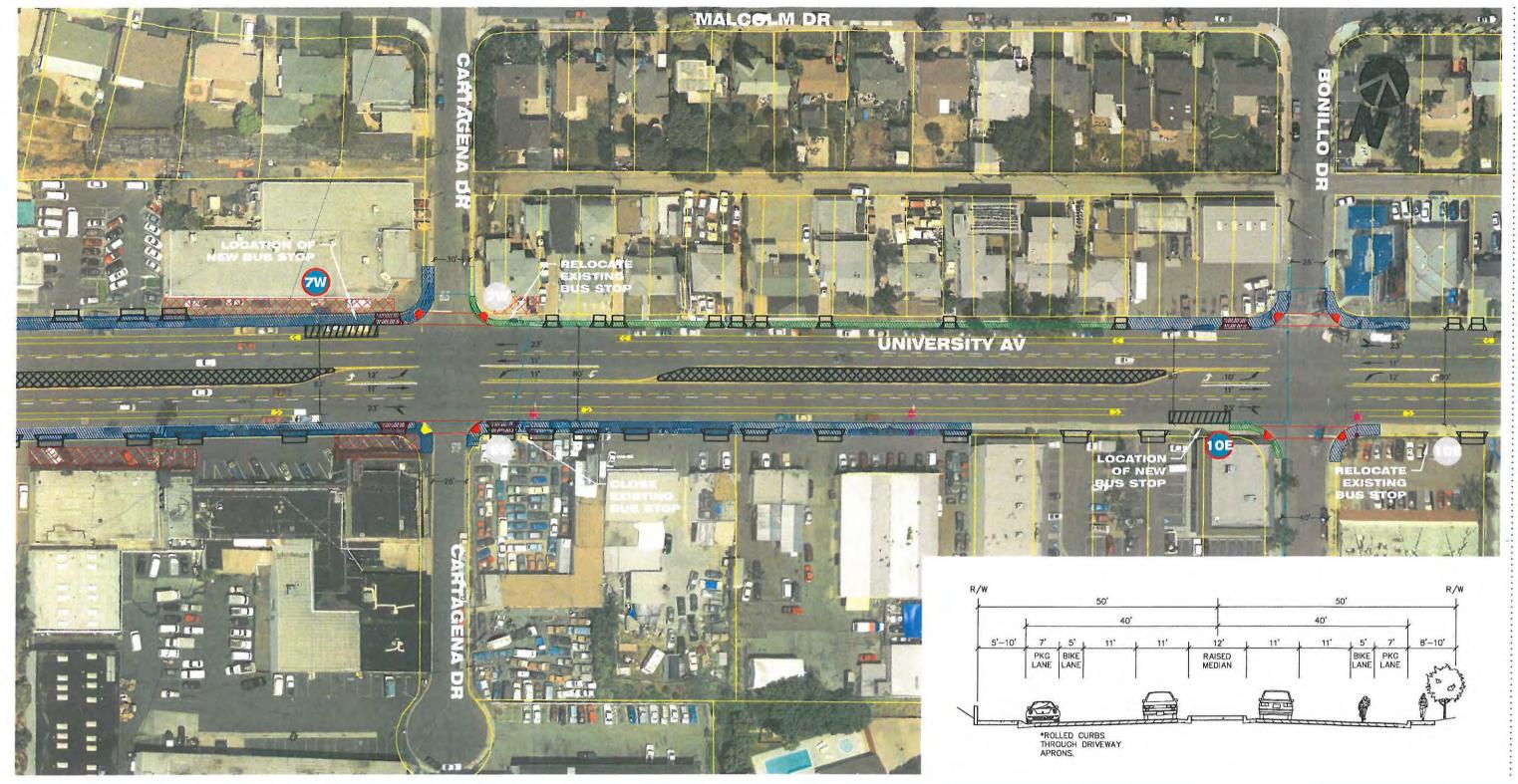
OPTION 1 COLLEGE AVENUE

SHEET 6 OF SHEET 11

UNIVERSITY AVENUE

MOBILITY PLAN







Darnell & ASSOCIATES, INC. TRANSPORTATION PLANNING



& TRAFFIC ENGINEERING



LEGEND

EXIST. ADA COMPLIANT CURB RAMP PROPOSED CURB RAMP

REPLACE EXIST. STREET LIGHT

REPLACE EXIST. DRIVEWAY REMOVE EXIST. DRIVEWAY DISCREPANCY IN R.O.W.



REPLACE SIDEWALK - 10' WIDE REPLACE SIDEWALK - 5' WIDE WIDEN EXIST. SIDEWALK - 5'



BUS ROUTE 7 BUS STOP #





PROPOSED BUS PAD PROPOSED RAISED MEDIAN

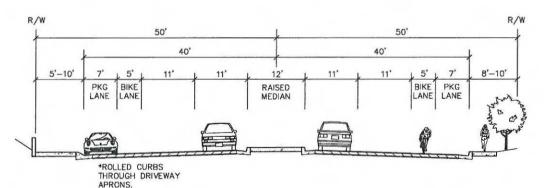
> REMOVE/RESTRIPE PARKING RELOCATED EXIST. FENCE

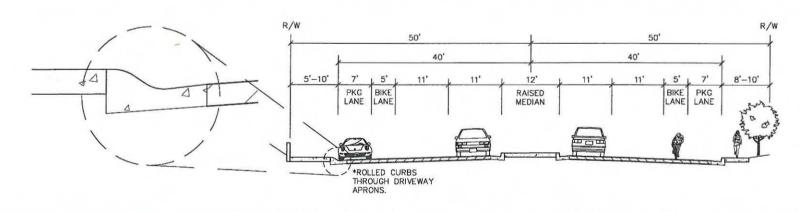
UNIVERSITY AVENUE MOBILITY PLAN OPTION 1

CARTEGENA AND BONILLO DR SHEET 7 OF SHEET 11



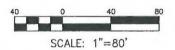








& ASSOCIATES, INC. TRANSPORTATION PLANNING & TRAFFIC ENGINEERING



Darnell



LEGEND

EXIST. ADA COMPLIANT CURB RAMP PROPOSED CURB RAMP REPLACE EXIST. STREET LIGHT

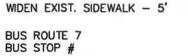


REPLACE EXIST. DRIVEWAY REMOVE EXIST. DRIVEWAY DISCREPANCY IN R.O.W.



Œ

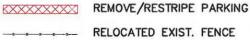
REPLACE SIDEWALK - 10' WIDE REPLACE SIDEWALK - 5' WIDE



BUS ROUTE 10 BUS STOP #



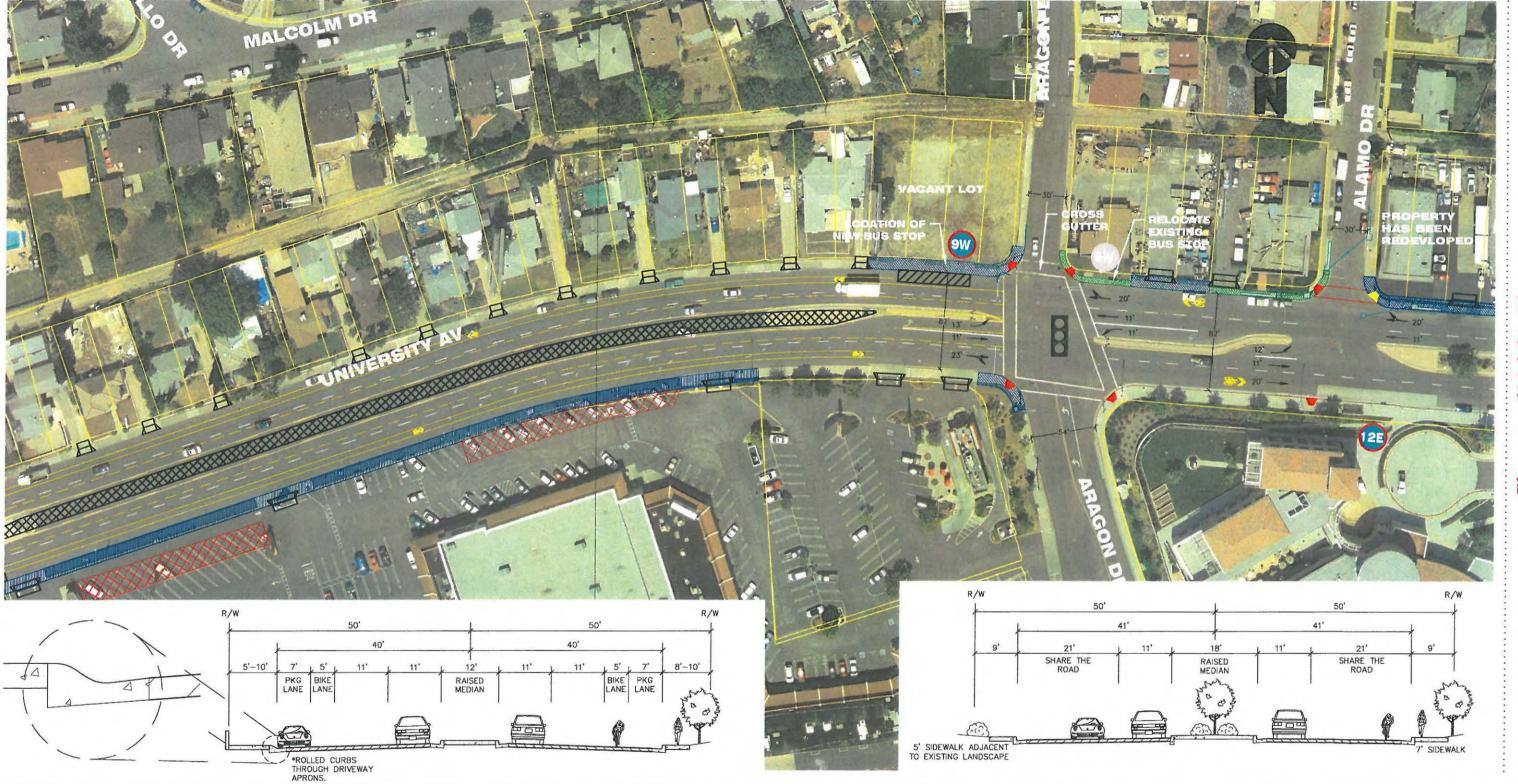
PROPOSED BUS PAD PROPOSED RAISED MEDIAN



UNIVERSITY AVENUE MOBILITY PLAN OPTION 1

ROLANDO BLVD SHEET 8 OF SHEET 11

•







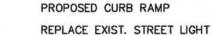


Darnell & TRAFFIC ENGINEERING



LEGEND

EXIST. ADA COMPLIANT CURB RAMP



REPLACE EXIST. DRIVEWAY REMOVE EXIST. DRIVEWAY DISCREPANCY IN R.O.W.



(IE)

REPLACE SIDEWALK - 10' WIDE REPLACE SIDEWALK - 5' WIDE WIDEN EXIST. SIDEWALK - 5'



BUS ROUTE 10 BUS STOP #



PROPOSED BUS PAD PROPOSED RAISED MEDIAN REMOVE/RESTRIPE PARKING RELOCATED EXIST. FENCE

UNIVERSITY AVENUE MOBILITY PLAN OPTION 1

ARAGON DRIVE SHEET 9 OF SHEET 11







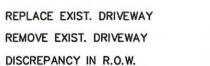






LEGEND

EXIST. ADA COMPLIANT CURB RAMP PROPOSED CURB RAMP REPLACE EXIST. STREET LIGHT





BUS ROUTE 7 BUS STOP # BUS ROUTE 10 BUS STOP #

REPLACE SIDEWALK - 10' WIDE

REPLACE SIDEWALK - 5' WIDE

WIDEN EXIST. SIDEWALK - 5'



•

PROPOSED BUS PAD PROPOSED RAISED MEDIAN REMOVE/RESTRIPE PARKING RELOCATED EXIST. FENCE

SHEET 10 OF SHEET 11



UNIVERSITY AVENUE

MOBILITY PLAN







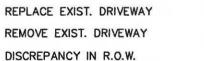




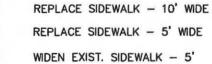


LEGEND

EXIST. ADA COMPLIANT CURB RAMP PROPOSED CURB RAMP REPLACE EXIST. STREET LIGHT

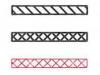








BUS ROUTE 7 BUS STOP # BUS ROUTE 10 BUS STOP #



000

PROPOSED BUS PAD PROPOSED RAISED MEDIAN REMOVE/RESTRIPE PARKING RELOCATED EXIST. FENCE

UNIVERSITY AVENUE MOBILITY PLAN OPTION 1

68TH AND 69TH STREETS SHEET 11 OF SHEET 11